## STATE OF NEW MEXICO DEPARTMENT OF ENERGY, MINERALS AND NATURAL RESOURCES OIL CONSERVATION DIVISION

APPLICATION OF MARBOB ENERGY CORPORATION FOR CONTRACTION OF THE EAST EMPIRE-YESO POOL AND EXTENSION OF THE HORIZONTAL BOUNDARIES AND THE VERTICAL LIMITS OF A PORTION OF THE GRAYBURG-JACKSON (SEVEN RIVERS-QUEEN-GRAYBURG-SAN ANDRES) POOL, EDDY COUNTY, NEW MEXICO.

**CASE NO. 13386** 

#### <u>AFFIDAVIT</u>

STATE OF NEW MEXICO ) ) COUNTY OF SANTA FE )

SS.

William F. Carr, attorney in fact and authorized representative of Marbob Energy Corporation, the Applicant herein, being first duly sworn, upon oath, states that notice of the abovereferenced Application was mailed to the interested parties shown on Exhibit "A" attached hereto in accordance with Oil Conservation Division Rules, and that true and correct copies of the notice letter and proof of notice are attached hereto.

SUBSCRIBED AND SWORN to before me this  $\frac{1}{2}$  day of November 2004 by William F.

Carr.

Notary Public

My Commission Expires: 3299227\_1.DOC

ATT 26, 2007

Hearing Date: November 18, 2004

BEFORE THE OIL CONSERVATION DIVISION Santa Fe, New Mexico Case Nos. <u>13385 & 13386</u> Exhibit No. 10 Submitted by: Marbob Energy Corporation

### **STATE OF NEW MEXICO** DEPARTMENT OF ENERGY, MINERALS AND NATURAL RESOURCES **OIL CONSERVATION DIVISION**

**APPLICATION OF MARBOB ENERGY CORPORATION** FOR AUTHORIZATION TO CONDUCT WATERFLOOD **OPERATIONS IN THE DODD FEDERAL UNIT AREA** THROUGH EXISTING AND FUTURE INJECTION WELLS, EDDY COUNTY, NEW MEXICO.

**CASE NO. 13385** 

#### **AFFIDAVIT**

STATE OF NEW MEXICO ) COUNTY OF SANTA FE

SS.

William F. Carr, attorney in fact and authorized representative of Marbob Energy Corporation, the Applicant herein, being first duly sworn, upon oath, states that notice of the abovereferenced Application was mailed to the interested parties shown on Exhibit "A" attached hereto in accordance with Oil Conservation Division Rules, and that true and correct copies of the notice letter and proof of notice are attached hereto.

SUBSCRIBED AND SWORN to before me this  $\frac{1}{12}$  day of November 2004 by William F.

Carr.

Notary Public

My Commission Expires:

ARTI 26, 2007

3299258 1.DOC

Application of Marbob Energy Corporation for Authorization to Conduct Waterflood Operations in the Dodd Federal Unit Area through existing and future injection wells, Eddy County, New Mexico

#### Exhibit A

Chevron Texaco 1111 Bagby Street Houston, TX 77002

Hanson Energy R342 S. Haldeman Road Artesia, NM 88210

C. O. Fulton P. O. Box 1121 Artesia, NM 88211-1121

Featherstone Development Corp. 1801 West Second Street Roswell, NM 88201

Webb Oil 2409 Cerro Road Artesia, NM 88210

Bureau of Land Management Carlsbad Field Office 620 E. Greene Street Carlsbad, New Mexico 88221-1778 Marbob Energy Corporation Vintage Drilling LLC Post Office Box 227 Artesia, NM 88211-0227

Bill L. Miller P. O. Box 17432 Ft. Worth, TX 76102

Commissioner of Public Lands P. O. Box 1148 Santa Fe, NM 87504-1148

James L. Brown 311 Main Road Ruidoso, NM 88345

Mack Energy Corporation P. O. Box 960 Artesia, NM 88210 HOLLAND&HART.

William F. Carr wcarr@hollandhart.com

#### October 28, 2004

#### **CERTIFIED MAIL-RETURN RECEIPT REQUESTED**

#### TO ALL AFFECTED INTEREST OWNERS

Re: Application of Marbob Energy Corporation for authorization to conduct waterflood operations in the Dodd Federal Unit Area through existing and future injection wells, Eddy County, New Mexico.

Ladies and Gentlemen:

This letter is to advise you that Marbob Energy Corporation has filed the enclosed application with the New Mexico Oil Conservation Division seeking authorization to conduct waterflood operations in its proposed Dodd Federal Unit Area through existing and future wells. The proposed unitized interval includes all formations from the top of the Seven Rivers formation to the base of the Glorieta Yeso (Paddock) formation, underlying 2400.00 acres, more or less, of Federal lands comprised of the following described acreage:

#### TOWNSHIP 17 SOUTH, RANGE 29 EAST, NMPM

Section 10:	E/2, E/2 W/2
Section 11:	All
Section 14:	All
Section 15:	E/2
Section 22:	SE/4, SE/4 SW/4, E/2 NE/4
	SW/4 NE/4

This application has been set for hearing before a Division Examiner on November 18, 2004. The hearing will be held in Porter Hall in the Oil Conservation Division's Santa Fe Offices located at 1220 South Saint Francis Drive, Santa Fe, New Mexico 87505. You are not required to attend this hearing, but as an owner of an interest that may be affected by this application, you may appear and present testimony. Failure to appear at that time and become a party of record will preclude you from challenging the matter at a later date.

Parties appearing in cases are required by Division Rule 1208.B to file a Pre-hearing Statement three days in advance of a scheduled hearing. This statement must be filed at the Division's Santa Fe office at the above specified address and should include: the names of the parties and their attorneys; a concise statement of the case; the names of all

Phone [505] 988-4421 Fax [505] 983-6043 www.hollandhart.com

110 North Guadalupe Suite 1 Santa Fe, NM 87501 Mailing Address P.O. Box 2208 Santa Fe, NM 87504-2208

Aspen Billings Boise Boulder Cheyenne Colorado Springs Denver Denver Tech Center Jackson Hole Salt Lake City Santa Fe Washington, D.C. 🔅



October 28, 2004 Page 2



witnesses the party will call to testify at the hearing; the approximate time the party will need to present its case; and identification of any procedural matters that are to be resolved prior to the hearing.

Ve truly yours,

William F. Carr ATTORNEY FOR MARBOB ENERGY CORPORATION

cc: Mr. Raye Miller Marbob Energy Corporation HOLLAND&HART

)

William F. Carr wcarr@hollandhart.com

#### October 28, 2004

#### **CERTIFIED MAIL-RETURN RECEIPT REQUESTED**

#### TO ALL AFFECTED INTEREST OWNERS

Re: Application of Marbob Energy Corporation for contraction of the East Empire-Yeso Pool, and extension of the horizontal boundaries and the vertical limits in a portion of the Grayburg-Jackson (Seven Rivers-Queen-Grayburg-San Andres) Pool, Eddy County, New Mexico.

### Ladies and Gentlemen:

This letter is to advise you that Marbob Energy Corporation has filed the enclosed application with the New Mexico Oil Conservation Division seeking an order (i) contracting the boundaries of the East Empire-Yeso Pool to exclude the SW/4 and SE/4 SW/4 of Section 22, Township 17 South, Range 29 East, NMPM; (ii) extending the boundaries of the Grayburg-Jackson (Seven Rivers-Queen-Grayburg-San Andres) Pool to include the NW/4 of Section 11, Township 17 South, Range 29 East, NMPM; and (iii) extending the vertical limits of the Grayburg-Jackson (Seven Rivers-Queen-Grayburg-Jackson (Seven Rivers-Queen-Grayburg-Jackson (Seven Rivers-Queen-Grayburg-Jackson (Seven Rivers-Queen-Grayburg-Jackson (Seven Rivers-Queen-Grayburg-San Andres) Pool to include the Glorieta Yeso (Paddock) formation in its proposed Dodd Federal Unit Area underlying 2400.00 acres, more or less, of Federal lands in the following acreage:

#### **TOWNSHIP 17 SOUTH, RANGE 29 EAST, NMPM**

Section 10:	E/2, E/2 W/2
Section 11:	All
Section 14:	All
Section 15:	E/2
Section 22:	SE/4, SE/4 SW/4, E/2 NE/4
	SW/4 NE/4

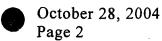
This application has been set for hearing before a Division Examiner on November 18, 2004. The hearing will be held in Porter Hall in the Oil Conservation Division's Santa Fe Offices located at 1220 South Saint Francis Drive, Santa Fe, New Mexico 87505. You are not required to attend this hearing, but as an owner of an interest that may be affected by this application, you may appear and present testimony. Failure to appear at

Holland & Hart LLP

Phone [505] 988-4421 Fax [505] 983-6043 www.hollandhart.com

110 North Guadalupe Suite 1 Santa Fe, NM 87501 Mailing Address P.O. Box 2208 Santa Fe, NM 87504-2208

Aspen Billings Boise Boulder Cheyenne Colorado Springs Denver Denver Tech Center Jackson Hole Salt Lake City Santa Fe Washington, D.C. 👃



# HOLLAND&HART

that time and become a party of record will preclude you from challenging the matter at a later date.

Parties appearing in cases are required by Division Rule 1208.B to file a Pre-hearing Statement three days in advance of a scheduled hearing. This statement must be filed at the Division's Santa Fe office at the above specified address and should include: the names of the parties and their attorneys; a concise statement of the case; the names of all witnesses the party will call to testify at the hearing; the approximate time the party will need to present its case; and identification of any procedural matters that are to be resolved prior to the hearing.

Very truly yours

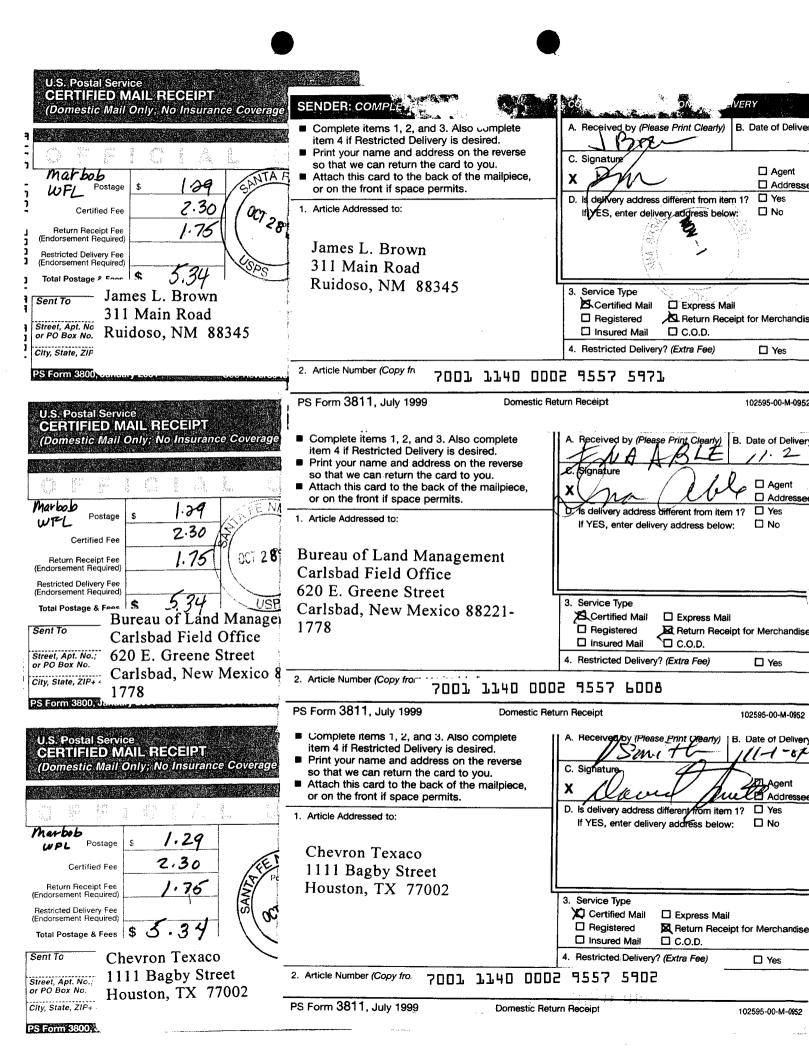
William F. Carr I ATTORNEY FOR MARBOB ENERGY CORPORATION

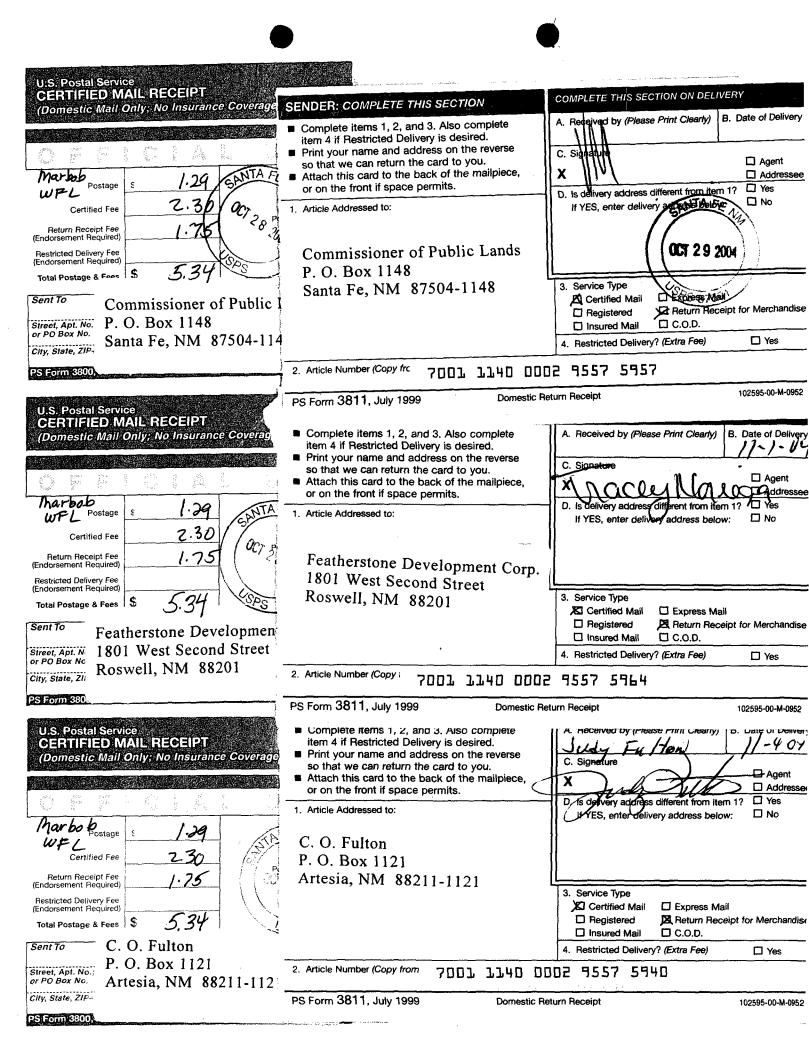
cc: Mr. Raye Miller Marbob Energy Corporation

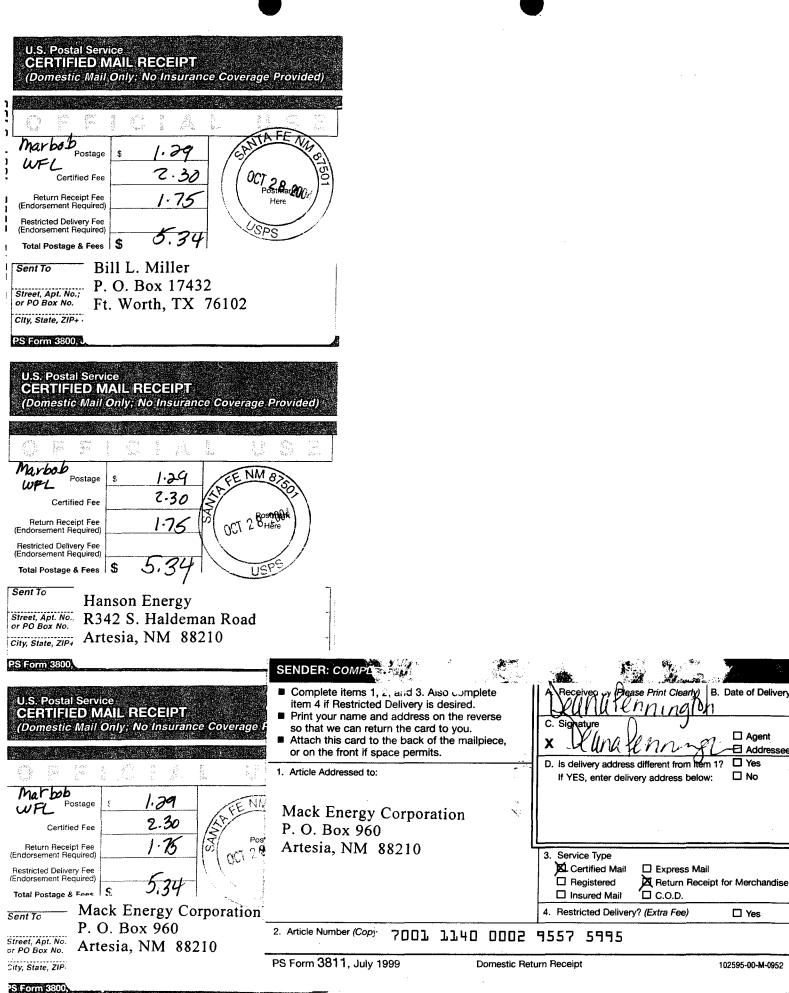
Dear :

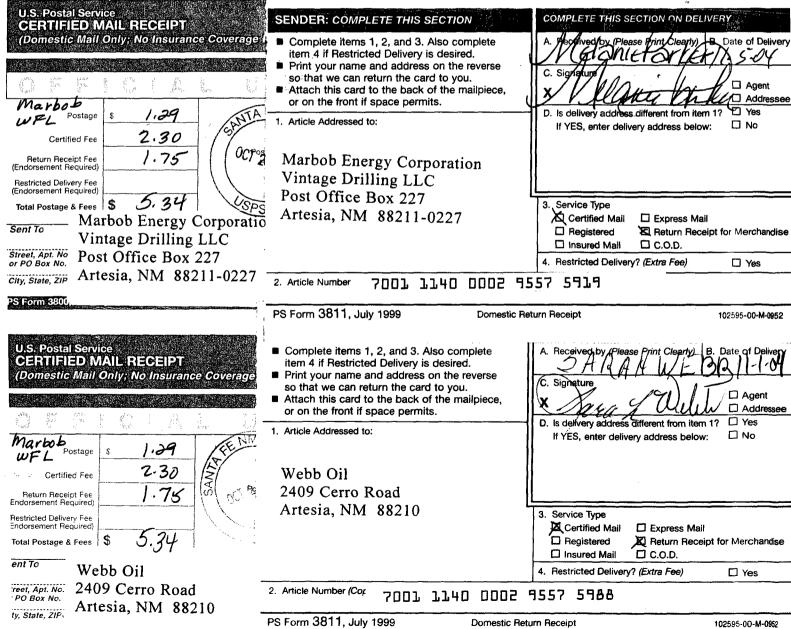
Very truly yours,

William F. Carr









Form 3800

Affidavit of Publication	Сор	
STATE OF NEW MEXICO		
County of Eddy:		
Gary D. Scott being	ng duly	
sworn,says: That he is the <b>Publisher</b> of	The	
Artesia Daily Press, a daily newspaper of general		
circulation, published in English at Artesia, said county		
and county and state, and that the here to attached		
Legal Notice		
was published in a regular and entire issue of the	said	
Artesia Daily Press,a daily newspaper duly qualified		
for that purpose within the meaning of Chapter 16	7 of	
the 1937 Session Laws of the state of New Mexic	o for	
1 consecutive weeks/days on the same		
day as follows:		
First Publication October 31 2004	<b>4</b>	
Second Publication		
Third Publication		
Fourth Publication		
Subscribed and sworn to before me this		
1st Day November 2004		
Barbare Am Boans Notary Public, Eddy County, New Mexic	:0	
My Commission expires September : 23, 24	007	

#### NOTICE OF PUBLICATION STATE OF NEW MEXICO **ENERGY, MINERALS** AND NATURAL RESOURCES DEPARTMENT **OIL CONSERVATION** DIVISION SANTA FE **NEW MEXICO** The State of New Mexico through its Oil Conservation Division hereby gives notice pursuant to law and the **Rules and Regulations of** the Division of the tollowing public hearing to be held at 8:15 A.M. on November 18, 2004, in the **Oil Conservation Division** Hearing Room at 1220 South St. Francis, Santa Fe, New Mexico, before an examiner duly appoint for the hearing. If you are an individual with a disability who is in need of a reader, amplifier, qulified sign language interpreter, or any other form of auxiliary aid or service to attend or participate in the hearing, please contact: Florene Davidson at 505-476-3458 or through the New Mexico Relay Network. 1-800-659-1779 by November 8, 2004. Public documents including the agenda and minutes, can be provided in various accessible forms. Please contact Florene Davidson if a summary or other type of accessible form is needed. STATE OF NEW **MEXICO TO:** All named parties and persons having any right, title, interest or claim in the following cases and notice to the public. (NOTE: All land descriptions herein refer to the New Mexico Principal Meridian whether or not so stated.)

CASE 13386: Application of Marbob **Energy Corporation for** contraction of the East

# LEGAL NOTICE

**Empire-Yeso Pool and** extension of the horizontal boundaries and the vertical limits of a portion of the Grayburg-Jackson y of Publicatic (Seven Riv-ers-Queen-Grayburg-Sa

> Andres) Pool, Eddy County, New Mexico. Applicant the in above-styled cause. seeks an order (i) contracting the boundaries of the East Empire-Yeso Pool to exclude the SW/4 and SE/4 SW/4 of Section 22, Township 17 South, Range 29 East, NMPM; (ii) Extending the boundaries of the Grayburg-Jackson (Seven Rivers-Queen-Grayburg-San Andres) Pool to include the NW/4 of Section 11, Township 17 South, Range 29 East, NMPM; and (iii) extending the vertical limits of the Grayburg-Jackson (Seven Rivers-Queen-Grayburg-San Andres) Pool to include the Glorieta-Yeso (Paddock) 'formation in its proposed Dodd Federal Unit Area 2400.00 underlying acres, more or less, of Federal lands in the following acreage:

TOWNSHIP 17 SOUTH. <u>29 EAST.</u> RANGE **NMPM** Section 10: 2 E/2 W/2 Section 11: All Section 14: All Section 15: E/2 Section 22: S Ē SE/4 SW/4, E/2 NE/4,

SW/4 NE/4 Said unit area is located approximately 3.3 miles West of Loco Hills, New Mexico. Given under the Seal of the State of New Mexico Oil Conservation **Commission at Santa** Fe, New Mexico on this 29th day of October 2004.

STATE OF NEW MEXICO **OIL CONSERVATION** DIVISION

Mark E. Fesmire. P.E., Director Published in the Artesia Daily Press, Artesia, N.M. October 31, 2004 Legal 18665

#### Affidavit of Publication 18666 NO.

STATE OF NEW MEXICO

County of Eddy:

Gary D. Scott		being duly
sworn,says: That he is the	Publisher	of The

Artesia Daily Press, a daily newspaper of general circulation, published in English at Artesia, said county and county and state, and that the here to attached

Legal Notice

31

ca

2004

was published in a regular and entire issue of the said Artesia Daily Press, a daily newspaper duly qualified for that purpose within the meaning of Chapter 167 of the 1937 Session Laws of the state of New Mexico for

1 consecutive weeks/days on the same

October

day as follows:

First	Publication	
First	Publication	

Second Publication

Third Publication

Fourth Publication

Subscribed and sworn to before me this

12

Day 2004 November 151 Notary Public, Eddy County, New Mexico My Commission expires September : 23, 2007 Copy of Publica

LEGAL NOTICE 505-476-3458 or through the New Mexico Relay N e t w o r k 1-800-659-1779 by No-vember 8, 2004. Public documents including the agenda and minutes, can be provided in various accessible forms. Please contact Florene Davidson if a summary or other type of accessi-ble form is needed. STATE OF NEW MEXICO TO: MEXICO TO: All named parties and persons having any right, title, interest or claim in the following cases and notice to the public.

and notice to the public: (NOTE: All land de-scriptions herein refer to the New Mexico Principal Meridian whether or not Meridian whether or not So stated.) CASE 13385: Application of Marbob Energy Corporation for authorization to con-duct waterflood opera-tions in the Dodd Fed-eral Unit Area through existing and future in-jection wells; Eddy County, New Mexico. Applicant in the above-styled cause, seeks an order authorpopulcant in the above-styled cause, seeks an order author-izing water(tood opera-tions in its proposed Dodd Federal Unit Area underlying 2400.00 acres, more or less, of Federal tands in the tol-lowing acreage: TOWNSHIP 17 SOUTH, RANGE 29 EAST, NMPM Section 10: E ( 2

2 Ē/2 W/2 Section 11: All Section 14: All

Section 15: E/2 Section 22.

š F SE/4 SW/4, E/2 NE/4, SW/4 NE/4

Said unit area is located approximately 3.3 miles West of Loco Hills, New Mexico.

Mexico. Given under the Seal of the State of New Mexi-co Oil Conservation Commission at Santa Fe, New Mexico on this 29th day of October 2004. STATE DE NEW

STATE OF NEW MEXICO OIL CONSERVATION

Division Division Mark E. Feamire, P.E., Director Published in the Artesia Daily Press, Artesia, N.M. October 31, 2004. Legal 18666

NOTICE OF PUBLICATION STATE OF NEW MEXICO ENERGY, MINERALS AND NATURAL RESOURCES DEPARTMENT OIL CONSERVATION DIVISION SANTA FE, NEW MEXI-CO The State of New Mexico through its Oil Conservation Division hereby gives notice, pur-suant to law and the Rules and Regulations of the Division of the follow-ing public hearing to be held at 515 A.M. on No-vember 18, 2004, in the Oil Conservation Division Hearing Room at 1220 South St. Francis, Santa Fe, New Mexico, before an examiner duly appoint for the hearing. If you are an individual with a disability who is in need of a reader, amplifier, quilified sign language in-terpreter, or lany other form of auxiliary aid or service to attend or par-ticipate in the hearing, please contact: Florene Davidson