# STATE OF NEW MEXICO DEPARTMENT OF ENERGY, MINERALS AND NATURAL RESOURCES OIL CONSERVATION DIVISION

# APPLICATION OF YATES PETROLEUM CORPORATION FOR COMPULSORY POOLING, EDDY COUNTY, NEW MEXICO.

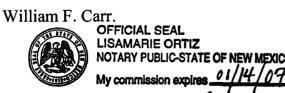
**CASE NO. 13398** 

## **AFFIDAVIT**

STATE OF NEW MEXICO ) ) ss. COUNTY OF SANTA FE )

William F. Carr, attorney in fact and authorized representative of Yates Petroleum Corporation, the Applicant herein, being first duly sworn, upon oath, states that notice of the above-referenced Application was mailed to the interested parties shown on Exhibit "A" attached hereto in accordance with Oil Conservation Division Rules, and that true and correct copies of the notice letter and proof of notice are attached hereto.

SUBSCRIBED AND SWORN to before me this 29 day of Dember 2004 by



Notary

My Commission Expires:

3193566\_1.DOC

BEFORE THE OIL CONSERVATION DIVISION Santa Fe, New Mexico Case No. <u>13398</u> Exhibit No. 6 Submitted by: <u>Yates Petroleum Company</u> Hearing Date: January 6, 2005

#### Affidavit of Publication Copy of Publication: 18715 NO. STATE OF NEW MEXICO County of Eddy: LEGAL NOTICE LEGAL NOTICE LEGAL NOTICE Davidson the surface through the at Gary D. Scott being d base of the Morrow for-NOTICE OF St. 20 505-476-3458 or through mation in the following PUBLICATION reache New Mexico Relay sworn, says: That he is the Publisher described acreage in of Thi STATE OF NEW Network MEXICO 1-800-659-1779 by De-Section 17, Township 25 cember 27, 2004. Public ENERGY, MINERALS South, Range 26 East, Artesia Daily Press, a daily newspaper of general AND NATURAL documents including the NMPM: N/2 to form a **RESOURCES DEPART**agenda and minutes, can standard 320-acre spacbe provided in various MENT ing and proration unit for circulation, published in English at Artesia, said count **OIL CONSERVATION** all formations developed accessible forms. Please contact Florene DIVISION on a 320-acre spacing Davidson if a summary within that vertical extent SANTA FE and county and state, and that the here to attached which includes but is not or other type of accessi-**NEW MEXICO** necessarily limited to the The State of New ble form is needed. Legal Notice Mexico through its Oil STATE OF NEW Chosa Draw-Morrow Gas **MEXICO TO:** Pool, Undesignated Conservation Division Sage Draw-Atoka Gas was published in a regular and entire issue of the said hereby gives notice pur-All named parties and persons Pool and the Undesig-Rules and Regulations of having any right, title, nated Sage the Division of the followinterest Draw-Wolfcamp Pool; Artesia Daily Press, a daily newspaper duly gualified ing public hearing to be or claim in the follow-NE/4 to form a standard for that purpose within the meaning of Chapter 167 of January 6, 2005, in the ing cases spacing and proration and notice to the unit for all formations depublic. (NOTE: All land de-**Oil Conservation Division** veloped on 160-acre the 1937 Session Laws of the state of New Mexico fol South St. Francis, Santa spacing within that vertiscriptions herein refer to cal extent; and NW/4 Fe, New Mexico, before the New Mexico Principal NE/4 to form a standard an examiner duly appoint Meridian whether or not spacing and proration 1 consecutive weeks/days on the same for the hearing. If you so stated.) unit for all formations deare an individual with a CASE 13398: veloped on 40-acre spacday as follows: **Application of Yates** ing within that vertical exdisability who is in need Petroleum Corporation of a reader, amplifier, tent. Said units are to be for Compulsory Pooldedicated to its Guitar qulified sign language in-**First Publication** December 21 2004 terpreter, or any other ing, Eddy County, New "BFL" Com Well No. 1 to be drilled 990 feet from Mexico. Applicant in the form of auxiliary aid or service to attend or parabove-styled cause the North line and 1980 Second Publication feet from the East line of seeks an order pooling ticipate in the hearing, please contact: Florene all mineral interests from said Section 17 to an ap-Third Publication LEGAL NOTICE depth proximate of Fourth Publication 12.000 feet. Also to be considered will be the cost of drilling and completing said well and the allocation of the cost thereof as well as actual operating costs and charges for supervision, Subscribed and sworn to before me this designation of Yates Petroleum Corporation as 21 Day 2004 December operator of the well and a 200% charge for risk involved in drilling said STATE OF NEW well. Said area is lo-MEXICO Notary Public, Eddy County, New Mexico **OIL CONSERVATION** cated approximately 14.5 miles southwest of Carls-DIVISION

My Commission expires

September : 23, 2007

bad, New Mexico. Given under the Seal of the State of New Mexico Oil Conservation **Commission at Santa** Fe. New Mexico on this 17th day of December 2004.

Mark E. Fesmire, P.E. Director

Published in the Artesia Daily Press, Artesia. December N.M. 21 2004.

Legal 18715

## Exhibit A

## Application of Yates Petroleum Corporation for compulsory pooling Eddy County, New Mexico

### (Guitar BFL Com #1)

Section 17:Unit Letter B Township 25 South, Range 25 East, NMPM Eddy County, New Mexico

- 1. James Kelly Polk 12 August Abilene, TX 79606
- 2. Marilyn Guitar Galusha Trust Marilyn Guitar Galusha, Trustee P O Box 1438 Abilene, TX 79604
- 3. Pressley H. Guitar P O Box 5383 Abilene, TX 79608
- 4. Brett Guitar Witherspoon P O Box 100635 Fort Worth, TX 76185
- 5. Whitten Guitar Witherspoon 4508 Tall Meadow Lane Forth Worth, TX 76133
- 6. Wende Witherspoon Morgan 1720 Southwicke Flower Mount, TX 75022
- John Guitar Witherspoon, Jr. Lemonwood Drive Forth Worth, TX 76133-7012
- Jeri Alexander Lott
   9102 Vicksburg Ave. #17
   Lubbock, TX 79424
- 9. James M. Alexander P O Box 58 Abilene, TX 79604
- 10. Martha Jane Rhodes P O Box 58 Abilene, TX 79604

CASE 13398:

Application of Yates petroleum corporation for compulsory pooling, Eddy County, New Mexico. Applicant in the above-styled cause seeks an order pooling all mineral interests from the surface through the base of the Morrow formation in the following described acreage in Section 17, Township 25 South, Range 26 East, NMPM: N/2 to form a standard 320-acre spacing and proration unit for all formations developed on a 320-acre spacing within that vertical extent which includes but is not necessarily limited to the Chosa Draw-Morrow Gas Pool, Undesignated Sage Draw-atoka Gas Pool and the Undesignated Sage Draw-Wolfcamp Pool; NE/4 to form a standard spacing and proration unit for all formations developed on 160-acre spacing within that vertical extent; and NW/4 NE/4 to form a standard spacing and proration unit for all formations developed on 40-acre spacing within that vertical extent. Said units are to be dedicated to its Guitar "BFL" Com Well No. 1 to be drilled 990 feet from the North line and 1980 feet from the East line of said Section 17 to an approximate depth of 12,000 feet. Also to be considered will be the cost of drilling and completing said well and the allocation of the cost thereof as well as actual operating costs and charges for supervision, designation of Yates Petroleum Corporation as operator of the well and a 200% charge for risk involved in drilling said Said area is located approximately 14.5 miles southwest of well. Carlsbad, New Mexico.

HOLLAND&HART

William F. Carr wcarr@hollandhart.com

December 16, 2004

## **CERTIFIED MAIL – RETURN RECEIPT REQUESTED**

#### **TO: ALL AFFECTED PARTIES**

Re: Application of Yates Petroleum Corporation for compulsory pooling, Eddy County, New Mexico.

#### Ladies and Gentlemen:

This letter is to advise you that Yates Petroleum Corporation has filed the enclosed application with the New Mexico Oil Conservation Division seeking an order pooling all mineral interests from the surface to the base of the Morrow formation in the following described acreage in irregular Section 17, Township 25 South, Range 26 East, NMPM: the N/2 to form a standard 320-acre spacing and proration unit for all formations developed on a 320-acre spacing within that vertical extent which includes but is not necessarily limited to the Chosa Draw-Morrow Gas Pool; the NE/4 to form a standard spacing and proration unit for all formations developed on 160-acre spacing within that vertical extent; and the NW/4 NE/4 to form a standard spacing and proration unit for all formations developed on 40-acre spacing within that vertical extent. Said units are to be dedicated to Yates Guitar "BFL" Com Well No. 1 to be drilled 990 feet from the North line and 1980 feet from the East line of said Section 17 to a depth sufficient to test all formations from the surface through the base of the Morrow formation.

This application has been set for hearing before a Division Examiner on January 6, 2005. The hearing will be held in Porter Hall in the Oil Conservation Division's Santa Fe Offices located at 1220 South Saint Francis Drive, Santa Fe, New Mexico 87505. You are not required to attend this hearing, but as an owner of an interest that may be affected by this application, you may appear and present testimony. Failure to appear at that time and become a party of record will preclude you from challenging the matter at a later date.

Parties appearing in cases are required by Division Rule 1208.B to file a Pre-hearing Statement three days in advance of a scheduled hearing. This statement must be filed at the Division's Santa Fe office lat the above specified address and should include: the names of the parties and their attorneys; a concise statement of the case; the names of all witnesses the party will call to testify at the hearing; the approximate time the party will need to present its case; and identification of any procedural matters that are to be resolved prior to the hearing.

ATTORNEY FOR YATES CORPORATION

PETROLEUM

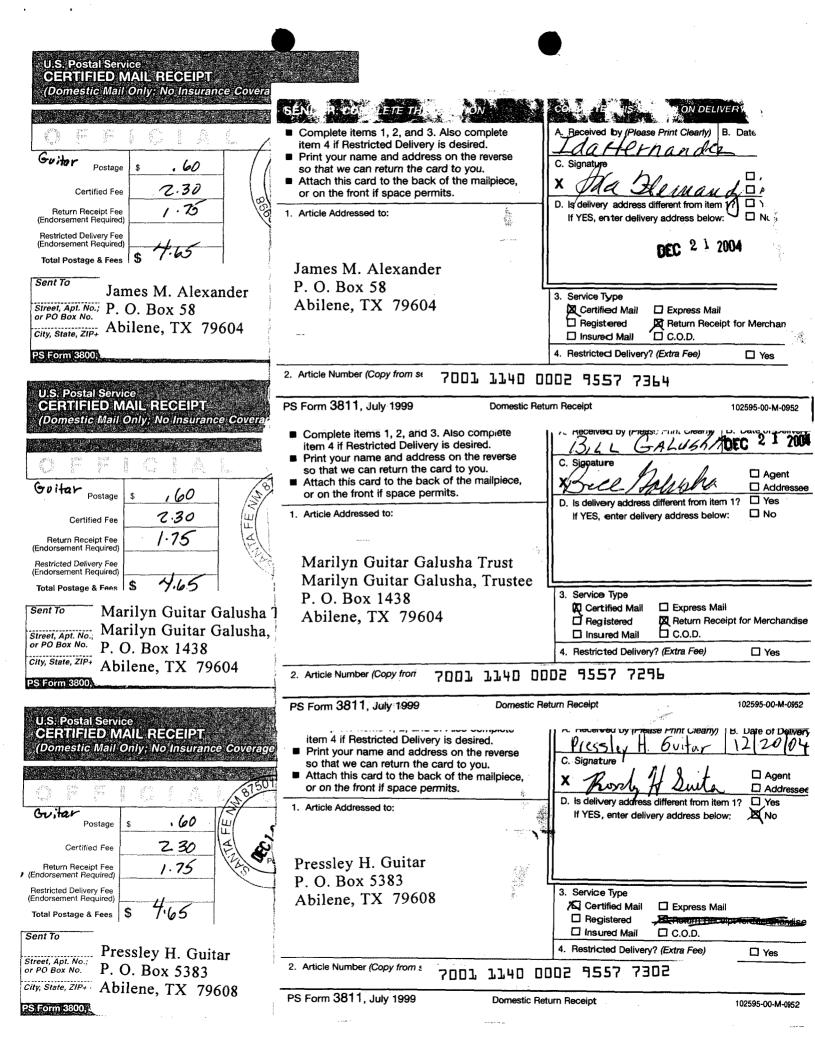
cc: Susan Vierra Yates Petroleum Corporation

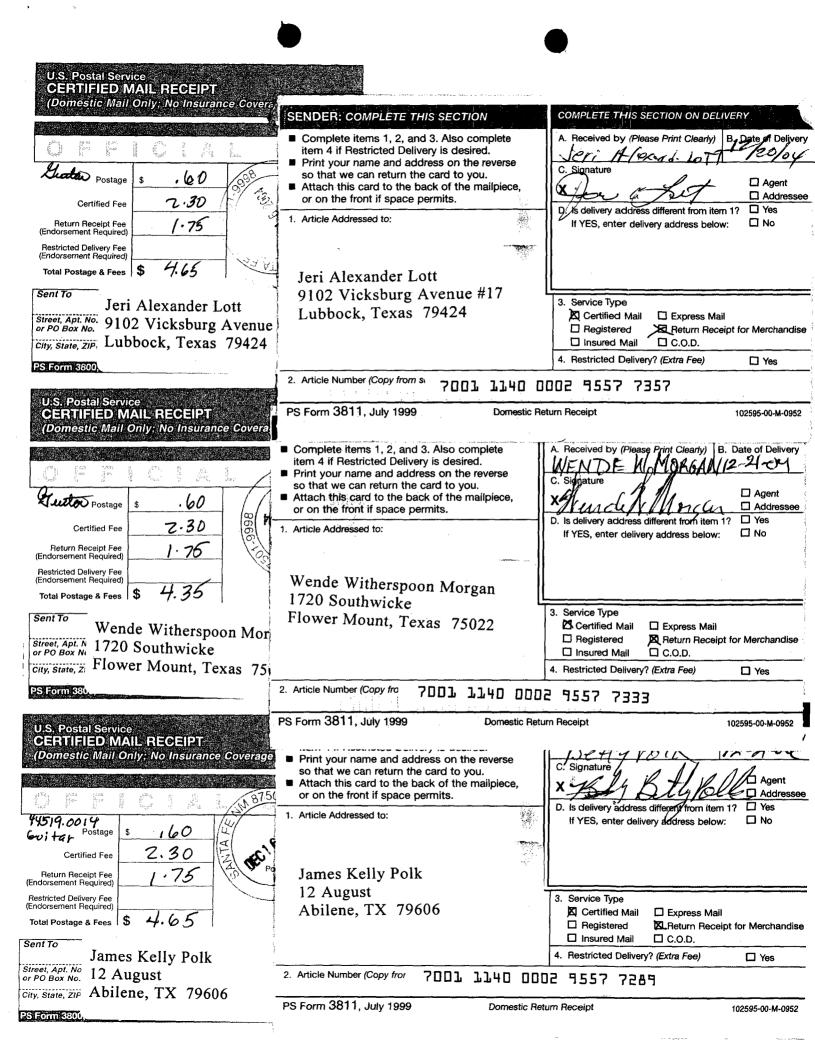
Holland & Hart up

Phone [505] 988-4421 Fax [505] 983-6043 www.hollandhart.com

110 North Guadalupe Suite 1 Santa Fe, NM 87501 (Arding Address P.O. Box 2208 Santa Fe, NM 87504-2208

🔹 💷 Billinger Boise Boulder Chevenne Colorado Springs Denver Denver Tech Center Jackson Hole Salt Lake City Santa Fe Washington, D.C. 🔅





U.S. Postal Service CERTIFIED MAIL RECEIPT (Domestic Mail Only: No Insurance Coverage) Sustan Postage Certified Fee Return Receipt Fee (Endorsement Required) Restricted Delivery Fee	Lind 3. Also complete Delivery is desired. Linume and address on the reverse that we can return the card to you. ttach this card to the back of the mailpiece, or on the front if space permits. Article Addressed to:	A. he served by (Please Print Clearly) B. Date of Delivery <u>JACHUMAUM</u> C. Signature X. <u>JAC</u> D. Is delivery address different from K. If YES, enter delivery address beicw: No
Total Postage & Fees \$ 7.65 Sent To Martha Jane Rhodes Street, Apt. No.; P. O. Box 58 or PO Box No. City, State, ZIP+ Abilene, TX 79604	Martha Jane Rhodes P. O. Box 58 Abilene, TX 79604	3. Service Type         △ Certified Mail       □ Express Mail         □ Registered       △ Return Receipt for Merchandise         □ Insured Mail       □ C.O.D.         4. Restricted Delivery? (Extra Fee)       □ Yes
PS Form 3800 A U.S. Postal Service CERTIFIED MAIL RECEIPT (Domestic Mail Only: No Insurance Coverage P Guiltar Postage <u>5.60</u> Certified Fee <u>2.30</u> Return Receipt Fee <u>1.75</u>		
Restricted Delivery Fee Endorsement Required) Total Postage & Fees ent To Brett Guitar Witherspoon	P. O. Box 100635 Fort Worth, Texas 76185	3. Service Type         Service Type         Certified Mail       Express Mail         Registered       Return Receipt for Merchandise         Insured Mail       C.O.D.         4. Restricted Delivery? (Extra Fee)       Yes
reet, Apt. No.; PO Box No. Ty, State, ZIP+. Fort Worth, Texas 76185		DD2 9557 7319 turn Receipt 102595-00-M-0952

. .

. .

U.S. Postal Service CERTIFIED MAIL RECEIPT (Domestic Mail Only: No Insurance Coverage	Provided)	
Clustan Postage \$ .80		
(Endorsement Required)	lere	
Restricted Delivery Fee (Endorsement Required) Total Postage & Fees \$ 7.65		
Sent To John Guitar Witherspoon, Street, Apt. No.; or PO Box No. City, State, ZIP+ Fort Worth, Texas 76133		
PS Form 3800,	+	COMPLETE THIS SECTION ON DELIVERY
U.S. Postal Service CERTIFIED MAIL RECEIPT (Domestic Mail Only; No Insurance Coverag	<ul> <li>SENDER: COMPLETE THIS SECTION</li> <li>Complete items 1, 2, and 3. Also complete item 4 if Restricted Delivery is desired.</li> <li>Print your name and address on the reverse so that we can return the card to you.</li> <li>Attach this card to the back of the mailpiece, or on the front if space permits.</li> </ul>	A. Received by ( <i>Please Print Clearly</i> ) B. Date of Delivery A. Received by ( <i>Please Print Clearly</i> ) B. Date of Delivery C. Signature X M Agent D. Is delivery eddress different from item 1? Yes
$\begin{array}{c c} \hline & & & \\ \hline \hline \\ \hline \\$	1. Article Addressed to: Whitten Guitar Witherspoon	If YES, enter delivery address below:
Return Receipt Fee (Endorsement Required)     1.75     Pot (Endorsement Required)       Restricted Delivery Fee (Endorsement Required)     \$ 4.165       Total Postage & Fees     \$ 4.165	4508 Tall Meadow Lane Fort Worth, Texas 76133	3. Service Type Certified Mail Express Mail Registered Return Receipt for Merchandise Insured Mail C.O.D.
Sent To Whitten Guitar Witherspo		4. Restricted Delivery? (Extra Fee)
Street, Apt. No. 57 PO Box No. 311 Meadow Lane 311 Meadow Lane 311 Meadow Lane 311 Meadow Lane 311 Meadow Lane 311 Meadow Lane 311 Meadow Lane	2. Article Number (Copy frc 7001 1140 000	
Sity, State, ZIP, Fort Worth, Texas 76133	PS Form 3811, July 1999 Domestic Re	turn Receipt 102595-00-M-0952