

OCD CASE NOS. 14784 AND 14785

IPANM Petition to amend Title 19, Chapter 15, part 17 (The PIT Rule)

May 14 - 18, 2012

IPANM exhibit 12 Climatological Data Sheets

- Five (5) pages -

Temperature - Precipitation - Sunshine

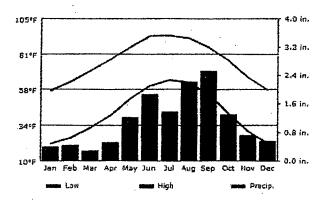
1	
2000	California
C COLOR	Florida
-	Georgia
-	Illinois
	Michigan
1	Massachusetts
1	New Jersey
	New York
Todas	North Carolina
1	Ohio
Ì	Pennsylvania
1	California Florida Georgia Illinois Michigan Massachusetts New Jersey New York North Carolina Ohio Pennsylvania Texas
ì	Other States

Climate - Artesia - New Mexico

remperature - Precipitation					E15	
	Jan	Feb	March	April	May	June
Average high in °F	56	62	70	78	86	93
Average low in °F	21	25	32	40	51	60
Av. precipitation - inch	0.39	0.43	0.28	0.51	1.22	1.85
	July	Aug	Sep	Oct	Nov	Dec
Average high in °F	94	92	85	77	65	57
Average low in of	64	62	54	42	30	22
Av. precipitation - inch	1.38	2.2	2.52	1.3	0.71	0.55

Free climate chart on your website

Artesia Climate Graph - New Mexico Climate Chart



\$799 Ireland Trip w/Air
Fly RT and stay 6 nights in Ireland for \$799.*

Totals and averages

Annual average high temperature	76.3 °F
Annual average low temperature	41.9 °F
Average temperature	59.1 °F
Average annual precipitation	13,4 in.

Map of Artesia

Santa Fe Plaza Hotel Only 6 Blocks to the Plaza Free Parking & Breakfast. Book Now! www.santafesageinn.com/

Santa Fe New Homes New Homes for Sale in NM Compare Plans, Photos & www.NewHomeSource.com...

Weather Great traction in difficult weather conditions. Find www.MichelinMan.com

You can afford college New Mexico Highlands University Great programs. Low tuition. www.nmhu.edu

Extended Stay Hotels Stay with comfort at the Clarlon! Stay 7 or more days & Get 25% off www.abghotel.com

🕲 U.S. Climate Data | Sh & SW | Tiempo | Meteo | Weer | World Climate | World Climate | World Weather

California Florida Georgia Illinois Michigan Massachusetts New Jersey **New York** North Carolina Ohio Pennsylvania

Texas

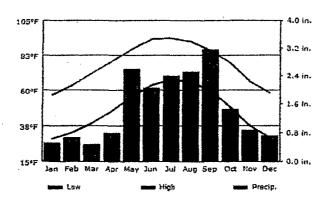
Other States

Climate - Hobbs - New Mexico

Temperature - Procipitation					£∤£	
	Jan	Feb	March	April	May	June
Average high in oF	57	63	71	78	86	93
Average low in °F	29	33	39	47	5 6	63
Av. precipitation - inch	0.51	0.67	0.47	0.79	2.6	2.05
	July	Aug	Sep	Oct	Nov	Dec
Average high in °F	94	91	85	77	65	58
Average low in bF	67	65	59	49	37	30
Av. precipitation - Inch	2.4	2.52	3.15	1.46	0.87	0.71

Free climate chart on your website

Hobbs Climate Graph - New Mexico Climate Chart



<u>1 Bedroom Apartments</u>
Search From Thousands of Apartment Listings. Find Your Dream Home Now! www.ForRent.

Totals and averages

Annual average high temperature	76.5 °F
Annual average low temperature	47.8 °F
Average temperature	62.2 °F
Average annual precipitation	18.2 in.

Map of Hobbs

Weather Great traction in difficult weather conditions. Find retailers www.MichelinMan.com

Free Online Advertising
See What \$75 of Google
Ads Can Do For Your
Business, Try It Nowl www.Google.com/AdWords

World's Best Retirement Free Report: The World's Top 10 Retirement Havens. Get it now. www.InternationalLiving.com

Oregon State University You'll Go Further At Oregon's Premier Research University! OregonState.edu

Apartments for Rent Search Thousands of Apts. for Free by Area, Price, Bedrooms, & More! www.ApartmentGuide.com

© U.S. Climate Data | Sh & SW | Tiempo | Meteo | Weer | World Climate | World Climate | World Weather

California

Florida

Georgia

Illinois

Michigan

Massachusetts

North Carolina

Pennsylvania

Other States

New Jersey

New York

Ohio

Texas

Temperature - Precipitation - Sunshine

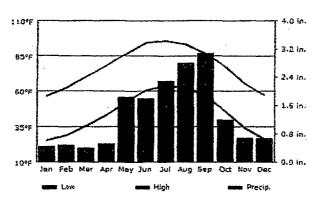
Climate - Maljamar - New Mexico

Temperature - Precipitation CIE April Jan Feb March May June Average high in of 56 62 70 78 86 Average low in °F 25 29 35 43 52 60 Av. precipitation - inch 0.43 0.47 0.39 0.51 1.81 1.77 July Sep Oct Dec Aug Nov Average high in °F 96 93 87 77 65 57 Average low in of 64 63 56 46 34 26 Av. precipitation - inch 2.28 2.8 3.07 1.18 0.67 0.67

Free climate chart on your website

0

Maljamar Climate Graph - New Mexico Climate Chart



Discover Google+

Hanging out with Your Friends has Never been so Easy. Join Google+!

AdChoices D

Totals and averages

Annual average high temperature	76.7 °F
Annual average low temperature	44.4 °F
Average temperature	60.6 °F
Average annual precipitation	16.1 in,

Map of Maliamar

AdChoices 🕽

Weather
Great traction in difficult weather conditions. Find retailers.
www.MichelinMan.com

Thermohygrometers
Measures Humidity,
Temperature Dew Point &
Wet Bulb Temperature.
www.dwyer-inst.com

Local Weather Forecast Get Extended Forecasts, Radar Maps & More -Download WeatherBlinkt www.WestherBlink.com

The Best Places to Retire World's Best Locations to Retire in Style Today. Free Report. www.internationalLiving.com

\$799 Ireland Trip W/Air Fly RT and stay 6 nights in Ireland for \$799.*

www.travelzoo.com

@ U.S. Climate Data | Sh & SW | Tiempo | Meteo | Weer | World Climate | World Climate | World Weather

Temperature - Precipitation - Sunshine

Climate - Roswell - New Mexico

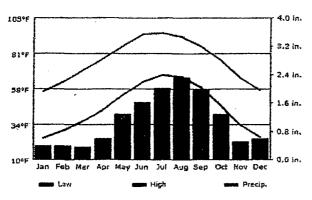
California Fiorida Georgia Illinois Michigan Massachusetts New Jersey **New York** North Carolina Ohio Pennsylvania

Other States

Temperature - Precipitation					212	
	Jan	Feb	March	April	May	June
Average high in °F	56	62	70	78	86	94
Average low in °F	24	29	36	43	53	62
Av. precipitation - inch	0.39	0.39	0.35	0.59	1.3	1.61
	July	Aug	Sep	Oct	Nov	Dec
Average high in °F	95	92	86	76	65	56
Average low in °F	67	65	58	46	33	25
Av. precipitation - inch	2.01	2.32	1.97	1.3	0.51	0.59

Free climate chart on your website

Roswell Climate Graph - New Mexico Climate Chart



Rainfall Michelin all weather tires. Great performance in all road conditions. www.MichelinMen.com

Totals and averages

Annual average high temperature	76.3 °F
Annual average low temperature	45.3 °F
Average temperature	60.8 °F
Average annual precipitation	13.4 in.

Map of Roswell

AdChoices D

What is Quantum

Jumping? Discover Why Thousands of People are "Jumping" to Change Their Life www.QuantumJump:ng.com

Free Online

Advertising See What: \$75 of Google Ads Can Do For Your Business. Try It New! www.Google.com/AdWords

Terrifying Brain Secret You must see this

terrifying brain secret before it's too late... www.Lurniday.com

\$799 Ireland Trip

w/Air
Fly RT and stay 6 nights in
Ireland for \$799.*
www.travelzoo.com

Freeze Protection Stat

Low Umit Temperature Switch Protects Coils from Freezing www.dwyer-inst.com

© U.S. Climate Data | Sh & SW | Tiempo | Meteo | Weer | World Climate | World Climate | World Weather

Temperature - Precipitation - Sunshine

ł.	
State of the last	California
The same	Florida
SOUTH S	Georgia
district receives secures predicts	Illinois
	Michigan
	Massachusetts
	New Jersey
THE PERSON	New York
	North Carolina

Pennsylvania

Texas

Ohio

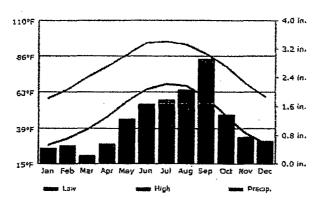
Other States

Climate - Carlsbad - New Mexico

Temperature - Precipitation					SIE	
	Jan	Feb	March	April	May	June
Average high in "F	58	64	72	79	87	95
Average low in °F	28	32	38	46	56	64
Av. precipitation - inch	0.43	0.51	0.24	0.55	1.26	1.65
	July	Aug	Sep	Oct	Nov	Dec
Average high in °F	96	94	88	79	68	59
Average low in °F	68	66	59	47	35	29
Av. precipitation - inch	1.77	2.05	2.91	1.38	0.75	0.63

Free climate chart on your website

Carlsbad Climate Graph - New Mexico Climate Chart



Weather
Great traction in difficult weather conditions. Find retailers. www.MichelinMan.com

Totals and averages

Annual average high temperature	78.2 °F
Annual average low temperature	47.2 °F
Average temperature	62.7 °F
Average annual precipitation	14.1 in.

Map of Carlsbad

Local Weather

Forecast
Get Extended Forecasts, Radar Maps & More -Download WeatherBlinkt www.WeatherBlink.com

World's Best Climates Worlds best places to live & visit. Free Best Climate Report & Bonus. www.InternationalLiving.com

\$799 Ireland Trip

W/Air Fly RT and stay 6 nights in Ireland for \$799.* www.travelzoo.com

Extended Stay Hotels Stay with comfort at the Clarion! Stay 7 or more days & Get 25% off www.abdhotel.com

Northern NM Land &

Homes Classic Adobe and Northern IM Homes Irrigated, Riverfront, and Mtn Land www.JarredConley.com

© U.S. Climate Data | Sh & SW | Tiempo | Meteo | Weer | World Climate | World Climate | World Weather