

P.O. Box 2267, Midland, Texas 79702 Phone: (432) 686-3600 Fax: (432) 686-3773

February 2, 2015

Bureau of Land Management Carlsbad Field Office 620 E. Greene St. Carlsbad, New Mexico 88220-6292

State of New Mexico
Oil Conservation Division
1220 South St. Francis Drive
Santa Fe, New Mexico 87504

Re:

East Corbin Federal Delaware Unit

Serial No. NMNM 91067X 2015 Plan of Development Lea County, New Mexico

EOG Resources, Inc. Contract K0080195

205 階級 - 2 アジラ

R:10317 C:11207

Gentlemen:

EOG Resources, Inc. (EOG), as Unit Operator of the East Corbin Federal Delaware Unit (ECDU), hereby submits for your approval, our 2015 Plan of Development.

Items included are as follows: Planned 2015 operations; previous year operations; current status of all wells within the unit; production graphs for each productive reservoir. Also attached is a current map, showing respectively the units: structural and geologic interpretations; participating area boundaries; wells, flow-lines, and roads.

It is understood that approval of this plan does not approve the work covered by the plan. Individual approval is still required for such items as APDs/ROWs/etc.

Any modifications or additions to this Plan of Development will be filed as supplements to the plan.

Sincerely,

D. H. McCright Land Specialist

2015 Planned Operations:

Drilling -

At this time, EOG does not plan any new drill wells in the ECDU.

Completions -

At this time, EOG does not plan any new drill wells in the ECDU.

Plug Back -

At this time, EOG does not plan any plug backs in the ECDU.

Conversion -

At this time, EOG does not plan any conversions in the ECDU.

Abandonment -

None

Other surface disturbing operations -

None

Previous Year Operations (2014):

Drilling -

EOG did not drill any new wells in the ECDU in 2014.

Completions -

EOG did not complete any wells in the ECDU in 2014.

Plug Back -

EOG did not plug back any wells in the ECDU in 2014.

Conversion -

EOG did not complete any conversions in the ECDU in 2014.

Abandonment -

None

Other surface disturbing operations -

None .

Status of all Wells within the Unit:

WELL NAME & NUMBER	API NUMBER	COMP DATE	ZONE	STATUS	
EDCU #1	3002530622	10-07-89	Delaware	wiw	
EDCU #2	3002530499	01-13-89	Delaware	Producing	
EDCU #3	3002530949	10-18-90	Delaware	wiw	
EDCU #5	3002531253	06-24-91	Delaware	Producing	
EDCU #6	3002530736	01-05-90	Delaware	wiw	
EDCU#7	3002530758	01-12-90	Delaware	Producing	
EDCU #8	3002530973	09-17-90	Delaware	Producing	
EDCU #9	3002532915	07-21-95	Delaware	wiw	

Production Graphs:

See Attachments

Map of structural and geologic interpretations, participating area boundaries, wells, flow-lines, and roads:

See Attachments

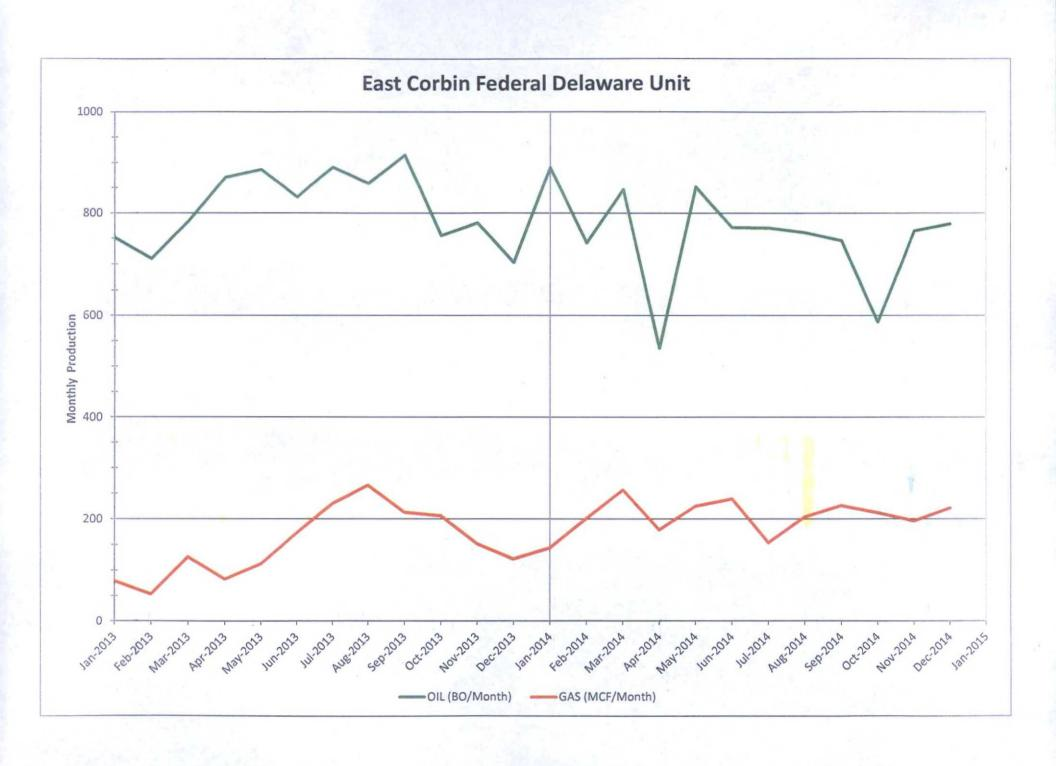
EOG Resources, Inc. believes that all current East Corbin Federal Delaware Unit obligations have been satisfied.

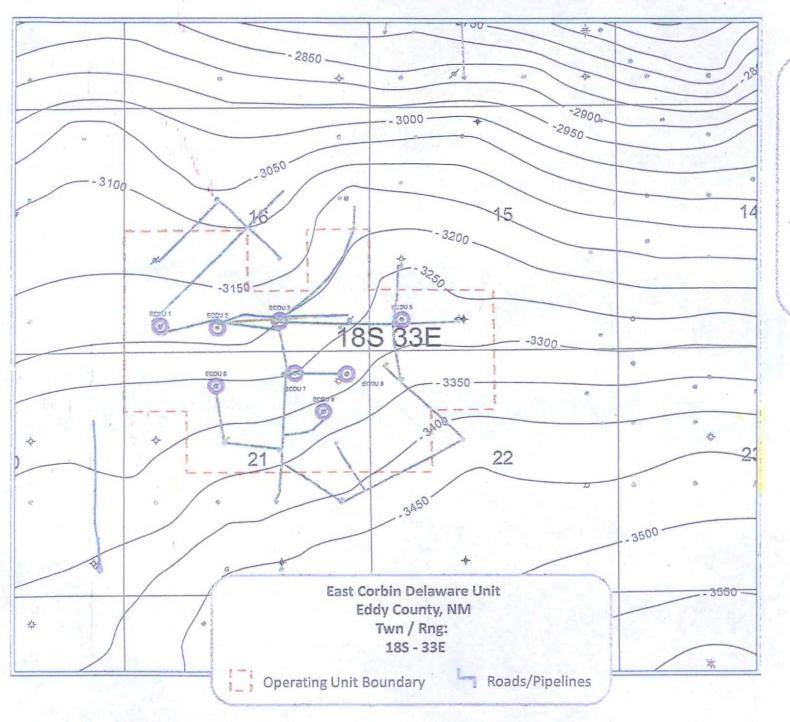
In accordance with Section 11 of the East Corbin Federal Delaware Unit Agreement, please signify your approval of the 2015 Plan of Development by executing in the signature block below. Please return one approved copy to EOG Resources, Inc. at the letterhead address.

Should you have any questions or comments in this regard, please contact me at 432-686-3741.

Bureau of Land Management	Date	
	•	
New Mexico Oil Conservation Division	Date	

The foregoing approvals are for the 2015 Plan of Development for the East Corbin Federal Delaware Unit, Lea County, New Mexico.





East Corbin
Delaware Unit
Lea County, NM
Twn / Rng:
18S-33E

Structure on Top of Bone Spring Lime Contour Interval 50 feet



Operating Unit Boundary



RECEIVED OCD

7015 MAR -2 P 3: 15

P.O. Box 2267, Midland, Texas 79702 Phone: (432) 686-3600 Fax: (432) 686-3773

February 2, 2015

Bureau of Land Management Carlsbad Field Office 620 E. Greene St. Carlsbad, New Mexico 88220-6292

State of New Mexico
Oil Conservation Division
1220 South St. Francis Drive
Santa Fe, New Mexico 87504

Re:

Corbin Federal Delaware Unit
Serial No. NMNM 100723X
2015 Plan of Development
Lea County, New Mexico

EOG Resources, Inc. Contract K0080046-C

Gentlemen:

EOG Resources, Inc. (EOG), as Unit Operator of the Corbin Federal Delaware Unit (CDU), hereby submits for your approval, our 2015 Plan of Development.

Items included are as follows: Planned 2015 operations; previous year operations; current status of all wells within the unit; production graphs for each productive reservoir. Also attached is a current map, showing respectively the units: structural and geologic interpretations; participating area boundaries; wells, flow-lines, and roads.

It is understood that approval of this plan does not approve the work covered by the plan. Individual approval is still required for such items as APDs/ROWs/etc.

Any modifications or additions to this Plan of Development will be filed as supplements to the plan.

Sincerely,

D. H. McCright Land Specialist

2015 Planned Operations:

Drilling -

At this time, EOG does not plan any new drill wells in the CDU.

Completions -

At this time, EOG does not plan any new drill wells in the CDU.

Plug Back -

At this time, EOG does not plan any plug backs in the CDU.

Conversion -

At this time, EOG does not plan any conversions in the CDU.

Abandonment -

None

Other surface disturbing operations -

None

Previous Year Operations (2014):

Drilling -

EOG did not drill any new wells in the CDU in 2014.

Completions -

EOG did not complete any wells in the CDU in 2014.

Plug Back -

EOG did not plug back any wells in the CDU in 2014.

Conversion -

EOG did not complete any conversions in the CDU in 2014.

Abandonment -

None

Other surface disturbing operations -

None

Status of all Wells within the Unit:

WELL NAME & NUMBER	API NUMBER	COMP DATE	ZONE	- STATUS
CDU #2	3002525309	09-13-1976	Delaware	Producing
CDU #17	3002530727	12-20-1989	Delaware	Producing
CDU #22	3002530860	05-09-1990	Delaware	Producing
CDU #24	3002530889	05-21-1990	Delaware	Producing

Production Graphs:

See Attachments

Map of structural and geologic interpretations, participating area boundaries, wells, flow-lines, and roads:

See Attachments

The working interest owners have been provided a copy of this 2015 Plan of Development. EOG Resources, Inc. and the working interest owners believe that all current Corbin Federal Delaware Unit obligations have been satisfied.

In accordance with Section 11 of the Corbin Federal Delaware Unit Agreement, please signify your approval of the 2015 Plan of Development by executing in the signature block below. Please return one approved copy to EOG Resources, Inc. at the letterhead address.

Should you have any questions or comments in this regard, please contact me at 432-686-3741.

Bureau of Land Management	Date	
New Mexico Oil Conservation Division	Date	

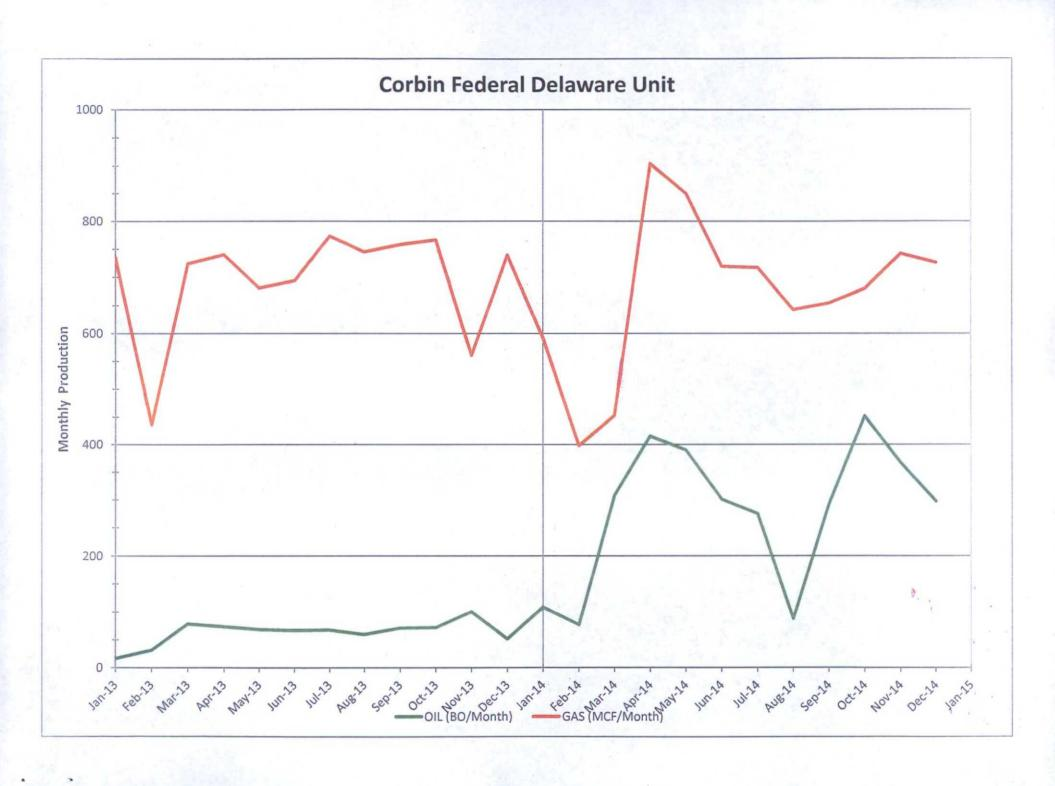
The foregoing approvals are for the 2015 Plan of Development for the Corbin Federal Delaware Unit, Lea County, New Mexico.

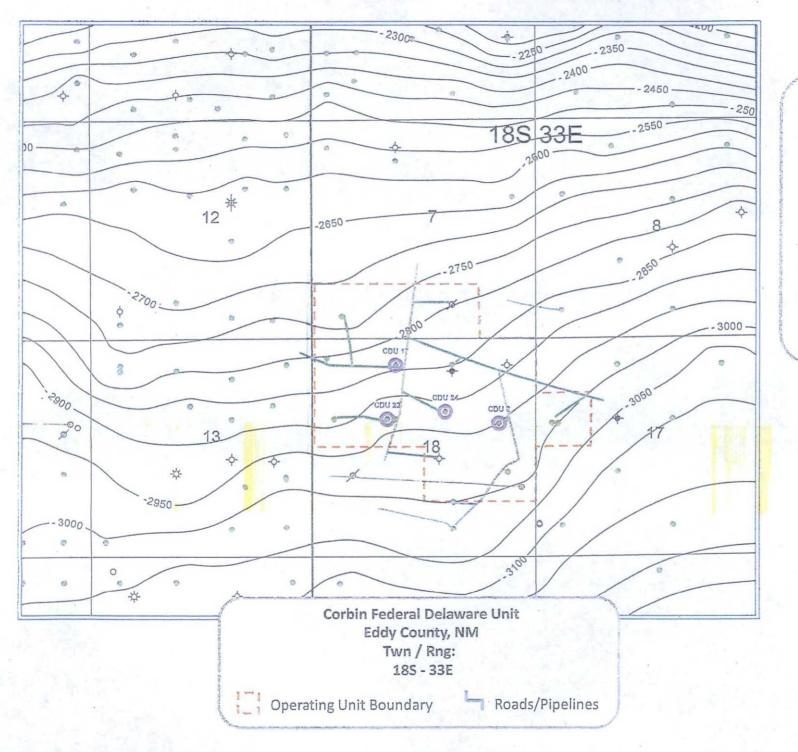
cc:

Devon Energy Production Co. 333 W. Sheridan Avenue Oklahoma City, OK 73102

Attn: Jim Ball

RKC, Inc. 7500 E. Arapahoe Road, Suite 380 Centennial, CO 80112 Attn: Anthony Kochevar





Corbin Federal Delaware Unit Lea County, NiVI Twn / Rng: 18S-33E

Structure on Top of Bone Spring Lime Contour Interval 50 feet



Operating Unit Boundary



RECEIVED OCD

2016 FEB 19 Phone: (432) 686-3600 Fax: (432) 686-3773

February 16, 2016

Bureau of Land Management Carlsbad Field Office 620 E. Greene St. Carlsbad, New Mexico 88220-6292

State of New Mexico Oil Conservation Division 1220 South St. Francis Drive Santa Fe, New Mexico 87504

Re: East Corbin Federal Delaware Unit

> Serial No. NMNM 91067X 2016 Plan of Development Lea County, New Mexico

EOG Resources, Inc. Contract K0080195

R 10317 CASE112UT

Gentlemen:

EOG Resources, Inc. (EOG), as Unit Operator of the East Corbin Federal Delaware Unit (ECDU), hereby submits for your approval, our 2016 Plan of Development.

Items included are as follows: Planned 2016 operations; previous year operations; current status of all wells within the unit; production graphs for each productive reservoir. Also attached is a current map, showing respectively the units: structural and geologic interpretations; participating area boundaries; wells, flow-lines, and roads.

It is understood that approval of this plan does not approve the work covered by the plan. Individual approval is still required for such items as APDs/ROWs/etc.

Any modifications or additions to this Plan of Development will be filed as supplements to the plan.

Sincerely,

Land Specialist

2016 Planned Operations:

Drilling -

At this time, EOG does not plan any new drill wells in the ECDU.

Completions -

At this time, EOG does not plan any new drill wells in the ECDU.

Plug Back -

At this time, EOG does not plan any plug backs in the ECDU.

Conversion -

At this time, EOG does not plan any conversions in the ECDU.

Abandonment -

None

Other surface disturbing operations -

None

Previous Year Operations (2015):

Drilling -

EOG did not drill any new wells in the ECDU in 2015.

Completions -

EOG did not complete any wells in the ECDU in 2015.

Plug Back -

EOG did not plug back any wells in the ECDU in 2015.

Conversion -

EOG did not complete any conversions in the ECDU in 2015.

Abandonment -

None

Other surface disturbing operations -

None

Status of all Wells within the Unit:

WELL NAME & NUMBER	API NUMBER	COMP DATE	ZONE	STATUS
EDCU #1	3002530622	10-07-89	Delaware	wiw
EDCU #2	3002530499	01-13-89	Delaware	Producing
EDCU #3	3002530949	10-18-90	Delaware	wiw
EDCU #5	3002531253	06-24-91	Delaware	Producing
EDCU #6	3002530736	01-05-90	Delaware	wiw
EDCU#7	3002530758	01-12-90	Delaware	Producing
EDCU #8	3002530973	09-17-90	Delaware	Producing
EDCU #9	3002532915	07-21-95	Delaware	WIW

Production Graphs:

See Attachments

Map of structural and geologic interpretations, participating area boundaries, wells, flow-lines, and roads:

See	Δt1	tac	hm	en	ts

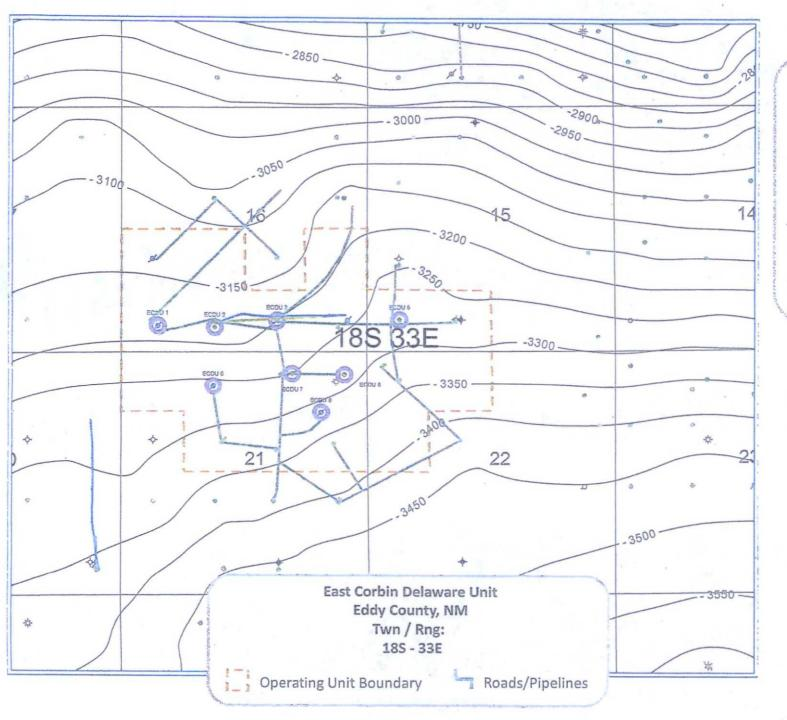
EOG Resources, Inc. believes that all current East Corbin Federal Delaware Unit obligations have been satisfied.

In accordance with Section 11 of the East Corbin Federal Delaware Unit Agreement, please signify your approval of the 2016 Plan of Development by executing in the signature block below. Please return one approved copy to EOG Resources, Inc. at the letterhead address.

Should you have any questions or comments in this regard, please contact me at 432-686-3741.

Bureau of Land Management	Date	
New Mexico Oil Conservation Division	 Date	

The foregoing approvals are for the 2016 Plan of Development for the East Corbin Federal Delaware Unit, Lea County, New Mexico.



East Corbin
Delaware Unit
Lea County, NM
Twn / Rng:
18S-33E

Structure on Top of Bone Spring Lime Contour Interval 50 feet



Operating Unit Boundary

