

2016 FEB

U

<u>بر</u> تت

February 08, 2016

Assistant District Manager, Minerals Bureau of Land Management Farmington Resource Area 6251 College Blvd, Suite A Farmington, New Mexico 87402 Commissioner of Public Lands State of New Mexico P. O. Box 1148 Santa Fe, New Mexico 87504-1148

Oil Conservation Commission State of New Mexico 1220 South St. Francis Drive Santa Fe, New Mexico 87505-4000

Re: Cox Canyon Unit I, Sec. No. 946 San Juan County, New Mexico 2016 Plan of Development

R:155 C; 361

Gentlemen:

By letter dated February 25, 2015 WPX Energy Production, LLC, as Cox Canyon Unit Operator, filed the 2015 Plan of Development for the referenced Unit. WPX Energy Production, LLC did not propose any wells under the 2015 Cox Canyon Plan of Development.

The Participating Areas, which have been established in the Cox Canyon Unit, are as follows:

Formation Pictured Cliffs Mesaverde Fruitland Coal Dakota Effective October 1, 1977 July 20, 1953 November 1, 1990 May 1, 2007

Attached are maps of each of the producing formations within the Cox Canyon Unit showing the boundaries of the Participating Areas as applicable.

No wells were Commingled or P&A'd in the Cox Canyon Unit in 2015.

Revision

Fifth

First

Initial

Initial

Pursuant to Section 10 the Cox Canyon Unit Agreement, WPX Energy Production, LLC, as Unit Operator, proposes that no wells will be drilled within the Cox Canyon Unit during 2016. WPX Energy Production, LLC, as Unit Operator, will drill any offset wells that may be required to prevent drainage of unitized substances and any other wells deemed necessary or which are requested by the Unit Operator or Working Interest Owners.

Cox Canyon Unit I, Sec. No. 946 2016 Plan of Development February 08, 2016

If this Plan of Development is acceptable, please signify your approval, as required under Section 10 of the Unit Agreement, in the space provided on the enclosed sheet and return an approved copy to WPX Energy Production, LLC.

Copies of this Plan of Development are being sent to the Working Interest Owners as shown on the enclosed sheet.

Sincerely,

Brennan West Senior Landman WPX Energy Production, LLC

Enclosures

cc: Working Interest Owners Ken McQueen Mark Beach Heather Riley Cox Canyon Unit I, Sec. No. 946 2016 Plan of Development February 08, 2016

.

APPROVED:	Assistant District Manager, Minerals Bureau of Land Management Subject to like approval by the Commissioner of Public Lands and The Oil Conservation Commission	DATE:
APPROVED:	Commissioner of Public Lands Subject to like approval by the Area Oil and Gas Supervisor and The Oil Conservation Commission	DATE:
APPROVED:	Oil Conservation Commission Subject to like approval by the Area Oil and Gas Supervisor and The Commissioner of Public Lands	DATE:

The foregoing approvals are for the 2016 Plan of Development for the Cox Canyon Unit I, Sec. No. 946, San Juan County, New Mexico.

.

Cox Canyon Unit I, Sec. No. 946 2016 Plan of Development February 08, 2016

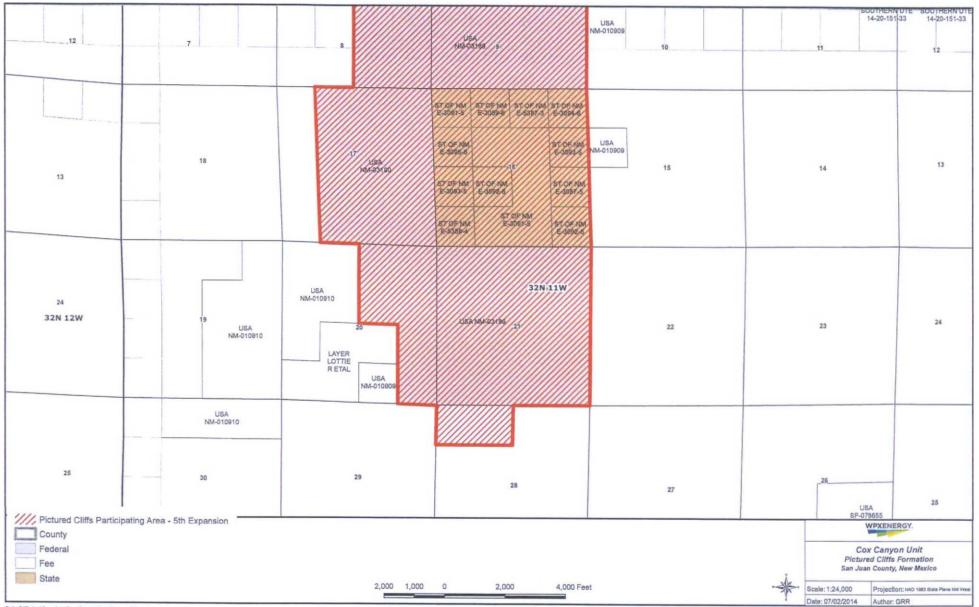
WORKING INTEREST OWNERS COX CANYON UNIT

BP America Production Company Attn: Craig Ferguson 737 North Eldridge Pkwy Houston, TX 77079

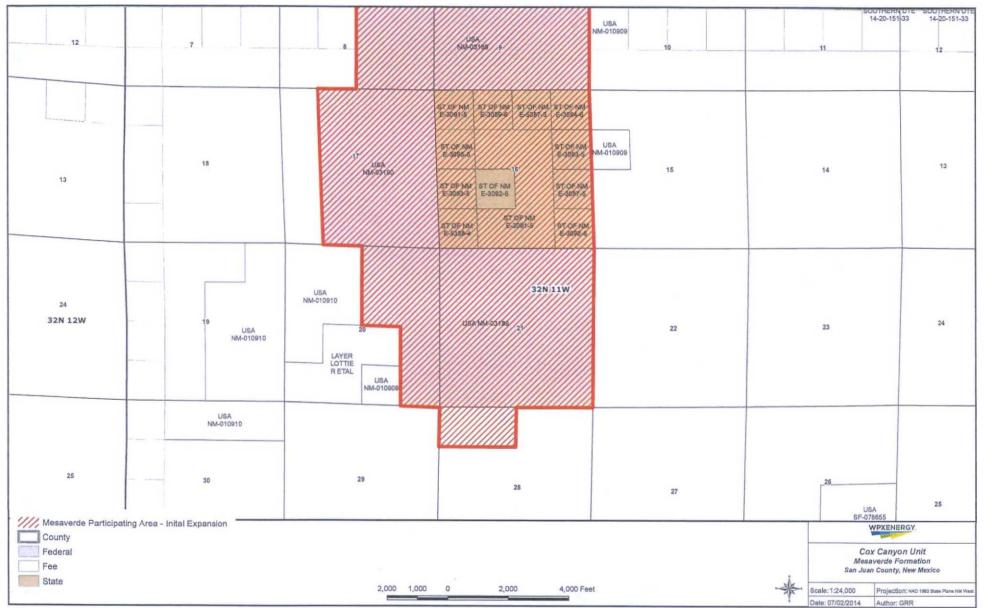
Burlington Resources Attn: Land Department P. O. Box 4289 Farmington, NM 87499-4289

ConocoPhillips Company Attn: Land Department P. O. Box 4289 Farmington, NM 87499-4289

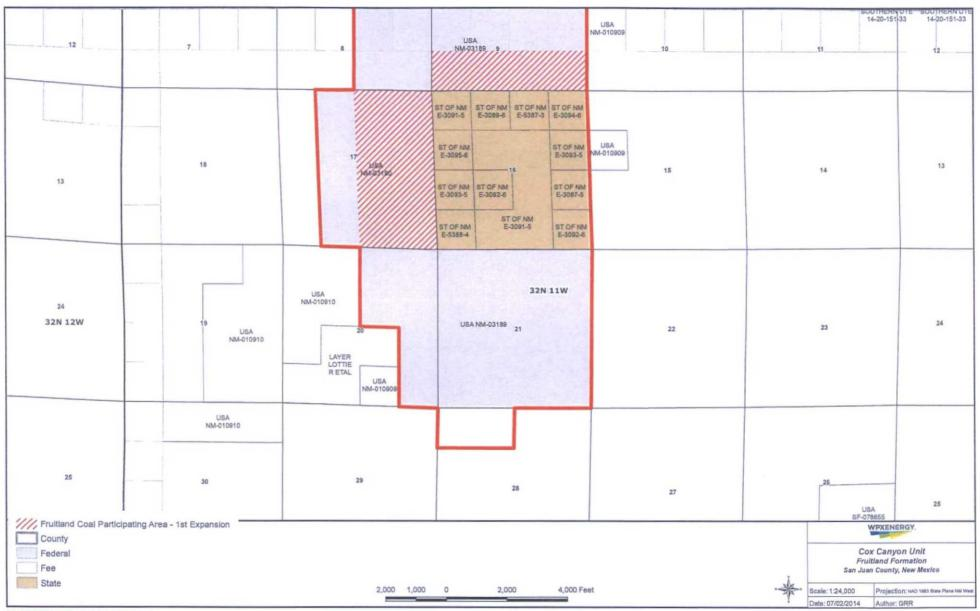
.



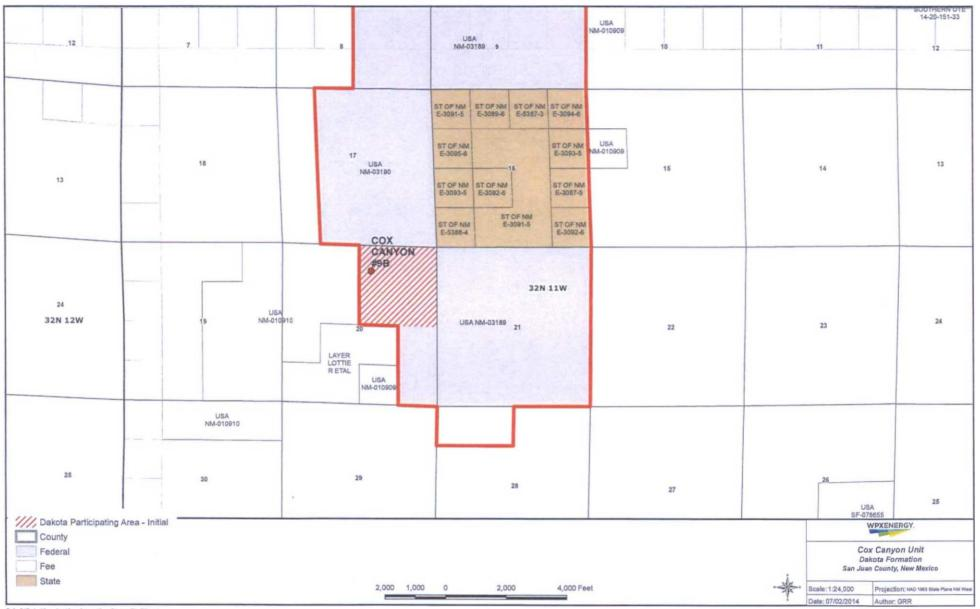
Path: R:/Project/Sen_Jusn/Cox_Canyon/Cox_Canyon_PC.mxd Date Saved: 2/23/2015 1:24:45 PM



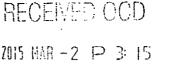
Path: R:IProjectISan_JuaniCox_Canyon/Cox_Canyon_MV.med Date Saved: 2/23/2015 1:23:39 PM



Path: R1Project/San_Juan/Cox_Canyon/Cox_Canyon_FRT.mxd Date Saved: 2/23/2015 1:22:17 PM



Path: R:Project/San_Juan/Cex_Canyon/Cox_Canyon_PA_DK.mxd Data Baved: 7/2/2014 7:55:38 AM





February 24, 2015

Assistant District Manager, Minerals Bureau of Land Management Farmington Resource Area 6251 College Blvd, Suite A Farmington, New Mexico 87402 Commissioner of Public Lands State of New Mexico P. O. Box 1148 Santa Fe, New Mexico 87504-1148

Oil Conservation Commission State of New Mexico 1220 South St. Francis Drive Santa Fe, New Mexico 87505-4000

FEB 25 2015

Feature Pittle Office

Re: Cox Canyon Unit I, Sec. No. 946 San Juan County, New Mexico 2015 Plan of Development

R1155 6361

Carla classificant anion

Gentlemen:

5

By letter dated March 25, 2014 WPX Energy Production, LLC, as Cox Canyon Unit Operator, filed the 2014 Plan of Development for the referenced Unit. WPX Energy Production, LLC did not propose any wells under the 2014 Cox Canyon Plan of Development.

The Participating Areas, which have been established in the Cox Canyon Unit, are as follows:

<u>Formation</u> Pictured Cliffs Mesaverde Fruitland Coal Dakota

Fifth Initial First Initial

Revision

Effective October 1, 1977 July 20, 1953 November 1, 1990 May 1, 2007

Attached are maps of each of the producing formations within the Cox Canyon Unit showing the boundaries of the Participating Areas as applicable.

No wells were Commingled or P&A'd in the Cox Canyon Unit in 2014.

Pursuant to Section 10 the Cox Canyon Unit Agreement, WPX Energy Production, LLC, as Unit Operator, proposes that no wells will be drilled within the Cox Canyon Unit during 2015. WPX Energy Production, LLC, as Unit Operator, will drill any offset wells that may be required to prevent drainage of unitized substances and any other wells deemed necessary or which are requested by the Unit Operator or Working Interest Owners. Cox Canyon Unit I, Sec. No. 946 2015 Plan of Development February 24, 2015

If this Plan of Development is acceptable, please signify your approval, as required under Section 10 of the Unit Agreement, in the space provided on the enclosed sheet and return an approved copy to WPX Energy Production, LLC.

Copies of this Plan of Development are being sent to the Working Interest Owners as shown on the enclosed sheet.

Sincerely,

1

Brennan West Senior Landman WPX Energy Production, LLC

Enclosures

cc: Working Interest Owners Ken McQueen Mark Beach Heather Riley Cox Canyon Unit I, Sec. No. 946 2015 Plan of Development February 24, 2015

APPROVED:

2/2 DATE:

Assistant District Manager, Minerals Bureau of Land Management Subject to like approval by the Commissioner of Public Lands and The Oil Conservation Commission

APPROVED:

Commissioner of Public Lands Subject to like approval by the Area Oil and Gas Supervisor and The Oil Conservation Commission DATE: _____

APPROVED:

Oil Conservation Commission Subject to like approval by the Area Oil and Gas Supervisor and The Commissioner of Public Lands DATE: _____

The foregoing approvals are for the 2015 Plan of Development for the Cox Canyon Unit I, Sec. No. 946, San Juan County, New Mexico.

Cox Canyon Unit I, Sec. No. 946 2015 Plan of Development February 24, 2015

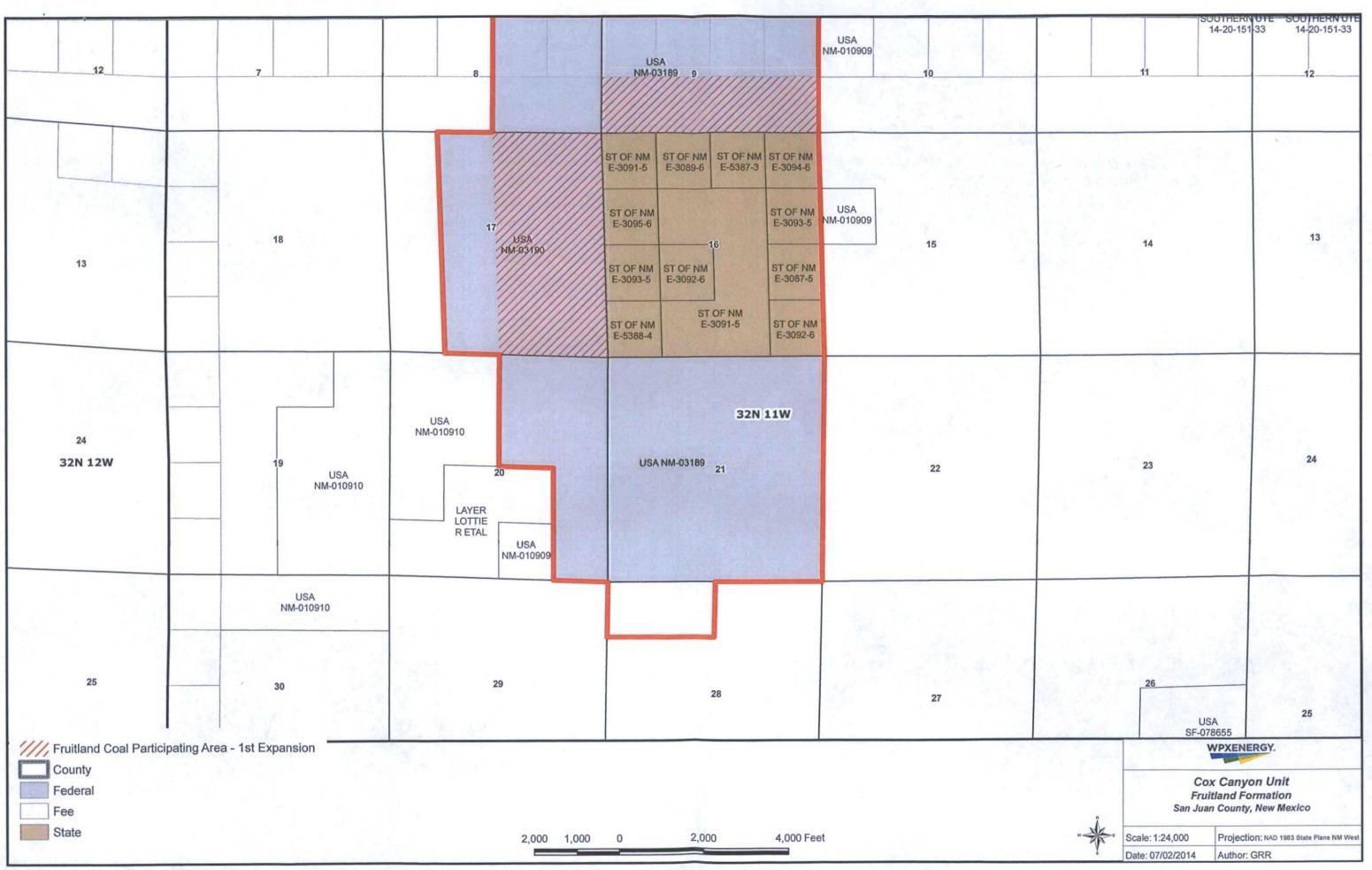
1

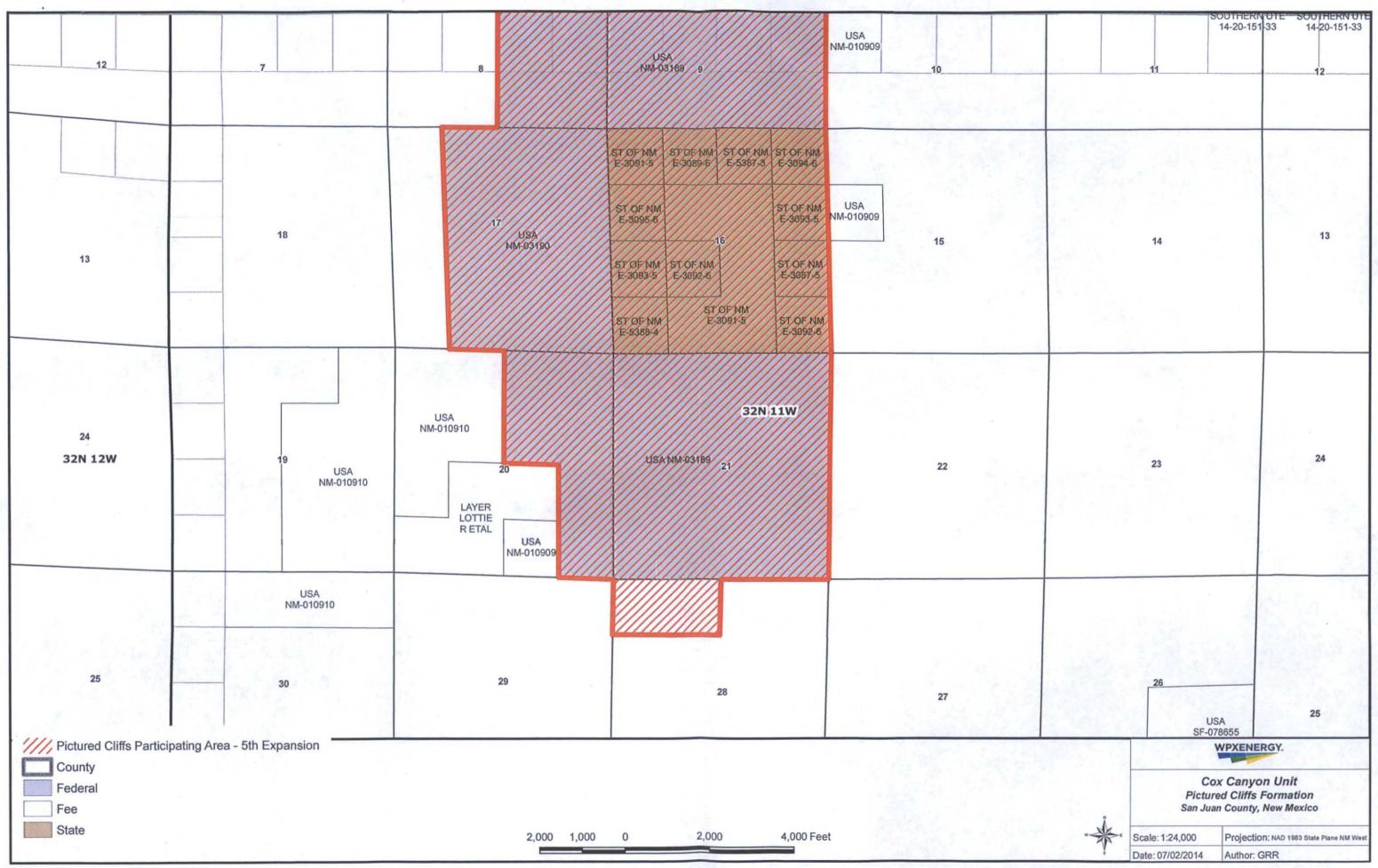
WORKING INTEREST OWNERS COX CANYON UNIT

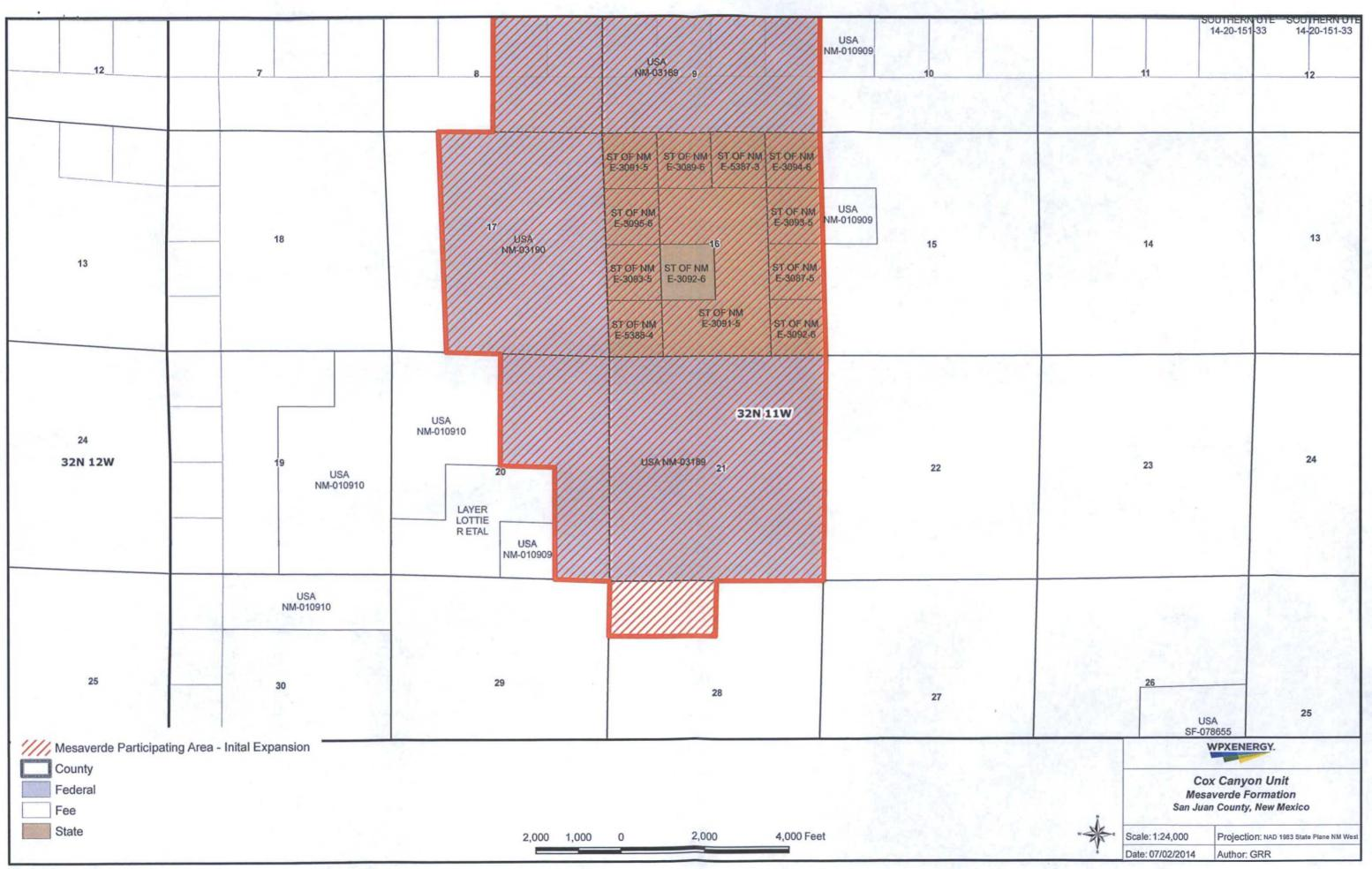
BP America Production Company Attn: Donna Jones 501 Westlake Park Boulevard (77079) P.O. Box 3092 Houston, TX 77253-3092

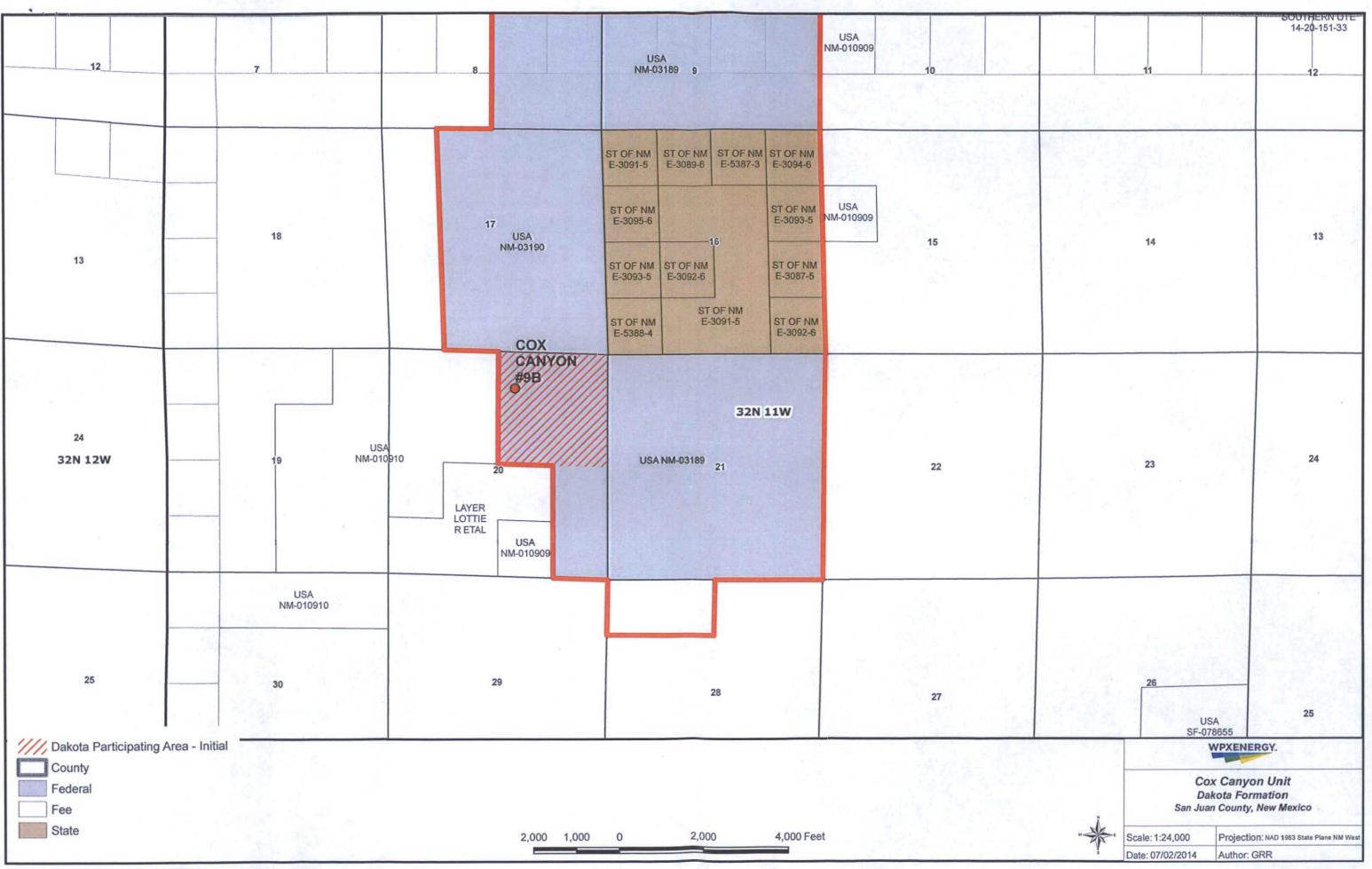
Burlington Resources Attn: Land Department P. O. Box 4289 Farmington, NM 87499-4289

ConocoPhillips Company Attn: Land Department P. O. Box 4289 Farmington, NM 87499-4289











State of New Mexico Commissioner of Public Lands 310 OLD SANTA FE TRAIL

P.O. BOX 1148 SANTA FE, NEW MEXICO 87504-1148

March 6, 2015

WPX Energy One Williams Center Tulsa, OK 74172

Attn: Mr. Brennan West

Re: 2015 Plan of Development Cox Canyon Unit San Juan County, New Mexico

Dear Mr. West:

The Commissioner of Public Lands has, of this date, approved the afore referenced Plan of Development. Our approval is subject to like approval by all other appropriate agencies. The possibility of drainage by wells outside the unit area, and the need for further development of the unit may exist; therefore, we may contact you at a later date regarding these possibilities.

If you have any questions or if we may be of further help, please contact Pete Martinez at (505)-827-5791.

Very truly yours,

AUBREY DUNN COMMISSIONER OF PUBLIC LANDS

BY:

TERRY WARNELL, Director Oil, Gas and Minerals Division AD/TW/sk xc: Reader File OCD-Daniel Sanchez BLM Farmington – Cynthia Marquez

COMMISSIONER'S OFFICE

Phone (505) 827-5760 Fax (505) 827-5766 www.nmstatelands.org

Ki155 L:361

.

Aubrey Dunn COMMISSIONER