DISTRICT I 1625 N. Prench Dr., Hobbs, NM 68240 DISTRICT II 1301 W. Grand Avenue, Artesis, NM 68210

State of New Mexico
Energy, Minerals and Natural Resources Department

Form C-102 Revised October 15, 2009

Submit one copy to appropriate District Office

DISTRICT III 1000 Rto Brasos Rd., Axtee, NM 87410 OIL CONSERVATION DIVISION
1220 South St. Francis Dr.
Santa Fe, New Mexico 87505

DISTRICT IV 1220 S. St. Prancis Dr., Santa Fe, Na 87505

WELL LOCATION AND ACREAGE DEDICATION PLAT

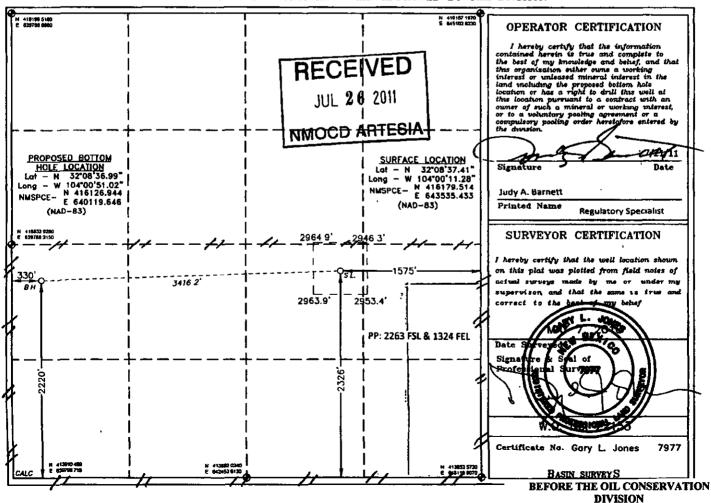
☐ AMENDED REPORT

l	API Number 30-015-382	42	<i>^</i>	0 Z 1 7		WILLOWLAKE	Pool Name ; BONE SPRING	BONE SPRING SOUTHEAST Well No 1 H Elevat 296	
Ţ	Property Code				Property Nam			Well Na	rmber
1	38340			SL	ider "8" fe	DERAL		1H	•
ſ	OGRID No.				Operator Nam	16			
-	6137		DEVON	ENERG'	y <u>p</u> roductio	ON COMPANY,	L.P.	296	5'
_		_			Surface Loc	ation			
ſ	UL or lot No. Section	Township	Range	Lot Idn	Feet from the	North/South line	Feet from the	East/West line	County

J	8	25 S	29 E	roc ian	2326	SOUTH	1575	EAST	EDDY
-			Bottom	Hole Loc	ation If Diffe	rent From Sur	face	-	

UL or lot No. Section Township Lot Idn Feet from the North/South line Range Feet from the East/West line County 2223 25 S 8 29 E SOUTH 330 WEST **EDDY** Dedicated Acres Joint or Infill Consolidation Code Order No. 320

NO ALLOWABLE WILL BE ASSIGNED TO THIS COMPLETION UNTIL ALL INTERESTS HAVE BEEN CONSOLIDATED OR A NON-STANDARD UNIT HAS BEEN APPROVED BY THE DIVISION



Santa Fe, New Mexico
Exhibit No. 3
Submitted by: XTO ENERGY INC.
Hearing Date: May 25, 2017

DISTRICT I 1625 N. French Dr., Hobbe, NM 68240 DISTRICT II 1801 W. Grand Avenue, Artesia, NM 68210

1000 Rio Brazos Rd., Aztec, NM 87410

1220 S. St. Francis Dr., Santa Fe, NM 87500

DISTRICT III

DISTRICT IV

State of New Mexico
Energy, Minerals and Natural Resources Department

Form C-102 Revised October 15, 2009

Submit one copy to appropriate District Office

OIL CONSERVATION DIVISION

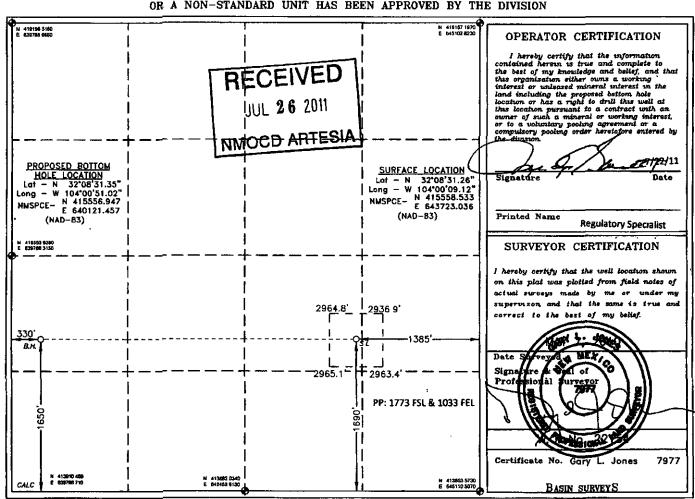
1220 South St. Francis Dr. Santa Fe, New Mexico 87505

WELL LOCATION AND ACREAGE DEDICATION PLAT

[] AMENDED REPORT

fqa.	Number			Pool Code	1		Pool Name			
30-01	9-38	281	- 43	0217	, <u>u</u>	illowlal	601 BS	SF	SF	
Property					Property Nan	ye.	161	Well N		
383U	0			SL	ider "8" fe	DERAL		2H	<u> </u>	
ogrid n UL 13			DEVON	ENERG	Operator Nam Y PRODUCTIO	ON COMPANY,	L.P.	Eleva 296		
					Surface Loc	ation				
UL or lot No.	Section	Township	Range	Lot Idn	Feet from the	North/South line	Feet from the	East/West line	County	
J	8	25 S	29 E	<u></u>	1690	SOUTH	1385	EAST	EDDY	
			Bottom	Hole Loc	cation If Diffe	rent From Sur	face			
UL or lot No.	Section	Township	Range	Lot Idn	Feet from the	North/South line	Feet from the	East/West line	County	
L	8	25 S	29 E		1664	SOUTH	330	WEST	EDDY	
Dedicated Acre	a Joint o	r Infill Co	nsolidation (Code Or	der No.			<u> </u>		

NO ALLOWABLE WILL BE ASSIGNED TO THIS COMPLETION UNTIL ALL INTERESTS HAVE BEEN CONSOLIDATED OR A NON-STANDARD UNIT HAS BEEN APPROVED BY THE DIVISION



DISTRICT I 1625 N. French Dr., Bobbs, NM 68240 DISTRICT II 1301 W. Grand Avenue, Artems, NM 882

State of New Mexico Energy, Minerals and Natural Resources Department Form C-102 Revised October 15, 2009

Submit one copy to appropriate District Office

DISTRICT III

OIL CONSERVATION DIVISION
1220 South St. Francis Dr.
Santa Fe, New Mexico 87505

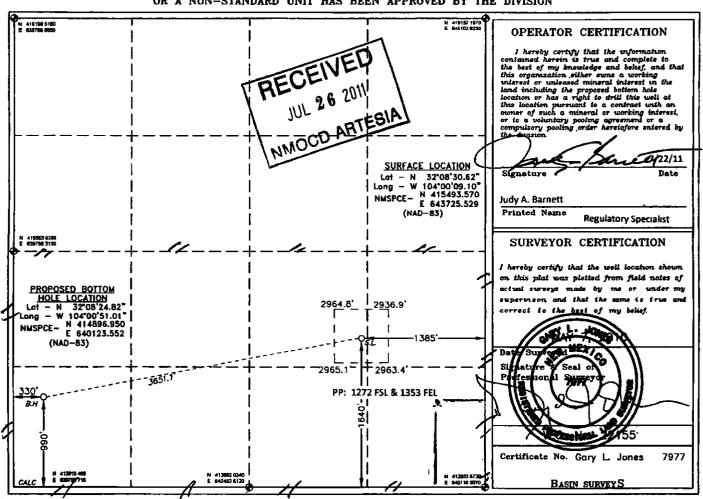
DISTRICT IV

AMENDED REPORT

WELL LOCATION AND ACREAGE DEDICATION PLAT

30-01	Number	X27Z	7 -	Pool Code	7	WILLOWLAK	L.P. 296 Peet from the 1385 EAST			
Property 383	Code			SL	Property Naz IDER "8" FE			East/West line EAST	•	
OGRID N 6137			DEVON	ENERG	Operator Nam Y PRODUCTION	ON COMPANY,	L.P.			
			•		Surface Loc	ation				
UL or lot No.	Section	Township	Range	Lot Idn	Feet from the	North/South line	Feet from the	East/West line	County	
J	8	25 9	S 29 E		1640	SOUTH	1385	EAST	EDDY	
			Bottom	Hole Loc	ation If Diffe	erent From Sur	face			
UL or lot No.	Section	Township	p Range	Lot Idn	Peet from the	North/South line	Feet from the	East/West line	County	
М	8	25 9	S 29 E		1049	SOUTH	330	Vell Nu 3H Elevat 2965 East/West line EAST	EDDY	
Dedicated Acre	s Joint o	r Infill	Consolidation (Code Or	der No.			<u> </u>		

NO ALLOWABLE WILL BE ASSIGNED TO THIS COMPLETION UNTIL ALL INTERESTS HAVE BEEN CONSOLIDATED OR A NON-STANDARD UNIT HAS BEEN APPROVED BY THE DIVISION



District.

1625 N French Dr., Hobbs, NM 88240
Phone (575) 393-6161 Fax (575) 393-0720
District.

811 S First St., Artesia, NM 88210
Phone (575) 748-1283 Fax (575) 748-9720
District.

1000 Rio Brazos Road, Aztec, NM 87410
Phone (505) 334-6178 Fax (505) 334-6170
District.

District.

17
District.

17
District.

17
District.

18
District.

19
District.

19
District.

19
District.

19
District.

10
District.

API Number

30-15-38243

Property Code

38360

State of New Mexico Energy, Minerals & Natural Resources Department OIL CONSERVATION DIVISION 1220 South St. Francis Dr. Santa Fe, NM 87505

Form C-102 Revised August 1, 2011 Submit one copy to appropriate District Office

MAMENDED REPORT

4 Well Number

³ Pool Name

Certificate Number

WELL LOCATION AND ACREAGE DEDICATION PLAT

SLIDER 8 FEDERAL

WILLOWLAKE; BONE SPRING SOUTHEAST

² Pool Code

96217

6137 Devon E					•	tor Name		ľ	' Elevation
013/	i					ction, Company L. P.			2970'
L or lot no.	Section	Townshi	ip Range	Lot		e Location the North/South line	Feet from the	East/West lin	e County
0	8	T25S	R29E		225	SOUTH	1868	EAST	EDDY
		<u> </u>	" Bot	tom H	Iole Location	If Different Fro	om Surface		l
L or lot no. M	Section 8	Township T258	Range R29E	Lot	Idn Feet from the 417	North/South line SOUTH	Feet from the	East/West line WEST	County EDDY
Dedicated Acres	¹³ Joint o	r Infill	¹⁴ Consolidation	Code	¹⁵ Order No.				
o allowable vivision.	vill be as	signed to	this comple	tion unt	til all interests ha	ve been consolidate	ed or a non-standa	rd unit has been	approved by the
1							" OF	PERATOR CER	RTIFICATION
							l l		d herein (s true and complete to
									s organizatum either rmns a
						ł	1 "		on the land including the prop as well at this location pursua
							II.	un owner of such a nuneral c	-
							l l	•	y pooling order keretofore enti
							by the day sum		
	-						\(\chi_{\lambda}\)	ul S/D	Con est
							Signature	700	Date
							Judy A. Barner Printed Name	n Regulatory Specialis	
							Judith Barnetid E-mail Address		
				1			ll e		TIFICATION
				1			ŀ		n shown on this plat wa
]						-	-	rveys made by me or un
							1		s true and correct to the
							best of my be	file	
			/	 	, ,	_ / / /	Date of Surve	. 0	
	j						Signature and	Seal of Professional Sur	veyor
r							#		