STATE OF NEW MEXICO DEPARTMENT OF ENERGY, MINERALS AND NATURAL RESOURCES OIL CONSERVATION DIVISION

AMENDED APPLICATION OF NGL WATER SOLUTIONS PERMIAN, LLC TO APPROVE SALT WATER DISPOSAL WELL IN LEA COUNTY, NEW MEXICO.

- ----

CASE NO. 16504

AMENDED APPLICATION

NGL Water Solutions Permian, LLC ("NGL"), OGRID No. 372338, through its undersigned attorneys, hereby submits this amended application to the Oil Conservation Division pursuant to the provisions of N.M. Stat. Ann. § 70-2-12, for an order approving drilling of a salt water disposal well in Lea County, New Mexico. In support of this application, NGL states as follows:

(1) NGL originally submitted its application proposing to drill the Cobra SWD #1 well on October 2, 2018.

(2) NGL is providing this amended application to update the proposed location for drilling the well.

(3) NGL proposes to drill the Cobra SWD #1 at a surface location 325 feet from the North line and 268 feet from the East line of Section 19, Township 25 South, Range 36 East, NMPM, Lea County, New Mexico for the purpose of operating a salt water disposal well.

(4) NGL is proposing this change in location to accommodate the operations of an offset oil and gas operator.

(5) Apart from the change in location, NGL makes no further changes to the NGL application currently filed with the Division.

(6) A revised plat, revised maps of the area of review, and a revised lists of wells and operators within the one-mile area of review are attached hereto in Attachment A.

(7) The granting of this application will avoid the drilling of unnecessary wells, will prevent waste, and will protect correlative rights.

(8) This case has been continued to the April 18, 2019 docket.

WHEREFORE, NGL requests that, after notice and hearing, the Division enter its order approving this application.

Respectfully submitted,

MODRALL, SPERLING, ROEHL, HARRIS & SISK, P.A.

Bennett \mathcal{M}_{\cdot} Bv:

Deana M. Bennett Post Office Box 2168 500 Fourth Street NW, Suite 1000 Albuquerque, New Mexico 87103-2168 Telephone: 505.848.1800 *Attorneys for Applicant* CASE NO. 16504: Amended Application of NGL Water Solutions Permian, LLC for approval of salt water disposal well in Lea County, New Mexico. Applicant seeks an order approving disposal into the Silurian-Devonian formation through the Cobra SWD #1 well a surface location 325 feet from the North line and 268 feet from the East line of Section 19, Township 25 South, Range 36 East, NMPM, Lea County, New Mexico for the purpose of operating a salt water disposal well. The target injection interval is the Silurian-Devonian formation at a depth of 15,600' - 17,261'. NGL further seeks approval of the use of 7 inch tubing inside the surface and intermediate casings and 5 $\frac{1}{2}$ inch tubing inside the liner and requests that the Division approve a maximum daily injection rate for the well of 50,000 bbls per day. Said area is located approximately 6 miles west of Jal, New Mexico. به بر بین میر بین بر بین بر بین

3

2.2.

en et

्राष्ट्रव २३२१-२

District J 1625 N, French Dr., Hobbs, NM 88240 Phone (575) 393-6161 Fax (575) 393-0720 <u>District II</u> 811 S First St., Artesia, NM 88210 Phone (575) 748-1283 Fax (575) 748-9720 <u>District III</u> 1000 Rio Brazos Road, Aztec, NM 87410 Phone (505) 334-6178 Fax (505) 134-6170 <u>District IV</u> 1220 S St. Francis Dr., Santa Fe, NM 87505 Phone (505) 476-3460 Fax (505) 476-3462

State of New Mexico Energy, Minerals & Natural Resources Department OIL CONSERVATION DIVISION 1220 South St. Francis Dr. Santa Fe, NM 87505

Form C-102 Revised August 1, 2011 Submit one copy to appropriate District Office

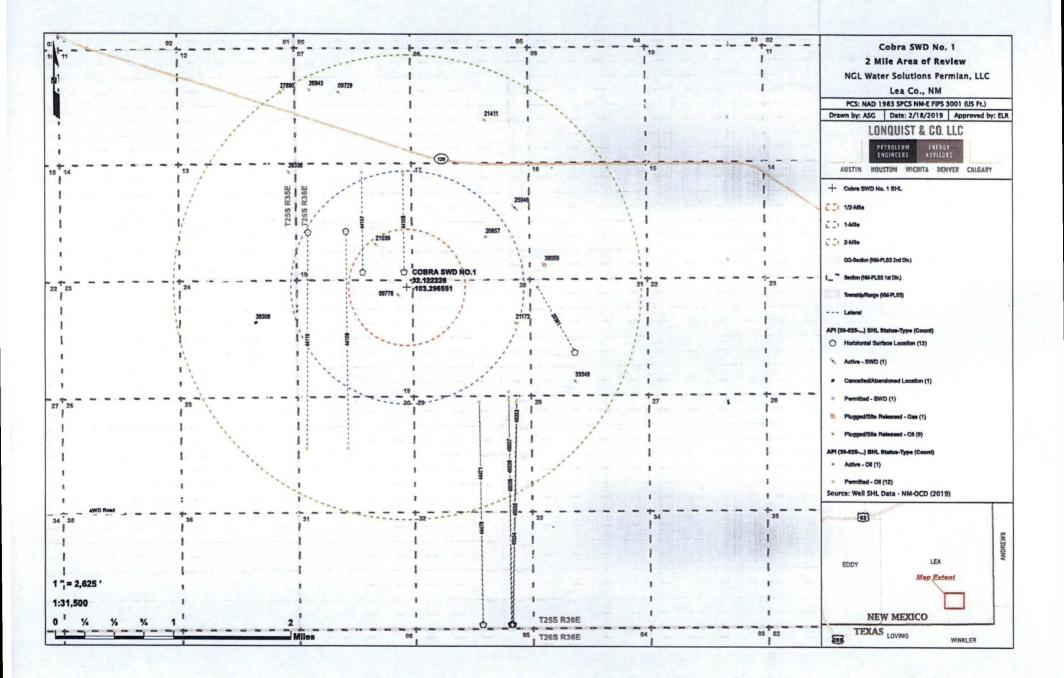
AMENDED REPORT Moved Location

WELL LOCATION AND ACREAGE DEDICATION PLAT

¹ API Number			² Pool Code		⁹ Pool Name					
			97869		SWD; Devonian-Silurian					
* Property Code		•	⁵ Property Name					· w	* Well Number	
					COBRA S	SWD			- t	
⁷ OGRID No. 372338		* Operator Name NGL WATER SOLUTIONS PERMIAN, LLC							Elevation -	
									3130.00"±	
1	· · · · ·				" Surface L	ocation		·····		
UL or lot no.	Section	Township	Range	Lot Idn	Feet from the	North/South line	Feet from the	East/West line	County	
A	19	25 S	36 E	N/A	325'	NORTH	268	EAST	LEA	
	- 4	·	" Bo	ttom Hole	e Location If	Different From	Surface		· · · · · · · · · · · · · · · · · · ·	
UL or lot no.	Section	Township	Range	Lot Idn	Feet from the	North/South line	Feet from the	East/West line	County	
							:			
12 Dedicated Acre	s 13 Joint o	r Infill 4 C	onsolidation C	ode 15 Ordi	er No.	-			••••••••••••••••••••••••••••••••••••••	
1	1	·							-	

No allowable will be assigned to this completion until all interests have been consolidated or a non-standard unit has been approved by the division.

16			268	¹⁷ OPERATOR CERTIFICATION 1 hereby certify that the information econtained herein is true and complete in the best of my home lege and hebef, and that this organization either owns a working unterest or advanced numeral inforest in the lend including the proprised horizon hale because or has a right to doublishe well at this becauser pursuant to a contract with an owner of such a numeral or working index or to a working spectra age ecciencies or a compulsory pending order hereitybore entered by the division.
		PROPOSED COBRA SWD 1 NMSP-E (NAD27) N: 409,687.64' E: 821,120.88' NMSP-E (NAD83) N: 409,748.03' E: 862,308.11' Lot: N32'07'20.01" Long: W103'17'47.59"		John Moltz Printed Name john.moltz@lonquist.com F-mail Address
	SECT 19	_	-	"SURVEYOR CERTIFICATION Thereby certify that the well location shown on this plat was plotted from field notes of actual surveys made by me or under my supervision, and that the same is true and correct to the best of my belief. 02/07/19 Date of Survey
		EXHIBIT A		Signiture and Send of Professional Almoved N. Bar 25114 Certificate Number Bar Strange Configure Strange Configure Stran



1 Mile Area of Review List									
API (30-025)	WELL NAME	WELL TYPE	STATUS	ST WIND COPERATOR	** TVD (FT.)	LATITUDE (NAD83 DD)	LONGITUDE (NAD83 DD)	DATE DRILLED	
09778	PRE-ONGARD WELL #001	0	Ρ	PRE-ONGARD WELL OPERATOR	3891	32.12124250000	-103.29780580000	1/1/1900	
20857	WEST JAL B #001	S	N	BC & D OPERATING INC.	12275	32.12848280000	-103.28498080000	3/12/1964	
21039	PRE-ONGARD WELL #001	0	P	PRE-ONGARD WELL OPERATOR	12950	32.12760160000	-103.30099490000	1/1/1900	
21172	WEST JAL UNIT #001	. 0	P	TEXACO EXPLORATION & PRODUCTION INC	9999	32.11759570000	-103.28073880000	12/31/9999	
44107	BRANDY FEE WCB #001H	0	N	ONEENERGY PARTNERS OPERATING, LLC	0	32.12417500000	-103.30298600000	12/31/9999	
44108	SHIFT, FEE WCB #001H	0	N .	ONEENERGY PARTNERS OPERATING, LLC	0	32.12416500000	-103.29691400000	12/31/9999	
44109	CONVERT FEE WCB #001H	0	N	ONEENERGY PARTNERS OPERATING, LLC	. 0	32.12934600000	-103.30542500000	12/31/9999	
44110	PINCH FEE WCB #001H	0	N .	ONEENERGY PARTNERS OPERATING, LLC	· 0	32.12923000000	-103.31103400000	12/31/9999	

Cobra SWD No. 1 1 Mile Area of Review List

· · · ·

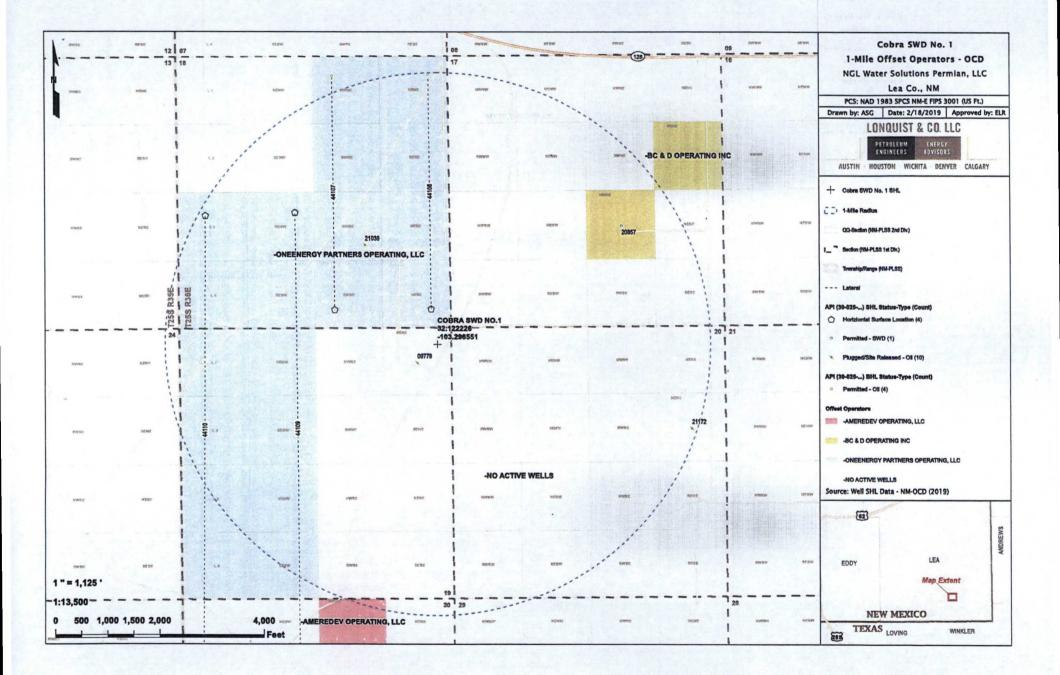
· · ·

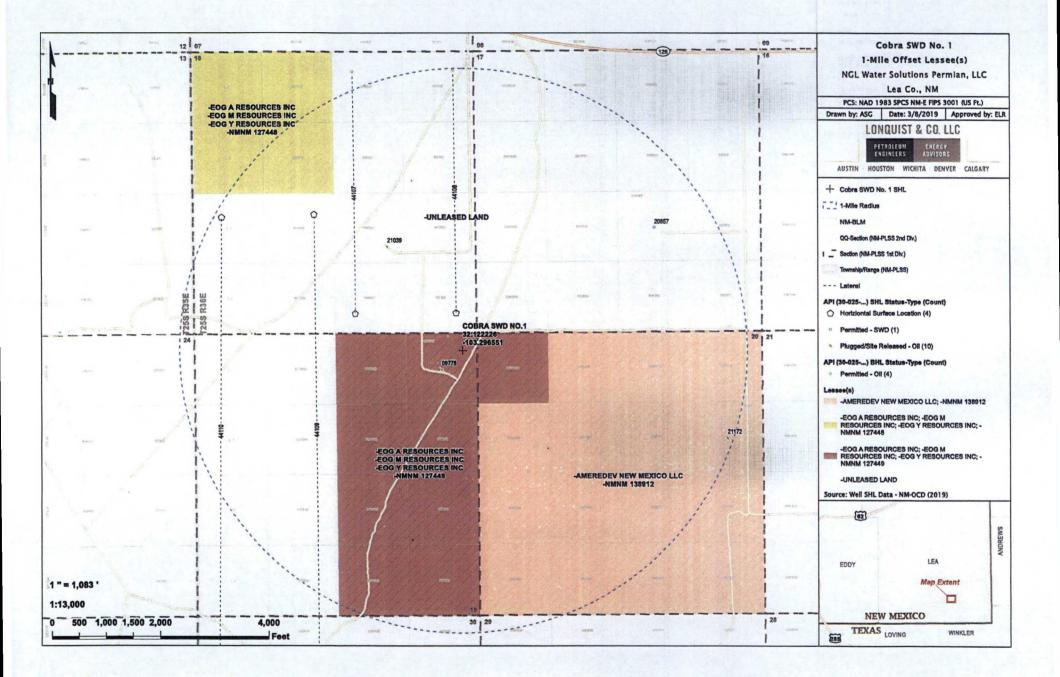
Cobra SWD No. 1 - 1 Mile Area of Review List NM-OCD (2019)

.

.

-





CASE NO. 16504: Amended Application of NGL Water Solutions Permian, LLC for approval of salt water disposal well in Lea County, New Mexico. Applicant seeks an order approving disposal into the Silurian-Devonian formation through the Cobra SWD #1 well a surface location 325 feet from the North line and 268 feet from the East line of Section 19, Township 25 South, Range 36 East, NMPM, Lea County, New Mexico for the purpose of operating a salt water disposal well. The target injection interval is the Silurian-Devonian formation at a depth of 15,600' - 17,261'. NGL further seeks approval of the use of 7 inch tubing inside the surface and intermediate casings and 5 ½ inch tubing inside the liner and requests that the Division approve a maximum daily injection rate for the well of 50,000 bbls per day. Said area is located approximately 6 miles west of Jal, New Mexico.