
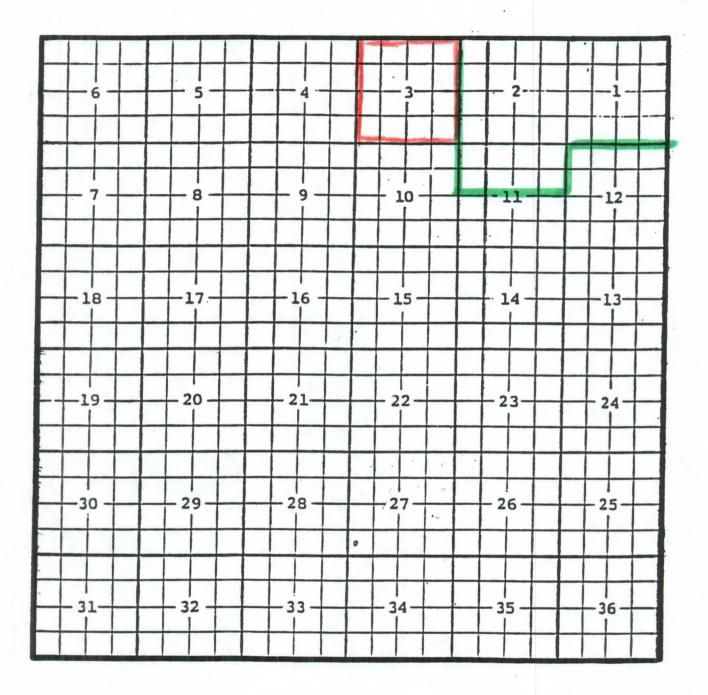
Eddy County, New Mexico Four Mile; Draw; Wolfcamp, Southwest Gas Pool TOWNSHIP 19 SOUTH, RANGE 21 EAST, NMPM



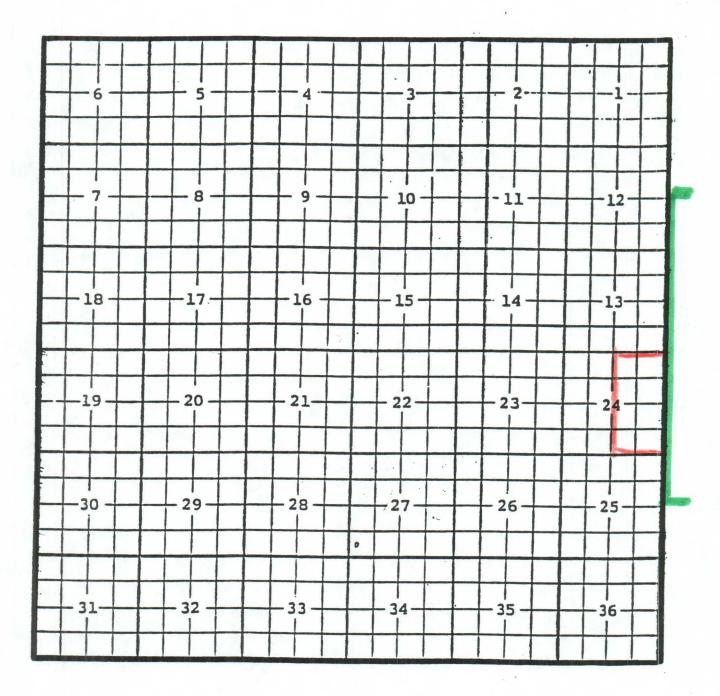
Purpose: One completed gas well capable of producing. Parallel Petroleum Corporation, Boxtop Federal 1921-1 # 1 Location: Unit M, Sec. 1, Township 19 South, Range 21 East, NMPM Completed 1/08/06 in the Wolfcamp formation. Top of perforations: 4650'.

Eddy County, New MexicoAngel Ranch; Atoka-Morrow Gas PoolTOWNSHIP 20 SOUTH, RANGE 27 EAST, NMPM



Purpose: One completed gas well capable of producing.

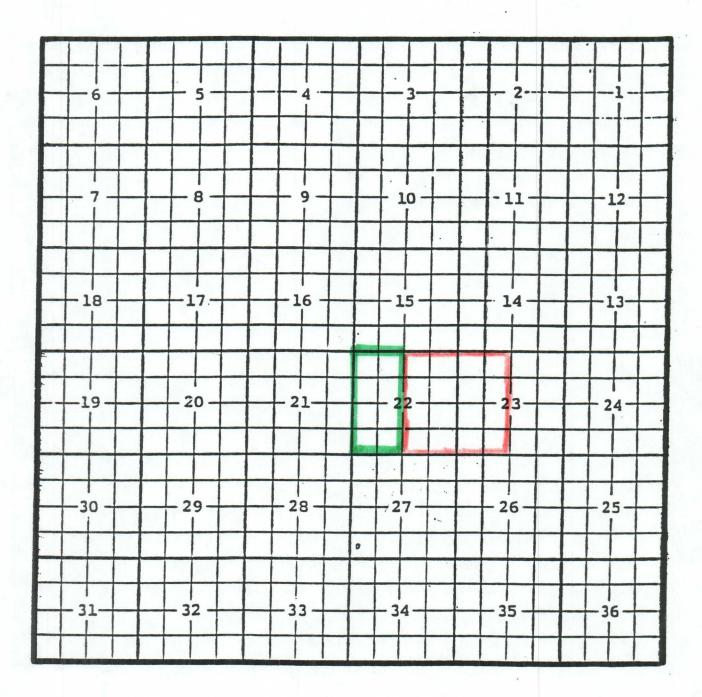
Mewbourne Oil Company, Angel Peak '3' Federal #1 Location: Unit H, Sec. 3, Township 20 South, Range 27 East, NMPM Completed 08/07/06 in the Morrow formation. Top of perforations: 10,674'. Eddy County, New Mexico Anderson; Pennsylvanian Gas Pool TOWNSHIP 17 SOUTH, RANGE 29 EAST, NMPM



Purpose: One completed gas well capable of producing.

Cimarex Energy Co. of Colorado, Grayburg Deep Unit # 16 Location: Unit O, Sec. 24, Township 17 South, Range 29 East, NMPM Completed 06/30/06 in the Pennsylvanian formation. Top of perforations: 10,612'.

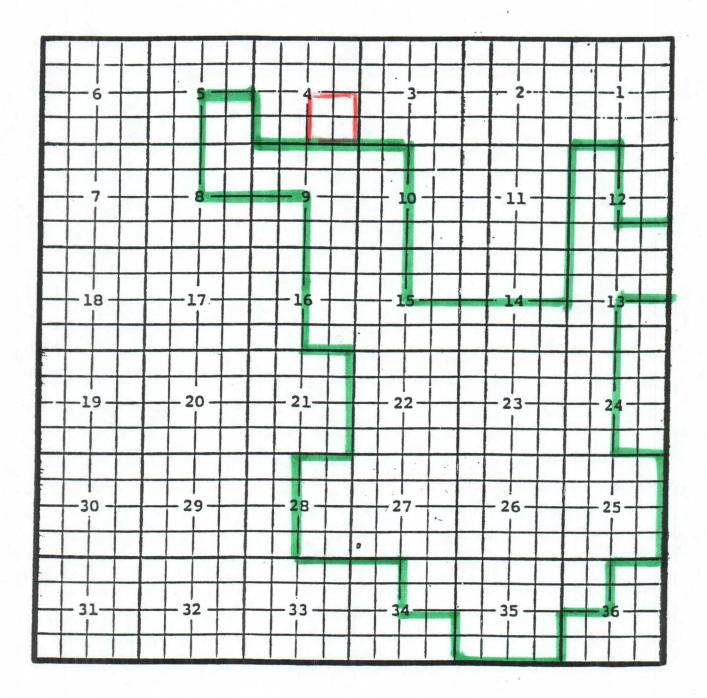
Eddy County, New Mexico Black River; Wolfcamp Gas Pool TOWNSHIP 23 SOUTH, RANGE 27 EAST, NMPM



Purpose: One completed gas well capable of producing.

Marbob Energy Corporation, TLC State Com. # 1 Location: Unit E, Sec. 31, Township 23 South, Range 27 East, NMPM Completed 8/12/06 in the Wolfcamp formation. Top of perforations: 9479'.

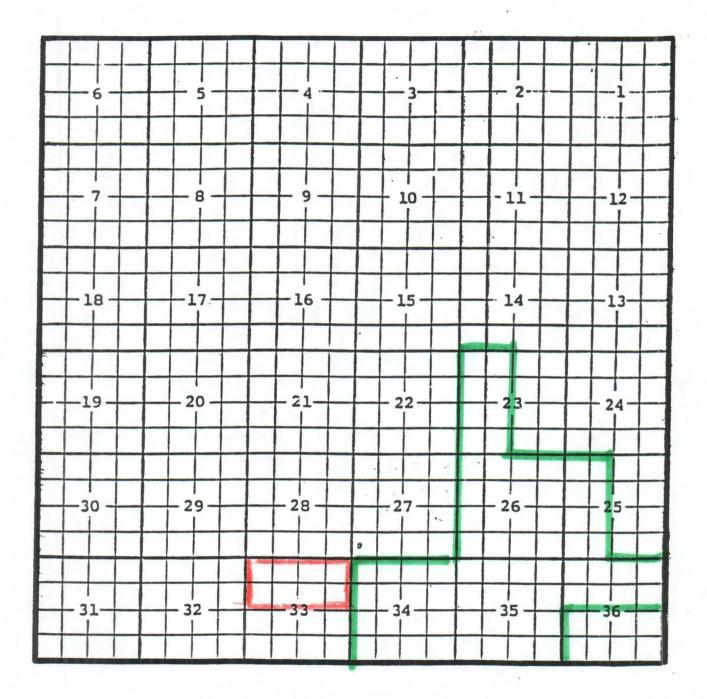
Eddy County, New Mexico Brushy Draw; Delaware Oil Pool TOWNSHIP 26 SOUTH, RANGE 29 EAST, NMPM



Purpose: One completed oil well capable of producing.

Marbob Energy Corporation, Rocket Federal # 1 Location: Unit P, Sec. 4, Township 26 South, Range 29 East, NMPM Completed 7/18/06 in the Delaware formation. Top of perforations: 5335'.

Eddy County, New MexicoCedar Lake; Morrow Gas PoolTOWNSHIP 17 SOUTH, RANGE 30 EAST, NMPM



Purpose: One completed gas well capable of producing.

Cimarex Energy Co. of Colorado, Full Tank '33' Federal Com. # 1 Location: Unit B, Sec. 33, Township 17 South, Range 30 East, NMPM Completed 7/23/06 in the Morrow formation. Top of perforations: 11,556'.

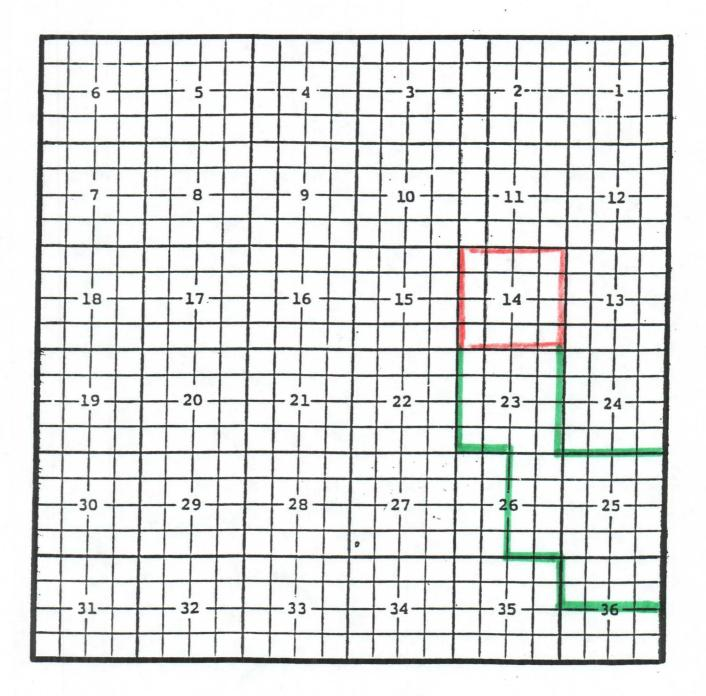
				2		
	5		3			
7	8	9				
- 18	17			-14		
-19	20		22			
- 30	- 29	28		- 26		
- 31	- 32		-34			

Eddy County, New Mexico; Cemetary; Morrow Gas Pool TOWNSHIP 21 SOUTH, RANGE 24 East, NMPM

Purpose: One completed gas well capable of producing.

Fasken Oil & Ranch, Ltd., Pegasus '10' Federal # 1 Location: Unit D, Section 10, Township 21 South, Range 24 East, NMPM Completed 07/18/06 in the Morrow formation. Top of perforations: 9766'.

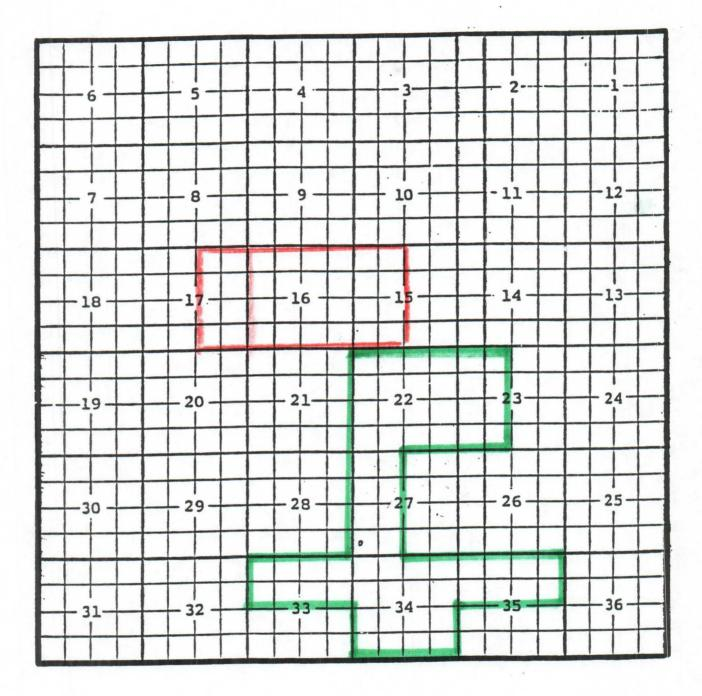
Eddy County, New Mexico Cemetary; Wolfcamp Gas Pool TOWNSHIP 20 SOUTH, RANGE 24 EAST, NMPM



Purpose: One completed gas well capable producing.

Yates Petroleum Corporation, Hill View 'AHE' Federal Com. # 16 Location: Unit M, Sec. 14 Township 20 South, Range 24 East, NMPM Completed 07/26/06 in the Wolfcamp formation. Top of perforations: 6706'.

Eddy County, New Mexico TOWNSHIP 17 SOUTH, RANGE 24 EAST, NMPM



Purpose: One completed gas well capable producing.


David H. Arrington Oil & Gas, Inc., Wonderbunny # 1H Location: Unit O, Sec. 17, Township 17 South, Range 24 East, NMPM Completed 04/13/06 in the Wolfcamp formation. Top of perforations: 5404'.

6	5	4	3	2	1-1-
	8	9	10	11	
- 18		16	15	14	
	20	21			
-19			22	23	- 24-
- 30	29		27	26	
- 31	32		34		

Eddy County, New Mexico Cottonwood Creek; Wolfcamp, West Gas Pool TOWNSHIP 16 SOUTH, RANGE 24 EAST, NMPM

Four completed gas wells capable of producing, all operated by EOG Resources, Inc.. Guadalupe '8' Federal # 1H Location: Unit H, Section 8, Township 16 South, Range 24 East. NMPM Completed on 7/26/06 in the Wolfcamp formation. Top of perforations: 4500'. San Saba 'B 12' Fee # 2HY Location: Unit P, Section 12, Township 16 South, Range 24 East. NMPM Completed on 7/10/06 in the Wolfcamp formation. Top of perforations: 5080'. Rio Grande '23' Federal # 3H Location: Unit N, Section 23, Township 16 South, Range 24 East. NMPM Completed on 7/30/06 in the Wolfcamp formation. Top of perforations: 5000'. New '25' Federal # 1H Location: Unit P, Section 25, Township 16 South, Range 24 East. NMPM Completed on 7/2/06 in the Wolfcamp formation. Top of perforations: 5150'.

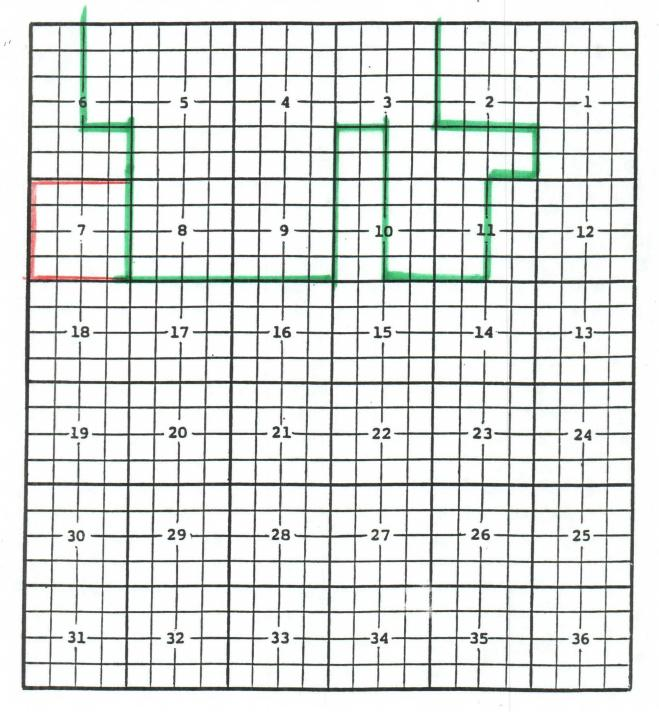
Eddy County, New Mexico Diamond Mound; Atoka Gas Pool **TOWNSHIP 16 SOUTH, RANGE 28 EAST, NMPM**



Purpose: One completed gas well capable of producing.

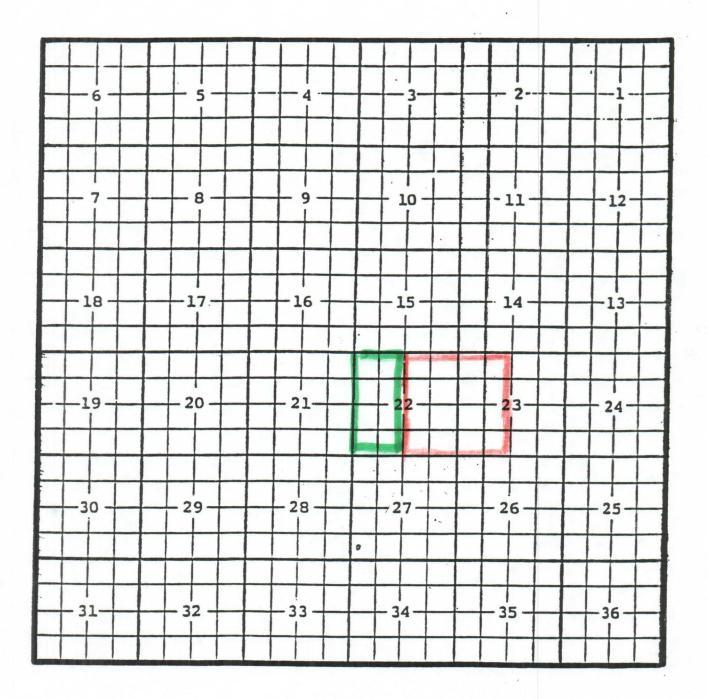
Cimarex Energy of Colorado, Crow Flats '7' Federal #1 Location: Unit Lot 2, Sec. 7, Township 16 South, Range 28 East, NMPM Completed 07/30/06 in the Atoka formation. Top of perforations: 8810'.

Eddy County, New MexicoDiamond Mound; Morrow Gas PoolTOWNSHIP 16 SOUTH, RANGE 28 EAST, NMPM



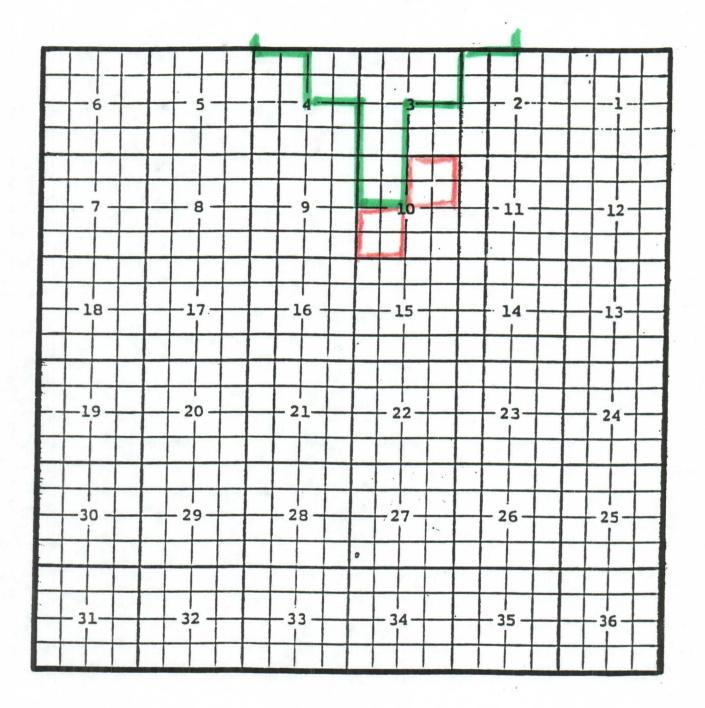
Purpose: One completed gas well capable of producing.

Cimarex Energy of Colorado, Crow Flats '7' Federal # 1 Location: Unit Lot 2, Sec. 7, Township 16 South, Range 28 East, NMPM Completed 07/08/06 in the Morrow formation. Top of perforations: 8982'. Eddy County, New MexicoForehand Ranch; Wolfcamp Gas PoolTOWNSHIP 23 SOUTH, RANGE 27 EAST, NMPM



Purpose: One completed gas well capable of producing.

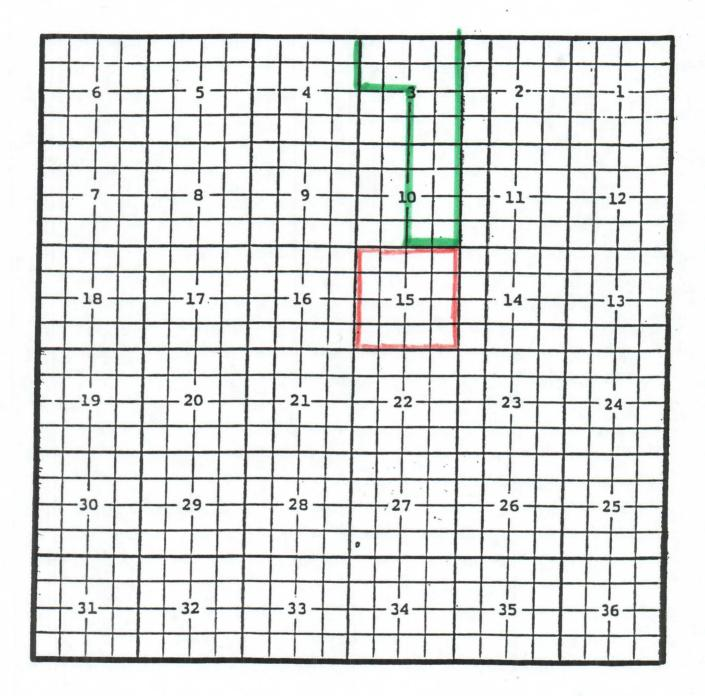
Marbob Energy Corporation, Walterscheid '23' # 1 Location: Unit M, Sec. 23, Township 23 South, Range 27 East, NMPM Completed 03/22/06 in the Wolfcamp formation Top of perforations: 10,216'. Eddy County, New MexicoHappy Valley; Delaware Oil PoolTOWNSHIP 23 SOUTH, RANGE 26 EAST, NMPM



Purpose: Two completed oil wells capable of producing.

Read & Stevens, Inc., Bandit State # 3 Location: Unit A, Sec. 10, Township 23 South, Range 26 East, NMPM Completed 07/30/06 in the Delaware formation. Top of perforations: 2682'. Read & Stevens, Inc., Bandit State # 7 Location: Unit L, Sec. 10, Township 23 South, Range 26 East, NMPM Completed 08/02/06 in the Delaware formation. Top of perforations: 2751'.

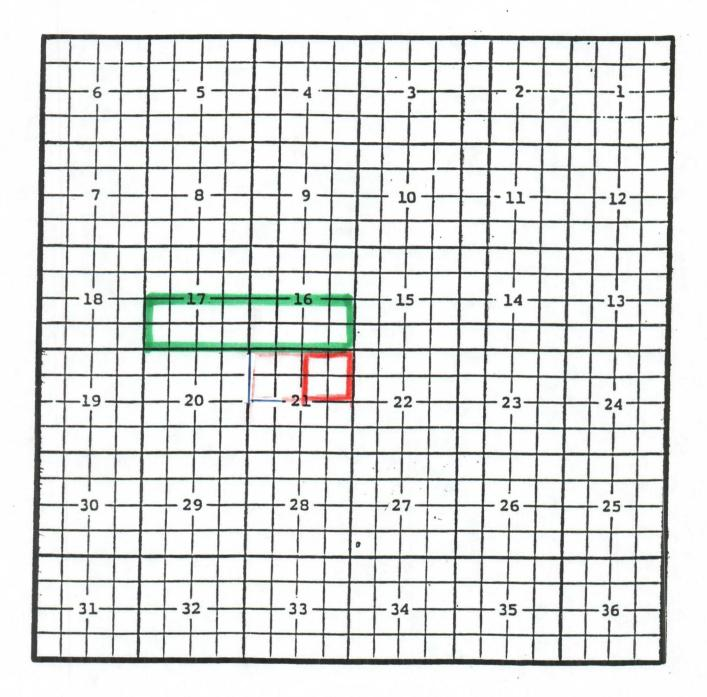
Eddy County, New Mexico Happy Valley; Strawn Gas Pool TOWNSHIP 22 SOUTH, RANGE 26 EAST, NMPM



Purpose: One completed gas well capable of producing.

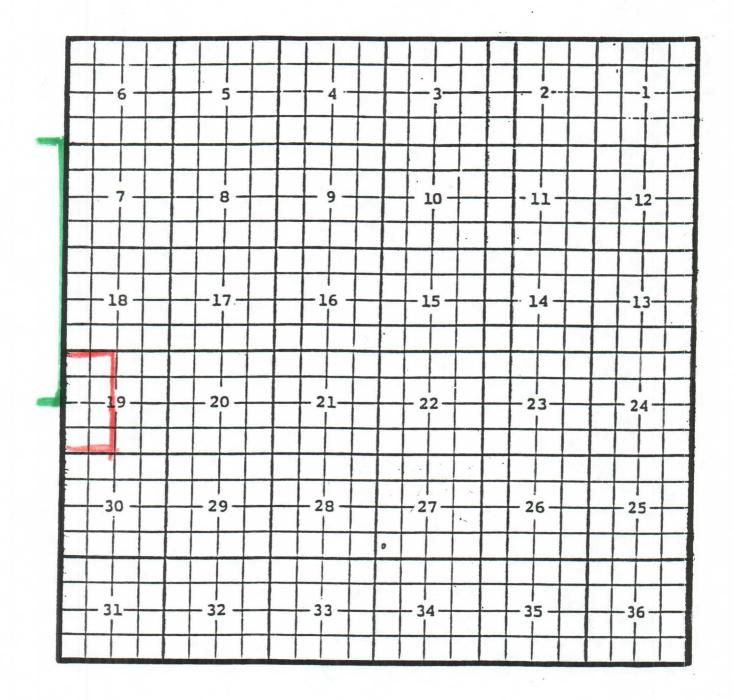
J. Cleo Thompson, Montura Federal Com. # 1 Location: Unit N, Sec. 15, Township 22 South, Range 26 East, NMPM Completed 01/27/06 in the Strawn formation. Top of perforations: 10,083'.

Eddy, New Mexico Laguna Salado; Bone Spring Oil Pool TOWNSHIP 23 SOUTH, RANGE 29 EAST, NMPM



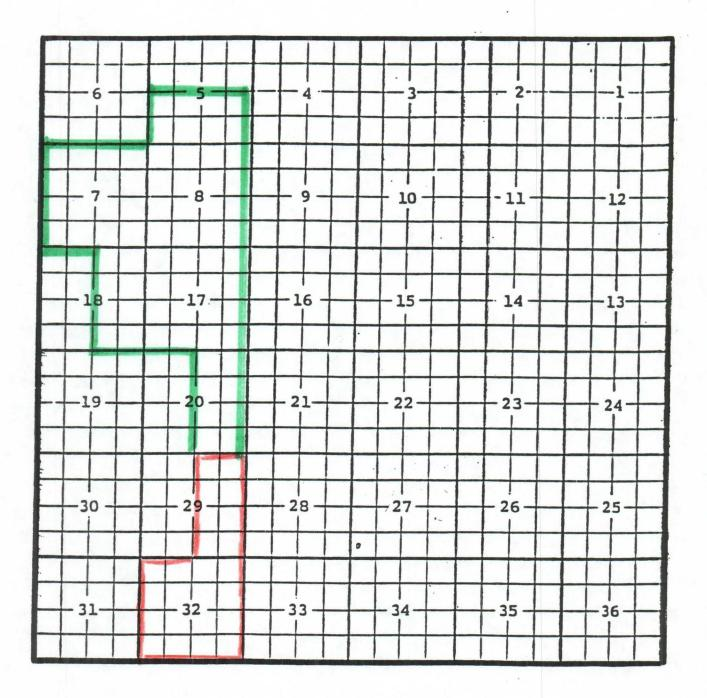
Purpose: One completed oil well capable of producing.

Chesapeake Operating, Inc., IMC '21' # 1 Location: Unit A, Section 21, Township 23 South, Range 29 East. NMPM Completed on 7/13/06 in the Bone Spring formation. Top of perforations: 7684'. Eddy County, New Mexico McKittrick Hills; Upper Pennsylvanian Gas Pool TOWNSHIP 22 SOUTH, RANGE 25 EAST, NMPM



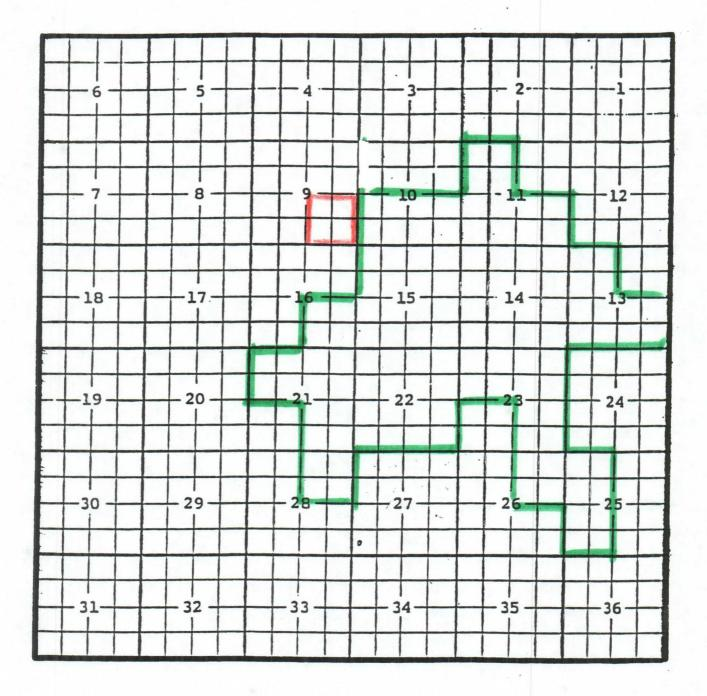
Purpose: One completed gas well capable of producing.

Yates Petroleum Corporation, Koonuga Hill 'BGX' Federal # 1 Location: Unit E, Sec. 19, Township 22 South, Range 25 East, NMPM Completed 06/01/06 in the Upper Penn. formation Top of perforations: 8132'. Eddy County, New MexicoMcMillan; Upper Pennsylvanian Gas PoolTOWNSHIP 19 SOUTH, RANGE 27 EAST, NMPM



Purpose: One completed gas well capable of producing.

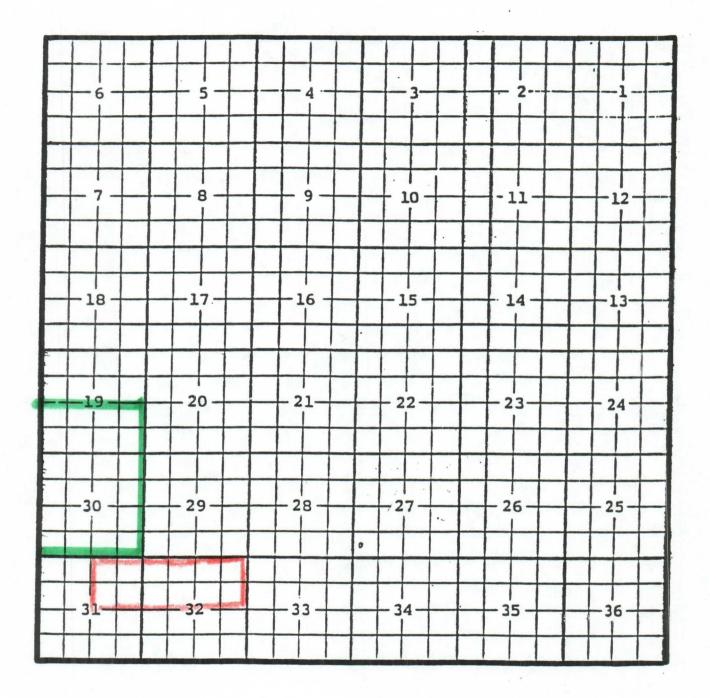
Marbob Energy Corporation, Pecos '32' State # 3 Location: Unit N, Sec. 32, Township 19 South, Range 27 East, NMPM Completed 08/18/06 in the Upper Penn. formation. Top of perforations: 8811'. Eddy County, New MexicoPierce Crossing; Bone Spring, East Oil PoolTOWNSHIP 24 SOUTH, RANGE 29 EAST, NMPM



Purpose: One completed oil well capable of producing.

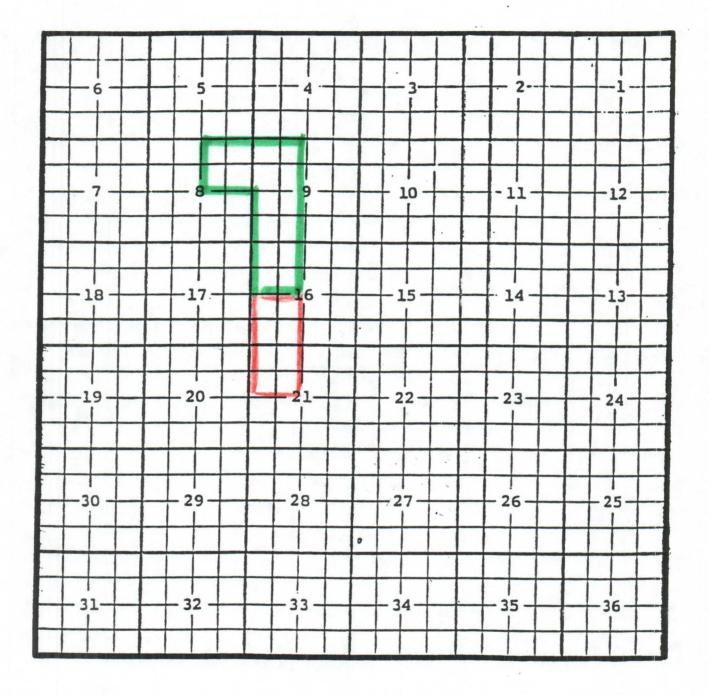
Pogo Producing Company, Harroun '9' # 1 Location: Unit P, Sec. 9, Township 24 South, Range 29 East, NMPM Completed 6/05/06 in the Bone Spring formation. Top of perforations: 7860'.

Eddy County, New Mexico Turkey Track; Morrow, North Gas Pool TOWNSHIP 18 SOUTH, RANGE 30 EAST, NMPM



Purpose: One completed gas well capable of producing.

Marbob Energy Corporation, CTA State Com. # 1 Location: Unit C, Sec. 32, Township 18 South, Range 30 East, NMPM Completed 07/17/06 in the Morrow formation. Top of perforations: 11,488'. Eddy County, New Mexico Willow Lake; Bone Spring, Southeast Oil Pool TOWNSHIP 25 SOUTH, RANGE 29 EAST, NMPM



Purpose: One completed oil well capable of producing.

Marbob Energy Corporation, Save 'DA' 21 Federal # 1 Location: Unit D, Sec. 21, Township 25 South, Range 29 East, NMPM Completed 07/25/06 in the Bone Spring formation. Top of perforations: 9118'.