BEFORE THE OIL CONSERVATION DIVISION NEW MEXICO ENERGY, MINERALS AND NATURAL RESOURCES DEPARTMENT

IN THE MATTER OF THE APPLICATION OF PARALLEL PETROLEUM CORP. FOR COMPULSORY POOLING, CHAVES COUNTY, NEW MEXICO.

CASE NO. 13960

AFFIDAVIT

STATE OF NEW MEXICO)
) ss.
COUNTY OF SANTA FE)

Ocean Munds-Dry, attorney in fact and authorized representative of Parallel Petroleum Corporation, the Applicant herein, states that notice of the above-referenced Application was mailed to the interested parties shown on Exhibit "A" attached hereto in accordance with Oil Conservation Division Rules, and that true and correct copies of the notice letter and proof of notice are attached hereto.

Ocean Munds-Drv SUBSCRIBED AND SWORN to before me this 25th day of Uplu 2007 by Ocean Munds-I OFFICIAL SEAL Olivia Ita NOTARY PUBLIC hr. STATE OF NEW MEXICO My Commission Expires: Notary Public

My Commission Expires:

5-10-08

BEFORE THE OIL CONSERVATION DIVISON Santa Fe, New Mexico Case No. <u>13960</u>....Exhibit No. 5 Submitted by: <u>Parallel Petroleum Corp.</u> Hearing Date: <u>July 26, 2007</u>

EXHIBIT A

APPLICATION OF PARALLEL PETROLEUM CORPORATION. FOR COMPULSORY POOLING S/2 OF SECTION 9, TOWNSHIP 15 SOUTH, RANGE 25 EAST, N.M.P.M. CHAVES COUNTY, NEW MEXICO.

Rebecca L. Tedischi 550 Mound Ave. St. Paul, MN 55126

John M. Leverett P.O. Box 1654 Newport Beach, CA 92659

Bob R. Leverett and Mary Leverett, Individually and as Trustees of the Leverett Living Trust, dated January 20, 1984 2328 E. Meadowgrass Meridian, Idaho 83646


Margie L. Mara 1385 Sunnyside Clovis, CA 93612

Sue E. Owen P.O. Box 34 Payson, AZ 85547


Joe B. Leverett, Jr. 11505 Leibacher Norwalk, CA 90650

New Mexico Department of Transportation Attn: Secretary Rhonda G. Faught P.O. Box 1149 Santa Fe, NM 87504-1149

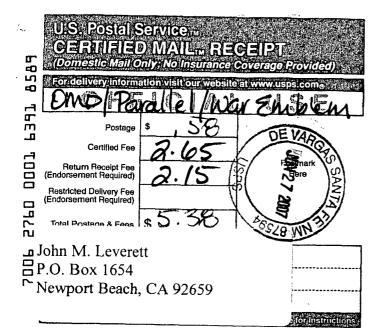
> APPLICATION, Page 3




SENDER COMPLETE THIS SECTION	
 Complete items 1, 2, and 3. Also complete item 4 if Restricted Delivery is desired. Print your name and address on the reverse so that we can return the card to you. Attach this card to the back of the mallplece, or on the front if space permits. 1. Article Addressed to: Bob R. Leverett and Mary Leverett, Individually and as Trustees of the Leverett Living Trust, 	A. Signaturer Bob Accord Agent A gent Addressee B. Received by (<i>Printed Name</i>) C. Date of Delivery Bob ACCORDETA 7 2 05 D. Is delivery address different from item 1? Yes If YES, enter delivery address below: No
2328 E. Meadowgrass Meridian, Idaho 83646	 3. Service Type Certified Mail Registered Insured Mail C.O.D. Restricted Delivery? (Extra Fee) Yes
2. Article Number (Transfer from service label) 7006 2760	0001 6391 8596
PS Form 3811, February 2004 Domestic Retu	Im Receipt 102595-02-M-1540




Nin dau Loor voo	
 SENDER: COMPLETE THIS SECTION Complete items 1, 2, and 3. Also complete item 4 if Restricted Delivery is desired. Print your name and address on the reverse so that we can return the card to you. Attach this card to the back of the mailpiece, or on the front if space permits. 1. Article Addressed to: Joe B. Leverett, Jr. 11505 Leibacher 	A. Signature X Sulla Allers Agent A. Beceived by (Printed Name) C. Date of Delivery D. Is delivery address different from item 1? Yes If YES, enter delivery address below: No
Norwalk, CA 90650	Service Type Acertified Mail Express Mail Registered Scentral Insured Mail C.O.D.
	4. Restricted Delivery? (Extra Fee)
2. Article Number (Transfer from service label) 7006 276	0 0001 6391 8656
PS Form 3811, February 2004 Domestic Retu	um Receipt 102595-02-M-1540

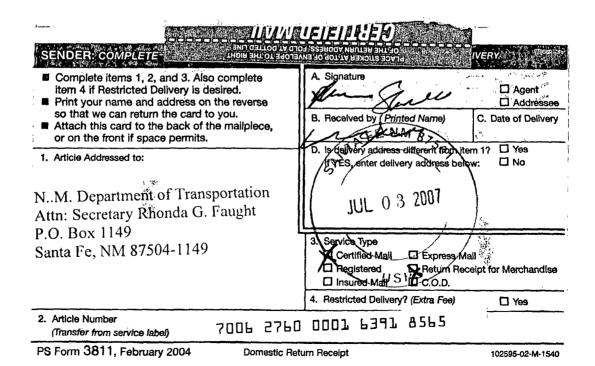



SENDER: COMPLETERTING STATES	
 Complete items 1, 2, and 3. Also complete item 4 if Restricted Delivery is desired. Print your name and address on the reverse so that we can return the card to you. Attach this card to the back of the mailplece, or on the front if space permits. 	A-Signature X MAM (2020) Agent Addressee B. Received by (Printed Name) C. Date of Delivery D. Is delivery address different from item 1? Yes
1. Article Addressed to: John M. Leverett P.O. Box 1654	If YES, enter delivery address below: No
Newport Beach, CA 92659	3. Service Type Certified Mali Express Mali Registered Return Receipt for Merchandise Insured Mali C.O.D.
2. Article Number 7006 2760 (Transfer from service label)	4. Restricted Delivery? (Extra Fee) I Yes I 0001 6391 8589
PS Form 3811, February 2004 Domestic Ret	urn Receipt 102595-02-M-1540



 \bigcirc







	REALING LICOLIVATION	SERUCA NRUTER ENT TO		na to sta dat si ta tati
 SENDER HOOMPHENETISES Complete items 1, 2, and 3. Als item 4 if Restricted Delivery is d Print your name and address or so that we can return the card t Attach this card to the back of t or on the front if space permits. Article Addressed to: 	n/ON o complete esired. 1 the reverse o you. he mailpiece,	A. Signature X. Chick B. Received by (Phn Ed., $4h$, $5c$ D. Is delivery address	elve	Agent Addressee Date of Delivery Y U Yes No
Sue E. Owen P.O. Box 34 Payson, AZ 85547		3. Service Type Certified Mail Registered	Express Mail Return Receip C.O.D.	t for Merchandise
		4. Restricted Delivery	/? (Extra Fee)	🛛 Yes
2. Article Number (Transfer from service label)	7006 2760	0007 6397	8678	
PS Form 3811, February 2004	Domestic Ret	urn Receipt		102595-02-M-1540

RETURN RECEIPT S. Postal Service RTIFIED MAIL RECEIPT P.O. Box-2208 Santa Fe, NM 87504-2208 110 North Guadalupe Suite 1 Santa Fe, NM 87501 **L391 8572** HOLLAND& HART_ IST NOTICE 07-1 2ND NOTICE 07-1 RETURN Postage Certified Fee 1000 Postmark Here Return Receipt Fee (Endorsement Required) Restricted Delivery Fee (Endorsement Required) 2760 \$ Total Postage US Rebecca L. Tedischi 550 Mound Ave. の時代の中本からのの St. Paul, MN 55126 for Instruc 7006 2760 0001 6391 8572 Hasler Mailed From 87504 \$05.380 06/27/2007 016H16505669

AFFIDAVIT OF PUBLICATION STATE OF NEW MEXICO

I, Fran Saunders Legals Clerk

Of the Roswell Daily Record, a daily newspaper published at Roswell, New Mexico do solemnly swear that the clipping hereto attached was published in the regular and entire issue of said paper and not in a supplement thereof for a period of:

one time

beginning with the issue dated

July 1st 2007

and ending with the issue dated

July	1st	2007

nders

Clerk

Sworn and subscribed to before me

this 2nd day of July 2007

Notary Public

My Commission expires June 13, 2010

(SEAL)

<text><section-header><section-header><text><text><text><text><text><text></text></text></text></text></text></text></section-header></section-header></text>		. 25
<section-header><section-header><section-header><text><text><text><text><text></text></text></text></text></text></section-header></section-header></section-header>	Publish July 1 2007	
<section-header><section-header><text><text><text><text><text></text></text></text></text></text></section-header></section-header>		
ENERGY, MINERALS AND NATURAL RESOURCES DEPARTMENT DICCONSERVATION DIVISION SANTA FE. NEW MEXICO. The State of New Mexico through its Oil Conservation Division hereby gives notice pursuant to aw and the hules and Regulations of the Division of the fol- isoring oublic hearing to be held at 815 A.M. on July 26, 2007, in the Oil Con- servation Division Hearing Room at 1220 South SI. Francis, Santa Fe. New Mexico, before an examiner, duly appoint for the hearing. If you are an individ- ual with a disability who is in need of a reader, amplifier, quilled sign language interpreter, or any other form of auxiliary aid or service to attend or participate in the hearing, please contact: Forene Davidson at 505-476-3458 or through the New Mexico Relay Network, 1-800-669-1778 by July 16, 2007, Public documents including the agenda and minutes, can be provided in various ac accessible forms. Please contact Forene Davidson if a summary or other type of accessible forms. Please contact Forene Davidson if a summary or other type of accessible forms. Please contact Forene Davidson if a summary or other type of accessible forms is needed. NOTE: All land descriptions herein refer to the New Mexico Principal Meridian whether or nol so stated.). Application of Parallel Petroleum Corporation for compulsory pooling. Chaves fourty New Mexico. To Rebecca L. Tedischi, John M. Leverett, Bob R. Lev- erett, Mary Leverett, Maraje L. Mara, Sue E.Owen, Joe B. Leverett, Jr. and N. Dept of Transportation or their successors, heirs or devises. Application in the above styled cause seeks an order pooling all mineral interests from the surface to the basis of the Wolfcamp formation in the following described space ing and proration units located in the SQL Section 9. Township 15 South Range 25 East, M.M.M., Chaves County, New Mexico the SQC in all forma- tions and/or pools developed on 320 acres spacing. Said unit is to be dedicated to fix deriblem fix25.9 Fed Com Well No.1 to be diffed at a surface to an in B80 feet from the	NOTICE OF PUBLICATION	2
ENERGY, MINERALS AND NATURAL RESOURCES DEPARTMENT DICCONSERVATION DIVISION SANTA FE. NEW MEXICO. The State of New Mexico through its Oil Conservation Division hereby gives notice pursuant to aw and the hules and Regulations of the Division of the fol- isoring oublic hearing to be held at 815 A.M. on July 26, 2007, in the Oil Con- servation Division Hearing Room at 1220 South SI. Francis, Santa Fe. New Mexico, before an examiner, duly appoint for the hearing. If you are an individ- ual with a disability who is in need of a reader, amplifier, quilled sign language interpreter, or any other form of auxiliary aid or service to attend or participate in the hearing, please contact: Forene Davidson at 505-476-3458 or through the New Mexico Relay Network, 1-800-669-1778 by July 16, 2007, Public documents including the agenda and minutes, can be provided in various ac accessible forms. Please contact Forene Davidson if a summary or other type of accessible forms. Please contact Forene Davidson if a summary or other type of accessible forms. Please contact Forene Davidson if a summary or other type of accessible forms is needed. NOTE: All land descriptions herein refer to the New Mexico Principal Meridian whether or nol so stated.). Application of Parallel Petroleum Corporation for compulsory pooling. Chaves fourty New Mexico. To Rebecca L. Tedischi, John M. Leverett, Bob R. Lev- erett, Mary Leverett, Maraje L. Mara, Sue E.Owen, Joe B. Leverett, Jr. and N. Dept of Transportation or their successors, heirs or devises. Application in the above styled cause seeks an order pooling all mineral interests from the surface to the basis of the Wolfcamp formation in the following described space ing and proration units located in the SQL Section 9. Township 15 South Range 25 East, M.M.M., Chaves County, New Mexico the SQC in all forma- tions and/or pools developed on 320 acres spacing. Said unit is to be dedicated to fix deriblem fix25.9 Fed Com Well No.1 to be diffed at a surface to an in B80 feet from the		
OILCONSERVATION DIVISION SANTA FE, NEW MEXICO The State of New, Mexico through its OIL Conservation Division hereby gives notice pursuant to law and the Rules and Regulations of the Division of the tol- lowing public hearing to be held at 8:15 A.M. on July 26, 2007, in the OIL Con- servation Division Hearing Room at 1220 South St. Francis, Santa Fe. New Mexico before an examiner duly appoint for the hearing: If you are an individ- ul with a disability who is in need of a reader, amplifier, guilified sign language interpreter, or any other form of auxiliary aid or service to attend or participate in the hearing, please contact. Florene Davidson is 505-476-3458 or through in the hearing, please contact. Florene Davidson is 505-476-3458 or through the New Mexico Relay Network, 1:800-659-1779 by July 16, 2007, Public documents including the agenda and minutes, can be provided in various ac cassible forms. Please contact Florene Davidson if a summary or other type of accessible forms. Please contact Florene Davidson by the second state of the second accessible forms. Please contact Florene Davidson by the second state of the second accessible form is needed. NOTE: All land descriptions herein refer to the New Mexico Principal Meridian whether or not so stated. ONE Florence Terret Second	STATE OF NEW MEXICO	
The State of New Mexico through its Oil Conservation Division hereby gives noice pursuant to law and the Pules and Regulations of the Division of the following public hearing to be held at 815 A.M. on July 26, 2007, in the Oil Conservation Division Heering, Room, at 1220 South St. Francis, Santa Fe, New Mexico before an examiner, duly appoint for the hearing, if you are an individe and with a disability who is in need of a reader, amplifier, dulified sign language interpreter, or any other form of auxiliary aid or service to attend or participate in the bearing, please contact. Forene Davidson at 505-476-3458 or through the New Mexico Relay Network, 1800-659-1779 by July 16, 2007, Public documents including the agenda and minutes, can be provided in various ac assistle forms. Please contact Florene Davidson if a summary or other type of accessible forms. Please contact Florene Davidson if a summary or other type of accessible form is needed.	ENERGY, MINERALS AND NATURAL RESOURCES DEPARTMENT	22
The Stale of New, Mexico through its Oil Conservation Division hereby gives notice pursuant to law and the Rules and Regulations of the Division of the totomic public hearing to be held at 815 A.M. on July 26, 2007, in the Oil Conservation Division Hearing Room at 1220 South St. Francis, Santa Fe. New Mexico before an examiner duly appoint for the hearing: If you are an individual with a disability who is in need of a reader, amplifier, guilled sign language interpreter, any other form of auxiliary aid or service to attend or participate in the hearing, please contact. Forene Davidson at 505-476-3458 or through the New Mexico Relay Network, 1-800-689 1779 by July 16, 2007, Public documents including the agenda and minutes, can be provided in various ac oassible forms. Please contact Forene Davidson it a summary or other type of accessible forms. Please contact Forene Davidson it a summary or other type of accessible form is needed.		15
notice pursuant to taw and the Rules and Regulations of the Division of the tollowing public hearing to be held at 815 A.M. on July 26. 2007. In the OI Conservation Division Hearing, Room at 1220 South St. Francis, Santa Fe, New Mexico, before, an examiner, duly appoint for the hearing: If you are an individual with a disability who is in need of a reader, amplifier, quilifed sign language interpreter, or any other form of auxiliary aid or service to attend or participate in the hearing, please contact. Florene Davidson at 505–476.3458 or through the New Mexico, Relay, Network, 1-800-659 1779 by July 16, 2007. Public documents including the agenda and minutes, can be provided in various ac cassible forms. Please contact Florene Davidson if a summary or other type of accessible form is needed. STATE OF NEW MEXICO TO: All named parties and persons having any right, the interest or claim in the foltowing cases and notice to the public. (NOTE: All land descriptions herein refer to the New Mexico Principal Meridian whether or not so stated.) Application of Parallel Petroleum Corporation for compulsory pooling. Chaves County New Mexico. To: Rebecca L. Tedischi, John M. Leverett, Bob R. Leverett, Nany Leverett, Margie L. Mara, Sue E. Owen, Joe B. Leverett, Jr. and N.M. Dept. of Transportation, or their successors, heirs, of devices. Application in the above styled cause seeks an order pooling all immeral interests from the surface to the base of the Wolcamp formation in the following described spacing and proration units located in the S2 of Section 9. Township 15 South, Range 25 East, NMPM. Chaves: County, New Mexico, the S2; of all formation state location 1880 feet from the South line and 660 feet from the West line of Section 9. Township 15 South, Range 25 East, NMPM. Chaves: County, New Mexico, the S2; of all formation state location 1880 feet from the South line and 190 feet from the East line of Section 9. Township 15 South, Range 25 East, NMPM. Chaves: County, New Mexico, the S2; of all	SANTA FE, NEW MEXICO	
notice pursuant to taw and the Rules and Regulations of the Division of the tollowing public hearing to be held at 815 A.M. on July 26. 2007. In the OI Conservation Division Hearing, Room at 1220 South St. Francis, Santa Fe, New Mexico, before, an examiner, duly appoint for the hearing: If you are an individual with a disability who is in need of a reader, amplifier, quilifed sign language interpreter, or any other form of auxiliary aid or service to attend or participate in the hearing, please contact. Florene Davidson at 505–476.3458 or through the New Mexico, Relay, Network, 1-800-659 1779 by July 16, 2007. Public documents including the agenda and minutes, can be provided in various ac cassible forms. Please contact Florene Davidson if a summary or other type of accessible form is needed. STATE OF NEW MEXICO TO: All named parties and persons having any right, the interest or claim in the foltowing cases and notice to the public. (NOTE: All land descriptions herein refer to the New Mexico Principal Meridian whether or not so stated.) Application of Parallel Petroleum Corporation for compulsory pooling. Chaves County New Mexico. To: Rebecca L. Tedischi, John M. Leverett, Bob R. Leverett, Nany Leverett, Margie L. Mara, Sue E. Owen, Joe B. Leverett, Jr. and N.M. Dept. of Transportation, or their successors, heirs, of devices. Application in the above styled cause seeks an order pooling all immeral interests from the surface to the base of the Wolcamp formation in the following described spacing and proration units located in the S2 of Section 9. Township 15 South, Range 25 East, NMPM. Chaves: County, New Mexico, the S2; of all formation state location 1880 feet from the South line and 660 feet from the West line of Section 9. Township 15 South, Range 25 East, NMPM. Chaves: County, New Mexico, the S2; of all formation state location 1880 feet from the South line and 190 feet from the East line of Section 9. Township 15 South, Range 25 East, NMPM. Chaves: County, New Mexico, the S2; of all		÷.
lowing public hearing to be held at 815 A.M. on July 26, 2007. In the Oil Con- servation Division, Hearing, Room at 1220 South St. Francis, Santa Fe. New Mexico: before an examiner duly appoint for the hearing: If you are an individ- ual with a disability who is in need of a reader, amplifier, gillified sign, language interpreter, or any other form of auxiliary aid or service to attend or participate in the hearing, please contact. Florere Davidson at 505-476-3458 or through the New Mexico: Retay Network, 1800-659-1779 by July 16, 2007. Public documents including the agenda and minutes, can be provided in various ac- cessible forms. Please contact Florere Davidson if a summary or other type of accessible form is needed. STATE OF NEW MEXICO TO: All named parties and persons in having any right, title, interest or claim in the following cases and notice to the public. NOTE: All land descriptions herein refer to the New Mexico Principal Meridian whether or not so stated.] CASE 13960: Application of Parallel Petroleum Corporation for compulsory pooling. Chaves County, New Mexico: To: Rebecca L. Tedischi, John M. Leverett, Bob R. Lev- erett, Mary Leverett, Margie L. Mara, Sue E.Oven, Joe B. Leverett, Jr. and N.M. Dept. of Transportation, or their successors, heirs or devises. Applicant in the above styled cause seeks an order pooling all mineral interests from the surface to the base of the Wolfcamp formation in the following described spac- ing and proration units located in the S2. of Section 9, Township 15. South, Range 25 East, NMPM, Chaves County, New Mexico to test any and all formation poils developed on 320-acre spacing. Said unit is to be declocated to its War Emblem 1525 9 Fed Com Well.No. 1 to be drilled at a surface loca- tion 1880 feet from the South line and 190 feet from the East line of Section 9, Township 15. South, Range 25 East, NMPM, Chaves County, New Mexico to test any and all ormations from the south line and 190 feet from the East line of Section 9, Township 15. South, Range 25 East, AMPM, Ch		
servation Division Hearing, Room at 1220 South St. Francis, Santa Fe, New Mexico, before, en, examiner, duly appoint for the hearing: If you are an individual with a disability wito is in need of a reader, amplifier, guillifed sign language interpreter, or any other, torm of auxiliary aid or service to attend or participate in the hearing, please contact: Florene Davidson at 505–476-3458 or through the New Mexico Relay Network, 1-800-659-1779 by July 16, 2007. Public documents including the agenda and minutes, can be provided in various accessible forms. Please contact Florene Davidson if a summary or other type of accessible form is needed. STATE OF NEW MEXICO TO: All named parties and persons having any right, title, interest or claim in the foltowing cases and notice to the public. (NOTE: All land descriptions herein refer to the New Mexico, Principal Mendian whether or not so stated.) CASE 13960 Application of Parallel Petroleum Corporation for compulsory pooling. Chaves County, New Mexico, To: Rebecca L. Tedischi, John M. Leverett, Bob R. Leverett, Mary Leverett, Margie L. Mara, Sue E. Owen, Joe B. Leverett, Ira and N.M. Dept. of Transportation or their successors, heirs or devises. Applicant in the above styled cause seeks an order, pooling all immeral interests from the surface to the Wolf camp. To: We Mexico, To: New Scion 9, To: Newship 15. South, Range 25 East, N.M.P.M., Chaves County, New Mexico, the S2, for all formations and/or pools developed on 320-are spacing. Said unit is to be decleated to its Wave Emblem 1525.9 Fed Com Weil No. 1 to be duiled at a surface location 1880 feet from the Surface biome and 660 feet from the Weat interior the Wave conting. New Mexico to test any and all ormations from the surface to developed on 320-are spacing. Said unit is to be decleated to its Wave Emblem 1525.9 Fed Com Weil No. 1 to be duiled at a surface location 1880 feet from the Weat interior to the state of Newsino 1880 feet from the South, Range 25 East, NMPM, Chaves County, New Mexico to test any		
Mexico before an examiner duly appoint for the hearing: If you are an individual with a disability with is in need of a reader, amplifer, guillifed sign language interpreter, or any other form of auxiliary aid or service to attend or participate interpreter, or any other form of auxiliary aid or service to attend or participate in the hearing, please contact. Florene Davidson it 505-476-3458 or through the New Mexico Retay Network, 1-800-659-1779 by July 16, 2007. Public documents including the agenda and minutes, can be provided in various accessible forms. Please contact Florene Davidson if a summary or other type of accessible form is needed. STATE OF NEW MEXICO TO: All named parties and persons having any right, the interest or claim in the following cases and notice to the public. (NOTE: All land descriptions herein refer to the New Mexico Principal Meridian whether or not so stated.) State of the resons in a notice to the public. (NOTE: All land descriptions herein refer to the New Mexico Principal Meridian whether or not so stated.) Application of, Parallel Petroleum Corporation for compulsory pooling. Chaves County, New Mexico, To: Rebecca L. Tedischi, John M. Leverett, Jr. and N.M. Dept. of Transportation or their successors, heirs or devises. Applicant in the above styled cause seeks an order pooling all mineral interests from the surface to the base of the Wolfcamp formation in the following described spacing and proration units located in the 3/2 of Section 9. Township 15 South, Range 25 East, N.M.P.M. Chaves County, New Mexico, the S/2 for all formation strates location 1880 feet from the Section 1880 feet from the South line and 190 feet from the Section 1880 feet from the Secti		
 ual with a disability who is in need of a reader, amplifier, quilifed sign language interpreter, or, any, other, form of auxiliary aid or service to attend or participate in the hearing, please contact. Florene Davidson at 505-476-3458 or through the New Mexico Relay. Network, 1:800-659-1779 by July 16. 2007. Public documents including the agenda and minutes, can be provided in various accessible forms. Please contact Florene Davidson if a summary or other type of accessible forms is needed. STATE OF NEW MEXICO TO: All named parties and persons: having any right, title interest or claim in the following cases: and notice to the public. (NOTE: All land descriptions herein refer to the New Mexico Principal Meridian whether or not so stated.) CASE 13960: Application of, Parallel Petroleum Corporation for compulsory pooling. Chaves county New Mexico. To: Rebecca L. Tedischi, John M. Leverett, Bob R. Leverett, Mary Leverett, Margie L. Mara, Sue E. Owen, Joe B. Leverett, Jr. and N.M. Dept. of Transportation, or their successors, heirs, or devises. Application in the Wolfcamp formation in the following described spacing and proration units located in the S2 of Section 9. Township 15 South, Range 25 East. N.M.P.M. Chaves County New Mexico the S2 of Section 9. Township 15 South, Range 25 East. N.M.P.M. Chaves County New Mexico the S2 of Section 9. Township 15 South, Range 25 East. N.M.P.M. Chaves County New Mexico the S2 of Section 9. Township 15 South, Range 25 East. N.M.P.M. Chaves County New Mexico the S2 of Section 9. Township 15 South, Range 25 East. N.M.P.M. Chaves County New Mexico the S2 for all formation in the South line and 600 feet from the East line of Section 9. Township 15 South, Range 25 East. N.M.P.M. Chaves County New Mexico the S2 for all formation in 1880 feet from the South line and 600 feet from the East line of Section 9. Township 15 South, Range 25 East. N.M.P.M. Chaves County, New Mexico the s32 for all formation for South line and 600 feet from the E		
Interpreter, or any other form of auxiliary aid or service to attend or participate in the hearing, please contact. Florene Davidson at 505-476.9458 or through the New Mexico Relay Network, 1-800-659-1779 by July 16, 2007. Public documents including the agenda and minutes, can be provided in various ac cessible forms. Please contact Florene Davidson if a summary or other type of accessible form is needed. STATE OF NEW MEXICO TO. All named panies and persons having any right, title, intereet or claim in the following cases and notice to the public. (NOTE: All land descriptions herein refer to the New Mexico Principal Mendian whether or not so stated.) CASE 13960: Application of Parallel Petroleum Corporation for compulsory pooling. Chaves County New Mexico, To: Rebecca L. Tedischi, John M. Leverett, Bob R. Lev- erett. Mary Leverett, Margie L. Mara, Sue E.Owen, Joe B. Leverett, Jr. and N.M. Dept. of Transportation or their successors, heirs or devises. Applicant in the above styled cause seeks an order pooling all mineral interests from the surface to the base of the Wolfcamp formation in the following described spac- ing and proration units located in the S2 of Section 9. Township 15 South, Range 25 East. N.M.P.M. Chaves County New Mexico, the S/2 for all forma- tions and/or pools developed on 320-acre spacing. Said unit is to be dedicated to the Base of the Wolfcamp formation point. 1880 feet from the South line and 660 feet from the West line and a bottomhole location. 880 feet rom the South line and 690 feet from the East line of Section 9. Township 15 South, Range 25. East. A penetration point 1880 feet rom the South line and 660 feet from the West line and a bottomhole location. 880 feet rom the South line and 660 feet from the East line of Section 9. Township 15 South, Range 25. East. NMPM. Chaves County, New Mexico to test any and all ormations from the South line and completing said well and the alloca- tion flags for the fool of dilling and completing said well and the alloca- on of the cost thereof as		
 In the hearing, please contact: Florene Davidson at 505-476 3458 or through the New Mexico Relay: Network, 1:800-659 1779 by July 16, 2007. Public documents including the agenda and minutes, can be provided in various ac cessible forms. Please contact Florene Davidson if a summary or other type of accessible form is needed. STATE OF NEW MEXICO TO: All named panies and persons having any right title, interest or claim in the following cases and netice to the public. (NOTE: All land descriptions herein refer to the New Mexico Principal Mendian whether or not so stated.). CASE 13960: Application of Parallel Petroleum Corporation for compulsory pooling. Chaves County, New Mexico. To: Rebecca L. Tedischi, John M. Léverett, Bob R. Leverett, Mary Leverett, Marge L. Mara, Sue E.Owen, Joe B. Leverett, Jr. and N.M. Dept. of Transportation or their successors, heirs or devises. Applicant in the above styled cause seeks an order pooling all: mineral interests from the surface to the Wolfcamp formation in the following described spacing and provation units located in the S/2 of Section 9. Township 15 South, Range 25 East. N.M.P.M. Chaves County, New Mexico, the S/2 for all formations and/or pools developed on 320 acre spacing. Said unit is to be dedicated to its Mar Emblem 1525.9 Fed Cóm Well No. 1 to be dilled at a surface location 1880 feet from the South line and 960 feet from the East line of Section 9. Township 15 South, Range 25 East. NMPM, Chaves County, New Mexico to test any and all ormations form the South line and 960 feet from the East line of Section 9. Township 15 South, Range 25 East. NMPM, Chaves County, New Mexico to test any and all ormations form the South line and 190 feet from the East line of Section 9. Township 15 South, Range 25 East. NMPM, Chaves County, New Mexico to test any and all ormations from the South line and 190 feet from the East line of Section 9. Township 15 South, Range 25 East. NMPM, Chaves County, New Mexico to test any and all ormations f		
 the New Mexico Relay Network, 1:800-669-1779 by July 16, 2007. Public documents including the agenda and minutes, can be provided in various accessible forms. Please contact Florene Davidson if a summary or other type of accessible form is needed. STATE OF NEW MEXICO TO. All named panies and persons having any right, title, interest or claim in the following cases and notice to the public. (NOTE: All land descriptions herein refer to the New Mexico Principal Mendian whether or not so stated.). CASE 13960. Application of Parallel Petroleum Corporation for compulsory pooling. Chaves County, New Mexico. To: Rebecca L. Tedischi, John M. Léverett, Bob R. Leverett, Mary Leverett, Margie L. Mara, Sue E.Owen, Joe B. Leverett, Jr. and N.M. Dept. of Transportation or their successors, heirs or devises. Applicant in the above styled cause seeks an order pooling all mineral interests from the surface to the base of the Wolfcamp formation in the following described space ing and proration units located in the S/2 of Section 9. Township 15 South, Range 25 East, N.M.P.M. (Chaves County New Mexico: the S/2 for all formation is fibe defined from the South line and 190 feet from the East line of Section 3. Township 15 South, Range 25 East, N.M.P.M. Chaves County, New Mexico to test any and all ormation from the South line and 660 feet from the West line and a bottomhole location. 1880 feet from the South line and 660 feet from the West line and a bottomhole location. 1880 feet from the South line and a contexpoletion sector 9. Township 15 South, Range 25 East, NMPM. Chaves County, New Mexico to test any and all ormations from the south line and a loo feet from the East line of Section 3. Township 15 South, Range 25 East, NMPM. Chaves County, New Mexico to test any and all ormations from the south line and a completing said well and the allocation of the cost thereof as well as actual operating costs and charges for supervision, designation, of Parallel Petroleum. Corporation as operat		
documents including the agenda and minutes, can be provided in various ac cessible forms. Please contact Florene Davidson if a summary or other type of accessible form is needed. STATE OF NEW MEXICO TO. All named panies and persons having any right title, interest or claim in the following cases and notice to the public. (NOTE: All land descriptions herein refer to the New Mexico Principal Mendian whether or nol so stated.) CASE 13960 Application of Parallel Petroleum Corporation for compulsory pooling. Chaves County, New Mexico, To: Rebecca L. Tedischi, John M. Leverett, Bob R. Lev- erett, Mary Leverett, Margie L. Mara, Sue E.Owen, Joe B. Leverett, Jr. and N.M. Dept. of Transportation or their successors, heirs of devises. Application the above styled cause seeks an order pooling all mineral interests from the surface to the base of the Wolfcamp formation in the following doscribed spac- ing and proration units located in the S/2 of Section 9. Township 15 South, Range 25 East, N.M.P.M., Chaves: County, New Mexico, the S/2 for all forma- ons and/or pools developed on 320 acres spacing. Said unit is to be dedicated to its Wat Ernblem 1525 9 Fed Com Well No. 1 to be drilled at a surface loca- tion 1880 feet from the West line and a bottomhole location. 1880 feet from the South, Range 25 East, a penetration point, 1880 feet from the South line and 660 feet from the West line and a bottomhole location. 1880 feet from the South, Range 25 East, MPM Chaves County, New Mexico to test any and all ormations from the surface to dhe base of the Wolfcamp formation. Also to be ormations from the acts of drilling and completing said well and the alloca- on of the cost thereof as well as actual operating costs and charges for super- sison, designation, of Parallel Petroleum. Corporation as operator of the well- and the adverted the well- south well well on the will said area is located 5 miles onthwest of Lake Arthur, New Mexico.		
Gassible forms. Y Please contact Florene Davidson if a summary or other type of accessible form is needed. STATE OF NEW MEXICO TO: All named parties and persons having any right, title interest or claim in the following cases and notice to the public. (NOTE: All land descriptions herein refer to the New Mexico Principal Meridian whether or not so stated.) CASE 13960: Application of Parallel Petroleum Corporation for compulsory pooling. Chaves County New Mexico. To: Rebecca L. Tedischi, John M. Leverett, Bob R. Leverett, Mary Leverett, Margie L. Mara, Sue E. Owen? Joe 'B. Leverett, Jr. and N.M. Dept. of Transportation, or their successors, heirs, of devises. Application units located in the S2 of Section 9. Township '15 South, Range 25 East. N.M.P.M., Chaves County, New Mexico in Sociated on S20 acres spacing. Said unit is to be dedicated to the Weitform the South line and 660 feet from the Weit line and a bottomhole location. 1880 feet from the South line and 660 feet from the West line and a bottomhole location. 1880 feet from the South line and 660 feet from the West line and a bottomhole location. 1880 feet from the South line and 660 feet from the West line and a bottomhole location. 1880 feet from the South line and 660 feet from the West line and a bottomhole location. 1880 feet from the Base of the Wolfcamp formation point is 1880 feet from the South line and 660 feet from the West line and a bottomhole location. 1880 feet from the Base of the Wolfcamp formation point is a bediened for the South line and 660 feet from the West line and a bottomhole location. 1880 feet from the Base of the Wolfcamp formation as operator of the well and the allocation diversition and the allocation of the cost of dilling and completing said well and the allocation of the cost thereof as well as actual operating costs and charges for supervision, designation, of Parallel Petroleum. Corporation as operator of the well and the allocation. The West line and a content formation. Also to be considered will be the cost of di		
accessible form is needed: STATE OF NEW MEXICO TO. All named panies and persons having any right, title, intereet or claim in the following cases and notice to the public. (NOTE: All land descriptions herein refer to the New Mexico Principal Mendian whether or not so stated.) CASE 13960: Application of Parallel Petroleum Corporation for compulsory pooling. Chaves County New Mexico, To: Rebecca L. Tedischi, John M. Leverett, Bob R. Lev- erett. Many Leverett, Margie L. Mara, Sue E. Owen, Joe B. Leverett, Jr. and NM. Dept. of Transportation or their successors, heirs or devises. Applicant in the above styled cause seeks an order pooling all mineral interests from the surface to the base of the Wolfcamp formation in the following described spac- ing and proration units located in the S2 of Section 9. Township 15 South, Range 25 East, N.M.P.M. Chaves County, New Mexico, the S/2 for all forma- tions and/or pools developed on 320 acre spacing. Said unit is to be dedicated to the Margine E. South, Tenge 25. East, a penetration point, 1880 feet from the South line and 90 feet from the East line of Section 9. South, Range 25 East, N.M.P.M. Chaves County, New Mexico, the S/2 for all forma- tions and/or pools developed on 320 acre spacing. Said unit is to be dedicated to the War Emblem 1525 9 Fed Com Well No. 1 to be drilled at a surface loca- tion 1880 feet from the South line and 90 feet from the East line of Section 9. South, Range 25 East, N.M.P.M. Chaves County, New Mexico, the station of section 19. South line and 660 feet from the West line and a bottomhole location. 1880 feet from the South line and 600 feet from the East line of Section 9. South, Range 25 East, NMEM, Chaves County, New Mexico, the station of section 9. South, Range 25 East, NMEM, Chaves County, New Mexico to test any and all ormations from the cost of drilling and completing said well and the alloca- tion designation of Parallel Petroleum. Corporation as operator of the well and the advertur. New Mexico. Given under		
All named parties and persons having any right title, interest or claim in the following cases and notice to the public. (NOTE: All land descriptions herein refer to the New Mexico Principal Mendian whether or not so stated.) CASE 13960 Application of Parallel Petroleum Corporation for compulsory pooling. Chaves County: New Mexico. To: Rebecca L. Tedischi, John M. Leverett, Bob R. Lev- erett, Mary Leverett, Margie L. Mara; Sue E.Owen, Joe B. Leverett, Jr and N.M. Dept. of Transportation or their successors, heirs of devises. Application the above styled cause seeks an order pooling all: mineral interests from the surface: to the base of the Wolfcamp formation in the following described spac- ing and proration units located in the S/2 of Section 9. Township 15 South, Range 25 East, N.M.P.M., Chaves: County, New Mexico: the S/2 for all forma- tion 1880 (elet from the Sect of Ded Illied at a surface loca- tion 1880 (elet from the West line and a bottomhole location 1880 feet from the South, Range 25. East, a penetration, point, 1880 feet from the South, Range 25. East, a penetration, point, 1880 feet from the South, Range 25. East, a penetration, point, 1880 feet from the South, Range 25. East, M.M.P.M. Chaves County, New Mexico: to test any and all ormations from the surface to dhe base of the Wolfcamp formation. Also to be formations from the surface to dhe base of the Wolfcamp formation. Also to be originated will be the cost of chilling and completing said well and the alloca- tion of the cost thereof as well as actual operating costs and charges for super- rision, designation, of Parallel Petroleum. Corporation as operator of the well- ind the Ather. New Mexico.		3
All named parties and persons having any right title, interest or claim in the following cases and notice to the public. (NOTE: All land descriptions herein refer to the New Mexico Principal Mendian whether or not so stated.) CASE 13960 Application of Parallel Petroleum Corporation for compulsory pooling. Chaves County: New Mexico. To: Rebecca L. Tedischi, John M. Leverett, Bob R. Lev- erett, Mary Leverett, Margie L. Mara; Sue E.Owen, Joe B. Leverett, Jr and N.M. Dept. of Transportation or their successors, heirs of devises. Application the above styled cause seeks an order pooling all: mineral interests from the surface: to the base of the Wolfcamp formation in the following described spac- ing and proration units located in the S/2 of Section 9. Township 15 South, Range 25 East, N.M.P.M., Chaves: County, New Mexico: the S/2 for all forma- tion 1880 (elet from the Sect of Ded Illied at a surface loca- tion 1880 (elet from the West line and a bottomhole location 1880 feet from the South, Range 25. East, a penetration, point, 1880 feet from the South, Range 25. East, a penetration, point, 1880 feet from the South, Range 25. East, a penetration, point, 1880 feet from the South, Range 25. East, M.M.P.M. Chaves County, New Mexico: to test any and all ormations from the surface to dhe base of the Wolfcamp formation. Also to be formations from the surface to dhe base of the Wolfcamp formation. Also to be originated will be the cost of chilling and completing said well and the alloca- tion of the cost thereof as well as actual operating costs and charges for super- rision, designation, of Parallel Petroleum. Corporation as operator of the well- ind the Ather. New Mexico.		
having any right, title, interest or claim in the following cases and notice to the public. (NOTE: All land descriptions herein refer to the New Mexico Principal Meridian whether or not so stated.) CASE 13960 Application of Parallel Petroleum Corporation for compulsory pooling. Chaves County New Mexico. To: Rebecca L. Tedischi, John M. Leverett, Bob R. Lev- erett, Mary Leverett, Margie L. Mara, Sue E. Oven? Joe B. Leverett, Jr. and N.M. Dept. of Transportation; or their successors, heirs, of devises. Applicatin the above styled cause seeks an order pooling all: mineral interests from the above styled cause seeks an order pooling all: mineral interests from the surface: to the base of the Wolfcamp formation in the following described spac- ing and proration units located in the S2 of Section 9. Township 15 South, Range 25 East, N.M.P.M.: Chaves County, New Mexico: the S/2 for all forma- tions and/or pools developed on 320 acre spacing. Said unit is to be dedicated to its War Emblem 11525 9 Fed Com Well No. 1 to be drilled at a surface loca- tion 1880 feel from the South line and 190 feet from the East line of Section 8. Township, 15 South, Range 25 East, a penetration, point 1880 feet, from the South line and 660 feet from the West line and a bottomhole location. 1880 feet from the South line and 660 feet from the East line of Section 9. Township 15 South, Range 25 East, NMPM. Chaves County, New Mexico to test any and all ormations from the surface to de base of the Wolfcamp formation. Also to be domations from the cast of drilling and completing said well and the alloca- tion of the cost if drilling and completing said well and the alloca- tion of the cost if drilling and completing said well and the alloca- tion of the cost if drilling and completing said well and the alloca- tion of the cost if drilling and completing said well and the alloca- tion of the cost if drilling and completing said well and the alloca- tion of the cost if drilling and completing said well and the alloca- tion of the cost if drilling	STATE OF NEW MEXICO TO:	
or claim in the following cases and notice to the public. (NOTE: All land descriptions herein refer to the New Mexico Principal Mendian whether or not so stated.) CASE 13960: Application of Parallel Petroleum Corporation for compulsory pooling. Chaves County New Mexico, To: Rebecca L. Tedischi, John M. Leverett, Bob R. Lev- erett. Many Leverett, Margie L. Mara, Sue E. Owen, Joe B. Leverett, Jr. and NM. Dept. of Transportation or their successors, heirs or devises. Application the above styled cause seeks an order pooling all mineral interests from the surface to the base of the Wolfcamp formation in the following described spac- ing and proration units located in the S2 of Section 9. Township 15 South, Range 25 East. N.M.P.M. Chaves County New Mexico: the S/2 for all forma- tions and/or pools developed on 320 acre spacing. Said unit is to be dedicated to the War Emblem 1525:9 Fed Com Well No. 1 to be drilled at a surface loca- tion 1880 feet from the South line and 190 feet from the East line of Section 9. South, Range 25 East, N.M.P.M. Chaves County, New Mexico the stat any and all ormship, 15 South, Range 25. East a penetration point 1880 feet from the South line and 660 feet from the West line and a bottomhole location. 1880 feet rom the South line and 600 feet from the East line of Section 9. South, Range 25 East, NMEM, Chaves County, New Mexico to test any and all ormations from the cost of drilling and completing said well and the alloca- tion designation. of Parallel Petroleum Corporation as operator of the well and the cost of drilling said well. Said area is located 5 miles on flave on the cost of drilling said well. Said area is located 5 miles on the well for the Kentovec in drilling said well. Said area is located 5 miles on the well on the kentovec on the date well. Said area is located 5 miles on the well for the well weico.	All named parties and persons	1
INOTE , All land descriptions herein refer to the New Mexico Principal Meridian whether or not so stated.) CASE 13960: Application of Parallel Petroleum Corporation for compulsory pooling, Chaves County, New Mexico, To: Rebecca L. Tedischi, John M. Leverett, Bob R. Leverett, Mary Leverett, Margie L. Mara, Sue E. Owen, Joe B. Leverett, Jr. and N.M. Dept. of Transportation or their successors, heirs or devises. Applicant in the above styled cause seeks an order pooling all: mineral interests from the surface to the base of the Wolfcamp formation in the following described spacing and proration units located in the Siz of Section 9. Township 15 South, Range 25 East, N.M.P.M. Chaves County, New Mexico, the Siz for all formations and/or pools developed on 320 acre spacing. Said unit is to be dedicated to the Mexico The South Range 25. East, a prest Com Well No. 1 to be drilled at a surface location 1880 feet from the South line and 900 feet from the East line of Section 9. Township 15 South, Range 25. East, M.M.P.M. Chaves County, New Mexico to test and a fill formations and/or pools developed on 320 acre spacing. Said unit is to be dedicated to its Mexic Emblem 1525:9 Fed Cóm Well No. 1 to be drilled at a surface location 1880 feet from the South line and 900 feet from the East line of Section 9. Township 15 South, Range 25. East, M.P.M. Chaves County, New Mexico to test any and all ormations from the south line and 900 feet from the Weat in a bottomhols location. 1800 feet from the South line and 960 feet from the Weat ine and a bottomhols location. Also to be considered will, be the cost of drilling and completing said well and the allocation of the cost of drilling and completing said well and the allocation of the well and the allocation. South we device to the weat indicated section formations from the well and charge for supervision, designation of Parallel Petroleum Corporation as operator of the well and the allocation. New Mexico I cake Arthur. New Mexico.	发达到 化乙酰氨基 谢·贾锡勒斯特利的现在分词 化乙酰基 "你了这个是,最后来说,你说是这个人的吗?" 无疑了,"如果,"	
(NOTE: All land descriptions herein refer to the New Mexico Principal Mendian whether or not so stated.) CASE 13960 : Application of Parallel Petroleum Corporation for compulsory pooling. Chaves county, New Mexico. To: Rebecca L. Tedischi, John M. Léverett, Bob R. Lev- erett: Mary Leverett, Margie L. Mara, Sue E.Owen, Joe B. Leverett, Jr. and NM. Dept of Transportation or their successors, heirs or devises. Application in the above styled cause seeks an order, pooling all mineral interests from the surface to the base of the Wolfcamp formation in the following described space, ng and proration units located in the S/2 of Section 9, Township 15 South, Range 25 East, N.M.P.M. (Chaves: County, New Mexico: the S/2 for all formation in 1800 feel from the South line and 190 feel from the East line of Section 8, Township 15 South, Range 25 East, a penetration point 1880 feet from the South line and 660 feel from the West line and a bottomhole location. 1880 feet rom the South line and 660 feet from the West line and a bottomhole location. 1880 feet rom the South line and 660 feet from the West line and a bottomhole location. 1880 feet rom the South line and 660 feet from the West line and a bottomhole location. 1880 feet rom the South line and 660 feet from the West line and a bottomhole location. 1880 feet rom the South line and 660 feet from the West line and a bottomhole location. 1890 feet rom the South line and 660 reet from the West line and a bottomhole location. 1890 feet rom the south line and 660 reet from the Bast line of Section 9, Township 15 South, Range 25 East. NMPM. Chaves County, New Mexico to test any and all ornations from the surface to the base of the Wolfcamp formation. Also to be considered will be the cost of chilling and completing said well and the alloca on of the cost thereof as well as actual operating costs and charges for super issio, designation, of Parallel Petroleum. Corporation as operator of the well and the Arbryte. New Mexico.		
whether or not so stated.) CASE 13960: Application of Parallel Petroleum Corporation for compulsory pooling, Chaves County, New Mexico, To: Rebecca L. Tedischi, John M. Léverett, Bob R. Lev- arett, Mary Leverett, Margie L. Mara, Sue E.Owen, Joe B. Leverett, Jr. and N.M. Dept. of Transportation or their successors, heirs of devises. Application the above styled cause seeks an order pooling all immeral interests from the surface to the base of the Wolfcamp formation in the following described spac- ng and proration units located in the S/2 of Section 9, Township 15 South, Range 25 East, N.M.P.M. (Chaves: County, New Mexico: the S/2 for all forma- ions and/or pools developed on 320 acre spacing. Said unit is to be dedicated o its Wat Emblem 1152:9 Fed Com Well No. 1 to be drilled at a surface loca- ion 1880 feet from the South line and 190 feet from the East line of Section 8, Township, 15 South, Range 25 East, a penetration point 1880 feet from the South line and 660 feet from the West line and a bottomhole location. 1880 feet rom the South line and 660 feet from the West line and a bottomhole location. 1880 feet rom the South line and 660 feet from the West line and a bottomhole location. 1880 feet rom the South line and 660 feet from the Bast line of Section 9, Township 15 South Range 25 East. NMPM Chaves County, New Mexico to test any and all ornations from the surface to the base of the Wolfcamp formation. Also to be considered will be the cost of drilling and competing said well and the alloca- ion of the cost thereof as well as actual operating costs and charges for super- ision, designation, of Parallel Petroleum. Corporation as operator of the well- and a charge for nek involved wideo. Given under the Seal of the State of New Mexico Oli Conservation	and notice to the public.	
whether or not so stated.) CASE 13960: Application of Parallel Petroleum Corporation for compulsory pooling, Chaves County, New Mexico, To: Rebecca L. Tedischi, John M. Léverett, Bob R. Lev- arett, Mary Leverett, Margie L. Mara, Sue E.Owen, Joe B. Leverett, Jr. and N.M. Dept. of Transportation or their successors, heirs of devises. Application the above styled cause seeks an order pooling all immeral interests from the surface to the base of the Wolfcamp formation in the following described spac- ng and proration units located in the S/2 of Section 9, Township 15 South, Range 25 East, N.M.P.M. (Chaves: County, New Mexico: the S/2 for all forma- ions and/or pools developed on 320 acre spacing. Said unit is to be dedicated o its Wat Emblem 1152:9 Fed Com Well No. 1 to be drilled at a surface loca- ion 1880 feet from the South line and 190 feet from the East line of Section 8, Township, 15 South, Range 25 East, a penetration point 1880 feet from the South line and 660 feet from the West line and a bottomhole location. 1880 feet rom the South line and 660 feet from the West line and a bottomhole location. 1880 feet rom the South line and 660 feet from the West line and a bottomhole location. 1880 feet rom the South line and 660 feet from the Bast line of Section 9, Township 15 South Range 25 East. NMPM Chaves County, New Mexico to test any and all ornations from the surface to the base of the Wolfcamp formation. Also to be considered will be the cost of drilling and competing said well and the alloca- ion of the cost thereof as well as actual operating costs and charges for super- ision, designation, of Parallel Petroleum. Corporation as operator of the well- and a charge for nek involved wideo. Given under the Seal of the State of New Mexico Oli Conservation		
CASE 13960 : Application of Parallel Petroleum Corporation for compulsory pooling, Chaves county, New Mexico, To: Rebecca L. Tedischi, John M. Leverett, Bob R. Lev- erett, Mary Leverett, Margie L. Mara, Sue E.Owen, Joe B. Leverett, Jr. and NM. Dept. of Transportation or their successors, heirs or devises. Applicant in the above styled cause seeks an order pooling all mineral interests from the surface to the base of the Wolfcamp formation in the following described spac- ng and proration units located in the S2 of Section 9. Township 15 South, Range 25 East, N.M.P.M., Chaves County, New Mexico, the S/2 for all forma- ions and/or pools developed on 320 acre spacing. Said unit is to be dedicated or the War Emblem 1525:9 Fed Com Well No. 1 to be drilled at a surface loca- ion 1880 feet from the South line and 190 feet from the East line of Section 9. Sownship, 15 South, Range 25. East, a penetration point, 1880 feet rom the South line and 660 feet from the East line of Section 9. South, Range 25 East, NMPM, Chaves County, New Mexico to test any and all ormations from the sourt on the base of the Wolfcamp formation. Also to be considered will be the cost of drilling and completing said well and the alloca- tor of the cost thereof as well as actual operating costs and charges for super- sion, designation of Parallel Petroleum. Corporation as operator of the well and the kinvolved in drilling said well. Said area is located 5 miles orthwest of Lake Arthur. New Mexico.	(NOTE: All land descriptions nerein refer to the New Mexico Principal Mendiar	<u>1</u>
Application of Parallel Petroleum Corporation for compulsory pooling, Chaves County New Mexico, To: Rebecca L. Tedischi, John M. Léverett, Bob R. Lev- erett. Mary Leverett, Margie L. Mara, Sue E.Owen, Joe B. Leverett, Jr. and N.M. Dept. of Transportation or their successors, heirs or devises. Applicant in the above styled cause seeks an order pooling all interial Interests from the surface to the base of the Wolfcamp formation in the following described spac- ing and proration units located in the S/2 of Section 9, Township 15 South, Range 25 East, N.M.P.M. (Chaves County, New Mexico, the S/2, for all forma- lons and/or pools developed on 320 are spacing. Sati unit is to be decleated to its War-Emblem 1525-9 Fed Com Well No. I to be drilled at a surface loca- tion 1880 feet from the South line and 190 feet from the East line of Section 8, Township, 15 South, Range 25 East, a penetration point 1880, feet, from the South line and 660 feet from the West line and a bottomhole location. 1880 feet from the South line and 600 feet from the East line of Section 9, Township, 15 South, Range 25 East, a penetration point 1880, feet, from the South line and 660 feet from the West line and a bottomhole location. 1880 feet from the South line and 660 feet from the Bast line of Section 9, Township 15 South, Range 25 East, Oraves County, New Mexico to test any and all ormations from the surface to the base of the Wolfcamp formation. Also to be considered will be the cost of drilling and completing said well and the alloca ion of the cost thereof as well as actual operating costs and charges for super ission, designation, of Parallel Petroleum Corporation as operator of the well and acharge for nek function.	wireline of the So Stated 1	
Application of Parallel Petroleum Corporation for compulsory pooling, Chaves County New Mexico, To: Rebecca L. Tedischi, John M. Léverett, Bob R. Lev- erett. Mary Leverett, Margie L. Mara, Sue E.Owen, Joe B. Leverett, Jr. and N.M. Dept. of Transportation or their successors, heirs or devises. Applicant in the above styled cause seeks an order pooling all interial Interests from the surface to the base of the Wolfcamp formation in the following described spac- ing and proration units located in the S/2 of Section 9, Township 15 South, Range 25 East, N.M.P.M. (Chaves County, New Mexico, the S/2, for all forma- lons and/or pools developed on 320 are spacing. Sati unit is to be decleated to its War-Emblem 1525-9 Fed Com Well No. I to be drilled at a surface loca- tion 1880 feet from the South line and 190 feet from the East line of Section 8, Township, 15 South, Range 25 East, a penetration point 1880, feet, from the South line and 660 feet from the West line and a bottomhole location. 1880 feet from the South line and 600 feet from the East line of Section 9, Township, 15 South, Range 25 East, a penetration point 1880, feet, from the South line and 660 feet from the West line and a bottomhole location. 1880 feet from the South line and 660 feet from the Bast line of Section 9, Township 15 South, Range 25 East, Oraves County, New Mexico to test any and all ormations from the surface to the base of the Wolfcamp formation. Also to be considered will be the cost of drilling and completing said well and the alloca ion of the cost thereof as well as actual operating costs and charges for super ission, designation, of Parallel Petroleum Corporation as operator of the well and acharge for nek function.	CASE 13960	
County, New Mexico, To: Rebecca L. Tedischi, John M. Léverett, Bob R. Lev- erett, Mary Leverett, Margie L. Mara, Sue E.Owen, Joe B. Leverett, Jr. and N.M. Dept, of Transportation or their successors, heirs of devises. Applicant in the above styled cause seeks an order pooling all mineral interests from the surface to the base of the Wolfcamp formation in the following described spaceing and proration units located in the S/2 of Section 9, Township 15 South, Range 25 East, N.M.P.M. (Chaves County, New Mexico: the S/2 for all forma- tions and/or pools developed on 320 acre spacing. Said unit is to be dedicated to its Wat Emblem 11525 9 Fed Com Well No. 1 to be drilled at a surface loca- tion 1880 feet from the South line and 190 feet from the East line of Section 8, Township 15 South, Ine and 660 feet from the West line and a bottomhole location. 1880 feet rom the South line and 660 feet from the West line and a bottomhole location. 1880 feet rom the South line and 660 feet from the West line and a bottomhole location. 1880 feet rom the South line and 660 feet from the West line and a bottomhole location. 1880 feet rom the South line and 660 feet from the West line and a bottomhole location. 1880 feet rom the South line and 660 seet from the West Gounty, New Mexico to test any and all comations from the surface to the base of the Wolfcamp formation. Also to be considered will be the cost of drilling and competing said well and the alloca- tion of the cost thereof as well as actual operating costs and charges for super rision, designation, of Parallel Petroleum. Corporation as operator of the well- and acharge for nek function.		
County, New Mexico, To: Rebecca L. Tedischi, John M. Léverett, Bob R. Lev- erett, Mary Leverett, Margie L. Mara, Sue E.Owen, Joe B. Leverett, Jr. and N.M. Dept, of Transportation or their successors, heirs of devises. Applicant in the above styled cause seeks an order pooling all mineral interests from the surface to the base of the Wolfcamp formation in the following described spaceing and proration units located in the S/2 of Section 9, Township 15 South, Range 25 East, N.M.P.M. (Chaves County, New Mexico: the S/2 for all forma- tions and/or pools developed on 320 acre spacing. Said unit is to be dedicated to its Wat Emblem 11525 9 Fed Com Well No. 1 to be drilled at a surface loca- tion 1880 feet from the South line and 190 feet from the East line of Section 8, Township 15 South, Ine and 660 feet from the West line and a bottomhole location. 1880 feet rom the South line and 660 feet from the West line and a bottomhole location. 1880 feet rom the South line and 660 feet from the West line and a bottomhole location. 1880 feet rom the South line and 660 feet from the West line and a bottomhole location. 1880 feet rom the South line and 660 feet from the West line and a bottomhole location. 1880 feet rom the South line and 660 seet from the West Gounty, New Mexico to test any and all comations from the surface to the base of the Wolfcamp formation. Also to be considered will be the cost of drilling and competing said well and the alloca- tion of the cost thereof as well as actual operating costs and charges for super rision, designation, of Parallel Petroleum. Corporation as operator of the well- and acharge for nek function.	Application of Parallel Petroleum Corporation for compulsory pooling. Chaves	1
erett: Mary Leverett; Margie L. Mara, Sue E. Owen, Joe B. Leverett, Jr. and N.M. Dept. of Transportation or their successors, heirs or devises. Applicant in the above styled cause seeks an order pooling all mineral interests from the surface to the base of the Wolfcamp formation in the following described spacing and proration units located in the S2 of Section 9, Township 15 South, Range 25 East, N.M.P.M. (Chaves County New Mexico: the S/2 for all formations and/or pools developed on 320 acre spacing. Said unit is to be dedicated to the War Emblem 1525:9 Fed Com Well No. 1 to be drilled at a surface location 1880 feet from the South line and 190 feet from the East line of Section 8, formship, 15 South, Range 25 East, N.M.P.M. (Chaves County New Mexico: the S/2 for all formations and/or pools developed on 320 acre spacing. Said unit is to be dedicated to the War Emblem 1525:9 Fed Com Well No. 1 to be drilled at a surface location 1880 feet from the South line and 190 feet from the East line of Section 8, formship, 15 South, Range 25 East, N.M.P.M. (Chaves County, New Mexico to test any and all ormations from the cost of drilling and completing said well and the allocation of the cost thereof as well as actual operating costs and charges for supervision, designation of Parallel Petroleum. Corporation as operator of the well and charge for the Kinvolved in drilling said well. Said area is located 5 miles onthwist of Lake Arthur, New Mexico.		
N.M. Dept. of Transportation or their successors, heirs or devises. Applicant in the above styled cause, seeks an order pooling all mineral interests from the surface to the base of the Wolfcamp formation in the following described spacing and proration units located in the S2 of Section 9. Township 15 South, Range 25 East, N.M.P.M., Chaves County, New Mexico, the S/2 for all formations and/or pools developed on 320 acre spacing. Said unit is to be dedicated to the Walf Emblem 1525:9 Fed Cóm Well No. 1 to be drilled at a surface location 1880 feet from the South line and 190 feet from the East line of Section 9. Township 15 South, Range 25 East, N.M.P.M., Chaves County, New Mexico, the S/2 for all formations and/or pools developed on 320 acre spacing. Said unit is to be dedicated to its War. Emblem 1525:9 Fed Cóm Well No. 1 to be drilled at a surface location 1880 feet from the South line and 190 feet from the East line of Section 9. Township, 15 South, Range 25. East, A penetration, point, 1880, feet from the South line and 660 feet from the East line of Section 9. Township, 15 South, Range 25 East, NMPM, Chaves County, New Mexico to test any and all ormations from the south et to the base of the Wolfcamp formation. Also to be considered will be the cost of drilling and completing said well and the allocation of the cost for drilling said well. Said area is located 5 miles onthwist of Lake Arthur, New Mexico.		
surface to the base of the Wolfcamp formation in the following described spac- ing and proration units located in the S2 of Section 9. Township 15 South, Range 25 East, N.M.P.M. (Cheves County, New Mexico, the S2 for all forma- tions and/or pools developed on 320 acre spacing. Said unit is to be dedicated to its War-Erbilem 1525:9 Fed Com Well No.1 to be drilled at a surface loca- tion 1880 feet from the South line and 190 feet from the East line of Section 8. Township, 15 South, Range 25 East, a penetration point 1880, feet, from the South line and 660 feet from the West line and a bottomhole location. 1880 feet from the South line and 660 feet from the East line of Section 9. Township 15 South, Range 25 East, NMPM, Chaves County, New Mexico to test any and all ormations from the south et a surface to the base of the Wolfcamp formation. Also to be considered will be the cost of drilling and completing said well and the alloca- ion of the cost thereof as well as actual operating costs and charges for super- rision, designation of Parallel Petroleum Corporation as operator of the well- and a formatives in kinwolved in drilling said well. Said area is located 5 miles onthwest of Lake Arthur, New Mexico.	N.M. Dept. of Transportation or their successors, heirs or devises. Applicant in	ġ.
Ing and proration units located in the S/2 of Section 9, Township 15 South, Range 25 East, N.M.P.M. (Chaves: County, New Mexico: the S/2 for all forma- ions and/or pools developed on 320-acre spacing. Said unit is to be dedicated to its War Emblem 1525 9 Fed Com Well No.1 to be drilled at a surface loca- tion 1880 feet from the South line and 190 feet from the East line of Section 8, Township 15 South, Range 25 East, a penetration point 1880, feet from the South line and 660 feet from the West line and a bottomhole location. 1880 feet from the South line and 660 feet from the East line of Section 9, Township 15 South Range 25 East, MPM Chaves County, New Mexico to test any and all ormations from the surface to the base of the Wolfcamp formation. Also to be considered will be the cost of drilling and competing said well and the alloca- tion of the cost thereof as well as actual operating costs and charges for super- rision, designation, of Parallel Petroleum Corporation as operator of the well- and charge for next involved in drilling said well. Said area is located 5 miles onthwest of Lake Arthur, New Mexico.	the above styled cause seeks an order, pooling all mineral interests from the	đ –
Range 25 East, N.M.P.M., Chaves County, New Mexico, the S/2 for all forma- tions and/or pools developed on 320-acre spacing. Said unit is to be dedicated to ite War Erholem 1525:9 Fed Com Well No. 1 to be drilled at a surface loca- tion 1880 feet from the South line and 190 feet from the East line of Section 8. Township, 15 South, Range 25 East, a penetration, point 1880, feet from the South line and 660 feet from the West line and a bottomhole location. 1880 feet from the South line and 660 feet from the West line and a bottomhole location. 1880 feet from the South line and 660 feet from the East line of Section 9. Township 15 South, Range 25 East, NMPM, Chaves County, New Mexico to test any and all ormations from the surface to the base of the Wolfcamp formation. Also to be considered will be the cost of drilling and completing said well and the alloca- tion of the cost thereof as well as actual operating costs and charges for super- rision, designation, of Parallel Petroleum. Corporation as locared 5 miles onthwist of Lake Arthur, New Mexico.	surface to the base of the Wolfcamp formation in the following described spac-	
tons and/or pools developed on 320 acre spacing. Said unit is to be decleated to its War Erbblem 1525:9 Fed Com Well No. 1 to be drilled at a surface location 1880 feet from the South line and 190 feet from the East line of Section 8 formship, 15 South, Range 25 East, a penetration point 1880 feet from the South line and 660 feet from the decleated to more the South line and 660 feet from the East line of Section 9. To the South line and 660 feet from the East line of Section 9. To the South line and 660 feet from the East line of Section 9. To the South line and 660 feet from the East line of Section 9. To the South line and 660 feet from the East line of Section 9. Township 15 South, Range 25 East, NMPM, Chaves County, New Mexico to test any and all ormations from the surface to the base of the Wolfcamp formation. Also to be considered will, be the cost of drilling and completing said well and the allocation of the cost thereof as well as actual operating costs and charges for supervision, designation of Parallel Petroleum Corporation as operator of the well and charge for fish in drilling said well. Said area is located 5 miles onthwest of Lake Arthur. New Mexico.		
to its War Einblem 1525.9 Fed Com Well No. 1 to be drilled at a surface loca- tion 1880 feet from the South line and 190 feet from the East line of Section '8. Township, 15 South, Range 25 East, a penetration, point 1880, feet, from the South line and 660 feet from the West line and a bottomhole location. 1880 feet from the South line and 660 feet from the West line of Section 9, Township 15 South, Range 25 East, NMFM, Chaves County, New Mexico to test any and all ormations from the surface to the base of the Wolcamp formation. Also to be considered will be the cost of drilling and completing said well and the alloca- ion of the cost thereof as well as actual operating costs and charges for super- rision, designation of Parallel Petroleum Corporation as operator of the well and a charge for risk involved in drilling said well." Said area is located 5 miles forthwest of Lake Arthur, New Mexico.		
ion 1880 (set from the South line and 190 (set from the East line of Section 8, Township, 15 South, Range 25 East, a penetration, point 1880, feet, from the South line and 660 (set from the West line and a bottomhole location, 1880 feet from the East line of Section 9, Township 15 South, Range 25 East, NMPM, Chaves County, New Mexico to test any and all ormations from the surface to the base of the Wolfcamp formation. Also to be considered will be the cost of drilling and completing said well and the allocation of the cost thereof as well as actual operating costs and charges for supertision, designation of Parallel Petroleum Comportion as operator of the well and a continues of next involved in drilling said well. Said area is located 5 miles contrivest of Lake Arthur, New Mexico.		
Township, 15 South, Rango 25 East, a penetration point 1880 feet from the South line and 660 feet from the West line and a bottomhole location 1880 feet rom the South line and 660 feet from the East line of Section 9, Township 15, South, Range 25 East, NMPM, Chaves County, New Mexico to test any and all ormations from the surface to the base of the Wolfcamp formation. Also to be onsidered will be the cost of drilling and completing said well and the alloca ion of the cost thereof as well as actual operating costs and charges for super islon, designation of Parallel Petroleum, Corporation as operator of the well- and and invite will be the cost of drilling said well." Said area is located 5 miles onthwest of Lake Arthur, New Mexico.		
South line and 660 (set from the West line and a bottomhole location. 1880 (set rom the South line and 660 (set from the East line of Section 9, Township 15 south, Flange 25 East, NMPM, Chaves County, New Mexico to test any and all ormations from the surface to the base of the Wolfcamp formation. Also to be considered will be the cost of drilling and completing said well and the alloca- ion of the cost of drilling and completing said well and the alloca- ion, designation, of Parallel Petroleum, Corporation as operator of the well- ind a charge for hisk involved in drilling said well." Said area is located 5 miles orthwest of Lake Arthur, New Mexico.		
rom the South line and 660 feet from the East line of Section 9, Township 15 South, Range 25 East, NMPM. Chaves County, New Mexico to test any and all ormations from the surface to the base of the Wolfcamp formation. Also to be considered will be the cost of chilling and completing said well and the alloca- on of the cost thereof as well as actual operating costs and charges for super- ision, designation, of Parallel Petroleum Corporation as operator of the well- ind a charge for nek involved in chilling said well." Said area is located 5 miles onthwest of Lake Arthur, New Mexico. Given under the Seal of the State of New Mexico Oil Conservation		
South, Range 25 East: NMPM, Chaves County, New Mexico to test any and all ormations from the surface to the base of the Wolfcamp formation. Also to be considered will be the cost of chilling and completing said well and the alloca- on of the cost thereof as well as actual operating costs and charges for super tsion, designation of Parallel Petroleum Corporation as operator of the well and a charge for risk involved in chilling said well." Said area is located 5 miles continvest of Lake Arthur, New Mexico.		
ormations' from the surface to the base of the Wolfcamp formation. Also to be considered will be the cost of chilling and completing said well and the alloca- on of the cost thereof as well as actual operating costs and charges for super tsion, designation of Parallel Petroleum Corporation as operator of the well- and a charge for risk involved in chilling said well." Said area is located 5 miles orthwest of Lake Arthur, New Mexico. Given under the Seal of the State of New Mexico Oil Conservation		
onsidered will be the cost of drilling and completing said well and the alloca- on of the cost thereof as well as actual operating costs and charges for super- tsion, designation, of Parallel Petroleum. Corporation as operator of the well and a charge for risk involved in drilling said well." Said area is located 5 miles orthwest of Lake Arthur, New Mexico. Given under the Seal of the State of New Mexico Oil Conservation		
on of the cost thereof as well as actual operating costs and charges for super ision, designation, of Parallel Petroleum, Corporation as operator of the well and a charge for nisk involved in drilling said well." Said area is located 5 miles orthwest of Lake Arthur, New Mexico. Given under the Seal of the State of New Mexico Oil Conservation		
Iston; designation; of Parallel Petroleum Corporation as operator of the well- ind a charge for nek involved in drilling said well." Said area is located 5 miles orthwest of Lake Arthur, New Mexico. Given under the Seal of the State of New Mexico Oil Conservation	on of the cost thereof as well as actual operating costs and charges for super-	
nd a charge for risk involved in drilling said well." Said area is located 5 miles orthwest of Lake Arthur, New Mexico. Given under the Seal of the State of New Mexico Oil Conservation	ision, designation of Parallel Petroleum Corporation as operator of the well	4
Given under the Seal of the State of New Mexico Oil Conservation	nd a charge for risk involved in drilling said well." Said area is located 5 miles	1
Given under the Seal of the State of New Mexico Oil Conservation		
Given under the Seal of the State of New Mexico Oil Conservation		
Commission at Santa FP, New Mexico on this 27th day of Juna 2007. STATE OF NEW MEXICO OIL CONSERVATION DIVISION	Given under the Seal of the State of New Mexico Oil Conservation	100
STATE OF NEW MEXICO OIL CONSERVATION DIVISION	commission at Santa re, New Mexico on this 27th day of June 2007.	1
OIL CONSERVATION DIVISION	CTATE OF NEW ALCOLOG	
UIL CUNSERVATION DIVISION	STATE OF NEW MEXICO	
그 같은 것 같은		
Mark E Examin B E Diminar	Mark E Examine D E Distance	
Mark E Fesnire, P.E. Director	Midik C. Feshire, F.C., Mileciof	
I THE THE FALL THE PLANET STATES	Professional measure in the second second second	4