Form 342P Producer's 88 RIO ARNASA
J.FRED VIGIL, COUNTY CLERK
200702524
Book 530 Page 2524
1 of 24
04/05/2007 08:42:28 AM
BY ERMA

OIL & GAS LEASE

THIS AGREEMENT made this 27 day of February, 2007 between Robert B. Rowling, William C. Dunlap, Thomas Hassen, Minerva Partners, LTD., a Texas limited partnership, Recklaw Ventures, Ltd., and Michael T. Popejoy, whose address is 600 East Las Colinas Boulevard, Suite 1900, Irving, Texas 75039-5601 herein called Lessor (whether one or more) and Lynx Production Company, Inc. whose address Is 2121 San Jacinto, Suite 860, Dallas, Texas 75201, Lessee:

l. Lessor, in consideration of TEN AND OTHER DOLLARS in hand paid, receipt of which is here acknowledged, and of the royalties herein provided and of the agreements of the Lessee herein contained, hereby grants, leases and lets exclusively unto Lessee for the purpose of investigating, exploring, prospecting, drilling, and operating for and producing oil and gas, injecting gas, waters, other fluids, and air into subsurface strata laying pipelines, storing oil, building tanks, roadways, telephone lines, and other structures and things thereon to produce, save, take care of, treat, process, store and transport said minerals, the following described land in Rio Arriba County, New Mexico, to wit:

90,357.544 acres, more or less, out of the Tierra Amarilla Grant, Rio Arriba County, New Mexico more fully described on Exhibit A attached hereto.

Said land is estimated to comprise 90,357.544 acres, whether it actually comprises more or less.

- 2. Subject to the other provisions herein contained, this lease shall remain in force from the first date above until April 2, 2009 (called primary term) and as long thereafter as oil or gas is produced from said land or from land with which said land is pooled.
- 3. The royalties to be paid by Lessee are: (a) on oil, and other liquid hydrocarbons saved at thewell, 1/8 of that produced and saved from said land, same to be delivered at the wells or to the credit of Lessor in the pipeline to which the wells may be connected; (b) on gas, including casing head gas or other gaseous substance produced from said land and used off the premises or used in the manufacture of gasoline or other products, the market value at the well of 1/8 of the gas used, provided that on gas sold on or off the premises, the royalties shall be 1/8 of the amount realized from such sale: (c) and at any time when this lease is not validated by other provisions hereof and there is a gas and/or condensate well on said land, or land pooled therewith, but gas or condensate is not being so sold or used and such well is shut in, either before or after production therefrom, then on or before 90 days after said well is shut in, and thereafter at annual intervals, Lessee may pay or tender an advance shut-in royalty equal to \$1.00 per net acre of Lessor's gas acreage then held under this lease by the party making such payment or tender, and so long as said shut-in royalty is paid or tendered this lease shall not terminate and it shall be considered under all clauses hereof that gas is being produced from the leased premises in paying quantities. Each such payment shall be paid or tendered to the party or parties who at the time of such payment would be entitled to receive the royalties which would be paid under this lease if the well were in fact producing. The payment or tender of royalties and shut-in royalties may be made by check or draft. Any timely payment or tender of shut-in royalty which is made in a bona fide attempt to make proper payment, but which is erroneous in whole or in part as to parties or amounts, shall nevertheless be sufficient to prevent termination of this lease in the same manner as though a proper payment had been made if Lessee shall correct such error within 30 days after Lessee has received written notice thereof by certified mail from the party or parties entitled to receive payment together with such written instruments (or certified copies thereof) as are necessary to enable Lessee to make proper payment. The amount realized from the sale of gas on or off the premises shall be the price established by the gas sales contract entered into in good faith by Lessee and gas purchaser for such term and under such conditions as are customary in the industry. Price shall mean the net amount received by Lessee after giving effect to applicable regulatory orders and after application of any applicable price adjustments specified in such contract or regulatory orders. In the event Lessee compresses, treats, purifies, or dehydrates such gas (whether on or off the leased premises) or transports gas off the leased premises, Lessee in computing royalty hereunder may deduct from such price a reasonable charge for each of such functions performed.
- 4. This is a paid-up lease and Lessee shall not be obligated during the primary term hereof to commence or continue any operations of whatsoever character or to make any payments hereunder in order to maintain this lease in force during the primary term; however, this provision is not intended to relieve Lessee of the obligation to pay royalties on actual production pursuant to the provision or Paragraph 3 hereof.
- 5. Lessee is hereby granted the right and power, from time to time, to pool or combine this lease, the land covered by it or any part or horizon thereof with any other land, leases, mineral estates or parts thereof for the production of oil or gas. Units pooled hereunder shall not exceed the standard proration unit fixed by law or by the Oil Conservation Division of the Energy and Minerals Department of the State of New Mexico or by any other lawful authority for the pool or area in which said land is situated, plus a tolerance of ten percent. Lessee shall file written unit designations in the County in which the premises are located and such units may be designated from time to time and either before or after the completion of wells. Drilling operations on or production from any part of any such unit shall be considered for all purposes, except the payment of royalty, as operations conducted upon or production from the land described in this lease. There shall be allocated to the land covered by this lease included in any such unit that portion of the total production of pooled minerals from wells in the unit, after deducting any used in lease or unit operations, which the net oil or gas acreage in the land covered by this lease included in the unit of surface acres in the unit. The production so allocated shall be considered for all purposes, including the payment or delivery of royalty, to be the entire production of pooled minerals from the portion of said land covered hereby and included in said unit in the same manner as though produced from said land under the terms of this lease. Any pooled unit designated by Lessee, as provided herein, may be dissolved by Lessee by

recording an appropriate instrument in the County where the land is situated at any time after the completion of a dry hole or the cessation of production on said unit.

- 6. If at the expiration of the primary term there is no well upon said land capable of producing oil or gas, but Lessee has commenced operations for drilling or reworking thereon, this lease shall remain in force so long as operations are prosecuted with no cessation of more than 60 consecutive days, whether such operations be on the same well or on a different or additional well or wells, and if they result in the production of oil or gas, so long thereafter as oil or gas is produced from said land. If, after the expiration of the primary term, all wells upon said land should become incapable of producing for any cause, this lease shall not terminate if Lessee commences operations for additional drilling or reworking within 60 days thereafter. If any drilling, additional drilling, or reworking operations hereunder result in production, then this lease shall remain in full force so long thereafter as oil or gas is produced hereunder.
- 7. Lessee shall have free use of oil, gas and water from said land, except water from Lessor's wells and tanks, for all operations hereunder, and the royalty shall be computed after deducting any so used. Lessee shall have the right at any time during or after the expiration of this lease to remove all property and fixtures placed by Lessee on said land, including the right to draw and remove all casing. When required by Lessor, Lessee will bury all pipelines on cultivated lands below ordinary plow depth, and no well shall be drilled within two hundred feet (200 ft.) of any residence or barn now on said land without Lessor's consent. Lessor shall have the privilege, at his risk and expense, of using gas from any gas well on said land for stoves and inside lights in the principal dwelling thereon, out of any surplus gas not needed for operations hereunder.
- 8. The rights of either party hereunder may be assigned in whole or in part and the provisions hereof shall extend to their heirs, executors, administrators, successors and assigns; but no change in the ownership of the land or in the ownership of, or rights to receive, royalties or shut in royalties, however accomplished shall operate to enlarge the obligations or diminish the rights of Lessee; and no such change or division shall be binding upon Lessee for any purpose until 30 days after Lessee has been furnished by certified mail at Lessee's principal place of business with acceptable instruments or certified copies thereof constituting the chain of title from the original Lessor. If any such change in ownership occurs through death of the owner, Lessee may, at its option, pay or tender any royalties or shut-in royalties in the name of the deceased or to his estate or to his heirs, executor or administrator until such time as Lessee has been furnished with evidence satisfactory to Lessee as to the persons entitled to such sums. An assignment of this lease in whole or in part shall, to the extent of such assignment, relieve and discharge Lessee of any obligations hereunder and, if Lessee or assignee of part or parts hereof shall fail or make default in the payment of the proportionate part of royalty or shut-in royalty due from such Lessee or assignee or fail to comply with any of the provisions of this lease, such default shall not affect this lease insofar as it covers a part of said lands upon which Lessee or any assignee thereof shall properly comply or make such payments.
- 9. Should Lessee be prevented from complying with any express or implied covenant of this lease, or from conducting drilling or reworking operations hereunder, or from producing oil or gas hereunder by reason of scarcity or inability to obtain or use equipment or material, or by operation of force majeure, or by Federal or state law or any order, rule or regulation of governmental authority, then while so prevented, Lessee's duty shall be suspended and Lessee duly shall not be liable for failure to comply therewith; and this lease shall be extended while and so long as Lessee is prevented by any such cause from conducting drilling or reworking operations or from producing oil or gas hereunder; and the time while Lessee is so prevented shall not be counted against Lessee, anything in this lease to the contrary notwithstanding.
- 10. Lessor hereby warrants and agrees to defend the title to said land and agrees that Lessee at its option may discharge any tax, mortgage or other lien upon said land, and in the event Lessee does so it shall be subrogated to such lien with the right to enforce same and to apply royalties and shut-in royalties payable hereunder toward satisfying same. Without impairment of Lessee's rights under the warranty, if this lease covers a less interest in the oil or gas in all or any part of said land than the entire and undivided fee simple estate (whether Lessor's interest is herein specified or not) then the royalties, shut-in royalty, and other payments, if any, accruing from any part as to which this lease covers less than such full interest, shall be paid only in the proportion which the interest therein, if any, covered by this lease, bears to the whole and undivided fee simple estate therein. Should any one or more of the parties named above as Lessors fail to execute this lease, it shall nevertheless be binding upon the party or parties executing the same.
- 11. Lessee, its or his successors, heirs and assigns, shall have the right at any time to surrender this lease, in whole or in part, to Lessor or his heirs, successors and assigns by delivering or mailing a release thereof to the Lessor, or by placing a release thereof of record in the County in which said land is situated; thereupon Lessee shall be relieved from all obligations, expressed or implied of this agreement as to acreage so surrendered, and thereafter the shut-in royalty payable hereunder shall be reduced in the proportion that the acreage covered hereby is reduced by said release or releases.

SEE ATTACHED ADDENDUM "A" FOR ADDITIONAL PROVISIONS (1 through 21)

FOR GUARANTE

RIO ARRIBA
J.FRED VIGIL, COUNTY CLERK
200702524
Book 530 Page 2524
2 of 24
04/05/2007 08:42:28 AM
BY ERMA

2

IN WITNESS WHEREOF, this instrument is executed on the date first above written.

9725063108

Lessor:

Robert B. Rowling

Lessee:

Lynx Production Company

By Robert S. Craine, President

Lessor:

William C. Durlap

Lessor:

Thomas E. Hassen

Thomas Hassen

THOMAS E. HASSEN

Lessor:

RIO ARRIBA
J.FRED VIGIL, COUNTY CLERK
200702524
Book 530 Page 2524
3 of 24
04/05/2007 08:42:28 AM
BY ERMA

Minerva Partners, LTD., A Texas Limited Partnership

By: Malouf Interests, Inc. Its General Partner, By its President, Matthew Malouf

Lessor:

Recklaw Ventures, Ltd.

By its General Partner, E.E. Treadaway

Recklaw Management Co., Inc.

Lessor:

Michael T. Popejoy

IN WITNESS WHEREOF, this instrument is executed on the date first above written.

Lessee:

Lessor:

last Weel	
Robert B. Rowling	Lynx Production Company
	By Robert S. Craine, President
Lessor:	
Willin C Dunlap	·
William C. Dunlap	
Lessor:	RIO ARRIBA J.FRED VIGIL, COUNTY CLERK 200702524 Book 530 Page 2524 4 of 24 04/05/2007 08:42:28 AM BY ERMA
Thomas Hassen	_
Lessor:	
Minerva Partners, LTD., A Texas Limited Partnership	<del></del>
By: Malouf Interests, Inc. Its General Partner, By its President, Matthew Malouf	
Lessor:	
& & Response	
Recklaw Ventures, Ltd. By its General Partner, E.E. Treadaway Recklaw Management Co., Inc.	
Lessor:	
Ille I Ill alle man	

IN WITNESS WHEREOF, this instrument is executed on the da	ate first above written.
Lesson	Lessee:
Robert B. Rowling	Lynx Production Company
	By Robert S. Craine, President
Lessor.	
William C. Dunlap	<del></del>
Lessor:	
Thomas Hassen	RIO ARRIBA J. FRED VIGIL, COUNTY CLERK 200702524 Book 530 Page 2524
Lessor:	Book 530 Page 2524 5 of 24 04/05/2007 08:42:28 AM BY ERMA
morther	· .
Minerva Partners, LTD., A Texas/Limited Partnership  By: Malouf Interests, Inc. Its General Partner,	·
By its President, Matthew Malouf	
Lessor:	
	·
Recklaw Ventures, Ltd.  By its General Partner, E.E. Treadaway  Recklaw Management Co., Inc.	
Lessor:	
Michael T Panaiau	
Michael T. Popejoy	

RIO ARRIBA
J.FRED VIGIL, COUNTY CLERK
200702524
Book 530 Page 2524
6 of 24
04/05/2007 08:42:28 AM
BY ERMA

		Book 530 Page 2524
STATE OF TEXAS	§	6 of 24 04/05/2007 08:42:28 AM BY ERMA
COUNTY OF DALLAS	§	
The foregoing instrument wa	s acknowledged before me on this $\underline{28}$ d	ay of <u>February</u> , 2007 by Robert B. Rowling, an Individual.
	LYNN ZENGLER MY COMMISSION EXPIRES September 25, 2008	Notary Public, State of Fexas
		Commission Expires: 9-25-08
STATE OF TEXAS	§	
COUNTY OF DALLAS	§	
The foregoing instrument wa	s acknowledged before me on this $\frac{23}{100}$ d	h lay of <u>tebnay</u> 3007 by William C. Dunlap, an Individual.
	LYNN ZENGLER MY COMMISSION EXPIRES September 25, 2008	Notary Public State of Texas  Commission Expires: 7-25-08
STATE OF TEXAS	<b>§</b>	
COUNTY OF DALLAS	§	
The foregoing instrument wa	s acknowledged before me on this <u>2</u> d	lay of Masch, 2007 by Thomas Hassen, an Individual.
	LYNN ZENGLER  MY COMMISSION EXPIRES  September 25, 2008	Notary Public, State of Texas  Commission Expires: 9-25-08
STATE OF TEXAS	§	
COUNTY OF DALLAS	§	
The foregoing instrument w Limited Partnership by Malo	as acknowledged before me on this out Interests, Inc., It's General Partner, by	_ day of, 2007 Minerva Partners, LTD., a Texas its President, Matthew Malouf.

RIO ARRIBA
J.FRED VIGIL, COUNTY CLERK
200702524
Book 530 Page 2524
7 of 24
04/05/2007 08:42:28 AM

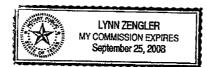
STATE OF TEXAS	Ŕ	-	72007 001120-
SINTE OF TUNNS	ķ	BY E	RMA .
COUNTY OF DALLAS	Ş		-
The foregoing instrument wa	as acknowledged before me on this	_day of	, 2007 by Robert B. Rowling, an Individual.
•		Nr. 4 70-3	No Conta of Towns
		`	olic, State of Texas
		Commissio	on Expires:
STATE OF TEXAS	§		
COUNTY OF DALLAS	Ş		·
	-		
The foregoing instrument wa	as acknowledged before me on this	_day of	, 2007 by William C. Dunlap, an Individual.
	·		
	•	Notary Pul	olic, State of Texas
		Commission	on Expires:
STATE OF TEXAS	<b>§</b>		
COUNTY OF DALLAS	§	•	
The foregoing instrument w	as acknowledged before me on this	_day of	, 2007 by Thomas Hassen, an Individual.
	•		
	•	Notary Pu	blic, State of Texas
		Commissi	on Expires:
STATE OF TEXAS	ş		·
COUNTY OF DALLAS	§ .		
		27 day of Fall	<b>Pluma,</b> 2007 Minerva Partners, LTD., a Texas
Limited Partnership by Mal	ouf Interests, Inc., It's General Partner,	by its President,	Matthew Malout
·		1	) 
			176
JA	Y C. HOUSE MISSION EXPIRES		1. Muse
MY COM Sept	ember 22, 2010	Notary P	blic, State of Texas
A Same		C	9/22/10/10

RIO ARRIBA J.FRED VIGIL, COUNTY CLERK 200702524 Book 530 Page 2524 8 of 24 04/05/2007 08:42:28 AM

STATE OF TEXAS

**COUNTY OF DALLAS** 

The foregoing instrument was acknowledged before me on this 27 th day of February, 2007 by E.E. Treadaway, General Partner of Recklaw Ventures, Ltd.



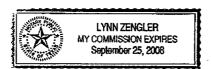
Notary Public, State of Texas

Commission Expires: \_\_\_\_

STATE OF TEXAS

COUNTY OF DALLAS

The foregoing instrument was acknowledged before me on this 28 th day of Tebruary, 2007 by Michael T. Popejoy, an Individual.



Commission Expires: \_

STATE OF TEXAS

COUNTY OF DALLAS

The foregoing instrument was acknowledged before me on this 7th day of Mar. 2007, by Robert S. Craine, President Lynx Production Company.

STEVEN C. HAWORTH MY COMMISSION EXPIRES March 12, 2010

Notary Public, State of Texas

Commission Expires: 3112110

#### ADDENDUM "A"

Attached to and made a part of that certain oil and gas lease dated 27 February 2007 by and between Robert B. Rowling, et al. as Lessor, and Lynx Production Company, Inc., as Lessee.

#### ADDITIONAL PROVISIONS OF LEASE

Notwithstanding any provisions to the contrary contained elsewhere in this lease, in the event of a conflict or inconsistency between the printed portion of this lease and this Addendum, the terms, provisions, covenants, limitations, exceptions, reservations and conditions of this Addendum shall govern and prevail over the terms, provisions, covenants, limitations, exceptions, reservations and conditions of the printed portion of this lease (and any insertions therein or deletions thereto). Notwithstanding anything to the contrary in the foregoing portion of this lease, this lease is executed and delivered by Lessor and is accepted by Lessee subject to the following provisions:

- 1. The royalties to be paid or delivered by Lessee to Lessor and which are hereby expressly reserved by Lessor shall by 16.25% of all minerals produced, saved and sold from said land, and whenever the fractions 1/8 appear herein, the fraction 16.25% shall be substituted in lieu thereof.
- 2. It is also understood and agreed that any shut in royalty shall not be due during the primary term or during the time Lessee is continuously drilling as described in item 8.c. below. When payable, it shall be paid as to each unit containing a well as defined in item 8. below rather than as to all land originally covered by this lease. After that time, Lessee's right to maintain this lease in force after the later of the expiration of the primary term hereof or the end of any continuous development by payment of shut-in gas royalty under paragraph 3. shall be limited to recurring periods not to exceed three (3) years in the aggregate. In the even that the cause of shutting in is a lack of infrastructure for marketing of gas or oil, such as pipelines or other facilities necessary for the transportation, compression or marketing of production, but Lessee or parties to whom Lessee will sell production are in the process of actually constructing such lines or facilities, that period of time during which construction is taking place shall not be counted in calculating the three year aggregate limit for shutting in.
- 3. Lessor shall have the right at all reasonable times, personally or by representative, to inspect the accounts, records, and data of Lessee pertaining to the development and production of the oil, gas and associated minerals from the leased premises. Lessee agrees to provide Lessor with any well information, such as logs, etc., within a reasonable time following receipt of same.
- 4. It is hereby agreed between Lessor and Lessee that this lease covers only oil, gas and all other hydrocarbons and/or substances, whether elements, mixtures or compounds in liquid, gaseous or vaporous forms or states, which can or may be produced through the bore of a well producing oil or gas, including, but not limited to, crude oil, condensate, natural gas, coal gas or coal bed methane.
- No assignment by Lessee, or any successor to Lessee, shall be valid and binding upon Lessor until furnished with a copy of such assignment or assignments as filed in the Rio Arriba County records. Each assignee of this Lease expressly assumes the obligation to furnish to Lessor copies of its assignment, but upon its failure to do so, it shall be

J. FRED VIGIL, COUNTY CLERK BOOK 530 Page 2524 04/05/2007 08:42:28 AM BY FRMA conclusively presumed that such assignee has appointed the last party in its chain of title who has given such notice to Lessor, as that assignee's agent and attorney-in-fact as to all matters pertaining to this Lease, including the service, receipt, and acceptance of citation in any suit filed by Lessor with respect to this lease.

6. Lessor appoints Michael T. Popejoy as its agent for service of any notice to be made to Lessor and notice shall be made via certified mail with return receipt requested, or personal delivery, facsimile with confirmation or email with confirmation to:

Michael T. Popejoy 600 East Las Colinas Blvd; Suite 1900 Irving, Texas 75039-5601 Phone: 214-283-8617

Fax: 214-283-8515

Email: mpopejoy@trtholdings.com

RIO ARRIBA
J.FRED VIGIL, COUNTY CLERK
200702524
Book 530 Page 2524
10 of 24
04/05/2007 08:42:28 AM
BY ERMA

- 7. No pooling of the leased premises is allowed or permitted without the prior written consent of Lessor.
- 8. This lease, if not sooner terminated in whole or in part, shall terminate at the end of the primary term, subject to any extension or continuous drilling program which may occur in accordance with provisions found later in this addendum, as to all of said land expect the following units of earned or retained acreage:
  - (i.) 80 acres around each oil well then producing in paying quantities, or capable of producing in paying quantities and shut-in, or being re-worked, or
  - (ii) 160 acres around each gas well then producing, or capable of producing, in paying quantities, or capable of producing in paying quantities and shut-in, or being re-worked, from depths at or above 8,000 feet beneath the surface, or
  - (iii) 320 acres around each gas well then producing, or capable of producing, in paying quantities, or capable of producing in paying quantities and shut-in, or being re-worked, from depths below 8,000 feet beneath the surface
  - (iv) In the event any governmental authority or jurisdiction prescribes or permits the allocation of a larger unit to any well in order to obtain the maximum production allowable, then this lease shall continue in force and effect as to the amount of acreage to be so allocated.

In the event Lessee desires to hold and retain more acres than that described above for a producing unit, it may do so subject to the following terms and conditions:

- A. No producing unit shall exceed 640 acres
- B. Lessee shall timely and properly designate said producing unit as set forth in 8.b. below
- C. On an annual basis, using the effective date of the designated unit as the starting date, Lessee shall pay to Lessor, a minimum annual royalty, the difference

between the royalties and shut ins actually received during this annual period and the sum of seventy five dollars (\$75) for each net acre held by said unit or units. Should Lessor consider that Lessee is not in compliance with respect to the payment of such minimum royalty payment, lessor shall notify Lessee in writing via certified mail of the facts relied upon as constituting a breach hereof, and Lessee, if in default, shall have 60 days after receipt of said notice in which to make said payments, if due.

In addition, three (3) years after the later of the end of the primary term or the end of continuous development as described in item c. below, this lease shall terminate as to all depths below 100 feet beneath the base of the deepest formation (or its stratigraphic equivalent) producing or capable of producing in each unit.

Partial termination shall be subject to the following conditions:

- a. The overlapping of one unit of earned acreage with another unit of earned acreage shall not entitle Lessee to retain any acreage not in either unit.
- b. Lessee shall file of record in the appropriated governmental office an instrument releasing said lease as to acreage not held in accordance with the terms of this provision. The retained tracts shall be in as near the form of a square as is practicable, but conforming as nearly as practicable with lease lines, with the well(s) located therein being a sufficient distance from boundary lines of such tracts to comply with regulatory requirements. Such a filing shall be made by Lessee within 60 days after the later of (i) the end of the primary term or any extension thereof; or (ii) the end of continuous development as described later in these special provisions. If Lessee fails or refuses to execute and file such a release or releases as described, Lessee shall be liable to Lessor for any and all costs and expenses, including attorney's fees, incurred by Lessor in attempting to secure such releases.
- c. If at the expiration of the primary term or any extensions of the primary term, Lessee is then engaged in the actual drilling of a well in search of oil or gas on the covered land or land pooled therewith, or has drilled a producing well or a dry hole thereon during the primary term, or any extensions to the primary term, then the lease termination provisions of this paragraph 8 shall be postponed so long as Lessee continuously drills on the covered land or land pooled therewith with no more than one hundred eighty (180) days elapsing between the completion of a well as a producer or a dry hole and the commencement of actual drilling of the next succeeding well.
- d. In the event of a partial termination of this lease as contemplated in this special provision, it is agreed that Lessee shall have and retain such easements of ingress and egress over the covered land as shall be necessary to enable Lessee to explore (including seismic operations), develop, operate and produce and transport products from or on portions of this Lease then in effect. Further, it shall not be necessary for Lessee to remove or relocate any roads, pipelines, surface facilities, tank batteries or other installations from any portions of this lease which may have terminated for so long as they are used for the development and operation of such portions of this lease which continue in force and effect.

J. FRED VIGIL, COUNTY CLERK 200702524 Book 530 Page 2524 11 of 24 04/05/2007 08:42:28 AM

3

- Lessee shall protect the oil and gas in and under the leased premises from drainage by wells on adjoining or adjacent land or leases in a manner of a reasonable, prudent operator.
- Prior to the commencement of any operations on the leased premises, Lessee shall give 10. Lessor notice of Lessee's intention to commence operations, and the approximate date and location of them. Except in cases of emergency, this notice to Lessor shall be given within a reasonable time prior to the commencement of operations. Lessor shall have the right, personally or by representative, at Lessor's sole risk, to have access to the derrick floor with the right to observe all operations on all wells including the right to inspect and take samples of all cores and cuttings, and the right to witness the taking of logs and drill stem tests, and Lessee agrees to promptly furnish Lessor with copies of all logs and surveys within sixty (60) days of receipt of Lessor's written request therefor. Lessee agrees to share with Lessor true and correct information as requested by Lessor for each well, the production therefrom and such technical information as Lessee may acquire and which is readily available with respect to the sands and formations encountered. Lessor shall have the right to be present when wells and/or tanks are gauged and production metered and shall have the right to examine all run tickets and to have full information as to production and runs. In addition, Lessee shall furnish to Lessor, upon Lessor's written request, true copies of all applications, reports, and test made by Lessee to any governmental authority. Nothing in this provision shall be interpreted as dictating which operations or tests shall be conducted by Lessee. All operations and tests shall be conducted at Lessee's sole discretion.

RIO ARRIBA J.FRED VIGIL, COUNTY CLERK. 200702524 BOOK 530 Page 2524 12 of 24 04/05/2007 08:42:28 AN BY ERMA

- Lessor hereby binds Lessor and Lessor's heirs, successors and assigns to WARRANT AND FOREVER DEFEND all and singular the leased premises unto Lessee and Lessee's heirs, successors and assigns, against every person whomsoever lawfully claiming or to claim the same or any part thereof by, through or under Lessor, but not otherwise. Lessor agrees that Lessee, at Lessee's option, may discharge any tax, mortgage, or other line or lines upon any interest or interests leased hereby, and in the event Lessee does so, Lessee shall be subrogated to such lien with the right to enforce the same and apply royalties, shut-in gas well royalties, minimum royalties and other payments accruing hereunder to the interest or interests against which any such line applies, toward satisfying the same. It is agreed that if this lease covers a less interest in the oil and gas in all or any part of the leased premises than the entire undivided fee simple estate, then royalties, delay rentals, shut-in royalties, minimum royalties and other monies accruing from any part as to which this lease covers less that such full interest shall be paid only in the proportion which the interest therein covered by this lease bears to the whole and undivided fee simple estate therein.
- 12. If, at any time while this lease is in force Lessee's drilling operations are delayed or prevented by reason of Lessee's inability to obtain fuel for operations or Lessee's inability to obtain the service of a drilling rig or completion rig, or Lessee is delayed by mechanical failure in the drilling or completion of a well or Lessee is delayed by virtue of any litigation, injunction or restraining order, governmental or regulatory order or regulation or by failure to obtain permits, then all the provisions and covenants contained in this lease concerning the operations during the primary term or after the expiration of the primary term of this lease, in whole or in part, shall be extended until 60 days after the removal of such delaying cause; delaying cause; provided, that Lessee must give written notice to Lessor of the existence and cause of such delay with appropriate

- (ii) other lands for which Lessee owns a lease from Lessor, or (iii) any lands pooled therewith onto other such lands, then Lessee shall furnish the entire length of such connecting line. For 3-D seismic operations, Lessee shall furnish Lessor with both a final post plot of the source and receiver positions and a final post plot of all 3-D bins over the leased premises. Lessee shall furnish Lessor with a SEG-Y format tape (or comparable format output) compatible with industry-available PC-based or workstation-based 3-D interpretation packages, in a format acceptable to Lessor. The SEG-Y format output will contain processed full record length, binned data of all 3-D data resulting from seismic processing of acquired data which cover the leased premises and the area within one mile of the boundaries of the leased premises. If more than one SEG-Y format output of the processed 3-D binned data is generated by Lessee or by the contractor for Lessee, Lessee shall furnish Lessor with that portion of that additional processed 3-D binned data which covers the leased premises. Lessor shall have access to and the light to review and examine all interpretations of seismic data utilized by Lessee in Lessee's development of the leased premises. Lessee agrees to allow, for a period not to exceed 15 business days, a geoscientist representing Lessor to examine. Nothing in this provision shall be interpreted as dictating if or which seismic operations, processing or interpretation are conducted by Lessee nor which processes are utilized or reports generated. Any seismic operations, if undertaken, shall be conducted at the sole discretion of Lessee.
- 16. Lessee commits to drill eight (8) wells on the lands covered and subject to this oil and gas lease during the primary term (on or before April 2, 2009). Each will be drilled to a depth and at a location of Lessee's sole choice, except that one of the eight wells shall be drilled to a depth of 8,500 feet beneath the surface or to the basement (granite). whichever is shallower. Lessee may offset the commitment to drill up to three (3) wells by shooting seismic of a type and at a location of its choosing. If seismic is shot, the offset to the drilling obligation shall apply dollar for dollar by matching the amount spent by Lessee for the seismic program(s) with Lessee's good faith estimate for the completed well costs for the three wells. If the seismic costs (including shooting, permits, surface damages, processing, interpretation and related costs) exceed the estimate costs for the three wells to be offset, no additional offset credit will be given. A maximum of three wells may be offset. The only penalty for Lessor's failure to drill the commitment wells and/or shoot seismic shall be the termination of this oil and gas lease at the end of its primary term as to all lands not theretofore earned by Lessee, and Lessee agrees to promptly release of record to Lessor any and all rights to this oil and gas lease as to all unearned lands. In the event of Lessee's retention of earned lands due to partial fulfillment of this drilling commitment, Lessee shall retain as to each well which it has earned the applicable retained acreage specified in Paragraph 8 (i) through (iv), except that any potential enlargement of the retained acreage shall be limited to that amount of acreage required or prescribed in order to obtain maximum production, and not merely permitted. If Lessee has drilled all but the last commitment well which it is obligated to drill under this provision, and is conducting drilling operations on the last commitment well, and if within thirty (30) days of the expiration of the primary term, Lessee encounters impenetrable substances or other conditions beyond its control making further drilling of said well impracticable by generally accepted industry standards, Lessee may, at its option, commence drilling operations of a substitute well at a legal location on the leased premises within sixty (60) days of drilling rig release from the abandoned well (but in no event beyond June 2, 2009). If the substitute well is drilled in full compliance with all of the terms and provisions of this paragraph, the substitute well shall be treated, for all purposes, as the well for which it is substituted; and the time within which Lessee is obligated to drill the commitment wells shall be extended for so long as such drilling

RIO AKKIBA J.FRED VIGIL, COUNTY CLERK J. 2007702524 2524 BOOK 530 Page 2524 04/05/2007 08:42:28 AM BY ERMA operations were conducted with reasonable diligence and in a good and workmanlike manner until said substitute well is completed or plugged and abandoned.

- 17. If Lessee fulfills its drilling commitment as described in 16 above, Lessee may at its election and option extend the primary term of this lease, or if after the primary term delay the continuous development of this lease, for a period of one (1) year in exchange for the payment of fifteen dollars (\$15.00) per net mineral acre for the amount of acres to be extended. This option may be exercised two (2) times, such that acreage could eventually be extended for two (2) years in exchange for the payment of thirty dollars (\$30.00) per net mineral acre.
- 18. Lessor and Lessee acknowledge and agree that this oil and gas lease replaces and supersedes the following oil and gas leases previously entered into:

Oil and Gas Lease dated January 1, 2006, between Rowling, as Lessor, and Lynx, as Lessee, covering 68,847.64 acres of land, more or less, situated in Rio Arriba County, New Mexico, recorded in Book 529 at Page 2150 of the records of Rio Arriba County, New Mexico; and

Oil and Gas Lease dated April 1, 2006, between Rowling, as Lessor, and Lynx, as Lessee, covering 21,401.00 acres of land, more or less, situated in Rio Arriba County, New Mexico, recorded in Book 529 at Page 4585 of the records of Rio Arriba County, New Mexico.

Lessee agrees at its cost to promptly execute and record a release of the superseded leases to further evidence that this lease has replaced and superseded such leases.

- 19. If this Lease now or hereafter covers separate tracts, no pooling, communization or unitization of royalty interests as between or among any such separate tracts is intended or shall be implied from the inclusion of such separate tracts within this lease, it being intended to expressly negate any presumption that this lease creates a community lease. As used in this paragraph, the words "separate tract" shall mean any tract with royalty or non-executive interests or ownership differing, now or hereafter, either as to parties or amounts, from that as to any other part of the leased premises. Further, the execution hereof shall not amount to an offer to any owner of an executive or non-executive interest or royalty interest to effect such a pooling or communitization by execution or ratification of this instrument. In the absence of pooling in accordance with the other provisions of this lease, royalties will be paid exclusively to the applicable royalty owners within the individual well unit or spacing unit upon which a well is situated and from which a well is situated and from which a well is producing, to the total exclusion of the royalty owners of all other separate tracts covered by this lease.
- 20. With respect to the information which Lessee provides Lessor in accordance with the provisions of paragraphs 3, 10 and 15 of this Addendum, Lessor agrees to keep confidential all such information. This confidentiality provision shall not apply to (a) any information of public record; (b) disclosures by Lessor to its agents, servants, employees or attorneys provided such third parties agree in writing in advance to keep such information confidential in accordance with this paragraph; (c) disclosure to proper taxing authorities for purposes of determining the value of the properties for ad valorem taxes or other taxes assessed by virtue of ownership of the minerals and/or royalties; or (d) if Lessor brings legal action for the enforcing of the provisions of this lease.

This instrument may be executed in multiple counterparts with each counterpart being considered an original for all purposes herein and binding upon the party executing same provided this instrument or a counterpart thereof is executed by all parties hereto, and the signature and acknowledgment pages of the various counterparts hereto may be combined into one instrument for the purposes of recording this instrument in the property records of the County Clerk's office.

RIO ARRIBA
J.FRED VIGIL, COUNTY CLERK
200702524
Book 530 Page 2524
16 of 24
04/05/2007 08:42:28 AM
BY ERMA

#### **EXHIBIT "A"**

RIO ARRIBA J. VIGIL, COUNTY CLERK 100702524 Book 530 Page 2524 17 of 24 04/05/2007 08:42:28 AM BY ERMA

Attached to and made a part of that certain Oil & Gas Lease dated February 27th 2007 by and between Robert B. Rowling, et al. as Lessor and Lynx Production Company, Inc., as Lessee.

90,357.544 acres, more or less, comprised as Block 1 containing 68,956.544 acres and Block 2 comprising 21,401 acres.

BLOCK 1: 68,956.544 acres, more or less, described as Tracts A, B, C, D, and E below.

The following lands, which are all a part of the Tierra Amarilla Grant, also known as private land claim number three, in a Patent issued to Francisco Martinez on February 21, 1881, which Patent was recorded in the Office of the County Clerk of Rio Arriba County, New Mexico in Book 15-A, pages 102 et seq., which premises are also depicted on a Map by Kenneth A. Heron, Engineer, recorded in the Office of the County Clerk of Rio Arriba County, New Mexico in Book A-89, page 61:

A portion of the mineral estate described in a Deed from Arlington Land Company to Mosota Land Company recorded in the Office of the County Clerk of Rio Arriba County, New Mexico on March 31, 1914 in Book 19-A, page 556, as follows:

- (1) The Frank Luna Tract containing 2490.7 acres, more or less;
- (2) The Lucas Martinez Tract containing 1175.8 acres, more or less, as described in a Deed from Arlington Land Company to Lucas Martinez recorded in the Office of the County Clerk of Rio Arriba County, New Mexico on January 10, 1915 in Book 20-A, page 144;
- (3) The A.V. Valdez Tract containing 2188 acres, more or less, as described in a Deed from Arlington Land Company to Antonio V. Valdez, recorded in the Office of the County Clerk of Rio Arriba County, New Mexico on February 24, 1913 in Book 20-A, page 38;
- (4) The Valdez Brothers Tract containing 3246.6 acres, more or less, as described in a Deed from Arlington Land Company to Victor and Gregorita Valdez recorded in the Office of the County Clerk of Rio Arriba County, New Mexico on February 24, 1913 in Book 19-A, page 693; and
- (5) The Espiridion Martinez Tract containing 3221.4 acres, more or less, as described in a Deed from Arlington Land Company to Espiridion Martinez recorded in the Office of the County Clerk of Rio Arriba County, New Mexico on February 24, 1913 in Book 19-A, page 685.

## EXCEPTING AND EXCLUDING THE FOLLOWING LANDS FROM THE VALDES BROTHERS TRACT (PART OF TRACT A):

- (a) 63.926 acres as described in a Warranty Deed from Leroy V. and Liz M. Hieronymus to Guillermo Pilar and Lynn T. Landmesser, recorded in the Office of the County Clerk of Rio Arriba County, New Mexico on September 18, 1986 in Book 155, page 4; and
- (b) 540.97 acres as described in a Warranty Deed from Jose Ramon Garcia to Palma Loppacher, recorded in the Office of the County Clerk of Rio Arriba County, New Mexico on April 1, 1994 in Book 178, page 566.

### Tract B:

A <u>portion</u> of the mineral estate described in a Warranty Deed from Arlington Land Company to Mosota Land Company recorded in the Office of the County Clerk of Rio Arriba County, New Mexico on August 25, 1914 in Book 20-A, page 68, as follows:

- (1) The Penn Building Company Tract containing 2988 acres, more or less;
- (2) The Wm. Kinderman Tract containing 4528 acres, more or less, SUBJECT TO a Quit Claim Deed from Andryck Corporation to Karl Bruesselbach recorded in the Office of the County Clerk of Rio Arriba County, New Mexico on September 26, 1946 in Book 30, page 552, which conveys an undivided one-half (½) mineral interest in and to 4,345 acres; and
- (3) The Cip. Salazar Tract containing 1502 acres, more or less, as described in a Deed from Arlington Land Company to Cipriano Salazar, recorded in the Office of the County Clerk of Rio Arriba County, New Mexico on April 15, 1919 in Book 21-A, page 304.

## EXCEPTING AND EXCLUDING THE FOLLOWING LANDS FROM THE PENN BUILDING COMPANY TRACT (PART OF TRACT B):

- (a) Lot 29B, Laguna Vista S/D, Unit 1, as described in a Warranty Deed from Lisa Ledwidge, Trustee, to Patrick J. Byrnes and Carol Anne Byrnes, recorded in the Office of the County Clerk of Rio Arriba County, New Mexico on February 20, 2001 in Book 331, page 737, containing 2.0 acres;
- (b) Lot 12 as described in a Warranty Deed from Glen H. Livermore and Helen M. Livermore, and Ross E. Livermore, to Scott E. Slezak and Carla A. Slezak, recorded in the Office of the County Clerk of Rio Arriba County, New Mexico on January 4, 1999 in Book 235, page 197; and

Lot 13 and 14 as described in a Warranty Deed from Glen H. Livermore and Helen M. Livermore, and Ross E. Livermore, to Scott E. Slezak and Carla A. Slezak, recorded in the Office of the County Clerk of Rio Arriba County, New Mexico on January 30, 1998 in Book 196, page 163,

collectively containing 6.0 acres;

- (c) Lot 94, Laguna Vista S/D, Unit 1, as described in a Warranty Deed from Debora J. Hamberg to Edward L. Tremba and Rosemary Ney Tremba, recorded in the Office of the County Clerk of Rio Arriba County, New Mexico on August 13, 1981 in Book 141, page 663, containing 2.0 acres;
- (d) 1.928 acres as described in a Release and Quitclaim from the Trustees under the will of John E. Andrus to David J. Alderete, recorded in the Office of the County Clerk of Rio Arriba County, New Mexico on May 1, 2002 in Book 391, page 37;
- (e) Tract A and Tract B as described in a Warranty Deed from The Woodaman Family Trust to Dean R. Danielsen, recorded in the Office of the County Clerk of Rio Arriba County, New Mexico on June 23, 1998 in Book 198, page 146, containing 3.973 acres;
- (f) 1.17 acres as described in a Release and Quitclaim from the Trustees under the will of John E. Andrus to Warren D. Smalley and Joyce Smalley-McDonagy, Trustees, recorded in the Office of the County Clerk of Rio Arriba County, New Mexico on September 6, 2002 in Book 167, page 191;

RIO ARRIBA
J.FRED VIGIL, COUNTY CLERK
200702524
Book 530 Page 2524
18 of 24
04/05/2007 08:42:28 AM
BY ERMA

- (g) Lot 65, Laguna Vista S/D, Unit 1, as described in a Warranty Deed from Rex A. Shroyer and Edna F. Shroyer to \_\_\_\_\_\_, recorded in the Office of the County Clerk of Rio Arriba County, New Mexico on July 2, 1992 in Book 171, page 95, containing 5.20 acres;
- (h) Lot 66, Laguna Vista S/D, Unit 1, as described in a Warranty Deed from Herman C. Bohnhoff and Lois M. Bohnhoff to \_\_\_\_\_\_, recorded in the Office of the County Clerk of Rio Arriba County, New Mexico on October 13, 1988 in Book 160, page 463, containing 4.64 acres;
- (i) 1.927 acres as described in a Warranty Deed from Richard D. Lueck and Susan E. Lueck to Richard D. Lueck and Susan E. Lueck, Co-Trustees, recorded in the Office of the County Clerk of Rio Arriba County, New Mexico on June 16, 1998 in Book 198, page 44;
- (j) 1.961 acres as described in a Warranty Deed from Max L. Smith and Mary C. Smith, and Melvin R. Hayes and Bernyle M. Hayes, to Cecil F. Stark, Jr. and Mary R. Stark, recorded in the Office of the County Clerk of Rio Arriba County, New Mexico on June 4, 1992 in Book 170, page 721;
- (k) 51.27 acres as described in a Warranty Deed from Rex A. Shroyer and Edna F. Shroyer, Trustees, to Jorge A. Valle and Martha L. Valle, recorded in the Office of the County Clerk of Rio Arriba County, New Mexico on January 10, 2000 in Book 301, page 438;
- (1) A tract of land as described in a Warranty Deed from Rex A. Shroyer and Edna F. Shroyer, Trustees, to Charles A. Slocomb and Constance D. Slocomb, recorded in the Office of the County Clerk, Rio Arriba County of New Mexico on May 31, 2002 in Book 395, page 425; and

Pond Tract 5 as described in a Warranty Deed from Mary Ann Wightman to Charles A. Slocomb and Constance D. Slocomb, recorded in the Office of the County Clerk of Rio Arriba County, New Mexico on April 6, 1999 in Book 241, page 950.

Collectively containing 15.0 acres;

- (m) Tract 12-A as described in a Warranty Deed from Patsy P. Hughes to Donald D. Cobb and Constance M. Cobb, recorded in the Office of the County Clerk of Rio Arriba County, New Mexico on November 16, 1992 in Book 172, page 463, containing 2.60 acres;
- (n) Tract 12-B as described in a Warranty Deed from Charles A. Slocomb and Constance D. Slocomb to Donald D. Cobb and Constance M. Cobb, recorded in the Office of the County Clerk of Rio Arriba County, New Mexico on January 12, 2000 in Book 301, page 577, containing 2.29 acres;
- (o) 2.476 acres as described in a Warranty Deed from Max L. Smith and Mary C. Smith, and Melvin R. and Bernyle M. Hayes, to Gene D. Bowling and Marjorie A. Bowling, recorded in the Office of the County Clerk of Rio Arriba County, New Mexico on May 14, 1990 in Book 164, page 579;
- (p) 2.025 acres as described in a Warranty Deed from Kenneth R. Baker and Patricia C. Baker to Marvin S. Canter and Melissa Faye Canter, recorded in the Office of the County Clerk of Rio Arriba County, New Mexico on April 4, 2000 in Book 307, page 544; and

RIO ARRIBA
J.FRED VIGIL, COUNTY CLERK
200702524
Book 530 Page 2524
19 of 24
04/05/2007 08:42:28 AM
BY ERMA

3

### EXCEPTING AND EXCLUDING THE FOLLOWING LANDS FROM THE WM. KINDERMAN TRACT (PART OF TRACT B):

(q) 947.70 acres, being part of the lands described in a Warranty Deed from the Trustees under the will of John E. Andrus to Commercial Holding Company and Unser, LLC, recorded in the Office of the County Clerk of Rio Arriba County, New Mexico on October 4, 2004 in Book 517, page 472.

## EXCEPTING AND EXCLUDING THE FOLLOWING LANDS FROM THE CIP. SALAZAR TRACT (PART OF TRACT B):

(r) 915.87 acres, being part of the lands described in a Warranty Deed from the Trustees under the will of John E. Andrus to Commercial Holding Company and Unser, LLC, recorded in the Office of the County Clerk of Rio Arriba County, New Mexico on October 4, 2004 in Book 517, page 472.

#### Tract C:

The mineral estate described in (i) a Deed from Arlington Land Company to Mosota Land Company recorded in the Office of the County Clerk of Rio Arriba County, New Mexico in Book 22-A, page 001, (ii) a Quitclaim Deed from Andryck Corporation to The Penn Building Company recorded the Office of the County Clerk of Rio Arriba County, New Mexico on June 11, 1947 in Book 34, page 316; (iii) a Mineral Rights Deed from the Penn Building Company to the Trustees under the will of John E. Andrus recorded in the Office of the County Clerk of Rio Arriba County, New Mexico in Book 7, page 431; and (iv) a Final Decree in Case No. 4774 in the District Court of Rio Arriba County, New Mexico recorded in Book 34, page 475, as follows:

Lot 6, Nutrias Valley Tract, containing approximately 48,686.31 acres, more or less;

SUBJECT TO an Assignment of Royalties from The Penn Building Company, et. al., to Raymond Spill, et. al., recorded in the Office of the County Clerk of Rio Arriba County, New Mexico, on August 6, 1956 in Book 28, page 354.

#### EXCEPTING AND EXCLUDING THE FOLLOWING LANDS FROM TRACT C:

- (a) Lots 24, 25 and 26 Talavera S/D, Unit 1, recorded in the Office of the County Clerk of Rio Arriba County, New Mexico on November 23, 1968 in Book of Plats, page 389, containing 18.60 acres; and
- (b) 96.54 acres as described in a Mineral Deed from the Trustees under the will of John E. Andrus to the United States of America, recorded in the Office of the County Clerk of Rio Arriba County, New Mexico on January 13, 1958 in Book 32, page 491.

### Tract D:

The mineral estate in the land known as the W.D. Chiles Tract containing 653 acres, more or less, as described in a Warranty Deed from The Penn Building Company to W. D. Chiles, recorded in the Office of the County Clerk of Rio Arriba County, New Mexico on April 1, 1937 in Book 23-A, page 606.

RIO ARRIBA J.FRED VIGIL, COUNTY CLERK 200702524 Book 530 Page 2524 20 of 24 04/05/2007 08:42:28 AM

#### 1 ract L

The oil and gas mineral interest only in the El Vado Lake State Park tract containing 966.8 acres, more or less, as reserved in A Quit Claim Deed from Mosota Land Company to the Middle Rio Grande Conservancy District, recorded in the Office of the County Clerk of Rio Arriba County, New Mexico on December 26, 1930 in Book 25, page 169.

THE FOREGOING TRACTS, LESS THE EXCLUDED LANDS, CONTAIN 68,956.544 GROSS ACRES, MORE OR LESS.

### BLOCK 2: 21,401 acres, more or less, described as below.

All of the Mineral Estate as described in Deed 19-A, page 556, and a portion of the Mineral Estate as described in Deed 19-A, page 428; which are all a part of the Tierra Amarilla Grant also known as private land claim number three, patent issued to Francisco Martinez on February 21, 1881, which patent was recorded in the Office of the County Clerk, Rio Arriba County, New Mexico, Book 15-A at pages 102 et seq., and which premises are also depicted on the Map by Kenneth A. Heron, Engineer and recorded in the Office of the County Clerk, Rio Arriba County, New Mexico in Book A-89, page 61-62 as the following tracts:

As covered in Deed 19-A, page 556:

- G-1: The Geo. Becker Tracts containing 7991 acres, more or less, as described in Deed from the Arlington Land Company to George Becker, dated December 27, 1917 and recorded in the Office of the County Clerk, Rio Arriba County, New Mexico, on February 04, 1918 in Book 20-A, page 655.
- G-2: The Espiridon Martinez Tract containing 3221.4 acres, more or less, as described in Deed from the Arlington Land Company to Espiridon Martinez recorded in the Office of the County Clerk, Rio Arriba County, New Mexico, on February 24, 1913 in Book 19-A, page 685.
- G-3: The Frank Luna Tract containing 2490.7 acres more or less, as described in Deed from the Arlington Land Company to Francisco D. Luna, Jr., dated March 17, 1913 and recorded in the Office of the County Clerk, Rio Arriba County, New Mexico, on July 22, 1914 in Book 20-A, page 4-7.
- <u>G-4</u>: The Lucas Martinez Tract containing 1176.8 acres more or less, as described in Deed from the Arlington Land Company to Lucas Martinez recorded in the Office of the County Clerk, Rio Arriba County, New Mexico, on January 10, 1915 in Book 20-A, page 144.
- G-5: The A.V. Valdez Tract containing 2188 acres more or less as described in Deed from the Arlington Land Company to Antonio V. Valdez, recorded in the Office of the County Clerk, Rio Arriba County, New Mexico, on February 24, 1913 in Book 20-A, page 38.
- G-6: The Valdez Brothers Tract containing 3246.6 acres more or less, as described in Deed from the Arlington Land Company to Victor and Gregorita Valdez recorded in the Office of the County Clerk, Rio Arriba County, New Mexico, on February 24, 1913 in Book 19-A, page 693.
- G-7: Gom. Salazar Tract, containing 1181 acres more or less, as described in Deed from the Arlington Land Company to Kenneth A. Heron dated July 1, 1918, and recorded in the Office of the County Clerk, Rio Arriba County, New Mexico, on September 19, 1918 in Book 21-A, page 148-150.
- <u>G-8</u>: Ulibarri No. 1 Tract containing 10,376 acres more or less, as described in Deed from the Arlington Land Company to Ismael Ulibarri & Bros., dated December 18, 1912 and recorded in the Office of the County Clerk, Rio Arriba County, New Mexico, on August 3, 1914 in Book 20-A, page 19-23.
- G-9: Ismael Ulibarri, No. 2 Tract containing 3649 acres more or less, as described in Deed from the Arlington Land Company to Ismael Ulibarri & Bros., dated April 14, 1916 and recorded in the Office of the County Clerk, Rio Arriba County, New Mexico, on July 22, 1916 in Book 20-A, page 323-326.

G-10: M.D. Esquibel Tract containing 5545 acres more or less, as described in Deed from the Arlington Land Company to Manuel D. Esquibel and Antonio J. Esquibel, dated January 2, 1913 and recorded in the Office of the County Clerk, Rio Arriba County, New Mexico, on July 23, 1914 in Book 20-A, page 11-14.

As covered in Deed 19-A, page 556 and Deed 19-A, page 428:

G-11: Everett G. Clark Tract containing 9544 acres, more or less, a described in Deed from the Arlington Land Company to James F. Hutchinson, dated April 2, 1917 and recorded in the Office of the County Clerk, Rio Arriba County, New Mexico, on May 30, 1917 in Book 20-A, page 477-480.

### EXCEPTING AND EXCLUDING, HOWEVER, FROM THE ABOVE-DESCRIBED PROPERTY, THE FOLLOWING TRACTS.

- E-1: The Geo. Becker Tracts containing 7991 acres, more or less, as described in Deed from the Arlington Land Company to George Becker, dated December 27, 1917 and recorded in the Office of the County Clerk, Rio Arriba County, New Mexico, on February 04, 1918 in Book 20-A, page 655. (Same land as Tract G-1.)
- E-2: The Frank Luna Tract containing 2490.7 acres more or less, as described in Deed from the Arlington Land Company to Francisco D. Luna, Jr., dated March 17, 1913 and recorded in the Office of the County Clerk, Rio Arriba County, New Mexico, on July 22, 1914 in Book 20-A, page 4-7. (Same land as Tract G-3.)
- <u>E-3</u>: The Lucas Martinez Tract containing 1176.8 acres more or less as described in Deed from the Arlington Land Company to Lucas Martinez recorded in the Office of the County Clerk, Rio Arriba County, New Mexico, on January 10, 1915 in Book 20-A, page 144. (Same land as Tract G-4.)
- <u>E-4</u>: The A.V. Valdez Tract containing 2188 acres more or less as described in Deed from the Arlington Land Company to Antonio V. Valdez, recorded in the Office of the County Clerk, Rio Arriba County, New Mexico, on February 24, 1913 in Book 20-A, page 38. (Same land as Tract G-5.)
- E-5: The Valdez Brothers Tract containing 3246.6 acres more or less, as described in Deed from the Arlington Land Company to Victor and Gregorita Valdez recorded in the Office of the County Clerk, Rio Arriba County, New Mexico, on February 24, 1913 in Book 19-A, page 693. (Same land as Tract G-6.)
- <u>E-6</u>: The Espiridion Martinez Tract containing 3221.4 acres as described in Deed from the Arlington Land Company to Espiridon Martinez recorded in the Office of the County Clerk, Rio Arriba County, New Mexico, on February 24, 1913 in Book 19-A, page 685. (Same land as Tract G-2.)
- <u>E-7</u>: 63.93 acres, more or less, as described in Warranty Deed from Leroy V. and Liz M. Hieronymus to Guillermo Pilar and Lynn T. Landmesser, recorded in the Office of the County Clerk, Rio Arriba County, New Mexico, on September 18, 1986 in Book 155, page 4-5. (*Located wholly within Tract E-5*.)
- E-8: 540.97 acres, more or less as described in Warranty Deed from Jose Ramon Garcia to Palma Loppacher, recorded in the Office of the County Clerk, Rio Arriba County, New Mexico, on April 1, 1994 in Book 178, page 566-568. (426.97 acres are located within Tract E-5, and 114 acres comprise part of Tract G-7.)

RIO ARRIBA
J.FRED VIGIL, COUNTY CLERK
200702524
Book 530 Page 2524
22 of 24
04/05/2007 08:42:28 AM
BY ERMA

E-9: 1054.39 acres, more or less, as described in Warranty Deed recorded in the Office of the County Clerk, Rio Arriba County, New Mexico, on November 29, 1983, in Book 147, page 393 and as shown as Tract entitled Gregorio F. Garcia on the Plat of Survey for the heirs of Jose Antonio Garcia Y Piedad R. Garcia recorded in the Office of the County Clerk, Rio Arriba County, New Mexico on June 21, 1984 in Book F-99, page 1405 as Document # 28029. (351.46 acres are located within Tract E-5, and 702.93 acres comprise parts of Tracts G-7 and G-8.)

5 P. 5

E-10: 1054.38 acres, more or less, as shown as Tract entitled Lourdes G. Maestas on the Plat of Survey for the heirs of Jose Antonio Garcia Y Piedad R. Garcia recorded in the Office of the County Clerk, Rio Arriba County, New Mexico on June 21, 1984 in Book F-99, page 1405 as Document # 28029. (Comprising parts of Tracts G-7 and G-8.)

E-11: 1205.65 acres, more or less, as described in Warranty Deed recorded in the Office of the County Clerk, Rio Arriba County, New Mexico, on November 19, 1993, in Book 172, page 503-504 and as shown as Tracts entitled Adan Garcia on the Plat of Survey for the heirs of Jose Antonio Garcia Y Piedad R. Garcia recorded in the Office of the County Clerk, Rio Arriba County, New Mexico on June 21, 1984 in Book F-99, page 1405 as Document # 28029. (Comprising parts of Tracts G-7, G-8, and G-9.)

E-12: 1700.30 acres, more or less, as described in Warranty Deed recorded in the Office of the County Clerk, Rio Arriba County, New Mexico, on June September 6, 1990, in Book 165, page 444-445 and as shown as Tracts entitled Manuel R. Garcia on the Plat of Survey for the heirs of Jose Antonio Garcia Y Piedad R. Garcia recorded in the Office of the County Clerk, Rio Arriba County, New Mexico on June 21, 1984 in Book F-99, page 1405 as Document # 28029. (Comprising parts of Tracts G-7, G-8, and G-9.)

E-13: A certain parcel identified as "RANCH TRACT 1870.56 ACRES", as shown on plat entitled "SURVEY FOR RAYMOND A. AND MARY DIANNE WHITMIRE...", filed in the Office of the County Clerk, Rio Arriba County, New Mexico, on September 25, 1995, in Plat Book O-655, page 3765, as Document No. 120985. (Comprising parts of Tracts G-8 and G-9.)

E-14: A certain parcel identified as "STONE HOUSE TRACT 17.81 ACRES", as shown on plat entitled "AMENDED PLAT OF LOT LINE ADJUSTMENT BETWEEEN WENDELL W. HENNIGH AND S.A.M. CO., L.L.C. DBA RED RABBIT RANCH..." filed in the Office of the County Clerk, Rio Arriba County, New Mexico, on October 24, 2001 in Plat Book W-143, page 7476, as Document No. 216879. (Comprising part of Tract G-8.)

<u>E-15</u>: 3.72 acres, more or less, identified as "Creek Tract", as shown on plat filed in the Office of the County Clerk, Rio Arriba County, New Mexico, on January 29, 1997, in Plat Book P-135, page 3676. (Comprising part of Tract G-8.)

E-16: 13.57 acres, more or less, identified as "West Tract", as shown on plat filed in the Office of the County Clerk, Rio Arriba County, New Mexico, on October 24, 2001, in Plat Book W-143, page, page 1476. (Comprising part of Tract G-8.)

<u>E-17</u>: 57.89 acres, more or less, <u>and</u> 3.27 acres, more or less, as described in Warranty Deed recorded in Book 146, page 150 and Quitclaim Deed recorded in Book 146, page 152. (Comprising part of Tract G-8.)

<u>E-18</u>: 151.57 acres, more or less, as described in Deed from the Louis C. Crawford and Elizabeth I. Crawford to The T & B Crawford Family Limited Partnership, dated June 23, 2000 and recorded in

RIO ARRIBA
J.FRED VIGIL, COUNTY CLERK
200702524
Book 530 Page 2524
23 of 24
04/05/2007 08:42:28 AM
BY ERMA

the Office of the County Clerk, Rio Arriba County, New Mexico, on May 11, 2001 in Book 340, page 251-253. (Comprising part of Tract G-11.)

E-19: 1998.35 acres, more or less, as described in Release and Quitclaim from the John E. Andrus Trust to Vaughn A. Johnson and Karen C. Johnson, dated April 29, 2002 and recorded in the Office of the County Clerk, Rio Arriba County, New Mexico, on May 1, 2002 in Book 391, page 25-30. (Comprising part of Tract G-11.)



RIO ARRIBA
J.FRED VIGIL, COUNTY CLERK
200702524
Book 530 Page 2524
Book 530 Page 24 of 24
04/05/2007 08:42:28 AM

3.(2)

R ) ARRIBA J.FRED .:GIL, COUNTY CLERK 200702529 Book 530 Page 2529 1 of 12 04/05/2007 09:03:37 AM

#### ASSIGNMENT OF OIL AND GAS LEASE

This Assignment of Oil and Gas Lease (the "Assignment") is from LYNX PRODUCTION COMPANY, INC., a Texas corporation, whose address is 2100 Ross Avenue, Suite 860, LB No. 52, Dallas, Texas 75201(referred to as "Assignor") to APPROACH OIL & GAS INC., a Delaware corporation, whose address is 6300 Ridglea Place, Suite 1107, Fort Worth, Texas 76116-5737 (referred to as "Assignee").

For adequate consideration the receipt of which is acknowledged, Assignor, subject to the terms and provisions herein contained as well as the reservation herein after set forth, does hereby grant, sell, assign and convey, unto Assignee, its successors and assigns, the Oil and Gas Lease identified on Exhibit "A" attached to and made a part hereof and the lands covered by the Lease as described on Exhibit "A" (such Oil and Gas Lease being referred to as the "Lease" and the lands covered by the Lease being referred to as the "Lands"). For purposes of this Assignment the Lease and the Lands sold and conveyed by Assignor to Assignee as contemplated in this Assignment hereinafter jointly are referred to as the "Assigned Interests".

This Assignment and the Assigned Interests are further made expressly subject to the following:

- 1. The sixteen and twenty five one-hundredths percent (16.25%) royalty interest as provided in the Lease and to all of the terms, conditions, provisions and obligations set forth in the Lease.
- 2. Assignor warrants that the Assigned Interests are assigned to Assignee free and clear of all liens, security interests and other such encumbrances created by, through and under Assignor, but not otherwise. EXCEPT AS PROVIDED IN THE PRECEDING SENTENCE, THIS ASSIGNMENT IS WITHOUT WARRANTY, EXPRESS, IMPLIED, OR STATUTORY, WHATSOEVER.
- 3. Assignor hereby excepts and reserves unto itself, its successors and assigns, as an overriding royalty interest, three and seventy five one-hundredths percent (3.75%) of all the oil, gas and other hydrocarbons and / or substances covered by the Lease which are produced from or attributable to the Lease and the Lands. The overriding royalty shall be charged with and shall bear its proportionate part of the gross production, pipeline, severance, windfall profit and all other taxes which may be levied or assessed against or with respect to oil, gas, casinghead gas and liquid hydrocarbons produced from or attributable to the Lands, regardless of whether such taxes are initially paid by Assignor or are paid by or caused to be paid by parties conducting operations for the production of oil and gas, purchasers of such production or others. In addition, Assignor shall pay all ad valorem taxes assessed against the overriding royalty interests herein reserved. The overriding royalty reserved hereunder shall be computed after deducting from oil and gas production attributable to the Lands, or the market value thereof, (i) hydrocarbons that are lost, flared, used in operations on the Lands or lands pooled or unitized with the Lands (including, but not limited to, drilling, recycling, gas lifting and production), or used to transport, separate, dehydrate, condition, process or render such production merchantable and (ii) the costs of

transporting oil, gas, casinghead gas and liquid hydrocarbons and/or rendering it merchantable, including, but not limited to, the costs of treating, conditioning, dehydrating, transporting, separating, compressing and processing the hydrocarbons.

The following provisions apply to Assignor's overriding royalty interest:

- (a) <u>Proportionate Reduction</u>: In the event the Lease covers interests in the Lands which are less than the entire mineral fee or if Assignor owns less than 100% of the leasehold interest in and to the Lease, then Assignor's overriding royalty interest will be proportionately reduced.
- (b) <u>Pooling</u>: Assignor's overriding royalty will be subject to pooling and unitization on the same terms as the landowner's royalty reserved in the Lease.
- (c) Extensions and Renewals: Assignor's overriding royalty will apply to any and all renewals or extensions of the Lease, in whole or in part, which are acquired during the term of the Lease and/or within two (2) years after expiration of the Lease, or any portion or portions of the Lease.
- 4. Assignee expressly assumes and agrees to perform at Assignee's sole expense all of Assignor's obligations arising or accruing after the date of this Assignment which relate to the ownership and / or operation of the Assigned Interests and are contained in or covered by the Lease, including but not limited to the timely plugging and abandoning in accordance with all applicable regulatory and contractual requirements of all wells drilled by or on behalf of Assignee upon the Lease and the Lands.
- 5. In conducting or causing to be conducted any operations or activities upon the Lease and the Lands, Assignee agrees to comply with, and to cause Assignee's contractors and subcontractors to comply with, all laws, ordinances, rules and regulations, federal, state and municipal, as applicable, with respect to such operations and activities.
- 6. Assignee hereby agrees and legally obligates itself to indemnify and defend Assignor from and against any and all liabilities, liens, demands, judgments, suits and claims of any kind or character, including all costs and expenses associated therewith, arising out of, in connection with or resulting from the ownership and / or operation of the Assigned Interests, including but not limited to all claims for environmental conditions, which arise or are initially asserted subsequent to the date of this Assignment.
- Assignee acknowledges that it is experienced and actively engaged in the oil and gas business. Assignee has relied exclusively upon its own expertise and the expertise of its employees, agents and consultants in evaluating the oil and gas potential of the Leases and the Lands, and in deciding to enter into the transaction evidenced by this Assignment. In so doing, Assignee is not relying upon any information or data furnished by Assignor or any third parties associated with Assignor, past or present, or upon any statements or representations made by Assignor or anyone representing or associated with Assignor.

RIO ARRIBA
J.FRED VIGIL, COUNTY CLERK
200702529
Book 530 Page 2529
2 of 12
04/05/2007 09:03:37 AM
BY ERMA

The terms, covenants and conditions hereof shall be binding upon and shall inure to the benefit of Assignor and Assignee and their respective successors and assigns; and such terms, covenants and conditions shall be covenants running with the Assigned Interests, and with each subsequent transfer or assignment thereof.

This Assignment may be executed in counterparts, each of which shall be deemed an original and all of which taken together shall be deemed one original instrument provided this Assignment, or a counterpart hereof, is signed by Assignor and Assignee.

This Assignment is executed by Assignor on and to be effective as of the date indicated in its acknowledgment included herewith.

ASSIGNOR:

LYNX PRODUCTION COMPANY, INC.

President

ASSIGNEE:

APPROACH OIL & GAS INC.

By:

J. Ross Craft
President

RIO ARRIBA J.FRED VIGIL, COUNTY CLERK 200702529 Book 530 Page 2529 3 of 12 04/05/2007 09:03:37 AM

#### STATE OF TEXAS COUNTY OF DALLAS

This instrument was acknowledged before me this 144 day of March, 2007, by Robert S. Craine, President of Lynx Production Company, Inc., a corporation.

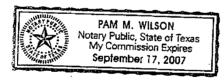
STEVEN C. HAWORTH
MY COMMISSION EXPIRES
March 12, 2010

Notary Public State of Texas

um Usamor

#### STATE OF TEXAS COUNTY OF TARRANT

This instrument was acknowledged before me this \_\_\_\_\_ day of March, 2007, by J. Ross Craft, President of Approach Oil & Gas Inc., a corporation.



Notary Public
State of Texas

RIO ARRIBA
J.FRED VIGIL, COUNTY CLERK
200702529
Book 530 Page 2529
4 of 12
04/05/2007 09:03:37 AM
BY ERMA

RIO ARRIBA 2529 Book 530 Page 5 of 12 05/2007 09:03:37 AM

EXHIBIT "A"

ATTACHED TO AND MADE A PART OF THAT CERTAIN ASSIGNMENT OF OIL AND GAS LEASE DATED MARCH 7, 2007, BY AND BETWEEN LYNX PRODUCTION COMPANY, INC., AS ASSIGNOR, AND APPROACH OIL & GAS INC., AS ASSIGNEE

Oil and Gas Lease dated February 27, 2007, between Robert B. Rowling, William C. Dunlap, Thomas Hassen, Minerva Partners, Ltd., a Texas limited partnership, Recklaw Ventures, Ltd., and Michael T. Popejoy, as Lessor, and Lynx Production Company, Inc., as Lessee, covering 90,357.544 acres of land, more or less, out of the Tierra Amarilla Grant, Rio Arriba County, New Mexico, described as follows:

#### PART 1

The following lands, which are all a part of the Tierra Amarilla Grant, also known as private land claim number three, in a Patent issued to Francisco Martinez on February 21, 1881, which Patent was recorded in the Office of the County Clerk of Rio Arriba County, New Mexico in Book 15-A, pages 102 et seq., which premises are also depicted on a Map by Kenneth A. Heron, Engineer, recorded in the Office of the County Clerk of Rio Arriba County, New Mexico in Book A-89, page 61:

#### Tract A:

A portion of the mineral estate described in a Deed from Arlington Land Company to Mosota Land Company recorded in the Office of the County Clerk of Rio Arriba County, New Mexico on March 31, 1914 in Book 19-A, page 556, as follows:

- (1)The Frank Luna Tract containing 2490.7 acres, more or less;
- The Lucas Martinez Tract containing 1175.8 acres, more or less, as described in a Deed from Arlington Land Company to Lucas Martinez recorded in the Office of the County Clerk of Rio Arriba County, New Mexico on January 10, 1915 in Book 20-A, page 144;
- The A.V. Valdez Tract containing 2188 acres, more or less, as described in a Deed from (3) Arlington Land Company to Antonio V. Valdez, recorded in the Office of the County Clerk of Rio Arriba County, New Mexico on February 24, 1913 in Book 20-A, page 38;
- The Valdez Brothers Tract containing 3246.6 acres, more or less, as described in a Deed (4)from Arlington Land Company to Victor and Gregorita Valdez recorded in the Office of the County Clerk of Rio Arriba County, New Mexico on February 24, 1913 in Book 19-A, page 693; and
- The Espiridion Martinez Tract containing 3221.4 acres, more or less, as described in a Deed from Arlington Land Company to Espiridion Martinez recorded in the Office of the County Clerk of Rio Arriba County, New Mexico on February 24, 1913 in Book 19-A, page 685.

EXCEPTING AND EXCLUDING THE FOLLOWING LANDS FROM THE VALDES BROTHERS TRACT (PART OF TRACT A):

R: ARRIBA
J.FRED ..GIL, COUNTY CLERK
200702529
Book 530 Page 2529
6 of 12
04/05/2007 09:03:37 AM
BY ERMA

- (a) 63.926 acres as described in a Warranty Deed from Leroy V. and Liz M. Hieronymus to Guillermo Pilar and Lynn T. Landmesser, recorded in the Office of the County Clerk of Rio Arriba County, New Mexico on September 18, 1986 in Book 155, page 4; and
- (b) 540.97 acres as described in a Warranty Deed from Jose Ramon Garcia to Palma Loppacher, recorded in the Office of the County Clerk of Rio Arriba County, New Mexico on April 1, 1994 in Book 178, page 566.

### Tract B:

A <u>portion</u> of the mineral estate described in a Warranty Deed from Arlington Land Company to Mosota Land Company recorded in the Office of the County Clerk of Rio Arriba County, New Mexico on August 25, 1914 in Book 20-A, page 68, as follows:

- (1) The Penn Building Company Tract containing 2988 acres, more or less;
- (2) The Wm. Kinderman Tract containing 4528 acres, more or less, SUBJECT TO a Quit Claim Deed from Andryck Corporation to Karl Bruesselbach recorded in the Office of the County Clerk of Rio Arriba County, New Mexico on September 26, 1946 in Book 30, page 552, which conveys an undivided one-half (½) mineral interest in and to 4,345 acres; and
- (3) The Cip. Salazar Tract containing 1502 acres, more or less, as described in a Deed from Arlington Land Company to Cipriano Salazar, recorded in the Office of the County Clerk of Rio Arriba County, New Mexico on April 15, 1919 in Book 21-A, page 304.

# EXCEPTING AND EXCLUDING THE FOLLOWING LANDS FROM THE PENN BUILDING COMPANY TRACT (PART OF TRACT B):

- (a) Lot 29B, Laguna Vista S/D, Unit 1, as described in a Warranty Deed from Lisa Ledwidge, Trustee, to Patrick J. Byrnes and Carol Anne Byrnes, recorded in the Office of the County Clerk of Rio Arriba County, New Mexico on February 20, 2001 in Book 331, page 737, containing 2.0 acres;
- (b) Lot 12 as described in a Warranty Deed from Glen H. Livermore and Helen M. Livermore, and Ross E. Livermore, to Scott E. Slezak and Carla A. Slezak, recorded in the Office of the County Clerk of Rio Arriba County, New Mexico on January 4, 1999 in Book 235, page 197; and
- Lot 13 and 14 as described in a Warranty Deed from Glen H. Livermore and Helen M. Livermore, and Ross E. Livermore, to Scott E. Slezak and Carla A. Slezak, recorded in the Office of the County Clerk of Rio Arriba County, New Mexico on January 30, 1998 in Book 196, page 163,

collectively containing 6.0 acres;

- (c) Lot 94, Laguna Vista S/D, Unit 1, as described in a Warranty Deed from Debora J. Hamberg to Edward L. Tremba and Rosemary Ney Tremba, recorded in the Office of the County Clerk of Rio Arriba County, New Mexico on August 13, 1981 in Book 141, page 663, containing 2.0 acres;
- (d) 1.928 acres as described in a Release and Quitclaim from the Trustees under the will of John E. Andrus to David J. Alderete, recorded in the Office of the County Clerk of Rio Arriba County, New Mexico on May 1, 2002 in Book 391, page 37;

RIO A IBA J.FRED VIGIL, COUNTY CLERK 200702529 Book 530 Page 2529 7 of 12 04/05/2007 09:03:37 AM BY ERMA

- (e) Tract A and Tract B as described in a Warranty Deed from The Woodaman Family Trust to Dean R. Danielsen, recorded in the Office of the County Clerk of Rio Arriba County, New Mexico on June 23, 1998 in Book 198, page 146, containing 3.973 acres;
- (f) 1.17 acres as described in a Release and Quitclaim from the Trustees under the will of John E. Andrus to Warren D. Smalley and Joyce Smalley-McDonagy, Trustees, recorded in the Office of the County Clerk of Rio Arriba County, New Mexico on September 6, 2002 in Book 167, page 191;
- (g) Lot 65, Laguna Vista S/D, Unit 1, as described in a Warranty Deed from Rex A. Shroyer and Edna F. Shroyer to \_\_\_\_\_\_, recorded in the Office of the County Clerk of Rio Arriba County, New Mexico on July 2, 1992 in Book 171, page 95, containing 5.20 acres;
- (h) Lot 66, Laguna Vista S/D, Unit 1, as described in a Warranty Deed from Herman C. Bohnhoff and Lois M. Bohnhoff to \_\_\_\_\_\_, recorded in the Office of the County Clerk of Rio Arriba County, New Mexico on October 13, 1988 in Book 160, page 463, containing 4.64 acres;
- (i) 1.927 acres as described in a Warranty Deed from Richard D. Lueck and Susan E. Lueck to Richard D. Lueck and Susan E. Lueck, Co-Trustees, recorded in the Office of the County Clerk of Rio Arriba County, New Mexico on June 16, 1998 in Book 198, page 44;
- (j) 1.961 acres as described in a Warranty Deed from Max L. Smith and Mary C. Smith, and Melvin R. Hayes and Bernyle M. Hayes, to Cecil F. Stark, Jr. and Mary R. Stark, recorded in the Office of the County Clerk of Rio Arriba County, New Mexico on June 4, 1992 in Book 170, page 721;
- (k) 51.27 acres as described in a Warranty Deed from Rex A. Shroyer and Edna F. Shroyer, Trustees, to Jorge A. Valle and Martha L. Valle, recorded in the Office of the County Clerk of Rio Arriba County, New Mexico on January 10, 2000 in Book 301, page 438;
- (1) A tract of land as described in a Warranty Deed from Rex A. Shroyer and Edna F. Shroyer, Trustees, to Charles A. Slocomb and Constance D. Slocomb, recorded in the Office of the County Clerk, Rio Arriba County of New Mexico on May 31, 2002 in Book 395, page 425; and

Pond Tract 5 as described in a Warranty Deed from Mary Ann Wightman to Charles A. Slocomb and Constance D. Slocomb, recorded in the Office of the County Clerk of Rio Arriba County, New Mexico on April 6, 1999 in Book 241, page 950,

Collectively containing 15.0 acres;

- (m) Tract 12-A as described in a Warranty Deed from Patsy P. Hughes to Donald D. Cobb and Constance M. Cobb, recorded in the Office of the County Clerk of Rio Arriba County, New Mexico on November 16, 1992 in Book 172, page 463, containing 2.60 acres;
- (n) Tract 12-B as described in a Warranty Deed from Charles A. Slocomb and Constance D. Slocomb to Donald D. Cobb and Constance M. Cobb, recorded in the Office of the County Clerk of Rio Arriba County, New Mexico on January 12, 2000 in Book 301, page 577, containing 2.29 acres;
- (o) 2.476 acres as described in a Warranty Deed from Max L. Smith and Mary C. Smith, and Melvin R. and Bernyle M. Hayes, to Gene D. Bowling and Marjorie A. Bowling, recorded in the

Office of the County Clerk of Rio Arriba County, New Mexico on May 14, 1990 in Book 164, page 579;

(p) 2.025 acres as described in a Warranty Deed from Kenneth R. Baker and Patricia C. Baker to Marvin S. Canter and Melissa Faye Canter, recorded in the Office of the County Clerk of Rio Arriba County, New Mexico on April 4, 2000 in Book 307, page 544; and

## EXCEPTING AND EXCLUDING THE FOLLOWING LANDS FROM THE WM. KINDERMAN TRACT (PART OF TRACT B):

(q) 947.70 acres, being part of the lands described in a Warranty Deed from the Trustees under the will of John E. Andrus to Commercial Holding Company and Unser, LLC, recorded in the Office of the County Clerk of Rio Arriba County, New Mexico on October 4, 2004 in Book 517, page 472.

# EXCEPTING AND EXCLUDING THE FOLLOWING LANDS FROM THE CIP. SALAZAR TRACT (PART OF TRACT B):

(r) 915.87 acres, being part of the lands described in a Warranty Deed from the Trustees under the will of John E. Andrus to Commercial Holding Company and Unser, LLC, recorded in the Office of the County Clerk of Rio Arriba County, New Mexico on October 4, 2004 in Book 517, page 472.

### Tract C:

The mineral estate described in (i) a Deed from Arlington Land Company to Mosota Land Company recorded in the Office of the County Clerk of Rio Arriba County, New Mexico in Book 22-A, page 001, (ii) a Quitclaim Deed from Andryck Corporation to The Penn Building Company recorded the Office of the County Clerk of Rio Arriba County, New Mexico on June 11, 1947 in Book 34, page 316; (iii) a Mineral Rights Deed from the Penn Building Company to the Trustees under the will of John E. Andrus recorded in the Office of the County Clerk of Rio Arriba County, New Mexico in Book 7, page 431; and (iv) a Final Decree in Case No. 4774 in the District Court of Rio Arriba County, New Mexico recorded in Book 34, page 475, as follows:

Lot 6, Nutrias Valley Tract, containing approximately 48,686.31 acres, more or less;

SUBJECT TO an Assignment of Royalties from The Penn Building Company, et. al., to Raymond Spill, et. al., recorded in the Office of the County Clerk of Rio Arriba County, New Mexico, on August 6, 1956 in Book 28, page 354.

#### EXCEPTING AND EXCLUDING THE FOLLOWING LANDS FROM TRACT C:

- (a) Lots 24, 25 and 26 Talavera S/D, Unit 1, recorded in the Office of the County Clerk of Rio Arriba County, New Mexico on November 23, 1968 in Book of Plats, page 389, containing 18.60 acres; and
- (b) 96.54 acres as described in a Mineral Deed from the Trustees under the will of John E. Andrus to the United States of America, recorded in the Office of the County Clerk of Rio Arriba County, New Mexico on January 13, 1958 in Book 32, page 491.

RIO ARRIBA
J.FRED VIGIL, COUNTY CLERK
200702529
Book 530 Page 2529
8 of 12
04/05/2007 09:03:37 AM
BY ERMA

RIO ARRIBA
J.FRED VIGIL, COUNTY CLERK
200702529
Book 530 Page 2529
9 of 12
04/05/2007 09:03:37 AM
BY ERMA

### Tract D:

The mineral estate in the land known as the W.D. Chiles Tract containing 653 acres, more or less, as described in a Warranty Deed from The Penn Building Company to W. D. Chiles, recorded in the Office of the County Clerk of Rio Arriba County, New Mexico on April 1, 1937 in Book 23-A, page 606.

### Tract E

The oil and gas mineral interest only in the El Vado Lake State Park tract containing 966.8 acres, more or less, as reserved in A Quit Claim Deed from Mosota Land Company to the Middle Rio Grande Conservancy District, recorded in the Office of the County Clerk of Rio Arriba County, New Mexico on December 26, 1930 in Book 25, page 169.

THE FOREGOING TRACTS, LESS THE EXCLUDED LANDS, CONTAIN 68,956.544 GROSS ACRES, MORE OR LESS.

#### PART 2

All of the Mineral Estate as described in Deed 19-A, page 556, and a portion of the Mineral Estate as described in Deed 19-A, page 428; which are all a part of the Tierra Amarilla Grant also known as private land claim number three, patent issued to Francisco Martinez on February 21, 1881, which patent was recorded in the Office of the County Clerk, Rio Arriba County, New Mexico, Book 15-A at pages 102 et seq., and which premises are also depicted on the Map by Kenneth A. Heron, Engineer and recorded in the Office of the County Clerk, Rio Arriba County, New Mexico in Book A-89, page 61-62 as the following tracts:

As covered in Deed 19-A, page 556:

- G-1: The Geo. Becker Tracts containing 7991 acres, more or less, as described in Deed from the Arlington Land Company to George Becker, dated December 27, 1917 and recorded in the Office of the County Clerk, Rio Arriba County, New Mexico, on February 04, 1918 in Book 20-A, page 655.
- <u>G-2</u>: The Espiridon Martinez Tract containing 3221.4 acres, more or less, as described in Deed from the Arlington Land Company to Espiridon Martinez recorded in the Office of the County Clerk, Rio Arriba County, New Mexico, on February 24, 1913 in Book 19-A, page 685.
- G-3: The Frank Luna Tract containing 2490.7 acres more or less, as described in Deed from the Arlington Land Company to Francisco D. Luna, Jr., dated March 17, 1913 and recorded in the Office of the County Clerk, Rio Arriba County, New Mexico, on July 22, 1914 in Book 20-A, page 4-7.
- <u>G-4</u>: The Lucas Martinez Tract containing 1176.8 acres more or less, as described in Deed from the Arlington Land Company to Lucas Martinez recorded in the Office of the County Clerk, Rio Arriba County, New Mexico, on January 10, 1915 in Book 20-A, page 144.
- G-5: The A.V. Valdez Tract containing 2188 acres more or less as described in Deed from the Arlington Land Company to Antonio V. Valdez, recorded in the Office of the County Clerk, Rio Arriba County, New Mexico, on February 24, 1913 in Book 20-A, page 38.

RIO ARR A
J.FRED VIGIL, COUNTY CLERK
200702529
Book 530 Page 2529
10 of 12
04/05/2007 09:03:37 AM
BY ERMA

- <u>G-6</u>: The Valdez Brothers Tract containing 3246.6 acres more or less, as described in Deed from the Arlington Land Company to Victor and Gregorita Valdez recorded in the Office of the County Clerk, Rio Arriba County, New Mexico, on February 24, 1913 in Book 19-A, page 693.
- <u>G-7</u>: Gom. Salazar Tract, containing 1181 acres more or less, as described in Deed from the Arlington Land Company to Kenneth A. Heron dated July 1, 1918, and recorded in the Office of the County Clerk, Rio Arriba County, New Mexico, on September 19, 1918 in Book 21-A, page 148-150.
- G-8: Ulibarri No. 1 Tract containing 10,376 acres more or less, as described in Deed from the Arlington Land Company to Ismael Ulibarri & Bros., dated December 18, 1912 and recorded in the Office of the County Clerk, Rio Arriba County, New Mexico, on August 3, 1914 in Book 20-A, page 19-23.
- G-9: Ismael Ulibarri, No. 2 Tract containing 3649 acres more or less, as described in Deed from the Arlington Land Company to Ismael Ulibarri & Bros., dated April 14, 1916 and recorded in the Office of the County Clerk, Rio Arriba County, New Mexico, on July 22, 1916 in Book 20-A, page 323-326.
- <u>G-10</u>: M.D. Esquibel Tract containing 5545 acres more or less, as described in Deed from the Arlington Land Company to Manuel D. Esquibel and Antonio J. Esquibel, dated January 2, 1913 and recorded in the Office of the County Clerk, Rio Arriba County, New Mexico, on July 23, 1914 in Book 20-A, page 11-14.

As covered in Deed 19-A, page 556 and Deed 19-A, page 428:

G-11: Everett G. Clark Tract containing 9544 acres, more or less, a described in Deed from the Arlington Land Company to James F. Hutchinson, dated April 2, 1917 and recorded in the Office of the County Clerk, Rio Arriba County, New Mexico, on May 30, 1917 in Book 20-A, page 477-480.

## EXCEPTING AND EXCLUDING, HOWEVER, FROM THE ABOVE-DESCRIBED PROPERTY, THE FOLLOWING TRACTS.

- E-1: The Geo. Becker Tracts containing 7991 acres, more or less, as described in Deed from the Arlington Land Company to George Becker, dated December 27, 1917 and recorded in the Office of the County Clerk, Rio Arriba County, New Mexico, on February 04, 1918 in Book 20-A, page 655. (Same land as Tract G-1.)
- E-2: The Frank Luna Tract containing 2490.7 acres more or less, as described in Deed from the Arlington Land Company to Francisco D. Luna, Jr., dated March 17, 1913 and recorded in the Office of the County Clerk, Rio Arriba County, New Mexico, on July 22, 1914 in Book 20-A, page 4-7. (Same land as Tract G-3.)
- <u>E-3</u>: The Lucas Martinez Tract containing 1176.8 acres more or less as described in Deed from the Arlington Land Company to Lucas Martinez recorded in the Office of the County Clerk, Rio Arriba County, New Mexico, on January 10, 1915 in Book 20-A, page 144. (Same land as Tract G-4.)
- <u>E-4</u>: The A.V. Valdez Tract containing 2188 acres more or less as described in Deed from the Arlington Land Company to Antonio V. Valdez, recorded in the Office of the County Clerk, Rio Arriba County, New Mexico, on February 24, 1913 in Book 20-A, page 38. (Same land as Tract G-5.)
- <u>E-5</u>: The Valdez Brothers Tract containing 3246.6 acres more or less, as described in Deed from the Arlington Land Company to Victor and Gregorita Valdez recorded in the Office of the County Clerk,

RIO ARRIBA
J.FRED VIGIL JUNTY CLERK
20070\_\_29
Book 530 Page 2529
11 of 12
04/05/2007 09:03:37 AM

Rio Arriba County, New Mexico, on February 24, 1913 in Book 19-A, page 693. (Same land as Tract G-6.)

j

<u>E-6</u>: The Espiridion Martinez Tract containing 3221.4 acres as described in Deed from the Arlington Land Company to Espiridon Martinez recorded in the Office of the County Clerk, Rio Arriba County, New Mexico, on February 24, 1913 in Book 19-A, page 685. (Same land as Tract G-2.)

E-7: 63.93 acres, more or less, as described in Warranty Deed from Leroy V. and Liz M. Hieronymus to Guillermo Pilar and Lynn T. Landmesser, recorded in the Office of the County Clerk, Rio Arriba County, New Mexico, on September 18, 1986 in Book 155, page 4-5. (Located wholly within Tract E-5.)

<u>E-8</u>: 540.97 acres, more or less as described in Warranty Deed from Jose Ramon Garcia to Palma Loppacher, recorded in the Office of the County Clerk, Rio Arriba County, New Mexico, on April 1, 1994 in Book 178, page 566-568. (426.97 acres are located within Tract E-5, and 114 acres comprise part of Tract G-7.)

E-9: 1054.39 acres, more or less, as described in Warranty Deed recorded in the Office of the County Clerk, Rio Arriba County, New Mexico, on November 29, 1983, in Book 147, page 393 and as shown as Tract entitled Gregorio F. Garcia on the Plat of Survey for the heirs of Jose Antonio Garcia Y Piedad R. Garcia recorded in the Office of the County Clerk, Rio Arriba County, New Mexico on June 21, 1984 in Book F-99, page 1405 as Document # 28029. (351.46 acres are located within Tract E-5, and 702.93 acres comprise parts of Tracts G-7 and G-8.)

<u>E-10</u>: 1054.38 acres, more or less, as shown as Tract entitled Lourdes G. Maestas on the Plat of Survey for the heirs of Jose Antonio Garcia Y Piedad R. Garcia recorded in the Office of the County Clerk, Rio Arriba County, New Mexico on June 21, 1984 in Book F-99, page 1405 as Document # 28029. (Comprising parts of Tracts G-7 and G-8.)

E-11: 1205.65 acres, more or less, as described in Warranty Deed recorded in the Office of the County Clerk, Rio Arriba County, New Mexico, on November 19, 1993, in Book 172, page 503-504 and as shown as Tracts entitled Adan Garcia on the Plat of Survey for the heirs of Jose Antonio Garcia Y Piedad R. Garcia recorded in the Office of the County Clerk, Rio Arriba County, New Mexico on June 21, 1984 in Book F-99, page 1405 as Document # 28029. (Comprising parts of Tracts G-7, G-8, and G-9.)

E-12: 1700.30 acres, more or less, as described in Warranty Deed recorded in the Office of the County Clerk, Rio Arriba County, New Mexico, on June September 6, 1990, in Book 165, page 444-445 and as shown as Tracts entitled Manuel R. Garcia on the Plat of Survey for the heirs of Jose Antonio Garcia Y Piedad R. Garcia recorded in the Office of the County Clerk, Rio Arriba County, New Mexico on June 21, 1984 in Book F-99, page 1405 as Document # 28029. (Comprising parts of Tracts G-7, G-8, and G-9.)

E-13: A certain parcel identified as "RANCH TRACT 1870.56 ACRES", as shown on plat entitled "SURVEY FOR RAYMOND A. AND MARY DIANNE WHITMIRE...", filed in the Office of the County Clerk, Rio Arriba County, New Mexico, on September 25, 1995, in Plat Book O-655, page 3765, as Document No. 120985. (Comprising parts of Tracts G-8 and G-9.)

E-14: A certain parcel identified as "STONE HOUSE TRACT 17.81 ACRES", as shown on plat entitled "AMENDED PLAT OF LOT LINE ADJUSTMENT BETWEEEN WENDELL W. HENNIGH AND S.A.M. CO., L.L.C. DBA RED RABBIT RANCH..." filed in the Office of the County Clerk, Rio

Arriba County, New Mexico, on October 24, 2001in Plat Book W-143, page 7476, as Document No. 216879. (Comprising part of Tract G-8.)

E-15: 3.72 acres, more or less, identified as "Creek Tract", as shown on plat filed in the Office of the County Clerk, Rio Arriba County, New Mexico, on January 29, 1997, in Plat Book P-135, page 3676. (Comprising part of Tract G-8.)

E-16: 13.57 acres, more or less, identified as "West Tract", as shown on plat filed in the Office of the County Clerk, Rio Arriba County, New Mexico, on October 24, 2001, in Plat Book W-143, page, page 1476. (Comprising part of Tract G-8.)

E-17: 57.89 acres, more or less, and 3.27 acres, more or less, as described in Warranty Deed recorded in Book 146, page 150 and Quitclaim Deed recorded in Book 146, page 152. (Comprising part of Tract G-8.)

E-18: 151.57 acres, more or less, as described in Deed from the Louis C. Crawford and Elizabeth I. Crawford to The T & B Crawford Family Limited Partnership, dated June 23, 2000 and recorded in the Office of the County Clerk, Rio Arriba County, New Mexico, on May 11, 2001 in Book 340, page 251-253. (Comprising part of Tract G-11.)

E-12: 1998.35 acres, more or less, as described in Release and Quitclaim from the John E. Andrus Trust to Vaughn A. Johnson and Karen C. Johnson, dated April 29, 2002 and recorded in the Office of the County Clerk, Rio Arriba County, New Mexico, on May 1, 2002 in Book 391, page 25-30. (Comprising part of Tract G-11.)

Said legal descriptions of the surface property are for the purpose of mineral rights tract identification only, and are not to be construed as acknowledging, conveying or in any way imparting surface rights or ownership.

AFTER RECORDING RETURN TO:

Approach Oil & Gas Inc. 6300 Ridglea Place, Suite 1107 Fort Worth, Texas 76116-5737

5/2007 09:03:37