JAMES BRUCE ATTORNEY AT LAW

POST OFFICE BOX 1056 SANTA FE, NEW MEXICO 87504

369 MONTEZUMA, NO. 213 SANTA FE, NEW MEXICO 87501

(505) 982-2043 (Phone) (505) 660-6612 (Cell) (505) 982-2151 (Fax)

jamesbruc@aol.com

March 17, 2009

Florene Davidson Oil Conservation Division 1220 South St. Francis Drive Santa Fe, New Mexico 87505 Case 14309

RECEIVED

2009 MAR 17 PM 2 09

Dear Florene:

Enclosed for filing, on behalf of RSC Resources Limited Partnership, are an original and one copy of an application to cancel two APDs, together with a proposed advertisement. The advertisement has also been e-mailed to the Division. Please set this matter for the April 16, 2009 Examiner hearing. Thanks.

Very truly yours,

James Bruce

Attorney for RSC Resources Limited Partnership

# PARTIES BEING NOTIFIED

COG Operating, LLC Suite 1300 550 West Texas Midland, Texas 79701

## BEFORE THE NEW MEXICO OIL CONSERVATION DIVISION

APPLICATION OF RSC RESOURCES LIMITED A 15 PARTNERSHIP FOR CANCELLATION OF THE DIVISION'S APPROVAL OF TWO APPLICATIONS FOR PERMIT TO DRILL ISSUED TO COG OPERATING LLC, EDDY COUNTY, NEW MEXICO.

Case No. 14309

### **APPLICATION**

RSC Resources Limited Partnership applies for an order canceling the Division's approval of two applications for permit to drill ("APD") issued to COG Operating LLC for wells in the N½SE¼ of Section 30 and the S½S½ of Section 30, Township 16 South, Range 28 East, N.M.P.M., Eddy County, New Mexico, and in support thereof, states:

- 1. Applicant is an interest owner in Lots 3, 4,  $E\frac{1}{2}SW\frac{1}{4}$ , and  $SE\frac{1}{4}$  (the  $S\frac{1}{2}$  equivalent) of Section 30, and has the right to drill wells thereon.
  - 2. COG Operating LLC has obtained APDs for the following wells:
    - (a) The Donner 30 Fed. Well No. 2, a proposed horizontal Wolfcamp well located in the N½SE¼ of Section 30 (API No. 30-015-35819). **Exhibit A**; and
    - (b) The Donner 30 Fed. Well No. 1, a proposed horizontal Wolfcamp well located in Lot 4, SE¼SW¼, and S½SE¼ (the S½S½) of Section 30 (API No. 30-015-35826). **Exhibit B**.
- 3. RSC Resources Limited Partnership has filed compulsory pooling applications on Lot 3, NE¼SW¼, and N½SE¼ (the N½S½) of Section 30 (Case No. 14277) and the S½S½ of Section 30 (Case No. 14245 re-opened), seeking to pool all mineral interests in the two non-standard well units for the purposes of drilling horizontal Wolfcamp wells.

4. RSC Resources Limited Partnership's pooling applications should be granted. If they are, the above two APDs must be canceled so that the APDs of RSC Resources Limited Partnership may be approved.

**WHEREFORE**, applicant requests that, after notice and hearing, the Division enter its order canceling its approval of the APDs for the Donner 30 Fed. Well No. 1 and Donner 30 Fed. Well No. 2, and granting such further relief as the Division deems proper.

Respectfully submitted,

James Bruce

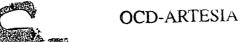
Fost Office Box 1056

Santa Fe, New Mexico 87504

(505) 982-2043

Attorney for RSC Resources Limited Partnership

Fono 3(60-3 (February 2005)



UNITED STATES

SEP 2 0 2007 OCD-ARTE SIA

FORM APPROVED OMB No 1004-0137 Expires March 31, 2007

DEPARTMENT OF THE BUREAU OF LAND MAN APPLICATION FOR PERMIT TO	(SL) 1.C954856, (BHL) 1.C9104675  6 If Indian, Allotee or Tribe Name  N/A			
la Type of work  DRILL  REENT	ER		7 If Unit or CA Agree N/A	ment, Name and No
Ib Type of Well Oil Well Gas Well Other	✓ Single Zone Multi	ple Zone	8 Lease Name and W Donner "30" F	
2 Name of Operator COG Operating, LLC			9 API Well No.	15-35819
3a Address 550 West Texas Ave., Suite 1300 Midland, TX 79701	3b Phone No (include area code) 432-685-9158	0%	10 Field and Pool, or E.	xploratory Mcamp
4 Location of Well (Report location clearly and in accordance with or At surface 1800' FSL & 330' FEL, Unit I  At proposed prod zone 1800' FSL & 2310' FEL, Unit J	ny State requirements *)  Roswell Controlled V	Jater Ba	II Sec. TR M of Bl	and Survey or Area
14 Distance in miles and direction from nearest town or post office* Approx. 15 miles Northwest from Loco Hills, NM			12 County or Parish Eddy	13 State NM
15 Distance from proposed* location to nearest property or lease line, ft (Also to nearest drig unit line, if any)	16 No of acres in lease 1120 See Surface Agreement	17 Spacin	g Unit dedicated to this w	ell
18 Distance from proposed location* to nearest well, drilling, completed, applied for, on this lease, ft  1470'	19 Proposed Depth 6535' TVD, 11,195' MD	BIA Bond No on file		
21 Elevations (Show whether DF, KDB, RT, GL, etc.) 3567' GL	22. Approximate date work will sta 09/27/2007	rt*	23 Estimated duration 45 Days	/
	24. Attachments			
The following, completed in accordance with the requirements of Onsho  1. Well plat certified by a registered surveyor  2. A Drilling Plan  3. A Surface Use Plan (if the location is on National Forest System SUPO must be filed with the appropriate Forest Service Office)	4 Bond to cover t Item 20 above) Lands, the 5 Operator certific	he operation	s form  is unless covered by an e	·
25 Signature / /w / / / / / / / / / / / / / / / / /	Name (Printed Typed)  Dwaine Moore		ľ	Oate 07/27/2007
Title Agent for COG Operating, LLC.				
Approved by (Signature) /s/ James Stovall	Name (Printed Speed) ame	es Sto	vall	Date SEP 1 8 2007
Title TULED WITHWAGEN	Office CARLSB7			E
Application approval does not warrant or certify that the applicant hold conduct operations thereon Conditions of approval, if any, are attached	is legal or equitable title to those righ			or the applicant to OR TWO YEARS

Title 18 U.S.C. Section 1001 and Title 43 U.S.C. Section 1212, make it a crime for any person knowingly and willfully to make to any department or agency of the United States any false, fictitious or fraudulent statements or representations as to any matter within its jurisdiction

\*(Instructions on page 2)

SEE ATTACHED FOR CONDITIONS OF APPROVAL

If earthen pits are used in association with the drilling of this well, an OCD pit permit must be obtained prior to pit construction.

APPROVAL SUBJECT TO GENERAL REQUIREMENTS AND SPECIAL STIPULATIONS ATTACHED

EXHIBIT A

DISTRICT 1 1625 N. Franch Br., Hobbs, NM 88240

DISTRICT II 1301 W. Grand Avenue, Artesia, NH 88210

DISTRICT III 1000 Rio Brazos Rd., Aztec, NM 87410

1220 S. St. Francis Dr., Santa Fe. NM 87505

State of New Mexico Energy, Minerals and Natural Resources Department

Santa Fe, New Mexico 87505

Form C-102 Revised October 12, 2005

Submit to Appropriate District Office

State Lease - 4 Copies

OIL CONSERVATION DIVISION 1220 South St. Francis Dr.

Fee Lease - 3 Copies


DISTRICT IV

O AMENDED REPORT

#### WELL LOCATION AND ACREAGE DEDICATION PLAT

API	Number		Pool Code Dog Canyin Wolfcamp							
Property (	Code	<del></del>	Property Name Well Number							
3 663	0		DONNER "30" FEDERAL							
OGRID No									lon	
22913	7			C.O.	G. OPERATIN	G L.L.C.		356	7'	
Surface Location										
UL or lot No.	Section	Township	Range	Lot Idn	Feet from the	North/South line	Feet from the	East/West line	County	
1	30	16 S	28 E		1800	SOUTH	330	EAST	EDDY	
Bottom Hole Location If Different From Surface										
UL or lot No.	Section	Township	Range	Lot Idn	Feet from the	North/South line	Feet from the	East/West line	County	
J	30	16 S	28 E		1800	SOUTH	2310	EAST	EDDY	
Dedicated Acres	Joint o	r Infill Cor	solidation (	ode Or	der No.					
80	<u></u>									
NO ALLO	~	DD 40	0101100 0		COMPLETION I		PECTO HAVE DE			

NO ALLOWABLE WILL BE ASSIGNED TO THIS COMPLETION UNTIL ALL INTERESTS HAVE BEEN CONSOLIDATED



BA

rm 3160-3

SFP 2 4 2007

### OCD-ARTESIA

HIGH CAVEKARST

FORM APPROVED OMB No 1004-0137

5

ATES

DEPARTMENT OF THE INTERIOR BUREAU OF LAND MANAGEMENT

Expires	March	31,	2007	
Lease Serial No.	56 /D		NM	_
(SL) LC0548	50, (B	H	.) <b>17</b> 8891211	U

If Indian, Allotee or Tribe Name

APPLICATION FOR PERMIT TO DRILL OR REENTE	APPLICATION	FOR	PERMIT	TO	DRILL	OR	REENTER
---	-------------	-----	--------	----	-------	----	---------

ia Type of work DRILL REEN	ITER			7 If Unit or CA Agree N/A	ement, Name and No.		
Ib Type of Well Oil Well Gas Well Other	<b>√</b> Si	ngle Zone Multip	ole Zone	8. Lease Name and V Donner "30" F			
2. Name of Operator  COG Operating, LLC				9 API Well No.	- 35826		
3a Address 550 West Texas Ave., Suite 1300 Midland, TX 79701	3b Phone No 432-68	. (include area code) 5-9158	Des	10 Field and Pool, or E			
4 Location of Well (Report location clearly and maccordance with At surface 330' FSL & 330' FEL, Unit P  At proposed prod zone 330' FSL & 330' FWL, Unit M	any State requirem	ents*)		11 Sec., T.R. M. or Bi	lk, and Survey or Area		
14 Distance in miles and direction from nearest town or post office*  Approx. 15 miles Northwest from Loco Hill, NM				12 County or Parish Eddy	13 State NM		
Distance from proposed* 10 to nearest 10 property or lease line, ft (Also to nearest drig unit line, if any)	į.	cres in lease 11 20 ce Agreement	17 Spacin	pacing Unit dedicated to this well  60  LM/BIA Bond No. on file  1MB 000215			
18 Distance from proposed location* to nearest well, drilling, completed, applied for, on this lease, fi 1470'	19. Proposed	1 Depth D, 14,195' MD 111 SO					
Elevations (Show whether DF, KDB, RT, GL, etc.) 3540' GL	22 Арргохи	nate date work will star 10/27/2007	rt* .	23 Estimated duration 45 Days	i -		
	24. Attac	hments		<u> </u>			
he following, completed in accordance with the requirements of Onsh	nore Oil and Gas	Order No I, must be at	tached to the	s form:			
Well plat certified by a registered surveyor 2. A Drilling Plan.		Item 20 above).	•	is unless covered by an i	existing bond on file (see		
3 A Surface Use Plan (if the location is on National Forest System SUPO must be filed with the appropriate Forest Service Office)	n Lands, the	5 Operator certific 6 Such other site BLM.		rmation and/or plans as	may be required by the		
5 Signature	1	(Printed Typed) Dwaine Moore			Date <b>07/27/2007</b>		
alle Agent for COG Operating, LLC				<u></u>			

Approved by (Signature)

Is/ James Stovall

Name (Printed/Typed)

1 9 2007

Title

conduct operations thereon. Conditions of approval, if any, are attached

APPROVAL FOR TWO YEARS

Title 18 U.S.C. Section 1001 and Title 43 U.S.C. Section 1212, make it a crime for any person knowingly and willfully to make to any department or agency of the United States any false, fictitious or fraudulent statements or representations as to any matter within its jurisdiction

\*(Instructions on page 2)

**Roswell Controlled Water Basin** 

If earthen pits are used in association with the drilling of this well, an OCD pit permit must be obtained prior to pit construction.

APPROVAL SUBJECT TO GENERAL REQUIREMENTS AND SPECIAL STIPULATIONS ATTACHED

SEE ATTACHED FOR **CONDITIONS OF APPROVAL**  DISTRICT I 1625 1f. French Dr., Hobbs, NM 88240

DISTRICT II 1301 W. Grand Avenue, Artesia, NM 68210

DISTRICT III 1000 Rio Brazos Rd., Aztec, NM 87410

DISTRICT IV 1220 S. St. Francis Dr., Santa Fe, NM 87505

State of New Mexico Energy, Minerals and Natural Resources Department

Form C-102 Revised October 12, 2005

Submit to Appropriate District Office

State Lease - 4 Copies

Fee Lease - 3 Copies

# OIL CONSERVATION DIVISION

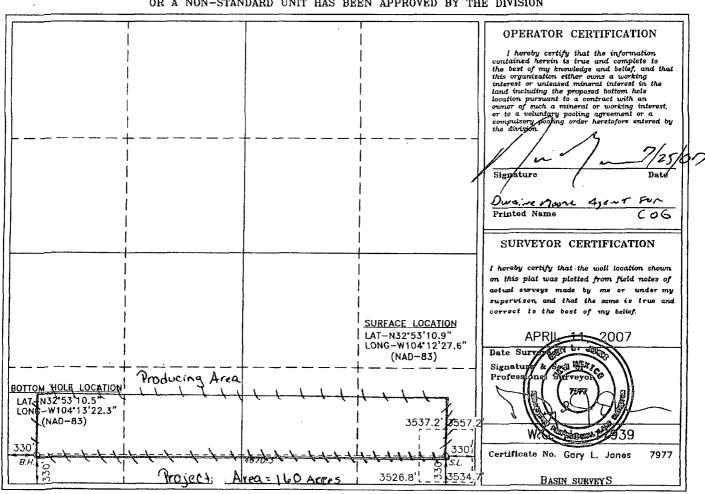
1220 South St. Francis Dr. Santa Fe, New Mexico 87505

☐ AMENDED REPORT

#### WELL LOCATION AND ACREAGE DEDICATION PLAT

API	Number		]	Pool Code			Pool Name				
			17	17970 Da Canson: Wolfcamp							
Property (	Code	e Property Name ) Well Number									
3 663	<u> </u>	DONNER "30" FEDERAL 1									
OGRID No	OCRID No. Operator Name Elevation								lion		
229137	7		·	C.O.0	G. OPERATIN	G L.L.C.		354	0,		
Surface Location											
UL or lot No.	Section	Township	Range	Lot Idn	Feet from the	North/South line	Feet from the	East/West line	County		
Р	30	16 S	28 E		330	SOUTH	330	EAST	EDDY		
			Bottom	Hole Loc	ation If Diffe	erent From Sur	face				
UL or lot No.	Section	Township	Range	Lot Idn	Feet from the	North/South line	Feet from the	East/West line	County		
M	30	16 S	28 E		330	SOUTH	330	WEST	EDDY		
Dedicated Acres	Joint o	r Infill Co	nsolidation (	Code Ord	ler No.						
160											

NO ALLOWABLE WILL BE ASSIGNED TO THIS COMPLETION UNTIL ALL INTERESTS HAVE BEEN CONSOLIDATED OR A NON-STANDARD UNIT HAS BEEN APPROVED BY THE DIVISION



#### PROPOSED ADVERTISEMENT

Case No. 14309 :

Application of RSC Resources Limited Partnership for cancellation of the Division's approval of two applications for permit to drill issued to COG Operating LLC, Eddy County, New Mexico. RSC Resources Limited Partnership seeks an order canceling the Division's approval of two applications for permit to drill issued to COG Operating LLC, for the proposed Donner 30 Fed. Well No. 2, a horizontal Wolfcamp well located in the N½SE¼ of Section 30, Township 16 South, Range 28 East, N.M.P.M. (API No. 30-015-35819), and the proposed Donner 30 Fed. Well No. 1, a horizontal Wolfcamp well located in Lot 4, SE/4SW/4, and S/2SE/4 (the S/2S/2) of Section 30, Township 16 South, Range 28 East, N.M.P.M. (API No. 30-015-35826). The well units are located approximately 11 miles east-northeast of Artesia, New Mexico.