Affidavit of Notification Docket 3110 Case 14540 Exhibit 9

AFFIDAVIT OF NOTIFICATION

STATE OF NEW MEXICO)) ss. COUNTY OF SAN JUAN)

George Sharpe, being first duly sworn, states as follows:

- 1. I am employed as the Manager of Investments at Merrion Oil & Gas Corporation (MOG).
- 2. MOG is the Applicant in New Mexico Oil Conservation Division (NMOCD) Case No. 14540
- 3. NMOCD Case No. 14540 an application for compulsory pooling is scheduled to be heard by the NMOCD Hearing Examiner on September 16, 2010.
- 4. By certified return receipt requested letter dated August 10, 2010, a copy of which is attached hereto as Exhibit No. 1, MOG provided to all uncommitted interest owners written notification of the application and hearing in Case No. 14540. A list of the names of those interest owners, together with their last known mailing address is attached hereto as Exhibit 2 and a copy of the return receipt, if applicable, is attached hereto as Exhibit No. 3. A tracking list of the efforts made to contact the return to senders is attached hereto as Exhibit No. 4.
- 5. In addition to the certified letter dated August 10, 2010, MOG published notice of the application and hearing in Case No. 14540 in the Farmington Daily Times. A copy of the legal advertisement and a copy of an Affidavit of Publication is attached hereto as Exhibit No. 5.
- 6. MOG conducted a good faith, diligent effort to find the correct addresses for all persons entitled to notice pursuant to the rules of the NMOCD.
- 7. MOG has given notice at the correct address for each person entitled to notice or has notified each such person by publication, all as required by 19.15.14.1210 NMAC.

ì

8. Based on the foregoing, MOG has complied with the notice provisions of 19.15.14.120 NMAC.

Dated this <u>14th day of September</u>, 2010

2 George Sharpe

Subscribed and sworn to before me this <u>14th</u> day of September, 2010.

10-20-2012

My commission expires:

A. Hill.

Notary Public





Affidavit of Notification Docket 3110 Case 14540 Exhibit 1

August 10, 2010

CERTIFIED RETURN RECEIPT REQUESTED

RE: PROPOSAL TO DRILL – GLADE PARK #1 AND #2 W/2 SECTION 9, T29N, R13W SAN JUAN COUNTY, NEW MEXICO

NOTIFICATION OF COMPULSORY POOLING APPLICATION NOTICE OF PLAN TO COMMINGLE

To Unleased Mineral Owners:

Merrion Oil & Gas (Merrion) is proposing to drill two Fruitland Coal / Pictured Cliffs wells in the west half of Section 9, T29N, R13W. You may remember getting a similar letter two years ago. The wells were never drilled, our proposals expired, and so we are repeating the process.

Our title review indicates that you own unleased mineral rights on this land as summarized in Attachment 1. You have a number of choices as to what you may do with the interest. Your options are listed below:

- 1. Option 1 participate in the wells, where you would pay your proportionate share of the drilling, completion, and ongoing operating costs and would receive your proportional share of the production. Attachment 2 is estimated drilling costs for each well, and Attachment 3 shows an example calculation of how much a 1 acre parcel would own of each well on a proportionately reduced basis, and calculates what the estimated total exposure would be (\$3200 drilling and completion cost) if the owner of that parcel participated in the wells. Participating in the wells is risky, and if you do so, you need to be prepared to lose that much money. However, if the wells are successful, they may provide a decent return on your investment.
- 2. Option 2 lease to Merrion Oil & Gas. Merrion would pay you \$50 per net acre and you would retain a 15% royalty interest. Therefore, if you own 1 acre of minerals, you would receive an upfront check for \$50 and a royalty interest of 15% proportionately reduced to the spacing unit (similar calculation as shown in Attachment 3). You would have no obligation to pay ANY costs associated with drilling, producing, or plugging the wells. NOTE: The lease calls for no well to be drilled on your surface without your expressed written permission. We intend to drill these wells on city owned property.
 - 3. If you do not choose one of the above options, your interest will be subject to the terms and provisions of any compulsory-pooling order that may be issued by the NMOCD. The rules of the State provide for the "compulsory pooling" of non-committed interests so that one or more owners within a spacing unit are not able to deny the right of other owners to drill and access their minerals. Merrion will be starting the compulsory pooling process parallel with our efforts to sign individuals up for one of the above

options. A hearing has been requested before the New Mexico Oil Conservation Division (NMOCD) on September 16, 2010 beginning at 8 a.m. as part of the process. If your interest is compulsory-pooled, you would receive a 12.5% royalty proportionally reduced to your mineral acreage on revenue. The compulsory-pool order would also provide that Merrion would pay all up-front costs and would receive the balance of your proportional share of the operating profit on each well until Merrion recovered the costs plus a penalty assessed for the risk assumed by Merrion on your behalf. At that point, you would own a 100% working interest proportionally reduced to your acreage, and would pay your full share of all operating costs and receive your full share of all revenue.

Attachment 5 is a copy of Merrion's application for compulsory pooling on these two wells. Merrion has requested an September 16th hearing date to give all parties adequate time to review the options and make an informed decision. If you choose not to elect one of the first two options above and you oppose Merrion's application, then you may choose to participate in the hearing process by notifying the NMOCD in writing of your desire to participate prior to the hearing, by filing a pre-hearing statement with the NMOCD in accordance with its rules, and by attending the hearing. The mailing address for the NMOCD and the location of the hearing is 1220 S. St. Francis Dr., Santa Fe, NM 87505.

Merrion also intends to commingle the two formations in each wellbore, so that we don't have to drill separate wells for each formation. Attachment 6 is a notice in that regard. As an unleased mineral owner, you have the right to object to the commingling by either notifying me or notifying the NMOCD in Aztec (1000 Rio Brazos Rd, Aztec, NM 87410) within 20 days of receipt of this letter.

Please indicate on the attached Option Summary which of the first two options you choose and follow the directions for that option. Again, a non-response will ultimately go through the compulsory pooling process.

I know this can be very confusing, and I have done my best to put the options into laymen's terms. However, it is likely I have fallen short. Therefore, if you have any specific questions as to your mineral interest or your options, please give me a call and I will do my best to give you answers.

Sincerely, George Sharpe

Investment Manager gsharpe@merrion.bz 505-324-5314

.,**f**

Summary of Options Glade Park 1 & 2 Drilling Proposal

1. Participate as working interest owner in drilling of wells

- Please note option 1 below and return this form
- Please sign and return a copy of the attached Authorization For Expenditures
- Please sign and return a copy of the Operating Agreement (OA) signature page. Note that the entire proposed OA can be reviewed on line at <u>www.merrion.bz/</u> click on Owner Relations tab, then click on Glade Park tab and download document
- If you do not have on line access and would like to get a copy of the OA, please contact Martha Goats at 505-324-5317.

2. Lease to Merrion Oil & Gas

- Please note option 2 below and return this form
- Merrion will send you a lease to execute (lease form can be viewed at <u>www.merrion.bz/</u> click on Owner Relations tab, then click on Glade Park tab and download document
- Upon receipt of executed lease, Merrion will pay you your bonus check

3. <u>Allow Minerals to be Compulsory Pooled (If you do not choose either option above,</u> this will happen automatically)

- A hearing has been requested for September 16, 2010 at 8:00 a.m. before the NMOCD in Santa Fe
- If you object to the compulsory pooling or would like to participate in the hearing, please contact the NMOCD at 1220 S. St. Francis Dr., Santa Fe, NM 87505 at least 20 days prior to the hearing. You will be required to file a prehearing statement in accordance with the rules of the NMOCD.
- The Operating Agreement that will be presented to the NMOCD to govern operations of the well, both before and after payout, can be viewed on line at **www.merrion.bz**/ click on Owner Relations tab, then click on Glade Park tab and download document
- If you do not have on line access and would like to get a copy of the OA, please contact Martha Goats.

OPTION CHOSEN	Date:	
Name:	Spouse:	
Signature:	Spouse:	
Address:		
Phone:	Email:	

Please sign and return this page along with the documents listed above to Martha Goats, Merrion Oil & Gas, 610 Reilly Ave., Farmington, NM 87401

List of Attachments

....

- 1. Unleased mineral owners, address, and mineral acres owned.
- 2. Authorization for Expenditures (AFEs)
- 3. Example Calculation of Costs to Participate in Drilling
- 4. Operating Agreement Signature Pages
- 5. Application to NMOCD for Compulsory Pooling
- 6. Notice of Intent to Commingle the two wells

Attachment # 1

-

-

.

_

.

.

•,*

W/2 Section 9, 29N, 13W						
San Juan County NM						
Mineral interests	Address	City	State	ZIP	Acres	% of Qtr
<u>NW/4 -</u>						
Merrion Oll & Gas Leased					74,4171	46.51%
XTO Leased	810 Houston Street	Fort Worth	тх	76102	32.237	20.15%
Bonnie Frazer Trust	900 Schofeild Lane	Farmington	NM	87401	5	3.13%
E.O. & June Johnston	2303 N Tucker Ave	Farmington	NM	87401	20	12.50%
Neuman Petty	3609 N Melrose Dr	Farmington	NM	87401	20	12.50%
Darrell Ponthieux	710 W Boyd Dr	Farmington	-INM	87401	0.1388	0.09%
Colter & Stacle Hamblin	708 W Boyd Dr	Farmington	NM	87401	0.1708	0.119
Cameron & Candace Garrett	706 W Boyd Dr	Farmington	INM	87401	0.2605	0.16%
Cameron & Candace Garrett	707 W Boyd Dr	Farmington	NM	87401	0.1716	0.119
Rita Garrett	821 Shady Lane	Farmington	NM	87402	0.126	0.08%
Carl E & Cora Hopkins	710 Ashurst Or	Farmington	NM	87401	0.1636	0.109
David & Sue Brackman	704 Ashurst Dr	Farmington	NM	87401	0.4484	0.28%
Louis C & Jennie Haynie	709 Ashurst Dr	Farmington	NM	87401	0.6576	0.41%
Billy Lock	110 E. La Plata	Farmington	NM	87401	0.3656	0.23%
Nancy J Jenkins Trust	707 W Gladden Dr	Farmington	NM	87401	0,318	0.20%
Mitchell & Theresa Thomas	1402 1/2 Mossey Cup Dr	Farmington	NM	87401	0.278	0.179
Kenneth King	700 Ashurst Dr	Farmington	NM	87401	0.15	0.09%
Alice B Nuno (move to unleased)	PO BOX 676	Chama	NM	87520	0.2038	0.13%
Danny & Sherrie Carrell	600 Linden Dr	Farmington	NM	87401	0.4245	0.27%
Francis & Jeannette McGough	1401 St. James Place	Farmington	NM	87401	0.8046	0.50%
Nexstar I, LLC	4300 Main	Farmington	NM	87402	0.1686	0.11%
Roberta De Field	156 Road 3950	Farmington	NM	87401	0.1627	0.109
Lesa S. Christian	613 Ashurst Dr	Farmington	NM	87401	0.1708	0.11%
Specialty Lending Group LLC	2810 E. 20th St	Farmington	NM	87401	0.1752	0.11%
Norman Waddoups	1316 St. James Place	Farmington	NM	87401	0.2005	0.13%
Waverley Lamb Trustee	2302 Camino Rio	Farmington	NM	87401	0.23	0.14%
W. Blain Crezee	601 Glade Rd	Farmington	NM	87401	1.55	0.97%
Barbara Tedrow	1117 A N. Auburn	Farmington	NM	87401	0.2	0.139
Davy & Ragsdale Attn: Barbara Tedrow	1115 N. Auburn Ave	Farmington	NM	87401	0.36	0.23%
Barbara L Tedrow	3101 McColm Dr.	Farmington	NM	87402	0.1616	0.10%
Curtis & Karla McCurry	1402 Mossey Cup Dr	Farmington	NM	87401	0.2847	0.18%
Total Uncommitted Mineral Owners					53.3459	33.34%
Grand Total NW/4	· 				160.0000	100.00%
				}	700.0000	100.00%

W/2 Section 9, 29N, 13W						
San Juan County NM	+		┇			
Mineral Interests	Address	City	State	ZIP	Acres	% of Qtr
SW/4 -						
Merrion Oil & Gas Leased		+			104.8137	65.519
XTO Leased	810 Houston Street	Fort Worth		76102	the second s	the second value of the se
ATO Leased		Fort worth	X	/6102	7.2865	4.559
NM State of Adjutant General	1100 St. Francis Dr Montova BLDG	Santa Fe	NM	87503	2.04	1.289
A.S. Brack	1600 Cliffside Dr	Farmington	NM	87401	2.481	1.559
Iris Ray	PO Box 476	Kirtland	NM	87417	2.481	1.559
El Paso Natural Gas Co	PO 80x 1087	Colorado Springs		80944	1.949	1.33
Sibquad	302 E. Main		NM	87401	5.85	3.669
HD Rosebrough		Farmington		0/401	<u> </u>	0.389
Hadden S. Wilson	PO Box 6793	Farmington	NM	87499	2.94	1.849
James Phillip Collard	901 N Auburn	Farmington	NM	87401	1.3095	0.829
Steve & Susan Nelson	4901 Crestwood Dr.	Farmington	NM	87401	0.693	0.627
Keith Barbeau	6020 San Marcos	Farmington	NM	87401	1.39	0.437
	1500 W. Barrett	Meridian	10	83642	0.97	0.619
Sarah Faye Roberts	9704 Wayne Ave	Lubbock		79424	0.92	0.589
Michael Gosnell			<u>+'^</u>	13464	0.1601	0.105
Sharon Simons	210 W 38th Street	Farmington	NM	87401	0.1601	0.109
T & B Holdings	5802 Chaparral Circle	Farmington	NM	87402	0.1601	0.10
Tammy Garlington	PO Box 5525	Farmington	NM	87499	0.1601	0.109
Jesus Mendoza	500 Glade Place	Farmington	NM	87401	0.2744	0.179
B & M Investments C/O Ruby James	511 Glade Place	Farmington	NM	87401	0.1601	0.10
Rowena Anderson C/O Frank Hoover	PO Box 935	Limon	co	80828	0.1601	0.109
Jeri Herrera	505 Glade Place	Farmington	NM	87401	0.1601	0.10
Kaime Revocable Trust	5007 Mead Lane	Farmington	NM	87401	0.3201	0.209
Monica Nagahiro	S14 San Juan Place	Farmington	NM	87401	0.2262	0.149
Child Haven Inc	807 West Apache	Farmington	NM	87401	0.2262	0.14
Freddle Hudgins	#2 Road 2853	Aztec	NM	87410	0.2262	0.149
Wayne Dale	1054 Road 215	Durango	co	81301	0.3802	0.249
Michael Rose	509 E. 16th	Farmington	NM	87401	0.1419	0.099
BBR LLC	PO Box 2019	Farmington	NM	87499	0.2601	0.169
El Paso Natural Gas	PO Box 1087	Farmington	NM	80944	8.627	5.399
Jay Steigelman	1700 San Juan BLVD	Farmington	NM	87401	6.06	3.79
Jewel S. & Leona McGee	634 W. Apache	Farmington	NM	87401	3.57	2.23
Wade Duncan	600 Circle Dr	Farmington	NM	87401	0.1932	0.129
Roger Allen	602 Circle Dr.	Farmington	INM	87401	0.2301	0.14
Rosemary Trujillo	1607 N. Mesa Verde	Farmington	NM	87401	0.85	0.539
Juraj Lucas-Klepac	PO Box 1289	Flora Vista	NM	87415	1.08	0.68
Harold McFarling	6410 Putter Place	Farmington	NM	87402	0.49	0.319
Total Uncommitted Mineral Owners					47.8998	29.94
Grand Total SW/4					160.0000	100.009
Total W/2 Summation						
Merrion Oil & Gas Leased					179.2308	56.019
XTO Leased		+	1	·	39.5235	12.35
Total Unleased		+	1	[101.2457	31.649
				t	320	the second s

-

MERRION OIL & GAS

Drilling and Completion Cost Estimate

Prepared by Paul Thompson, Thompson Engineering and Production Corp. AUTHORITY FOR EXPENDITURE

Glade Park #1

, *

•,*

Location : NW/4 Section 9, T29N, R13W, San Juan <u>Co., CO</u> Proposed Depth : 1130' Objective : Pictured Cliffs and Fruitland Coal

Proposed Depth: 1130'	Objective : Pictured Cliffs and	Fruitland Coal		
• • •		FTC	PC	Total
I. Tangible Drilling Costs(Does not include runn	ing production casing)			
Surface Casing (120' of 7" @ 14.25 \$/ft.)		855	855	1,710
Casing Head		425	425	850
Total Tangible Drilling Cost		1,280	1,280	2,560
**************************************	,,,,,,,,,,,,,,,,,,,,,,,,,,,,,,,,,,,,,,			•
II, Intangible Drilling Costs(Does not include ru	nning production casing)			
Survey and Permits	U (1)	0	0	0
Title Opinion and Land Costs		3,410	3,410	6,820
Damages		25,000	25.000	50,000
Dirt Work	•	4,000	4,000	8,000
Pit Liner and Fence		4,000	4,000	8,000
Drill Conductor Hole		0	4,000	0,000
Drilling Footage @ \$19.00/ft		10,735	10,735	21,470
Rig Rentals		3,000	3,000	6,000
Rig Mob and Demob		1,000	1,000	2,000
Fuel (Footage)		0	1,000	
Water and Water Hauling		1,200	1,200	2,400
Drilling Mud		1,590	1,200	3,180
Air Pkg & Nitrogen Unit		1,550	1,550	3,100
Drill Bits (Footage)		0	0	ő
Cement Surface		=	-	-
		1,575	1,575	3,150
Logs Environmental Disposal		3,425	3,425	6,850
Miscellaneous & BOP Test		2,500	2,500	5,000
Trucking		4,000	4,000	8,000
•		1,500	1,500	3,000
Engineering/Supervision	-	2,000	2,000	4,000
Total Intangible Drilling Cost	······································	68,935	68,935	137,870
Total Drilling Costs	-	70,215	70,215	140,430
10% Contingency	r	7,022	7,022	14,043
Grand Total Drilling Costs		77,237	77,237	154,473
III Teachta Completion Conte				
III. Tangible Completion Costs		4.040		
Production Casing (1130' of 4-1/2", 10.5# at 7.50 \$	π}	4,240	4,240	8,480
Float Equipment		450	450	900
Tubing Head and Well Connection Fittings		675	675	1,350
Tubing (1050' of 2-3/8" @ 4.50 \$/ft.)		2,365	2,365	4,730
Rods, Pump, SB, PR,ect.)		1,800	1,800	3,600
Separator		3,500	3,500	7,000
Flowlines		2,500	2,500	5,000
Tank and Fittings		2,000	2,000	4,000
Pumpjack and Motor		13,000	13,000	26,000
Pipeline Noise Abstement Building		41,250	41,250	82,500
Noise Abatement Building		18,925	18,925	37,850
Measurement Equipment		11,250	11,250	22,500
Total Tangible Completion Costs		101,955	101,955	203,910
W Interville Completion Costs				
IV. Intangible Completion Costs		4 500	0.500	7 000
Cement Production Casing		3,500	3,500	7,000
Casing Crew Perf		1,000	1,000	2,000
Stimulation (Single PC & Single FTC)		3,500	3,500	7,000
Tool Rental (Frac Valve)		38,500	38,500	77,000
Frac Tank Rental		800	800	1,600
Completion Fluids & Disposal		1,500	1,500	3,000
Completion Rig (3 days at \$3000/day)		1,800	1,800	3,600
Bailer		4,500	4,500	9,000
Flowline Installation		400	400	800
		3,000	3,000	6,000
Trucking		1,000	1,000	2,000
Restore Location		500	500	1,000
Engineering/Supervision		1,500	1,500	3,000
Total Intangible Completion Costs		61,500	61,500	123,000
Total Completion Costs		163,455	163,455	326,910
10% Contingency	-	16,346	16,346	32,691
Grand Total Completion Costs		179,801	179,801	359,601
Grand Total Well Costs		257,037	257,037	514,074

Prepared By: Paul C. Thompson, P.E. Date: July 14, 2010

ESTIMATED COSTS ONLY-Each participating Owner to pay Proportionate Share of Actual Well Costs Subject to Operating Agreement

Working Interest Owners

MERRION OIL & GAS

.,**`**

.,'

Drilling and Completion Cost Estimate

Prepared by Paul Thompson, Thompson Engineering and Pre AUTHORITY FOR EXPENDITURE	oduction Co	rp.	
Glade Park #2			
Location: SW/4 Section 9, T29N, R13W, San Juan Co., CO			
Proposed Depth: 1130' Objective : Pictured Cliffs and	Fruitiand Coal		
	FTC	PC	Total
I. Tangible Drilling Costs(Does not include running production casing)			
Surface Casing (120' of 7" @ 14.25 \$/ft.)	855	855	1,710
Casing Head Total Tangible Drilling Cost	425 1,280	425 1.280	.850 2,560
	1,200	1,200	2,300
II. Intangible Drilling Costs(Does not include running production casing)			
Survey and Permits	0	0	0
Title Opinion and Land Costs	3,410	3,410	6,820
Damages	25,000	25,000	50,000
Dirt Work Pit Liner and Fence	4,000	4,000	8,000
Drill Conductor Hole	4,000 0	4,000 0	8,000 0
Drilling Footage @ \$19.00/ft	10,735	10,735	21,470
Rig Rentals	3,000	3,000	6,000
Rig Mob and Demob	1,000	1,000	2,000
Fuel (Footage)	0	0	0
Water and Water Hauling	1,200	1,200	2,400
Dritting Mud	1,590	1,590	3,180
Air Pkg & Nitrogen Unit Drill Bits (Footage)	0	0	0
Cement Surface	1.575	1,575	3,150
Logs	3,425	3,425	6,850
Environmental Disposal	2,500	2,500	5,000
Miscellaneous & BOP Test	4,000	4,000	8,000
Trucking	1,500	1,500	3,000
Engineering/Supervision	2,000	2,000	4,000
Total Intangible Drilling Cost	68,935	68,935	137,870
Total Drilling Costs 10% Contingency	70,215	70,215	140,430
Grand Total Drilling Costs	77,237	77,237	154,473
	,,,,,,,,,,,,,,,,,,,,,,,,,,,,,,,,,,,,,,,		100,010
III. Tangible Completion Costs			
Production Casing (1130' of 4-1/2", 10.5# at 7.50 \$/ft)	4,240	4,240	8,480
Float Equipment	450	450	900
Tubing Head and Well Connection Fittings Tubing (1050' of 2-3/8" @ 4.50 \$/ft.)	675 2,365	675 2,385	1,360 4,730
Rods, Pump, SB, PR,ect.)	1,800	1,800	3,600
Separator	3,500	3,500	7,000
Flowtines	2,500	2,500	5,000
Tank and Fittings	2,000	2,000	4,000
Pumpjack and Motor	13,000	13,000	26,000
Pipeline Noise Abatement Building	41,250 18,925	41,250 18,925	82,500 37,850
Measurement Equipment	11,250	11,250	22,500
Total Tangible Completion Costs	101,955	101,955	203,910
			······································
IV. Intangible Completion Costs			
Cement Production Casing	3,500	3,500	7,000
Casing Crew Perf	1,000 3,500	1,000 3,500	2,000 7,000
Stimulation (Single PC & Single FTC)	38,500	38,500	77,000
Tool Rental (Frac Valve)	800	800	1,600
Frac Tank Rental	1,500	1,500	3,000
Completion Fluids & Disposal	1,800	1,800	3,600
Completion Rig (3 days at \$3000/day)	4,500	4,500	9,000
Bailer Flowline Installation	400 3,000	400 3,000	800 6,000
Trucking	1,000	1,000	2,000
Restore Location	500	500	1,000
Engineering/Supervision	1,500	1,500	3,000
Total Intangible Completion Costs	61,500	61,500	123,000
Total Completion Costs	163,455	163,455	326,910
10% Contingency	16,346	16,346	32,691
Grand Total Completion Costs Grand Total Well Costs	179,801	<u>179,801</u> 267,037	359,601
	401,031	101,1031	514,074

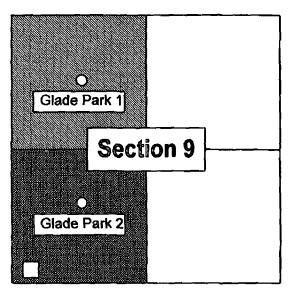
Prepared By: Paul C. Thompson, P.E. Date: July 14, 2010

ESTIMATED COSTS ONLY-Each participating Owner to pay Proportionate Share of Actual Well Costs Subject to Operating Agreement

Amanasadı

Attachment 3

Example 1 Acre Parcel Calculation of Costs to Participate in Drilling Glade Park 1 & 2 wells in the W/2 of Section 9



Your Parcel = 1 Acre

Ownership Proportionally Reduced 1/320=0.3125%FC 1/160=0.625%PC

> Estimated Drilling Cost: \$514,000 per well Split 50/50 FC/PC

Your Share in theGlade Park1 FC - 0.3125% x \$257,000=\$800

Your Share in the Glade Park 2 FC - 0.3125% x \$257,000=\$800 PC - 0.625% x \$257,000= \$1600

Total in both wells: \$3200

Fruitland Coal 320 Ac Spacing Unit

1/320 Your share of Glade Park 1 Fruitland Coal Well

1/320 Your share of Glade Park 2 Fruitland Coal Well

Pictured Cliffs 160 Ac Spacing Unit

1/160 Your share of Glade Park 2 Pictured Cliffs Well

Note: As a working interest owner, you will pay your proportionate share of operating costs as calculated in the example to the left, and you will receive your share of revenue from the wells after royalty deductions

A.A.P.L. FORM 610 - MODEL FORM OPERATING AGREEMENT - 1982

_

-

٠

-

· _

~

1 2	ARTICLE XVI. MISCELLANEOUS
3	OPERATING AGREEMENT DATED July 1, 2010 (Glade Park 1 & 2)
4 5	OPERATOR: Merrico Oll & Gas Corporation
6	CONTRACT AREA: Township 29 North, Range 13 West, NMPM, W½ Section 9, San Juan County, NM Depth Limited: Surface to base of Pictures Cliffs formation
7	This agreement shall be binding upon and shall inure to the benefit of the parties hereto and to their respective heirs, devisees,
8 9	legal representatives, successors and assigns.
10	
11 12	This instrument may be executed in any number of counterparts, each of which shall be considered an original for all purposes.
13	IN WITNESS WHEREOF, this agreement shall be effective as of 1 st day of February, 2008.
14 15	
16	Merrion Oil & Gas Corp. Land Dept, who has prepared and circulated this form for execution, represents and warrants that the form was printed from and with the exception listed below, is identical to the AAPL Form 610-1982 Model Form Operating Agreement, as published
17 18	in diskette form by Forms On-A-Disk, Inc. No changes, alternations, or modifications, other than these in Article
19	AS STRIKE-OUTS: INSERTIONS APPEAR IN BOLD TYPE, have been made to the form.
20 21	OPERATOR
22	MERRION OIL & GAS CORPORATION
23 24	
24 25	By Topleg menon
26 27	T. Greg Merrion, President
27	
29	
30 31	NON-OPERATORS
32	
33 34	
35	By:
36 37	
38	Name:
39 40	Title:
41	
42 43	
44	
45 46	
47	
48 49	
50	
51 52	
53 54	
55	
56 57	
58	
59	
60 61	
62 62	
63 64	
65	
66 67	
68	
69 70	



August 5, 2010

CERTIFIED RETURN RECEIPT

Ms. Florene Davidson NMOCD 1220 S. St Francis Drive Santa Fe, New Mexico 87505

RE: Application for Compulsory Pooling Basin Fruitland Coal Pool – W/2 of Section 9 West Kutz Pictured Cliffs Pool – NW/4 of Section 9 (Glade Park 1) West Kutz Pictured Cliffs Pool – SW/4 of Section 9 (Glade Park 2) T29N - R13W, San Juan County, New Mexico

Dear Ms Davidson:

Merrion Oil & Gas plans to drill the Glade Park #1 and #2 wells to develop the Fruitland Coal and the Pictured Cliffs formations in the W/2 of Section 9, T29N, R13W within the city limits of Farmington. We plan to complete and commingle the Pictured Cliffs and the Fruitland Coal formations in each wellbore.

Because we are in the city limits of Farmington, the ownership is complex, with dozens of different mineral and leasehold owners. Merrion anticipates that not all of the owners will choose to either lease or participate in the drilling of the wells. <u>Therefore, the</u> <u>purpose of this application is to compulsory pool the Basin Fruitland Coal Pool on</u> <u>the 320 acre tract in the W/2 of Section 9, and to compulsory pool the West Kutz</u> <u>Pictured Cliff Pool on 160 ac tracts in each of the guarter sections</u>. We ask that these compulsory pooling requests be joined in the same hearing process. We request that this matter be set for hearing on your September 16, 2010 docket.

Merrion requests that the compulsory pooling be subject to the following terms and conditions:

- 1. Merrion be named as operator.
- 2. Provisions be included for applicant and all working interest owners to participate in the costs of drilling, completing, equipping, and operating the wells.
- 3. In the event a mineral owner or working interest owner fails to elect to participate in the wells, then provisions be included to recoup out of production, the costs of drilling, completing, equipping, and operating the wells, including a risk factor penalty of 200%.
- 4. Provisions for overhead rates per month drilling and per month operating and a provision providing for a method of adjusting the overhead rates as provided

by COPAS.

5. For such other and further relief as may be proper.

OTHER ASSOCIATED APPLICATIONS

Merrion is aware that it will need NMOCD approval on a number of other applications. We will need approval for Downhole Commingling (DHC) and Non-Standard Locations (NSL) for both wells. Applications for DHC, NSL will be submitted for approval through the administrative process.

NOTIFICATION

. '

Attached is a list of all mineral owners and leasehold owners who received copies of this application through certified mail. Tommy Roberts, our attorney, will be preparing a prehearing statement and will represent Merrion Oil & Gas at the hearing. Please let me know if you have any questions or issues with our application.

Sincerely, hory

Oeorge Sharpe Investment Manager Merrion Oil & Gas 505-324-5314 gsharpe@merrion.bz

cc Aztec NMOCD Tommy Roberts

Submit 1 Copy To Appropriate District Office	State of New M	Mexico		Form C-103
District I	Energy, Minerals and Na	atural Resources		October 13, 2009
1625 N. French Dr., Hobbs, NM 88240			WELL API NO.	
District II 1301 W. Grand Ave., Artesia, NM 88210	OIL CONSERVATIO	N DIVISION	30-045-34748	
District III	1220 South St. Fr	rancis Dr.	5. Indicate Type of Leas STATE	FEE
1000 Rio Brazos Rd., Aztec, NM 87410	Santa Fe, NM	87505	6. State Oil & Gas Leas	
District IV 1220 S. St. Francis Dr., Santa Fe, NM			0. State On & Gas Leas	eno.
87505	CORA AND DEPODER ON WEL			
(DO NOT USE THIS FORM FOR PROPO DIFFERENT RESERVOIR. USE "APPLIC		PLUG BACK TO A	7. Lease Name or Unit A Glade Park	Agreement Name
PROPOSALS.) 1. Type of Well: Oil Well	Gas Well 🛛 Other		8. Well Number	
			2	
2. Name of Operator			9. OGRID Number	
Merrion Oil & Gas Corporation 3. Address of Operator	i		14634 10. Pool name or Wildc	
610 Reilly Ave Farmington, NM 8	7401		Basin FC/Kutz PC	at
	/401			
4. Well Location				
Unit Letter K :	1561 feet from the Soull	> line and 2012	feet from the	West line
Section 9 Towns	hip 29N Range 13W	NMPM	County San Juan	1
	11. Elevation (Show whether I			
		5326		
12. Check	Appropriate Box to Indicate	Nature of Notice,	Report or Other Data	
	TENTION TO:	9110	SEQUENT REPOR	
		REMEDIAL WOR		
	CHANGE PLANS	COMMENCE DRI		
PULL OR ALTER CASING		CASING/CEMENT		
DOWNHOLE COMMINGLE				
		1		
OTHER:		OTHER:		
	oleted operations. (Clearly state a ork). SEE RULE 19.15.7.14 NM			
proposed completion or rec		AC. For Muniple Col	npienons: Auach wendor	e olagram ol
proposou companion or rec	inprotion.			
It is intended to commingle	the subject well in the Ku	tz West Pictured	Cliffs (Pool Code 79	680) and
the Basin Fruitland Coal (Poo	•		-	•
	<i>i</i>			
Conservation Division Order			•	production.
The New Mexico State Land	I Office has been notified	in writing of this	application.	
This notice is being provided			•	
Please notify Merrion Oil &	Gas Corporation and the C)il Conservation D	ivision within twenty	(20) days
if you have objections.	•		,	
, , , , , , , , , , , , , , , , , , , ,				
		[
Spud Date:	Rig Release	Date:		
[L		
I hereby certify that the information	above is true and complete to the	e best of my knowledg	e and belief.	
A I				
SIGNATURE WINIJIM	/////	malton Compliant of		(10
SIGNATURE // /////	- Veren IIILE Rep	guattory Compliance S	pecialistDATE8/5/	/tv
Type or print namePhilana Thon	apson E-mail add	ress: pthompson@n	nerrion.bz PHONE: _5	05-324-5336
For State Use Only	A			
APPROVED BY:	TITLE		DATE	

Conditions of Approval (if any):

C102Report

Form C-102 Permit 117058

District |

1625 N. French Dr., Hobbs, NM 88240 Phone: (505) 393-6161 Fax: (505) 393-0720

District II

1301 W. Grand Ave., Artesia, NM 88210 Phone: (505) 748-1283 Fax: (505) 748-9720

District III

1000 Rio Brazos Rd., Aztec, NM 87410 Phone:(505) 334-6178 Fax:(505) 334-6170

District IV

1220 S. St Francis Dr., Santa Fe, NM 87505 Phone:(505) 476-3470 Fax:(505) 476-3462

State of New Mexico Energy, Minerals and Natural Resources Oil Conservation Division 1220 S. St Francis Dr. Santa Fe, NM 87505

WELL LOCATION AND ACREAGE DEDICATION PLAT

1. API Number	2. Pool Code 71629	3. Pool Name BASIN FRUITLAND COAL (GAS)		
4. Property Code	5. Proper	6. Well No.		
37222	GLADI	002		
7. OGRID No.	8. Opera	9. Elevation		
14634	MERRION OII	5326		

	10. Surface Location								
UL - Lot	Section	Township	Range	Lot Idn	Feet From	N/S Line	Feet From	E/W Line	County
ĸ	9	29N	13W		1561	S	2012	W	SAN JUAN

11. Bottom Hole Location If Different From Surface

ſ	UL - Lot	Section	Township	Range	Lot	Idn	Feet From	N/S L	ine	Feet From	E/W Line	County
ſ	12. Dedic	ated Acres	13,	loint or Infill		14. Consolidation Code			15. Order No.			
Į	320	0.00					Forced Poolin	g				

NO ALLOWABLE WILL BE ASSIGNED TO THIS COMPLETION UNTIL ALL INTERESTS HAVE BEEN CONSOLIDATED OR A NON-STANDARD UNIT HAS BEEN APPROVED BY THE DIVISION

• • 5 <i>9</i> 5	 1

OPERATOR CERTIFICATION

I hereby certify that the information contained herein is true and complete to the best of my knowledge and belief, and that this organization either owns a working interest or unleased mineral interest in the land including the proposed bottom hole location(s) or has a right to drill this well at this location pursuant to a contract with an owner of such a mineral or working interest, or to a voluntary pooling agreement or a compulsory pooling order heretofore entered by the division.

E-Signed By: Mularal Vikenput Title: Legulatory Comptail Spec Date:

SURVEYOR CERTIFICATION

I hereby certify that the well location shown on this plat was plotted from field notes of actual surveys made by me or under my supervision, and that the same is true and correct to the best of my belief.

Surveyed By: Gerald Huddleston

Date of Survey: 9/1/2008

Certificate Number: 6844

C102Report

Form C-102 Permit 117058

District I

1625 N. French Dr., Hobbs, NM 88240 Phone:(505) 393-6161 Fax:(505) 393-0720 District II

1301 W. Grand Ave., Artesia, NM 88210 Phone: (505) 748-1283 Fax: (505) 748-9720

District III

1000 Rio Brazos Rd., Aztec, NM 87410 Phone:(505) 334-6178 Fax:(505) 334-6170 District IV

1220 S. St Francis Dr., Santa Fe, NM 87505 Phone: (505) 476-3470 Fax: (505) 476-3462

State of New Mexico Energy, Minerals and Natural Resources Oil Conservation Division 1220 S. St Francis Dr. Santa Fe, NM 87505

WELL LOCATION AND ACREAGE DEDICATION PLAT

1. API Number	2, Pool Code 7968 0	3. Pool Name KUTZ PICTURED CLIFFS, WEST (GAS)		
4. Property Code	5. Proper		6. Well No.	
37222	GLADE		002	
7. OGRID No.	8. Operate		9. Elevation	
14634	MERRION OIL		5326	

		10. Surface Location									
	UL - Lot	Section	Township	Range	Lot Idn	Feet From	N/S Line	Feet From	E/W Line	County	
i	K	9	29N	13W		1561	S	2012	w	SAN JUAN	

11. Bottom Hole Location If Different From Surface

TI. Bottom Mole Docation II Different From Sufface											
UL - Lot	Section Township Range Lot.		Lot I	dn	Feet From	N/S L	ine	Feet From	E/W Line	County	
12. Dedicated Acres		13.	Joint or Infill		14	. Consolidation (Code			15. Order No.	

NO ALLOWABLE WILL BE ASSIGNED TO THIS COMPLETION UNTIL ALL INTERESTS HAVE BEEN CONSOLIDATED OR A NON-STANDARD UNIT HAS BEEN APPROVED BY THE DIVISION

)			
l			
{			
J	+		
}			
	1		
1	1		
{			
CANE A	A CALLAN AND A		
1.		i	
	a standard	i i	
		ļ	
18 - 18 A A			
13.4 的复数	F		
一、我们还是我们的好 为。			

OPERATOR CERTIFICATION

I hereby certify that the information contained herein is true and complete to the best of my knowledge and belief, and that this organization either owns a working interest or unleased mineral interest in the land including the proposed bottom hole location(s) or has a right to drill this well at this location pursuant to a contract with an owner of such a mineral or working interest, or to a voluntary pooling agreement or a compulsory pooling order heretofore entered by the division.

E-Signed By: Mallina V humpm Title: Regulatory Compl. spec. 8/5/10 Date:

SURVEYOR CERTIFICATION I hereby certify that the well location shown on this plat was plotted from field notes of actual surveys made by me or under my supervision, and that the same is true and correct to the best of my belief.

Surveyed By: Gerald Huddleston Date of Survey: 9/1/2008

Certificate Number: 6844

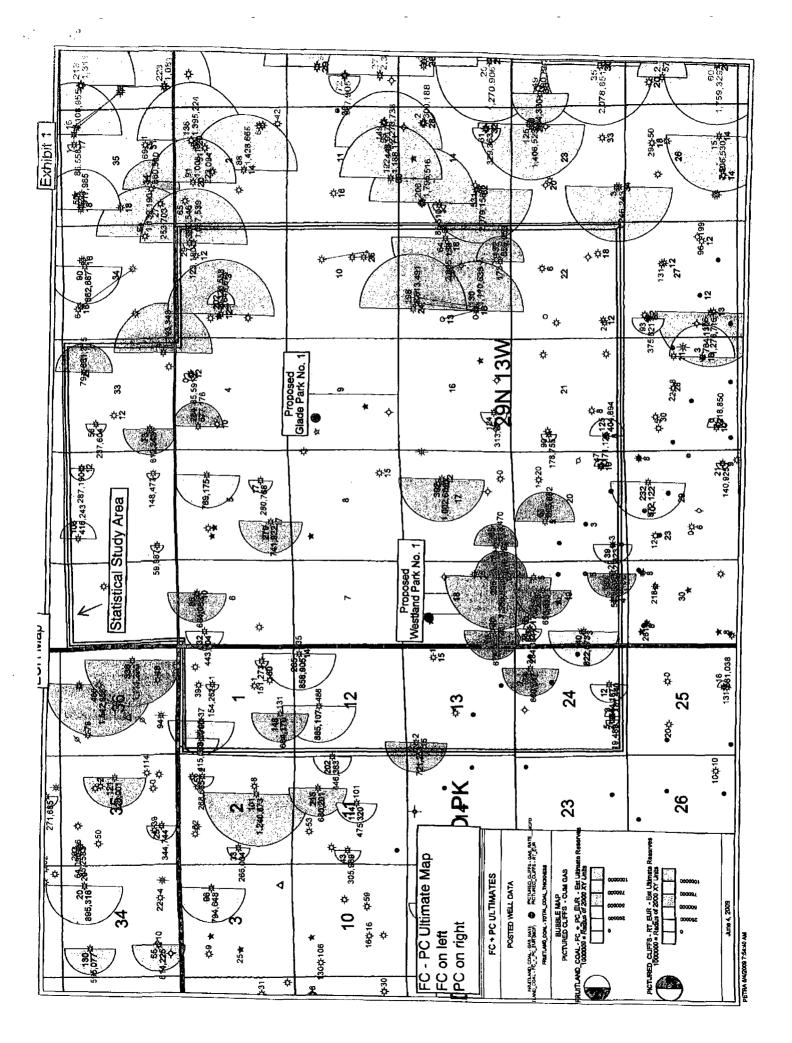
Production Allocation Methodology Commingling of Basin Fruitland Coal Pool And West Kutz Pictured Cliffs Pool Glade Park 1 & 2 Wells W/2 Section 9, T29N, R16W San Juan County, New Mexico

It is recommended that production be allocated between the Basin Fruitland Coal Pool and the West Kutz Pictured Cliffs Pool for the subject wells based on the performance of nearby offset wells. Exhibit 1 is an Estimate Ultimate Recovery (EUR) map of a 23 section study area surrounding the subject lands. Pictured Cliffs (PC) EUR's are represented by semi-circles on the right, and Fruitland Coal EUR's are represented by semi-circles on the left of each well symbol. As can be seen from the map, while EUR's in the area vary for both formations, in general, the PC and the Fruitland Coal are statistically similar in their performance.

Type curves were made of all the currently producing wells in the 23 section study area. The Fruitland Coal type curve is shown in Figure 2 while the PC type curve is shown in Figure 3. Again, except for a slight dewatering period for the Fruitland Coal, the performance of the two zones is relatively similar. Based on the type curve, an "average" Fruitland Coal completion in the area is estimated to have an ultimate recovery of 657 MMCF and 61.4 MBbls of water, while an "average" PC completion is projected to have an ultimate recovery of 859 MMCF and 88.6 MBbls of water.

Because of the difficulty in obtaining accurate production tests during the dewatering period on the coal, and because of the inaccuracy of using these tests for allocation over the life of a well, it is recommended that production be split between the Fruitland Coal and the PC based on the "average" ultimates from the type curves. On that basis, the following allocation is recommended:

Formation	Gas Allocation	Water Allocation
Fruitland Coal	43.3%	40.1%
Pictured Cliffs	56.7%	59.9%



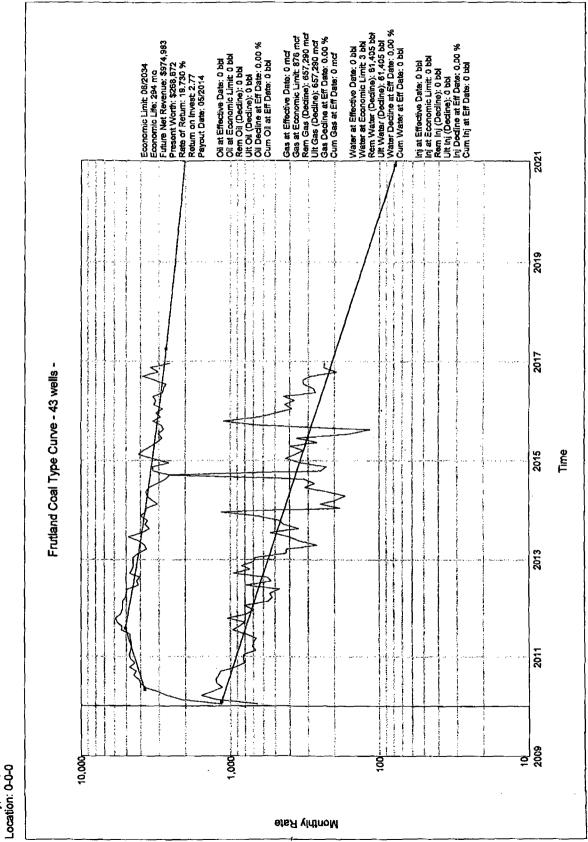
Rate/Time Graph

Fruitland Coal Type Curve

Exhibit 7 Date: 2/6/2010 Time: 10:02 AM

> Lease Name: Frutland Coal Type Curve - 43 wells () County, ST: ,

Operator: Fiełd Name:



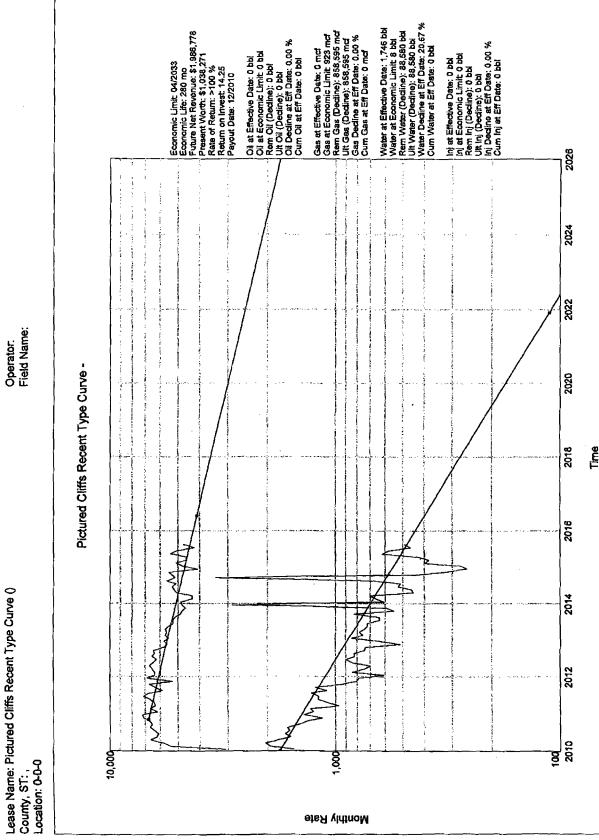
• •

.)

Rate/Time Graph

Pictured Cliffs Type Curve

Operator: Field Name:



د د ا ·.'

Exhibit 9

Date: 2/6/2010 Time: 10:01 AM

~						
Submit 1 Copy To Appropriate District						Form C-103
District I	Energy, Minerals a	and Natu	ral Resourc	es	WELL API NO.	October 13, 2009
District II	OIL CONSERV	'ATION	DIVISIO	N	30-045-34747	
District III	1220 South	St. Fran	icis Dr.			
District IV 1220 S. St. Francis Dr., Santa Fe, NM	Santa Fe	, NM 87	505			
87505 SUNDRY NOT	ICES AND REPORTS ON	WELLS			7. Lease Name or Unit A	Agreement Name
(DO NOT USE THIS FORM FOR PROPO DIFFERENT RESERVOIR. USE "APPLI	DSALS TO DRILL OR TO DEEP	EN OR PLU	JG BACK TO A	A	Glade Park	
1. Type of Well: Oil Well	Gas Well 🔀 Other				8. Well Number	.
2. Name of Operator	<u> </u>				9. OGRID Number	
	** <u>***</u>			·		at
610 Reilly Ave Farmington, NM 8	37401				Basin FC/Kutz PC	
Affice Energy, Minerals and Natural Resources Collect 1, 2009 GGN Francis Dr. Holds, NM 83210 OIL CONSERVATION DIVISION 20445-34747 1220 South St. Francis Dr. 30445-34747 2011 CONSERVATION DIVISION 1220 South St. Francis Dr. 2023 St. Francis Dr. Santa Fe, NM 87505 500 TO Its Brits FOR POR POPORADAS TO DULL ON TOBEREY AN ILG BACK TO A 1000 TO Its Brits Field Scale S						
Unit Letter E :	2484 feet from the	North	line and	1861	feet from the	West line
				10		· Maria Maria a Sarta a Contra a Contra
Interest of the information of the information above is true and complete to the beat of my knowledge and belief. Dotted 13, 2005 Other Dir, Robe, NM 8210 OLL CONSERVATION DIVISION WELL API NO. Data C 2007 Direct C 2007 South St. Francis Dr. South St. Francis Dr. Data C 2007 Direct C 2007 South St. Francis Dr. South St. Francis Dr. South St. Francis Dr. Direct C 2007 South St. Francis Dr. South St. Francis Dr. South St. Francis Dr. South St. Francis Dr. Direct C 2007 South St. Francis Dr. South St. Francis Dr. South St. Francis Dr. South St. Do Not Tisk Tisk Francis South St D RELOG AND REPORTS ON WELLS O. Correct Content						
12 Check	Appropriate Day to In	diaata NI	oturo of N	otion	Demost of Other Date	
		uicate N			-	
		п				
					_	
			CASING/C	EMEN	I JOB	
DOWNHOLE COMMINGLE						
OTHER:	nieted operations (Clearly		OTHER:	vila one	d give nortinent datag inch	Juding actimated data
of starting any proposed w	ork). SEE RULE 19.15.7.	14 NMAC	C. For Multip	ple Cor	npletions: Attach wellbore	e diagram of
It is intended to commingle	the subject well in the	he Kutz	West Pict	tured	Cliffs (Pool Code 790	580) and
the Basin Fruitland Coal (Po	ol Code 71629). The p	producti	ion will be	comm	ingled according to (Dil
Conservation Division Order	Number R-11363. Co	ommingli	ng will not	t redu	ice the value of the p	roduction.
The New Mexico State Land	d Office has been not	tified in	writing o	f this	application.	
This notice is being provide	d to you by certified	mail as	an interes	st own	er per Order Numbe	r 11363.
2.	• •				•	
if you have objections.	·					
	·7		[
Spud Date:	Rig R	lelease Da	ite:			
I hereby certify that the information	Energy, Minerals and Natural Resources 10000 H (2000) Stands Da, 1895, NM 88240 OIL CONSERVATION DIVISION WGEL API NO. 1220 South St. Francis Dr. Sin Brazz RA, Ates, NM 8740 Santa Fe, NM 87505 State Dr., Santa Fe, NM STATE []] SUNDRY MOTICES AND REPORTS ON WELLS STATE []] SUNDRY MOTICES AND REPORTS ON WELLS Glade Park SUNDRY MOTICES AND REPORTS ON WELLS GORID Number Intel Operation [] Glade Park Reide Sunders Guanta Fe, NM 87401 Basin FCKutz PC Vell Location I. Elevation (Show whethe DR, RER, RZ, GR, etc.)					
SIGNATURE MANIA	////	E Damia	Itom Come	ianaa P	neoialist DATE 0/5/	10
					—	
Type or print namePhilana Thor For State Use Only	npson E-ma	ail addres:	s:pthomp	son@n	nerrion.bzPHONE: _50	15-324-5336

APPROVED BY:	TITLE	DATE
Conditions of Annroval (if any).		

C102Report

Form C-102 Permit 117057

District I 1625 N. French Dr., Hobbs, NM 88240

Phone:(505) 393-6161 Fax:(505) 393-0720 District II

1301 W. Grand Ave., Artesia, NM 88210 Phone:(505) 748-1283 Fax:(505) 748-9720 District III

District III 1000 Rio Brazos Rd., Aztec, NM 87410

Phone: (505) 334-6178 Fax: (505) 334-6170 <u>District IV</u> 1220 S. St Francis Dr., Santa Fe, NM 87505 Phone: (505) 476-3470 Fax: (505) 476-3462

State of New Mexico Energy, Minerals and Natural Resources Oil Conservation Division 1220 S. St Francis Dr. Santa Fe, NM 87505

WELL LOCATION AND ACREAGE DEDICATION PLAT

1. API Number	2. Pool Code 71629	3. Pool Name BASIN FRUITLAND COAL	(GAS)
4. Property Code 37222	5, Proper GLADE	-	
7. OGRID No. 14634	8. Operat MERRION OII		

10. Surface Location										
UL - Lot	Section	Township	Range	Lot Idn	Feet From	N/S Line	Feet From	E/W Line	County	
E	9	29N	13W		2484	N	1861	W	SAN JUAN	

11. Bottom Hole Location If Different From Surface

	11. Dottom Hole Location A Different From Surface										
UL - Lot	Section	Township	Range	Lot Idn	Feet From	N/S L	ine	Feet From	E/W Line	County	
12. Dedicated Acres 320.00		13	Joint or Infill		14. Consolidation	Code	· · · · · · · · · · · · · · · · · · ·		15. Order No.		

NO ALLOWABLE WILL BE ASSIGNED TO THIS COMPLETION UNTIL ALL INTERESTS HAVE BEEN CONSOLIDATED OR A NON-STANDARD UNIT HAS BEEN APPROVED BY THE DIVISION

1.1.1.1.1.1.1.1	
	1
1. 1. 1. 1. 1. 1. 1. 1. 1. 1. 1. 1. 1. 1	
5. 1.5 1 P. A	
	·
A SIMPLACE TO A	L

OPERATOR CERTIFICATION

I hereby certify that the information contained herein is true and complete to the best of my knowledge and belief, and that this organization either owns a working interest or unleased mineral interest in the land including the proposed bottom hole location(s) or has a right to drill this well at this location pursuant to a contract with an owner of such a mineral or working interest, or to a voluntary pooling agreement or a compulsory pooling order heretofore entered by the division.

E-Signed By: Multima Vhen pool Title: Regulatory Compliance Spec. Date:

SURVEYOR CERTIFICATION

I hereby certify that the well location shown on this plat was plotted from field notes of actual surveys made by me or under my supervision, and that the same is true and correct to the best of my belief.

Surveyed By: Gerald Huddleston

Date of Survey: 9/1/2008

Certificate Number: 6844

C102Report

Form C-102 Permit 117057

District I

1625 N. French Dr., Hobbs, NM 88240 Phone:(505) 393-6161 Fax:(505) 393-0720 District II

1301 W. Grand Ave., Artesia, NM 88210 Phone:(505) 748-1283 Fax:(505) 748-9720 District III

1000 Rio Brazos Rd., Aztec, NM 87410

Phone: (505) 334-6178 Fax: (505) 334-6170

District IV

1220 S. St Francis Dr., Santa Fe, NM 87505 Phone:(505) 476-3470 Fax:(505) 476-3462

State of New Mexico Energy, Minerals and Natural Resources Oil Conservation Division 1220 S. St Francis Dr. Santa Fe, NM 87505

WELL LOCATION AND ACREAGE DEDICATION PLAT

1. API Number	2. Pool Code 79680		3. Pool Name RED CLIFFS, WEST (GAS)	
4. Property Code	-	rty Name	6. Well No.	
37222.		3 PARK	001	
7. OGRID No.	· ·	tor Name	9. Elevation	
14634		& GAS CORP	5354	

	10. Surface Location									
UL - Lot	Section	Township	Range	Lot Idn	Feet From	N/S Line	Feet From	E/W Line	County	
Е	9	29N	13W		2484	N	1861	W	SAN JUAN	

11. Bottom Hole Location If Different From Surface

		1	1. DOMON	HOIC M	CATION AT DI	nerem vir	mi Sui lace		
UL - Lot	Section	Township	Range	Lot Idn	Feet From	N/S Line	Feet From	E/W Line	County
	cated Acres	13. 3	ioint or Infill	1	4. Consolidation	Code		15. Order No.	

NO ALLOWABLE WILL BE ASSIGNED TO THIS COMPLETION UNTIL ALL INTERESTS HAVE BEEN CONSOLIDATED OR A NON-STANDARD UNIT HAS BEEN APPROVED BY THE DIVISION

		Į
	And and set	
1.1.1		ļ
		ļ
	<u> 18 18 19 19 19 19 19 19 19 19 19 19 19 19 19 </u>	
		ļ
	1	{
		ļ
1		

OPERATOR CERTIFICATION

I hereby certify that the information contained herein is true and complete to the best of my knowledge and belief, and that this organization either owns a working interest or unleased mineral interest in the land including the proposed bottom hole location(s) or has a right to drill this well at this location pursuant to a contract with an owner of such a mineral or working interest, or to a voluntary pooling agreement or a compulsory pooling order heretofore entered by the division.

E-Signed By: Mulanel V Kampun Title: Regulatory Compliance Spec Date:

SURVEYOR CERTIFICATION I hereby certify that the well location shown on this plat was plotted from field notes of actual surveys made by me or under my supervision, and that the same is true

and correct to the best of my belief.

Surveyed By: Gerald Huddleston

Date of Survey: 9/1/2008

Certificate Number: 6844

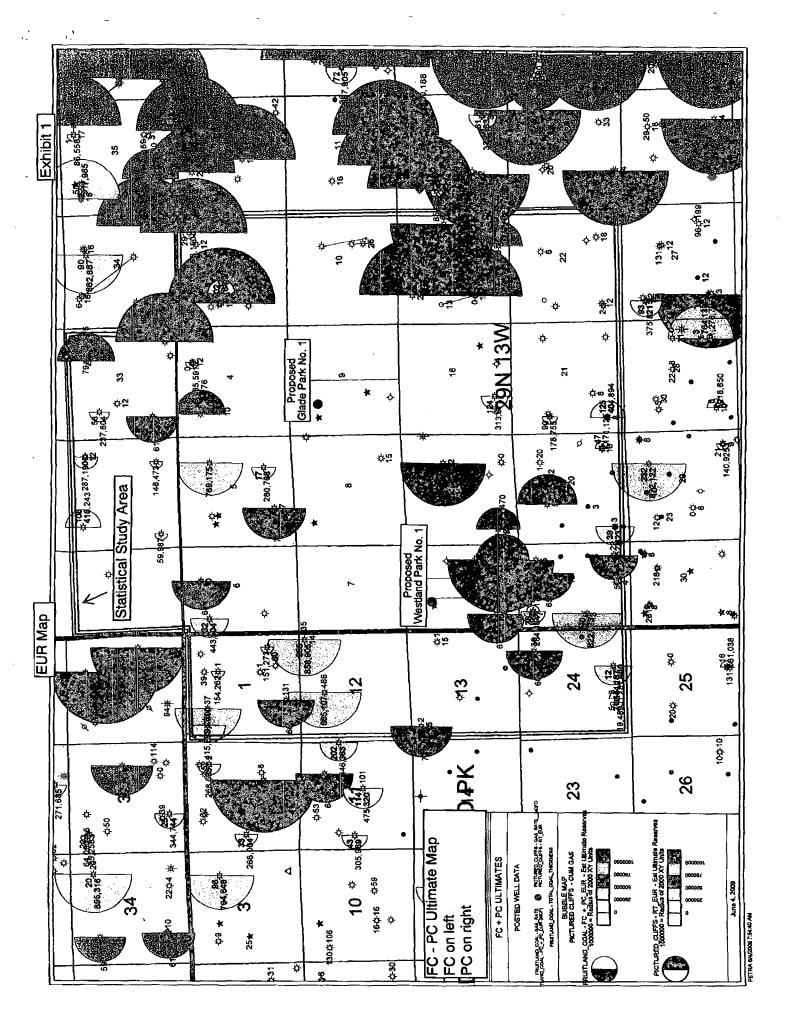
Production Allocation Methodology Commingling of Basin Fruitland Coal Pool And West Kutz Pictured Cliffs Pool Glade Park 1 & 2 Wells W/2 Section 9, T29N, R16W San Juan County, New Mexico

It is recommended that production be allocated between the Basin Fruitland Coal Pool and the West Kutz Pictured Cliffs Pool for the subject wells based on the performance of nearby offset wells. Exhibit 1 is an Estimate Ultimate Recovery (EUR) map of a 23 section study area surrounding the subject lands. Pictured Cliffs (PC) EUR's are represented by semi-circles on the right, and Fruitland Coal EUR's are represented by semi-circles on the left of each well symbol. As can be seen from the map, while EUR's in the area vary for both formations, in general, the PC and the Fruitland Coal are statistically similar in their performance.

Type curves were made of all the currently producing wells in the 23 section study area. The Fruitland Coal type curve is shown in Figure 2 while the PC type curve is shown in Figure 3. Again, except for a slight dewatering period for the Fruitland Coal, the performance of the two zones is relatively similar. Based on the type curve, an "average" Fruitland Coal completion in the area is estimated to have an ultimate recovery of 657 MMCF and 61.4 MBbls of water, while an "average" PC completion is projected to have an ultimate recovery of 859 MMCF and 88.6 MBbls of water.

Because of the difficulty in obtaining accurate production tests during the dewatering period on the coal, and because of the inaccuracy of using these tests for allocation over the life of a well, it is recommended that production be split between the Fruitland Coal and the PC based on the "average" ultimates from the type curves. On that basis, the following allocation is recommended:

Formation	Gas Allocation	Water Allocation
Fruitland Coal	43.3%	40.1%
Pictured Cliffs	56.7%	59.9%



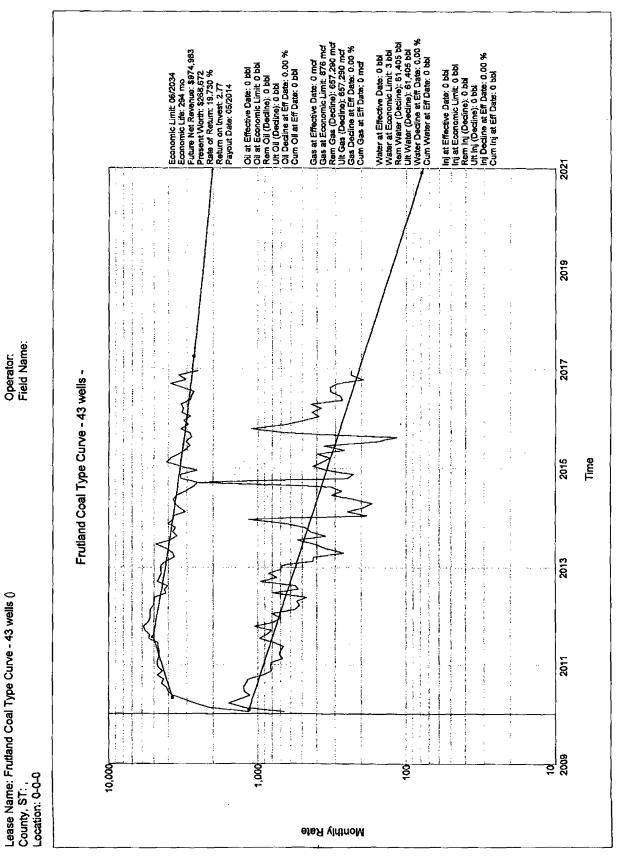


Fruitland Coal Type Curve

Date: 2/6/2010 Time: 10:02 AM

Exhibit 7

Operator: Field Name:

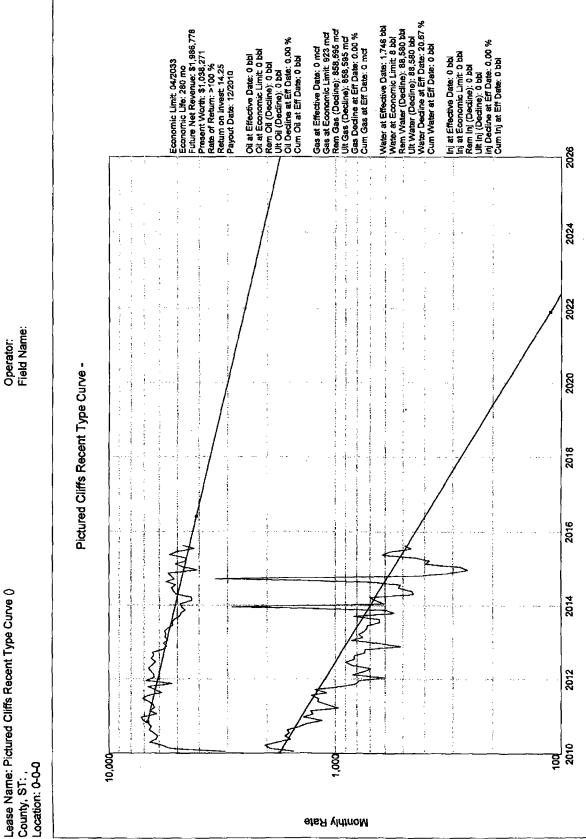


• .*

Rate/Time Graph

Pictured Cliffs Type Curve

Operator: Field Name:



Time

•

Date: 2/6/2010 Time: 10:01 AM

Exhibit 9

Affidavit of Notification Docket 3110 Case 14540 Exhibit 2

W/2 Section 9, 29N, 13W S	an					
Juan County NM						
Mineral Interests	Address	City	State	ZIP	Acres	% of Qtr
NW/4 -						
Roberts Frank Brothers	717 W 31st Street	Farmington	NM	87401	17.5	
Paul Abbott	706 W Boyd Dr	Farmington	NM	87401	0.1783	
Richard & Judith Yancey Trust	701 W Boyd Dr	Farmington	NM	87401	0.154	
Delores A. Wilson Trust	707 Ashurst Dr	Farmington	NM	87401	0.3656	
Manuel Hastings Trustee (correct to 1.2181)	PO BOX 50306	Midland	TX	79710	1.2181	
Janice C Beatty	1306 Mossey Cup Dr	Farmington	NM	87401	0.2066	
Christopher Warren	702 Ashurst Dr	Farmington	NM	87401	0.1611	
Paul & Sylvia Pacheco	1218 Mossey Cup Dr	Farmington	NM	87401	0.2149	
Bobby Ray & Donna D James	621 Linden Dr	Farmington	NM	87401	0.4871	
Sharon Kathleen Curtin	620 Ashurst Dr	Farmington	NM	87401	0.4389	
John C & Sandra Gurule	621 Ashurst Dr	Farmington	NM	87401	1.274	
Mega James	604 Linden Dr	Farmington	NM	87401 87401	0.2009	
Aaron James Gregory Mark James	608 Linden Dr 608 Linden Dr	Farmington	NM NM	87401	0.2754	
Gregory Mark James Kathalyn O. Merrion	616 Ashurst Dr	Farmington Farmington	NM	87401	0.1377	
Michael & Karen Walker	619 Ashurst Dr	Farmington	NM	87401	0.2195	
Doanld & Jacqueline Soderberg	615 Ashurst Dr	Farmington	NM	87401	0.1627	
Alan P Nelson	611 Ashurst Dr	Farmington	NM	87401	0.1804	
Barbara N. Gille	607 Ashurst Dr.	Farmington	NM	87401	0.3856	
Boyce & Cheryl Perry	605 Ashurst Dr	Farmington	NM	87401	0.2418	
George Alton James	1324 St. James Place	Farmington	NM	87401	0.3275	
Kenneth & Bobbi Newland	602 Ashurst Dr	Farmington	NM	87401	0.185	
George & Myrtle James Trust	1324 St. James Place	Farmington	NM	87401	0.5543	
Kent James	2158 Main St Ste. 109	Wailuku Maui	н	96793	1.1091	
Timothy A. McThias	1318 St. James Place	Farmington	NM	87401	0.2109	
Rodney & Sharon Zubrod	606 Glade Rd	Farmington	NM	87401	0.8006	
Carl & Dorothy James	608 Linden Dr	Farmington	NM	87401	0.1621	
City of Farmington	800 Municipal	Farmington	NM	87401	40	
City of Farmington	800 Municipal Dr.	Farmington	NM	87401	1.7	
City of Farmington	800 Municipal Dr.	Farmington	NM	87401	0.3194	
City of Farmington	800 Municipal Dr.	Farmington	NM	87401	4.8251	
Billy Lock	110 E. La Plata	Farmington	NM	87401	0.3656	
Merrion Oil & Gas Leased					74.7827	46.749
Nexstar I, LLC	4300 Main	Farmington	NM	87402	0.1686	0.119
Participating Owners					0.1686	0.119
Bonnie Frazer Trust	900 Schofeild Lane	Farmington	NM	87401	5	3.13%
E.O. & June Johnston	2303 N Tucker Ave	Farmington	NM	87401	20	12.50%
Neuman Petty	3609 N Melrose Dr	Farmington	NM	87401	20	12.50%
Darrell Ponthieux	710 W Boyd Dr	Farmington	NM	87401	0.1388	0.09%
Colter & Stacie Hamblin	708 W Boyd Dr	Farmington	NM	87401	0.1708	0.119
Cameron & Candace Garrett	706 W Boyd Dr	Farmington	NM	87401	0.2605	0.169
Cameron & Candace Garrett	707 W Boyd Dr	Farmington	NM	87401	0.1716	0.119
Rita Garrett	821 Shady Lane	Farmington	NM	87402	0.126	0.089
Carl E & Cora Hopkins David & Sue Brackman	710 Ashurst Dr 704 Ashurst Dr	Farmington	NM NIM	87401	0.1636	0.109
Louis C & Jennie Haynie	709 Ashurst Dr	Farmington Farmington	NM NM	87401 87401	0.4484	0.289
Nancy J Jenkins Trust	707 W Gladden Dr	Farmington	NM	87401	0.8378	0.417
Mitchell & Theresa Thomas	1402 1/2 Mossey Cup Dr	Farmington	NM	87401	0.318	0.207
Kenneth King	4303 Queensway Drive	Farmington	NM	87401	0.278	0.099
Alice B Nuno (move to unleased)	PO BOX 676	Chama	NM	87520	0.2038	0.139
Danny & Sherrie Carrell	600 Linden Dr	Farmington	NM	87401	0.4245	0.137
Francis & Jeannette McGough	1401 St. James Place	Farmington	NM	87401	0.4245	0.277
Roberta De Field	156 Road 3950	Farmington	NM	87401	0.1627	0.109
Lesa S. Christian	613 Ashurst Dr	Farmington	NM	87401	0.1708	0.107
Specialty Lending Group LLC	2810 E. 20th St	Farmington	NM	87401	0.1752	0.117
Norman Waddoups	1316 St. James Place	Farmington	NM	87401	0.2005	0.139
Waverley Lamb Trustee	2302 Camino Rio	Farmington	NM	87401	0.23	0.149
vavency como musice	2502 Currinto Tito	rannington	114141	07401	0.23	

W/2 Section 9, 29N, 13W Sar	n					
Juan County NM						
Mineral Interests	Address	City	State	ZIP	Acres	% of Qtr
Barbara Tedrow	1117 A N. Auburn	Farmington	NM	87401	0.2	0.13%
Davy & Ragsdale Attn: Barbara Tedrow	1115 N. Auburn Ave	Farmington	NM	87401	0.36	0.23%
Barbara L Tedrow	3101 McColm Dr.	Farmington	NM	87402	0.1616	0.10%
Sabrina & Pete Matchulet	1402 1/2 Mossey Cup Dr	Farmington	NM	87401	0.2847	0.18%
US Ag Bank	245 N Waco St	Wichita	KS	67202	17.5	10.94%
Wellesly Hodgins Trustees	PO BOX 1604	Farmington	NM	87499	4.04	2.53%
H D Rosebrough et ux	1819 W Cheyenne Rd	Colorado Springs	со	80906	3.567	2.23%
Waldemere Bejnar	736 Hope Farm Rd	Socorro	NM	87801	7.13	4.46%
Total Uncommitted Mineral Owners					85.0487	53.16%
Grand Total NW/4					160.0000	100.00%

.

-

...

Address	City	State	ZIP	Acres	9
1100 St. Francis Dr Montoya BLDG	Santa Fe	NM	87506	2.11	
PO Box 2315	Farmington	NM	87499	0.6155	
628 E Mesquite St.	Gilbert	AZ	85296	1	
100 S. Oliver Dr	Aztec	NM	87410	2.8	
512 West Navajo	Farmington	NM	87401	0.98	+
416 Bremond	Nacogdoches	ТХ			
1632 S. 114th Street	Tacoma				+
					-
			-		-
					-
	-	_			-
					-
					-
				-	
· · · · · · · · · · · · · · · · · · ·				-	
					+
	-				
					-
	-	_			-
· · · · · · · · · · · · · · · · · · ·	-				-
PO Box 5850		NM	87499	9.74	÷
		NM	87401	2.99	÷—
710 Paralee Dr	-	NM	87401	0.4018	t
5101 Cordoba Way	Farmington	NM	87402	0.1655	F
601 Paralee Dr	Farmington	NM	87401	0.21	-
603 Circle Dr.	Farmington	NM	87401	0.6575	
605 N Auburn	Farmington	NM	87401	0.9321	
800 Municipal Dr.	Farmington	NM	87401	35.84	
800 Municipal Dr.	Farmington	NM	87401	4.1	
800 Municipal Dr.	Farmington	NM	87401	12.229	Ĺ
800 Municipal Dr.	Farmington	NM	87401	2.844	
800 Municipal Dr.	Farmington	NM	87401	1.24	+
3302 Knudsen	Farmington	NM	87401	0.2926	
3302 Knudsen	Farmington	NM	87401	0.3931	+
					-
		IN	37040		+
				99.0301	-
6020 San Marcos	Farmington	NM	87402	1.39	1
4901 Crestwood Dr.	Farmington	NM	87401	0.693	÷
	-		_	2.083	-
1100 St. Francis Dr Montoya BLDG	Santa Fe	NM	87503	2.04	
1600 Cliffside Dr	Farmington	NM	87401	2.481	-
11 Road 6332	Kirtland	NM	87417		-
PO Box 1087	Colorado Springs	CO	80944	1.949	
302 E. Main	Farmington	NM	87401	5.85	
302 E Main St	Farmington	NM	87401	6.88	+
	1100 St. Francis Dr Montoya BLDGPO Box 2315628 E Mesquite St.100 S. Oliver Dr512 West Navajo416 Bremond1632 S. 114th Street518 N. TravisPO Box 839707 Howard Street447 FuquaPO Box 2267610 Reilly Ave665 W. MainPO Box 12364109 Skyline Dr810 W. Apache708 Douglas Street200 W. 20thPO Box 175PO Box 476509 Glade Place1805 Laguna1048 Crestview Circle3087 W. Calle Levante507 San Juan PLPO Box 5850721 W. Douglas710 Paralee Dr5101 Cordoba Way601 Paralee Dr605 N Auburn800 Municipal Dr.800 Municipal Dr.800 Municipal Dr.800 Municipal Dr.800 Municipal Dr.302 Knudsen3302 Knudsen320 Destin Dr1100 St. Francis Dr Montoya BLDG1600 Cliffside Dr11 Road 6332PO Box 1087302 E. Main	1100 St. Francis Dr Montoya BLDG Santa Fe PO Box 2315 Farmington 628 E Mesquite St. Gilbert 100 S. Oliver Dr Aztec 512 West Navajo Farmington 416 Bremond Nacogdoches 1632 S. 114th Street Tacoma 518 N. Travis Deer Park PO Box 839 Farmington 707 Howard Street Inverness 447 Fuqua Houston PO Box 2267 Santa Fe 610 Reilly Ave Farmington 655 W. Main Farmington 665 W. Main Farmington 706 Douglas Street Farmington 708 Douglas Street Farmington 706 Douglas Street Farmington 706 Douglas Street Farmington 706 Douglas Street Farmington 709 Box 7175 Aztec PO Box 7175 Aztec PO Box 7175 Aztec PO Box 7175 Aztec PO Box 7175 Aztec 90 Box 726 Kittland 509 Glade Place Farmington 1048 Crestview Circle <td>1100 St. Francis Dr Montoya BLDG Santa Fe NM PO Box 2315 Farmington NM 628 E Mesquite St. Gilbert AZ 100 S. Oliver Dr Aztec NM 512 West Navajo Farmington NM 1632 S. 114th Street Tacoma WA 518 N. Travis Deer Park TX PO Box 839 Farmington NM 610 Reilly Ave Farmington NM 610 Reilly Ave Farmington NM 650 W. Main Farmington NM PO Box 2267 Santa Fe NM 610 Reilly Ave Farmington NM 665 W. Main Farmington NM PO Box 1236 Cortez CO 4109 Skyline Dr Farmington NM 708 Douglas Street Farmington NM 708 Douglas Street Farmington NM 708 Douglas Street Farmington NM 709 Box 476 Kirtland NM 90 Gade Place Farmington NM 1805 Laguna Farmington NM</td> <td>1100 St. Francis Dr Montoya BLDG Santa Fe NM 87506 PO Box 2315 Farmington NM 87499 628 E Mesquite St. Gilbert AZ 8526 100 S. Oliver Dr Aztec NM 87401 512 West Navajo Farmington NM 87401 518 N. Travis Deer Park TX 77548 PO Box 339 Farmington NM 87499 610 Reilly Ave Farmington NM 87401 655 W. Main Farmington NM 87401 PO Box 1236 Cortez CO 81321 100 W. Apache Farmington NM 87401 708 Douglas Street Farmington NM 87401 708 Douglas Street Farmington NM 87401 708 Douglas Street Farmington NM 87401 709 Glade Place Farmington NM</td> <td>1100 St. Francis Dr Montoya BLDG Santa Fe NM 87506 2.11 PO Box 2315 Farmington NM 87499 0.6155 628 E Mesquite St. Gilbert AZ 85296 1 100 S. Oliver Dr Aztec NM 87401 0.8 512 West Navajo Farmington NM 87401 0.8 512 West Navajo Farmington NM 87401 0.98 513 N. Travis Deer Park TX 77536 0.558471 PO Box 329 Farmington NM 87401 1.97232 47 Fuqua Houston TX 77546 1.88 PO Box 2267 Santa Fe NM 87401 1.05 665 W. Main Farmington NM 87401 0.64 109 Skyline Dr Farmington NM 87401 0.4718 708 Douglas Street Farmington NM 87401 0.458 700 Box 1175 Aztec NM 87401 0.6101 7050 Giade</td>	1100 St. Francis Dr Montoya BLDG Santa Fe NM PO Box 2315 Farmington NM 628 E Mesquite St. Gilbert AZ 100 S. Oliver Dr Aztec NM 512 West Navajo Farmington NM 1632 S. 114th Street Tacoma WA 518 N. Travis Deer Park TX PO Box 839 Farmington NM 610 Reilly Ave Farmington NM 610 Reilly Ave Farmington NM 650 W. Main Farmington NM PO Box 2267 Santa Fe NM 610 Reilly Ave Farmington NM 665 W. Main Farmington NM PO Box 1236 Cortez CO 4109 Skyline Dr Farmington NM 708 Douglas Street Farmington NM 708 Douglas Street Farmington NM 708 Douglas Street Farmington NM 709 Box 476 Kirtland NM 90 Gade Place Farmington NM 1805 Laguna Farmington NM	1100 St. Francis Dr Montoya BLDG Santa Fe NM 87506 PO Box 2315 Farmington NM 87499 628 E Mesquite St. Gilbert AZ 8526 100 S. Oliver Dr Aztec NM 87401 512 West Navajo Farmington NM 87401 518 N. Travis Deer Park TX 77548 PO Box 339 Farmington NM 87499 610 Reilly Ave Farmington NM 87401 655 W. Main Farmington NM 87401 PO Box 1236 Cortez CO 81321 100 W. Apache Farmington NM 87401 708 Douglas Street Farmington NM 87401 708 Douglas Street Farmington NM 87401 708 Douglas Street Farmington NM 87401 709 Glade Place Farmington NM	1100 St. Francis Dr Montoya BLDG Santa Fe NM 87506 2.11 PO Box 2315 Farmington NM 87499 0.6155 628 E Mesquite St. Gilbert AZ 85296 1 100 S. Oliver Dr Aztec NM 87401 0.8 512 West Navajo Farmington NM 87401 0.8 512 West Navajo Farmington NM 87401 0.98 513 N. Travis Deer Park TX 77536 0.558471 PO Box 329 Farmington NM 87401 1.97232 47 Fuqua Houston TX 77546 1.88 PO Box 2267 Santa Fe NM 87401 1.05 665 W. Main Farmington NM 87401 0.64 109 Skyline Dr Farmington NM 87401 0.4718 708 Douglas Street Farmington NM 87401 0.458 700 Box 1175 Aztec NM 87401 0.6101 7050 Giade

-

-

.

-


W/2 Section 9, 29N, 13W	5411					
Juan County NM						
Mineral Interests	Address	City	State	ZIP	Acres	% of Qt
James Phillip Collard	901 N Auburn	Farmington	NM	87401	1.3095	0.829
LCJ LLC	1500 W. Barrett	Meridian	ID	83642	0.97	0.619
Sarah Faye Roberts	9704 Wayne Ave	Lubbock	ТХ	79424	0.92	0.585
Michael Gosnell	649 W Douglas	Farmington	NM	87401	0.1601	0.109
Sharon Simons	210 W 38th Street	Farmington	NM	87401	0.1601	0.10%
T & B Holdings	5802 Chaparral Circle	Farmington	NM	87402	0.1601	0.10%
Tammy Garlington	PO Box 5525	Farmington	NM	87499	0.1601	0.109
Jesus Mendoza	500 Glade Place	Farmington	NM	87401	0.2744	0.179
Rowena Anderson C/O Frank Hoover	PO Box 935	Limon	CO	80828	0.1601	0.109
Jeri Herrera	505 Glade Place	Farmington	NM	87401	0.1601	0.109
Monica Nagahiro	514 San Juan Place	Farmington	NM	87401	0.2262	0.149
Child Haven Inc	807 West Apache	Farmington	NM	87401	0.2262	0.149
Wayne Dale	1054 Road 215	Durango	СО	81301	0.3802	0.249
Michael Rose	509 E. 16th	Farmington	NM	87401	0.1419	0.09%
BBR LLC	PO Box 2019	Farmington	NM	87499	0.2601	0.169
El Paso Natural Gas	PO Box 1087	Farmington	NM	80944	8.627	5.39%
Jay Steigelman	1700 San Juan BLVD	Farmington	NM	87401	6.06	3.799
McGee Royalty Holdings LLC	P O Box 244	Farmington	NM	87499	3.57	2.239
Wade Duncan	600 Circle Dr	Farmington	NM	87401	0.1932	0.129
Roger Allen	602 Circle Dr.	Farmington	NM	87401	0.2301	0.149
Rosemary Trujillo	1607 N. Mesa Verde	Farmington	NM	87401	0.85	0.53%
Juraj Lucas-Klepac	PO Box 1289	Flora Vista	NM	87415	1.08	0.689
Harold McFarling	6410 Putter Place	Farmington	NM	87402	0.49	0.319
BPOE (Elks)	801 Municipal	Farmington	NM	87401	3.356	2.109
B & C Development	PO Box 1175	Aztec	NM	87410	3.5405	2.219
Total Uncommitted Mineral Owners					58.8869	36.80%
						(
Grand Total SW/4					160.0000	100.009
Total W/2 Summation						
Merrion Oil & Gas Leased					173.8128	
Participating Interests					2.2516	0.70%
Total Unleased					143.9356	44.98%
					320	100.009

-

-

-

•••••



COMPLETE THIS SECTION ON DELIVERY	te A. Signature A. Signature A. Signature Agent- x Address B. Received by (<i>Printed Name</i>) C. Date of Dejive lece, D. Is dejivety address different from them 1? D. Is dejivety address below D. It YES, enter delivety address below D.	Mice AUG 200 3. Service Type 3. Service Type 2. Centified Wail Express Mail 3. Service Type Express Mail 1. Registered R Return Receipt for Merchandi 1. Hestricted Delivery/ (Extra Fee) 7%	미국남미 0000 01.85 0407 1028	COMPLETE THIS SECTION ON DELIVERY	B. Repeived PW Pm	D. Is delivery address different from litem 1? Ut ves / If YES, enter delivery address below: D No PCP	3. Service Type 3. Service Type 3. Service Type □ Express Mail D Registered □ Express Mail 1 Insured Mail □ C.O.D 4. Restricted Delivery? (Extra Fee) □ Yes	D9 D9L0 D000 D1.6.5 D8 μ3 C Domestic Return Receipt 02595-02-M1 02595	
SENDER: COMPLETE THIS SECTION	 Complete items 1, 2, and 3. Also complete item 4 if Restricted Delivery is desired. Print your name and address on the reverse so that we can return the card to you. Attach this card to the back of the malipiece, or on the front if space permits. Article Addressed to: 	NM Shafe Land () PO BOX 1148 Santa Fe, NM 87504-	2. Article Number (Transfer from service label) 7009 PS Form 3811, February 2004 Dome	SENDER: COMPLETE THIS SECTION	 Complete items 1, 2, and 3. Also complete item 4 if Restricted Delivery is desired. Print your name and address on the reverse so that we can return the card to you. Attach this card to the back of the mailpiece or on the front if space permits. 	Richardson Optraling Bichardson Optraling 12400 South Fiddling 60	Greenwood 119, 00 80111-4995	2. Article Number 7009 (Transfer from service label) 7009 PS Form 3811, February 2004 Dom	
complete, This section on Delivery	Signature Signature A Control of April 17 Electred addressee B Received by (Printed Name) Sciroth EUE S YMU of Alectred D. is delivery address delow: 00 if YES, enter delivery address below: 00	 Service Type Service Type Centified Mail Express Mail Registered Registered Insured Mail C.O.D. Nestificted Deliverov (Extra Fee) 	1000 01.85 1.277	COMPLETE THIS SECTION ON DELIVERY		D' Is delivery address different from them 1.25 BAss If YES/ entitier delivery address befow S	3. Service Type 3. Service Type Return Receipt for Merchandise Return Receipt for Merchandise Insured Mail C.O.D. 4. Restricted Delivery? (Extra Fee) Type	0000 01.85 1.1.1.6	
SENDER: COMPLETE THIS SECTION	 Complete items 1, 2, and 3. Also complete item 4 if Restricted Delivery is desired. Print your name and address on the reverse so that we can return the card to you. Attach this card to the back of the maliplece, or on the front if space permits. Article Addressed to: 	Sarah Faye Roberts 9704 Wayne Ave Lubbock, TX 79424	2. Article Number. 2. Article Number. (Transfer from service label) 2. Form 3811, February 2004 Domestic Return Receipt	section	erse biece,		Farmington, NM 87401	2. Article Number (Transfer from service label) 7009 0960 0000 20 Eorm 3811 Echnicol 2004 Domestic Retring Received	

NDER: COMPLETE THIS SECTION	COMPLETE THIS SECTION ON DELIVERY	SENDER: COMPLETE THIS SECTION	COMPLETE THIS SECTION ON DELIVERY
Complete items 1, 2, and 3. Also complete item 4 if Restricted Delivery is desired.	A. Signature X / //h, - // 1, 4, 0, 0, 0	Complete items 1, 2, and 3. Also complete item 4 if Restricted Delivery is desired.	A Signature KURT B KOOL 8-17-10 X Khing KAA
Prime your name and address on the reverse so that we can return the card to you. Attach this card to the back of the mailpiece,	Received by (Printe	 Frink your name and address on the reverse so that we can return the card to you. Attach this card to the back of the mailpiece, or on the front if cross commute. 	B. Received by (Printed Name) C. Date of Delivery
Article Addressed to:	D. Is delivery address different/from item 1? TYes If YES, enter delivery/addresd velow:		D. Is delivery address different from item 1? ☐ Yes If YES, enter delivery address below: ☐ No
ari Herrera 35 Glade Place	5d57 0107 21 904 109 109	Specialty Lending Groun and Nub Control 2810 E. 20th St Farmington MAN 97105	
armington, NM 87401	3. Service Type WWW Are an all the service Type Certified Mail D'Express Mail D'Registered K Return Receipt for Merchandise		3. Service Type Certified Mail Express Mail Registered Return Receipt for Merchandise
	4. Restricted Delivery? (Extra Fee)		ery (E
Article Number 7009 0960 (Transfer from service label)	60 0000 01.85 1.352	2. Article Number (Trainsfer from service label) 7009 0960	0 0000 0792 JOE2
Form 3811, February 2004 Domestic Return Receipt	um Raceipt	PS Form 3811, February 2004 Domestic Return Receipt	m Receipt 102595-02-M-1540
	COMPLETE THIS SECTION ON DELIVERY	SENDER: COMPLETE THIS SECTION	complete this section on delivery
		 Complete items 1, 2, and 3. Also complete item 4 if Restricted Delivery is desired. Print vour name and address on the reverse 	A. Signature Agent X MALUND DAdressee
n the reverse to you.) ě <		Received
r on the from it space permits.	/ addn	ALCON N.	D. Is delivery address diffejent from item 1? □ Yes If YES, enter delivery address below: □ No
. Blain Crezee . 1 Glade Rd		Harold McFarling 48 18 6410 Putter Place 2010	
rmington, NM 87401	3. Service Type 这么Centified Mail LExpress Mail □ Revistered II Return Receint for Merchandise	Security NWN 8/402	rvice Type Certified Mail
	□ Insured Mail □ C.O.D. 4. Restricted Deliveny? (Extra Fee) □ Yes		4. Restricted Delivery? (Extra Fee)
vticle Number Transfer from service label	0000 0702 T043	2. Article Number (Transfer from service label) 7009 0	960 0000 0185 1512
-orm 3811, February 2004 Domestic Return Receipt	n Receipt 102595-02-M-1540	PS Form 3811, February 2004 Domestic Return	1 Receipt

÷

ENDER COMPLETE THIS SECTION	THIS SECTION ON DELIVERY	ENDER: COMPLE	COMPLETETHIS SECTION ON DELIVERY
Complete items 1, 2, and 3. Also complete item 4 if Restricted Delivery is desired. Print your name and address on the reverse	A. Signature X MUNDMQ2 Braddressee	 Complete items 1, 2, and 3. Also complete item 4 if Restricted Delivery is desired. Print your name and address on the reverse 	A. Signature
so that we can return the card to you. Attach this card to the back of the mailpiece, or on the front if space permits.	B. Received by (Printed Name) C. Date of Delivery	so that we can return the card to you. Attach this card to the back of the mailpiece, or on the front if space permits.	Date
. Article Addressed to:	D. Is delivery address different from item 1? ☐ Yes If YES, enter delivery address below: ☐ No	1. Article Addressed to:	D. Is delivery address officient from hem 1? D Yes If YES, enter delivery address below:
EPN6 1. 1. Reilly AVC		NM State of Adjutant General 1100 St. Francis Dr Montoya BLDG Santa Ea NM 87503	(AUG 17 2010
armington NM 87401	3. Service Type 3. Service Type Certified Mail □ Express Mail □ Registered □ Insured Mail □ C.O.D.		Service Type Certified Mail Registered Insured Mail
	4. Restricted Delivery? (Extra Fee)		4. Restricted Delivery?
200	0185 0423	702	1 01.85 1.147
2S Form 3811, February 2004 Domestic Return Receipt	um Receipt	PS Form 3811, February 2004 Domestic Return Receipt	Irn Receipt 102595-02-M-16
SENDER: COMPLETE THIS SECTION	COMPLETE THIS SECTION ON DELIVERY	SENDER: COMPLETE THIS SECTION	completed this section on DELIVERY.
complete	······································	Complete items 1: 2 and 3. Also complete	A. Slandature
ttem 4 if Restricted Delivery is desired.	X LINNO MINU COMPACING	i, c, and o. Aso ed Delivery is de and address on t	
 so that we can return the card to you. Attach this card to the back of the mailpiece, or on the front if space permits. 	B. Accelerated BL (Printed Naples) C., 1946 of Dellyery	so that we can return the card to you. Attach this card to the back of the mailpiece, or on the front if space permits.	B. Received by (Printed Name) C. Date of Delive
. Article Addressed to:	D. Is delivery address different from them for the Page If YES, enter delivery address below.	1. Article Addressed to:	DIs delivery address different from item 12 des
Jesus Mendoza 500 Glade Place		keitn barbeau 6020 San Marcos Farmington, NM 87402	40 SdS3
Farmington, NM 87401	3. Service Type A Centified Mail Express Mail Registered Return Receipt for Merchandise		Expre
	<u>ک</u>		4. Restricted Delivery? (Extra Fee)
Article Number Article Number (fransfer from service (abel)	0 0000 0792 7357	2. Article Number (Transfer from service label) 7009 0	0960 0000 0185 1239
PS Form 3811, February 2004 Domestic Return Receipt	urn Receipt 102595-02-M-1540	PS Form 3811, February 2004 Domestic Rett	un Receipt

3. Also complete surf to you. A adjusture and to you. A difficture addresses A difficture addresses A difficture addresses and to you. B. Reclined by (Primed Yaruh) B. Reclined by (Primed Yaruh) B. Reclined by (Primer Yaruh) mits. D. Is delivery address below. D. No 0 B. Service Type B. Reclined by (Primer Yaruh) D. Service Type 0 B. Reclined by (Primer Jaruh) B. Service Type D. Service Type 0 B. Reclined Mail Express Mail D. Service Type 0 B. Reclined Mail Express Mail D. Service Type 0 B. Reclined Mail Express Mail D. Service Type 0 B. Reclined Mail Express Mail D. Service Type 0 B. Reclined Mail Express Mail D. Service Type 1 P. Reclined Mail Explored Mail D. Service Type 2 B. Reclined Mail Explored Mail D. Service Type 3 Service Type A Signature A Signature 4 Domestic Return Recelly Total Anno C. D. D. 4 Domestic Return Recelly Total Anno C. D. 5 Service Type B. Recellered Mail D. Service Type 6 Service Type C. D.	☐ Agent □ Addressee 2 Pate of Pelivery 1? □ Yes 1. □ Yes 1. □ Yes 1. □ Agent □ Agent 2. □ Agent 2. □ Agent
and to you. B. Received by (Printed Data (Parting) C. Bark of Delivery actines affiremt from item 1? Ves. mits. Delivery actines affiremt from item 1? No. No. No. No. 0044 Delivery actines affiremt from item 1? No. No. No. No. 00944 Delivery actines affiremt from item 1? No. No. No. No. 00944 Deniver actines affiremt from item 1? No. No. No. No. 00944 Service type Replatend All Express Mail No. No. 0194 Deniver actines affiremt from item 1? No. No. No. 0194 Allon complete Allon complete No. No. Nalso complete Nalso complete No. No. No. Nalso complete Nalso complete Nalso complete No. Nalso complete Nalso complete Nalso complete No.	Bar of Delivery as that we can return the card to you. Bar of Delivery Bar of Delivery Contact Name Nam Name Name
0 D. Is delivery address different from item 17 Vest 0044 D. Is delivery address below: No 0044 Service Type Return Recelpt for Marchandle 00944 Service Type Return Recelpt for Marchandle 0094 Service Type Pagestradie 00944 Service Type Pagestradie 00944 Service Type Service Type 0194 Domestic Return Receipt Test Addressee 1 Feesting Address Addressee 1 Also complete Totatin Fee 1 Also complete Service Type 1 Also complete Addressee 1 Also complete Service Addressee 1 Also complete Also complete 1 Also complete Also complete 1 Also complete	17 Tes 1. Article Addressed to: D. Is delivery addressed the importance of the
00444 3. Service Type 00944 3. Service Type 00944 3. Service Type 7.007 0.9. Service Type 8. Service Type 0.9. Service Type 9. Service Type 0.9. Service Type 17. TYS, enter delivery address different from frem 17 0.9. Service Type 17. TYS, enter delivery address different from frem 17 0.9. Service Type 18. Service Type 0.9. Service Type 0.9. Service Type 19. Service Type 0.9. Service Type 0.9. Service Type 19. Service Type 0.9. Service Type 0.9. Service Type 10.0101 0.10. Service Top 0.9. Service Type </td <td>Colter & Stacie Hamblin & 18 708 W Boyd Dr Farmington, NM 87401 Farmington, NM 87401 Earmington, NM 87401 Africie Number Article Number Artic</td>	Colter & Stacie Hamblin & 18 708 W Boyd Dr Farmington, NM 87401 Farmington, NM 87401 Earmington, NM 87401 Africie Number Article Number Artic
30944 3. Service Type 3. Service Type 3. Service Type 7007 0.1 3. Service Type 0.000 7007 0.1 0.1 0.000 7007 0.1 0.000 0.0 7007 0.1 0.1 0.0 7007 0.1 0.0 0.0 7007 0.1 0.1 0.0 7007 0.1 0.1 0.0 7007 0.1 0.1 0.0 7007 0.1 0.1 0.0 7007 0.1 0.1 0.0 8 0.1 0.1 0.0 9 0.1 0.0 0.0 10 0.0 0.0 0.0 11 0.0 0.0 0.0 12 0.0 0.0 0.0 13 0.0 0.0 0.0 10 0.0 0.0 0.0 11 0.0 0.0 0.0 13 0.0 0.0 0.0 14 0.0 0.0 0.0 15 0.0 0.0 0.0 16 0.0 0.0 0.0 10.0 0.0 0.0 0.0 <td>Farmington, NM 87401 Cartified Mail Registered Mail Registered Mail Resistered Mail Registered Mail Resistered Mail Resistered Mail Resistered Delivery E Resistered Delivery E PS Form 3811, February 2004 Domestic Return Receipt PS Form 3811, February 2004 Domestic Return Receipt Recomplete Items 1, 2, and 3. Also complete A Signature Reconcered Delivery is desired. Signature Reprint your name and address on the reverse B Print your name and address on the reverse so that we can return the card to you. B Print your</td>	Farmington, NM 87401 Cartified Mail Registered Mail Registered Mail Resistered Mail Registered Mail Resistered Mail Resistered Mail Resistered Delivery E Resistered Delivery E PS Form 3811, February 2004 Domestic Return Receipt PS Form 3811, February 2004 Domestic Return Receipt Recomplete Items 1, 2, and 3. Also complete A Signature Reconcered Delivery is desired. Signature Reprint your name and address on the reverse B Print your name and address on the reverse so that we can return the card to you. B Print your
4 Domestic Return Floce 1. Freshrided Deliveryr (Extra Flee) 1. Nes 70017 0146 01000 0145 1.1.7.8 2 2 2 2 2 2 2 2 2 2 2 2 2 2 2 2 2 2 2 2 2 2 2 2 2 2 2 2 2 2 2 2 2 2 2 2 2 2 2 2 2 2 2 2 2 2 3 3 2 3 3 2 3 3 2 3 3 2 3 3 3 3 4 3 3 4 3 3 4 3 3 4 3 3 4 3 4 3 3 4 3 4 2 1 4 2 5 1 4 <td< td=""><td>2. Article Number 7004 04. Restricted Delivery (Extra Free) 04. 2. Article Number 7004 04. 04. 2. Article Number 7004 04. 04. 2. Article Number 7004 04. 04. PS Form 3811, February 2004 Domestic Return Receipt 10.00 04. PS Form 3811, February 2004 Domestic Return Receipt 10.2595.02 PS Form 3811, February 2004 Domestic Return Receipt 10.2595.02 PS Form 3811, February 2004 Domestic Return Receipt 10.2595.02 PS Form 3811, February 2004 Domestic Return Receipt 10.2595.02 PS Complete Items 1, 2, and 3. Also complete Association Return Receipt 10.2595.02 B Finit your name and address on the reverse Association Receipt Association Receipt 20.240 So that we can return the card to you. B Received by (Printed Name) C. Date of the context of the card to you. Complete the card to you. Complete the card to you.</td></td<>	2. Article Number 7004 04. Restricted Delivery (Extra Free) 04. 2. Article Number 7004 04. 04. 2. Article Number 7004 04. 04. 2. Article Number 7004 04. 04. PS Form 3811, February 2004 Domestic Return Receipt 10.00 04. PS Form 3811, February 2004 Domestic Return Receipt 10.2595.02 PS Form 3811, February 2004 Domestic Return Receipt 10.2595.02 PS Form 3811, February 2004 Domestic Return Receipt 10.2595.02 PS Form 3811, February 2004 Domestic Return Receipt 10.2595.02 PS Complete Items 1, 2, and 3. Also complete Association Return Receipt 10.2595.02 B Finit your name and address on the reverse Association Receipt Association Receipt 20.240 So that we can return the card to you. B Received by (Printed Name) C. Date of the context of the card to you. Complete the card to you. Complete the card to you.
7007 07007 07007 07007 07007 070555,02-M-1540 2 SECTION SECTION Section 102555,02-M-1540 PS SECTION State complete 10 102555,02-M-1540 PS Section Also complete Also complete Also complete Also complete N is desired. State complete Also complete Also complete Also complete N is desired. Also complete Also complete Also complete Also complete N is desired. Also complete Also complete Also complete Also complete N is desired. Also complete Also complete Also complete Also complete N is desired. D. is detivery address different from fitem 1? D vas Also complete N is detivery address different from fitem 1? D vas Also complete Also complete N is detivery address different from fitem 1? D vas Also complete Also complete N is detivery address different from fitem 1? D vas Also complete Also complete N is detivery address different from fitem 1? D vas Also complete Also complete N is detivery address different from fitem 1? Also complete Also complete Also complete <t< td=""><td>2. Article Number 7□□□□□□□□□□□□□□□□□□□□□□□□□□□□□□□□□□□□</td></t<>	2. Article Number 7□□□□□□□□□□□□□□□□□□□□□□□□□□□□□□□□□□□□
44 Domestic Return Receipt 102355-02-M1 540 PS SECTION Section On DELIVERY Section On	102355.02-M-1540 PS Form 3811, February 2004 Domestic Return Receipt 102555.02 M SENDER, COMPLETE THIS SECTION ON DELIVERY COMPLETE THIS SECTION ON DELIVERY M SENDER, COMPLETE THIS SECTION Complete THIS SECTION ON DELIVERY Agent E Complete items 1, 2, and 3. Also complete Agent Agent Print your name and address on the reverse Agent Date of Delivery so that we cain return the card to you. E. Received by (Printed Name)
SECTION Conflicter fills Section ONDERVERY Also complete vis desired. Also complete vis desired. Vis desired. A. Signature se on the reverse and to you. R. Received by (Printed Name) C. Date of Delivery and to you. R. Received by (Printed Name) C. Date of Delivery and to you. R. Received by (Printed Name) C. Date of Delivery and to you. R. Received by (Printed Name) C. Date of Delivery and the mailplece, mits. District of Delivery Date of Delivery and the mailplece, mits. Also complete Date of Delivery and the mailplece, mits.	Right Standing Complete items 1, 2, and 3. Also complete Complete Tris Standing Agent E Complete items 1, 2, and 3. Also complete A Signature Agent E Complete items 1, 2, and 3. Also complete A Signature Addressee P Print your name and address on the reverse A Signature Date of Delivery So that we can return the card to you. E. Received by (Phinted Name)
SECTION Contract file section on DetWeth Section on DetWeth 1. Also complete / is desired. A Signature / is desired. A Signature / a Signature A Signature / A Signature / is desired. A Signature C. Date of Delivery / A Mathice A Signature is desired. A Signature C. Date of Delivery is desired. A Signature C. Date of Delivery is desired. A Addressese A Addressese and to you. A Address different from item 1? Yes if YES, enter delivery address different from item 1? No if YES, enter delivery address different from item 1? No if YES, enter delivery address different from item 1? No if YES, enter delivery address different from item 1? No if YES, enter delivery address different from item 1? No if YES, enter delivery address different from item 1? No if YES, enter delivery different from item 1? No if YES, enter delivery different from item 1? No if YES, enter delivery different from item 1? No if YES, enter delivery different from item 1? No if YES, enter delivery different from item 1? No if YES, enter delivery different from item 1? No if YES, if YES No if YES No </th <th>Agent E Complete items 1, 2, and 3. Also complete item 4 if Restricted Delivery is desired. Algenture and Addressee Algenture and address on the reverse bate of Delivery Algenture and address on the reverse and and a dot o you. Algenture and address on the reverse and address on the reverse Algenture and address on the reverse and address on the reverse Algenture and address on the reverse and address on the reverse Algenture and address on the reverse and address on the reverse Algenture and address on the reverse and address on the reverse Algenture and address on the reverse and address on the reverse Algenture and address on the reverse Algenture address on the reverse</th>	Agent E Complete items 1, 2, and 3. Also complete item 4 if Restricted Delivery is desired. Algenture and Addressee Algenture and address on the reverse bate of Delivery Algenture and address on the reverse and and a dot o you. Algenture and address on the reverse and address on the reverse Algenture and address on the reverse and address on the reverse Algenture and address on the reverse and address on the reverse Algenture and address on the reverse and address on the reverse Algenture and address on the reverse and address on the reverse Algenture and address on the reverse and address on the reverse Algenture and address on the reverse Algenture address on the reverse
amis 1, 2, and 3. Also complete tricted Delivery is desired. A. Signature an return the card to you. A. Signature an return the card to you. A. Signature Addresses an return the card to you. B. Received by (<i>Printed Name</i>) C. Date of Delivery and to the back of the mailplece, mit if space permits. C. Date of Delivery and to the back of the mailplece, mit if space permits. and to the back of the mailplece, in if space permits. D. Is delivery address different from item 17 D'tes if YES, enter delivery address different from item 17 D'tes if YES, enter delivery address different from item 17 D'tes if YES, enter delivery address different from item 17 D'tes if YES, enter delivery address different from item 17 D'tes if YES, enter delivery address different from item 17 D'tes if YES, enter delivery address different from item 17 D'tes if YES, enter delivery address different from item 17 D'tes if YES, enter delivery address different from item 17 D'tes if YES, enter delivery address different from item 17 D'tes if YES, enter delivery address different from item 17 D'tes if YES if Dr Differend MIG D'tes if YES, enter delivery address different from item 17 D'tes if YES D'tes if YES D'tes if YES D'tes if Dr Differend Restricted Delivery/IEATE D'tes D'tes D'tes D'tes if Dr Differend Differend Differend D'te	□ Agent Complete items 1, 2, and 3. Also complete Signature item 4 if Restricted Delivery is desired. Date of Delivery is of that we can return the card to you.
ard to you. k of the mailplece, mits. B. Received by (<i>Printed Name</i>) C. Date of Delivery mits. D. Is delivery address different from item 17 D. Service Type Contribution and Expressing from the contribution of the mail D. Service Type D. Service Type Contribution and D. Service Type D. Se	Date of Delivery so that we can return the card to you.
D. Is delivery address different from item 1? Yes If YES, enter delivery address different from item 1? No If YES, enter delivery address different from item 1? No If YES, enter delivery address different from item 1? No If YES, enter delivery address different from item 1? No If YES, enter delivery address different from item 1? No If YES, enter delivery address different from item 1? No If Service Type IS If Certified Mail Express Night Insured Mail C.O.D. Insured Mail D.O.D. Insured Delivery (Extra Fee) Type 7007 D14 7007 D14 2 174 2 174	Attach this card to the
All6 Add All このの All6 Add All このの Add Add Add Add Add Add Add Add Add A	7 Tres II. Article Addressed to: II. Article Addressed to: II. VES, enter delivery address balon. M D
3. Service Type 3. Service Type 2. Service Type 9. Certified Mail Express Might 10. Contrained Mail Express Might 11. Registered 1. Registered 11. Insured Mail 0.0.0.0. 11. Restricted Delivery? 1. Yes 2019 114. 21 114. 22 114.2 23 105.0 24 Domestic Return Receipt	NN 874
L Insured Mail L C.O.D. 4. Restricted Delivery? (Extra Fee) T Yes 2. Article Numbe <i>(Transfer from February 2004</i>) Domestic Return Receipt	Farmington, NM 87401 3. Service Type Contrined Mail
r service label) フロロサロロロロロロロロロロロロロロロロロロロロロロロロロロロロロロロロロロ	Tristing Mail
, February 2004 Domestic Return Receipt 102595-02-M-1540 PS Form 3811	
	PS Fôrm 3811

SENDER: COMPLETE THIS SECTION	COMPLETE THIS SECTION ON DELIVERY	SENDER: COMPLETE THIS SECTION	COMPLETE THIS SECTION ON DELIVERY
Complete items 1, 2, and 3. Also complete item 4 if Restricted Delivery is desired.	A. Signature	Complete items 1, 2, item 4 if Restricted D	A. Signature X AM, July A. And Agent.
 Print your name and address on the reverse so that we can return the card to you. Attach this card to the back of the mailpiece, or on the front if space permits. 		Addressee Print your name and address on the reverse of Delivery Attach this card to the back of the mailpiece, or on the front if space permits.	NI 4.00
I. Article Addressed to:	D. Is delivery address differentizibiliterim 2 Ver	1. Article Addressed to:	D. Is delivery address differentiffthy hytem 1? D. Yes If YES, enter delivery address below.
Francis & Jeannette McGough 1401 St. James Place Farmington, NM 87401	NM 8740 4 12 10 19 89	Michael Gosnell 649 W Douglas St Farmington, NM 87401	12 1 1 1 1 1 1 1 1 1 1 1 1 1 1 1 1 1 1
	3. Service Type 3. Service Type D. Certified Mail Express Mail D Registered M Return Receipt for Merchandise D Insured Mail C.O.D. 4. Restricted Delivery? (Extra Fee) □ Yes	······································	3. Service Type 3. Service Type R Centified Mail Express Mail E Registered R Return Receipt for Merchandit Insured Mail C.O.D. 4. Restricted Delivery? (Extra Fee) T Yes
72	0 01.85 Tuzu	2. Article Number (Transfer from service (abel)	10 01.85 1.284
S Form 3811, February 2004 Domestic Return Heterin		02595-02-M-1540 PS Form 3811, February 2004 Domestic Return Receipt	urn Receipt
DER: COMPLETE THIS SECTION		SENDER. COMPLETE THIS SECTION	COMPLETE THIS SECTION ON DELIVERY
	tby (Printed Name) C. Date	 Complete items 1, 2, and 3. Also complete item 4 if Restricted Delivery is desired. Print your name and address on the reverse so that we can return the card to you. Attach this card to the back of the malipiece, or on the front if space bermits. 	A Signature Korpe Old Agent X Roge A A//C A Address Received by Synthed Name) C. Date of Delive
. Article Addressed to:	D. Is delivery address different from Item 1? ビママ If YES, enter delivery address below: パム-No ぜんん し デル		If YES belivery address different from frem 1? D. Yes
	C HAWA WW	602 Circle Dr. Farmington , NM 87401	
Chama, NM 87520	3. Service Type Certified Mail Express Mail Registered Return Receipt for Merchandise Insured Mail D C.0.D.	esipure	3. Service Type A Certified Mail D Express Mail D Registered D Insured Mail D Insu
	4. Restricted Delivery? (Extra Fee)		4. Restricted Delivery? (Extra Fee)
. Article Number (Transfer from service label)	0000 0185 Juuu	2. Article Number (Transfer from service (abel) 7009 05	960 0000 0185 1475
S. Form 3811, February 2004 Domestic Return Receipt	urn Receipț	M-1540 PS Form 3811, February 2004 Domestic Return	um Receipt

ENDER: COMPLETEITUS SCOTION	COMPLETE THIS SECTION ON DE INGER	SENDER: COMPLETE THIS SECTION	COMPLETE THIS SECTION ON DELIVERY
į,		🖥 📼 Complete items 1, 2, and 3. Also complete	A. Signature
Complete items 1, 2, and 3. Also complete item 4 if Restricted Delivery is desired	A. Signature	item 4 if Restricted Delivery is desired.	X GY Con Agent
Print your name and address on the reverse			B. Received by (Printed Name) G. Date of Deliver
so that we can return the card to you. I Attach this card to the back of the mailpiece,	B. Beceived by (Printed Name) C. Bate of Delivery	Attach this card to the back of the mailpiece, or on the front if space permits.	F. HAWKENSAN
Article Addressed to:	D. Is delivery address different from item 1? TD Yes. If YES, enter delivery address below: D-No	1. Article Addressed to:	D. is delivery address dimeterin from item 1? La res If YES, enter delivery address below: A No
Wavne Dale		Farm Credit Bank of Wichita	
15		245 N Waco St	
Durango, CO 81301	3. Service Type M Cartified Mail T Eveness Mail	Wichita, KS 67202	rvice Type Certified Mail
			L Registered
	ery (F		4. Restricted Delivery? (Extra Fee)
Article Number	0960 0000 0185 1406	2. Article Number (Itransfer from service label)	
S Form 3811, February 2004 Domestic Return Receipt	im Receipt 1	PS Form 3811, February 2004 Domestic Return Receipt	urn Receipt
		「「「「「」」「「」」「」」」「「」」」」」「「」」」」」」」」」」「「」」」」	
ENDER: COMPLETE THIS SECTION	COMPLETE THIS SECTION ON DELIVERY	SENDER: COMPLETE THIS SECTION	COMPLETE THIS SECTION ON DELIVERY
Complete iteme 1-9 and 3-Alex complete	A. Sidnature		
Print your name and address on the reverse		 Complete items 1, 2, and 3. Also complete item 4 if Restricted Delivery is desired. Print vour name and address on the reverse 	A. Signature
sy that we can return the card to you. Aftach this card to the back of the mailplece, for on the front if space bermits.	B. Received by (Printed Name) C. Date of Delivery	 so that we can return the card to you. Attach this card to the back of the mailpiece, 	B. Received by (Printed Name) C. Date of Deliver
	S	or on the front if space permits.	D. Is delivery address differentificity and 12 D vs.
B & M Investments C/O Buby James			
	1340° 000	Fredalestaugins	AUG 1 3 2010
Farmington, NM 87401		aztec, NM 87410 🖓 👘	
	Certified Mail		3. Service Type A Centified MailExpress Mall D Registered,E Returp-Receipt for Merchandis
	e7		Insured Waik C.C.D. Restricted Deliverory (Extra Fee)
Article Number 7009 0960	60 0000 0185 1338	2. Article Number	חחחה הואבר ומשור
S Form 3811 Féhruary 2004 Domestic Return Receipt	rrn Receipt 102595-02-M-1540	(Transfer from service label)	
		PS Form 3811, February 2004 Domestic Ret	Return Receipt

ł

14.44

		SENDER: COMPLETE THIS SECTION.	COMPLETE THIS SECTION ON DELIVERY
Complete items 1, 2, and 3. Also complete	A Service A CLARAD CLARAD	tem 4 if Restricted Delivery is desired.	(
Print your name and address on the reverse	X-DAMA J-ER WU DAdressee	Print your name and address on the reverse	AL WENNERG
so that we can return the card to you. Attach this card to the back of the mailpiece,	B. Received by (<i>Printed Name</i>) C. Date of Delivery		Enhiber of Printed Name) C. Day of Deliv.
or on the front it space permits.	D _X is delivery address different from item 1?	1. Article Addressed to:	÷:
1. Article Addressed to:	(On if YES, enteropelivery, address, below:		IT TES, enter delivery address below:
Juraj Lucas-Klepac		BPOE (Elks)	· · ·
PO Box 1289	AUG 1.9 ZUIU ETT	801 Municipal Drive	5
Flora Vista, NM 87415	3. Service Type	Farmington , NM 87401	3. Service Type
		dise	
	- Se		ery? (E
2. Article Number (Transfer from service label) 7009 0	0960 0000 0165 1499	2. Article Number (Transfer from service label) 7009 0960	0000 01,85 0539
-S Form 3811, February 2004 Domestic Return Receipt		-tisto PS Form 3811, February 2004 Domestic Return Receipt	ürn Receipt 102595-02-M-1.
ENDER: COMPLETE THIS SECTION	COMPLETE THIS SECTION ON DELIVERY	L SENDER COMPLETE THIS SECTION	COMPLETE THIS SECTION ON DELIVERY
	A Slanature		
Prime the restricted Deliveny is desired.	XX, Detul 15 Alan		A Signature
so that we can return the card to you.	B. Received by/ Printed Name)	by so that we can r	Received by (Printed Name) C, D
or on the front if space permits.	A. LETIELO M. M. MIL	or on the front if space permits.	mmy CARINGON
Article Addressed to:	- 0	1: Article Addressed to:	D. Is delivery address different from them 1? D Yes If YES, enter delivery address balow, > D No
Roberta De Field		Tammy Garlington	<u> </u>
156 Road 3950		PO Box 5525	NM B 23 121 U
Farmington, NNI 6/401	·	Farmington, NM 87499	
	¥। =		3. Service Type 64 Contribution of the Contrib
	L Insured Mail LI C.O.D. 4. Restricted Delivery? (Extra Fee) □ Yes		l
Atticle Number Transfer from Sindia Jahon	1 0000 0185 1048		
		- (Transfer from service label)	תרק בסקה החחח
S Form 38 I.I., February 2004 Domestic Heruiri Hecelpric	in receipt	PS Form 3811, February 2004 Domestic Return	rn Receipt 102595-02-M-15
	ورا این که در این که در در این از این از این از در در این از این از این از در در این از این این در در در می در در این از این از این از این از این از در در در این از این از این از این از این از این این از این در در در می در در در این از این ای		

ENDER: COMPLETE THIS SECTION	COMPLETE THIS SECTION ON DELIVERY	SENDER: COMPLETE THIS SECTION	COMPLETE THIS SECTION ON DELIVERY
Complete items 1, 2, and 3. Also complete item 4 if Restricted Delivery is desired. Print vour name and address on the reverse		Complete items 1, 2, and 3. Also complete item 4 if Restricted Delivery is desired.	A. Signature
so that we can return the card to you. Attach this card to the back of the mailpiece, or on the front if space permits.	- 4, XI	 Print your name and address on the reverse so that we can return the card to you. Attach this card to the back of the mailpiece, or on the front if source normits 	B. Geeived by (Printed Name) C. Date of Deliver
Article Addressed to:	□ D. Is delivery address different from item 1? □ Yes If YES, enter delivery address below: □ No	1. Article Addressed to:	D. Is delivery address different from item 1?
Nancy J Jenkins Trust 707 W Gladden Dr		Sharon Simons 210 W 38th Street	
Farmington, NM 87401	3. Service Type 3. Service Type 4. Express Mail 1. Registered 1. Registered 1. Receipt for Merchandise 1. Instruct Mail 1.0.0	Farmington, NM 87401	
	- ≥		Lu Insured Mail Lu C.O.D. 4. Restricted Delivery? (Extra Fee) Dres
Article Number (Transfer from service label) 7009 0960	E2PO 242 0000 0	2. Article Number (Transfer from service label) 7009 0960	
3 Form 3811, February 2004 Domestic Return Receipt	turn Receipt	PS Förm 3811, February 2004 Domestic Return Receipt	um Receipt , , , , , , , , , , , , , , , , , , ,
ENDER: COMPLETE THIS SECTION.	COMPLETE THIS SECTION ON DELIVERY	SENDER: COMPLETE THIS SECTION	COMPLETE THIS SECTION ON DELIVERY
Complete items 1, 2, and 3. Also complete item 4 if Restricted Delivery is desired. Print your name and address on the reverse so that we can return the card to you. Attach this card to the back of the mailplece, or on the front if snace nermits.	A. Signature X MMAC AAA _ Addressee B. Received by (Printed Name) C. Date of Delivery	 Complete items 1, 2, and 3. Also complete item 4 if Restricted Delivery is desired. Print your name and address on the reverse so that we can return the card to you. Attach this card to the back of the mailpiece, 	A. Signature A. Signature A. A. TUMMAN, MARL DAgent B. Flecelved by Aninted Name) C. Date of Deliver V. N. M. V. J. P. H. V. C. R. S 12-10
Article Addressed to:	D. Is delivery address different from item 1? D Yes If YES, enter delivery address below: D No	1. Article Addressed to:	D. Is delivery address different from item 1? □ Yes If YES, enter delivery address below: □ No
Mitchell & Theresa Thomas 1402 1/2 Mossey Cup Dr		Bonnie Frazer Trust 900 Schofeild Lane	
	3. Service Type	Farmington, NM 87401	
	Certified Mail Express Mail Express Mail Express Mail Expression A Receipt for Merchandise of Disured Mail D. C.O.D.		Certified Mail Croppess Mail Registered X Return Receipt for Merchandis
	4. Restricted Delivery? (Extra Fee)		4. Restricted Delivery? (Extra Fee)
Article Number (Transfer from service label) 7009 0960	0 0000 01.65 0980	2. Article Number (fransfer from service label) 7009 0160	0000 0145 0850
S Form 3811, February 2004 Domestic Return Receipt	um Receipt 102595-02:M-1540	PS Form 3811, February 2004 Domestic Return Receipt	um Receipt

1

; .

· · · · · · · · · · · · · · · · · · ·			
ENDER: COMPLETE THIS SECTION	COMPLETE THIS SECTION ON DELIVERY	SENDER: COMPLETE THIS SECTION	COMPLETE THIS SECTION ON DELIVERY
Complete items 1, 2, and 3. Also complete item 4 if Restricted Delivery is desired. Print your name and address on the reverse	X Well Head addresses	 Complete items 1, 2, and 3. Also complete item 4 if Restricted Delivery is desired. Print your name and address on the reverse 	A. Signature / Agent Xy / M. Adress
		so that we can return the card to you. Attach this card to the back of the mailplece, or on the front if space permits.	B. Received by Printed Name) Epide of Delive
Article Addressed to:	D. Is delivery address different from item 1? □ Yes If YES, enter delivery address below: □ No	1. Article Addressed to:	D. Is delivery address different from item 1? □ Yes If YES, enter delivery address below: □ No
Kaime Revocable Trust 5007 Mead Lane Farmington NM 87404		Norman Waddoups 1316 St. James Place Farmington, NM 87401	
	3. Service Type 3. Service Type ☐ Registered Mail ☐ Express Mall ☐ Registered Mail ☐ C.O.D. 1. Insured Mail ☐ C.O.D.		3. Service Type A Certified Mail Express Mail Registered X Return Receipt for Merchandis Insured Mail C.O.D. A Restricted Dailveor/ (Extra Fee) Dailveor/ (Extra F
Article Number (fransfer from service label) 7009 0960	0000 0185 1369	2. Article Number (Trainsfer from service label) 7009 0960	
S Form 3811, February 2004 Domestic Return Receipt	m Receipt	PS Form 3811, February 2004 Domestic Return Receipt	In Receipt
ENDER: COMPLETE THIS SECTION	COMPLETE THIS SECTION ON DELIVERY	SENDER: COMPLETE THIS SECTION	COMPLETE THIS SECTION ON DELIVERY
 Complete items 1, 2, and 3. Also complete item 4 if Restricted Delivery is desired. Print your name and address on the reverse 	A Signature Agent	 Complete items 1, 2, and 3. Also complete item 4 if Restricted Delivery is desired. Drint voi nr promotion and address on the reverse 	A Signature A Bent
so that we can return the card to you. Attach this card to the back of the malipiece, or on the front if space permits.	U V		
Article Addressed to:	D. Is delivery address different from them 1? □ Yes If YES, enter delivery address below: □ No	1 Article Addressed to:	D. Is delivery address different from item 1? ☐ Yes If YES, enter delivery address below: ☐ No
Jay Steigelman 1700 San Juan BLVD Farmineton NM 87401		Child Haven Inc 807 West Apache	
	3. Service Type Certified Mail □ Express Mail □ Registered	Farmington, NIM 8/401	3. Service Type ★ Certified Mail □ Express Mail □ Registered ★ Return Receipt for Merchandis
	ery?		4. Restricted Delivery? (Extra Fee)
Article Number (Transfer from service label) 7009 05	0960 0000 0185 1444	2. Article Number (Transfer from service label) 7009 0960	1 0000 01.85 1383
S Form 3811, February 2004 Domestic Return Receipt	ım Receipt	PS Form 3811, February 2004 Domestic Return	irn Réceipt. 102595-02-M-15

•

•

	COMPLETE-THIS SECTION ON DELIVERY	SENDER: COMPLETE THIS SECTION	COMPLETE THIS SECTION ON DELIVERY
Complete items 1, 2, and 3. Also complete item 4 if Restricted Delivery is desired.	A Signature - Agent		
Attach this card to the back of the maliplece, or on the front if space permits.	B. Received by (Printed Name) C. Datk of Pellvery	 Print your name and address on the reverse so that we can return the card to you. Attach this card to the back of the mailpiece, 	B. Received by (Printed Name) C. Date of Delive
Article Addressed to: Nexstar J, LLC 4300 Main	 D. Is delivery address different from item 1? □ Yes If YES, enter delivery address below: □ No 	1. Article Addressed to: Billy Lock 1.10 E. La Plata	D. Is delivery address different from item 17 □ √es If YES, enter delivery address below: □ No
Farmington, MM 8/402	3. Service Type X Certified Mall	Farmington, NM 87401	
	Design of the second		III
2. Article Number (Transfer from service tabel) 7009 0160	TEDT 59T0 0000	2. Article Number (Transfer from service label) 7009 0940	i li L
S Form 3811, February 2004 Domestic Return Receipt	urn Receipt 102595-02-M-1540	PS Form 3811, February 2004]]]]]
1 Sec 10 10 10 10 10 10 10 10 10 10 10 10 10 10 10 10 10.			
	COMPLETE THIS SECTION ON DELIVERY	SENDER: COMPLETE THIS SECTION	COMPLETE THIS SECTION ON DELIVERY
 Complete items 1, 2, and 3. Also complete item 4 if Restricted Delivery is desired. Print your name and address on the reverse 	A. Signature X Apoldon S. W. Mur DAdressee	 Complete Items 1, 2, and 3. Also complete item 4 if Restricted Delivery is desired. Print your name and address on the reverse 	A. Signature X Manual Andres Dedenses
 so that we can return the card to you. Attach this card to the back of the mailpiece, or on the front if space permits. 	Received by (Printed Name) C: Date	so that we can return the card to you. Attach this card to the back of the mailplece, or on the front if space permits.	B Received by (Printed Name) C. Date of Deliv
1. Article Addressed to:	D. Is delivery address different from tem 1? IJ Yes If YES, enter delivery address teleow of No	1. Article Addressed to:	D. Is delivery address different from Item 1? Ves If YES, enter delivery address below:
Hadden S. Wilson PO Box 6793		Michael Rose 509 E. 16th	
Farmington, NM 87499	3. Service Type	Farmington, NM 87401	· 11
	Centified Mail CEXPRES Mail V7 Registered Return Receipt for Merchandise Insured Mail COD		(
	F		4. Restricted Delivery? (Extra Fee)
2. Article Number (Transfer from service label) 7009 0960	1 0000 01.85 1.208	2. Article Number (Transfer from service label) 7009 091-60	0 0000 0185 1413
>S Form 3811, February 2004 Domestic Return Receipt	urn Receipt 102595-02:M-1540	PS Form 3811, February 2004 Domestic Return Receip	iń Receipt 102595-02-M-1

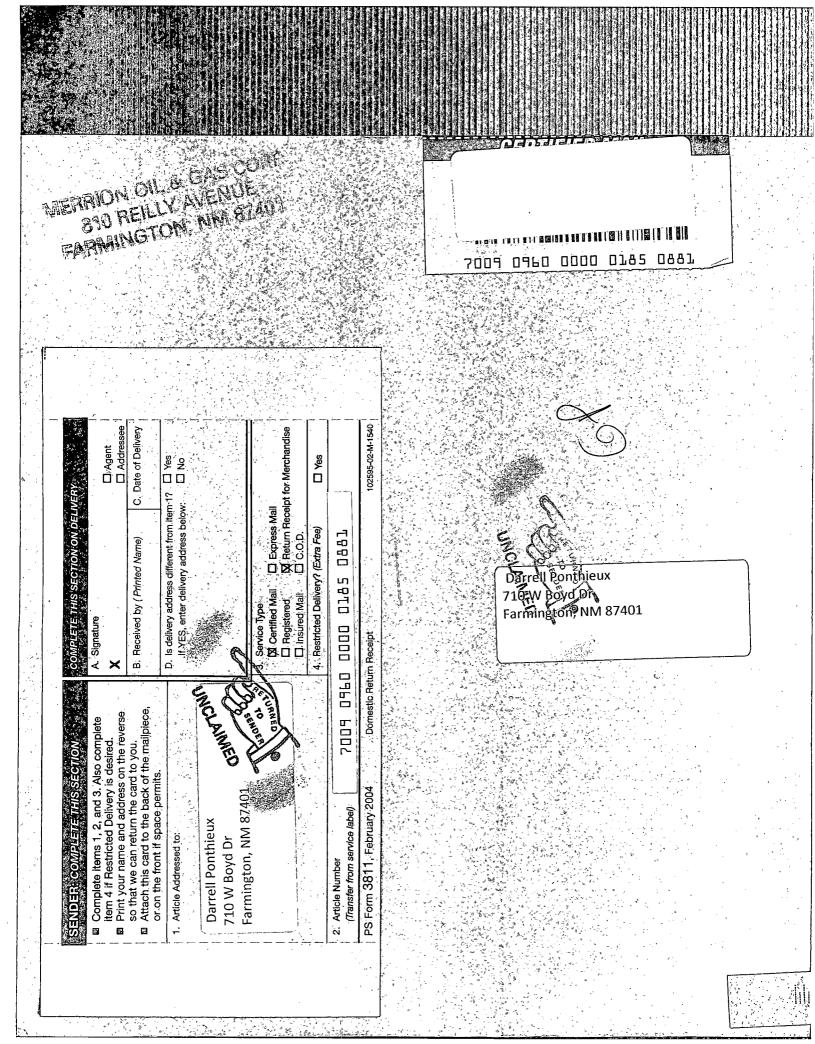
- ----

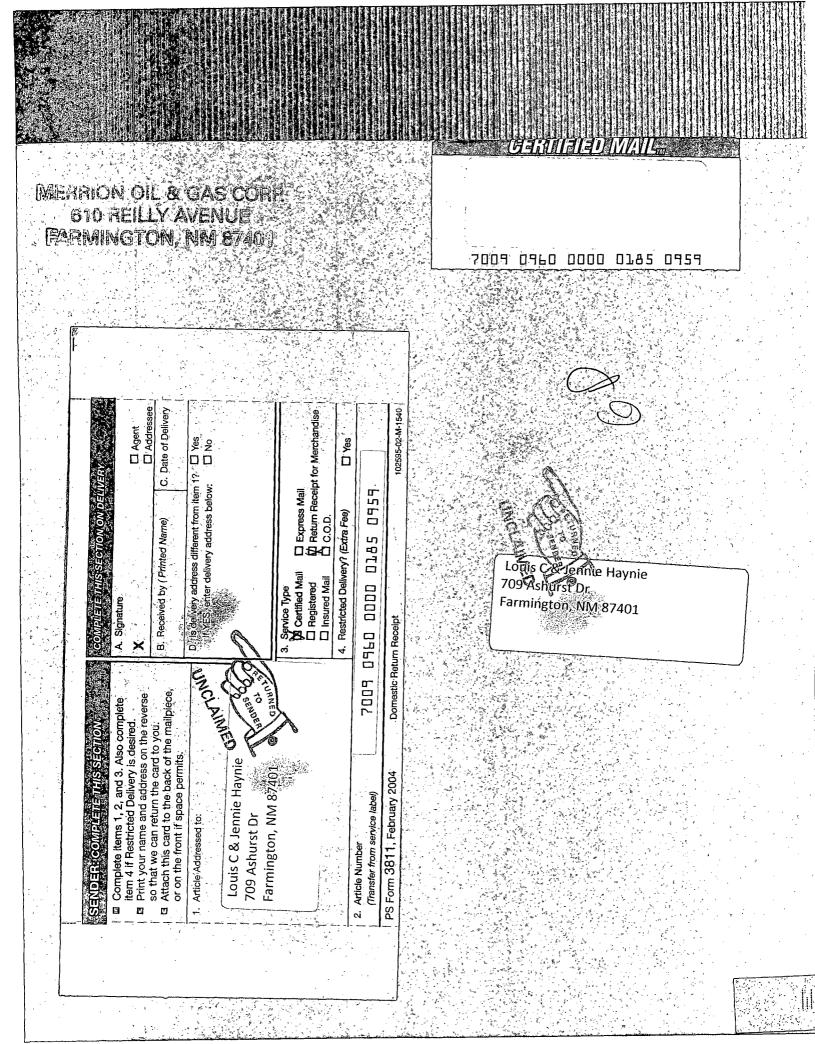
ENDER: COMPLETE THIS SECTION	COMPLETE THIS SECTION ON DELIVERY	SENDER: COMPLETE THIS SECTION	COMPLETE THIS SECTION ON DEELVERY
Complete items 1, 2, and 3. Also complete item 4 if Restricted Delivery is desired.		G	A. Sgnature
A runt your name and address on the reverse so that we can return the card to you. Attach this card to the back of the mailpiece, or on the front if space permits.	B. Received by (Pringted Name) C. Patho of Pelivery NCV(APD) - KANCEHINEN (1) /// -	 Print your name and address on the reverse so that we can return the card to you. Attach this card to the back of the mailpiece, or on the front if space permits. 	B. Acceived by (Printed Nameloc) C. Uthor Deviner
Article Addressed to:	D. Is delivery address different from Item (? C] Yes If YES, enter delivery address below	1. Article Addressed to:	b. Is delivery address different from trem (10 − 10 × 10 ×
CJ LLC 500 W. Barrett		T & B Holdings 5802 Chaparral Circle	Sar
Aeridian , ID 83642		Earmington, NM 87402	11
	`	- - 	ם אַן =
	Lu insured Mail LU C.O.D. 4. Restricted Delivery? (Extra Fee) Tyes		4. Restricted Delivery? (Extra Fee)
Article Number (Transfer from service label)	60 0000 0185 1246	2. Article Number (Transfer from service label) 7009 09	960 0000 0185 1307
S Form 3811, February 2004 Domestic Return Receipt	urn Receipt	PS S	im Receipt
ANDER: COMPLETE THIS SECTION	COMPLETE THIS SECTION ON DELIVERY	SENDER: COMPLETE THIS SECTION	COMPLETE THIS SECTION ON DELIVERY
Complete items 1, 2, and 3. Also complete item 4 if Restricted Delivery is desired. Print your name and address on the reverse	A. Signature	 Complete items 1, 2, and 3. Also complete item 4 if Restricted Delivery is desired. Print your name and address on the reverse 	× 1-90 00 00 00 00000000
so that we can return the card to you. Attach this card to the back of the mailpiece, or on the front if space permits.	B. Redefined by (Printed Marne) C. Date of Delivery	so that we can return the card to you. Attach this card to the back of the mailplece, or on the front if space permits.	B. Beceived by (Printed Name (S) C. Dathor Deliver
Article Addressed to:	D. Is delivery address different from item 1? VES, enter delivery address below:		D' Is delivery address different from terron T Yes, If YES, enter delivery address telebwich T Ne
Sibquad 302 E. Main		James Phillip Collard 901 N Auburn	
Fairmington, NM 87401	3. Service Type Certified Mail Express Mail Registered Effetum Receipt for Merchandise	Farmington, NM 87401	3. Service Type 2. Service Type □ Express Mail □ Express Mail □ Express Mail □ Express Mail □ Express Mail □ Express Mail □ Express Mail
	er V		istricted Delivery? (E
Article Number (Transfer from service (abel)	0000 0185 1185	2. Article Number (Transfer from service label) 7009 0960	0000 01.85 1.21.5
3 Form 3811, February 2004 Domestic Return Receipt	ırn Receipt 102595-02-M-1540	PS Form 3811, February 2004 Domestic Return	rn Receipt 102595-02-M-15-

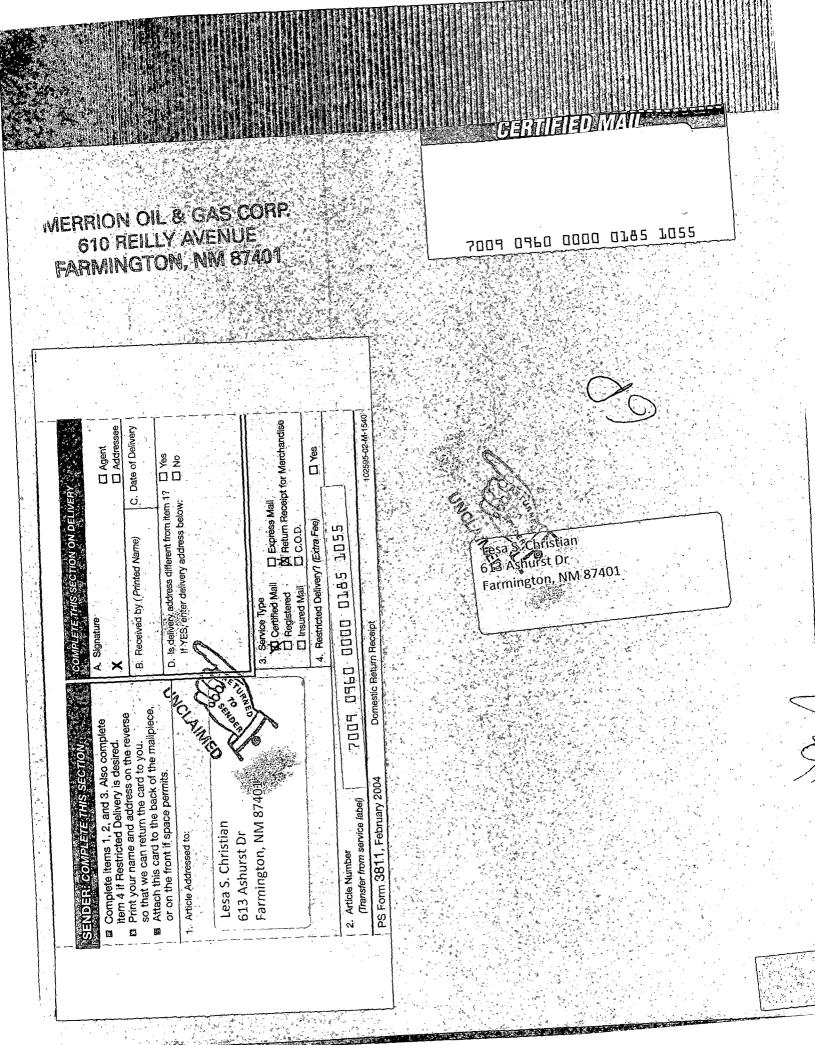
.

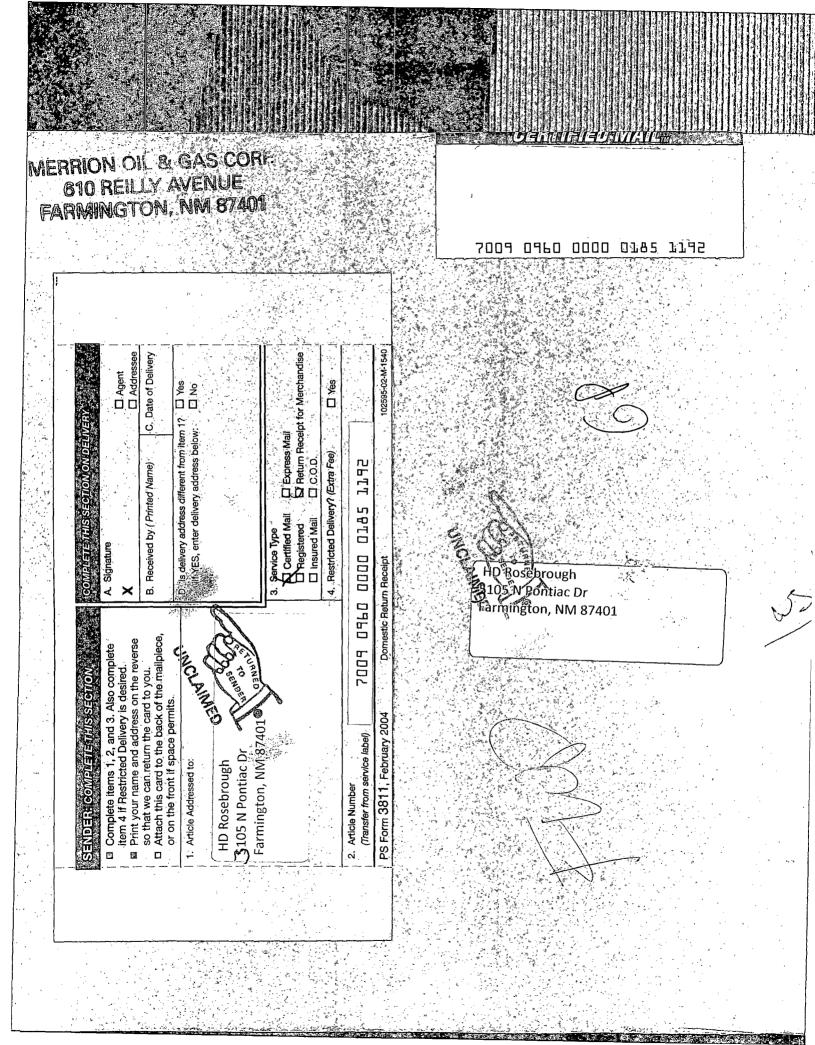
ENDER: COMPLETE THIS SECTION	COMPLETE THIS SECTION ON DELIVERY	SENDER: COMPLETE THIS SECTION	COMPLETE THIS SECTION ON DELIVERY
Complete items 1, 2, and 3. Also complete item 4 if Restricted Delivery is desired. Print your name and address on the reverse so that we can return the card to you. Attach this card to the back of the mailpiece,	Printed P	 Complete items 1, 2, and 3. Also complete item 4 if Restricted Delivery is desired. Print your name and address on the reverse so that we can return the card to you. Attach this card to the back of the mailpiece, 	A. Signature A. Signature X N X N N N M N N N N N N N N N N N N N N N N N N N N N N N N N N N
or on the front if space permits. Article Addressed to:	D. Is delivery address different from them 1? The Yes If YES, enter delivery address below:	or on the front if space permits. 1. Article Addressed to:	D. Is delivery address different from hand? Tes If YES, enter delivery address below.
B & C Development		Martin Thorpe 700 W Douglas	AL AL
Aztec, NM 87410	3. Service Type	Farmington, NM 87401	3. Service Type
	4. Restricted Delivery? (Extra Fee)		4. Restricted Delivery? (Extra Fee)
Article Number 701 Service Tabel)	0460 8000 0185 0546	2. Article Number (fransfer from service label) 7009 09	0960 0000 01.85 0553
i Form 3811, February 2004 Domestic Return Receipting	102595-02-M-1540	PS Form 3811, February 2004 Domestic Return Receipt	urn Receipt 102595-02-M-154
SENDER: COMPLETE THIS SECTION	COMPLETETHIS SECTION ON DELIVERY	SENDER: COMPLETE THIS SECTION	COMPLETE THIS SECTION ON DELIVERY
Complete items 1, 2, and 3. Also complete item 4 if Restricted Delivery is desired.	1. 11 100 das	151	A. Signature
 Print your name and address on the reverse so that we can return the card to you. Attach this card to the back of the mailpiece, or on the front if space permits. 	Peceiver Dy (Phyly Name) C. Date of Delivery	 Print your name and address on the reverse so that we can return the card to you. Attach this card to the back of the mailpiece, or on the front if space permits. 	B. Received by (Printed Name) C. Date of Delive UNALDEND E. R. E. B. S. M. R.
Article Addressed to:	D. Is delivery address different from itém 1? 🗆 Yes // If YES, entrer, delivery address below:	1. Article Addressed to:	D. Is delivery address different from the set of the se
H D Rosebrough		Waldemere Bejnar	
1819 W Cheyenne Rd			- 11
Colorado Springs, CO 80906	3. Service Type 3. Service Type Certified Mail □ Express Mail □ Registered	Socorro, NM 87801	3. Service Type Contrified Mail □ Express Mail □ Registered S Return Receipt for Merchandi: □ Insured Mail □ C.O.D.
	'ery? (E		ery?
. Article Number (Transfer from service label) 7009 0960	0 0000 0185 0522	2. Article Number (Transfer from service label) 7009 0960	0 0000 0185 0515
S Form 3811, February 2004 Domestic Return Receipt	urn Receipt 102595-02-M-1540	PS Form 3811, February 2004	Domestic Return Receipt 102595-02-M-15

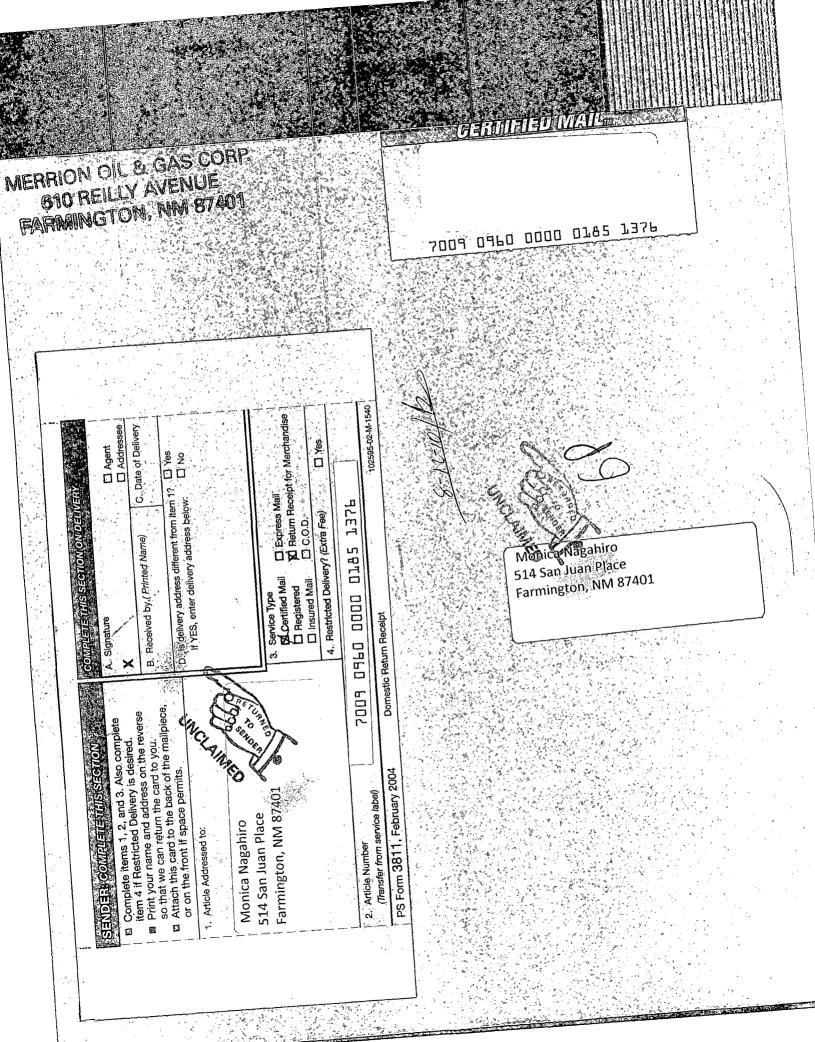
ENDER: COMPLETE THIS SECTION	COMPLETE THIS SECTION ON DELIV	IVERY	SENDER: COMPLETE THIS SECTION	COMPLETE THIS SECTION ON DELIV	ERY
Complete items 1, 2, and 3. Also complete item 4 if Restricted Delivery is desired. Print vour name and address on the reverse	A. Signature	Agent	 Complete items 1, 2, and 3. Also complete item 4 if Restricted Delivery is desired. Print vour name and address on the reverse 	A Signature X Challett	☐ Agent
Attinue your marine and address on the reverse so that we can return the card to you. Attach this card to the back of the mailpiece, or on the front if space bermits.	B. Received by (<i>Printed Name</i>)		Attach this card to the back of the mailpiece, or on the front if space permits.	B. Received by Printed Name) (C Bate of Delivery
Article Addressed to:	D. Is delivery address different from Item If YES, enter delivery address below:	m 13	1. Article Addressed to:	D. Is delivery address different from item If YES, enter delivery address below:	1? ÉÍÝes ⊡No
Danny & Sherrie Carrell 500 Linden Dr Farmington, NM 87401			Cameron & Candace Garrett 707 W Boyd Dr		
	3. Service Type A Certified Mail D Express Mail D Registered D Registered D COD	ui elpt for Merchandise			Express Mail Return Receipt for Merchandise
	4. Restricted Delivery? (Extra Fee)	□ ⊀®		insured mail stricted Delivery?	C Kes
Article Number Article Number (Transfer from service label) 7009 0960	2 0000 0185 1017		2. Article Number (Transfer from service label) 7009 0960	-0 000 0185 091.1	
Form 3811, February 2004 Domestic Return Receipt	urn Receipt	102595-02-M-1540	PS Form 3811, February 2004 Domestic Return Receipt	2	102595-02-M-154(
ENDÉR: COMPLETE THIS SECTION	COMPLETE THIS SECTION ON DELIV	ERV ^{EL}	SENDER: COMPLETE THIS SECTION	COMPLETE THIS SECTION ON DELIV	ERY STATE
Complete items 1, 2, and 3. Also complete item 4 if Restricted Delivery is desired. Print your name and address on the reverse so that we can return the card to you. Attach this card to the back of the mailpiece,	A. Signature X / C 7/2 B. Received by (Printed Name)	☐ Agent ☐ Agent ☐ Addressee ☐ . Date of Delivery	 Complete items 1, 2, and 3. Also complete item 4 if Restricted Delivery is desired. Print your name and address on the reverse so that we can return the card to you. Attach this card to the hack of the mailulece 	A Slangture X C Mutt B: Received by (Printed Name)	Agent Addresse
or on the front if space permits. Article Addressed to:	D. Is delivery address different from Item If YES, enter delivery address below:	m 17 17 Yes w: 17 No	or on the front if space permits. 1. Article Addressed to:	D. Is delivery address different from item 17 If YES, enter delivery address below:	2 4 2 4 2 4 2 4 2 4 2 4 2 4 2 4 2 4 2 4
Carl E & Cora Hopkins 710 Ashurst Dr			Cameron & Candace Garrett 706 W Boyd Dr		
Farmington, NM 87401			Farmington, NM 87401		
	3. Service Type X Certified Mail □ Express Mail □ Registered 1 □ Feturn Recei	Express Mail Return Receipt for Merchandise C.O.D.		3. Service Type X Certified Mail Repress Mail Return Recei Insured Mail C.O.D.	 Express Mail Express Mail Return Receipt for Merchandis C.O.D.
	4. Restricted Delivery? (Extra Fee)	L Yes		4. Restricted Delivery? (Extra Fee)	D Yes
Article Number (Transfer from service label) 7009 0960	1 0000 01.85 0935		2. Article Number (Transfer from service label) 7009 0960	1 0000 0185 0904	
5 Form 3811, February 2004 Domestic Return Receipt	um Receipt	102595-02-M-1540	PS Form 3811, February 2004 Domestic Return Receipt	turn Receipt	102595-02-M-154

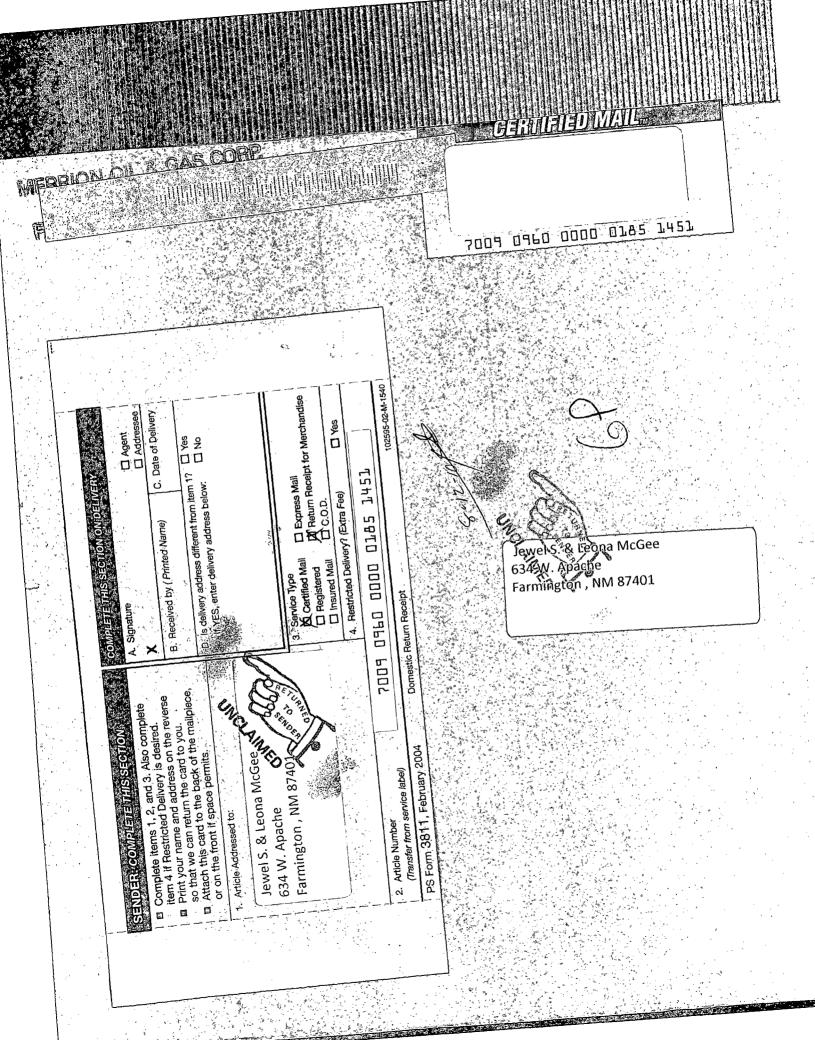





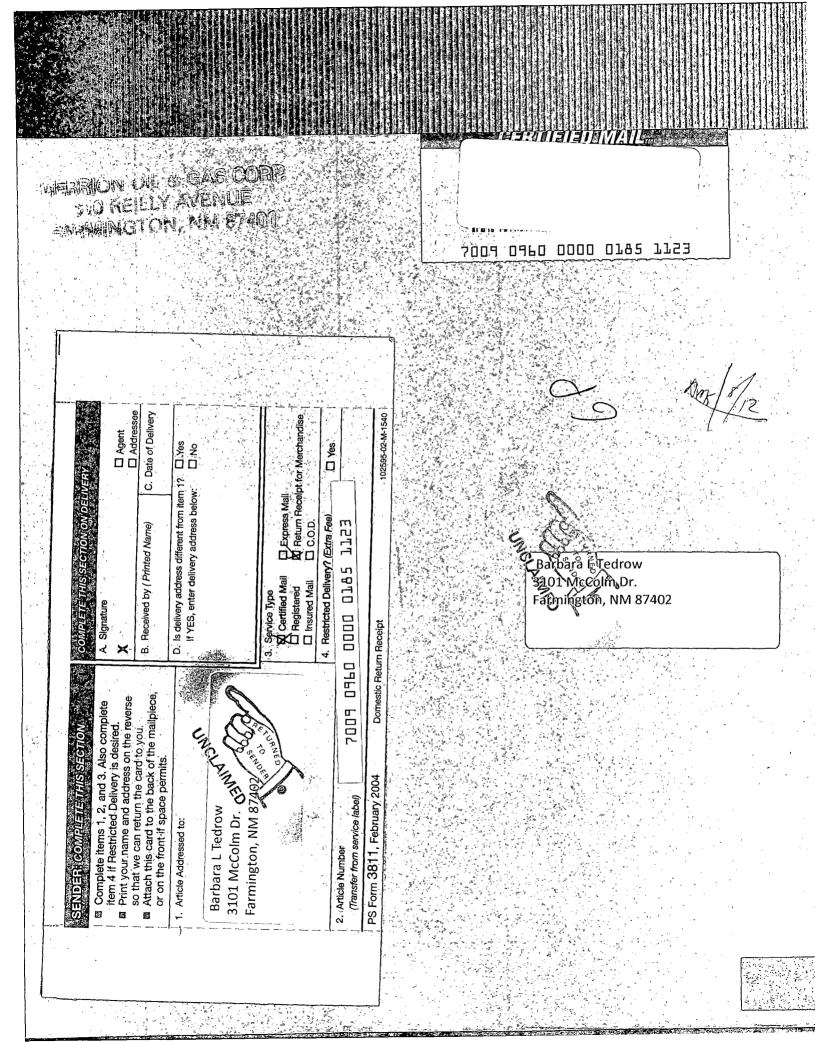












CONTRACTOR CONTRACTOR	S S S	5
7444 JAAA DODO DIAS DA4Y	Iris R III B.d 6332	Krtlad, M 87417
OL & CAE CORP. TON, NM BYADI	View defined traine) (5. Date of Detivery address different from item 1? (2. Date of Detivery defined trained from item 1? (2. Date of the contract of the con	전 Attach this card to the back of the mailpiece, or on the front if space permits. 1. Article Addressed to: 11 Road 6332 11 Road 6332 12 Sea 13 Sea 14. Re 14. Re 14. Re

Affidavit of Notification Docket 3110 Case 14540 Exhibit 4

			Sent to new address
Name	RR	not delivered	owner
A.S. Brack		×	unclaimed
Alice B Nuno (move to unleased)	×		
B & M Investments C/O Ruby James Barbara L Tedrow	X		unclaimed
Barbara Tedrow	×	×	unciaimeu
BBR LLC	_ <u>^</u>	×	unclaimed
Billy Lock	x		uncidinicu
Bonnie Frazer Trust	x		
Cameron & Candace Garrett	x		-
Cameron & Candace Garrett	x		
Carl E & Cora Hopkins	x		
Child Haven Inc	×		
Colter & Stacie Hamblin	×		
Curtis & Karla McCurry (Sabrina & Pete Matchulet)		X	×
Danny & Sherrie Carrell	<u>×</u>		
Darrell Ponthieux	<u> </u>	×	unclaimed
David & Sue Brackman			
Davy & Ragsdale Attn: Barbara Tedrow E.O. & June Johnston			undaimad
El Paso Natural Gas (enterprise)	×	<u> </u>	unclaimed
El Paso Natural Gas Co	1×	^	×
Francis & Jeannette McGough	- <u>x</u>		
Freddie Hudgins	×		
Hadden S. Wilson	x	-	
Harold McFarling	x		
HD Rosebrough		×	x
ris Ray		x	x
James Phillip Collard	x		
lay Steigelman	x		
leri Herrera	x		
lesus Mendoza	x		
lewel S. & Leona McGee		×	unclaimed
luraj Lucas-Klepac	X		
Kaime Revocable Trust	×		
Keith Barbeau	×		
Kenneth King	_	×	<u>×</u>
CJ LLC	×		
esa S. Christian .ouis C & Jennie Haynie	_		unclaimed unclaimed
			unciaimeu _
Michael Rose	×	·	
Mitchell & Theresa Thomas	×		
Monica Nagahiro		x	unclaimed
Nancy J Jenkins Trust	x		
Neuman Petty	-	x	unclaimed
Nexstar I, LLC	x		
NM State of Adjutant General	x		
Norman Waddoups	x		
Rita Garrett	x		
Roberta De Field	x		
Roger Allen	х		
Rosemary Trujillo		X	unclaimed
Rowena Anderson C/O Frank Hoover	×		
Sarah Faye Roberts	x		
Sibquad			
Specialty Lending Group LLC	x		_
Steve & Susan Nelson	-x x		
۲ & B Holdings	x		· · · · ·
Fammy Garlington	1×		
N. Blain Crezee	×		
Nade Duncan	1	x	unclaimed
Waverley Lamb Trustee	×		
Wayne Dale	×		
BPOE (Elks)	x		
3 & C Development	x		
Martin Thorpe	x		
arm Credit Bank of Wichita	x		
Vellesly Hodgins Trustees			unclaimed
1 D Rosebrough	×		

Returned 2nd time

х

х

....

Affidavit of Notification Docket 3110 Case 14540 Exhibit 5

AFFIDAVIT OF PUBLICATION

Ad No. 65089

STATE OF NEW MEXICO County of San Juan:

CONNIE PRUITT, being duly sworn says: That she is the ADVERTISING DIRECTOR of THE DAILY TIMES, a daily newspaper of general circulation published in English at Farmington, said county and state, and that the hereto attached Legal Notice was published in a regular and entire issue of the said DAILY TIMES, a daily newspaper duly qualified for the purpose within the meaning of Chapter 167 of the 1937 Session Laws of the State of New Mexico for publication and appeared in the Internet at The Daily Times web site on the following day(s):

Thursday, September 2, 2010

And the cost of the publication is \$78.20

ON CONNIE PRUITT appeared before me, whom I know personally to be the person who signed the above document.

Commission Expires

COPY OF PUBLICATION

NOTIFICATION OF CASE #14540 APPLICATION OF MERRION GIL AND GAS CORP. FOR COMPULSORY POOLING-GLADE PARK #1 AND #2 WELLS BASIN FRUITLAND COAL AND GAS BOOL POOL W/2 SECTION 9, T29N, RI3W WEST KUTZ PICTURED CLIFFS NW4 AND SW4 OF SECTION 9, T29N, R13W SAN JUAN COUNTY, NEW MEXICO

To: All Uncommitted interest Owners

To: All Uncommitted interest Owners Merrion Oil and Gne Corp is scheduled weak of the subject case at the New Mexico Oil Conservation Division (NMCOD) Examiner Hearing on Sep-tember 16, 2010. Interested parties may participate in the hearing on this appli-cation by appearing at 8:15 a.m. on Sep-tember 16, 2010 at the NMCOD hearing room located at 1220 S. St. Francis Dr., Santa Fe, NM 87505. The rules of the NMCOD require that any party desiring to participate in the hearing file a pre-hearing statement at the same address not later than 5:00 p.m. on Thursday, September 9, 2010. Questions about the compulsory paoling process or about the application in this case may be di-rected to George Sharpe at Merrion at 324-5314, or to the NMOCD at 505-474-3458.

Legal No. 65089 published in The Daily Times on September 2, 2010.