District I PO Box 1980, Hobbs, NM 88241-1980 District II 11 South First, Artesia, NM 88210 District III 1000 Rio Brazos Rd., Aztec, NM 87410 District IV 2040 South Pacheco, Santa Fe, NM 87505

٠

ι,

State of New Mexico Energy, Minerals & Natural Resources Department

OIL CONSERVATION DIVISION 2040 South Pacheco Santa Fe, NM 87505

Form C-101 Revised October 18, 1994 Instructions on back Submit to Appropriate District Office State Lease - 6 Copies Fee Lease - 5 Copies

AMENDED REPORT

· ree .

APPLICA'	TION H	FOR	PEF	RMIT T	TO DRII	LL, RE-EN	FER, DEE	PEN	I, PLUGBA	ACK,	OR AD	D A ZONE			
ſ /				· · · ·	Operator Nan	ne and Address.					¹ OG	RID Number			
Energen Resources Corporation										162928					
1				4, St	e 100	. Permit E	xpires 1 Y	'ear	From App	roval	, v	PI Number			
Midland	, TX	797	05					illin	g Underwa	ay	30 - 02	5-34606			
⁴ Prope	rty Code					^s Pr	operty Name				* Well No.				
24	46	5				Beadle						1			
·						⁷ Surface	Location								
UL or lot no.	Section	Town	iship	Range	Lot Idn	Feet from the	North/South 1	ine	Feet from the	East/V	West line County				
M	35	15	S	35 E		330	Soutl	h	330	We	est Lea				
		8	⁸ Pro	oposed	Bottom	Hole Locat	ion If Diffe	eren	t From Sur	face					
UL or lot no.	Section	Town		Range	Lot Idn	Feet from the	North/South I		Feet from the	1	Vest line	County			
	<u> </u>	''''''''''''''''''''''''''''''''''''''	sodor,	ed Pool 1	1	·	1	ł	" Ргоро	sed Pool	2	"l <u> </u>			
WEST L	OVINGT	on -	ST	RAWN				C	HAMBERS (WOLFC	(AMP)				
				<u>-</u>											
Work 7	Type Code		1	² Well Type	e Code	¹³ Cable	/Rotary		" Lease Type Co	ode	¹⁵ Grou	nd Level Elevation			
N				0		R	,		P .		3,948'				
	" Multiple		 I	" Proposed	Depth	¹⁴ For	nation	 		" Contractor		[≫] Spud Date			
N	-			11,90	-	Stra			Unknow		05/20/99				
N		!				ed Casing a		L			05	720755			
Hole Si			Casir	ng Size		ig weight/foot	Setting D				· · · · ·	Estimated TOC			
17 1/2"						48#		400'		Sacks of Cement 450		Surface			
11 "			<u>13 3/8''</u> 8 5/8''			32#		4,800'		1,200		Surface			
7 7/8"			1/		17#	17# & 20#		11,900'		600		8,500'			
				<u></u>		<u>u 20"</u>	<u> </u>	<u>v</u>	000	<u> </u>	8,500				
" Describe the	proposed p	rogram	. If th	nis applicati	on is to DEE	PEN or PLUG BA						sed new productive			
1						dditional sh ee ts if		lan	to drill	a 17	1/2" h	ole to 400'			
												wellhead,			
												5M# choke			
	· Inst	411 5/QU	п25 V-	55 22#	STRC 0	quipment & asing & ce	x train a	TT F	ersonnel.	Drii		nole to			
						oximately									
formatio	n If	nrod	/o	ive r	un 5 1/	2" L-80 17	11,900 , 7# s 20# '	נטב היתיד	i i DSI LO	n eval norfe	luate t	ne Strawn			
as naces	earv	Tf n		nroduc	tive F	2 L-00 1, %A as per	$the OCD^{1}$, casing,	perio	Drate &	actuize			
	Jurj.			produc		an ab per	CITE OOD	5 10	quirement						
		.													
1 ³³ I hereby certi of my knowledge			on giv	en above is	Line and comp	plete to the best	OI	IL C	ONSERVA	IOIT	V DIVIS	SION			
Signature: <	-	70	Za	wler			Approved by:		INALISTRA EL TRUCT		-≂ g viit EV:SOR	Lindle			
Printed name:	Ter	rv .I	·	awler	i N	MOCD CĂ APRΠ	SE NO. 12 29, 1999	1/4							
Tide:						EXHIBIT	· · ·			Expire	ion Date:				
	rro	uuct	LON	Super	TT1		TED BY:		<u>999</u>						

ENERGEN RESOURCES CORP.

DISTRICT I P.O. Box 1980, Hobbs, MM 86241-1980

'STRICT II Drawer ID, Artesia, NM 88211-0719

DISTRICT III

1000 Rio Brazos Rd., Astec, NM 87410

DISTRICT IV P.O. Box 2088, Santa Fe, NM 87504-2088

WELL LOCATION AND ACREAGE DEDICATION PLAT

Pool Code API Number Pool Name 30-025-34606 40875 West Lovington - Strawn Property Name Property Code Well Number BEADLE 24465 1 **Operator** Name OGRID No. Elevation ENERGEN RESOURCES CORPORATION 3948 162928 Surface Location Section Range Feet from the North/South line Township Lot Idn Feet from the East/West line UL or lot No. County Μ 35 15 S 35 E 330 SOUTH 330 WEST LEA Bottom Hole Location If Different From Surface UL or lot No. Section Range Lot Idn Feet from the North/South line Feet from the East/West line Township County Joint or Infill Consolidation Code Order No. Dedicated Acres 80 *Pending Hearing 4/29/99 NO ALLOWABLE WILL BE ASSIGNED TO THIS COMPLETION UNTIL ALL INTERESTS HAVE BEEN CONSOLIDATED OR A NON-STANDARD UNIT HAS BEEN APPROVED BY THE DIVISION OPERATOR CERTIFICATION I hereby curtify the the information contained herein is true and complete to the best of my knowledge and belief. Signature Terry J. Lawler Printed Name Production Superintence Title 4/13/99 Date SURVEYOR CERTIFICATION I hereby certify that the well location shown: on this plat was plotted from field notes of actual surveys made by me or under my supervison, and that the same is true and correct to the keet will my belief. ME 29. 0999 Sec. ME Date Surveyed Signature & Seal Ö Professional Sullage W.O. 0269 3233 Certificate No. RONALD J. EDSON, 1244 GARY G. EIDSON, 12173 MACON MCDONALD.

State of New Mexico

Energy, Minerals and Natural Resources Department

Form C-102 Revised February 10, 1994 Submit to Appropriate District Office State Lease - 4 Copies Yee Lease - 3 Copies

OIL CONSERVATION DIVISION

P.O. Box 2088

Santa Fe, New Mexico 87504-2088

AMENDED REPORT

		·	·		
DIS	T R	ICT	I		
P.0.	Nox	1980,	Bobbe,	MM	88241-1980

٠

TTRICT II Traver DD, Artonia, NM 88211-0719

DISTRICT III 1000 Rio Braxos Rd., Astec, NM 87410

DISTRICT IV P.O. Box 2088, Santa Fe, NM 87504-2088

State of New Mexico

Energy, Minarals and Natural Resources Department

Form C-102 Revised February 10, 1994 Submit to Appropriate District Office State Lease - 4 Copies Fee Lease - 3 Copies

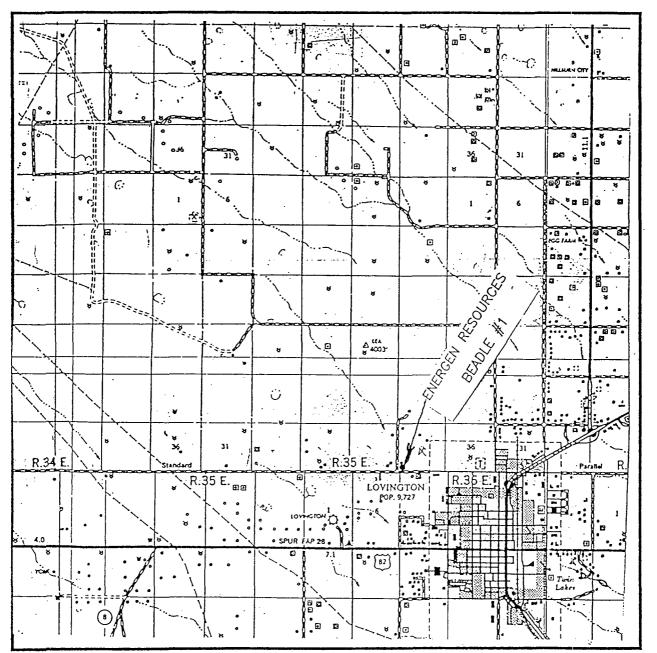
OIL CONSERVATION DIVISION P.O. Box 2088 Santa Fe, New Mexico 87504-2088

AMENDED REPORT

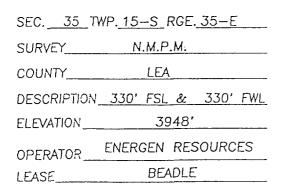
WELL LOCATION AND ACREAGE DEDICATION PLAT

M 35 15 S 35 E 330 SOUTH 330 WEST Bottom Hole Location If Different From Surface UL or let No. Section Township Range Lot Idn Feet from the North/South line Feet from the East/West line Dedicated Acres Joint or Infill Consolidation Code Order No. * * Pending Hearing 4/29/99. NO ALLOWABLE WILL BE ASSIGNED TO THIS COMPLETION UNTIL ALL INTERESTS HAVE BEEN CONSOLIDAT. OR A NON-STANDARD UNIT HAS BEEN APPROVED BY THE DIVISION OPERATOR CERTIFICATION Image: Construct on the image of the image	Pool Name						
Property Rame Well Numbe JH H G 5 Well Numbe BEADLE 1 OORD No. Deterty Name Well Numbe IDENTITION No. Detertion Name Elevention Name IDENTITION Surface Location UL or lot No. Section Township Range Lot Idn Property Name Merition 10 UL or lot No. Section Township Range Lot Idn Property Name Netty Name UL or lot No. Section Township Range Lot Idn Pret from the North/South line Peet from the East/West line Dedicated Acres Joint or Infull Consolidation Code Order No. % Production Infull Consolidation Code Order No. % Production Colspan= Aring 4/29/99. NO ALLOWABLE WILL BE ASSI							
Operator Name Reretion Identities Identities Reretion M Section Reretion Identities Reretion M Section Reretine Reretion Bottom Hole Location If Different From Surface UL or lot No. Section Tormahip Reretion Order No. Bottom Hole Location If Different From Surface Rest/West line Rest/West line Dedicated Acree Joint or Infill Consolidation Code Order No. Rest/West/R							
162928 ENERGEN RESOURCES CORPORATION 3948 Surface Location UL or lot No. Section Townably Range Lot Idn Peet from the North/South line Peet from the Bast/West WEST Bottom Hole Location If Different From Surface UL or lot No. Section Townably Range Lot Idn Feet from the North/South line Feet from the Best/West line MEST Dedicated Acres Joint or Infill Consolidation Code Order No. *Pending Hearing 4/29/99. No AlloWABLE WILL BE ASSIGNED TO THIS COMPLETION UNTIL ALL INTERESTS HAVE BEEN CONSOLIDAT OR A NON-STANDARD UNIT HAS BEEN APPROVED BY THE DIVISION OPERATOR CERTIFICATION OPERATOR CERTIFICATION Image: Description Image: Description Image: Description OPERATOR CERTIFICATION Image: Description Image: Description Image: Description Image: Description Image: Description Image: Description Image: Description Image: Description Image: Description Image: Description Image: Description Image: Description Image: Description Image: Description Image: Description Image: Description Image: De							
Surface Location UL or lot No. Section Township Range Lot Idn Peet from the North/South line Peet from the Best/West line WEST Bottom Hole Location If Different From Surface UL or lot No. Section Township Range Lot Idn Feet from the North/South line Feet from the WEST Dedicated Acres Joint or Infill Consolidation Code Order No. *Pending Hearing 4/29/99. No ALLOWABLE WILL BE ASSIGNED TO THIS COMPLETION UNTIL ALL INTERESTS HAVE BEEN CONSOLIDAT. OR A NON-STANDARD UNIT HAS BEEN APPROVED BY THE DIVISION OPERATOR CERTIFICATION OPERATOR CERTIFICATION Image: Image							
UL or lot No. Section Township Range Lot Idn Feet from the North/South line Feet from the Bast/West line WEST M 35 15 S 35 E 35 E 330 SOUTH 330 WEST WEST Bottom Hole Location If Different From Surface VL or lot No. Section Township Range Lot Idn Feet from the North/South line Feet from the East/West line WEST Dedicated Acres Joint or Infill Consolidation Code Order No. *Pending Hearing 4/29/99. Order No. 80 *Pending Hearing 4/29/99. NO ALLOWABLE WILL BE ASSIGNED TO THIS COMPLETION UNTIL ALL INTERESTS HAVE BEEN CONSOLIDAT. OR A NON-STANDARD UNIT HAS BEEN APPROVED BY THE DIVISION OPERATOR CERTIFICATION Image: Colspan="2">Image: Colspan="2">Consolidation code Order No. Signature Image: Colspan="2">Consolidation code Image: Colspan="2">Order No. Sol *Pending Hearing 4/29/99. NO ALLOWABLE WILL BE ASSIGNED TO THIS COMPLETION UNTIL ALL INTERESTS HAVE BEEN CONSOLIDAT. OR A NON-STANDARD UNIT HAS BEEN APPROVED BY THE DIVISION Image: Colspan="2">OPERATOR CERTIFICATION Image: Colspan="2">Image: Colspan="2"	3948						
M 35 15 S 35 E 330 SOUTH 330 WEST Bottom Hole Location If Different From Surface VL or lot No. Section Township Range Lot Idn Feet from the North/South line Feet from the East/West line Dedicated Acres Joint or Infill Consolidation Code Order No. * * Pending Hearing 4/29/99. NO ALLOWABLE WILL BE ASSIGNED TO THIS COMPLETION UNTIL ALL INTERESTS HAVE BEEN CONSOLIDAT. OR A NON-STANDARD UNIT HAS BEEN APPROVED BY THE DIVISION OPERATOR CERTIFICATION Image: Construct on the image of the image							
Bottom Hole Location If Different From Surface UL or lot No. Section Township Range Lot Idn Feet from the North/South line Feet from the East/West line Dedicated Acres Joint or Infill Consolidation Code Order No. *	County						
UL or. lot No. Section Township Range Lot Idn Feet from the North/South line Feet from the East/West line Dedicated Acres Joint or Infill Consolidation Code Order No. 80 *Pending Hearing 4/29/99. NO ALLOWABLE WILL BE ASSIGNED TO THIS COMPLETION UNTIL ALL INTERESTS HAVE BEEN CONSOLIDAT. OR A NON-STANDARD UNIT HAS BEEN APPROVED BY THE DIVISION Image: Description of the information of the inf	LEA						
UL or lot No. Section Township Range Lot Idn Feet from the North/South line Feet from the East/West line Dedicated Acres Joint or Infill Consolidation Code Order No. 80 *Pending Hearing 4/29/99. NO ALLOWABLE WILL BE ASSIGNED TO THIS COMPLETION UNTIL ALL INTERESTS HAVE BEEN CONSOLIDAT. OR A NON-STANDARD UNIT HAS BEEN APPROVED BY THE DIVISION OPERATOR CERTIFICATIO I hereby certify the the inform conducted herein is true and complete best of my browledge and bellaf. Signature Terry J. Lawler Printed Name Production Superinte							
Dedicated Acres Joint or Infill Consolidation Code Order No. 80 *Pending Hearing 4/29/99. NO ALLOWABLE WILL BE ASSIGNED TO THIS COMPLETION UNTIL ALL INTERESTS HAVE BEEN CONSOLIDAT. OR A NON-STANDARD UNIT HAS BEEN APPROVED BY THE DIVISION OPERATOR CERTIFICATION I hereby certify the the information of my knowledge and belld. I hereby certify the the information of my knowledge and belld. I hereby certify the the information of my knowledge and belld. I hereby certify the the information of my knowledge and belld. I hereby certify the the information of my knowledge and belld. I hereby certify the the information of my knowledge and belld. I hereby certify the the information of my knowledge and belld. I hereby certify the the information of my knowledge and belld. I hereby certify the the information of my knowledge and belld. I hereby certify the the information of my knowledge and belld. I hereby certify the the information of my knowledge and belld. I hereby certify the the information of my knowledge and belld. I hereby certify the the information of my knowledge and belld. I hereby certify the the information of my knowledge and belld. I hereby certify the the information of my knowledge and belld. I hereby certify the the informatio of my knowledge and belld.							
80 *Pending Hearing 4/29/99. NO ALLOWABLE WILL BE ASSIGNED TO THIS COMPLETION UNTIL ALL INTERESTS HAVE BEEN CONSOLIDAT. OR A NON-STANDARD UNIT HAS BEEN APPROVED BY THE DIVISION OPERATOR CERTIFICATION I hereby certify the the inform contained herein is true and complete best of my knowledge and bellef. Signature Terry J. Lawler Printed Name Production Superinte Title	County						
80 *Pending Hearing 4/29/99. NO ALLOWABLE WILL BE ASSIGNED TO THIS COMPLETION UNTIL ALL INTERESTS HAVE BEEN CONSOLIDAT. OR A NON-STANDARD UNIT HAS BEEN APPROVED BY THE DIVISION OPERATOR CERTIFICATION I hereby certify the the inform contained herein is true and complete best of my knowledge and bellef. Signature Terry J. Lawler Printed Name Production Superinte Title							
NO ALLOWABLE WILL BE ASSIGNED TO THIS COMPLETION UNTIL ALL INTERESTS HAVE BEEN CONSOLIDAT. OR A NON-STANDARD UNIT HAS BEEN APPROVED BY THE DIVISION OPERATOR CERTIFICATION I hereby certify the the inform contained herein is true and complete best of my knowledge and bellef. Signature Terry J. Lawler Printed Name Production Superinte Title							
OR A NON-STANDARD UNIT HAS BEEN APPROVED BY THE DIVISION OPERATOR CERTIFICATION I hereby certify the the inform contained herein is true and complete best of my knowledge and belief. Signature Terry J. Lawler Printed Name Production Superinte Title							
OPERATOR CERTIFICATION I hereby certify the the inform contained herein is true and complete best of my knowledge and belief. Signature Terry J. Lawler Printed Name Production Superinte Title	ED						
I hereby certify the the inform contained herein is true and complete best of my knowledge and bellet. Signature Terry J. Lawler Printed Name Production Superinte Title							
I hereby certify the the inform contained herein is true and complete best of my knowledge and bellet. Signature Terry J. Lawler Printed Name Production Superinte Title							
contained herein is true and complete best of my knowledge and belief. Signature Terry J. Lawler Printed Name Production Superinte Title	N						
best of my knowledge and bellef. Signature Terry J. Lawler Printed Name Production Superinte Title							
Signature Signature Terry J. Lawler Printed Name Production Superinte Title	to the						
Signature Terry J. Lawler Printed Name Production Superinte Title	Ì						
Signature Signature Terry J. Lawler Printed Name Production Superinte Title)						
Terry J. Lawler Printed Name Production Superinte Title	\mathcal{I}						
Printed Name Production Superinte Title							
Production Superinte Tite							
Title	1						
<u>4/13/99</u> Date							
SURVEYOR CERTIFICATIO	N						
I hereby certify that the well location	shown						
on this plat was plotted from field n	otes of						
LOG	der my						
HOUSE Correct to the best of my belief.							
MARCH 29, 1993							
Date Surveyed	JLF						
Signature & Seal of Professional Surveyor							
W.O. Num. 99-11-026							
W.O. Num. 99-11-026	J 						
330' 7 Certificate No. RONALD J. EDSON,	3235 1264'						
GARY G. EIDSON. In Hacon Medonald.							

VICINITY MAP



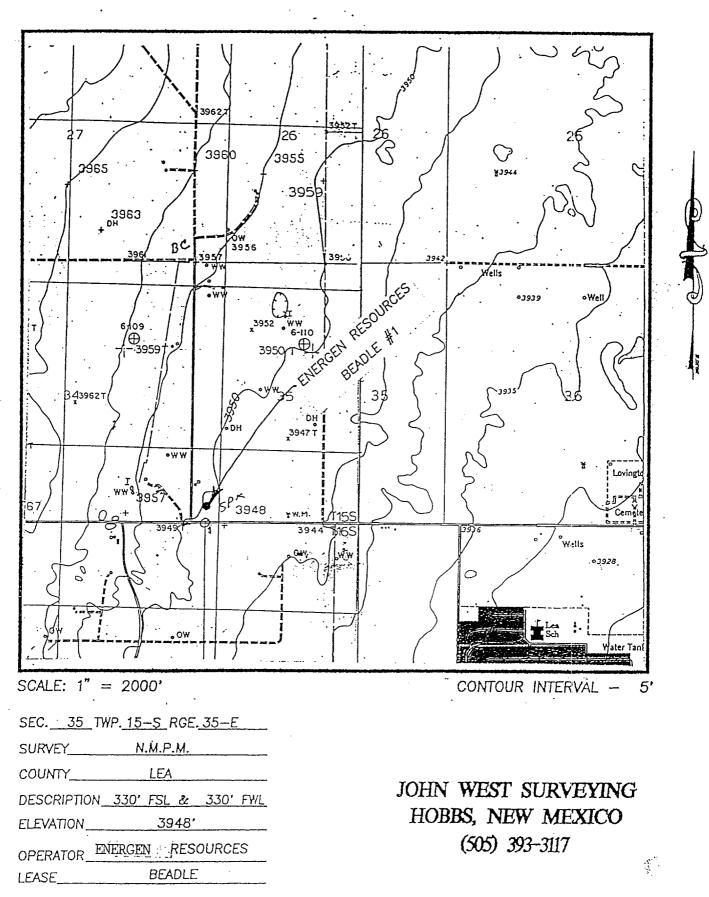
SCALE: 1'' = 2 MILES



JOHN WEST SURVEYING. HOBBS, NEW MEXICO (505) 393-3117

.

LOCATION VERIFICATION MAP



U.S.G.S. TOPOGRAPHIC MAP
