STATE OF NEW MEXICO

ENERGY, MINERALS AND NATURAL RESOURCES DEPARTMENT

OIL CONSERVATION DIVISION

IN THE MATTER OF THE HEARING CALLED BY THE OIL CONSERVATION DIVISION FOR THE PURPOSE OF CONSIDERING:

APPLICATION OF CROSS TIMBERS OIL AND GAS COMPANY FOR AN UNORTHODOX GAS WELL LOCATION, SAN JUAN COUNTY, NEW MEXICO CASE NO. 12,314

)

ORIGINAL

00 JAN -6 PM 9:49

OL CONSERVITION DN.

REPORTER'S TRANSCRIPT OF PROCEEDINGS

EXAMINER HEARING

BEFORE: DAVID R. CATANACH, Hearing Examiner

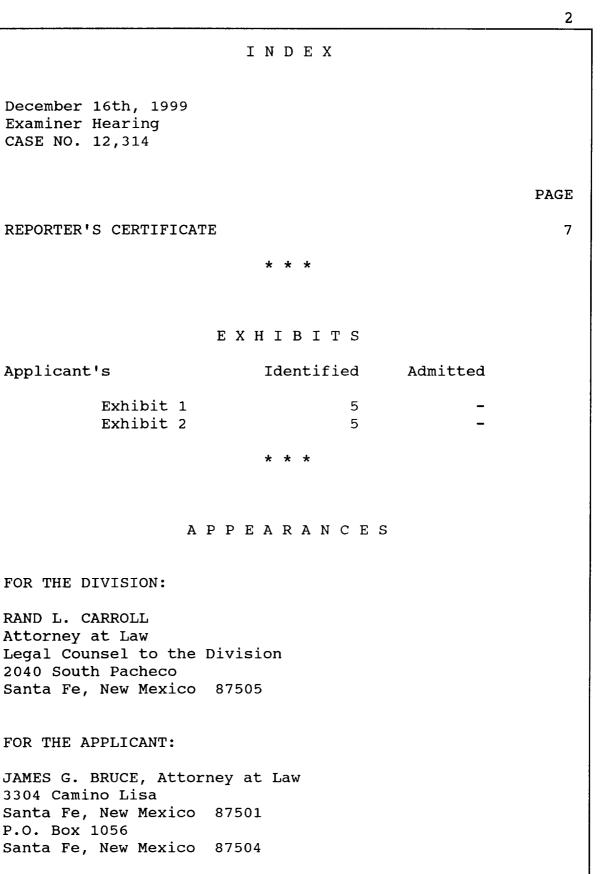
December 16th, 1999

Santa Fe, New Mexico

This matter came on for hearing before the New Mexico Oil Conservation Division, DAVID R. CATANACH, Hearing Examiner, on Thursday, December 16th, 1999, at the New Mexico Energy, Minerals and Natural Resources Department, Porter Hall, 2040 South Pacheco, Santa Fe, New Mexico, Steven T. Brenner, Certified Court Reporter No. 7 for the State of New Mexico.

* * *

STEVEN T. BRENNER, CCR (505) 989-9317



* * *

STEVEN T. BRENNER, CCR (505) 989-9317

WHEREUPON, the following proceedings were had at 1 2 11:20 a.m.: 3 EXAMINER CATANACH: At this time we'll call Case 4 12,314. 5 MR. CARROLL: Application of Cross Timbers Oil 6 and Gas Company for an unorthodox gas well location, San 7 Juan County, New Mexico. 8 EXAMINER CATANACH: Call for appearances in this 9 case? 10 MR. BRUCE: Mr. Examiner, my name is Jim Bruce of Santa Fe, representing the Applicant. If necessary, I have 11 12 one witness. EXAMINER CATANACH: Call for additional 13 14 appearances. 15 MR. CARROLL: Mr. Bruce, who is the objecting 16 party in this case? MR. BRUCE: Mr. Carroll, this case involves a 17 18 well that was drilled to test the Fruitland Coal formation. 19 After it was drilled, Cross Timbers decided to try to 20 attempt a completion or to drill deeper to the Pictured 21 Cliffs formation. The well was at a previously approved 22 unorthodox location in the Fruitland Coal, administrative 23 They sought administrative approval for the approval. 24 Pictured Cliffs location, and the filed that application. 25 When that application was filed, the Jensen,

> STEVEN T. BRENNER, CCR (505) 989-9317

	•
1	J-e-n-s-e-n, Brothers Partnership of Fort Collins,
2	Colorado, objected, and this matter was set for hearing.
3	At this time it appears that the partnership has not shown
4	up to object.
5	If we could just refer back the matter to Mr.
6	Stogner for a decision, that would be acceptable.
7	MR. CARROLL: The Jensen brothers have received
8	notice of this hearing?
9	MR. BRUCE: Yes, they've received We don't
10	have the green cards here, we can submit that later. But
11	they received notice of this hearing directly from Mr.
12	Stogner, and that should be in the Division's file.
13	Mr. Stogner sent a letter to Cross Timbers dated
14	November 22nd, and Jensen Brothers were copied with that
15	letter, and that letter does give the date of hearing.
16	EXAMINER CATANACH: Mr. Bruce, do you know who a
17	Luther Harris is in regards to this case?
18	MR. BRUCE: A landman for Cross timbers is here,
19	his name is Edwin S. Ryan, Jr., and he can tell you who
20	that is.
21	EXAMINER CATANACH: Mr. Ryan, is it?
22	MR. RYAN: Yes, sir.
23	EXAMINER CATANACH: Could you please identify who
24	Luther Harris is?
25	MR. RYAN: I believe he's the father-in-law or

STEVEN T. BRENNER, CCR (505) 989-9317

father of one of -- John Jensen. I think it's the father-1 in-law of John Jensen. 2 MR. BRUCE: Mr. Examiner, if I could, in that 3 administrative file there's a notice list of the interest 4 owners given to the offset interest owners, and Luther -- I 5 6 forget his last name -- is not listed --Luther Harris. MR. RYAN: 7 MR. BRUCE: Luther Harris is not listed because 8 his interest is owned by Jensen Brothers. 9 Mr. Examiner, if I could, we had marked two 10 exhibits. Maybe this will help you understand the location 11 12 and the interests of the parties. The unorthodox location we're talking about is 13 the well in the northeast quarter of the section. 14 15 Down in the southwest quarter of the section, there is an existing Fruitland Coal gas well operated by 16 17 Cross Timbers. On Exhibit 1, the yellow is the Jensen -- the 18 approximate location of the Jensen Brothers mineral 19 20 interest. If you would go to Exhibit 2, again, it's the 21 same plat showing the well we're talking about, the 22 approximate location of the mineral interests we're talking 23 about. And Exhibit 2 also shows that the location is 24 further away than a standard location could be from the 25

> STEVEN T. BRENNER, CCR (505) 989-9317

1 Jensen brothers' interest.

2 EXAMINER CATANACH: All right, Mr. Bruce, at your 3 request we will forward this Application back to Mike 4 Stogner for administrative processing, and I assume --5 Would you like to dismiss the case, or would you like to 6 wait? 7 MR. BRUCE: Why don't we wait until the administrative order is issued? 8 EXAMINER CATANACH: Let's do that. 9 10 So we'll continue the case to January 6th, at 11 which time you can check on the status of that order. 12 (Thereupon, these proceedings were concluded at 13 11:28 a.m.) 14 15 16 17 I do hareby certity that the foregoing is a cost users report of the proceedings in the Examiner hearing of Case No. 10310 18 Acenser 16 heard by me on 1905 19 , Examiner 20 Geneervation Division 21 22 23 24 25

CERTIFICATE OF REPORTER

STATE OF NEW MEXICO)) ss. COUNTY OF SANTA FE)

I, Steven T. Brenner, Certified Court Reporter and Notary Public, HEREBY CERTIFY that the foregoing transcript of proceedings before the Oil Conservation Division was reported by me; that I transcribed my notes; and that the foregoing is a true and accurate record of the proceedings.

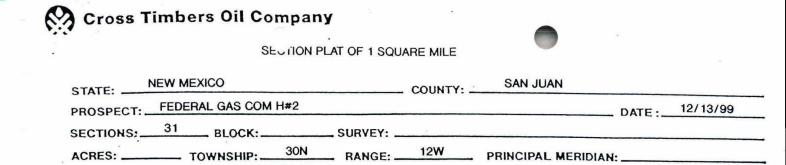
I FURTHER CERTIFY that I am not a relative or employee of any of the parties or attorneys involved in this matter and that I have no personal interest in the final disposition of this matter.

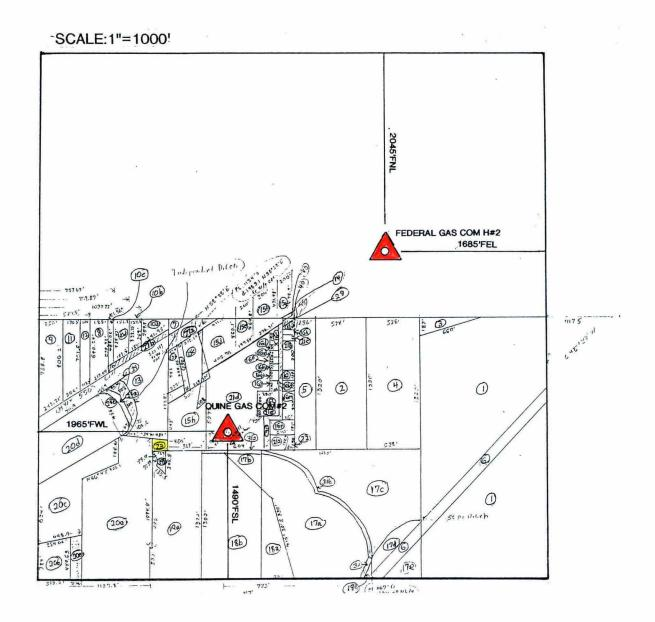
WITNESS MY HAND AND SEAL December 22nd, 1999.

STEVEN T. BRENNER CCR No. 7

My commission expires: October 14, 2002

7





NMOCD Exhibit # Case No. 12314

Cross	Timbers Oil Co	_at of 1 squ	ARE MILE	•	
			. COUNTY: _		 12/12/00
SECTIONS:	FEDERAL GAS COM BLOCK: TOWNSHIP:	 _ SURVEY: _ _ RANGE: _	12W	PRINCIPAL MERIDIAN	
	-SCALE:1"=1000!			· ,	*

	•		•			•	•	* •				•	•	
	•	•	•	•	•		•	•	ŀ	•	•	•		•
	•	•	•	•	•	•	•	• •	1980'FNL	2045'FNL	1	•	•	•
Γ	•	•	• •	1-	•	٠	•	· .		1-		•	٠	•
	•	٠	•	•	•	·	·	•		1	•	•	•	•
	•	٠		•	•	•	•	•	<u>o</u>			1980'		•
								and 12	OFCP			1685	FEL	
	•	•	•		•	•	·	800F ^Q 118	•	•		•	•	•
-	He sole serie													
											I			
		•			•					•			•	
	APPI SAI	ROX.	LOČA		OF S		•							
	APPI SAI				OF S		•							
	APPI SAI				DF S	• • •								
	APPI SAI				OF S									
	APPI SAI				OF S				•					
	APPI SAI				S		• • • •		•				• • • •	
	APPI SAI				DF S - ·	· · · ·	· · · ·		• • • •				• • • •	

FEDERAL GAS COM H#2 -UNORTHDOX LOCATION

• LEGAL LOCATION

NMOCD Exhibit # 2 Case No. 12314