


Eddy County, New MexicoAntelope Sink; Strawn Gas PoolTOWNSHIP 18 SOUTH, RANGE 24 EAST, NMPM

Purpose: One gas well capable of producing.

Concho Resources, Southern Cross '20' State Com. #1 Location: Unit P, Sec. 20, Township 18 South, Range 24 East, NMPM Completed 10/03/00 in the Strawn formation. Top of perforations: 7802'.




Eddy County, New Mexico Avalon; Wolfcamp, Southwest Oil Pool **TOWNSHIP 20 SOUTH, RANGE 27 EAST, NMPM**

Purpose: One completed oil well capable of producing.

ICA Energy Operating LLC, Wagner Federal #1 Location: Unit B, Sec. 31, Township 20 South, Range 27 East, NMPM Completed 03/02/00 in the Wolfcamp formation. Top of perforations: 7964'.

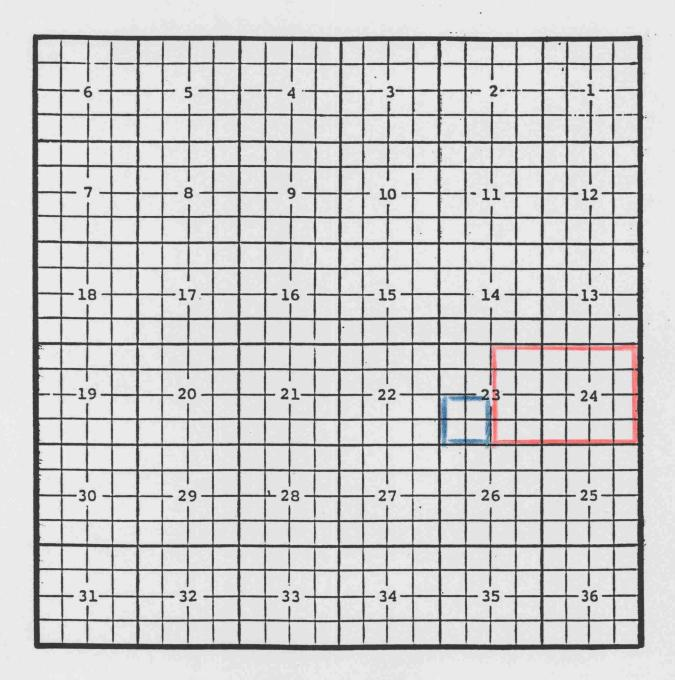
Chaves County, New Mexico Foor Rand TOWNSHIP 9 SOUTH, RANGE 26 EAST, NMPM

Foor Ranch; Wolfcamp, Northwest Gas Pool



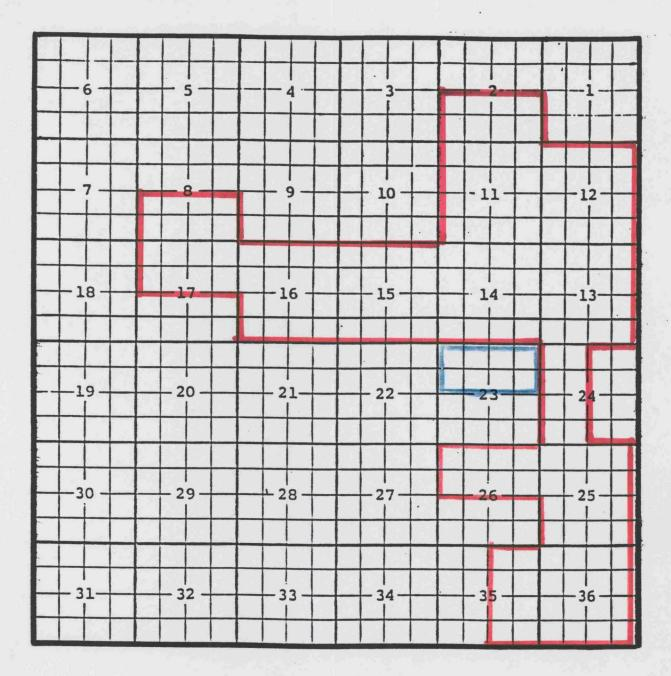
Purpose: One completed gas well capable of producing.

Yates Petroleum Corporation, Engwall 'RL' Federal #3 Location: Unit A, Sec. 4, Township 9 South, Range 26 East, NMPM Completed 09/06/00 in the Wolfcamp formation. Top of perforations: 5484'. Eddy County, New MexicoAnderson; Wolfcamp Oil PoolTOWNSHIP 17 SOUTH, RANGE 28 EAST, NMPM



Purpose: One completed oil well capable of producing.

Ricks Exploration, Inc., Dinah '23' Federal Com. #1 Location: Unit M, Sec. 23, Township 17 South, Range 28 East, NMPM Completed 8/13/96 in the Wolfcamp formation. Top of perforations: 7862'. 48



Eddy County, New Mexico Angel Ranch; Atoka-Morrow Gas Pool TOWNSHIP 19 SOUTH, RANGE 27, NMPM

Purpose: One completed gas well capable of producing.

EOG Resources, Inc., Barbie '23' State Com. #1 Completed 11/29/00 in the Morrow formation. Location: Unit G, Section 23, Township 19 South, Range 27 East, NMPM Top of Morrow perforations 10,491'.

. 6 5 3. 2. 4. 1 T 7 8 . 9 -10 -12--11-1 1 -18 -17-16 15 -14 -13-T 1 19-20 21-22-23-24-. T 1 1 30 29 28 27 26 25 . ł 1 T 31-32 33 36 -35 1

Eddy County, New MexicoArtesia; Glorieta-Yeso Oil PoolTOWNSHIP 17 SOUTH, RANGE 28 EAST, NMPM

Purpose: One completed oil well capable of producing.

Marbob Energy Corporation, 'D' State #10 Location: Unit D, Sec. 36, Township 17 South, Range 28 East, NMPM Completed on 01/13/01 in the Glorieta-Yeso formation. Top of perfs: 4011'.

6				2	<u>1</u>
	8	9	10	11	-12
					-13-
19	20-	21	22	23	24
	29	28	27	26	25
31-	32				36

Eddy County, New Mexico Burton Flat; Strawn, West Gas Pool TOWNSHIP 20 SOUTH, RANGE 27 EAST, NMPM

Purpose: One completed gas well capable producing.

Devon Energy Production Company L.P., Eddy 'FV' State Com. #5 Location: Unit M, Sec. 25, Township 20 South, Range 27 East, NMPM Completed 01/12/00 in the Strawn formation. Top of perforations: 9947'.

6		4		2	·
7	8	9	- 10	11	-12
					-13-
19	20	21	22		24-
	29		27	26	25-
31-	32			- 35	

Eddy County, New Mexico Cedar Lake; Morrow Gas Pool TOWNSHIP 18 SOUTH, RANGE 30 EAST, NMPM

Purpose: One completed gas well capable of producing. EOG Resources, Inc., Sibyl '1' Federal #1 Location: Unit H, Sec. 1, Township 18 South, Range 30 East, NMPM Completed 10/08/00 in the Morrow formation. Top of perforations: 11,498'.

. 5 6 4 . 3-2-1 T 7 8 -9 -10 --11-12-T 1 18 17-16 15. 13-14 -1 1 T Т 19 20 21-22-23-24-1 1 1 1 T 30 . 29. 28. 27. 26. 25. . 1 1

Purpose: One well capable of producing.

32

31-

Pogo Producing Company, Osage #1 Location: Unit J, Sec. 18, Township 20 South, Range 25 East. NMPM Completed on 10/14/00 in the Upper Pennsylvanian formation. Top of perfs: 7580'.

33.

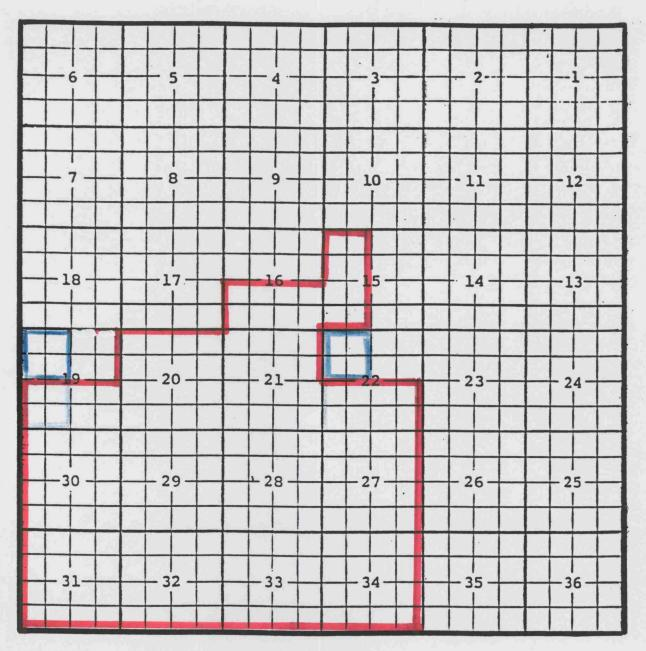
34-

35 -

36 -

Eddy County, New Mexico Dagger Draw; Upper Penn., South Assoc. Pool TOWNSHIP 20 SOUTH, RANGE 25 EAST, NMPM

Eddy County, New Mexico Empire; Pennsylvanian Gas Pool TOWNHSIP 17 SOUTH, RANGE 28 EAST, NMPM

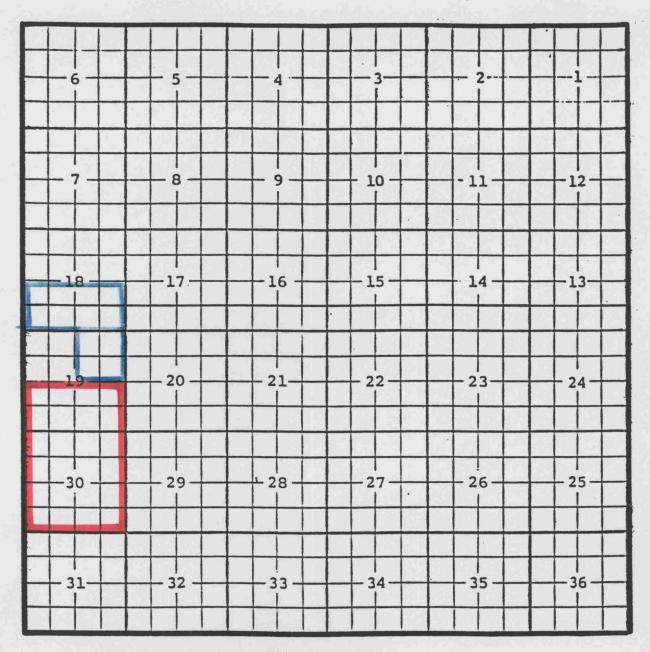


Purpose: Two completed gas wells capable of producing.

1) EOG Resources, Inc., Starbuck '19' Federal Com. #1
Location: Unit C, Sec. 19, Township 17 South, Range 28 East, NMPM
Completed 12/01/00 in the Pennsylvanian formation
Top of perforations: 9695'.
 2) Marbob Energy Corporation, OXY BOC State #1
Location: Unit D, Sec. 22, Township 17 South, Range 28 East, NMPM
Completed 07/08/00 in the Pennsylvanian formation

Top of perforations: 10,021'.

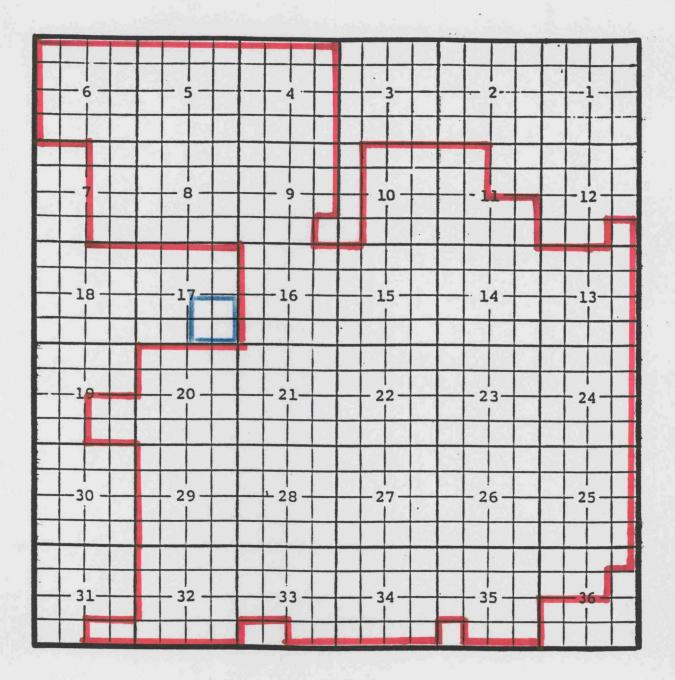
Eddy County, New Mexico Empire; Yeso Oil Pool TOWNSHIP 17 SOUTH, RANGE 29 EAST, NMPM



Purpose: Two completed oil wells capable of producing.

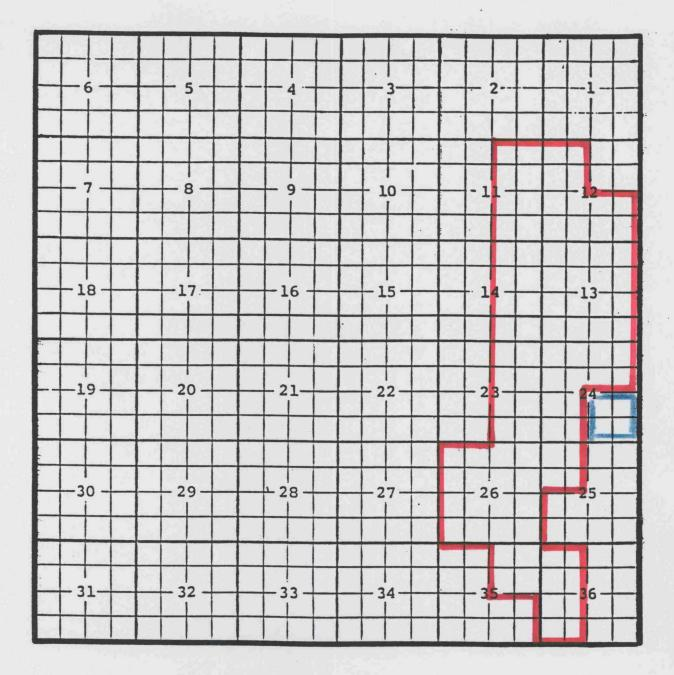
1) Mewbourne Oil Company, Empire '18' Federal #3 Location: Unit P, Sec. 18, Township 17 South, Range 29 East, NMPM Completed 12/16/00 in the Glorieta-Yeso formation. Top of perfs: 3915'.

2) Mewbourne Oil Company, Empire '18' Federal #5 Location: Unit N, Sec. 18, Township 17 South, Range 29 East, NMPM Completed 12/23/00 in the Glorieta-Yeso formation. Top of perfs: 3869'. Eddy County, NM Grayburg-Jackson; (7 Rivers-Queen-Grayburg-San Andres) Oil Pool TOWNSHIP 17 SOUTH, RANGE 29 EAST, NMPM



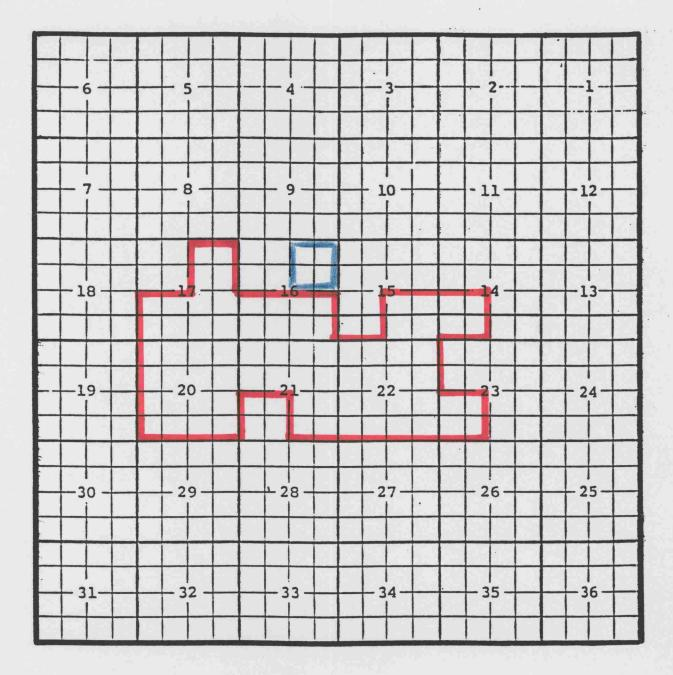
Purpose: One completed oil well capable of producing

Clayton Williams Energy, Inc., Phillips '17' Federal #1 Location: Unit P, Sec. 17, Township 17 South, Range 29 East, NMPM Completed 11/10/00 in the Grayburg-San Andres formation. Top of perfs 2396'. Eddy County, New Mexico Livingston Ridge; Delaware Oil Pool TOWNSHIP 22 SOUTH, RANGE 31 EAST, NMPM




Purpose: One completed oil well capable of producing.

Pogo Producing Company, Getty '24' Federal #11 Location: Unit I, Sec. 24, Township 22 South, Range 31 East, NMPM Completed 01/06/01 in the Delaware formation. Top of perforations: 8260'. Eddy County, New Mexico Loco Hills; Paddock Oil Pool TOWNSHIP 17 SOUTH, RANGE 30 EAST, NMPM



Purpose: One completed oil well capable of producing.

Mack Energy Corporation, Pawnee State #1 Location: Unit G, Sec. 16, Township 17 South, Range 30 East, NMPM Completed 12/21/00 in the Paddock formation. Top of perfs: 4334'. Eddy County, New Mexico Palmillo; Bone Spring, East Oil Pool TOWNSHIP 18 SOUTH, RANGE 29 EAST, NMPM



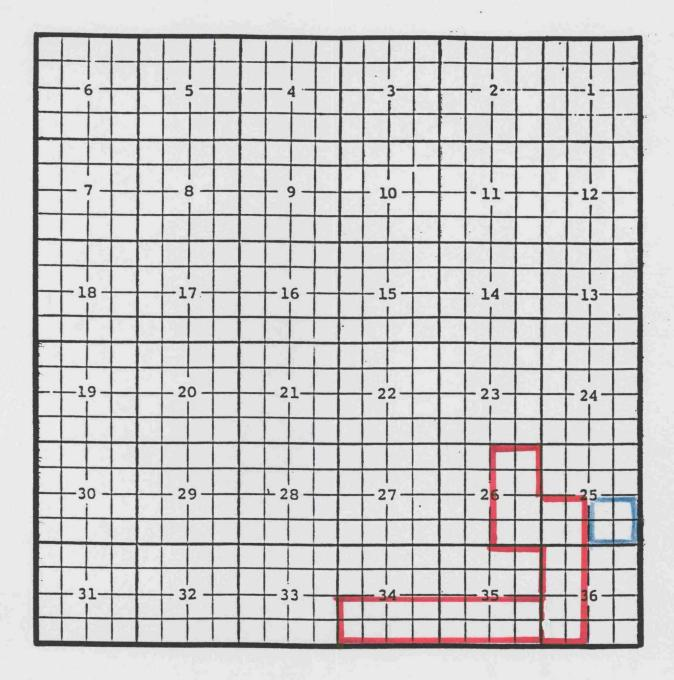
Purpose: One completed oil well capable of producing.

Nearburg Producing Company, Neptune '31' Federal #1 Location: Lot 3, Sec. 31, Township 18 South, Range 29 East, NMPM Completed 11/16/00 in the Bone Spring formation. Top of perfs: 7490'.

6				2	1
7	8	9	10		-12
19	20	21	22		24
	29	28	27	26	25
31	32		34		


Eddy County, New Mexico Pamillo; Bone Spring, Southwest Oil Pool TOWNSHIP 19 SOUTH, RANGE 28 EAST, NMPM

Purpose: One oil well capable of producing. Louis Dreyfus Natural Gas, Turkey Track '2' State #2 Location: Unit F, Sec. 2, Township 19 South, Range 28 East, NMPM Completed 11/21/00 in the Bone Spring formation Top of perfs: 7470'. Eddy County, New Mexico Red Lake; Glorieta-Yeso, Northeast Oil Pool TOWNSHIP 17 SOUTH, RANGE 27 EAST, NMPM



Purpose: One completed oil well capable of producing.

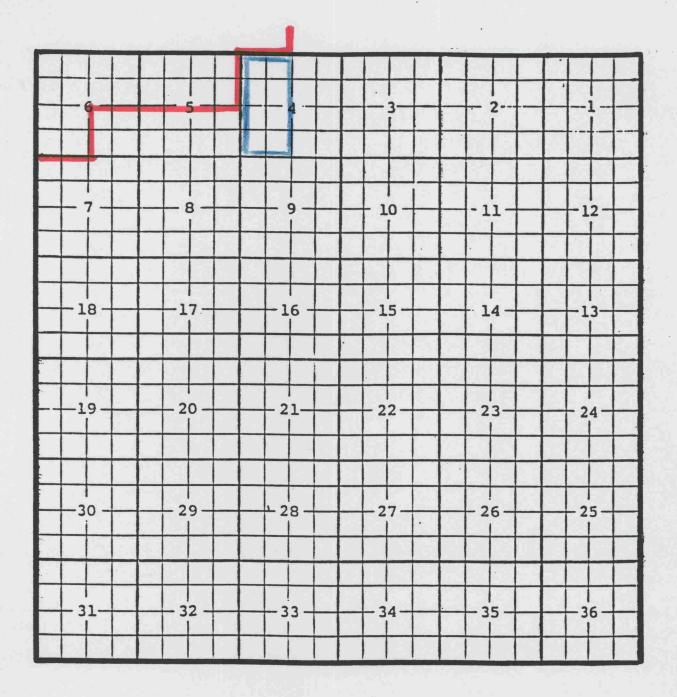
SDX Resources, Inc., Resler State #1 Location: Unit P, Sec. 25, Township 17 South, Range 27 East, NMPM Completed 10/15/00 in the Glorieta-Yeso formation Top of perfs: 3216'.



Eddy County, New Mexico Ross Draw; Wolfcamp Gas Pool TOWNSHIP 26 SOUTH, RANGE 30 EAST, NMPM

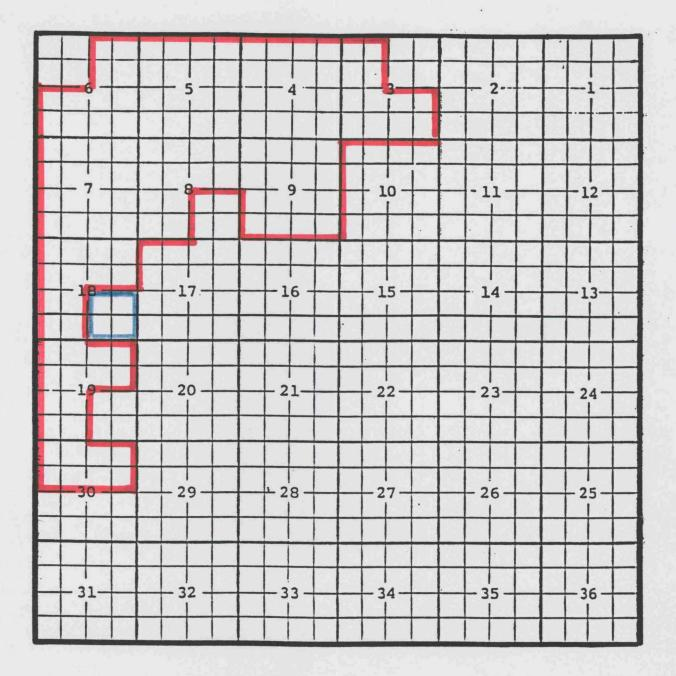
Purpose: One completed gas well capable of producing.

EOG Resources, Inc., El Paso Federal #1 Location: Unit M, Sec. 13, Township 26 South, Range 30 East, NMPM Completed 12/21/00 in the Wolfcamp formation. Top of perfs: 12,882'. Eddy County, New Mexico Sheep Draw; Strawn Gas Pool TOWNSHIP 23 SOUTH, RANGE 26 EAST, NMPM



Purpose: One completed gas well capable of producing.

Louis Dreyfus Natural Gas, Happy Valley '4' Federal #22 Location: Unit F, Sec. 4, Township 23 South, Range 26 East, NMPM Completed 11/12/00 in the Strawn formation Top of perfs: 10,226'. Eddy County, New Mexico Shugart; Bone Spring, North Oil Pool TOWNSHIP 18 SOUTH, RANGE 31 EAST, NMPM



Purpose: One completed oil well capable of producing. Mewbourne Oil Company, Shugart '18' Federal #2 Location: Unit O, Sec. 18, Township 18 South, Range 31 East, NMPM Completed 12/13/00 in the Bone Spring formation Top of perfs: 7656'.