

Ofc: (915) 684-9819 Fax: (915) 682-2601

February 26, 2001

J. Patrick Corrigan PO Box 2410 Vera Beach, Florida 32961

Via Certified Mail

Re: Chesapeake's proposed Nellie 1-21 well, N2/SE4 of Section 21, T-16-S,

R-37-E, Lea County, New Mexico

Dear Mr. Corrigan,

Chesapeake Operating, Inc. hereby proposes to drill the captioned well to a total depth of 12,000 feet to test the Strawn Formation. The well will be drilled at a location in the N2/SE4 of Section 21, T-16S-S, R-37-E, Lea County, New Mexico.

Attached is Cheasapeake's AFE reflecting dry-hole costs of \$1,119,000, and completed well costs of \$1,706,000. You are the record title owner of 2.50 mineral acres in the proposed 80-acre unit. Chesapeake offers you the opportunity to participate in the drilling of the Nellie 1-21 well with a working interest of 3.125% and a proportionate dryhole cost of \$34,968.75

Should you elect to participate, please sign the attached AFE and return it to me at your earliest convenience. Upon receipt, a Joint Operating Agreement will be forwarded for signature.

	ave any othertions, please call the undersioned	COMPLETE THIS SECTION ON DELIVERY
L	SENDER: COMPLETE THIS SECTION	CUMPLETE THIS SECTION ON BELINEAT
	 Complete items 1, 2, and 3. Also complete item 4 if Restricted Delivery is desired. Print your name and address on the reverse 	A. Received by (Please Print Clearly) B. Date of Delivery
	so that we can return the card to you. Attach this card to the back of the mailpiece, or on the front if space permits.	C. Signature
	Article Addressed to:	D. is delivery address different from item 1? Yes if YES, enter delivery address below: No
Dì	J. Patrick Corrigan	
Ξn	PO Box 2410	
	Vera Beach, FL 32961	3. Service Type Cartified Mail
		☐ Registered ☐ Return Receipt for Merchandisa ☐ C.O.D.
		<u> </u>
	Article Number (Copy from service label) 7006	☐ Insured Mail ☐ C.O.D.

BEFORE THE OIL CONSERVATION DIVISION

Case No.12660 Exhibit No.__2
Submitted By:

Chesapeake Inc.
Hearing Date: May 31, 2001

در



Ofc: (915) 684-9319 Fax: (915) 682-2601

February 26, 2001

Coates Energy Trust Coates Energy Interests Att: Ms. Sherry Green PO Box 171717 San Antonio, Texas 78217

Via Certified Mail

Re:

Chesapeake's proposed Nellie 1-21 well, N2/SE4 of Section 21, T-16-S, R-37-E, Lea County, New Mexico


Dear Ms. Green,

Chesapeake Operating, Inc. hereby proposes to drill the captioned well to a total depth of 12,000 feet to test the Strawn Formation. The well will be drilled at a location in the N2/SE4 of Section 21, T-16S-S, R-37-E, Lea County, New Mexico.

Attached is Cheasapeake's AFE reflecting dry-hole costs of \$1,119,000, and completed well costs of \$1,706,000. Coates entities are the record title owners of 1.25 mineral acres, collectively, in the proposed 80-acre unit. Chesapeake offers Coates the opportunity to participate in the drilling of the Nellie 1-21 well with a working interest of 0.78125% and a proportionate dryhole cost of \$8,742.19.

Should Coates elect to participate, please have the appropriate party(ies) sign the attached AFE and return it to me at your earliest convenience. Upon receipt, a Joint Operating Agreement will

be fo	SENDER: COMPLETE THIS SECTION	COMPLETE THIS SECTION ON DELIVERY
If yo Lynd	Complete items 1, 2, and 3. Also completem 4 if Restricted Delivery is desired. Print your name and address on the reve	A. Received by (Please Print Clearly) S. Date of Delivery
	so that we can return the card to you. Attach this card to the back of the mails or on the front if space permits.	iece, X
	1. Article Addressed to:	D. is defivery address different from item 17
	Coates Energy Trust Coates Energy Interests	
DM:1 Enclo	ATTN: Sherry Green PO Box 171717 San Antonio, TX 78217	3. Service Type Miles Certified Mail Express Mail Registered Return Receipt for Merchandise Insured Mail C.O.D.
		4. Restricted Delivery? (Extra Fee) Yes
	2. Article Number (Copy from service label)	1000 0520 0024 4313 8454
	PS Form 3811, July 1999	Domestic Return Receipt 102595-00-M-0952



Ofc: (915) 684-9819 Fax: (915) 682-2601

February 26, 2001

Bandera Minerals, L.L.C. Bandera Minerals I, L.L.C. Bandera Minerals II, L.L.C. Att: Ms. Connie B. Gibson PO Box 701228 Tulsa, Oklahoma 74170-1228

Via Certified Mail

Re: Chesapeake's proposed Nellie 1-21 well, N2/SE4 of Section 21, T-16-S, R-37-E, Lea County, New Mexico


Dear Sir or Madam:,

Chesapeake Operating, Inc. hereby proposes to drill the captioned well to a total depth of 12,000 feet to test the Strawn Formation. The well will be drilled at a location in the N2/SE4 of Section 21, T-16S-S, R-37-E, Lea County, New Mexico.

Attached is Cheasapeake's AFE reflecting dry-hole costs of \$1,119,000, and completed well costs of \$1,706,000. The Bandera entities are the record title owners of 1.2375 mineral acres, collectively, in the proposed 80-acre unit. Chesapeake offers Bandera the opportunity to participate in the drilling of the Nellie 1-21 well with a collective working interest of 1.54687% and a proportionate dryhole cost of \$17,309.48

Should Bandera elect to participate, please have the appropriate party(ies) sign the attached AFE and return it to me at your earliest convenience. Upon receipt, a Joint Operating Agreement will

be fo	SENDER: COMPLETE THIS SECTION	COMPLETE THIS SECTION ON DELIVERY
If yo Lync	Complete items 1, 2, and 3. Also complete item 4 if Restricted Delivery is desired.	A. Received by (Please Print Clearly) E. Date of Delivery
	 Print your name and address on the reverse so that we can return the card to you. Attach this card to the back of the mailplece, or on the front if space permits. 	C. Signature X Agent Addressee
	1. Article Addressed to:	D. Is delivery address different from item 1?
DM:	Bandera Minerals LLC ATTN: Connie B. Gibson	
Encl	PO Box 701228 Tulsa, OK 74170-1228	3. Service Type Cartified Mail
		4. Restricted Delivery? (Extra Fee)
	2. Article Number (Copy from service lebel) 7000	0520 0024 4313 8461
	DO T 2011 () (COD D	Darvin Canaint some an islance



Ofc: (915) 684-9819 Fax: (915) 682-2601

February 26, 2001

Patsy Nae Walker 17 Sutter Street Folsom, California 95603

Via Certified Mail

Re:

Chesapeake's proposed Nellie 1-21 well, N2/SE4 of Section 21, T-16-S, R-37-E, Lea County, New Mexico


Dear Ms. Walker,

Chesapeake Operating, Inc. hereby proposes to drill the captioned well to a total depth of 12,000 feet to test the Strawn Formation. The well will be drilled at a location in the N2/SE4 of Section 21, T-16S-S, R-37-E, Lea County, New Mexico.

Attached is Cheasapeake's AFE reflecting dry-hole costs of \$1,119,000, and completed well costs of \$1,706,000. You are the record title owner of 0.0156 mineral acres in the proposed 80-acre unit. Chesapeake offers you the opportunity to participate in the drilling of the Nellie 1-21 well with a working interest of 0.01953% and a proportionate dryhole cost of \$218.54

Should you elect to participate, please sign the attached AFE and return it to me at your earliest convenience. Upon receipt, a Joint Operating Agreement will be forwarded for signature.

SENDER: COMPLETE THIS SECTION	COMPLETE THIS SECTION ON DELIVERY
 Complete items 1, 2, and 3. Also complete item 4 if Restricted Delivery is desired. Print your name and address on the re- 	
so that we can return the card to you.	C. Signature
Attach this card to the back of the mailpiece, or on the front if space permits.	
	LJ Addressee
Article Addressed to:	D. Is delivery address different from item 1? Yes
	If YES, enter delivery address below: No
Patsy Nae Walker	
17 Sutter Street	
Folsome, CA 95603	3. Service Type
	Certified Mail
	☐ Registered ☐ Return Receipt for Merchandise
	☐ Insured Mail ☐ C.O.D.
	4. Restricted Delivery? (Extra Fee)
Article Number (Copy from service label)	1880 0520 0024 4313 8492
PS Form 3811, July 1999	Domestic Return Receipt 102595-00-M-0952



Ofc: (915) 684-9819 Fax: (915) 682-2601

February 26, 2001

Maecenas Minerals, L.L.P. Att: Ms. Linda Buckner PO Box 176 Abilene, Texas 79604

Via Certified Mail

Re: Chesapeake's proposed Nellie 1-21 well, N2/SE4 of Section 21, T-16-S, R-37-E, Lea County, New Mexico


Dear Ms. Buckner,

Chesapeake Operating, Inc. hereby proposes to drill the captioned well to a total depth of 12,000 feet to test the Strawn Formation. The well will be drilled at a location in the N2/SE4 of Section 21, T-16S-S, R-37-E, Lea County, New Mexico.

Attached is Cheasapeake's AFE reflecting dry-hole costs of \$1,119,000, and completed well costs of \$1,706,000. Maecenas is the record title owner of 0.189 mineral acres in the proposed 80-acre unit. Chesapeake offers Maecenas the opportunity to participate in the drilling of the Nellie 1-21 well with a working interest of 0.23625% and a proportionate dryhole cost of \$2,643.64

Should Maecenas elect to participate, please have the appropriate party(ies) sign the attached AFE and return it to me at your earliest convenience. Upon receipt, a Joint Operating Agreement will be forwarded for signature.

you ynd:	SENDER: COMPLETE THIS SECTION	COMPLETE THIS SECTION ON DELIVERY
, 	 Complete items 1, 2, and 3. Also complete item 4 if Restricted Delivery is desired. Print your name and address on the reverse so that we can return the card to you. Attach this card to the back of the mailpiece, or on the front if space permits. 	A. Received by **Please Print Clearly** B. Date of Delivery C. Signature X
E:z	1. Article Addressed to: Maecanes Minerals	If YES, enter delivery address below:
ncio	ATTN: Linda Buckner PO Box 176 Abilene, TX 79604	☐ insured Mall ☐ C.O.D.
ncia	PO Box 176 Abilene, TX 79604	☐ Certified Mail ☐ Express Mail ☐ Registered ☐ Return Receipt for Merchandled



Ofc: (915) 684-9819 Fax: (915) 682-2601

February 26, 2001

KEC Acquisition Corp. 700 Louisiana Houston, Texas 77002

Via Certified Mail

Re:

Chesapeake's proposed Nellie 1-21 well, N2/SE4 of Section 21, T-16-S, R-37-E, Lea County, New Mexico


Dear Sir or Madam:,

Chesapeake Operating, Inc. hereby proposes to drill the captioned well to a total depth of 12,000 feet to test the Strawn Formation. The well will be drilled at a location in the N2/SE4 of Section 21, T-16S-S, R-37-E, Lea County, New Mexico.

Attached is Cheasapeake's AFE reflecting dry-hole costs of \$1,119,000, and completed well costs of \$1,706,000. KEC is the record title owner of 0.2625 mineral acres in the proposed 80-acre unit. Chesapeake offers KEC the opportunity to participate in the drilling of the Nellie 1-21 well with a working interest of 0.23625% and a proportionate dryhole cost of \$3,671.72

Should KEC elect to participate, please have the appropriate party(ies) sign the attached AFE and return it to me at your earliest convenience. Upon receipt, a Joint Operating Agreement will be forwarded for signature.

•	SENDER: COMPLETE THIS SECTION	COMPLETE THIS SECTION ON DELIVERY
-y	 Complete items 1, 2, and 3. Also complete item 4 if Restricted Delivery is desired. Print your name and address on the revers so that we can return the card to you. 	C. Signature
	Attach this card to the back of the mailplet or on the front if space permits.	De, Addresser
	1. Article Addressed to:	D. Is delivery actiress different from item 1? Yes If YES, enter delivery address below: No
1	KEC Acquisition Corp 700 Louisiana	
1	Houston, TX 77002	3. Service Type
	,	Certified Mail
	·	Registered Return Receipt for Merchandise
	Article Number (Copy from service label) 70	Registered Return Receipt for Merchandise



Ofc: (915) 684-9819 Fax: (915) 682-2601

February 26, 2001

Republic Royalty Company Att: Ms. Terri Farmer 3738 Oaklawn Ave., Ste. 300 Dallas, Texas 75219

Via Certified Mail

Re:

Chesapeake's proposed Nellie 1-21 well, N2/SE4 of Section 21, T-16-S, R-37-E, Lea County, New Mexico

Dear Ms. Farmer,

Chesapeake Operating, Inc. hereby proposes to drill the captioned well to a total depth of 12,000 feet to test the Strawn Formation. The well will be drilled at a location in the N2/SE4 of Section 21, T-16S-S, R-37-E, Lea County, New Mexico.

Attached is Cheasapeake's AFE reflecting dry-hole costs of \$1,119,000, and completed well costs of \$1,706,000. Republic is the record title owner of 0.743 mineral acres in the proposed 80-acre unit. Chesapeake offers Republic the opportunity to participate in the drilling of the Nellie 1-21 well with a working interest of 0.92875% and a proportionate dryhole cost of \$10,392.71

Should Republic elect to participate, please have the appropriate party(ies) sign the attached AFE and return it to me at your earliest convenience. Upon receipt, a Joint Operating Agreement will be forwarded for signature.

SENDER: COMPLETE THIS SECTION	COMPLETE THIS SECTION ON DELIVERY
Complete items 1, 2, and 3. Also complete item 4 if Restricted Delivery is desired.	A. Received by (Please Print Clearly) B. Date of Delivery
 Print your name and address on the reverse so that we can return the card to you. Attach this card to the back of the malipiece, or on the front if space permits. 	C. Signature Agent Addressee
Article Addressed to:	D. Is delivery address different from item 1?
Republic Royalty Company ATTN: Terri Farmer	
3738 Oaklawn Ave, Ste 300 Dallas, TX 75219	3. Service Type Certified Mail
	☐ Insured Mail ☐ C.O.D.
	,
Article Number (Copy from service label) 7000	Insured Mail C.O.D. 4. Restricted Delivery? (Extra Fee) Yes