# NOTICE OF PUBLICATION STATE OF NEW MEXICO OIL CONSERVATION COMMISSION

The Oil Conservation Commission of New Mexico pursuant to law, hereby gives notice of hearing to be held February 2th.

1948, at 10:00 o'clock a.m. on said date at Santa Fe. New Mexico:

THE TEXAS COMPANY and VORA V. HARTLEY.

Petitioners.

No. //7

VS.

HAROLD HURD, et al.

Respondents.

#### STATE OF NEW MEXICO TO:

Harold Hurd; Monument Townsite Company; Ed Holland; B.M. Kechane;
Marianne Kechane; Bernard Patrick Kechane; B. M. Kechane, Guardian
of the estates of Marianne Kechane and Bernard Patrick Kechane;
Margie T. Roland; L. R. Hammond; C. A. Scheurich; Nelle G.
Scheurich; Abner M. Jack, Guardian of the estate of E. E. Jack,
incompetent; Edith L. Jack, Guardian of the estate of W. H. Jack,
a minor; Joy Mabel Mattix; A. W. Hockenhull; T. B. Cavender;
W. W. Mayes; the heirs of Elizabeth A. Anderson, deceased, Mariah
McCullough, deceased, and her heirs unknown; J. L. Reed; David
Reed, deceased, and his heirs unknown; Sarah Reed, a widow; Tola
Joiner; Etta Snyder; Clara Root; LeRoy Reed; Carl Hamby; Gusta
Shipman; Robert Spencer; Pearl Poulson; Elizabeth Lee; Katie
Jordan; Margaret Goff; Vivian Griner; Lillian M.G. Proffitt;
Wylie Griner; Melvin Griner; Guy Griner; Edgar Grant Lawrence;
Georgia Reed Shaw; William Floyd Reed; Claude Reed; Evelyn Reed

Lovell; Elizabeth Reed Douthitt; Bertie Whitmire; Margaret Whitmire Baker Dye; Allen M. Whitmire; Roy Whitmire; J. Dell Barber; Owen Hood; John Hood; Mary Hood Dalton; John J. Reed; Fannie Reed Williamson; Leona Camp; Emma Reed Jennie; Lester Jennie; James L. Reed; Leona B. Reed Camp; Lizzie Reed Bowman; George W. Reed; Benjamin A. Reed; and all unknown heirs, living or dead of Elizabeth A. Anderson, deceased.

NOTICE IS HEREBY GIVEN to you and each of you that The Texas Company and Vora V. Hartley, Petitioners, have filed an application and Petition with the Oil Conservation Commission of New Mexico, for the issuance of an Order requiring the pooling of all tracts of land in the NEINE of Section 32, Township 19 South, Range 37 East, N.M.P.M. for the purpose of production of crude petroleum oil and natural gas: that The Texas Company be designated as the producer of said unit; that the pooling Order be made effective as to all strata or any stratum or strata; that The Texas Company's Cook No. 1 Well located upon said  $NE_{4}^{\frac{1}{2}}NE_{4}^{\frac{1}{2}}$  of Section 32, Township 19 South, Range 37 East, N.M.P.M. be assigned a full 40-acre unit allocation for production; and that The Texas Company be required to make royalty payment to all owners of interests in said 40-acre unit in the same ratio as each such owners' interest bears to the area of the full unit.

Attorneys for the Petitioners are E. R. Wright of Santa Fe, New Mexico for The Texas Company, and Earl E. Hartley of Clovis, New Mexico, for Vora V. Hartley.

GIVEN under the seal of said Commission at Santa Fe,
New Mexico, on January \_\_\_\_\_ 1948.

STATE OF NEW MEXICO
OIL CONSERVATION COMMISSION

R. R. Spurrier, Secretary

TO: OIL CONSERVATION COMMISSION STATE OF NEW MEXICO SANTA FE, NEW MEXICO

RE: The Texas Co.-Cook No. 1, Unit A. NE NE 32-19S-37E, Eunice-Monument Pool, Lea County, N.M.

The Texas Company and Vora V. Hartley,

Petitioners,

-V:S-

Harold Hurd; Monument Townsite Company; Ed Holland; B. M. Keohane; Marianne Keohane; Barnard Patrick Keohane; Margie T. Roland; Heirs of Elizabeth A. Anderson, Deceased; and All Unknown Claimants of Interests in the Premises Adverse to Petitioners,

Respondents.

#### FETITION FOR HEARING ON REQUESTED POOLING ORDER

Comes now Vora V. Hartley, by her attorney, Earl E. Hartley, and The Texas Company by its attorney, E. R. Wright, and for their Petition and Request, state:

I

That The Texas Company is a Delaware Corporation authorized to do business in the State of New Mexico; that said Company is the owner of an Oil and Gas Lease covering 36 acres of the NELNEL Sec. 32, Township 19 South, Range 37 East, N.M.P.M., with a producing well thereon as described in the above hearing, and that the royalty owners under said lease are as follows:

- Harold Hurd, J. P. White Building, Roswell, New Mexico. L. R. Hammond, 1112 Gidding St., Clovis, New Mexico. C. A. Scheurich, Box 430, Clovis, New Mexico.
- 2.
- 3.
- Nelle G. Scheurich, Box 430, Clovis, New Mexico. E. E. Jack, Incompetent c/o Abner M. Jack, Gdn., 5. Scooba, Miss.
- W. H. Jack, Minor c/o Edith L. Jack, Gdn., 135 Columbia Drive, Tenefly, New Jersey. Joy Mabel Mattix, c/o C. A. Scheurich, Clovis, New Mexico. 6.
- 7.
- 8. A. W. Hockenhull, c/o Clovis Nat'l Bank, Clovis, N. M.
- T. B. Cavender, 1008 Calhoun St., Clovis, New Mexico. W. W. Mayes, 122 S. Princeton St., Albuquerque, N. M. 9.
- 11. / Ed Holland, c/o Union Oil & Mining Co., Alexander Bldg., Abilene Texas.

- 12. B. M. Keohane, Guardian of the Estates of Marianne Keohane, and Bernard Patrick Keohane, Box 522, Roswell, New Mexico.
- 13. Margie T. Roland, Box 1013, Roswell, New Mexico.

#### II

That Vora V. Hartley is the fee simple owner of two acres in the Southwest corner of the NE<sup>1</sup>/<sub>4</sub>NE<sup>1</sup>/<sub>4</sub> of said Section 32; being more particularly described as follows:

Beginning at the SW corner of said NE+NE+; thence East 295 feet; thence North 295 feet; thence West 295 feet; thence South 295 feet to place of beginning;

That said Vora V. Hartley and her husband have executed a lease in favor of The Texas Company covering the said two acres; being an Oil and Gas Lease and effective for all purposes as of February 1. 1937.

#### III

Petitioner is now informed that at the time of her death on or about December 6, 1932, one Elizabeth A. Anderson claimed to own two acres in said NE<sup>1</sup>/<sub>4</sub>NE<sup>1</sup>/<sub>4</sub> of Section 32, or an interest therein, being more particularly described as follows:

Beginning 676 feet West of the SE corner of said NE<sup>1</sup>/<sub>4</sub>NE<sup>1</sup>/<sub>4</sub>; thence North 420 feet; thence West 210 feet; thence South 420 feet; thence East 210 feet to place of beginning;

That the names and addresses of the heirs of Elizabeth A. and/or their assigns.
Anderson/as presently known to the best of our knowledge are as follows:

Mariah McCullough, Deceased and her heirs unknown.

J. L. Reed, Lovington, New Mexico.

David Reed, Deceased and his heirs unknown.

Sarah Reed, a Widow, c/o Oscar Donham, Carl Junction, Missouri
Jewell Donham, Carl Junction, Missouri.

Iola Joiner, Commerce, Oklahoma

Etta Snyder, Augusta, Montana

Clara Root, Beloit, Kansas

LeRoy Reed, Commerce, Oklahoma.

Carl Hamby, Rt. 3, Box 392, Watsonville, Cal.

Gusta Shipman, 3706 South 16th St., Omaha, Nebraska.

Robert Spencer, c/o Iola Joiner, Commerce, Oklahoma.

Pearl Poulson, Morgan Park Station, Duluth, Minn.

Elizabeth Lee, 316 No. Harlem, Joplin, Mo.

Katie Jordan, 316 No. Harlem, Joplin, Mo.

Margaret Goff, 334½ Third Ave. West, Kalispell, Montana

Vivian Griner, General Delivery, Seneca, Mo. Lillian M. G. Proffitt, 223 No. Sacramento Blvd., Chicago, Ill. Wylie Griner, General Delivery, Seneca, Mo. Melvin Griner, 1020 James St., Carthage, Mo. Guy Griner, Address unknown
Edgar Grant Lawrence, Chautauqua County, Kansas.
Georgia Reed Shaw, 3412 Adams St.; Granite City, Ill.
William Floyd Reed, c/o Russell Pray, 2112 E. Warne, St. Louis, Missouri Claude Reed, Address Unknown. Evelyn Reed Lovell, 1620 Central St., Kansas City, Missouri. Elizabeth Reed Douthitt, Box 254, Roswell, N. M. Bertie Whitmire, Sullivan, Missouri. Margaret Whitmire Baker Dye, 4045 W. Pine St., St. Louis, Mo. Allen M. Whitmire, Sullivan, Mo. Roy Whitmire, St. Clair, Mo. J. Dell Barber, Colorado City, Texas Owen Hood, 2121 Blake St., Berkeley, Cal. John Hood, 557 - 22nd St., Oakland, Cal. Mary Hood Dalton, 201 Wellington Ave., Concord, Cal. John J. Reed, New Haven, Missouri. Fannie Reed Williamson, St. Clair, Missouri. Leona Camp, Artesia, New Mexico. Emma Reed Jennie, Turley, Oklahoma. Lester Jennie, Turley, Oklahoma. James L. Reed, Lovington, New Mexico. Leona B. Reed Camp, Artesia, New Mexico. Lizzie Reed Bowman, St. Clair, Missouri. George W. Reed, Rt. 4, Sullivan, Missouri. Benjamin A. Reed, St. Clair, Missouri.

That no Oil or Gas Lease covering said two acres has ever been executed and that no pro-rata share of production is assigned to said two acres at this time.

IV

That to avoid waste and unnecessary increase of the cost of the products to the ultimate consumer and to avoid depriving or tending to deprive your Petitioner of the opportunity to recover its fair and equitable share of the crude petroleum oil and natural gas in the pool, it is necessary that the entire 40 acres included in said NE½NE½ of Section 32, Township 19 South, Range 37 East, N.M.P.M., be pooled or unitized and produced as a single unit as to all strata or any stratum or strata.

In this connection Petitioner shows that effective August 1, 1936, this Honorable Commission adopted its Order No. 33 known as the "Monument Proration Order" to which order reference is here made and which prescribes the spacing of wells and allocation of

allowable production from the Monument Pool in which this lease is located.

WHEREFORE, PETITIONERS PRAY that the Oil Conservation Commission issue an order requiring the pooling of all tracts in said NETNET Section 32, Township 19 South, Range 37 East, N.M.P.M., for the purpose of the production of crude petroleum oil and natural gas; that The Texas Company be designated as the Producer of said unit; that the pooling order be made effective as to all strata or any stratum or strata; and that The Texas Co. - Cook No. 1 well described in the heading hereof be assigned a full 40-acre unit allocation for production; and that The Texas Company be required to make royalty payments to all owners of interests in said 40-acre unit in the same ratio as each such owner's interest bears to the area of the full unit.

PETITIONERS FURTHER PRAY that service of Notice of Hearing on this Petition and Request be made by publication and that the Hearing be set at as early a date as said publication may be complete and as may be convenient to the Commission.

Earl E. Hartley Attorney for Petitioner

Clovis, New Mexico

THE TEXAS COMPANY

Attorney

E. R. Wright / Attorney for The Texas Company.

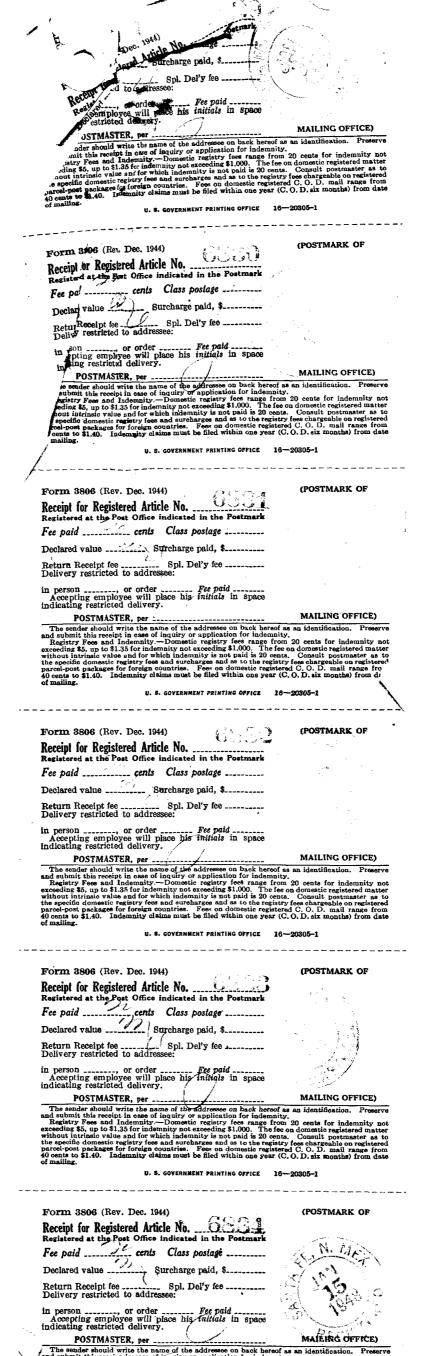
STATE OF NEW MEXICO COUNTY OF SANTA FE

On this day personally appeared before me E. R. Wright who after being by me duly sworn deposes and says:

That he is Attorney of record of Petitioner, The Texas Company, and as such is duly authorized by it to make this affidavit in its behalf; that he has read the foregoing petition and is cognizant of the contents thereof, and that the facts therein set forth are true and correct.

SUBSCRIBED AND SWORN TO BEFORE ME this day of

Dorothy County.



The sender should write the name of the addressee on back hereof as an identification. Preserved a submit this receipt in case of inquiry or application for indemnity.

Registry Fees and Indemnity—Domestic registry fees range 20 cents for indemnity not acceeding \$1.00 cents for indemnity not acceeding \$1.00 cents for indemnity is not acceeding \$1.00 cents for indemnity in not acceeding \$1.00 cents for indemnity is not acceeding \$1.00 cents for indemnity in not acceeding \$1.00 cents for indemni

ree paid cents Class postage	
Fee paid cents Class postage Declared value Surcharge paid, \$	
Return Receipt fee Spl. Del'y fee Delivery restricted to addressee:	i ma
in person, or order Fee paid Accepting employee will place his initials in space indicating restricted delivery.	
POSTMASTER, per The sender should write the name of the addressee on back hereof	MAILING OFFICE)
and submit this receipt in case of inquiry or application for indemnity.  Registry Fees and Indemnity.—Domestic registry fees range from acceeding \$5, up to \$1.35 for indemnity not exceeding \$1,000. The fee without intrinsic value and for which indemnity is not paid is 20 cent the specific domestic registry fees and surcharges and as to the registry parcel-post packages for foreign countries. Fees on domestic register 40 cents to \$1.40. Indemnity claims must be filed within one year (of mailing.	
U. S. GOVERNMENT PRINTING OFFICE 16	20305-1
Form 3806 (Rev. Dec. 1944)  Receipt for Registered Article No.	(POSTMARK OF
Receipt for Registered Article No.	
Fee paid cents Class postage Declared value Surcharge paid, \$	
Return Receipt fee Spl. Del'y fee Delivery restricted to addressee:	
•	
n person, or order Fee paid Accepting employee will place his initials in space ndicating restricted delivery.	
, per	MAILING OFFICE)
the name of the addressee on back hereof a case of inquiry or application for indemnity, emnity.—Domestic registry fees range from 5 for indemnity not exceeding \$1,000. The fees and for which indemnity is not paid is 20 cents of the control of th	is an ucatineation. Preser i 20 cents for indemnity in on domestic registered matt i. Consult postmaster as y fees chargeable on register of C. O. D. mail range fro i. O. D. six months) from da
U. S. GOVERNMENT PRINTING OFFICE 16-	-20305-1
	~ ~ ~ ~ ~ ~ ~ ~ ~ ~ ~ ~ ~ ~ ~ ~ ~ ~ ~ ~
Form 3806 (Rev. Dec. 1944)	(POSTMARK OF
Receipt for Registered Article No.	
Fee paid 22 cents Class postage	
Declared value Surcharge paid, \$ Spl. Del'y fee	
Delivery restricted to addressee:	Newson.
n person, or order Fee paid Accepting employee will place his initials in space ndicating restricted delivery.	
POSTMASTER, per	MAILING OFFICE)
The sender should write the name of-the addressee on back hereof a und submit this receipt in case of inquiry or application for indemnity. Registry Fees and Indemnity.—Domestic registry fees range from xeceding \$5, up to \$1.35 for indemnity not exceeding \$1.000. The fee without intrinsic value and for which indemnity is not paid is 20 cent whe specific domestic registry fees and surcharges and as to the registry arcel-post packages for foreign countries. Fees on domestic register (0 cents to \$1.40. Indemnity claims must be filed within one year (0 finaling.	n. 20 cents for indemnity r on domestic registered matt s. Consult postmaster as y fees chargeable on register ed C. O. D. mail range fro J. O. D. six months) from de
_	-20305-1
Receipt for Registered Article No.  Registered at the Post Office indicated in the Postmark  Fee paid cents Class postage	(POSTMARK OF
Receipt for Registered Article No. Registered at the Post Office indicated in the Postmark Fee paid cents Class postage Declared value Surcharge paid, \$	(POSTMARK OF
Receipt for Registered Article No. Registered at the Fost Office indicated in the Postmark Fee paid cents Class postage Declared value Surcharge paid, \$	(POSTMARK OF
Receipt for Registered Article No. Registered at the Fost Office indicated in the Postmark Fee paid cents Class postage Declared value Surcharge paid, \$ Return Receipt fee Spl. Del'y fee Delivery restricted to addressee:	(POSTMARK OF
Receipt for Registered Article No. Registered at the Post Office indicated in the Postmark Fee paid	
Receipt for Registered Article No.  Registered at the Post Office indicated in the Postmark  Fee paid	MAILING OFFICE)
Receipt for Registered Article No.  Registered at the Fost Office indicated in the Postmark  Fee paid	MAILING OFFICE)
Receipt for Registered Article No. Registered at the Post Office indicated in the Postmark Fee paid	MAILING OFFICE) as an identification. Preser a 20 cents for indemnity r on domestic registered mat. Consult postmaster as y fees chargeable on register de C. O. D. mail range fr c, O. D. six months) from di -20305-1
Receipt for Registered Article No. Registered at the Post Office indicated in the Postmark Fee paid	MAILING OFFICE)  Is an identification. Preser  I 20 cents for indemnity r  20 cents for indemnity r  20 cents for indemnity r  20 consult postmaster as  y fees chargeable on register  ed C. O. D. mail range fre  O, O. D. six months) from di
Receipt for Registered Article No. Registered at the Post Office indicated in the Postmark Fee paid	MAILING OFFICE) as an identification. Preser a 20 cents for indemnity r on domestic registered mat. Consult postmaster as y fees chargeable on register de C. O. D. mail range fr c, O. D. six months) from di -20305-1
Receipt for Registered Article No. Registered at the Fost Office indicated in the Postmark Fee paid	MAILING OFFICE) as an identification. Preser a 20 cents for indemnity r on domestic registered mat. Consult postmaster as y fees chargeable on register de C. O. D. mail range fr c, O. D. six months) from di -20305-1
Receipt for Registered Article No. Registered at the Post Office indicated in the Postmark Fee paid	MAILING OFFICE) as an identification. Preser a 20 cents for indemnity r on domestic registered mat. Consult postmaster as y fees chargeable on register de C. O. D. mail range fr c, O. D. six months) from di -20305-1
Receipt for Registered Article No. Registered at the Post Office indicated in the Postmark Fee paid	MAILING OFFICE) as an identification. Preser a 20 cents for indemnity r on domestic registered mat. Consult postmaster as y fees chargeable on register de C. O. D. mail range fr c, O. D. six months) from di -20305-1
Receipt for Registered Article No. Registered at the Fost Office indicated in the Postmark Fee paid	MAILING OFFICE) as an identification. Preser a 20 cents for indemnity r on domestic registered mat. Consult postmaster as y fees chargeable on register de C. O. D. mail range fr c, O. D. six months) from di -20305-1
Receipt for Registered Article No. Registered at the Fost Office indicated in the Postmark Fee paid	MAILING OFFICE)  as an identification. Pressure a 20 cents for indemnity on domestic registered mat. s. Consult postmaster as y fees chargeable on register det. O. D. mail range from the consultation of the
The sender should write the name of the shiresees on back hereof a and submit this receipt in case of inquiry or application for indomnity. Registry Fees and Indomnity.—Domestic egistry fees range from the street of the street	MAILING OFFICE)  The an identification. Preserved to a 20 cents for indemnity a on domestic registered mathematical consultation of the consultati
Receipt for Registered Article No. Registered at the Rost Office indicated in the Postmark Fee paid	MAILING OFFICE)  The an identification. Present is 20 cents for indemnity and domestic registered mat. Consult postmaster as y fees chargeable on register C. O. D. mail range from the consultation of the co
Receipt for Registered Article No. Registered at the Post Office indicated in the Postmark Fee paid	MAILING OFFICE)  The an identification. Preserved to a 20 cents for indemnity a on domestic registered mathematical consultation of the consultati
Receipt for Registered Article No. Registered at the Fost Office indicated in the Postmark Fee paid	MAILING OFFICE)  as an identification. Present to all cents for indemnity a condensity of the condensi
Receipt for Registered Article No. Registered at the Rost Office indicated in the Postmark Fee paid	MAILING OFFICE)  as an identification. Present to all cents for indemnity a condensity of the condensi
Receipt for Registered Article No. Registered at the Post Office indicated in the Postmark Fee paid	MAILING OFFICE)  as an identification. Present to all cents for indemnity a condensity of the condensi
Receipt for Registered Article No. Registered at the Rost Office indicated in the Postmark Fee paid	MAILING OFFICE)  as an identification. Present to all cents for indemnity a condensity of the condensi

The sender should write the name of the addressee on back hereof as an identification. Preserve and submit this receipt in case of inquiry or application for indemnity.

Registry Fees and Indemnity.—Domestic registry fees range from 20 cents for indemnity not exceeding \$5, up to \$1.35 for indemnity not exceeding \$1,000. The fee on domestic registered matter without intrinsic value and for which indemnity is not paid is 20 cents. Consult postmaster as to without intrinsic value and for which indemnity and a to the registry fees chargeable on registered

U. S. GOVERNMENT PRINTING OFFICE 16-2000

The sender should write the name of the addressee on back hereof as an identification. Per and submit this receipt in case of inquiry or application for indemnity.

Registry Fees and Indemnity.—Domestic registry fees range from 20 cents for indemnity exceeding \$1.000. The fee on domestic registered m without intrinsic value and for which indemnity is not paid is 20 cents. Consult postmaster the specific domestic registry fees and surcharges and as to the registry fees chargeable on regis parcel-post packages for foreign countries. Fees on domestic registered C. O. D. mail range 40 cents to \$1.40. Indemnity claims must be filed within one year (C. O. D. six months) from of mailing.

Form \$66 (Rev. Dec. 1944) Registered Article No. Receip Fee paid \_\_\_\_ cents Class postage \_\_\_\_ Declared value Surcharge paid Return Receipt fee \_\_\_\_\_ Spl. Del'y fee \_\_\_\_ Delivery restricted to addressee: POSTMASTER, per MAILING OFFICE)

The sender should write the name of the addressed on back hereof as an identification. Preserve and submit this receipt in case of inquite or application for indemnity.

Registry Fees and Indemnity.—Domestic registry fees range from 20 cents for indemnity not exceeding \$5, up to \$1.35 for indemnity not exceeding \$1,000. The fee on domestic registered matter without intrinsic value and for which indemnity is not paid is 20 cents. Consult postmaster as to the specific domestic registry fees and surcharges and as to the registry fees chargeable on registered parcel-post packages for foreign countries. Fees on domestic registered C. O. D. mail range from 40 cents to \$1.40. Indemnity claims must be filed within one year (C. O. D. six months) from date of mailing. MAILING OFFICE) POSTMASTER, per \_\_\_ U. S. GOVERNMENT PRINTING OFFICE 16-20305-1 (POSTMARK OF Form 3866 (Rev. Dec. 1944) Receipt for Registered Article No.

Registered at the Post Office indicated in the Postmark

Fee paid \_\_\_\_\_\_ cents Class postage \_\_\_\_\_\_

Declared value \_\_\_\_\_\_ Surcharge paid, \$\_\_\_\_\_\_ Return Receipt fee \_\_\_\_\_ Spl. Del'y fee \_\_\_\_ Delivery restricted to addressee: in person \_\_\_\_\_, or order \_\_\_\_\_ Fee paid \_\_\_\_\_ Accepting employee will place his initiats in space indicating restricted delivery. POSTMASTER, per \_\_\_ TUSIMASIEK, per MAILING OFFICE)

The sender should write the name of the addressee on back hereof as an identification. Preserve and submit this receipt in case of inquisty or asplication for indemnity. Registry Fees and Indemnity — Domestic registry fees range from 20 cents for indemnity networking to the receding \$1.000. The fee on domestic registered matter without intrinsic value and for which indemnity is not paid is 20 cents. Consult costmaster as to the specific domestic registry fees and surcharges and as to the registry fees chargeable on registered parcel-post packages for foreign countries. Fees on domestic registered C. O. D. mail range from 40 cents to \$1.40. Indemnity claims must be filed within one year (C. O. D. six months) from date of mailing. U. S. GOVERNMENT PRINTING OFFICE 16-20305-1 Form 3806 (Rev. Dec. 1944) Receipt for Registered Article No. Fee paid \_\_\_\_\_ cents Class postage \_\_\_\_\_ Burcharge paid, \$\_\_\_\_ Return Receipt fee \_\_\_\_\_ Spl. Del'y fee \_\_\_\_\_ Delivery restricted to addressee: in person \_\_\_\_\_, or order \_\_\_\_\_ Fee paid \_\_\_\_\_ Accepting employee will place his initials in space indicating restricted delivery. POSTMASTER, per MAILING OFFICE)

The sender should write the name of the addressee on back hereof as an identification. Preserve and submit this receipt in case of inquiry or application for indemnity.

Registry Fees and Indemnity.—Domestic registry fees range from 20 cents for indemnity not exceeding \$5, up to \$1.35 for indemnity not exceeding \$1.000. The fee on domestic registered matter without intrinsic value and for which indemnity is not paid is 20 cents. Consult postmater as to the specific domestic registry fees and surcharges and as to the registry fees chargeable on registered parcel-post packages for foreign countries. Fees on domestic registered C. O. D. mail range from 40 cents to \$1.40. Indemnity claims must be filed within one year (C. O. D. six months) from date of mailing. U. S. GOVERNMENT PRINTING OFFICE 16-20305-1 Form 3806 (Rev. Dec. 1944) 6 1 (POSTMARK OF Receipt for Registered Article No. Fee paid \_\_\_\_\_ cents Class postage \_\_\_\_ Declared value \_\_\_\_\_Surcharge paid, \$\_\_\_\_ Return Receipt fee \_\_\_\_\_\_ Spl. Del'y fee \_\_\_\_\_ Delivery restricted to addressee: in person \_\_\_\_\_, or order \_\_\_\_ Fee paid \_\_\_\_\_ Accepting employee will place his initials in space indicating restricted delivery. MAILING OFFICE) POSTMASTER, per MAILING OFFICE

The sender should write the name statem addressee on back hereof as an identification. Pre
and submit this receipt in case of inquiry or application for indemnity.

Registry Fees and Indemnity.—Domestic registry fees range from 20 cents for indemnity
exceeding \$5, up to \$1.35 for indemnity not exceeding \$1,000. The fee on domestic registered
without intrinsic value and for which indemnity is not paid is 20 cents. Consult postmasfer
the specific domestic registry fees and surcharges and as to the registry fees chargeable on regist
parcel-post packages for foreign countries. Fees on domestic registered C. O. D. mail range
40 cents to \$1.40. Indemnity claims must be filed within one year (C. O. D. six months) from
of mailing. POSTMASTER, per \_\_ of as an identification. Pres U. S. GOVERNMENT PRINTING OFFICE 16-20305-1 Form 3806 (Rev. Dec. 1944) (POSTMARK OF  $\mathbf{G}$  .  $\mathbf{O}$ Receipt for Registered Article No.

Registered at the Post Office indicated in the Postmark

Fee paid \_\_\_\_\_\_\_\_ cents Class postage \_\_\_\_\_\_\_

Declared value \_\_\_\_\_\_\_ Surcharge paid, \$

Return Receipt fee \_\_\_\_\_\_\_ Spl. Del'y fee \_\_\_\_\_\_\_

Delivery restricted to addressee: POSTMASTER, per MAILING OFFICE)
he sender should write the name of the addressee on back hereof as an identification. Preserve
submit this receipt in case of inquiry or application for indemnity,
signistry Fees and Indemnity.—Domestic registry fees range from 20 cents for indemnity not
eding \$5, up to \$1.35 for indemnity not exceeding \$1,000. The fee on domestic registered matter
out intrinsic value and for which indemnity is not paid is 20 cents. Consult postmaster as to
specific domestic registry fees and surcharges and as to the registry fees chargeable on registered el-post packages for foreign countries. Fees on domestic registered C. O. D. mail range from
ents to \$1.40. Indemnity claims must be filled within one year (C. O. D. six months) from date
siling. POSTMASTER, per \_ U. S. GOVERNMENT PRINTING OFFICE 16-20305-1 Form 3806 (Rev. Dec. 1944) (POSTMARK OF 6876 in person \_\_\_\_\_, or order \_\_\_\_\_ Fee paid \_\_\_\_\_ Accepting employee will place his initials in space indicating restricted delivery.

POSTMASTER, per MAILING OFFICE)

The sender should write the name of the addressee on back hereof as an identification. Preserve and submit this receipt in case of inquiry or application for indemnity.

Registry Fees and Indemnity.—Domestic registry fees range from 20 cents for indemnity not exceeding \$5,000. The fee on domestic registered matter without intrinsic value and for which indemnity is not paid is 20 cents. Consult postmaster as to the specific domestic registry fees and surcharges and as to the registry fees chargeable on registered parcel-post packages for foreign countries. Fees on domestic registered C. O.D. mail range from 40 cents to \$1.40. Indemnity claims must be filed within one year (C. O. D. six months) from date of mailing.

Recei, / Registered Article No.  Registered at the Post Office indicated in the Postmark
Fee paid cents Class postage
Declared value Surcharge paid, \$
Return Receipt fee Spl. Del'y fee Delivery restricted to addressee:

in person \_\_\_\_\_, or order \_\_\_\_\_ Fee paid \_\_\_\_\_ Accepting employee will place his initials in space indicating restricted delivery. POSTMASTER, per ...

The sender should write the name of the addressee on back hereof as an identification. Preserve and submit this receipt in ease of inquiry or applicating for indemnity.

Registry Fees and Indemnity.—Domestic registry fees range from 20 cents for indemnity necessarily for exceeding \$1,000. The fee on domestic registered matter without intrinsic value and for which indemnity is not paid is 20 cents. Consult postmaster as to the specific domestic registry fees and surchargee and as to the registry fees chargeable on registered parcel-post packages for foreign countries. Fees on domestic registered C. O. D. mail range from 40 cents to \$1.40. Indemnity claims must be filed within one year (C. O. D. six months) from date of mailing.

U. S. GOVERNMENT PRINTING OFFICE 16-20305-1

N. M. Clipping Bureau

JA 2 - CM

#### Santa Fe (N.M.) News

NOTICE OF PUBLICATION
STATE OF NEW MEXICO
OIL CONSERVATION COMMISSION
The State of New Mexico, by its Oil
Conservation Commission, hereby gives
notice, pursuant to law, of the following
public hearings to be held February 17,
1948, beginning at 10:00 o'clock a. m. on
that day in the City of Santa Fe, New
Mexico:

STATE OF NEW MEXICO TO: All named parties in the following cases, and notice to the public: CASE NO. 119

and notice to the public.

CASE NO. 119

In the matter of the application of G. B. Suppes, D. D. Thomas, Carper Drilling Co., Inc. and the Texas Trading Co., Inc. for approval of an unorthodox well spacing plan and proration plan covering and including sections 28, 33 and 34, township 16 S. range 30 east, N.M.P.M. within the Square Lakes Field, Eddy County, New Mexico.

CASE NO. 120

In the matter of the application of Malco Refineries, Inc., Dale Reser d/b/a Resler Oil Company, and Martin Yates Jr. for approval of the deepening of an unorthodox location, the same being 220 feet from the north line and 2420 feet from

the east line of section 28, township 18 8, range 28 E, N.M.P.M., Eddy County, New Mexico.

CASE NO. 121

In the matter of the application of Malco Refineries, Inc., Dale Resier d/b/a Resier Oil Company, and Martin Yates Jr. for approval of the deepening of an un-

for approval of the deepening of an unorthodox location, the same being located
1070 feet from the south line and 1070
feet from the east line of section 21,
township 18 S, range 28 E, N.M.P.M.,
Eddy County, New Mexico.
CASE NO. 122

In the matter of the application of
Malco Rerineries, Inc., Dale Rasier d/b/a
Resiler Oil Company, and Martin Yates
Jr. for approval of the deepening of an
unorthodox location, the same being located 1857 feet from the north line and
2390 feet from the west line of section
28, township 18 S, range 28 E, N.M.P.M.,
Eddy County, New Mexico.
CASE NO. 123

Eddy County, New Mexico.

CASE NO. 123

In the matter of the application of Malco Refineries, Inc., Dale Resier d/b/a Resier Oil Company, and Martin Yates Jr. for approval of the deepening of an unorthodox location, the same being located 220 feet from the east line and 880 feet from the north line of section 32, township 18 S, range 28 E, N.M.P.M., Eddy County, New Mexico.

CASE NO. 124

In the matter of the application of

In the matter of the application of Dale Resier d/b/a Resier Oil Company for approval of the deepening of an unorthodox location to be located 1070 feet from the south line and 1070 feet from the east line of section 27, township 18 S. range 28 E, N.M.P.M., Eddy County, New Mexico. CASE NO. 125

CASE NO. 125

In the matter of the application of Malco Refineries, Inc., Dale Reser d/b/a Resler Oil Company, and Martin Yates Jr. for approval of the deepening of an unorthodox location, the same located 1070 fast from the north line and 1070 fast feet from the north line and 1070 feet from the east line of section 28, township 18 S, range 28 E, N.M.P.M., Eddy County, New Mexico.

CASE NO. 126

CASE NO. 126

In the matter of the petition of Southern Union Production Combpany for an order fixing the spacing of wells in the Kutz Canyon and Fulcher Basin gas fields Autz Canyon and Fulcher Basin gas fields of San Juan County (as they may be extended) on the basis of one well to a drilling unit of approximately 160 acres with suitable provisions for any related matters including special approval of unorthodox well locations where necessary. CASE NO. 118

In the matter of the application of the Ohio Oil Company for the issuance of a special order permitting production through a single well bore of oil and gas from the Drinkard zone between 6,370 feet and 410 feet and gas and die and gas an the Drinkard zone between 6,370 feet and 6,410 feet, and gas and/or gas and distillate from the Blinebry zone between 5,410 feet and 5,520 feet in Ohio Oil Company, J. L. Muncy No. 2, located 1986 feet from the south and west lines of section 24, township 22 S, range 37 E, N.M.P.M., Lea County, New Mexico.

Given under the seal of the Oil Conservation Commission of New Mexico, at Santa Fe, New Mexico, on January 26, 1948.

STATE OF NEW MEXICO
OIL CONSERVATION COMMISSION.
By (s) R. R. SPURRIER,
SCAPPETON


Pub. Jan. 29, 1948.

Santa Fe, N. M.

adja 73 mg The Spinnier, Oll Conservation Communica Santa Te herry file Case#117 to the soil 2 abeth.

Ameler son Grate M.

The Hearing on in the estate yours but Lingue Commit Laurence Mais



#### January 13, 1950

hr. kiley O. Rolbins North Chautauqua Street Sedan, Kansas

Dear Sire

Further to our letter of January 3, this is to advise that up have located your letter of December 9, 1949.

Please be advised that the lease owner on the land about which you inquire is The Toxas Company. You will find attached, copy of Case No. 117, Order No. 739, which you have requested.

Very truly yours,

STATE OF UNITED SOCIETSSION

R. R. Spurrier Secretary-Director

RESiby

# RILEY O. ROBBINS

NORTH CHAUTAUQUA STREET

SEDAN, KANSAS December 9, 1949



The Oil Conservation Commission of New Mexico Santa Fe. New Mexico

Re: Texas Co. and Vora
V. Hartley, Petitioners
vs. Hardld Hurd, et al
Respondent, No. 117

Dear Sir:

I represent Edgar Grant Lawrence who was one of the heirs and inherited an undivided one-tenth interest in all of the property belonging to Elizabeth A. Anderson, deceased, and my client has just handed me a copy of a notice mailed to him just prior to a hearing which was set before your commission February 17, 1948 on the application of the Texas Company and Vora V. Hartley for the issuance of an order requiring the pooling of all tracts of land in the

Northeast quarter of the Northeast quarter of Section 32, Township 19, South, Range 37, East N. M. P. M.

for the production of crude petroleum oil and natural gas.

My client received this notice in January, 1948 but he has never heard anything further from that order.

I will appreciate it if you will send me a copy of the Order that was made pooling that land as a result of that hearing. I would also like to know who owns the lease on that land at the present time. (And office)

Tela Co.

Yours truly,

Riley . Robbins

ROR/els

#### January 3, 1950

Mr. Riley O. Holbins North Chautauqua Street Sedan, Aansas

Re: Toxas Co. and Vera V. Hartly, Petitioners
vs
Harold Herd et al, Respondent
No. 117

Dear Sir:

In reply to your letter of December 30, 1949, this will advise that we are unable to find your letter of December 9th, in our files.

At the present time, Mr. Spurrier is in Washington, D. C., but is expected back in a week or so. If you will forward us a copy of your letter of December 9, you will undoubtedly receive a reply, just as soon as he returns to the office.

Very truly yours,

STATE OF THE PRINCO
OIL COUSERVATION CONTISSION

R. R. Spurrier Secretary-Director


bw

RILEY O. ROBBINS

NORTH CHAUTAUQUA STREET

SEDAN, KANSAS

December 30, 1949



Oil Conservation Commission of New Mexico Santa Fe, New Mexico

Re: Texas Co. and
Vera V. Hartly, Petition
ers,vs. Harold Herd,
et al, Respondent,
No. 117

Dear Sir:

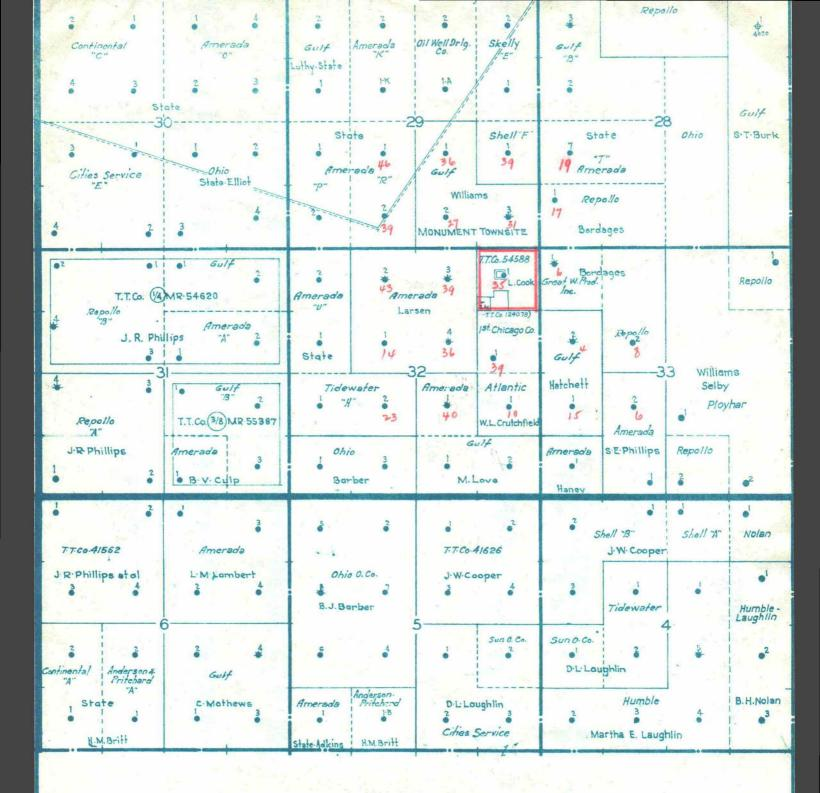
On December 9, 1949 I wrote you a letter for some information concerning the above entitled matter but have not had a reply to my letter.

Now that the Christmas season is over probably you are not quite so rushed and I will appreciate your answering my letter.

Yours truly,

Riley OV Robbins

ROR/els



PLAT OF VICINITY
THE TEXAS COMPANY - LEE GOOK, ET UX AND
VORA V. HARTLEY, ET VIR LEASES

SEC. 32, T-19-S R-37-E N.M.P.M MONUMENT POOL LEA COUNTY, NEW MEXICO

SCALE - 1"-2000'

LEGEND:

34 Feb. 1948 Allowable

Ef1-117 2/11/48

#### THE TEXAS COMPANY

TEXACO PETROLEUM PRODUCTS

PRODUCING DEPARTMENT
WEST TEXAS DIVISION
C. B. WILLIAMS, DIVISION MANAGER



P. O. BOX 1720 FORT WORTH 1, TEXAS

April 7, 1948

54588 - THE TEXAS COMPANY'S
LEE COOK ET UX LEASE
Lea County, New Mexico

Case #117 - State of New Mexico
Oil Conservation Commission

Mr. George A. Graham, Attorney Oil Conservation Commission N. M. P. O. Box 791 Santa Fe, New Mexico

Dear Sir:

This is to acknowledge receipt of and to thank you for your letter of April 5, 1948 to which was attached a copy of a proposed order relating to Case #117 before the Oil Conservation Commission in the name of The Texas Company and Vora V. Hartley et al. We appreciate your giving us the opportunity of examining this order before its adoption by the Commission.

An examination of your files will show that our Attorney, Mr. E. R. wright, conferred with you and the Commission from the very outset, and we took all possible precautions to follow the conservation statutes so that the purpose for which the hearing was called would be accomplished. This included the wording of the Notice of Publication subsequently mailed to all interested parties and published in accordance with the statutory requirements, the presentation of evidence in support of our application, and the wording of the proposed order which was tentatively approved by you in the presence of our Attorney prior to the hearing.

Copy of the proposed order submitted with your letter of April 5, 1948, in our opinion does not accomplish the purpose for which this hearing was held. I quote in part from Section 1, page 1 of the proposed order:

"That the application of The Texas Company and Vora V. Hartley, Petitioners, vs. Harold Hurd et al, respondents, in the above entitled matter, be and it is hereby granted and the petitioners

"are authorized to pool all tracts of land in the Northeast quarter of Section 32....."

By referring to page 2 of the Notice of Publication in this case, you will note that our petition is drawn requesting, among other things, "the issuance of an order requiring the pooling of all tracts of land in the NE/4 of the NE/4 of Section 32..."

Section 12 of the Oil and Gas Conservation Statutes of New Mexico permits "the pooling of properties or parts thereof" but it also empowers the Commission to "require" under certain conditions the pooling of properties. From the above quotations in our application and the proposed order you have submitted, it may be seen that the order as written will not constitute a requirement by the Commission to pool the properties such as was contemplated in this case.

Section 3 of the proposed order submitted by you sets out an additional requirement which was not contemplated, which is "that The Texas Company endeavor to secure leases in regular form from all interested parties as promptly as it is able to do so." The transcript of evidence and testimony in this hearing will reflect that The Texas Company has acquired leases on all except two acres of the proposed unit and that the owners of the outstanding tract are numerous and the addresses of many of them unknown, and that unsuccessful attempts had heretofore been made to acquire the lease. Reference to the proposed order submitted and tentatively approved by you will indicate that The Texas Company would assume full responsibility under such order for payment of royalty to outstanding owners of interest in the unit when satisfactory evidence is submitted showing good title. Until such time as asserted owners of the outstanding 2-acre tract could submit satisfactory evidence of their ownership, the proportionate royalty payable to such oustanding claimants would be held in suspense.

We feel that the precautions and care taken in submitting this application, the notice published pursuant to our application, and the evidence submitted at the hearing, support an order from the Commission in essential conformance with the order submitted and tentatively approved by you prior to the hearing. Although we do not wish to appear insistent upon an order worded in exact accordance with the one we submitted, we respectfully request that you consider the particular points raised in objection to the form submitted with your letter of April 5 in order that the order finally adopted and issued by the Commission will essentially cover the purpose outlined.

Your letter of April 5, 1948 did not indicate that our Attorney, Mr. E. R. Wright, at Santa Fe was furnished a copy thereof and we are taking the liberty of forwarding him a copy in order that he may confer with you further regarding this matter. In order that we may safely proceed with disbursement of royalties from production of our well on this unit, we will appreciate your prompt attention to the issuance of an order in this case.

Very truly yours.

A. E. Willig, Engineer

AEW: NPP

cc-Judge E. R. Wright Santa Fe, New Mexico

#### THE TEXAS COMPANY

**TEXACO PETROLEUM PRODUCTS** 



P. O. BOX 1720

FORT WORTH 1, TEXAS

April 26, 1948

PRODUCING DEPARTMENT
WEST TEXAS DIVISION
C. B. WILLIAMS, DIVISION MANAGER

54588 - THE TEXAS COMPANY'S LEE COOK LT UX LEASE Monument Pool Lee County, New Mexico

Case No. 117, Order No. 739 Oil Conservation Commission State of New Mexico

Honorable Thomas J. Mabry, Chairman Honorable John E. Miles, Member Honorable R. R. Spurrier, Secretary Oil Conservation Commission of State of New Mexico Santa Fe. New Mexico

Gentlemen:

we are in receipt of the Commission's Order No. 739 in Case No. 117 "in the matter of the hearing called by the Oil Conservation Commission of the State of New Mexico for the purpose of considering the petition of The Texas Company et al for the issuance of an order requiring the pooling of all tracts of land in the NE/4 of the NE/4 of Section 32. T-19-S, R-37-E, N.M.P.M., Lea County, New Mexico, for the purpose of production of crude petroleum oil and natural gas".

We wish to express our appreciation to each of you for the consideration you have given this matter and for the order just issued in this case. As you know, this is the initial case of its kind to come before the Conservation Commission of New Mexico under Section 12 of the Conservation Statutes which permits and in some instances requires the pooling of properties under certain conditions.

We feel that this statute and the action taken by the Commission in this matter is a forward step in administering the proper development of pools and we wish to commend you on your favorable action.

Assuring you of our continued cooperation, we are

Very truly yours,

ALW: NPP

cc-Mr. Geo. A. Graham cc-Mr. E. R. Wright Muchani

#### April 5, 1948

The Texas Company Post Office Box 720 Fort Worth, Texas

Attention of Mr. Willig

Centlemen:

I am enclosing a copy of a proposed order (this order has not yet been entered or approved) relating to Case No. 117 before the Oil Conservation Commission in the Texas Company and Hartley petition.

Following the hearing, Mr. Lake Frazier, my associate as Commission attorney, drafted the enclosed order covering the case, and the same not being identical with the suggested order is sent to you for your specific criticisms, if any. I am sending it to you with the permission of Mr. Spurrier of the Commission. Please advise me if you have any definite objections to this, in order that we can finally enter an order in the matter.

I have been delayed several days by matters beyond my control from giving you this opportunity to take a look at the proposed order.

Very truly yours.




GAC/min enclosure



# The Scheurich Agencu

INSURANCE ABSTRACTS AND LOANS REAL ESTATE CLOVIS, NEW MEXICO

Feb.,5,1948.



State Oil Conservation Com., Santa Fe, N. Mex.,

Gentlemen;

Herewith hand you our agreement on Teas Oil Co., and Harteley,

Harold Hurd et als.,

Yours truly,

Exhibit -117

#### STATE OF NEW MEXICO

#### OIL CONSERVATION COMMISSION

THE TEXAS COMPANY and

VORA V. HARTLEY.

Petitioners.

VS.

HAROLD HURD, et al.

Respondents.

No. 117

NOW COMES the Monument Townsite Company by C. A. Scheurich. Secretary-Treasurer, one of the Defendants in the above and foregoing petition, and advises the Oil Conservation Commission, of the State of New Mexico, that he has no objections to the matters and facts set forth in said Fetition.

The interest of your defendant is known to the owner of the interest herein, and has been recognized by the Texas Company.


By answering the Petition herein, your Defendant waives If Hammer President. further notice of this hearing.

By C. A. Scheurich, Secretary-Treasurer

Feb. 3, 1948

LAW OFFICE OF THOMAS J. SHEEHAN, JR.

OMAHA.NEBRASKA



January 20, 1948

Glaham

Hon. R. R. Spurrier,

Secretary, Oil Conservation Commission,

Santa Fe, New Mexico.

Dear Sir:

My client, Mrs. Augusta Shipman, has presented to me an instrument entitled "Notice of Publication", "No. 117", "The Texas Company and Vora V. Hartley, Petitioners, vs. Harold Hurd, et al, Respondents" in which Mrs. Shipman is named as Gusta Shipman.

I am rather unfamiliar with matters of this kind, but as I understand it, the petitioners are seeking the issuance of an order designating them as the producers of crude oil and natural gas from land located in NELNEL of Section 32, Township 19 South, Range 37 East, N.M.P.M., your state. My client has an interest in this property as an heir of a deceased former owner. At no time has she ever signed any agreement, lease or other instrument with or for either of the petitioners.

The Gulf Oil Corporation heretofore has operated the property and paid royalties to Mrs. Shipman.

Will you kindly advise me in as much detail as possible how the petitioners acquired any rights in this property and exactly what is desired to be done and what they seek to do by this proceeding. The last dividend check received by Mrs. Shipman indicates that the property produces considerable oil and is therefore of genuine value. At this time I do not know that Mrs. Shipman will have objection to The Texas Company operating the property, but she has been satisfied with the operation by The Gulf Oil Company, and unless operation by The Texas Company will be to her advantage she would wish to have the property operated as heretofore.

Thanking you for the anticipated information herein requested, I am

Yours very truly,

homas J. Sheehan. Jr.

TJS/m

Ex. -117



# The Scheurich Agency

INSURANCE
ABSTRACTS AND LOANS
REAL ESTATE
CLOVIS, NEW MEXICO

January 22, 1948



Mr. Spurrier, State Geologist State Land Office, Santa Fe, New Mexico

Dear Mr. Spurrier:

We have notice that the Texas Company wants to unitize forty acres down in Lea  $C_{\rm O}$ unty in which the Monument  $T_{\rm O}$ wnsite Company has an interest.

For your information I am sending you herewith, a copy of the original lease made on this land. The owner Cooks, made this lease for 36 acres and the Texas Company claims they have been paying on forty acres and our abstract shows lease only covered on 35 and 3/4 acres. Knowing the Texas Company and how it works I hope you will spring this on them, and if you want a copy of the entire lease we can send it to you.

Very truly yours,

C. A. Scheurich, Sec. Monument Townsite Company

box 430 Clovis, N.Mex.

CAS:ce

Lee Cook and Rosie ) Cook, husband and wife, of Lea County,) New Mex.

Kind of Instrument. Oil and Gas Lease.

Dated, 23rd of June, 1927

Filed, July 14, 1927 at 9 o'clock A. M. Recorded in book 8 of Oil and Gas

Records, at page 58

Consideration: One Dollar and O. V. C.

C. T. Smith

to

...does grant, demise, lease and let unto the said lessee, for the sele and only purpose of Mining and Operating for oil and gas, and laying pipe lines, and building tanks, power stations and structures thereon to produce, save and take care of said products, all that certain tract of land situated in the COUNTY of Lea, State of New Mexico, described as follows to-wit:

> The northeast quarter of the northeast quarter of section thirty-two in Township nineteen south of Range thirty-seven east of the New Mexico Meridian, New Mexico, except approximately four acres out of the southwest corner of said tract of land, and containing 36 acres more or less.

#### Regular

STATE OF NEW MEXICO, () SS. COUNTY OF LEA ()

On this the 11 day of July, 1927, before me personally appeared Lee Cook and Rosie Cook, husband and wife, to me personally known to be the persons described in and who executed the foregoing instrument, and acknowledged that they executed the same as their free act and deed.

IN WITNESS WHEREOF, I have hereunto set my hand and official seal on the day and year in this certificate first above written.

(Notarial Seal)

Mrs. Elisabeth A. Anderson Notary Public

My commission expires May 13, 1929.

#### AFFIDAVIT OF PUBLICATION

State of New Mexico. County of Lea

			t'
T	nopert	ء نا	Summers
1.			

Of the Hobbs Daily News-Sun, a daily newspaper published at Hobbs, New Mexico, do solemnly swear that the clipping attached hereto was published once a week in the regular and entire issue of said paper, and not in a supplement thereof for a

period of	<del></del>
One Issue	weeks.
beginning with the issue	dated
February 7,	<b>, 19</b> 48
and ending with the issue	ue dated
100 60	<b>19</b>
Kohut J. S.	<u>Umm</u> blisher

Sworn and subscribed to before me

..... day of ..... ones Notary Public.

My commission expires January 7,

(Seal) -

This newspaper is duly qualified to publish legal notices or advertisements within the meaning of Section 8, Chapter 167, Laws of 1937, and payment of fees for said publication has been made.

#### LEGAL NOTICES

February 6, 1948
NOTICE OF PUBLICATION
STATE OF NEW MEXICO
OIL CONSERVATION
COMMISSION

The Oil Conservation Commission of New Mexico pursuant to law, hereby gives notice of hearing to be held February 17, 1948, at 10:00 o'clock a. m. on said date at Santa Fe. New Mexico:
THE TEXAS COM:

PANY and

VORA V. HARTLEY,)

Petitioners,)
No. 117

HAROLD HURD, et al.

Respondents.)
STATE OF NEW MEXICO TO:
Harold Hurd; Monument Townsite Company; Ed. Holland; B. M. Keohane; Marianna Keohane; Bernard Patrick Keohane; B. M. Keohane, Guardian of the estates of Marianne Kechane and Bernard Patrick Kechane; Marcie T. Roland; L. R. Hammond; C. A. Scheurich; Nelle G. Scheurich; Abner M. Jack, Guardian of the estate of E. E. Jack, incompetent;

Edith L. Jack, Guardian of the estate of W. H. Jack, a mindr: Joy Mabel Mattix: A. W. Hockenhall: T. B. Cavender: W. W. Mayes: the heirs of Elizabeth A. Ander son, deceased, Marian McCallough, deceased, and her heirs unknown; J. L. Reed; David Reed, deceased, J. L. Reed; David Reed, decessed, and his heirs unknown; Sarah Reed; a widow, Jewel Donham; Lela Joiner; Etta Snyder; Claude Gusta Shipman; Robert Spancer; Pearl Poulson; Elizabeth Lee; Katie Jordan; Margaret Goff; Vivian Griner; Lillian M. G. Profitt; Wylle Griner; Melvin Griner; Guy Griner; Edgar Grant Lawrence; Georgia Raed Shaw; William Floyd Reed; Claude Reed; Francia Reed Lovell; Elizabeth faces; Douthitt; Berie Whitmire; Margaret Whitmire; Beker Dye; Allen M. Whitmires Roy Whitmire; J. Dell Barber; Guert Hood; John Hood; Mary Hood Dalten; John J. Reed; Fannie Reed Willamson; Hood; Mary Hood Daiten; John J. Reed; Fannis Reed Williamson; Leona Camp: Emma Reed Jennie; Leona B. Reed Camp; Lizzie Reed Bowman; George W. Reed; Benjamin A. Beed; and all unknown heirs, living or dead of Elizabeth A. Anderson, decessed. A. Anderson, deceased

NOTICE IS HEREBY GIVEN to you and each of you that The Texas Company and Vora V. Hartley, Petitioners, have filed an application and Petition with the Oil Conservation Commission of New Mexico, for the issuance of an Order requiring the position of an Order requiring the poeting of all tracts of land in the NE 1. NE 14 of Section 32 Township 19 South, Range 37 East, NM.P.M. for the purpass of production of crude petroleum oil and natural gas; that The Texas Company be designated as the producer of said designated as the producer of said unit; that the pooling Order hamade effective as to all strata or any stratum or strata; that the Texas Company's Cook No. I Well located upon said NEWNEY of section 32. Township 13 South Range 37 East N.M.R.M. Leasigned a full 40-acre unit allocation for production; and that he Texas Company be required to make revalty payment to all counters of interests in said 40-acre of interests ers of interests in said 40 sere unit in the same ratio as each said owners' interest bears to the area

of the full unit. Attorneys for the Petitioners are E. R. Wright of Santa Ft. New Mexico, for The Texas Corpany, and Earl E. Hartley of Clovis, New Mexico, for Vora V. Hartley.

GIVEN under the seal of said Commission at San's Fe, New Mexico, on January 14, 1948. (SEAL) B. R. Spurrier

STATE OF NEW MEXICO OIL CONSERVATION COM-MISSION R. R. Spurrier, Secretary



No. 117

Olis Conservation Commission of New Alexand parameter to law hereby gives action of heaving to be held February 17, 1946 at 166 at 167 at 168 at 168

living or dead of Elisabeth A. Anderson, deceased.

NOTICE IS HEREBY GIVEN to you and each of you that The Texas Company and Vora V. Hartley, Petitioners, have filled an application and Petition with the L. Oil Conservation Commission of New Mexico, for the issuance of an Order requiring the pooling of all tracts of land in \$1.000 to the purpose of production of crude petroleums, \$1.000 to the purpose of production of crude petroleums, \$1.000 to the purpose of production of crude petroleums, \$1.000 to the purpose of production of crude petroleums, \$1.000 to the purpose of production of crude petroleums, \$1.000 to the purpose of production of crude petroleums, \$1.000 to the purpose of production of crude petroleums, \$1.000 to the purpose of production and that The Texas Company's code No. 1 Well located upon said NB \$1.000 to the factor unit allocation for production; and that The Texas Company's seventh Hart of the Texas Company's required to make royalty payment to all owners of interests in said 40-acre unit in the same ratio as each such owners' interest bears to the area of the full unit.

Attorneys for the Petitioners are E. R.

Attoracys for the Petitioners are E. R. Wright of Santa Fe, New Mexico, for The Texas Company, and Earl E. Hartley of Clovis, New Mexico, for Vora V.

#### Affidavit of Publication

STATE OF NEW MEXICO, County of Santa Fe

I,	John N. Eddy	being first duly sworn,
declare and say t	that I am the (Business Manager)	man) of the Santa Fe News
	ge, and having a general circulation i	
Fe, State of Ne notices and adv	w Mexico, and being a newspaper vertisements under the provisions of the publication, a copy which is h	duly qualified to publish legal of Chapter 167 of the Session
same day of eac	e each week for <b>ONE</b> th week in the regular issue of the partie notice was published in the newspare	aper during the time of publica-
_	ach week for one wee	
cation being on	the 5th day of Feb	oruary , 1948 ,
and the last pub	lication on the 5th day	of tebruary
19. 48 : thatmen	edica disperativadempliani participal	AN TENNESS OF THE PROPERTY AND AND AN TENNESS OF THE PARTY AND
set forth in this	at the undersigned has personal know	
	at the undersigned has personal known affidavit.	vledge of the matters and things
set forth in this	at the undersigned has personal known affidavit.	
set forth in this	at the undersigned has personal known affidavit.  Subscribed and sworn to	Manager  before me this 5th
set forth in this	at the undersigned has personal known affidavit.  Subscribed and sworn to	Manager  before me this 5th
	at the undersigned has personal known affidavit.  Subscribed and sworn to	Manager  before me this 5th
set forth in this	at the undersigned has personal known affidavit.  Subscribed and sworn to	Manager  before me this 5th  A.D., 194  Notary Public
set forth in this	Subscribed and sworn to day of February  My Commission expires	Manager  before me this 5th  A.D., 194  Notary Public



N. M. Clipping Bureau SANTA FE

JAN 29 1948

#### Espanola Valley News

ESPANOLA N.M.

NOTICE OF PUBLICATION STATE OF NEW MEXICO
OIL CONSERVATION COMMISSION

The State of New Mexico, by its Oil Conservation Commission, hereby gives notice, pursuant to law, of the following public hearings to be held February 17, 1948, beginning at 10:00 o'clock a. m. on that day in the City of Santa Fe, New Mexico:

STATE OF NEW MEXICO TO:
All named parties in the following cases,
and notice to the public:
CASE NO. 119

and notice to the public:

CASE NO. 119

In the matter of the application of G. B. Suppes, D. D. Thomas, Carper Drilling Co., Inc. and the Texas Trading Co., Inc. for approval of an unorthodox well spacing plan and proration plan covering and including sections 28, 33 and 34, township 16 S, range 30 east, N.M.P.M. within the Square Lakes Field, Eddy County, New Mexico.

CASE NO. 120

In the matter of the application of Malco Refineries, Inc., Dale Reser d/b/a Resier Oil Company, and Martin Yates Jr. for approval of the deepening of an unorthodox location, the same being 220 feet from the north line and 2420 feet from

In the matter of the application of Malco Refineries, Inc., Date Resler d/b/a Resler Oil Company, and Martin Yates Jr. for approval of the deepening of an unorthodox location, the same being located 1070 feet from the south line and 1070 feet from the east line of section 21, township 18 S, range 28 E, N.M.P.M.

Eddy County, New Mexico.

CASE NO. 122

In the matter of the application of Malco Revineries, Inc., Dale Resier d/b/a Resier Oil Company, and Martin Yates

Jr. for approval of the deepening of an unorthogox location, the same being located 1857 feet from the north line and 2390 feet from the west line of section 28, township 18 S, range 28 E, N.M.P.M., Eddy County, New Mexico. CASE NO. 123

In the matter of the application of Malco Refineries, Inc., Dale Resier d/b/a Resier Oil Company, and Martin Yates Jr. for approval of the deepening of an unorthodox location, the same being located 220 feet from the east line and 880 feet

220 feet from the east line and 880 feet from the north line of section 32, township 18 8, range 28 E, N.M.P.M., Eddy County, New Mexico. CASE NO. 124 \\
In the matter of the application of Dale Resier d/b/a Resier Oil Company for approval of the deepening of an unorthodox location to be located 1070 feet from the south line and 1070 feet from the east line of section 27, township 18 8, range 28 E, N.M.P.M., Eddy County, New Mexico.
CASE NO. 125

CASE NO. 125 In the matter of the application of Malco Refineries, Inc., Dala Reser d/b/a Resier Oil Company, and Martin Yates Jr. for approval of the deepening of an unorthodox location, the same located 1070 feet from the north line and 1070 feet from the east line of section 28, township 18 S, range 28 E, N.M.P.M., Eddy County, New Mexico.

CASE NO. 126 F In the matter of the petition of South-In the matter of the petition of Southern Union Production Combpany for an order fixing the spacing of wells in the Kutz Canyon and Fulcher Basin gas fields of San Juan County (as they may be extended) on the basis of one well to a drilling unit of approximately 160 acres with suitable provisions for any related matters including special approval of unorthodox well locations where necessary. orthodox well locations where necessary. CASE NO. 118

CASE NO. 118

In the matter of the application of the Ohio Oil Company for the issuance of a special order permitting production through a single well bore of oil and gas from the Drinkard zone between 6,370 feet and 6,410 feet, and gas and/or, gas and distillate from the Blinebry zone between 15,410 feet and 5,520 feet in Ohio Company to the compan tillate from the Blinebry zone between 5,410 feet and 5,520 feet in Ohio Oil Company, J. L. Muncy No. 2, located 1980 feet from the south and west lines of section 24, township 22 S, range 37 E, N.M.P.M., Lea County, New Mexico. Given under the seal of the Oil Conservation Commission of New Mexico, at Santa Fe, New Mexico, on January 26, 1948.

STATE OF NEW MEXICO OIL CONSERVATION CONCU

# NOTICE OF PUBLICATION STATE OF NAME OF A STATE OF NAME OF A STATE OF NAME OF A STATE OF

mostificity arising of the estate of L. Jack, Guardian of the estate of W. H. Jack, Guardian of the estate of W. H. Jack, a minor; Joy Mabel Mattix; A. W. Hockenhull; T. B. Cavender; W. W. Mayes; the heirs of Elizabeth A. Anderson, deceised, Mariah McCullough, deceased, and Bef Heirs unknown; J. L. Reed; David Reed, deceased, and hus heirs unknown; Sarah Reed; a widow, Jewell Donham; Iola Joiner; Etta Snyder; Clare Roof; LeRoy Reed; Carl Hamby; Gusta Shipman; Robert Spencer; Pearl Poulson; Elizabeth Lee; Katte Jordan; Margaret Golf; Vivian Griner; Liftian M. G. Profitti, William Eloyd Reed; Caude Reed; Evelyn Reed Lovell; Elizabeth Reed Bouthitt; Bertie Whitmire; Margaret Whitmire; Baker Dye; Ahen M. Whitmire; Roy Whitmire; J. Dell Barber; Owen Hood; John Hood; Mary Hood Dalton; John J. Reed; Fannie Reed Williamson; Leona Camp, Emma Reed Jennie; Lester Jennie; James L. Reed; Leona B. Reed Camp; Lizzie Reed Bowman; George W. Reed; Sudannin A. Reed; and all unknown heirs, living or dead of Elizabeth A. Anderson deceased.

decased.

NOTICE IS HEREBY GIVEN to you and seek of you that The Texas Company and Vors V. Hartley, Petitioners, have fised an application and Petition with the Science of the analysis of the petition with the section, for the analoc of an Order requiring the pecing of all tracts of land in, the NELL NELL OF Section 32. Township is doubt, Bange 37 East, N.M.P. Mr for the purposes of production of crude petroleum of and antural gas; that The Texas Company is designated as the producer of sald unit; that the pooling Order be made effectives as to all strata or any stratum of strata; that the pooling Order be made effectives as to all strata or any stratum of strata; that the pooling Order be made freelings as the section 32. Township Is much hears, 37 East, N.M.P.M. be as a section; and that The Texas Company be required to make royalty paymen; to all owners of interests in said 40-acre unit in the same ratio as each such owners interest bears to the area of the full unit.

Attorneys for the Petitioners are E. R. Wright of Santa Fe. New Mexico, for The Texas Company, and Earl E. Hartley of Clovis. New Mexico, for Vora V.

## Affidavit of Publication

STATE OF NEW MEXICO, County of Santa Fe

John N. Eddy	, being first duly sworn,
t I am the (Business Manager) (************************************	
, a weekly newspaper, pub	lished in the English and
and having a general circulation in the Mexico, and being a newspaper duly tisements under the provisions of Chathe publication, a copy which is hereto	qualified to publish legal apter 167 of the Session
ach week for one consequence on the paper during the notice was published in the newspaper process.	luring the time of publica-
week for weeks con	secutively, the first publi-
ne 5th <sub>day of</sub> Februar	y 19 <sup>48</sup>
the undersigned has personal knowledge fidavit.	of the matters and things
\ olumba	Soldy
	Manager
Subscribed and sworn to before	re me this 5th
day of February	, A.D., 194
Joseph B. J	awlu
My Commission expires	Notary Public
	and having a general circulation in the Mexico, and being a newspaper duly tisements under the provisions of Chathe publication, a copy which is hereto each week for one conse week in the regular issue of the paper of notice was published in the newspaper plan week for weeks come to be a day of Februar was published in the newspaper plan week for weeks come to be a day of februar was published has personal knowledge and sworn to be for day of February

## NEW MEXICO CLIPPING BUREAU Albuquerque, $\dot{N}$ . $\dot{M}$ .

#### JAN 29 1948

#### Carlsbad Current Argus

(Bublished Jan. 29, 1948)

FILL OF PRILICATION

OF COMMENCE OF THE MEXICO OF THE MEXICO OF THE MEXICO.

IN THE MEXICO.

FILL OF THE MEXICO OF THE MEXICO.

FILL OF

Malco Refineries, Inc., Dale Resler d'b/a Resler Oil Company, and Martin Yates, Jr., for approval of the diepening of an unorthodox location, the same being located 1070 eet from the south line and 1070 feet from the east line of section, 21, washin 18 S. range 20 E. N.M.P.M., Bady County, New Mexico.

winsain is a range 2 E. N. M.P. M., Biddy Crunity, New Mexico.

1. No. 12


1. the matter of the application of fialco Resigneries, inc. Jale keeler dib/a Resign oil Company, and Martin Yates. Jr., for approval of the depening of an unorthodox location, the same being located 1857, set from the north line and 2300 fiest from the west time of section township 18 S. range 28 E. N.M. Mo. 12

1. the matter of the application of the matter of the application of the Resign of an unorthodox location, the same being signated 220 feet from the east line and 380 feet from the matter of the application of the field of the from the south line and 1076 feet from the south line and 1076 feet from the same line for the matter of the application of the last firm the last line for the matter of the application of the last line for the matter of the application of the last line for the matter of the application of the last line for the matter of the application of the last line for the matter of the application of the application

Mexico.

Case No. 125—
In the matter of the application of Malco Retineries, Inc., Date Resler Cl/b/a Resler Oil Common and Martin Yates, Sr., the approximation of the deepening of an unorthodox location, the same located 1070 feet from the morth line and 1070 feet from the east line of section 28, township 18 S. rame 212. Man P.M. Edw. Common, New Mexico.

Given under the scal of the Oil Conservation, and sand for New Mexico.



GIVEN under the seal of said Com-

Affidavit of Publication

STATE OF NEW MEXICO, SS County of Santa Fe

		A STATE OF THE STA	
I, John N.	•		first duly sworn,
eclare and say that I am	the (Business Manager	of the	Santa Po News
_		<b>F</b>	
•	a weekly news		
panish Language, and a e, State of New Mexic			
e, state of New Mexic otices and advertiseme			
aws of 1937; that the pu			
, -			
aid paper once each w			
ame day of each week is			
lement, once each week	104		ely, the first publi-
ation being on the	29th day of	yet or il.	, 19 <b>48</b> ,
nd the last publication o		` `	is i
9, 48 ; through as might be	encide dine cirente il	and the same	eadaran esta
hat the un	dersigned has personal	knowledge of the	matters and things
et forth in this affidavit	•	\	
	\ . 0		
	1094	<u></u>	Manager
<u> </u>	,		
· ·	Subscribed and swo	orn to before me th	nis 29 to
	· · · · · · · · · · · · · · · · · · ·		
77 FALSE 47	day of Janua	1 - ()	, A.D., 19
00	pay,	J. Kaw	ler \
			Notary Public
	My Commission ex	pires	
	Wassen he	12 1051	

#### AFFIDAVIT OF PUBLICATION

State of New Mexico, County of Lea

T	Robert	L.	Summers
ı.			

Of the Hobbs Daily News-Sun, a daily newspaper published at Hobbs, New Mexico, do solemnly swear that the clipping attached hereto was published once a week in the regular and entire issue of said paper, and not in a supplement thereof for a

period of	-
Jne Issue week	3.
beginning with the issue dated	_
February 6, , 19 43	
and ending with the issue dated	

Robert

Sworn and subscribed to before me

this	7th	day	of
------	-----	-----	----

lebruary Notary Public.

My commission expires \_\_\_

January 7, (Seal)

This newspaper is duly qualified to publish legal notices or advertisements within the meaning of Section 3, Chapter 167, Laws of 1937, and payment of fees for said publication has been made.

#### LEGAL NOTICES

February 6, 1948
NOTICE OF PUBLICATION
STATE OF NEW MEXICO
OIL CONSESSATION
COMMISSION
The Oil Conservation Commis-

sion of New Mexico pursuant to law, hereby gives notice of frear-ing to be held February 17, 1948. at 10:00 o'clock a. m. on said date at Santa. Fe. New Mexico:
THE TEXAS COMPANY and
VORA V. HARTLEY,)
Patitionare

Petitioners)

No. 117 HAROLD HURD, et al,

Respondents.)

STATE OF NEW MEXICO TO:
Harold Hurd, Monument Townsite Company; Ed Holland; B. M.
Keohane; Marianna Keohane; Bernard Botwick Koohane; R. M. Keonand Botwick Koohane; R. M. nard Patrick Keohane; B. M. Keohane, Guardian of the estates of Marianne Keohane and Bernard Patrick Keohane; Marrie T. Rolland. land; L. R. Hammond; C. A. Scheurich; Nelle G. Scheurich; Abner M. Jack, Guardian of the estate of E. E. Jack, incompetent:

Edich L. Jack, Guardian of estate of W. H. Jack, a minor: Mabel Mattix; A. W. Hockenbull T. B. Cavender: W. W. Mare the heirs of Elizabeth A. And son, deceased, Mariah McCulloup deceased, and her heirs unknown son, deceased, Mariah McCullough deceased, and her heirs unknown; J. L. Reed; David Reed, deceased, and his heirs unknown; Safah Reed; a widow, Jewel Dorham, Iola Joiner; Etta Snyder; Clasa Root; LeRoy Reed; Carl Hamby; Gusta Shipman; Robert Brenced; Pearl' Poulson; Elizabeth Lea; Vian Griner; Lillian M. G. Proffttt; Wylie Griner; Melvin Grant Language, Guy Griner; Edgar Grant Language; Georgia Reed Shaw; William Floyd Reed; Claude Reed; Evelyn Reed Lovell; Elizabeth Reed Douthit; Ber'ie Whitmira; Margaret Whitmire Baker Dye Allen M. Whitmire, Roy Whitmira; J. Dell Barber; Owen Hood; John Hood; Mary Hood Balton; John J. Reed; Fannie Reed Williamser; Leona Camp: Emma Reed Jennis, Lester Jennie; James Reed; Benjiamin A. Reed; and all maknown heirs, living or dead of Elizabeth A. Anderson, deceased.

NOTICE IS MEREBY CIVEN to "ou and each of you that The Texas Company and Vora V.

NOTICE IS MEREBY GIVEN to you and each of you that The Texas Company and Vors V Hartley, Pettieners have filed an application and Petition with the Oil Conservation Commission of New Mexico, for the issuants of all tracts of land in the NEV NEW of Section 32. Township I South, Range 37 East, N.M.P.M. for the purpose of production of crude petroleum sil and natural gas; that The Texas Company designated as the preducer of made effective as to all traits of made effective as to all traits of the Texas Company Stratum or strats; the Texas Company Stratum or strats of the Texas Company Stratum or strats o located upon said NE NE | section 32. Township 19 South Range 37 East N.P.M. be a signed a full 40 acre unit allocation for production and the There is company be required by the section of interests in said the section of the s ers of interests in said 10 seven unit in the same ratio as said sugar owners' interest bears to the are of the full unit.

Attorneys for the Petitiones are E. R. Wright of Sansa E. New Mexico, for The Texas Company, and Earl E. Hartley of Clovis, New Mexico, for Vora Hartley.

GIVEN under the seal of said Commission at Santa Fe No. Mexico, on January 14, 1843 (SEAL) R. R. Spainer

STATE OF NEW MEXICO OIL CONSERVATION COM-

R. R. Spurrier, Secretar



P. 0. Box 371 February 2, 1948

Mr. Foster Morrell U. S. Geological Survey Roswell, New Mexico

Dear Mr. Morrell:

We are enclosing Notices of Publication on Cases
No. 117 to No. 127, inclusive, which will be heard in
Santa Fe, February 17 at 10:00 a.m. in the Coronado Loom
of the La Fonda.

Very truly yours,

Betty Wistrand, Chief Clerk

P. 0. Box 871 February 9, 1948

Fonorable John M. Miles Land Commissioner Santa Pe, New Mexico

Dear Governor Kiles:

For your information, we are enclosing Notices of Publication of all cases to be heard February 17, 1:43, at 10:00 o'clock s.m. at the La Fonda Hotel.

Respectfully submitted,

bpw

F. O. Box 871 February 9, 1948

Honorable Thomas J. Mabry Governor of the State of New Mexico Santa Fe, New Mexico

Dear Governor Mabry:

For your information we are enclosing Notices of Publication of all cases to be heard Tebruary 17, 1343, at 10:00 o'clock a.m. at the La Fonda Hotel.

hespectfully submitted,