: The Oil Conservation Commission Box 871	
Santa Fe, New Mexico	
The Sinclair Oil and Gas Company	J. L. Keel "B"
Name of Operator	Name of Lease
Located 660 feet from twell No.	the (\mathbf{M}) or (S) line and 1980 feet
from the (X) or (W) of	17-S31-E
Section	Township Range
is outside the boundaries of any pool produ	cing from the same formation. On
the basis of the information submitted here	with on form C-105, we hereby re-
quest that the <u>Grayburg - Jackson</u>	pool
be extended to include the following area_S,	/2 of Section 5, T-17-S, R-31-E
or that a new pool be created to include the	following described area
Suggested name:	
•	AV/5 - Sl

Asst. Division Superintendent Sinclair Cil & Gas Company Representative

OIL CONSERVATION COMMISSION HOBBS, NEW MEXICO

October 16, 1951

Sinclair Oil & Gas Company Box 1927 Hobbs, New Mexico

Gentlemen:

According to our records your Keeml B 11-N, 5-17-31 is located outside the boundaries of a designated pool. You will, therefore, fill in the enclosed form C-123 and mail in accordance with the instructions thereon.

Yours very truly,

OIL CONSERVATION CONGISSION

A. L. Porter, Jr. Proration Manager

ALP/ed cc/ Zebasel Mr. R. R. Spurrier



GOVERNOR EDWIN L.MECHEM CHAIRMAN

LAND COMMISSIONER GUY SHEPARD

STATE GEOLOGIST R. R. SPURRIER SECRETARY AND DIRECTOR



P. O. BOX 871 SANTA FE, NEW MEXICO

A

COPY

This is to direct your attention to errors in Orders R-92 and R-93.

R-92 extends the Brunson pool to include all of Section 10-21S-37E. The NE/4 of Section 10 had previously been included in the North Brunson pool. Since both pools produce from the same formation this is an overlap. I suggest that the commission consider the consolidation of the pools as soon as possible.


XXXX

A. L. Porter

11-6-51

In Case 323, item (g), I think the word (Pennsylvanian) should be deleted as the Pennsylvanian is not productive in that area and the Commission has designated a Paddock pool as such.

Geo. Hirschfeld



GOVERNOR EDWIN L.MECHEM CHAIRMAN

LAND COMMISSIONER GUY SHEPARD

STATE GEOLOGIST R. R. SPURRIER



P. O. BOX 1545 HOBBS, NEW MEXICO

October 17, 1951

Mr. R. R. Spurrier Cil Conservation Commission Box 871 Santa Fe, New Mexico

Dear Dick:

I am enclosing form C-123 on the Atlantic Rfg. Co. Dickinson "A" 2-L, 1-15-37. You will notice that they request that the Denton Wolfcamp pool be extended to include that N/2 Section12 and all Section 1, 15-37. However, the N/2 Section 12 has already been included in this pool.

Yours very truly,

A. L. Forter, Jr. Proration Manager

ALP/mv

enc. 1



REQUEST FOR THE EXTENSION OF AN EXISTING POOL OR

THE CREATION OF A NEW POOL

TO: The Oil Conservation Commission Box 871 Santa Fe, New Mexico

The Atlantic Reliable Company	De Us Dickinson A	·
Name of Operator	Name of Leas	se
	eet from the (I) or (S) line and_	660 feet
Well No.		
from the (B) or (W) of	15-6	57 -2
Section	on Township	Range
is outside the boundaries of any po	itted herewith on form C-105, we	e hereby re-
quest that the	ton (Wolfeamp)	pool
be extended to include the following	ng area <u>N/2 8ec. 12 and el</u>	ll of Section 1
or that a new pool be created to in	solude the following described as	*e a
or what a new poor be created to in	iciade me forfowing described at	
Suggested name:		

The Atlantic Refining Company
Operator

Representative

OIL COMSERVATION CONSERVATION C

OIL CONSERVATION COMMISSION HOBBS, NEW MEXICO

October 11, 1951

Cose no _____

Atlantic Refining Co. Box 1038 Denver City, Texas

Gentlemen:

According to our records your Dickinson A 2-L, 1-15-37 is located outside the boundaries of a designated pool. You will, therefore, fill in the enclosed form C-123 and mail in accordance with the instructions thereon.


Yours very truly,

OIL CONSERVATION COMMISSION

A. L. Porter, Jr. Proration Manager

ALP/mv

cc/R. R. Spurrier



REQUEST FOR THE EXTENSION OF AN EXISTING POOL

OR

THE CREATION OF A NEW POOL

The Oil	Conservation Commission		
	e, New Mexico		
The	The Texas Company	Blinebry (b) NCT-4	
	Name of Operator	Name of Lease	
1	Located 1980 feet from	om the (N) or KS line and 2310	fe
Well No	o.		
from th	e (E) or (XXI) of 35		7E
	Section	Township Ra	ng
is outsi	de the boundaries of any pool pr	oducing from the same formation.	0
the bas	is of the information submitted i	nerewith on form C-105, we hereby	re
quest th	nat the Langlie-Mattix		ро
		ea E/2 of Section 35, T-23-S,R-	
or that	a new pool be created to include	the following described area	
Suggest	ed name:		
		THE TEXAS COMPANY	Y
		Operator	
		GRICAMA	
		Representati	ve
	VATION COMMISSION	G. R. Brown	
OIL CONST	E. NEW MARKET		
ME			
ly oc	T 29 1951		
* * * *	فاحات خالا		
ではいる			

MAGNOLIA PETROLEUM COMPANY

A SOCONY-VACUUM COMPANY

P. O. Box 672 Roswell, New Mexico October 23, 1951

E

nove

The Oil Conservation Commission Box 871 Santa Fe, New Mexico

Gentlemen:

We are sending herewith, Form C-123, "Request for the Extension of an Existing Pool" in triplicate with 3 plats on the Crossroads-Pennsylvanian Pool in T-9-S, R-36-E.


Forms C-105 have already been forwarded to you by our production department.

Very truly yours,

R. E. Murphy District Geologist

REM:to Enclosures

cc: M. M. Keeble



TO:	The	Oil	${\tt Conservation}$	Commission
	Box	871		
	Sant	a F	New Mexico	0

The		Andrew A			De OF OUT BOTH		
	Name of Ope	rator			Name of Lea	se	
16	Located	660	_feet fror	n the (N) or	r 🎒 line and_	860	_feet
Well No.							
from the (£) or (W) of	33		21	S	372	}
		Se	ction		Township	R	ange
is outside	the boundarie	s of any	y pool pro	ducing fror	n the same for	rmation.	On
the basis	of the informa	ition sub	omitted he	erewith on	form C -105, w	ve hereby	y re-
quest that	the	*****					_pool
be extende	ed to include t	he follo	wing area				
Wi SWi of	new pool be cr	7%; Wg	Nit of Boo		ng descríbed a	rea	
				2	Ope	EUN COMP rator	ANT
					Rep	resentat	ive



The Magne	lia Petreleum	Company	Santa Fe "D"	
	Name of Ope	rator	Name of Lease	
1 Well No.	Located	feet from	the (N) or $()$ line and 198	0 feet
	(#) or (W) of	2 9	9 s	36 E
	,	Section	Township	Range
		,	rewith on form C-105, we he	·
		ation submitted he		•
quest that	the <u>Crossr</u>	eads-Pennsylvanian		pool
quest that	the Gressr	eeds-Pennsylvanien the following area_	Wh Section 28, All Section 2	pool
quest that be extended.	the <u>Grossr</u> ed to include to	eads-Pennsylvanian the following area_ South, Range 36 Ra	We Section 28, All Section 2	pool
quest that be extended.	the <u>Grossr</u> ed to include to	eads-Pennsylvanian the following area_ South, Range 36 Ra	Wh Section 28, All Section 2	pool
quest that be extended.	the <u>Grossr</u> ed to include to	eads-Pennsylvanian the following area_ South, Range 36 Ra	We Section 28, All Section 2	pool

OIL CONSERVATION COMMISSION SANTA FE. NEW MEXICO.

OCT 25 1951

The	kelly Oil Compa	an y	. Mexico "J"	
	Name of Ope	rator	Name of Lease	
1 Well No.		660 feet from th	ne (N) or (S) line and 660	fee
from the	(E) or (T) of	32	24S	38E
		Section	Township	Range
			with on form G-105, we he	-
		ation submitted herev		-
quest tha	t the			poo
quest that	t theded to include t	the following area		poo
quest that	t theded to include to	the following area		poo.

G

T

REQUEST FOR THE EXTENSION OF AN EXISTING POOL OR

THE CREATION OF A NEW POOL

The_	Sinclair Oil & Gas Co	ompany	Ollie Boyd	
	Name of Operator		Name of Lease	
2 Well		feet from	the (N) or (3) line and 440	feet
	the (#/) or (W) of 23		225	37E
		Section	Township	Range
is out	side the boundaries of a	any pool produ	cing from the same formation	on. On
the ba	asis of the information s	submitted here	ewith on form C-105, we her	eby re-
	that the Paddo		ewith on form C-105, we her	eby re- pool
quest	that the Paddo	ock	ewith on form C-105, we her NW/4 of the NW/4 of Section	pool
quest	that the Paddo tended to include the fol T 22 S, R 37 E	ock llowing area		pool

Sinclair Oil & Gas Company
Operator

Orig. signed by George Gray

Representative



GOVERNOR EDWIN L.MECHEM

LAND COMMISSIONER GUY SHEPARD

STATE GEOLOGIST R. R. SPURRIER
BECRETARY AND DIRECTOR



P. O. BOX 1545
HOBBS, NEW MEXICO
October 25, 1951

B

Mr. Jason Kellahin
Oil Conservation Commission
Box 871
Santa Fe, New Mexico

Dear Jason:

I am enclosing herewith form C-123 as filed by Sinclair Oil & Gas Company on their J. L. Keel "B" 11-0, 5-17-31 requesting an extension of the Grayburg Jackson pool to include the South 1/2 of section 5-17-31.

According to my records the application is in order. In making this extension however, it should be noticed that the North 1/2 of section 5 is included within the present boundaries of the Square Lake Pool.

Yours very truly,

OIL CONSERVATION COMMISSION

A. L. Porter, Jr. Proration Manager

ALP/cd

OIL CONSERVATION COMMISSION
SANTA FOR MEN MEXICO.

OCT 29 1951

OCT 29 1951

DIL CONSERVATION COMMISSION

SANTA FE, NEW MEXICO

OIL CONSERVATION CONSERVION
SANTA FOR THE MANAGEMENT OF THE PROPERTY OF THE PR

August 27, 1951

Skelly Oil Company Drawer D Hobbs, New Mexico

Gentlemen:

According to our records your Mexico J 1-P, 32-24-38 is located outside the boundaries of a designated pool. You will therefore fill in the enclosed form C-123 and mail in accordance with the instructions thereon.

Since this well is located more than one mile from an existing poel producing from the same formation, it will be prorated in accordance with the rules governing wildcat wells until it is included in a designated pool.

Yours very truly,

OIL CONSERVATION COMMISSION

A. L. Perter, Jr. Proration Manager

ALP/od oc/ Mr. R. R. Spurrier

GOVERNOR EDWIN L.MECHEM CHAIRMAN

LAND COMMISSIONER GUY SHEPARD

STATE GEOLOGIST R. R. SPURRIER SECRETARY AND DIRECTOR



P. O. BOX 1545 HOBBS, NEW MEXICO

October 10, 1951



Care ho

++

Mr. R. R. Spurrier Box 871 Santa Fe, New Mexico

Dear Mr. Spurrier:

I am enclosing form C-123 as submitted by the Skelly Oil Company on their Mexico J 1-F, 32-24-38, Wildcat location.

Yours very truly,

A. L. Forter, Jr. Froration Manager

ALF/mv

GOVERNOR EDWIN L. MECHEM
CHAIRMAN
LAND COMMISSIONER GUY SHEPARD
MEMBER
STATE GEOLOGIST R. R. SPURRIER
BECRETARY AND DIRECTOR



P. O. BOX 1545 HOBBS, NEW MEXICO

October 19, 1951

F

Mr. Jason Kellahin Oil Conservation Commission Attorney Box 871 Santa Fe, New Mexico

Lear Jason:

I am in receipt of a copy of form C-123 from the Magnolia Fetroleum Company requesting that a new pool named the North Cary Pool be created for their Carson 16-D, 33-21-37. On the basis of the information in our files, however, I believe the Commission should consider the extension of the McCormack Pool to include the W/2 Section 33 T. 21-37.

The McCormack pool as it now exists includes the 5/2 Section 29 and all of Section 32. Located within this pool are two wells, the Stanolind Oil & Gas Company Turner 3-F, 29-21-37 and the Gulf McCormack 11-A, 32-21-37. The Magnolia Carson #16 is located 860 feet from the boundary and is apparently producing from the same formation according to the information listed below.

	Top of Pay	Surface Elevation
Gulf McCormack #11	7145	3473
Stanolind Turner #3	7150	3477
Magnolia Carson #16	7147	3474

The above information is submitted for consideration by the Commission when this matter is brought up for hearing.

Yours very truly,

A. L. Forter, Jr. Froration Manager

ALP/mv

cc/Magnolia Fetroleum Company