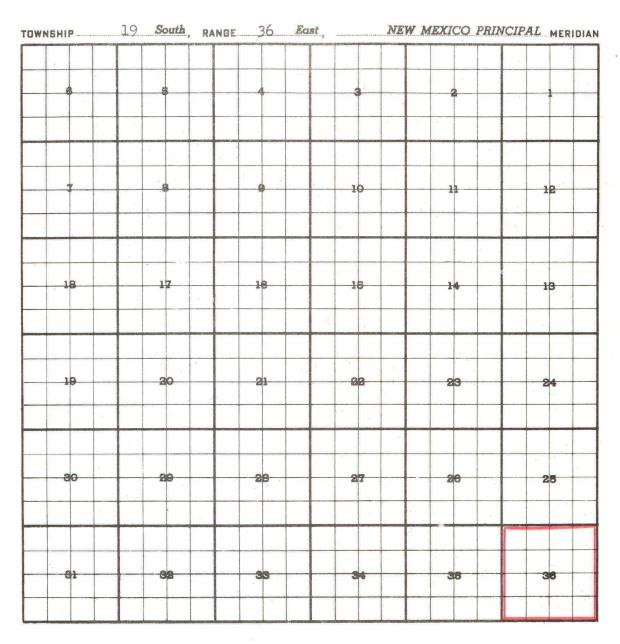
Case 780 (a) Creation of a new pool-Monument-Ellenburger-Gas

County LEA Pool MONUMENT-ELLENBURGER



Depth Range 9-10 Producing Formation-Ellenburger

Purpose: To create a new gas pool for Ellenburger gas production to include

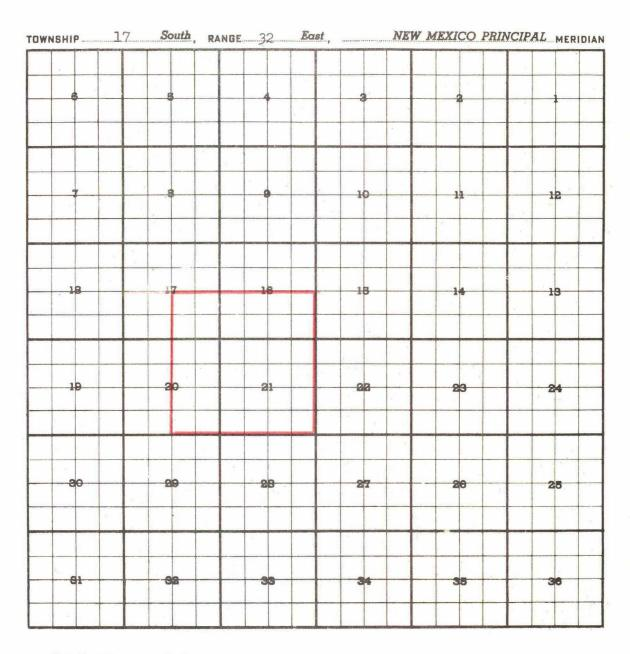
the Gulf Oil Corp.'s Graham-State "F" #5-E in Unit P of Section 36-19S-36E

producing from the Ellenburger dcs. 9785, completed for Ellenburger

gas 8-13-54

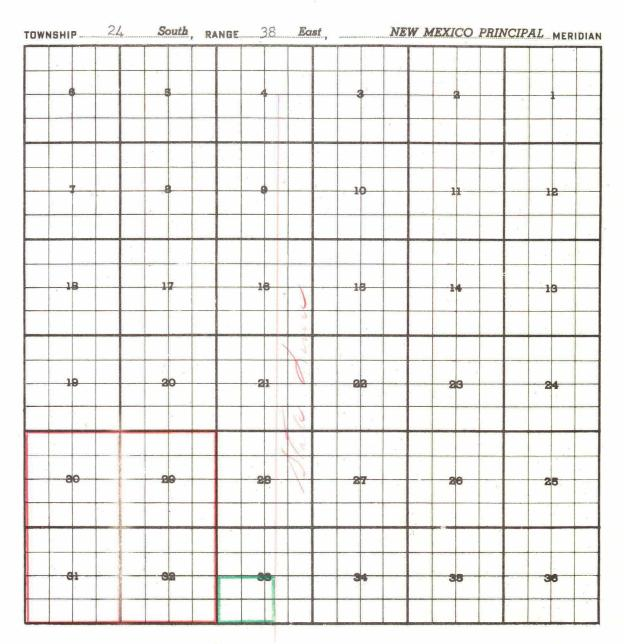
Proposed Boundary: Colored in Red-All of Section 36

CountyLEA	Pool MALJAMAR-ABO
-----------	-------------------



rurpose:	To create a new pool to include Buffalo Oil Co.'s M. E. Baish "A" recompletion to the Abo, in Unit F of Section 21-175-32E, t.p.
	8980-completed for the Abo Sept. 1, 1954
Proposed	Boundary: Colored in Red: S/2 Sec. 16; SE/4 Sec. 17; E/2 Sec. 20; all Sec. 21

County LEA Pool DOLLARHIDE-QUEEN



Depth Range 0-5 Producing Formation-Queen

Purpose-To include Gulf Oil Corp. Harry Leonard "A" #38 in Unit M of Section 33-24S-38F producing from the Queen and comp. 8-26-54 dcs. 3604

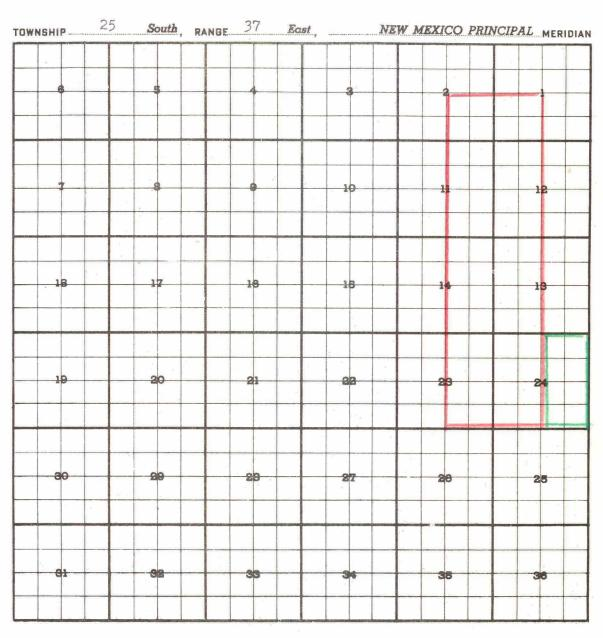
Eyisting Boundary: Colored in Red

Proposed Extension: Colored In Green That portion of the S/2 of Section

33 lying within the state of New Mexico

Case 780 (e) Extension of the Justis Gas Pool

County_____Pool__JUSTIS



Producing 1	Formation:	Glorietta	
ound to be	productive,	by new geological	findings
	. 0		
in Green E/	2 Sec. 24		-
	ound to be	ound to be productive,	

OIL CONSERVATION COMMISSION HOBBS, NEW MEXICO

Case

In the matter of the application of the Oil Conservation Commission of New Mexico upon its own motion for an order for the extension of existing pools or the creation of new pools, and defining the vertical limits of existing pools in Lea County, New Mexico, and giving notice to all persons and parties interested in the subject matter thereof to appear and show cause why such creations and extensions should not be made.

(a) Create a new rool in Lea County, New Mexico, classified as a gas pool for Ellenburger production, designated as the Monument-Filenburger Pool and described as:

Twp. 19 South, age. 36 East
All of Section 36
and such other lands contiguous etc.

(b) Create a new rool in Lea County, New Mexico, classified as an oil pool for Abo production, designated as the Baish-Abo and described as:

Two. 17 South. Rge. 32 East 5/2 of Section 16 5E/4 of Section 17 E/2 of Section 20 All of Section 21

and such other lends contiguous etc.

(c) Extend the Dollarhide-Queen Pool boundary in Lea County, New Mexico, to include therein:

Two. 24 South. Rge. 38 East
Section 33-all the 5/2 that lies within the State of

New Mexico

and such other lands contiguous etc.

(d) Extend the vertical limits of the Teas Fool to include all of the Yates and Seven Rivers formations.

(c) Extend the Justic Pool boundary in Sea. County, New Mexico to include therein:

Sup 25 South, Pge 37 East

E/2 of Section 24

and such other lands contiguous e.t.c.