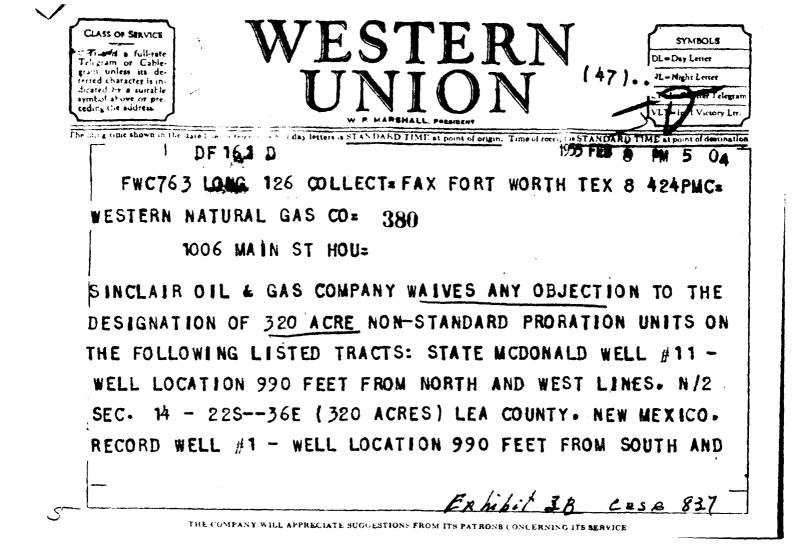
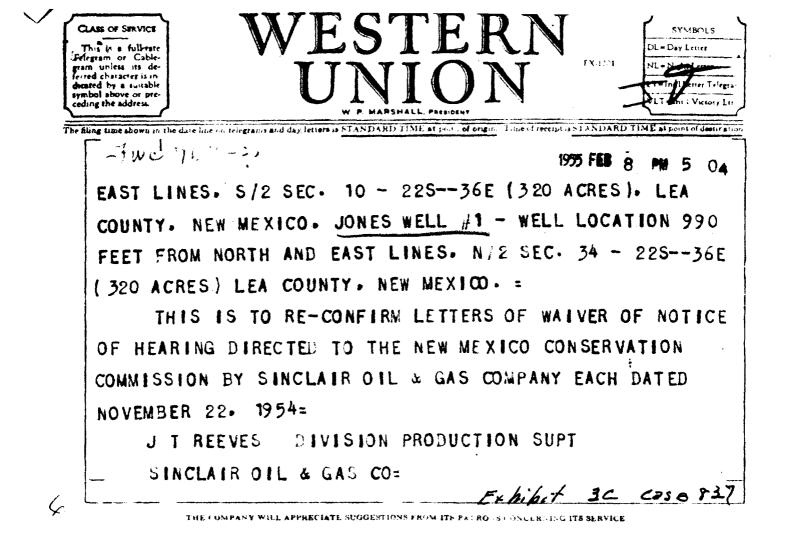
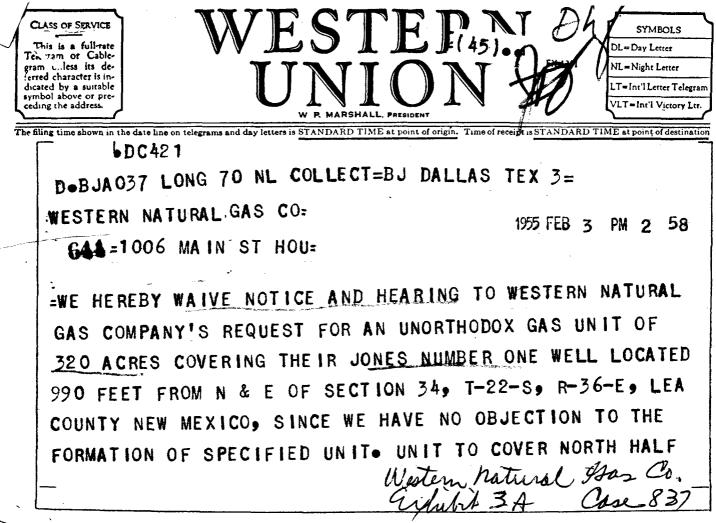

ESTERN CLASS OF SERVICE SYMBOLS This is a full-rate DL+Day Letter Telegram or Cable-gram unless its de-inrred character is in-NL = Night Letter dicated by a suitable LT=Int'l Letter Telegran ave hal shove or preceding the address. VLT = Int'l Victory Ler The filing time shown in the date line on telegrams and day letters is STANDARD TIME at point of orgin. Time of receiptis STANDARD TIME at point of destination DD447 D.F.WD 396 PD=FAX FORT WORTH TEX 8 230PMC= 1955 FEB 8 PM 2 52 WESTERN NATURAL GAS CO.ATTN PAUL C WRIGHT= 1006 MAIN ST HOU= REURLETS FEBRUARY 3. 1955, GULF OIL CORPORATION HAS NO OBJECTION TO 320-ACRE UNITS AS AUTHORIZED UNDER NMOCC NSP-60 AND (NSP-62=) B E THONPSON GULF OIL CORPN= one No.1 Exhibit 3D case 837 THE COMPANY WILL APPRIMATE SUGGESTIONS FROM ITS PATRONS CONCERNING ITS SERVICE.







THE COMPANY WILL APPRECIATE SUGGESTIONS FROM ITS PATRONS CONCERNING ITS SERVICE



THE COMPANY WILL APPRECIATE SUGGESTIONS FROM ITS PATRONS CONCERNING ITS SERVICE

New Mexico Oil Conservation Commission Post Office Box 871 Santa Fe, New Mexico

Gentlemen ·

Western Natural Gas Company has informed us that they have requested the approval of an unorthodox gas promation unit under the provisions of Rule 5, Order No. R-520, covering their <u>Jones No. 1</u> Well, located <u>990' from N & E, 34-22-36</u>, lea County, New Mexico. We have been advised that this unit consists of <u>320</u> acres situated in the <u>N 1/2</u> of Section <u>34</u>, T22S, R36E of Lea County, New Mexico. Please accept this as our waiver of notice and hearing on this application since we have no objection to the formation of the specified unit.

Very truly yours,

Dalport Oil Company Бу: <u>Ш.</u>



## **GULF OIL CORPORATION**

P. O. DRAWER 1290 · FORT WORTH 1, TEXAS

FORT WORTH PRODUCTION DIVISION

GORDON H. FISHER DIVISION PRODUCTION MANAGER

November 30, 1954

New Mexico Oil Conservation Commission Santa Fe, New Mexico

Gentlemen:

This is to advise that Gulf Oil Corporation has been given due notice that Western Natural Gas Company has made application for a 320-acre non-standard gas proration unit. We hereby waive notice of hearing, and advise that we have no objection to the granting of said unit as described below:

> Consisting of the N/2 of Section 34, T-22-S, R-36-E, Jalmat Gas Pool, Lea County, New Mexico, to be assigned to Western Natural Gas Company's Jones No. 1 Well, located 990 feet from the north and east lines of said Section 34.

Executed this 30th day of November, 1954.

Yours very truly,

GULF OIL CORPORATION

Title: AttornevH n-Fac

# SINGLAIR OIL & GAS COMPANY

#### FAIR BUILDING

#### FORTWORTH, TEXAS

November 22, 1954

New Mexico Oil Conservation Commission, Box 871, Santa Fe, New Mexico.

> Re: Western Natural Gas Company #1 Jones Lea County, New Mexico

Gentlemen:

We are advised that the Western Natural Gas Company has requested approval of a 320 acre non-standard gas proration unit under the provisions of Rule 5. This unit described as the N/2of Section 34-22S-36E is to be assigned their #1 Jones well located as follows:

> 990' from the North line and 990' from the East line of Section 34-22S-36E, Lea County, New Mexico.

Sinclair Oil & Gas Company, as an offset operator, waives any objections to the designation of this non-standard gas proration unit above described and to the usual waiting period after filing of application.

Yours truly,

-07-0

P. C. Brooke Vice-President

MH:EOH cc: Western Natural Gas Company 1006 Main Street.

1006 Main Street, Houston 2, Texas OIL CONSERVATION COMMISSION

BOX 2045

HOBBS, NEW MEXICO

DATE Dec. 22; 1954

MR. W. B. MACEY OIL CONSERVATION COMMISSION		
BOX 871 SANTA FE, NEW MEXICO	RE: PROPOSED NSP	62
Dear Mr. Macey:	PROPOSED NSL	
I have examined the application dated _	none	
for the <u>Western Natural Gas Company</u> Jo Operator Lease	nes #1-A 34-22 and Well No.	-36 S-T-R
and my recommendations are as follows:		
Recommend 320 acres as requ	ested but Commiss	sion should ask
for GOR test on this well.		
		*****
	n yan ganan daga yan daga yan daga marki sangan sa sa sa sa	
	Yours very truly,	,

OIL CONSERVATION COMMISSION

tanley U Stanley A. Stanley Engineer

hs

#### OIL CONSERVATION COMMISSION

P. O. BOX 871

SANTA FE, NEW MEXICO

December 27, 1954

Western Natural Gas Company 1006 Main Street Houston 2, Texas

Attention: Mr. Paul C. Wright

Administrative Order NSP-62

Gentlemen:

ţ

Reference is made to your application for approval of a 320-acre nonstandard gas proration unit in the Jalmat Gas Pool consisting of the following acreage:

> Twp. 22 South, Rge. 36 East, NMPM N/2 of Section 34

It is understood that this unit is to be ascribed to your Jones Well No. 1, located 990' from the North and East lines of Section 34, Township 22 South, Range 36 East, NMPM, Lea County, New Mexico.

Inasmuch as you enclosed waivers from the offset operators agreeing to the formation of the proposed unit, it is possible for immédiate approval to be granted. Therefore, by authority granted me under provisions of Rule 5, Section (b)-5 of the Special Rules and Regulations of the Jalmat Gas Pool, as set forth in Order R-520, you are hereby authorised to operate the above described acreage as a non-standard gas proration unit, with allowable to be assigned thereto in accordance with pool rules, based upon the unit size of 320 acres.

Very truly yours,

W. B. Macey Secretary - Director

&BM:jh

cc: Oil Conservation Commission, Hobbs

N. M. Oil & Gas Engineering Comm., Hobbs

Alle. 27

6

Wright Attention:

Gentlemen:

Administrative Order NSP -\_\_\_

Reference is made to your application for approval of a 320 -acre non-standard gas proration unit in the <u>Jalmat</u> Gas Pool consisting of the following acreage:

Two 22 South of N/2, of Section It is understood that this unit is to be ascribed to your the 1 MTA and

Inasmuch as you enclosed waivers from the offset operators agreeing to the formation of the proposed unit, it is possible for immediate approval to be granted. Therefore, by authority granted me under provisions of Rule 5, Section (b)-5 of the Special Rules and Regulations of the  $\underline{\int a / mat}$ Gas Pool, as set forth in Order R- $\underline{500}$ , you are hereby authorized to operate the above described acreage as a non-standard gas proration unit, with allowable to be assigned thereto in accordance with pool rules, based upon the unit size of  $\underline{300}$  acres.

Very truly yours,

W. B. Macey Secretary - Director

## OIL CONSERVATION COMMISSION P. O. BOX 871 SANTA FE, NEW MEXICO



March 11, 1955

Western Natural Gas Company National Standard Building Houston 2 - Texas

Attention: Mr. Paul C. Wright

Gentlemen:

We attach copies of Order R-601, R-602 and R-603 issued by this Commission under date of February 28, 1955, in Cases 836, 837 and 838, respectively.

Very truly yours,

W. B. Macey Secretary - Director

 $\mathbb{W}$ 

WBM:nr

## OIL CONSERVATION COMMISSION P. O. BOX 871 SANTA FE, NEW MEXICO

January 21, 1955

Western Natural Gas Company 1006 Main Street Houston 2, Texas

#### Re: Administrative Order NSP-62

Attention: Mr. Paul Wright

Gentlemen:

On December 27, 1954, by virtue of the provisions of Administrative Order NSP-62, I approved the formation of a non-standard gas proration unit consisting of the following described acreage in the Jalmat Gas Pool:

Section 34, Township 22 South, Range 36 East N/2

Information available to me at this time indicates that I exceeded the authority granted to me by the provisions of Rule 5-b of Order R-520, (Jalmat Pool Rules) due to the fact that the third paragraph of Rule 5-a specifically limits the maximum amount of acreage that may be assigned to a gas well, the amount being governed by the well location.

The formation of a 320-acre non-standard proration unit with your Jones Lease, Well No. 1, located 990 feet from the North line and 990 feet from the East line is contrary to the provisions of this rule.

On February 16, 1955, this Commission will hold hearings directed to you as operator for you to show cause why the acreage assigned your Jones Well No. 1, NE/4 NE/4 Section 34, Township 22 South, Range 36 East, NMPM, Jalmat Gas Pool, should not be reduced to 160 acres in accordance with the provisions of Paragraph 3 of Rule 5-a of Order R-520. The description of this 160 acre unit is as follows:

## OIL CONSERVATION COMMISSION P. O. BOX 871 SANTA FE, NEW MEXICO

-2-

## Section 34, Township 22 South, Range 36 East NE/4

This proposed reduction would be effective March 1, 1955. You will of course be afforded the opportunity to present any testimony or evidence to support the formation of the proration unit as it now exists.

This letter is being directed to you so that you can prepare your case, if you so desire. A copy of the advertisement will be mailed to you when available.

Very truly yours,

W. B. MACEY, Secretary-Director

WBM/ir