ase# 1064 00 **Refining Company** wo AND. TEXAS Margh 13, 1956 head Nr y Re: Dual Completion New Mexico State "AO" Well No. 1 alition SW/4, Section 11, T-19-S, R-36E. Lea County, New Mexico New Mexico Oil Conservation Commission Box 371 Santa Fe, New Mexico Gentlemen: Humble Oil & Refining Company respectively requests that we be

granted a permit to dual complete our New Mexico State "AO" Well No. 1 as a gas well from the upper Queen in the Eumont Pool and as an oil well from the lower Queen in the Eumont Pool. In support of this application we submit the st following information:

1. New Mexico State "AO" Well No. 1 will be located 660 feet from the south line and 1980 feet from the west line of Section 11, T-19-S, R-36-E, Lea County, New Mexico.

2. Well will be drilled to a total depth of approximately 4100 feet and a string of 5 1/2 inch casing set on bottom.

3. The lower Queen will be perforated for oil production from an approximate interval of 4045-4100 feet. This section will produce as an oil well through the tubing.

4. The upper Queen will be perforated for gas production at an function at an approximate interval of 3875-3920 feet. This section will produce as a gas well through the casing Tubung annual

5. A packer will be set so as to segregate the producing intervals.

Emoreoz

6. The dual completion of this well will be in the interest of conservation and the mechanics of the dual completion are feasible and practical.

7. The non-standard gas proration unit will be described as the SW/4 of Section 11, T-19-S, R-36-E.

6. Said proration unit lies wholly within a single governmental section and consists of contiguous quarter-quarter sections.

9. The entire proposed unit may be resonably presumed to be productive of gas.

10. The length or width of said unit does not exceed 5230 feet.

New Mexico Oil Conservation Commission March 13, 1955 Page 2

_ `•. ⁰

ll. Copies of this application have been furnished to all offset operators by certified mail.

12. Attached is a diagramatic sketch, Form C-128, and location plat.

We request that the Oil Conservation Commission issue the necessary order permitting the dual completion of said well and permitting the assignment of a non-standard gas proration unit.

I hereby certify that the information given above is true and complete to the best of my knowledge.

Yours very truly,

HUMBLE CIL & REFINING COMPANY

J. W. HOUSE Division Superintendent

By NENensley H. L. Hensley

Asst. Div. Superintendent

Sworn to and subscribed before me this the 13th day of March 1956.

MER SHIRLEY J. ELMER

Notary Tublic in and for Hidland County, Texas



HUMBLE OIL & REFINING COMPANY

March 13, 1956

Stanolind Oil & Gas Company × Box 899 Hobbs, New Mexico

Gulf Oil Corporation Box 2167 Hobbs, New Mexico

Shell Oil Company / Box 1957 Hobbs, New Mexico Sinclair Oil & Gas Company Box 1470 Hobbs, New Mexico

Tide Water Associated Oil Company Attn: J. B. Holloway Box 1404 Houston, Texas

harris A.A. a Karler

Gentlemen:

Attached is Humble Oil & Refining Company's application to the Oil Conservation Commission of New Mexico for permission to dual complete New Mexico State "AO" Well No. 1 as a Eumont gas well from the upper Queen and as a Eumont oil well from the lower Queen. The non-standard gas provation unit to be assigned will be described as the SW/4 of Section 11, T-19-S, R-36E, Lea County, New Mexico.

This application is submitted to you as an offset operator in compliance with Commission rules and regulations.

Yours very truly,

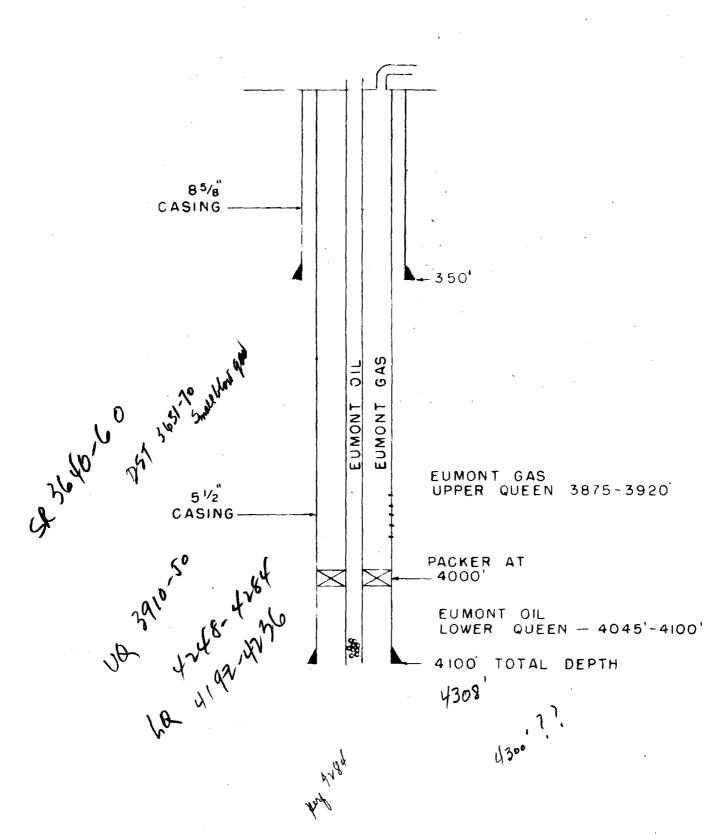
HUMBLE OIL & REFINING COMPANY

J. W. HOUSE Division Superintendent

By NCoven Long H. L. Hensley

H. L. Hensley Asst. Div. Superintendent

AJT:jfg Attachment



SCHEMATIC DIAGRAM OF PROPOSED DUAL COMPLETION HUMBLE - NEW MEXICO STATE "AO"

| NEW MI | EXICO TION COMMISSION | | | | |
|--|---|--|--|--|--|
| | Form C-128 | | | | |
| Well Location and/o | Date 3-12-56 | | | | |
| Operator HUMBLE OIL & REFINING L | ease NEW MEXICO STATE "AO" | | | | |
| Well No. Section Townsh | nip 19-5 Range <u>36-E</u> NMPM | | | | |
| Located 660 Feet From SOUTH Li | ine, 1980 Feet From WEST Line, | | | | |
| LEA County, New Me | exico. G. L. Elevation | | | | |
| Name of Producing Formation UPPER-QUEEN | Pool EUMONT GAS Dedicated Acreage 160 | | | | |
| (Note: All distances must be from | m outer boundaries of Section) | | | | |
| | | | | | |
| | | | | | |
| | | | | | |
| | | | | | |
| | 11111111111 | | | | |
| | | | | | |
| | | | | | |
| | | | | | |
| | | | | | |
| | ////// | | | | |
| | | | | | |
| | | | | | |
| | +++++++++++++++++++++++++++++++++++++++ | | | | |
| | | | | | |
| 1980 | | | | | |
| - 09g | | | | | |
| SCALE : 1" = 1000 ' | | | | | |
| 1. Is this Well a Dual Comp. ? Yes No. | This is to certify that the above plat was | | | | |
| 2. If the answer to Question 1 is yes, are there | prepared from field notes of actual surveys made by me or under my supervision and | | | | |
| any other dually completed wells within the dedicated acreage? Yes No | that the same are true and correct to the best of my knowledge and belief. | | | | |
| Nama N PAIRa 10 | Data Survivada 7 10 50 | | | | |

| Position , | ASS | IST | ANT | C | DIVIS | K N | S | UPI | RIN | TEN | DEN |
|------------|-----|-----|-----|---|-------|------------|---|-----|-----|-----|-----|
| Representi | | | | | | | | | | | |
| | | | | | MI | | | | | | |

Date Surveyed 3-12-56 S. T. Shaban Registered Professional Engineer and/or Land Surveyor

NEW MEXICO OIL CONSERVATION COMMISSION

| r | | | OIL CONDEN | | | | Form C-l | 28 | | |
|----------------------|--------------------------------|------------------------------|---------------|---------|--------------|-----------------------------|----------------|----------|--|--|
| | | We | ll Location a | nd/or (| Gas Prorat | ion Plat | | | | |
| | | | | | | | 3-12-5 | 6 | | |
| Operator_ | HUMBLE | OIL & REFIN | IING CO. | Lea | se NEW | MEXICO ST | ATE AO | | | |
| Well No. | 1 | Section | | wnship | 19-5 | Range | 36-E | NMPM | | |
| Located | 660 | Feet From | n SOUTH | Line | , 1980 | Feet Fr | om <u>WEST</u> | Line, | | |
| LEA | i inte | | County, New | Mexi | o. G. L. | Elevation | | | | |
| Name of F | | Formation L | | | | | | ge 40 | | |
| | (No | te: All distan | nces must be | from | outer bound | aries of Sec | ction) | | | |
| | | | | 1/ | 11/1 | | // | | | |
| | · · · | | | | 1/1/ | V//// | | | | |
| | | 1.1.1 | | 1/2 | 1111 | Y/// | 11 | ~ | | |
| | | | | V/ | 1/// | 11/1 | IA | | | |
| | | 1.1.1.1.1.1 | | 1 | | 1/ // | 11 | | | |
| | | | | 17 | TTT | * = + + + | 7/2 | | | |
| | | | | 1/ | 1111 | 1//// | 1 | | | |
| | | | | | 1//// | 1//// | // | | | |
| | | | | | | X//// | 11 | | | |
| | | | | | S//// | X//// | 11 | | | |
| | | | | - 17 | | X//// | \square | | | |
| | | | | · // | //// | | T_{λ} | | | |
| | | | | V/ | 1//// | 1//// | // | | | |
| | | | | | 1//// | V//// | 11 | | | |
| | | | | | ///// | Y//// | 11 | | | |
| | | | | | //// | 1//// | 11 | | | |
| | | | | | | 4-1-1-1- | A | | | |
| | | 1.1.1.1.1.1.1.1.1.1 | | | ///// | 1//// | 11 | | | |
| | 1.1 | a series (S | | // | ///// | 1//// | // | | | |
| | | 1980' | | V/ | 1//// | 1///, | | | | |
| | | | - ,05 | | ///// | 1/1/1 | | | | |
| | | | - 66 | | ///// | 1//// | | | | |
| | SCA | LE: 1"=1000' | | | | W. I. I. I. | | | | |
| . Is this | Well a Du | al Comp. ? Y | es No . | | This is to a | certify that | the above p | lat was | | |
| | | | | | | om field no | | | | |
| | | Question l i completed we | | | | e or under 1 ne are true | | | | |
| | | e? Yes | | 4 | | knowledge a | | t to the | | |
| | 10 C 10 C | | | | | | | | | |
| Name | ALBA | ensley | | | | yed <u>3-12</u> | | | | |
| Position | ASSISTANT | DIVISION SUP | ERINTENDENT | - 10 | D | Profession | haha | | | |
| Represent Address | | LE OIL & REP | | | | | hal Enginee | r and/or | | |
| | ddress BOX 1600 MIDLAND, TEXAS | | | | | Land Surveyor | | | | |

MAN HUMBLE OIL & REFINING COMPANY

Case No. 1064

1223 APR 30 PM 1:17

MIDLAND, TEXAS April 27, 1956

AMENDED APPLICATION

Re: Dual Completion New Mexico State "AO" Well No. 1, SW/4 Section 11, T-19-S, R-36-E, Lea County, New Mexico

New Mexico Oil Conservation Commission Box 871 Santa Fe, New Mexico

Gentlemen:

·••

J. W. HOUSE

Humble Oil & Refining Company respectively requests that we be granted a permit to dual complete our New Mexico State "AO" Well No. 1, as a gas well from either the upper Queen or Seven Rivers and an oil well from the lower Queen in the Eumont Pool. In support of this application we submit the following information:

- 1. New Mexico State "AO" Well No. 1 will be located 660 feet from the South line and 1980 feet from the West line of Section 11, T-19-S, R-36-E, Lea County, New Mexico.
- 2. Well has been drilled to a total depth of 4308 feet.
- 3. The lower Queen is perforated for oil production from 4192 4236 feet and 4248 4284 feet. This section will produce as an oil well through the tubing.
- 4. The upper Queen will be perforated from 3910 3950 feet. Should this section produce oil, then it will produce with the lower Queen, but should this section be gas, then it will produce through the casing as the gas section of the dual completion.
- 5. The Seven Rivers will be perforated for gas production from 3640 3660 feet.
- 6. A packer will be set so as to segregate the producing intervals.
- 7. The dual completion of this well will be in the interest of conservation and the mechanics of the dual completion are feasible and practical.

a

New Mexico Oil Conservation Commission April 27, 1956 Page 2

- 8. The non-standard gas proration unit will be described as the SW/4 of Section 11, T-19-S, R-36-E.
- 9. Said proration unit lies wholly within a single governmental section and consists of contiguous quarterquarter sections.
- 10. The entire proposed unit may be reasonably presumed to be productive of gas.
- 11. The length or width of said unit does not exceed 5280 feet.
- 12. Copies of this application have been furnished to all offset operators by certified mail.
- 13. Attached is a diagrammatic sketch and location plat. Form C-128 was furnished with original application.

I hereby certify that the information given above is true and complete to the best of my knowledge.

Yours very truly,

HUMBLE OIL & REFINING COMPANY

J. W. HOUSE, Division Superintendent

By: Nº Henoler

Asst. Div. Superintendent

Sworn to and subscribed before me this 27th day of April 1956.

Notary Public in and for Midland County

HUMBLE OIL & REFINING COMPANY

MIDLAND. TEXAS April 27, 1956

J. W. HOUSE

Atlantic Refining Company Box 871 Midland, Texas

Amerada Petroleum Corporation Attention: Mr. R. S. Christie Box 2040 Tulsa, Oklahoma Shell Oil Company Box 1957 Hobbs, New Mexico

Tide Water Assoc. Oil Co. Attention: Mr. J. B. Holloway Box 1404 Houston, Texas

Gulf Oil Corporation Box 2167 Hobbs, New Mexico

Gentlemen:

Please find attached a copy of Humble Oil & Refining Company's amended application to dual complete New Mexico State "AO" Well No. 1, Eumont Pool, Lea County, New Mexico.

This application is furnished you as an offset operator in compliance with Commission rules and regulations.

Yours very truly,

HUMBLE OIL & REFINING COMPANY

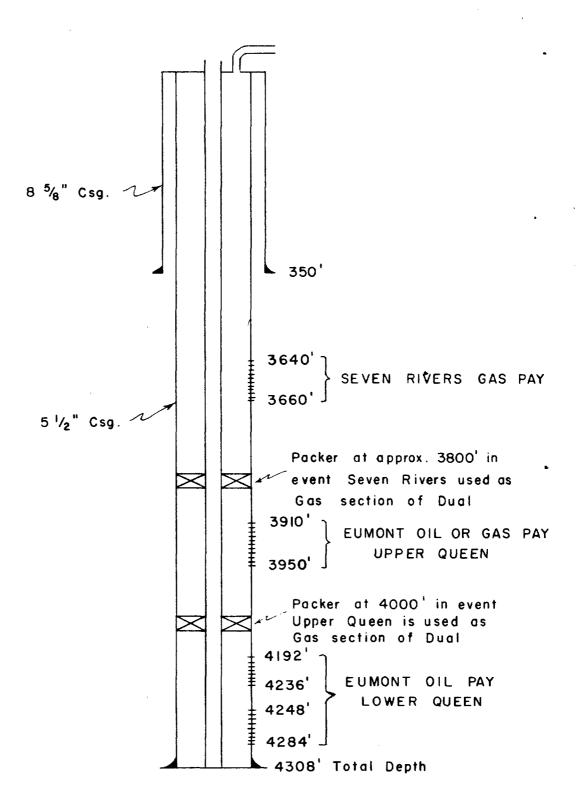
J. W. HOUSE, Division Superintendent

By: Al Alenoley

Asst. Div. Superintendent

AJT/se Attachment

SCHEMATIC DIAGRAM OF PROPOSED DUAL COMPLETION HUMBLE - NEW MEXICO STATE "AO"

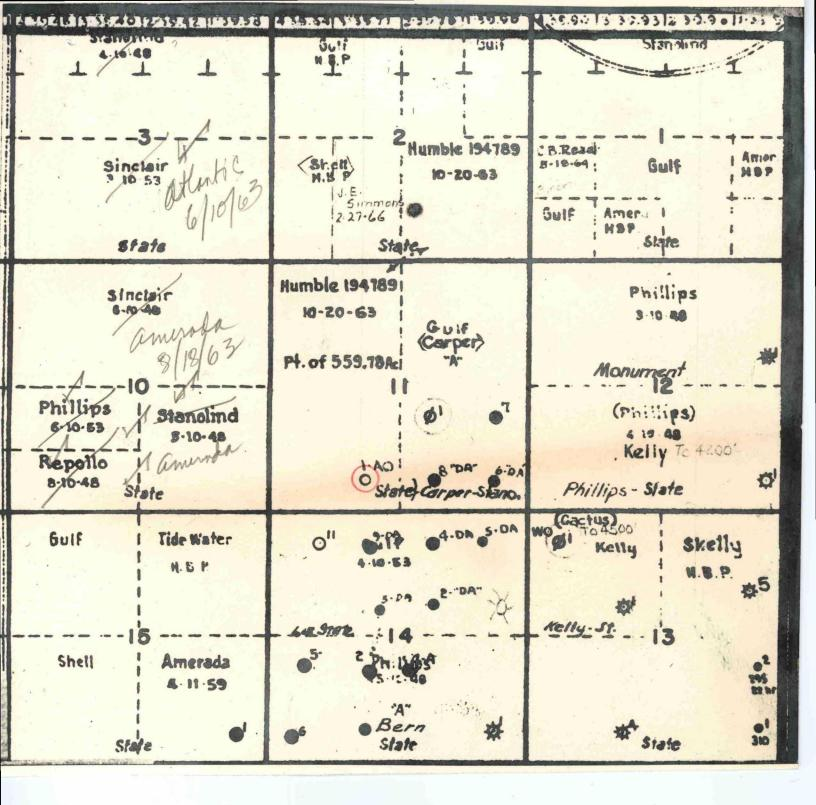


.

• *

| Atlantic | Shell H.B.P. A-1118 Carper Drig. I ^{1-B} State ^{TD40} | Gulf H.B.P. B-243 Gulf H.B.P. B-1595 Gulf H.B.P. H.B.P. H.B.P. H.B.P. B-1585 State B-1046 | 3932 Ac c Contin B-26 A- 7 ↓ |
|-------------------------------------|---|---|--|
| Amerada | Humble 10-20-63 E-7511 "A0" E 7419 "DA" II "Corper Drlg" EI 3753 TD 4690 Y 2915 Stano.State F22 Stote Leo Stote | Phillips B-10164 Phillips B-10233 Phillips B-10233 Phillips-State Phillips B-2 Phillips B-10233 | /T Gu H. B A 111 Shell 2 3.6 M J. M. Kelli 9-10-62 E-6506 |
| Tide Water H.B.P. B-2330 5 | Oll Gulf $Transform = 1000 \text{ Gulf}$ F30 E-74 19 F30 E-74 19 F30 E-74 19 F30 E-74 19 F30 E-74 19 F30 E-74 19 F30 E-74 19 F114 E1 3730 Transform = 1000 M 3 - 4 - 5 E-5 E-5 | Cactus Drig. Jno. M. Kelly E-7355 | Munt Tr. ¹ Ar 2 4 Amerodo ² G ¹¹ F |
| i e ¹ | € 3 FIIS State Bern' 19M | El Paso Natural Gas, S | • ¹ State |

HUMBLE OIL & REFINING COMPANY EXHIBIT NO. 1



Au.