OIL CONSERVATION COMMISSION

P. O. BOX 871

SANTA FE, NEW MEXICO

September 28, 1956

Jugunia 10-2-55.2.

Mr. R. H. Blackman, Jr. Potash Company of America Carlsbad, New Mexico

1

Dear Sir:

Enclosed is a copy of Order R-880 issued September 27, 1956, by the Oil Conservation Commission in Case 1130, which was heard on August 16th. We will mail you some additional copies of this order for distribution to the other potash companies as soon as they are available.

Very truly yours,

A. L. Porter, Jr. Secretary - Director

brp Encl.



UNITED STATES MAIN DEPARTMENT OF THE INTERIOR GEOLOGICAL SURVEY

1956 MAY 14 AM P. O. Box 6721 RosvER, Nev Mexico

Ney 11, 1956

Nemor and um

To: File

69

From: 011 and Gas Supervisor, Roswell, New Mexico

Subject: Oil - Petash Conference, May 4

On May 4, a conference was held in this office to discuss the proposed drilling of four wells in the SDT sec. 25, T. 19 S., R. 30 E., lease New Mexico 06770, Velma Petroleum Corporation, lessee, and the protect to such drilling made by Potash Company of America. The following were presents Mesars. Porter, Rieder, Gurley, Hanson, and Armstrong, representing the Oil Conservation Gaumission; Mesars. Falton and MeConnell from the Regional Mining Supervisor's office in Carlsbad; Mesars. Elsemman and Prots representing Potash Company of America; Mr. Larey Wise, representing Velma Petroleum Corporation, and Mesars. Canfield, Ensuf, and Anderson of this office.

The SE⁺ sec. 28 is in the potash area as specified by the Department of Interior and as defined by Order No. R-111-A of the Oil Conservation Commission, and the lease contains the required stipulations regarding the drilling of wells for oil and gas. Velma's proposal is to drill four wells in the SE⁺ sec. 28, one well to be in the approximate center of each of the four 40-acre tracts. The objective horizon is the Yates formation expected at 1700-1800 feet. The mearest productive well is No. 1 Yates "A" in the SM⁺ Sec. 25 which was completed in March of 1956, pumping 49 barrels of 30 gravity oil from the Yates formation, 1653-1680 feet. Welma proposes to comply with all of the requirements of Order No. R-111-A and any requirements of the Seclogical Survey regarding the drilling, casing, and commuting of the well.

Potash Company of America's protast is based on the fact that the proposed location for well No. 4 fulls within its open mine workings; the proposed location of well No. 3 falls within 200 feet of its open mine workings, and the proposed location for well No. 1 falls within 850 feet of its open mine workings. All three of said locations are within the limits of commercial potash deposits which Potash Company of America states are included in the areas to be mined within its present five-year plan. Potash Company of America made no specific objection to the proposed location for well No. 2 in the NWSER sec. 28 but requested that such location be moved to a 330 feet location out of the center of the section.

Mr. Wise stated that he would have no objection to moving the locations for wells Nos. 3 and 4 to get them further away from the open mine workings, and that he wanted to know whether approval would be granted by the State and the Geological Survey for the drilling of any or all of the wells in order that he could decide on whether the drilling that would be permitted was worth while.

In view of the inability of the potash and oil exerctors to reach an agreement, the proceeding established in Sec. VII of Order No. R-111-A calling for a hearing before the Oil Conservation Commission appears to be in order. Mr. Wise stated that he would file an application for a hearing before the Commission or notify all parties that he had decided not to file such application. This office will defer any action looking toward approval or rejection of Velma's notices to drill until the matter of a hearing before the Oil Conservation Commission is settled.

(Orig. Sgd.) JOHN A. ANDERSON

JOHN A. ANDERSON

Copy to: Cons. Div.-Washington Oil Conservation Commission - Santa Fe (LEROY WISE, PRESIDENT

?E 같은 문문/원든 원,크 분 문 문 공 등 등 등 문

I. A. COTTINGHAM, SEC.-TREAS. TELEPHONE HOBBE: 3-5197

VELMA PETROLEUM CORPORATION

DRILLING CONTRACTORS OIL PRODUCERS Box 1955 Hobbs, New Mexico

April 19, 1956.

Oil Conservation Commission, State of New Mexico, Santa Fe, New Mexico.

> In re: SE¹/₄, Section 28, Township 19 South, Range 30 East, N.M.P.M., Eddy County, New Mexico.

Gentlemen:

The Potash Company of America, by letter dated April 17, 1956, addressed to the Commission, over the signature of Mr. F. O. Davis, Vice-President, requested that the potash company be afforded an opportunity to meet with representatives of the Commission in regard to the proposed Notices of Intention to Drill, filed by the Velma Petroleum Corporation.

This is to advise that the Velma Petroleum Corporation, as well as the other operators, will be pleased to meet with the potash company and the Oil Conservation Commission in regard to the protest of the potash company to the granting of permits to drill the oil wells proposed in the Notice of Intention to Drill filed with the Commission.

Very truly yours,

VELMA PETROLEUM CORPORATION,

BY: Leroy Clist

G/bc

cc: Potash Company of America, Carlsbad, New Mexico. (Attention: Mr. F. O. Davis)

United States Geological Survey, P. O. Building, Roswell, New Mexico. (Attention: Mr. John A. Anderson)
Mr. Robert S. Fulton, U.S.G.S., Carlsbad, New Mexico;
Mr. L. A. Hanson, Oil Conservation Commission, Artesia, New Mexico.

TEXAS REPRESENTATIVE

920 MERCANTILE SECURITIES BLOG.

DALLAS, TEXAS

April 19, 1956.

United States Geological Survey, Post Office Building, Roswell, New Mexico.

> Attention: Mr. John A. Anderson, Oil and Gas Supervisor.

> > In re: Oil and Gas Lease - NM 06770.

Gentlemen:

This letter will acknowledge receipt of a copy of a letter addressed to your office, dated April 17, 1956, over the signature of Mr. F. O. Davis, and copies of the letter being sent to Mr. John A. Frost, Artesia, New Mexico; the Oil Conservation Commission, Santa Fe, New Mexico; and Mr. Robert S. Fulton, Carlsbad, New Mexico.

The letter above referred to requests an opportunity to meet with representatives of the U. S. Geological Survey at any reasonable time to present evidence in support of its protest. This is to advise that Velma Petroleum Corporation and the other interested operators are willing to meet at any convenient time and place with representatives of the Potash Company of America and the United States Geological Survey to discuss the protest of the potash company.

I am sending a copy of this letter to all parties receiving copy of the letter of April 17th addressed to you.


Very truly yours,

VELMA PETROLEUM CORPORATION,

BY KURLI ALISE

G/bc

cc: Mr. John A. Frost, Box 187, Artesia, New Mexico; Oil Conservation Commission, State of New Mexico, Santa Fe, New Mexico; Mr. Robert S. Fulton, U.S.G.S., Carlsbad, New Mexico; Potash Company of America, Carlsbad, New Mexico. (Attention: Mr. F. O. Davis)



Oil Conservation Commission State of New Mexico Santa Fe, New Mexico

Re: SE1, Section 28, Township 19S, Range 30E, N.M.P.M., Eddy County, New Mexico

Gentlemen:

We are in receipt of registered letter, dated April 12, 1956, which was received by us on April 16, 1956, from Velma Petroleum Corporation, Box 1955, Hobbs, New Mexico, enclosing duplicate executed copies of Notice of Intention to Drill for test wells on four (4) locations, being approximately as follows:

						28-19-30.
(2)	The	center	of	NWISEI,	Section	28-19-30.
(3)	The	center	of	SWASEA,	Section	28-19-30. /
(4)	The	center	of	$SE_{4}^{I}SE_{4}^{I}$,	Section	28-19-30.

Also enclosed with said letter were copies of a map or plat showing the proposed locations substantially as set forth above.

Potash Company of America objects to the four well locations noted above for the reason that an oil and gas test well at the locations at each and all of the locations mentioned would result in undue waste of potash deposits or constitute a hazard to or unduly interfere with mining operations being conducted for the extraction of potash deposits. Three (3) of the above described locations lie within Potash Company of America's five-year production projection, as shown on the map filed with the Commission.

Potash Company of America requests an opportunity to meet with the representatives of the Commission at any reasonable time to present evidence in support of its protest, unless the Commission rejects the application of Velma.

Very truly yours,

FOD/mmg

cc: Messrs. John A. Anderson, L. A. Hanson, R. S. Fulton Velma Petroleum Corporation



UNITED STATES DEPARTMENT OF THE INTERIOR GEOLOGICAL SURVEY

de la desta de la

P. Q. Box 6721 Rosvell, New Mexico

April 24, 1956

Mr. F. O. Davis Potash Company of America Carlshed, New Mexico

Mr. Loroy Wise Velma Petroleum Corporation Box 1955 Hobbs, New Mexico

Gentlemen:

You are requested to have representatives attend a conference in this office, Room 334 Federal Building, at 10:00 a.m., May 4, to discuss the proposed drilling of certain wells for oil in the SE¹ sec. 28, T. 19 S., R. 30 K., Eddy County, New Mexico, which is in the Potash-Oil area covered by Oil Conservation Commission Order No. 9-111-A.

By copy of this letter, representatives of the Oil Conservation Commission, and the Regional Mining Supervisor, U. S. Geological Survey, Carlsbad, New Mexico, are also being invited to attend.

Sincerely yours,

Regional 011 & Gas Supervisor

Copy to: Mr. A. L. Porter, Jr. V Oil Conservation Commission, Santa Fe, N. M.

> Mr. L. A. Hanson Oil Conservation Commission Carper Building Artesia, H. M.

Regional Mining Supervisor Carlsbed, N. M.

District Engineer, U. S. G. S., Artesia, N.M.

OIL CONSERVATION COMMISSION

P. O. BOX 871

SANTA FE, NEW MEXICO

April 20, 1956

Mr. John A. Anderson U.S. Geological Survey P.O. Bex 6721 Rosvell, New Mexico

Dear Nr. Anderson:

I am in receipt of a letter from the Potash Company of America objecting to four proposed well locations by Velma Petroleum Company on federal land within the potash area as outlined in Commission Order B-lll-A.

Since the proposed locations are on land owned by the U.S. Government and it is our understanding that the U.S. Geological Survey has submitted the matter to Washington, I believe that you should suggest a date for a meeting between the interested parties, possibly in your office at Reswell. This suggestion is in accordance with previsions of Commission Order K-111-A.

Yours very truly,

A. L. Porter, Jr. Acting Secretary - Director

ALP: brp

CC-Velma Petroleua Corp., Box 1955, Hobbs, N.N. Oil Conservation Commission, Artesia, N.H. Mr. John A. Frost, Box 187, Artesia, F. H. Mr. Sbert S. Fulton, Box 829, Carlsbid, N.M. Oil /enservation Commission, Hobbs, N.M.

IN REPLY REFER TO:



UNITED STATES DEPARTMENT OF THE INTERIOR GEOLOGICAL SURVEY

> P. O. Box 829 Carlsbad, New Mexico

> > August 13, 1956

Potash Company of America P. O. Box 31 Carlsbad, New Mexico

Gentlemen:

This is in response to your recent verbal request that this office compile data relative to the potash orebody contained in the SE4 Sec. 28, T. 19 S., R. 30 E., N. M. P. M., New Mexico, which is embraced in your potash lease Las Cruces Old6729-D, issued January 18, 1933.

Potash values have been determined on the basis of total recoverable value and recoverable value per acre for the several extraction stages involved in the mining operation. The average grade and thickness of the orebody were obtained by taking the weighted average of the four potash core tests located at the four corners of the SE¹/₂ Sec. 28. The recoverable values are obtained by using the following formula:

Recoverable value per acre = 2,722.5 x thickness of ore in feet x grade of ore in % K₂O x % mining extraction x % mill efficiency x units of K₂O per ton x price per unit of K₂O.

The constant, 2,722.5, represents the tons of ore contained in one acre-foct, using 16 cubic feet = 1 ton of ore. The price per unit of K20 in muriate is 35 cents. Following are the values determined:

		Recoverable Value per 160 Acres	Per Acre
1.	First mining (extraction 65%, mill efficiency 90%)	\$9,804,430	\$61,27 8
2.	Second mining (extraction 25%, mill efficiency 90%)	3,770,935	23,568
3.	Total mining (extraction 90%, mill efficiency 90%)	13,575 ,3 65	81,846

BEFORE THE OIL CONSERVATION COMMISSION SANTA FE, NEW MUXICU EAHISIT NO. 130

The following values relate to a protective pillar with a minimum radius of 100 feet which would be required to protect a producing cil well drilled through the orebody, no part of which could be recovered:

Value of pillar (65% extraction, 90% mill efficiency) = \$44,390

Value of pillar (90% extraction, 90% mill efficiency) = \$61,464

The average depth of the orebody in the SE¹/₄ Sec. 28 is approximately 750 feet. In the event that h producing oil wells existed in the tract at the time second mining was contemplated, the Survey would require observance of a subsidence angle of 45 degrees pillars could not be removed closer than 750 feet to a producing well. As the proposed oil wells are to be located in the center of each h0-acre subdivision of the SE¹/₄ Sec. 28, this means that all mine pillars within the 160-acre tract would be less than 750 feet from a producing oil well, hence no pillars could be removed.

Very truly yours,

Ald Fullon

R. S. Fulton Regional Mining Supervisor

(b) Maps of mine workings and surface installations, and records of core analyses that a potable operating regulations (30 CFR. Part 231), shall be available for inspection at the office optication of oil and gas lease on the same pertinent to the development and protection of oil and gas lease covered by this notice shall include a provision embodying an oil and gas lease covered by this notice shall include a provision embodying in substance the requirements as specified in the act of February 7, 1927 (44 Stat. 1067).
II. Except to the extent herein modified the general regulations contained in 43 CFR, Part 191 and 192, governing the leasing and development of oil and gas and in 43 CFR, Part 191 and 192, governing the leasing and development of oil and gas and in the act of February 7, 1927 (44 Stat. 108, SEV, Sec. 11, SEV, Sec. 21, NEV, and SUFR, Part 194, governing the leasing and development of oil and gas second development of oil and gas second development of oil and gas second development of a second development of and gas second development of a second development of and gas second development and second development and gas second development of a second development develo

T. 23 S., R. 29 E., Secs. 1 to 3 inclusive; Secs. 4, E%; Secs. 4, E%; Secs. 10 to 15 inclusive; Secs. 13 and 14; Secs. 14 to 31 inclusive; Secs. 20 to 24 inclusive; Secs. 21 to 5 inclusive; Secs. 21 to 5 inclusive; Secs. 14 to 11 inclusive; Secs. 15 to 31 inclusive; Secs. 17 to 34 inclusive; Secs. 18 to 36 inclusive; Secs. 18 to 36 inclusive; Secs. 17 to 34 inclusive; Secs. 18 to 36 inclusive; Secs. 21 to 54 inclusive; Secs. 21 to 34 inclusive; Secs. 21 to 34 inclusive; Secs. 21 to 34 inclusive; Sec. 35 NV; Sec. 18 NV; Sec. 18 NV; Sec. 19 NV; Sec. 19 NV; Sec. 10 to 11 inclusive; Sec. 23 NV; Sec. 10 to 12 inclusive; Sec. 24 to 36 inclusive; Sec. 30 to 36 inclusive; Sec. 10 to 17 inclusive; Sec. 10 to 16 inclusive; Sec. 10 to 16 inclusive; Sec. 10 NV; Sec

T. 24 S. R. 31 E., Sec. 23, 51%; Sec. 32, 51%; Sec. 31, 51%; Sec. 31, 51%; Sec. 32, 51%; Sec. 31, 51%; Se

U

N

INT.-DUP. SEC., WASH., D.C.68/J

18, 1951

IN REPLY REFER TO:



UNITED STATES DEPARTMENT OF THE INTERIOR GEOLOGICAL SURVEY

P. O. Pox 187 Artesia, New Mexico

April 17, 1956

Velma Petroleum Corporation Box 1955 Hobbs, New Mexico

Re: Oil and Gas Lease New Mexico 06770

Attention: Mr. I. A. Cottingham

Gentlemen:

This will acknowledge receipt of your "Notices of Intention to Drill" wells 1,2,3 & 4, all in the SE_4^1 of section 28, T. 19 S., R. 30 E., N.M.P.M., Eddy County, New Mexico. Also, Designation of Operator and \$5,000 bond of oil and gas lease operator.

The subject lease issued June 1, 1952, and since it is within the oil-potash area it contains the "Potash Stipulation" which states among other things:

"No wells will be drilled for oil or gas in formations above the base of the Delaware sand, or above a depth of 5,000 feet, whichever is lesser, except upon approval of the Director of the Geological Survey, it being understood that drilling for production to these formations will be permitted only in the event that it is satisfactorily established that such drilling will not interfere with the mining and recovery of potash deposits or the interest of the United States would best be subserved thereby".

It was pointed out to you that since the locations are within the oil-potash area the drilling of same are subject to compliance with the Potash Stipulations and New Mexico Oil Conservation Commission Order No. R-lll A.


Very truly yours,

/ John A. Frost District Engineer

BEFORE THE LONSERV. HULE OF M SINTA FE, NEW MEXICO 🖌 EXHIBIT No.

JAF:mm Copy to: USGS, Carlsbad, New Mexico Potash Company of America


Carlsbad. New Mexico




OIL CONSERVATION COMMISSION SANTA FE NEW MEXICO CASE


1 Contraction of the second

.



CASE BEFORE THE BEFORE THE BEFORE THE EVZE





Insert

Color Page/Photo

Here

,

.

C. MELVIN NEAL W. D. GIRAND, JR J. W. NEAL



TELEPHONE: EXPRESS 3-5171 P. O. BOX 278

Oil Conservation Commission, Santa Fe, New Mexico.

Attention: Mr. A. L. Porter.

Gentlemen:

We are enclosing, in quadruplicate, Application for Hearing before the Commission on behalf of Velma Petroleum Corporation for the approval of proposed well locations in the SE_{μ}^{1} of Section 28, Township 19 South, Range 30 East, Eddy County, New Mexico, being located in the potash area as defined by the Commission in Order R111-A.

As previously disclosed by the corporation, it is the intent of the Velma Petroleum Corporation to develop the entire Lease should production be obtained in the first well, the location of which is requested in the center of the $SW^{\frac{1}{4}}_{\frac{1}{4}}$ of the $SE^{\frac{1}{4}}_{\frac{1}{4}}$ of said section. However, the Velma Petroleum Corporation does not deem it economical to start a development program on the Lease unless and until it can be determined that a full development thereof will be allowed.

We would appreciate an early hearing date on this matter.

Respectfully submitted,

NEAL & GIRAND. BY:

G/bc Encls.

cc: Velma Petroleum Corporation, Box 1955, Hobbs, New Mexico (w/copy)

> Potash Company of America, Carlsbad, New Mexico. (w/copy)

U. S. Geological Survey, Post Office Building, Roswell, New Mexico. (Attention: Mr. Anderson) w/copy MAIN OFFICE OCC

NEAL & GIRAND LAWYERS NEAL BUILDING HOBBS, NEW MEXICO

C. MELVIN NEAL W. D. GIRAND. JR J. D. MRANJIL S /11 3:24

July 6, 1956.

P. O. BOX 278

TELEPHONE:

EXPRESS 3-5171

Oil Conservation Commission, Santa Fe, New Mexico.

Attention: Mr. Jack Gurley.

In re: Application of Velma Petroleum Corporation, Operator, for the establishment of an orthodox location for the drilling of oil wells in Section 28, Township 19 South, Range 30 East, N.M.P.M., Eddy County, N.M.

Gentlemen:

The writer has discussed by telephone the proposed Hearing date on the application of Velma Petroleum Corporation for August 16, 1956 and Mr. Blackburn of the Potash Company of America has agreed to this setting.

Very truly yours,

NEAL & GIRAND,

BY:


G/bc

cc: Velma Petroleum Corporation, P. O. Box 1955, Hobbs, New Mexico.

> Mr. R. L. Summers, P. O. Box 2047, Hobbs, New Mexico.

Mr. W. C. Neal, Bishop Building, Santa Fe, New Mexico.

Potash Company of America, Carlsbad, New Mexico (Attention: Mr. Roy Blackburn) C. MELVIN NEAL W. D. GIRAND, JR J. W. NEAL NEAL & GIRAND LAWYERS NEAL BUILDING HOBBS, NEW MEXICO



TELEPHONE. EXPRESS 3-5171 P. O. BOX 278

June 6, 1956.

Oil Conservation Commission, Santa Fe, New Mexico.

Attention: Mr. A. L. Porter.

Gentlemen:

On May 29, 1956 we forwarded to your office, in quadruplicate, Application for Hearing before the Commission on behalf of Velma Petroleum Corporation for approval of proposed well locations in the SE_{4}^{1} of Section 28, Township 19 South, Range 30 East, Eddy County, New Mexico, within the potash area as defined by the Commission in Order Rlll-A.

It has been brought to our attention that in Paragraph 2, we erroneously referred to Paragraph 3 of Section VIII of Order R111-A and that said reference should be Paragraph 3 of Section VII of Order R111-A.

We have redrawn the Application and are enclosing three copies thereof. We are furnishing copies of the redrawn Application to the parties set out below.

We respectfully request that the Application submitted with our letter of May 29th be withdrawn and that the enclosed Application be filed and set for Hearing at the earliest possible date.

Respectfully submitted,

NEAL & GIRAND,

BY:

G/bc Encls.

cc: Velma Petroleum Corporation, Box 1955, Hobbs, New Mexico. (w/copy)

> Potash Company of America, Carlsbad, New Mexico. (w/copy)

U. S. Geological Survey, Post Office Building, Roswell, New Mexico. (Attention: Mr. Anderson) w/copy.