

Scale 1"=1000."

Filmer to a mar



D FWB125 LONG PD=FAX FORT WORTH TEX 7 1012AMC=

LA074 DC073

A L PORTER JR, SECY DIRECTOR NEW MEXICO OIL CONSERVATION COMMISSION= 107 MABRY HALL CAPITOL BLDG SANTA FE NMEX=

CONTINENTAL OIL COMPANY PROTESTS THE APRIL 17, 1958 APPLICATION OF THE TEXAS COMPANY FOR ADMINISTRATIVE APPROVAL OF A 320-ACRE NON STANDARD GAS PRORATION UNIT AND UNORTHODOX LOCATION PERMIT FOR TEXACOVS WEIR "B" NO. 3 WELL LOCATED 330 FEET FROM NORTH LINE AND 660 FEET FROM EAST LINE SECTION 11, T=20-S, R=37-E, EUMONT GAS POOL, LEA COUNTY, NEW MEXICO AND REQUESTS SAID APPLICATION BE SET FOR HEARING=

H L JOHNSTON CONTINENTAL OIL CO==

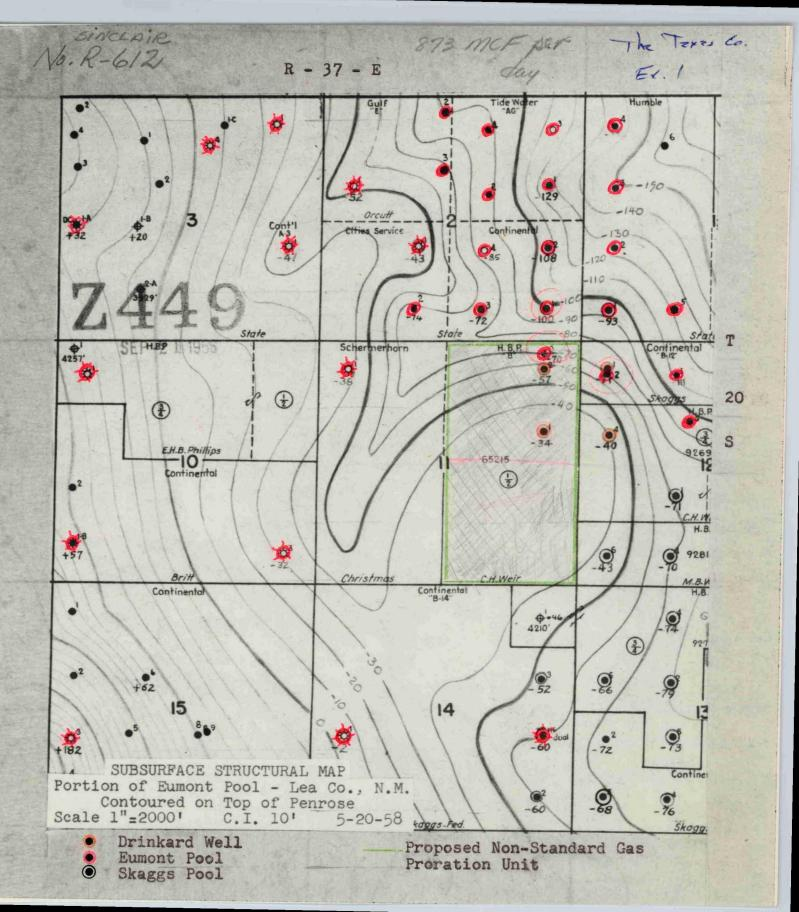
17 1958 320 B 3 330 660 11 T=20-S R=37-E=

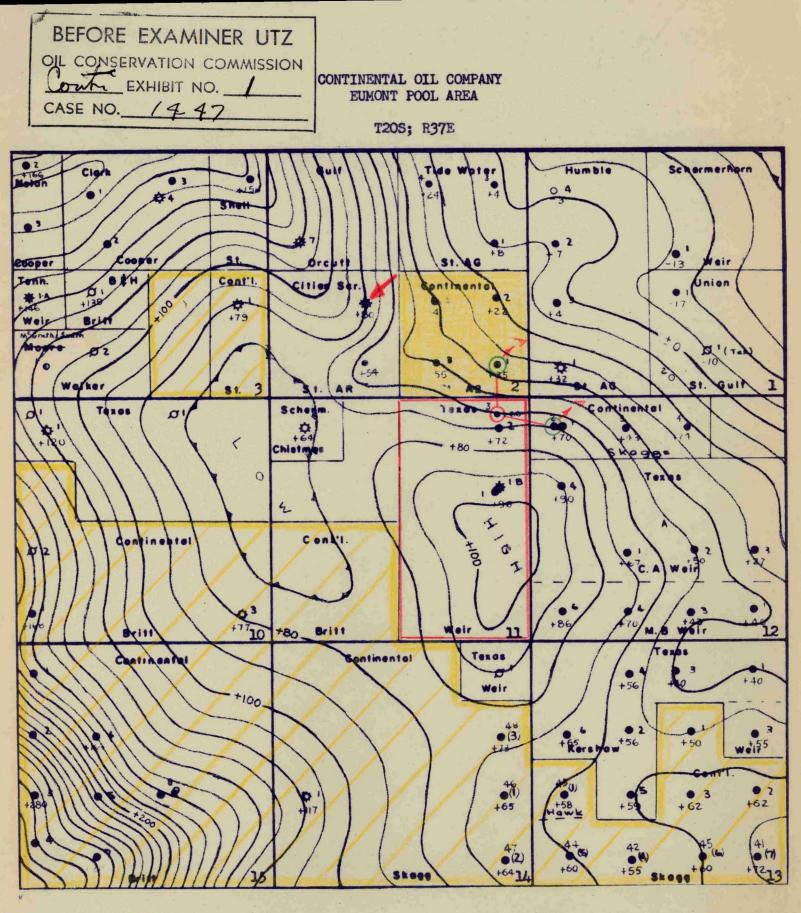
EI: OI W A AVA CESI

(37) .

NALL OFFICE OCC

THE COMPANY WILL APPRECIATE SUGGESTIONS FROM ITS PATRONS CONCERNING ITS SERVICE






00

Subject Gas Well Offset Oil Well Proposed Gas Unit

a state of the

Contoured on top of Queen Interval: 10' Scale: 1" = 2000'

Case No: 1447 Exhibit No.



.