





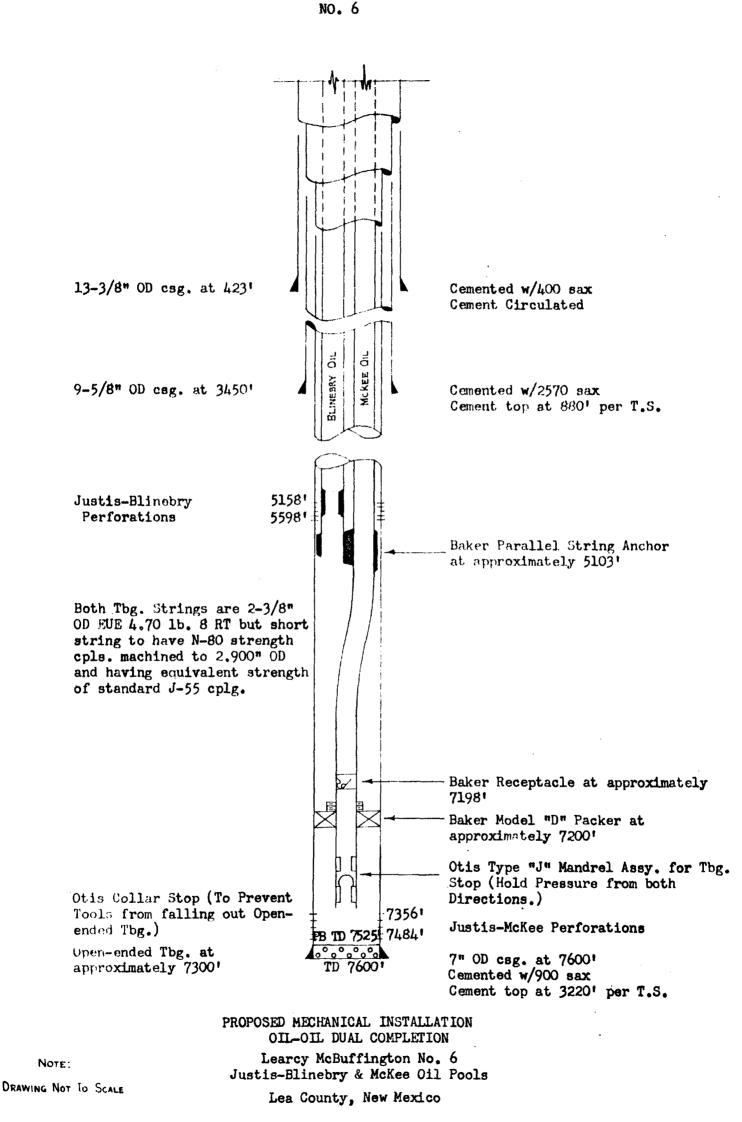
		and the second sec
S 6 4 BAnderson - Prichard		
	Bio te Boss	
S and the second	At the proton	(Ginsberg)
"Stenort" SR Olson Oil	Bwsth Gas I	
UCHERS-S H B P		1 2 Blocker Bros-s
2 . 5 A-m	B "D" HEBDS B.45" 5 3	1 Blocker Bros-s P J 3915 U S A-m (onstang-free) 7
	Eston 12 W.E. seets m	Coinsperg Feg 1 7 - from f
States Anderson - Prichard - States H B P	c 15 R. Olsen 0. Co.	
Stuart	• • • • • • • • • • • • • • • • • • • •	Reese-m Reej-m
•	•5	neese-m seej-m
15 K 190	4 Eston	LE Seaboard
Stuart" Justis O	Blocker Bros-s	Blocker Bros-s
US A-m 9594	•2	Leonard Olica et al-m Selby-m
Pamerodo, 2 4/ Sationfic	•3 •1 Western Pirt (Sec. 13) Kewanee	
• I H B P	CARGETSON - Prich.	
	50 B	T-25-5 - R-38-E
the set of the second set of the second set	2	
2" Stuars" T-25-5	R-37-E Carlson-Fed	BOLKET Bros S EL
WORKS I LOU	at a USA of of	Leonord Oil Co atol-m   Selby - m + EL Selby
	Blocker-Fed. 13	
(Stanoling (Add Prich) (SR Olsen (Atlantic)	2 BWK Byrom	Vis Tice water 1 SW. K Byron ;
• 4 1 101 > + 101 4962	×	LMBuffington 1 19 58
B I POLanglie	BI-E ( July)	Bicker Bros.
longie i	A 3 1	14 TICH Water Blacker Bros 54
NOWERSS 118N-26W	OT OTE WEEK 6 1 02	A L M Buttington et al.m.
USAm USAm	Learcy McBuff Con	● 3535 Ø <sup>2</sup>
	and a second	L.M. Buillington
Grt. Ser 18 Western Nat 1	13 Western Not Stidewater	3 STEXAS
Q2 1	3 Gas € 7 8635 € 5 € 5 € 7.Mc € 2	0 (IYL 1 - 4)
		Bleanard C. Co. H 8.2
50 BSkelly LE Olsen		C.E. Penny-Fed.
abbs Himper HBP	SD 04 20010 07 05	e <sup>1</sup> e <sup>2</sup>
2 it mberli	Wimberly	U 5 A
23	24	
I the transfer derived (Anderson Prich)	12 Amerodo	Ard.Pr.
-1.99H	03 6.8 Contes Fed.	Øiel 15 W.K.Byrom
Corison 5026 Carlson-Fed 4219	0.000005-780.	3305 40 (Tide Water)
BENGRISSON-SALES	h Wara a W	
1 BEHOLISON-SMACHED		•3
•1 5 A-m 1	Winsery U.S.A. U.S.A.m •3	L M. Buttington
home or the second seco	-0*	And the second s

## GULF'S LEARCY MCBUFFINGTON LEASE LEA COUNTY, NEW MEXICO

## Legend

6 Proposed Blinebry-McKee Oil-Oil Dual B1-Mc

GULF OIL CORPORATION SCALE 1" - 3000"



GULF OIL CORPORATION

FT. WORTH PROD. DIV.

-3-Docket No. 16-58

- CASE 1456: Application of Gulf Oil Corporation for an oil-oil dual completion. Applicant, in the above-styled cause, seeks an order authorizing the dual completion of its Learcy McBuffington Well No. 6, located 330 feet from the South line and 1980 feet from the East line of Section 13, Township 25 South, Range 37 East, Lea County, New Mexico, in such a manner as to permit the production of oil from an undesignated Blinebry oil pool and oil from the McKee formation, adjacent to the Justis-McKee Pool, through parallel strings of tubing.
- CASE 1457: Application of Sinclair Oil & Gas Company for an oil-oil dual completion. Applicant, in the above-styled cause, seeks an order authorizing the dual completion of its State Lea Well No. 1, located 660 feet from the South and West lines of Section 24, Township 16 South, Range 33 East, Lea County, New Mexico, in such a manner as to permit the production of oil from the Kemnitz-Wolfcamp Pool and from the Pennsylvanian formation adjacent to the Kemnitz-Pennsylvanian Pool through parallel strings of tubing.
- <u>CASE 1458:</u> Application of Albert Gackle for a non-standard gas proration unit. Applicant, in the above-styled cause, seeks an order establishing a 320-acre non-standard gas proration unit in the Jalmat Gas Pool consisting of the S/2 of Section 23, Township 23 South, Range 36 East, Lea County, New Mexico, said unit to be dedicated to the applicant's Sinclair State No. 1 Well, located 1650 feet from the South line and 990 feet from the East line of said Section 23.
- CASE 1459: Application of Continental Oil Company for a dual completion and non-standard gas proration unit. Applicant, in the abovestyled cause, seeks an order authorizing the dual completion of its Farney A-17 Well No 3, located in Section 17, Township 23 South, Range 36 East, Lea County, New Mexico, in such a manner as to permit the production of oil from the Lower Yates formation of the Jalmat Gas Pool and gas from the Upper Yates formation of the Jalmat Gas Pool through the tubing and casing-tubing annulus respectively. The applicant further seeks the establishment of a 160-acre non-standard gas proration unit in the Jalmat Gas Pool comprising the NW/4 of said Section 17, to be dedicated to the said Farney A-17 Well No. 3.
- CASE 1460: Application of Phillips Petroleum Company for an oil-oil dual completion and for permission to commingle production from two separate pools. Applicant, in the above-styled cause, seeks an order authorizing the dual completion of its New Mex "A" Well No. 1 located 1983 feet from the South line and 2313 feet from the West line of Section 25, Township 16 South, Range 33 East, Lea County, New Mexico, in such a manner as to permit the production of oil from the Kemnitz-Wolfcamp Pool and oil from an undesignated Pennsylvanian pool through parallel strings of tubing. The applicant also proposes to produce the Wolfcamp and Pennsylvanian production from said well into common storage.

-4-Docket No. 1658

- CASE 1461: Application of A. A. Greer. et al., for an exception to the acreage factors established by Order No. R-565-C for certain wells in San Juan County, New Mexico. Applicant, in the above-styled cause, seek an order granting an exception to the acreage factors provided in the Special Rules and Regulations for the Aztec-Pictured Cliffs Gas Pool and Fulcher Kutz-Pictured Cliffs Gas Pool, as set forth in Order No. R-565-C, for one well in the Aztec-Pictured Cliffs Gas Pool and eight wells in the Fulcher Kutz-Pictured Cliffs Gas Pool and eight wells in the Fulcher Kutz-Pictured Cliffs Gas Pool which were drilled on 40-acre spacing prior to the establishment of 160acre spacing in the aforementioned pools.
- CASE 1462: Application of El Paso Natural Gas Company for a non-standard gas promation unit Applicant in the above-styled cause, seeks an order establishing a 335-acre, more or less, nonstandard gas promation unit in the Blanco Mesaverde Gas Pool consisting of the SW/4 of Section 7 and the W/2 of Section 18, all in Township 30 North, Range 8 West, San Juan County, New Mexico, said unit to be dedicated to the applicant's Howell No. 4-C Well, located 933 feet from the South line and 931 feet from the West line of said Section 18.
- CASE 1463: Application of Pan American Petroleum Corporation for an oilgas dual completion. Applicant, in the above-styled cause, seeks an order authorizing the dual completion of its O. H. Randel "A" No. 1 Well, located 1650 feet from the South line and 990 feet from the West line of Section 9, Township 26 North, Range 11 West. San Juan County, New Mexico, in such a manner as to permit the production of oil from an undesignated Gallup oil pool and gas from an undesignated Dakota gas pool through parallel strings of tubing.

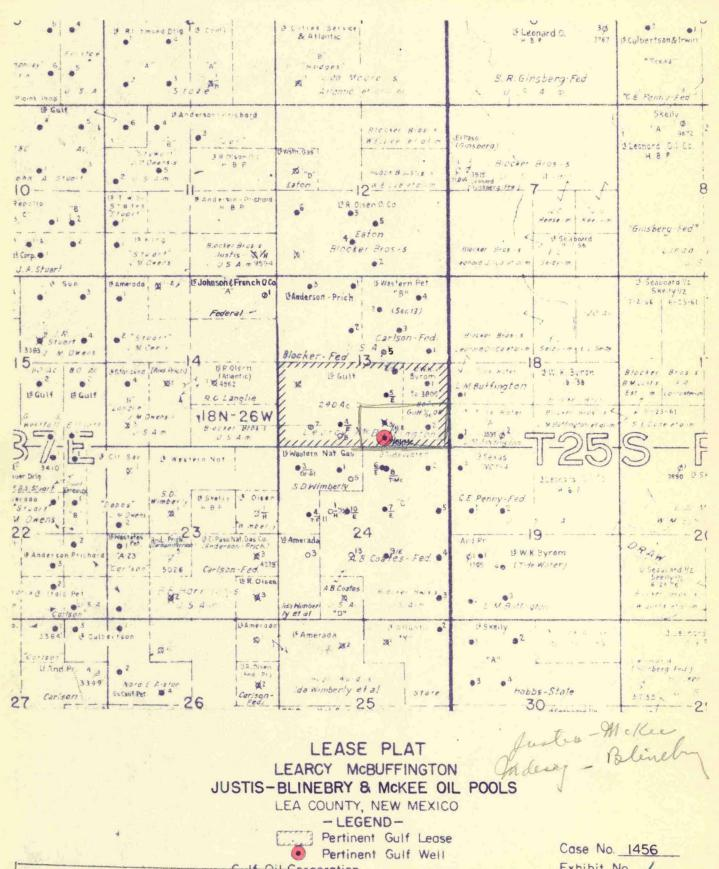
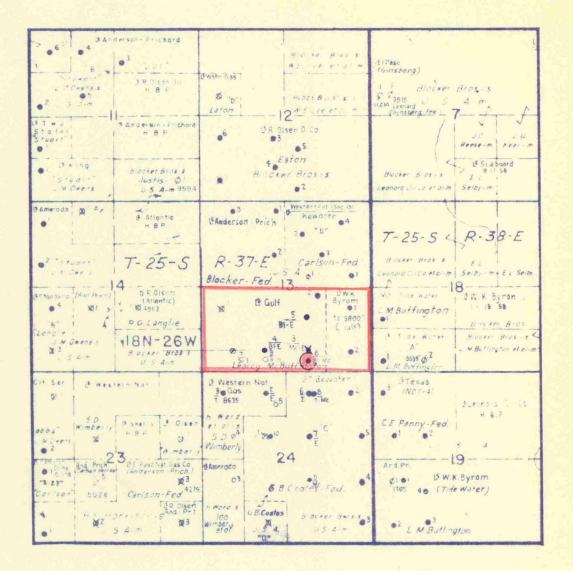


Exhibit No. /

Gulf Oil Corporation BEFORE EXAMINER UTZ DIL CONSERVATION COMMISSION EXHIBIT NO. 1 CASE NO. 1956



## GULF'S LEARCY MCBUFFINGTON LEASE LEA COUNTY, NEW MEXICO

Legend

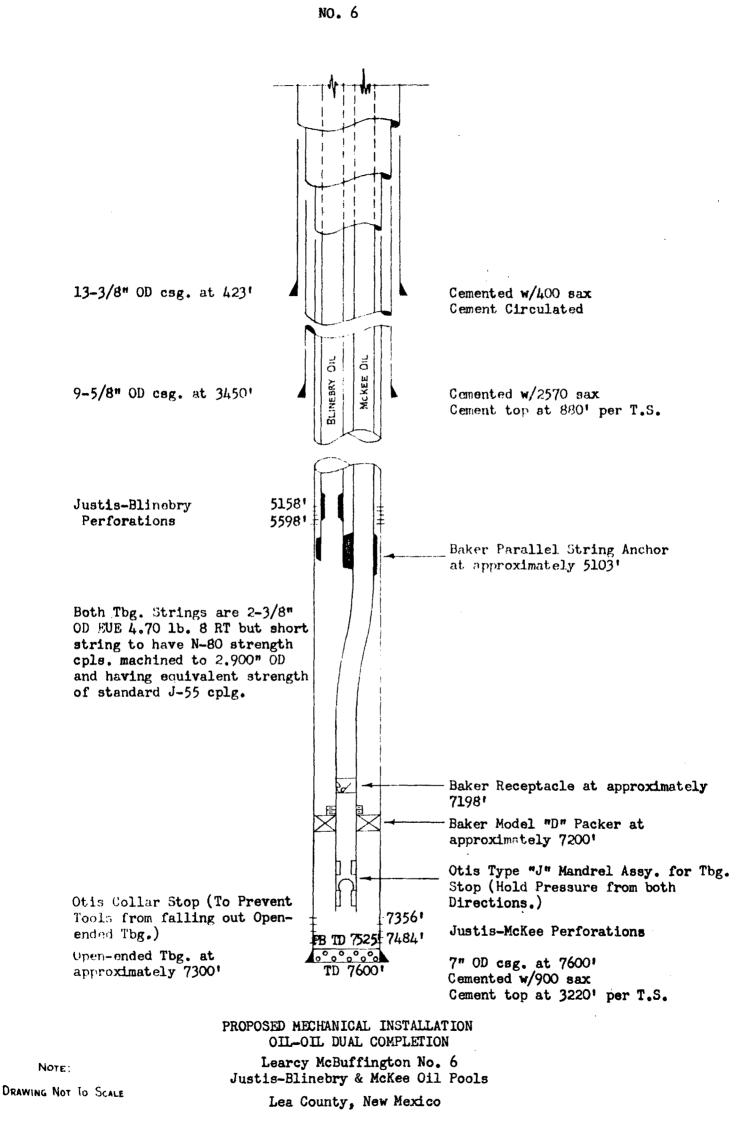
6 B1-Mc

Proposed Blinebry-McKee Oil-Oil Dual

0

GULF OIL CORPORATION

SCALE 1" - 3000"



GULF OIL CORPORATION

FT. WORTH PROD. DIV.