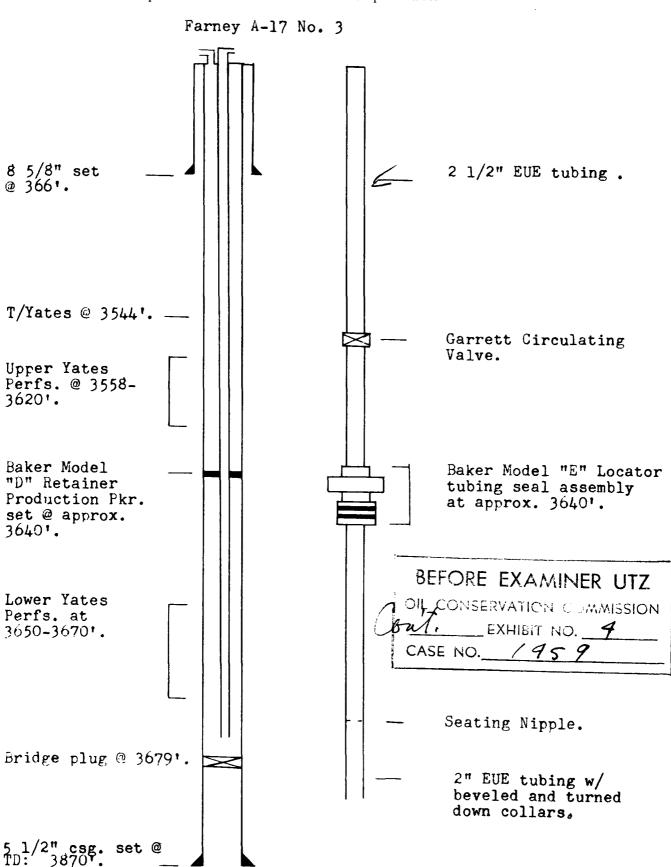
CONTINENTAL OIL COMPANY

Proposed Method of Dual Completion

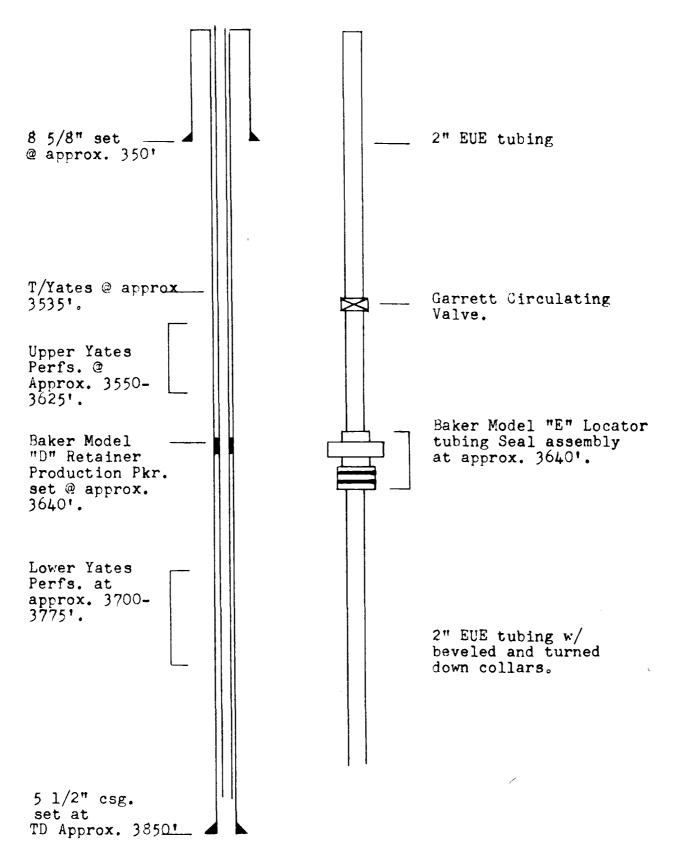


Case No. 1457
Exhibit No. 4

CONTINENTAL OIL COMPANY

Proposed Method of Dual Completion

Farney A-17 No. 3



| R 3 | OE | at the first terms of the | |
|----------------------|--------------------------|---------------------------|-----|
| CONTINENTAL | CONTIN | IENTAL | |
| "B" | ", | ۵" * | |
| 7 | 8 | | |
| | | 18 | |
| A. DANCIGER | A. DAN | 2☆ CIGER | |
| CONTINENTAL | CONTINENTAL 2 "A" 1 | SINCLAIR 1本 | T |
| 18 | FARNEY SINCLAIR 3 "714" | 7 STATE 7 T.P.C. & O. | 2 3 |
| A. DANCIGER | FEDERAL | STATE | |
| SEABOARD SUN Ø | STEVENS 2 | T.P.C. & O. | |
| U.S. | FARNEY | STATE | |

LOCATION AND OWNERSHIP PLAT

CONTINENTAL OIL COMPANY FARNEY A-17 LEASE

Boundary of Proposed Unit

Location of Proposed Well


CLASS OF SERVICE

sage har-

WESTERN UNION

TELEGRAM

. P. MARSHALL, PRESIDENT



he sling time shown in the date line on domestic telegrams is STANDARD TIME at point of origin. Time of receipt is STANDARD TIME at point of destination

LA085 DC125

1958 4件 3 州 11 44

D FW A381 LONG PD=FORT WORTH TEX 30 1217PMC=


NEW MEXICO OIL CONSERVATION COMMISSION=

ATTN A L PORTER JR SECY-DIRECTOR SANTA FE NMEX=

ADMINISTRATIVE APPROVAL OF APPLICATION OF CONTINENTAL
OIL COMPANY FOR DUAL COMPLETION IN THE JALMAT OIL POOL
AND JALMAT GAS POOL OF ITS FARNEY A-17 WELL NO. 3 LOCATED
IN SECTION 17, T-23-S, R-36-E, NMPM, LEA COUNTY, NEW MEXICO;
AND FOR APPROVAL OF A 160 ACRE NON-STANDARD GAS PRORATION
UNIT CONSISTING OF THE NW/4 SECTION 17, T-23-S, R-36-E=
TEXAS PACIFIC COAL AND OIL COR WHINES MGR OF
PRODUCTION=

SE THE MARKET TO RIV. Hines & R.W. Hines & R

=A-17 3 17 T-23-S R-36-E NNPM 160 NW/4 17 T-23-S R-36-E=





CONTINENTAL OF COMPANY

ROSWELL, NEW MEXICO

R. L. ADAMS DIVISION SUPERINTENDENT OF PRODUCTION NEW MEXICO DIVISION

May 8, 1958

New Mexico Oil Conservation Commission Box 871 Santa Fe, New Mexico

Attention: Mr. A. L. Porter, Jr., Secretary-Director

Re: Application for Administrative Approval of a dual completion in the Jalmat Oil Pool and the Jalmat Gas Pool for the Farney A-17 Well No. 3 located in Section 17, Township 23 South, Range 36 East, NMPM, Lea County, New Mexico; and for approval of a 160-acre non-standard gas proration unit consisting of the NW/4 of Section 17, Township 23 South, Range 36 East, NMPM, Lea County, New

Mexico.

Gentlemen:

We have received your letter of May 2, 1958, informing us of Texas Pacific Coal and Oil Company's objection to granting administrative approval for the subject application.

We therefore request that this matter be set for hearing at the earliest convenient time.

RLA-CP

Texas Pacific Coal & Oil Company Carbon copy to:

Box 2110

Fort Worth, Texas

OIL CONSERVATION COMMISSION .

BOX 2045

HOBBS, NEW MEXICO

| | DATE | April 30. | 1958 | | | | | |
|---|---------------|--------------|-------------|--|--|--|--|--|
| OIL CONSERVATION COMMISSION | Re: | Proposed NSF | 430 | | | | | |
| BOX 871 SANTA FE, NEW MEXICO | | Proposed NSI | | | | | | |
| | | Proposed NFC | | | | | | |
| | | Proposed DC | 595 | | | | | |
| Gentlemen: | | | | | | | | |
| I have examined the application dated | | | | | | | | |
| for the Continental Oil Co. Farney A-17 #3 17-23-36 | | | | | | | | |
| Operator Lease and Well No. | | S-T-R | | | | | | |
| and my recommendations are as follows: | | | | | | | | |
| O.KE.J.F. | | | | | | | | |
| O.KJ.W.R. | | | | | | | | |
| | | | | | | | | |
| | | ı | | | | | | |
| | | | | | | | | |
| | - | - | | | | | | |
| Yours very truly, | 1 | | | | | | | |
| OIL CONSERVATION | COMMISS | ION | | | | | | |
| E. J.Fr | ick | re e | | | | | | |

Engineer

OIL CONSERVATION COMMISSION

P. O. BOX 871

SANTA FE. NEW MEXICO

May 2, 1958

Continental Oil Company Roswell, New Mexico

Attention; Mr. R. L. Adams

Re:

Application for Administrative
Approval of a dual completion in
the Jalmat Oil Pool and the Jalmat
Gas Pool for the Farney A-17 Well
No. 3 located in Section 17, Township 23 South, Range 36 East, NMPM,
Lea County, New Mexico; and for
approval of a 160-acre non-standard
gas proration unit consisting of the
NW/4 of Section 17, Township 23 South,
Range 36 East, NMPM, Lea County, New
Mexico.

Gentlemen:

Reference is made to the subject application for administrative approval.

An objection to granting administrative approval of the subject application has been filed by Texas Pacific Coal and Oil Company, an offset operator.

Rule 112-A (c) of the Commission Rules and Regulations provides that in the event an operator objects to a proposed dual completion, the Commission shall consider the matter only after proper notice and hearing.

P. O. BOX 871

SANTA FE, NEW MEXICO

Rule 5 (b) 6 of Order No. R-520, which sets forth the Special Rules and Regulations for the Jalmat Gas Pool, provides that administrative approval of applications for non-standard proration units may be granted provided no objection has been received from offset operators.

In view of the timely objection by an offset operator to the subject application, administrative approval of such application cannot be granted.

Please advise this Commission whether you wish to set the matter for hearing.

Very truly yours,

OLIVER E. PAYNE, Associate Counsel

OE?/ir

cc: Oil Conservation Commission Hobbs. New Mexico

> Texas Pacific Coal & Oil Company Box 2110 Fort Worth, Texas

| | | п-)0-Е | | | | | |
|-------------|--|------------------------------|---------------------------------------|-------------------|----------------------------------|------------------|--|
| | CONTINENTAL "B" | CONTINENTAL "A" | | • | 36 50. Co. | | |
| | Danciger US.A. | 0. | Dert Fields Lig maiger SA | 9 11 | 12 茶 ate | | |
| CONTINENTAL | | CONTINENTAL G3 Farney | SINCLAIR 2 | Owwo 5 * Texas | | | |
| | Danciger U.S.A. | SINCLAIR Farney U.S.A. | T.P.C.S.O.Co. | | Texas al Crude Texas B Texas | T 23 5 | |
| | Carper | CONTINENTAL 2 Stevens 95A | Т.Р.С.& O.Co. ⁵ ф 20 | T. P. C. S O, Co. | GULF (Vanda) | Section with the | |
| | BEFORE EXAMINER OUT, EXHIBIT NO. / CASE NO. / 459 Fornes USA | UTZ I | State | 2. | thite 68 | | |

LOCATION AND OWNERSHIP PLAT

CONTINENTAL OIL COMPANY

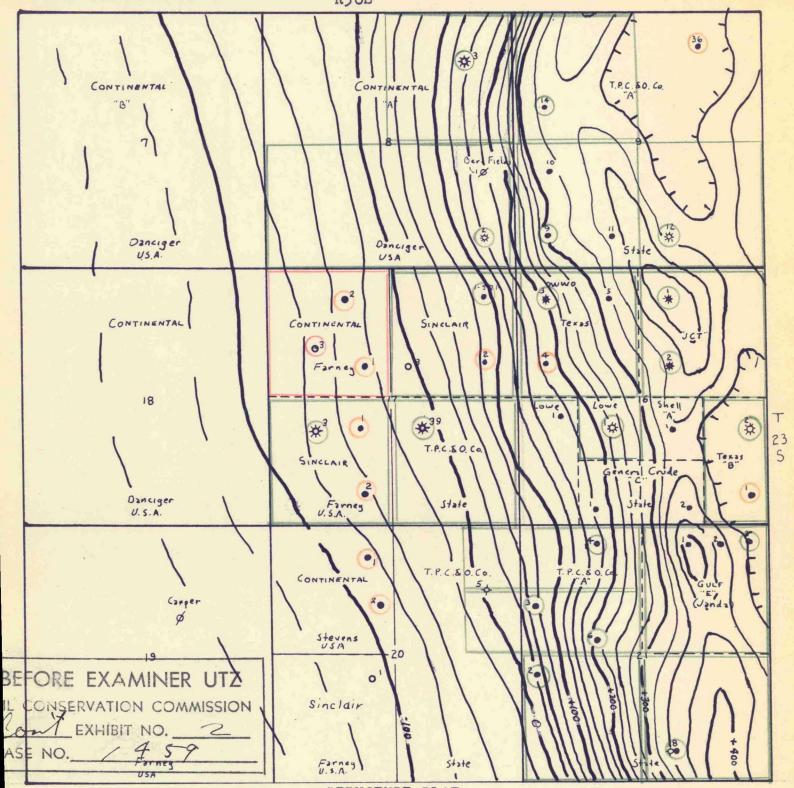
FARNEY A-17 LEASE AREA

| | Farney | A-17 | Leas | e |
|---|--------|------|------|---|
| 0 | Farney | A-17 | No. | 3 |

Scale 1" = 2000'

Case No. 1459

Exhibit No. /



STRUCTURE PLAT
CONTOURED ON TOP OF YATES
Continental Oil Company
Farney A-17 Lease Area

Proposed Gas Proration Unit
Farney A-17 No. 3
O Jalmat Gas Well
Jalmat Oil Well

-Jalmat Gas Proration Unit

Contour Interval 25' Scale 1" = 2000'

Case No. 1459
Exhibit No. 2



1459

Large Enhiberts

FORM 101



Simultaneous Radioactivity Log

| HILING N | 10. | | | | _ | annualistic to the School of the School School of the Scho | |
|-------------|-------------------------|---------------|---------------------|---------------|-------------|--|----|
| | | COMP | ANY <u>CONT</u> I | NENTAL OI | L COMPA | | |
| N | COMPANY KEXI CO | | FARNE | Y A-17, N | 0.3 | | ; |
| MPA | | | JALMA | T | | | ++ |
| | 1 | | TY LEA C | COUNTY | STATE N | EW-MEXICO | |
| OIL | Ä | LOCAT | TION: | | i | OTHER LOGS: | |
| CONTINENTAL | | 1650 R-36 | 'fnl, 990 'i | WL, SECTIO | N 17,T-2 | 3 | |
| CONTINE | JALMAT | | TWP. | DC 5 | | S. S. VATIONS | _ |
| PERMAI | VENT DATI | | LEVEL | | | ELEVATIONS: KB. 3468 | |
| LOG ME | ASURED FR | OM 10 'ABOY | E GROUND I | EVEL | | DF. 3467 GL. 3458 | |
| DATE | | | 5/2/58 | 5/2/58 | | | |
| RUN NO | | | ONE | ONE | | | |
| TYPE LC | | | G/R | NEUTRON | | 457 | |
| DEPTH- | | | 3870 | 3870 | | | |
| | LOGGER | INITEDVAL | 3870 | 3870 | | 14 3 | } |
| | A LOGGED | | 3860 | 3868 | + ~ · | 1.0 | |
| | gged inte .uid in ho | | VATER | 50 WATER | 000 | + 1 | |
| | VITY PPM | | WAILI | HALLA | مل ا | | j |
| | SITY LB./GA | | | + | 3.10 | | |
| LEVE | | | FULL | FULL | 1 | | |
| | EC. TEMP. I | DEG. F | | | | | |
| OPR. RI | | | 3-1/2_F | OURS | | | |
| RECORD | ED BY | | MONDEN | REFORE | EXAMI | VER UTZ | |
| WITNES | SED BY | | MR.VICK I | REFORE | VATION | OM, MISSION | |
| | | | 7 | X | XHISH N | o. 3 | 1 |
| TRUN | ВС | ORE HOLE RECO | ORD | | CASING RECO | 116+ | 2 |
| NO. | BIT | FROM | 10 | SIZE W | iI. FRO | M 10 | |
| ONE | 7=7/8 | | 3870 | 5-1/2 15 | .5 SURI | FACE 3869 | |
| | | | | | | | |
| THIS | HEADING | AND LOG CO | NFORMS TO A | PI STANDARD I | PRACTICE RE | >-33 ⊕ | |