Director
U.S. Geological Survey
Washington, D. C.

Jun 1814

Continental Oil Company, a corporation, is the owner of certain leases, and interest owner of additional leases: subject to contract between Richardson & Bass and Continental Oil Company, in the proposed Tonto Deep Unit area, as shown on Exhibit "A", attached to the Application for Approval of Tonto Deep Unit Area.

The proposed unit is based primarily on the results of a seismograph survey. The seismograph survey reveals a closed structure, with a minimum of 200 feet of closure in all directions at Devonian level. Structure as mapped on the Devonian horizon by the geophysical survey is shown on attached Exhibit "A-1". It is expected all formations below Middle Pennsylvanian will have structural closure similar to the Devonian closure. The bulk of the seismic survey was accomplished in 1954 and 1955, with a small amount in 1957.

Production may be expected from the following formations:

Lower Delaware Ss	7,0001
Lower Bone Spring	10,300
Wolfcamp	10,6001
Pennsylvanian	12,000
Devonian	14,300

The Pennsylvanian and Devonian are considered the primary objectives, and a 15,000 feet Devonian test is contemplated contingent upon the approval of the proposed unit.

Attached is an index map for purposes of identification marked Exhibit "A-2", which shows the position of the proposed unit in relation to nearby shallow producing fields. The proposed Tonto Deep Unit, a deep rights unit, is located on the northeast flank of the Delaware Basin and encompasses an area in which there is Penrose production at a depth of approximately 4800°. The existing shallow production makes it necessary to restrict the unit stratigraphically as well as geographically.

The Delaware sandstone, being a possible producing formation, should be contained in the unit. Thus, it would seem, the top of the Delaware formation would be a logical stratigraphic boundary. However,

sandstone gives way to shelf type San Andres dolomite. The top of this transitional sequence is anticipated at a depth of approximately 6000°, but the exact top of the Delaware can neither be predicted nor picked accurately in the area of the proposed unit. A well drilled in the Unit should encounter a normal shelf sequence down to the San Andres and the first fingers of the basin type Delaware sandstone could appear anywhere from 200° to 500° below the top of the San Andres

determined, it should not be designated as the stratigraphic boundary of the unit, but, because the Delaware is a possible producing formation, a unit boundary somewhere near the top of this formation must be established. The first beds of Delaware Sandstone are anticipated at a depth of approximately 6000° and, therefore, it is recommended that a depth of 6000° be recognised as the upper boundary of the Tonto Deep Unit.

Development in the subject area tends to be retarded due to the wide diversity of ewnership and should development be undertaken by the individual lessees, it would not be done in as orderly and scientific a manner as is desirable. The Tonto Deep Unit area as outlined is a single anticlinal structure, and is therefore submitted as a proposed unit in order to bring this diversified ownership together, so that development might be carried out in an orderly manner and in the best interests of conversation.

Respectfully.

G. H. Swenumson
Division Geophysicist
Continental Oil Company

R. F. Mathews Division Geologist Continental Oil Company

GHS, RFM-nb Enclosures

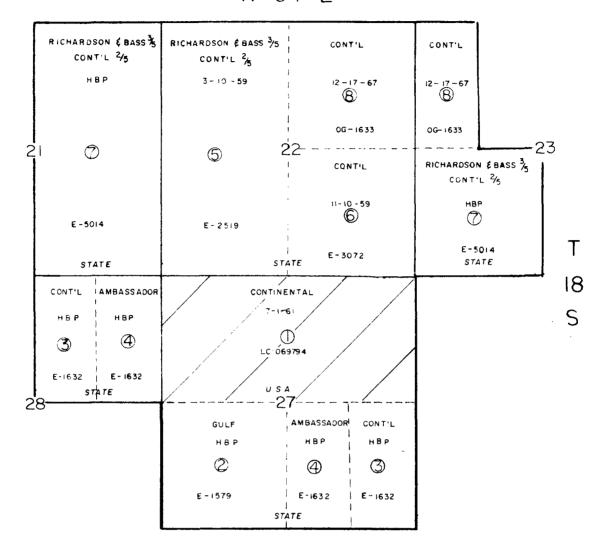


EXHIBIT "A"

OWNERSHIP PLAT TONTO DEEP UNIT

(RIGHTS BELOW 6000')
Lea County, New Mexico
T 18 S - R 34 E

Federal Land —————	- 320
State Land —	1680
Total Number of Acres in Unit	

Unit Outline

Tract Number

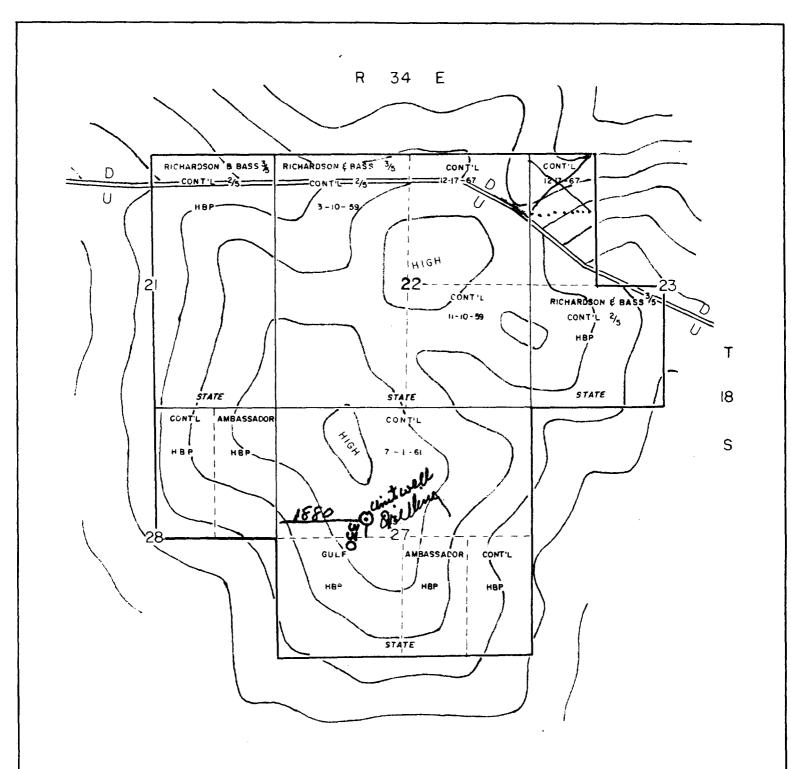


EXHIBIT A-I

MAP OF

TONTO DEEP UNIT

(RIGHTS BELOW 6000')

Lea County, New Mexico

T 18 S - R 34 E

SEISMIC STRUCTURE MAP

HORIZON - DEVONIAN

CONTOUR INTERVAL - 80 FEET

---- UNIT OUTLINE

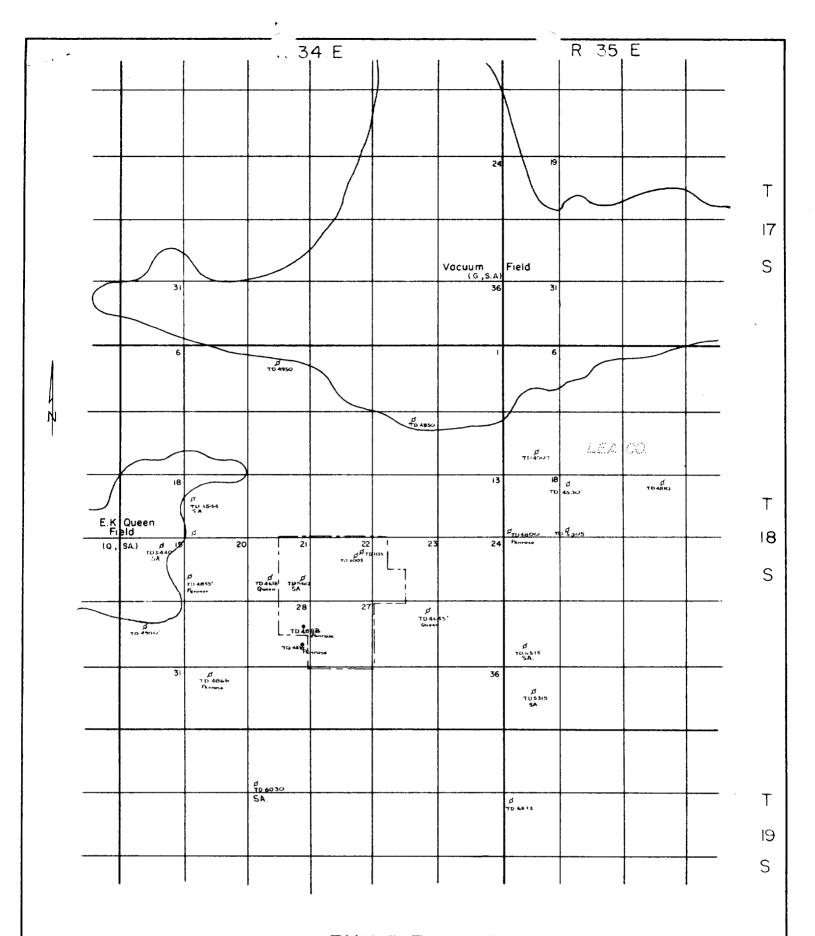


EXHIBIT A-2

PROPOSED

TONTO DEEP UNIT

(RIGHTS BELOW 6000)

Lea County , New Mexico T 18 S - R 34 E

INDEX MAP

- LEGEND -

ROSWELL DIVISION

Proposed Unit Area

CONTINENTAL OIL COMPANY

Qr, -- Queen SA -- San Andres Scale I"= 8000' Director
U.S. Geological Survey
Washington, D. C.



MAIN OFFICE OCC

Continental Oil Company, a corporation, is the owner of certain leases, and interest owner of additional leases subject to contract between Richardson & Bass and Continental Oil Company, in the proposed Tonto Deep Unit area, as shown on Exhibit "A", attached to the Application for Approval of Tonto Deep Unit Area.

The proposed unit is based primarily on the results of a seismograph survey. The seismograph survey reveals a closed structure, with a minimum of 200 feet of closure in all directions at Devonian level. Structure as mapped on the Devonian horizon by the geophysical survey is shown on attached Exhibit "A-1". It is expected all formations below Middle Pennsylvanian will have structural closure similar to the Devonian closure. The bulk of the seismic survey was accomplished in 1954 and 1955, with a small amount in 1957.

Production may be expected from the following formations:

Lower Delaware Ss	7,0001
Lower Bone Spring	10,3001
Wolfcamp	10,600
Pennsylvanian	12,000
Devonian	14,3001

The Pennsylvanian and Devonian are considered the primary objectives, and a 15,000 foot Devonian test is contemplated contingent upon the approval of the proposed unit.

Attached is an index map for purposes of identification marked Exhibit "A-2", which shows the position of the proposed unit in relation to nearby shallow producing fields. The proposed Tonto Deep Unit, a deep rights unit, is located on the northeast flank of the Delaware Basin and encompasses an area in which there is Penrose production at a depth of approximately 4800. The existing shallow production makes it necessary to restrict the unit stratigraphically as well as geographically.

The Delaware sandstone, being a possible producing formation, should be contained in the unit. Thus, it would seem, the top of the Delaware formation would be a logical stratigraphic boundary. However,

the proposed unit lies in the transition zone where basin type Delaware The top of sandstone gives way to shelf type San Andres dolomite. this transitional sequence is anticipated at a depth of approximately 60001, but the exact top of the Delaware can neither be predicted nor picked accurately in the area of the proposed unit. A well drilled in the Unit should encounter a normal shelf sequence down to the San Andres and the first fingers of the basin type Delaware sandstome could appear anywhere from 200' to 500' below the top of the San Andres

If the top of the Delaware formation cannot be accurately determined, it should not be designated as the stratigraphic boundary of the unit, but, because the Delaware is a possible producing formation, a unit boundary somewhere near the top of this formation must The first beds of Delaware Sandstone are anticipated be established. at a depth of approximately 6000' and, therefore, it is recommended that a depth of 6000 to be recognized as the upper boundary of the Tonto Deep Unit.

Development in the subject area tends to be retarded due to the wide diversity of ownership and should development be undertaken by the individual lessees, it would not be done in as orderly and scientific a manner as is desirable. The Tonto Deep Unit area as outlined is a single anticlinal structure, and is therefore submitted as a proposed unit in order to bring this diversified ownership together, so that development might be carried out in an orderly manner and in the best interests of conversation.

Respectfully.

H. Swenumson Division Geophysicist

Continental Oil Company

Division Geologist

Continental Oil Company

GHS, RFM-nb Enclosures

R 34 E

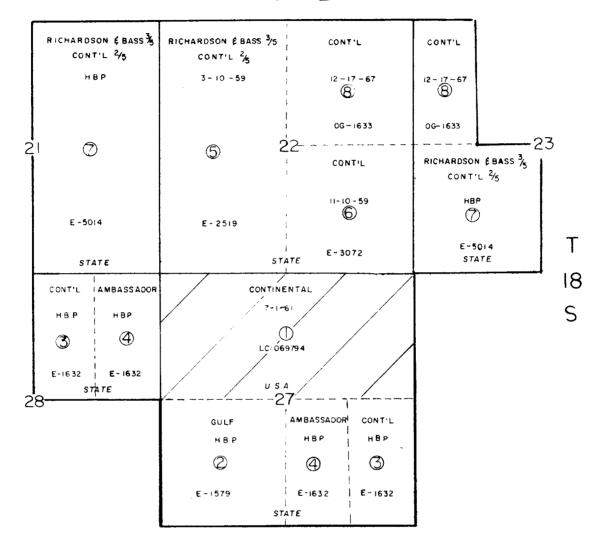


EXHIBIT "A"

OWNERSHIP PLAT TONTO DEEP UNIT

(RIGHTS BELOW 6000')
Lea County, New Mexico
T 18 S - R 34 E

Federal Land ————————————————————————————————————	
State Land —————	1680
Total Number of Acres in Unit	2000

Unit Outline
Tract Number

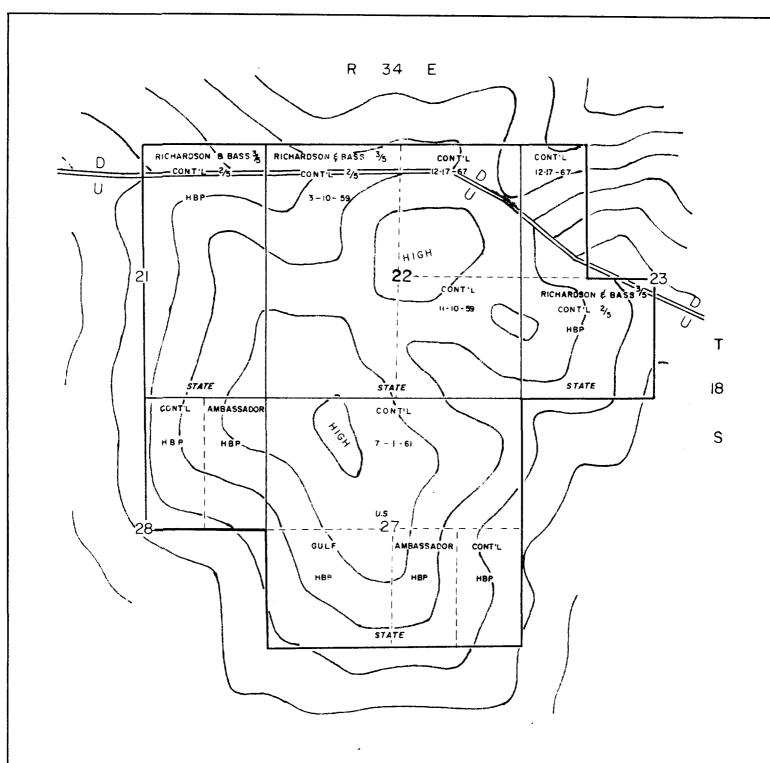


EXHIBIT A-I

MAP OF

TONTO DEEP UNIT

(RIGHTS BELOW 6000')

Lea County, New Mexico

T 18 S - R 34 E

SEISMIC STRUCTURE MAP

HORIZON - DEVONIAN

CONTOUR INTERVAL - 80 FEET

UNIT OUTLINE

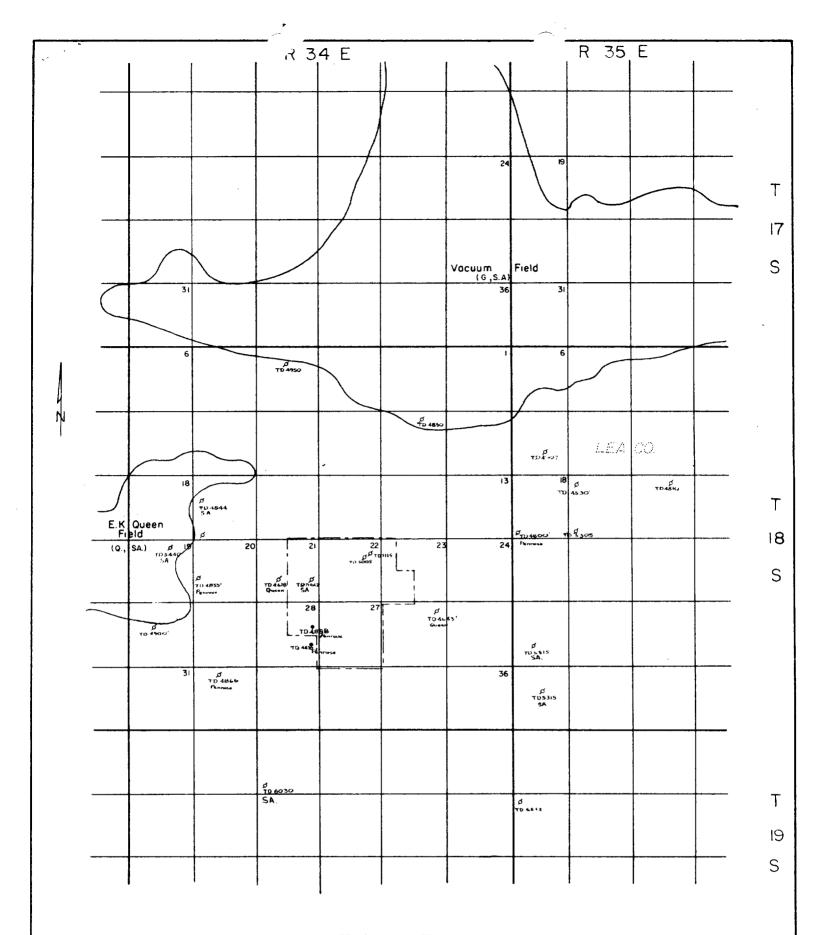


EXHIBIT A-2

PROPOSED

TONTO DEEP UNIT

(RIGHTS BELOW 6000)

Lea County , New Mexico T 18 S - R 34 E

INDEX MAP

- LEGEND -

ROSWELL DIVISION

Proposed Unit Area

CONTINENTAL OIL COMPANY

Q, -- Queen SA - San Andres Scale I"= 8000'



CONTINENTAL OIL COMPANY

Roswell, New Mexico January 29, 1959 P.O. Box 1291

File

Mr. A. L. Porter, Jr. Secretary-Director
New Mexico Oil Conservation Commission
Mabry Hall, State Capitol
Santa Pe, New Mexico

Gentlemen:

Re: Unit Agreement - Tonto Deep Unit Area - Lea County, New Mexico

Enclosed for your file is one copy of revised Page 3 of Fxhibit "B". If you will replace old page 3 with the one herewith enclosed your file will be correct and up-to-date.

Yours very truly,

D. E. Schicktanz

Landman

Roswell Division

DES-SUE Attach

cc: WRH

P.S. The SW/4 of Sec. 23 under Tract 7 was omitted from Page 3 of the Exhibit "B" now in your possession.

PIONEERING IN PETROLEUM PROGRESS SINCE 1875

Pract No.	1pt:	No. of Acres	Lease No. & Expiration date of lease	Basic Royalty & Percentage State of New	Lessee of Record Sid W. Rich-	Overriding Royalty & Percentage	Working Interest Owner 3/5 Sid W.
	Sec. 23: SW/4	·	H.B.P.	Mexico All	ardson and Perry R. Bass		Richardson & Perry R. Bass-2/5 Continental
	Sec. 22: NE/4 Sec. 23: W/2 NW/4	540	0G-1633 12-17-67	State of New Mexico All	Continental	None	Continental Oil Company

*Subject to contract between Richardson & Bass and Continental Oil Company

7 State tracts containing 1680 acres or 84% of Unit Area

LAW OFFICES

J. M. HERVEY 1874-1953

HIRAM M. DOW
CLARENCE E. HINKLE
W E. BONDURANT, JR.
GEORGE H. HUNKER, JR.
HOWARD C. BRATTON
S. B. CHRISTY IV
LEWIS C. COX. JR.

PAUL W. EATON. JR.
ROBERT C. BLEDSOE

LAW OFFICES

HERVEY, DOW & HINKLE
HINKLE BUILDING

ROSWELL, NEW MEXICO

February 4, 1959

Fil 1514

TELEPHONE MAIN 2-6510 Post Office Box 547

Mr. A. L. Porter, Jr., Secretary-Director New Mexico Oil Conservation Commission Santa Fe, New Mexico

Re: Tonto Deep Unit Agreement

Dear Mr. Porter:

We have heretofore forwarded to you an approved copy of the above unit agreement.

We now enclose herewith Consent and Ratification of the Unit Agreement by R. E. Harding, Jr.; Charles M. Moon and wife, Celeste Moon; Guy Gadbois and wife, Marcelle Gadbois, proprietors of the Norfolk Oil Company; and Port Royal, Incorporated. These interests were not originally committed to the unit and are shown on Tract No. 4 of Exhibit "B" attached to the unit agreement. Executed copies of the foregoing Consents and Ratifications have heretofore been submitted to the U.S.G.S. and in acknowledging receipt of the Consents and Ratifications the U.S.G.S. has advised that they now consider Tract No. 4 as being fully committed to the Tonto Deep Unit Agreement. I believe that all interests as shown by Exhibit "B" are now fully committed to the unit agreement.

The enclosed copies should be attached to the executed copy of the unit agreement which you have.

Yours very truly,

HERVEY. DOW & HINKLE

CEH/bp Enclosures

cc: Continental Oil Company
P. O. Box 1291
Roswell, New Mexico

TONSENT AND RATIFICATION OF TONTO DEEF UNIT AGREEMENT

KNOW ALL MEN BY THESE PRESENTS:

The undersigned (whether one or more) hereby acknowledge receipt of a copy of the Unit Agreement for the development and operation of the Tonto Deep Unit Area dated the 15 day of Serence, 1958, embracing lands situated in Lea County, New Mexico, and acknowledge that they have read the same and are familiar with the terms and conditions thereof. The undersigned also being the owners of the leasehold, royalty or other interests in the lands or minerals as indicated on the schedule attached to said Unit Agreement as Exhibit "B" do hereby commit all of their said interests to the Tonto Doep Unit Agreement and do hereby consent thereto and ratify all of the terms and provisions thereof exactly the same as if the undersigned had executed the original of said Unit Agreement, or a counterpart thereof.

IN WITNESS signed as of the dat WITNESS	WHEREOF, thi	in their re	t is execut spootive ac DIAL, INCOR	ted by the under eknowledgements PORATED
()		By: Preside	dent	
		والمنافقين والمتحقق المتحقق المتحق المتحق المتحق المتحق المتحق المتحق المتحق المتحقق المتحق		
STATE OF FLORIDA)) ss)			
On this 3rd appeared J.G.Sample, to be the person strument, and acknown free act and deed.	day of Novemb President of Po described in wlodged that	ort Royal, Inco	orporated the	to me known foregoing in-
WITHESS my	hand and off	_		day of November
My Commission Expire)s:		Notary I	Rublic
STATE OF COUNTY OF)) ss)			
On this appeared to be the person strument, and acknown free act and deed.	day of described in wledged that	and who ex	ecuted the	to me known foregoing in-
WITNESS my	hand and off	icial scal	thisde	ay of
My Commission Expire	: S:		Notary	Fublic
	militaring ayar digiyaling a qashadalinadayan		به دین معدین	E M

NOV 28 1958

U. S. GEOLOGICAL SURVEY ROSWELL, NEW MEXICO

CONSENT AND RATIFICATION OF TONTO DEEP UNIT AGREEMENT

KNOW ALL MEN BY THESE PRESENTS:

ceipt of a c tion of the embracing la that they ha conditions t leasehold, r indicated on "B" do herek Unit Agreeme terms and pr	te undersigned (whe opy of the Unit Ag Tonto Deep Unit Ar ands situated in Leve read the same at the reof. The under royalty or other in the schedule attacy commit all of the nt and do hereby covisions thereof et the original of s	reement for the ea dated the a County, New Mare familiar signed also beinterests in the ched to said Under said interests thereto xactly the same	development and day of	d opera- ,1958, owledge and f the ls as Exhibit o Deep of the rsigned
IN signed as of	WITNESS WHEREOF, the date set fort	this instrument	; is executed by bective acknowle	the under-
_	COMPANY (A Sole Propri	_		
Marial	adbois De Cococe He Gadbois	2		
AGNAG LAN			HARRIE WAS TO THE STREET	ing grade and the second
STATE OF COUNTY OF	The foregoing ins		•	
	of Morembu	, 1958, b	y Guy Gadbois and	
My Commiss	ion Expires:	Xich.) Ma. Ger Notary Publi	c
Au. 3	1. 1960			
STATE OF)) ss)			
	The foregoing ins		_	
	day of	, 1950,	ру	
My Commiss	ion Expires:		Notary Publ	10
TTA COURTED 9	TOTT MENTAL TO DE			

-CONSENT AND RATIFICATION OF TONTO DEEP UNIT AGREEMENT

KNOW ALE MEN BY THESE RESENTS:

The undersigned (whether one or more) hereby acknowledge receipt of a copy of the Unit Agreement for the development and operation of the Tonto Deep Unit Area dated the 15th day of Soptember 1958, embracing lands situated in Lea County, New Mexico, and acknowledge that they have read the same and are familiar with the terms and conditions thereof. The undersigned also being the owners of the leasehold, royalty or other interests in the lands or minerals as indicated on the schedule attached to said Unit Agreement as Exhibit "B" do hereby commit all of their said interests to the Tonto Deep Unit Agreement and do hereby consent thereto and ratify all of the terms and provisions thereof exactly the same as if the undersigned had executed the original of said Unit Agreement, or a counterpart thereof.

IN WITNESS WHEREOF, this inst signed as of the date set forth in the	rument is executed by the under- ir respective acknowledgements.
Churchel Ebreak	Ohaele be Moon
Christins W. Longlans	Celeste Moor
W(\ \ \ \ \ \ \ \ \ \ \ \ \ \ \ \ \ \ \	
STATE OF Florida) SS	
on this 2 day of of 19,19, appeared to be the person described in and vertices and acknowledged that the free act and deed.	to me known to cxecuted the foregoing in- executed the same as
WITNESS my hand and official 1958.	Soal this 27day of (Cate, Charachel Colingle)
My Commission Expires:	State of Flourge
5-8-1961	./
STATE OF)	
COUNTY OF)	
On thisday ofappeared to be the persondescribed in and we strument, and acknowledged thathe	to mo known who executed the foregoing in-
free act and deed.	
WITNESS my hand and official 1958.	scal thisday of,
My Commission Expiros:	Notary Public

K

NOV 28 1958

U. S. GEOLOGICAL SURVEY ROSWELL, NEW MENIOR

TONSENT AND RATIFICATION OF TONTO DEEP UNIT AGREEMENT

KNOW ALL MEN BY THESE RESENTS:

The undersigned (whether one or more) hereby acknowledge receipt of a copy of the Unit Agreement for the development and operation of the Tonto Deep Unit Area dated the 15 day of Softenber 1958, embracing lands situated in Lea County, New Mexico, and acknowledge that they have read the same and are familiar with the terms and conditions thereof. The undersigned also being the owners of the leasehold, royalty or other interests in the lands or minerals as indicated on the schodule attached to said Unit Agreement as Exhibit "B" do hereby commit all of their said interests to the Tonto Deep Unit Agreement and do hereby consent thereto and ratify all of the terms and provisions thereof exactly the same as if the undersigned had executed the original of said Unit Agreement, or a counterpart thereof.

IN WITNESS WHEREOF, this instrument is executed by the undersigned as of the date set forth in their respective acknowledgements.
STATE OF TEXAS)) SS CCUNTY OF TARRANT) The foregoing instrument was acknowledged before me this 10th
My Commission Expires:
STATE OF COUNTY OF On thisday of,1958, before me personally to me known
appeared to me known to be the person described in and who executed the foregoing instrument, and acknowledged that he executed the same as free act and deed.
WITNESS my hand and official scal thisday of, 1958. My Commission Expines:
My Commission Expiros: Notary Fublic

RECEIVED

NOV 28 1958

U. S. GEOLOGICAL SURVEY ROSWELL, NEW MEXICO

LAW OFFICES J. M. HERVEY 1874-1953 HERVEY, DOW & HINKLE HIRAM M. DOW
CLARENCE E. HINKLE
W. E. BONDURANT, JR.
GEORGE H. HUNKER, JR.
HOWARD C. BRATTON
S. B. CHRISTY IV
LEWIS C. COX, JR. HINKLE BUILDING ROSWELL, NEW MEXICO POST OFFICE BOX 54 December 16, 1958 PAUL W. EATON, JR. ROBERT C. BLEDSOE Mr. A. L. Porter, Jr. Secretary-Director New Mexico Oil Conservation Commission Mabry Hall, State Capitol Santa Fe, New Mexico Unit Agreement Re: Tonto Deep Unit Area Lea County, New Mexico

Dear Mr. Porter:

We enclose an executed approved copy of the above unit agreement.

You will note that the agreement was approved by the Acting Director of the United States Geological Survey on December 9 which, under Section 20 of the agreement, is the effective date of the unit.

We would appreciate your noting your records accordingly.

Yours very truly,

HERVEY, DOW & HINKLE

By Clarence & Hinkle

CEH/bp Encl.

cc: Continental Oil Company Roswell, New Mexico