Casi 2009

September 1, 1960

Anderson-Prichard Cil Corporation Post Office Box 1859 Midland, Texas

Gentlemen:

Sulf's O. I. Boyd Lease has been assigned a 160 acre non-standard gas proration unit in the Blinebry Gas Pool covering the E/2 SW/4, SW/4 SW/4 and SW/4 SE/4 Section 23, Township 22 Bouth, Range 37 East, Lea County, New Mexico, with our Well No. 3 being the unit well. In order to accommodate the working interest owners in the NW/4 SW/4 of Section 23, Gulf agreed to bring this 40 acre tract into our unit, making a 200 acre unit, provided the New Mexico Oil Conservation Commission would approve this size unit.

This matter was set for hearing, and, as a result, the Commission issued Order No. R-1726, dated August 4, 1960, stipulating that a 200 acreunit was approved for only a two year period. This period was specified to allow time to make arrangements, if possible, to form two 160 acre standard units covering the S/2 of Section 23. In order to do this, it would be necessary for Julf to put the 40 acres of our Boyd Lease, located in the SW/4 SE/4 of Section 23, into the 120 acre unit that you now have, using your Lee Well No. 1, located in Unit I of Section 23, as the unit well.

Will you please advise if your well can produce the allowable for this additional acreage, and, if so, would you be agreeable to such a unit. In the event such a unit is possible, we would appreciate being advised as to the proposed terms so that the economics can be evaluated. We would also appreciate being advised as to the productive capacity of the Lee Well No. 1.

Thank you for your consideration of this matter, and if additional information is needed, please advise.

Yours very truly,

DRIGINAL Bigned by W. A. Shellighear

W. A. Shellshear

JHH: hs

ILLEGIBLE

CASE NO. 2009 (Reopened)

EXHIBIT NO. __/

And the second s

ANDERSON-PRICHARD OIL CORPORATION

PRODUCERS PREFINERS

BOX 1859 MULAND, TRXAS

September 12, 1960

GENERAL OFFICE LIBERTY BANK BLDG. OELAHOMA CITY, GKLANOMA

Re: APOC File M-6137-A E/2 SE/4 Sec. 23 T-22-S, R-37-E Lea County, New Mexico

Mr. W. A. Shellshear Gulf Oil Corporation P. O. Drawer 669 Roswell, New Mexico

Dear Mr. Shellshear:

Your letter concerning our Lee Well #1 located in the E/2 SE/4 Sec. 23, T-22-S, R-37-E, Lea County, New Mexico, has been referred to our Reservoir Department in Oklahoma City. I am sure you will hear from them in the very near future.

Sincerely yours,

WM. M. ENOURICK DISTRICT MANAGER

WMB: jh

ILLEGIBLE

CASE NO. 2009 (Reopened)

EXHIBIT NO. ___2_

December 30, 140

Anderson-Prichard Gil Corporation Liberty Bank Building Oklahoma City, Cklahoma

Attention: Reservoir Legartment

æntlemen:

Reference is made to our letter of September 1, 1960, to your Midland, Texas office concerning the possibility of including 40 acres of our 0. I. Boyd lease located in the SW/4-SE/4 of Section 23, Township 22 South, Range 37 Fast, Lea County, New Mexico, in a standard Blinebry Sas Proration Unit covering the SE/4 of Section 23 using your Lee No. 1 as the unit well. We were advised September 12, 1960, that our above letter was referred to the Reservoir Department in Oklanoma City.

We appreciate your consideration in this matter and are inquiring to see if we can furnish additional information.

Yours very truly,

W. A. SHELLSHEAM

W. A. Snellshear

Jhn:eal

ILLEGIBLE

EXHIBIT NO. 3

August 8, 1962



ANDERSON-PRICHARD OIL CORPORATION

F BERTY BANK BUILDING

OKLAHOMA CITY 2, OKTAHOMA

January 23, 1961



DUNCAN V PATTY

Manager Endromics and
Evaluation Department

AMES SI HENRY John Reservoir Engineer

In re: Our File No. M-6137-A
Allie M. Lee Lease
E/2 SE 4 Section 23, T-22-S, R-37-E

Lea County, New Mexico

Gulf Oil Corporation Post Office Drawer 669 Roswell, New Mexico

Attention: Mr. W. A. Shellshear

Dear Sir:

Subject Enlargement of Lee No. 1 Blinebry Gas Proration Unit

Your letters of September 1, 1960 and December 30, 1960 have been received in this office. APOC should be in a position to suggest some definite proposal regarding the inclusion of Gulf acreage in the Lee No. 1 Blinebry Gas Proration Unit in the very near future. Because of the recent purchase of APOC by Union Texas Natural Gas Corporation, it is likely that any enlargement of this gas proration unit would be made by Union Texas Natural subsequent to April 1, 1961.

The APOC-Lee No. I is easily capable of producing any increased allowable which would result should this Blinebry Gas Provation Unit be enlarged to include Gulf acreage in the SW SE of Section 25, T-22-S, R-37-E, Lea County, New Mexico.

In the past, APOC has been able to accommodate working interest owners who found themselves in Gulf's present position by taking an assignment of their working interest subject to (1) agreement on the part of APOC to include said acreage in the appropriate gas provation unit, and (2) reservation by the original working interest owner of a very substantial overriding royalty interest (generally in excess of 1/2 of 7/8).

By handling the matter in this manner, APOC's working interest ownership in the well in question and associated lease equipment is unchanged. Furthermore, no complicated operating agreements are necessary, no initial

ILLEGIBLE

CASE	NO.	2009	(Reopened)

EXHIBIT NO. 4

AUGUST 8, 1962

investment is required of Gulf to buy into the existing well, and the mineral interest where are fally protected. Gulf's overrising royalty interest would be designed so as so generate approximately the same not income as would otherwise be actived from a 1/4 working interest in the Lee No. 1 Blinebry das Fromation Unit.

As soon as possible, APOC or thion Texas Natural Cus Corporation will furnish Gulf with a definite proposal. I believe that you will find it to be both fair and equitable.

Further correspondence regarding this matter should be addressed to Mr. C. Edmond Smith, Anderson-Prichard Oil Corporation, Liberty Bank Building, Oklahoma City 2, Oklahoma.

Yours very tmily,

and the second

Surean V. Patty
Duncan V. Patty

DVP:md

ILLEGIBLE

CASE NO. 2009 (Reopened)

EXHIBIT NO. 4

Anderson-Prichard Oil Corporation Liberty Bank Building Oklahoma City 2, Cklahoma

Attention: Mr. C. Edmond Smith

Re: Your File No. M-6137-A

Allie M. Lee Lease, E/2 SE/4 Section 23-22S-37E, Lea County, New Mexico

Gentlemen:

Reference is made to past correspondence concerning the possible enlargement of your Lee No. 1 Blinebry Cas Proration Unit to include a portion of our O. I. Boyd Lease. Your letter of January 23, 1961 advised that due to the recent purchase of Anderson-Prichard by Union Texas Natural Gas Corporation, it was likely that any enlargement of this proration unit would not be possible until after April 1, 1961.

This letter is to inquire if Anderson-Prichard is now in a position to consider the enlargement of the Lee Unit and, if so, what terms you would propose.

Yours very truly,

DRIGINAL W. A. SHELLSHEAM

W. A. Shellshear

JHH:ers

CASE NO. 2009 (Reopened)

EXHIBIT NO. 3



Manager

UNION TEXAS NATURAL GAS CORPORATION A-P Division

LIBERTY BANK BUILDING CKLAHOMA CITY 2, OKLAHOM

August 1, 1961

JAMES B HENRY In re: Our File No. M-6137-A Economics & Evaluation

2516

Mr. V. A. Shellshear Gulf Oil Corporation Post Office Drawer 1938 Roswell, New Maxico

Dear Mr. Shellshear:

Subject: Allie M. Lee Lease Section 23, M-22-8, R-37-E, Les County, New Mexico

Reference is made to your letter of June 28, 1961, wherein you asked us to consider enlargement of the Lee Unit so as to include 40 acres of your O. I. Boyd Lease in the Blinebry Gas Proration Unit. We have formulated a plan which has been approved by our management for including this acreage. However, we will first secure the approval of our working interest partners, Pan American Petroleum Corporation and Joseph E. Seagram and Soms, Inc., prior to submitting our proposal.

We are hopeful that you may receive our reply by September 1, 1961.

James B. Henry

JBH: or

ce: Villiam M. Brodrick

Mr. Neal 8. Whitmore Pan American Petroleum Corporation Fost Office Box 268 Lubbock, Texas

Frankfort Oil Company Post Office Box 747 Dallas 21. Texas Attn: Mr. Thomas P. Brooks

ILLEGIBLE

CASE NO. 2009 (Reopened)

EXHIBIT NO. 6

AUGUST 8, 1962



Union Texas Natural Gas Corporation A-P Division

LIBERTY BANK BUILDING OKLAHOMA CITY 2, OKLAHOMA September 25, 1961

JAMES B. HENRY

Manager

Eronomics & Evaluation

In re: Our File No. M-6137-A

Mr. W. A. Shellshear Gulf Oil Corporation Post Office Drawer 1938 Roswell, New Mexico

Dear Mr. Shellshear:

SEP 2 7 1981

Subject: Allie M. Lee Lease Section 23, T-22-S, R-37-E, Lea County, New Mexico

Reference is made to our letter of August 1, 1961, regarding the enlargement of our Allie M. Lee non-standard Blinebry Gas Proration Unit to include 40 acres of your O. I. Boyd Lease.

One of our working interest partners has raised a question concerning the future deliverability of the Blinebry zone in our well, and we are taking a four-point back pressure test to resolve this question. After a review of these data with our partners, we will advise you of our proposal.

Yours very truly,

James B. Henry

JBH:br

cc William M. Brodrick
L. H. Foster
Union Texas Natural Gas Corporation
Box 196
Midlanu, Texas

Mr. Neal S. Whitmore
Pan American Petroleum Corporation
Post Office Box 268
Lubbock, Texas

Frankfort Oil Company
Post Office Box 747
Dallas 21, Texas
Attn: Mr. Thomas P. Brooks

EXHIBIT NO. 7

Union Texas Natural Gas Corporation Liberty Bank Building Oklahoma City 2, Oklahoma

Attention: Mr. James B. Henry

Re: Your File No. M-6137-A

Gentlemen:

Reference is made to past correspondence concerning the possible enlargement of your Allie M. Lee Non-Standard Blinebry Gas Proration Unit to include 40 acres of Gulf's O. I. Boyd Lease in Section 23, Township 22 South, Range 37 East, Lea County, New Mexico. Your letter of September 25, 1961 advised that one of the working interest partners in your lease had questioned the enlargement of the Lee Unit.

As you know, we originally advised that the Oil Conservation Commission approved our existing 200-acre Non-Standard Unit for only a two-year period to allow time to determine if two standard units could be formed covering the S/2 of Section 23. This two-year period expires in August, 1962; therefore, we are anxious to resolve this matter prior to that time.

We would appreciate being advised of your final decision in this matter. If you will be unable to submit a proposal, we plan to again approach the Commission, and inform them of our attempt to comply with their directive.

Yours very truly,

ORIGINAL SIGNED BY W. A. SHELLSHEAR

W. A. Shellshear

JHH:dd

CASE NO. 2009 (Reopened)
EXHIBIT NO.

UNION TEXAS PETROLEUM

A DIVISION OF ALLIED CHEMICAL CORPORATION

LIBERTY BANK BUILDING . OKLAHOMA CITY 2 OKLAHOMA . (ENTRAL 6-564)

March 27, 1962

1 21

In re: Our File No. M-6137-A

Gulf Oil Corporation Post Office Drawer 1938 Roswell, New Mexico

Attention: Mr. W. A. Shellshear

Gentlemen:

Reference is made to your letter of February 22, 1962, relative to our Allie M. Lee Blinebry Gas Unit and your O. I. Boyd Lease in Section 23, T-22-S, R-37-E, Lea County, New Mexico.

We have proposed a plan to our working interest partners for including your acreage. One operator has not approved the plan as yet. As soon as they have reached a decision, we will submit the proposal for Gulf's consideration.

Yours very truly,

James B. Henry

Manager

Economics & Evaluation Department

JBH: br

CASE NO. 2009 (Reopened)

EXHIBIT NO.

AUGUST 8, 1962

沙粉 经税 不知的诉讼 的复数海道无礼设施

and the second of the second o

The second section of the second seco

CASE NO. 2009 (Reopened) EXHIBIT NO. 10 AUGUST 8, 1962

ILLEGIBLE

Gulf Oil Corporation

ROSWELL PROJUCTION DISTRICT

W A SINGIDMER
0:919 OF MANAGER
P. D. MOOTSDOCK
DISTRICT EMPLOYATION
MANAGER
M I TEXTOR
DISTRICT PRODUCTION
MINABER

DISTRICT SERVICES MANAGER

H. C. vivian

A squar), 1982

P. O. Drawer 1938 Roswe: New Mexico

Union Texas Petroisus Liberty Bank Building Oklahoma City 2, Cklahoma

Attention: Mr. James B. Benry

Re: Your File No. M-6137-A fapanaion Allie M. Lee Gas Unit, Blinebry Gas Pool, Lea County, New Mexico

Geurlemen:

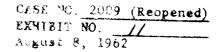
Thank you for your letter of July 31, 1962, advising of your proposal to include the SW/4 SE/4 of Section 23, Township 22 South, Range 37 East, being a portion of Gulf's O. I. Boyd Lease, into your Allie M. Lee Cas Unit.

riesse be advised that (hilf is agreeable to your proposal to include this acreage on a farmout basis with Gulf retaining 3/ktns of 7/8ths overriding royalty on our proportionate snare of the acreage. Will you please submit for our review and execution the necessary legal instruments to effect communitization of this 160-acre Unit.

Yours very truly,

W. A. Shellshear

JHH: 87.





John J. Redfern, Jr.
J. H. Herd And Office and

Oil Properties AM 5:19

P. O. Box 1747 Phone MUtual 4-5591

Midland, Texas

IN REPLY REFER TO

Application for Gulf Oil Corp.
200 acre Non-Standard Gas
Proration Unit in Section 23,
22S-37E, Lea County, N. M.

Oil Conservation Commission Box 871 Santa Fe, New Mexico

Gentlemen:

As one of the mineral owners under the NW/4 of the SW/4 of Section 23, I would like to urge approval of Application of Gulf Oil Corporation in this case.

The forty acres under which my interest lies is not a part of any unit at the present time and it is uneconomic to drill a well to the Blinebry zone on a tract of this size.

Very truly yours,

JJR: AHT

John L. Redfern, Jr.

(lase 200 9

GULF OIL CORPORATION

THE OFFICE COCAW DEPARTMENT

DAVID T. SEARLS

GENERAL COUNSEL

PITTSBURGH, PA.

DAVID W. STEPHENS

DIVISIONAL ATTORNEY
FORT WORTH, TEXAS

WILLIAM V. KASTLER

1030 JUN 1.3 All 9 27

June 9, 1960

ADDRESS ALL CORRESPONDENCE IN CARE OF P. O. BOX 669, LAW DEPARTMENT

New Mexico Oil Conservation Commission P. O. Box 871 Santa Fe, New Mexico

Attention: Mr. Oliver Payne, Attorney

Re: Gulf Oil Corporation's Application for Approval of a Non-Standard 200-acre Gas Proration Unit covering the SW/4 and the SW/4 SE/4 of Section 23, Township 22 South, Range 37 East, N.M.P.M., Lea County, New Mexico, Blinebry Gas Pool, requiring forced pooling.

Dear Mr. Payne:

I am enclosing a formal Application for a 200-acre non-standard Blinebry Gas Unit with the request for a special type of publication in order to specifically name each party against whom forced pooling is sought. In view of the fact that the proposed publication attached is somewhat more lengthy than the usual style of publication, I request that you have the publisher bill Gulf separately for this publication. Ask both publishers to render this statement to Gulf Oil Corporation, Attention: W. V. Kastler, P. O. Box 669, Roswell, New Mexico.

Mr. John Hoover advises me that we have had 99.32% of all royalty owners sign Consents and Ratifications to our Gas Pooling Unit and Operating Agreement. The parties listed in the Application are the .78% who have not yet consented to or ratified the agreement.

With best personal regards, I am.

Sincerely yours,

William V. Kastler

WVK:eji

Enclosures

NOTICE OF PUBLICATION
STATE OF NEW MEXICO
OIL CONSERVATION COMMISSION
SANTA FE, NEW MEXICO

(nax 2609

The State of New Mexico by its Oil Conservation Commi	ssion hereby
gives notice pursuant to law and the Rules and Regulations	of said Com-
mission promulgated thereunder of the following public hea	ring to be held
at o'clock a.m. on	, 1960, at
Mabry Hall, State Capitol, Santa Fe, New Mexico, before	
, Examiner, or A. L. Porter, Jr.	, Secretary-
Director, duly appointed for said hearing as provided by 1	aw.

STATE OF NEW MEXICO TO:

All named parties and persons having any right, title, interest or claim in the following case, and notice to the public.

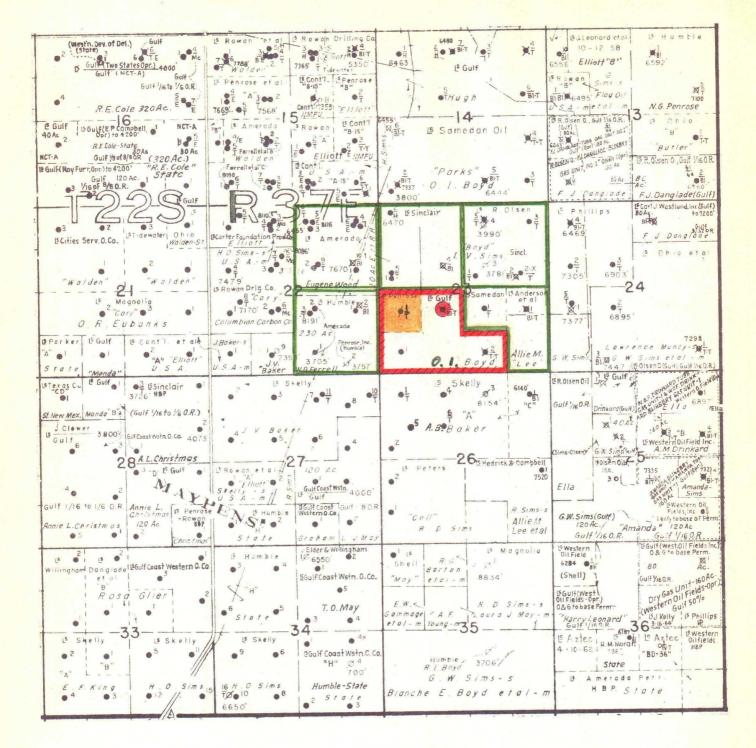
(Note: All land descriptions herein refer to the New Mexico Principal Meridian, whether or not so stated.)

CASE

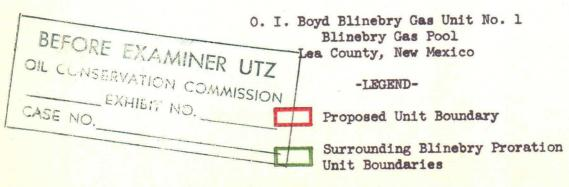
Application of Gulf Oil Corporation for a Non-Standard Gas Proration Unit and for an Order force pooling the interests therein.

Applicant, in the above-styled cause, seeks the establishment of a 200-acre non-standard gas proration unit in the Blinebry Gas Pool consisting of the SW/4 and SW/4 SE/4 of Section 23, Township 22 South, Range 37 East, Lea County, New Mexico, to be dedicated to applicant's O. I. Boyd Well No. 3 located 1980 feet from the South and West lines of said Section 23. Applicant further seeks an order force pooling the interests of those in said non-standard gas proration unit who have gas rights within the vertical limits of the Blinebry Gas Pool, including the following-named persons or parties who have not consented to the pooling agreement:

W. B. Trammel; Mrs. Carrie Gidwit	z; Harry L. Jones and Isabel Jones;			
Heirs, Devisees and Personal Represent	atives of William T. Pitt, Deceased;			
Peter M. Smith; Adam F. Arnold; Cranfi	ll Fowler; George W. Clark; Charles			
W. Hastings; John E. McConnell, Jr.; L	ionel L. Shatford; Ernest O. Knapp,			
J. Paul Knapp, Gertrude K. Schrecengost, Mildred K. Stoneburner, Evelyn				
Neel, and Maude S. Knapp, Jointly; Robert R. McKee; and all other persons				
or parties whatsoever owning oil and gas interests in the SW/4 and SW/4				
SE/4 of Section 23, Township 22 South, Range 37 East, Lea County, New				
Mexico.				
GIVEN, under the seal of the New Mexico Oil Conservation Commission				
at Santa Fe, New Mexico, on this	day of, 1960.			
(SEAL)	State of New Mexico Oil Conservation Commission A. L. Porter, Jr., Secretary			
(Pub.:				

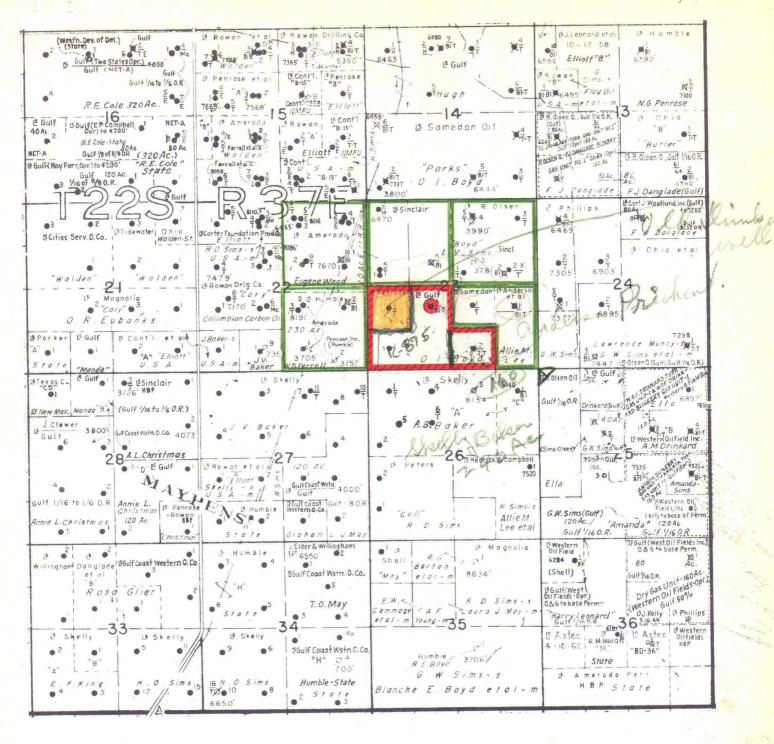


AREA PLAT



O Pertinent Gulf Well

Case No. 2009 Exhibit No.



AREA PLAT

O. I. Boyd Blinebry Gas Unit No.
Blinebry Gas Pool
Lea County, New Mexico

-LEGEND-

Proposed Unit Boundary

Surrounding Blinebry Proration
Unit Boundaries

Pertinent Gulf Well

Case No. 2009 Exhibit No.

BEFORE EXAMINER UTZ

OIL CONSERVATION -CAMPILLSION

_EXENCT: NO

CASE NO.