NEVILLE G. PENROSE, INC.

10

FAIR BUILDING FORT WORTH 2, TEXAS · · · · · June 14, 1960

(vare 40

New Mexico Oil Conservation Commission P. O. Box 871 Santa Fe, New Mexico

Attention: Mr. J. E. Kapteina

Re: Application For Dual Completion Grizzell Well No. 1, located in the SW/4 NW/4 of Section 5, T-22-S, R-37-E, NMPM, Lea County, New Mexico

Dear Mr. Kapteina:

In addition to our May 16, 1960 application and reply to your June 7, 1960 letter, we are enclosing a revised diagrammatic sketch of the proposed dual completion of the above well. The revised sketch shows the following items which were omitted from the original:

> Top of cement outside casing strings. Length of tubing string. Location of packer. Location of side door chokes.

Also, enclosed you will find data on surrounding wells completed in the Tubbs Zone. This data covers both gas and condensate production as well as gas-oil ratio tests.

We trust this additional information will enable you to process our application for dual completion of the Neville G. Penrose, Inc. #1 Grizzell and also for an 80 acre non-standard gas proration unit.

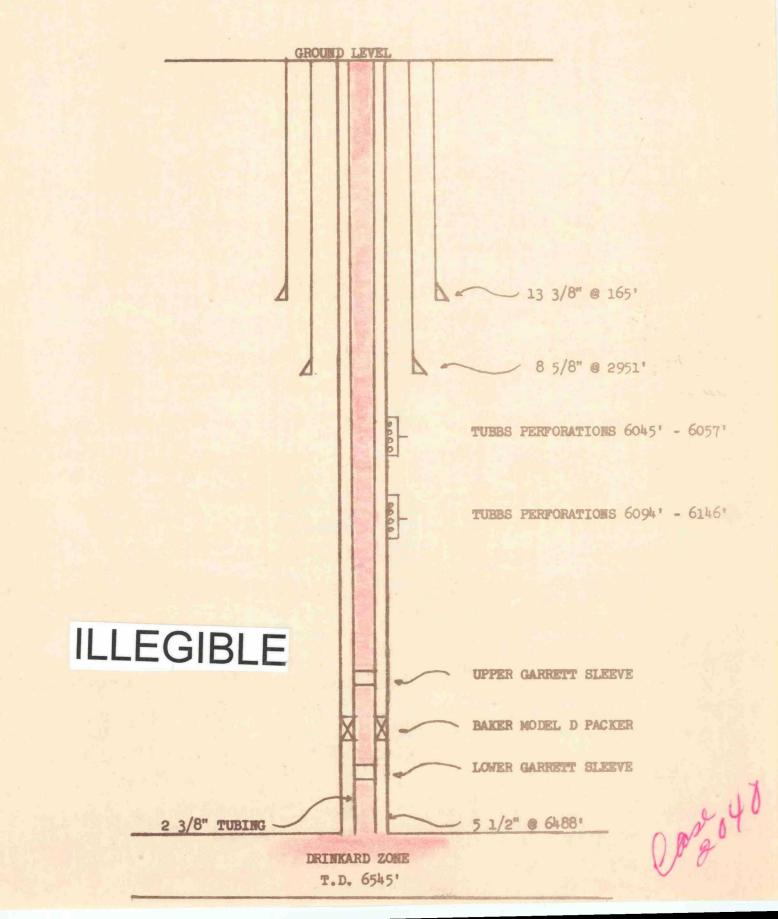
Thank you for your attention to this matter.

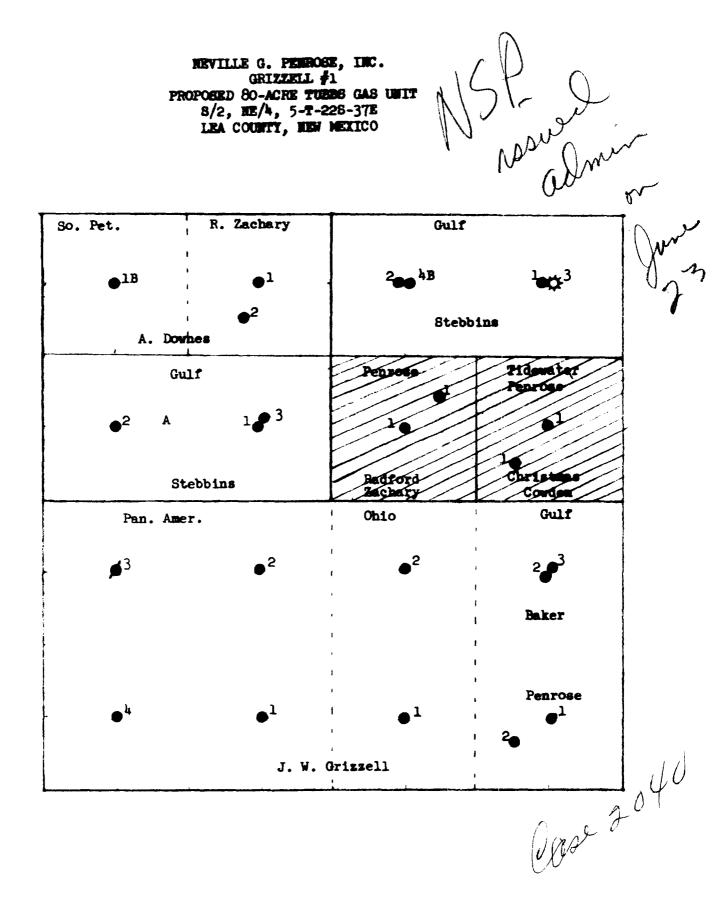
Yours truly, NEVILLE G. PENROSE, INC. m ¢ Glenn G. Neill

GGN/vs

cc: New Mexico Oil Conservation Commission Hobbs, New Mexico

NEVILLE G. PENROSE, INC. GRIZZELL #1 PROPOSED DUAL COMPLETITION SW/4, NE/4, 5-T-22S-37E LEA COUNTY, NEW MEXICO





.

. .

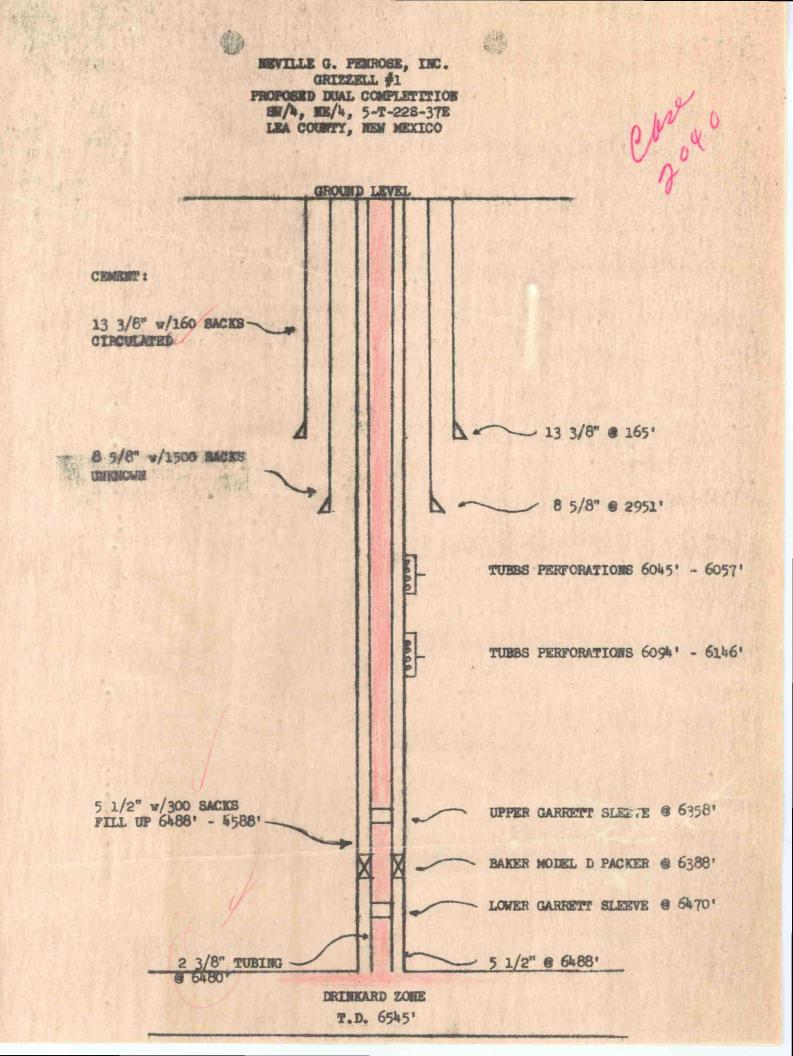
-3-Docket No. 24-60

- <u>CASE 2060</u>: Application of Drilling and Exploration Company, Inc., for approval of a unit agreement. Applicant, in the above-styled cause seeks approval of its Mescalero Unit Agreement, which unit is to embrace approximately 4829 acres of Federal and State land in Townships 18 and 19 South, Ranges 33 and 34 East, Lea County, New Mexico.
- CASE 2061: Application of Ralph Lowe for approval of a unit agreement. Applicant, in the above-styled cause, seeks approval of its Northeast Maljamar Unit Agreement, which unit is to embrace approximately 800 acres in Townships 16 and 17 South, Range 33 East, Lea County, New Mexico.

CASE 2040: (Continued)

Application of Neville G. Penrose, Inc., for an order authorizing the dual completion of its Grizzel Well No. 1, located in Unit G, Section 5, Township 22 South, Range 37 East, Lea County, New Mexico, in such a manner as to permit the production of gas from the Tubb Gas Pool and the production of oil from the Drinkard Pool through the casing-tubing annulus and 2 3/8-inch tubing respectively.

ig/





NEVILLE G. PENROSE, INC.

TUBB GAS POOL

Lea County, New Mexico

Production Data - Various Wells Near Grizzell #1

June 3, 1960

(6	(Completed in 1959)	(Comple	36,700	30,050	817	20,790	5024	242	Brunson #1	4-22-37	Sinclair	ល អ
79,800	930,903	11,640	123,000 11,640	118,054	959	127,500	6633	50	H. Corrigan #4	4-22-37	Amerada	(F)
76,800	333,253	4332	83,800	113,292	1353	39,700	2380	60	W.T. McCormack #13	32-21-37	Gulf	N
48,650	457,871	3412	42,650	85,319	2007	68,800	5459	26	W.T. McCormack #7	32-21-37	Gulf	N
77,250	171,687	2223	126,200	51,888	411	50,300	1711	34	Stebbins "B" #3	5-22-37	Gulf	Ν
GOR	MCF	30	GOR	MCF	ВО	GOR	MCF	BO	Well	Location	Operator)irection
	Cumuletive *	C1		1959	i,	60	March 1960	B)かかりD+

* To January 1, 1960

- - - -

MADE OF FICE DOC OIL CONSERVATION COMMISSION NOC AN 23 M 3 BOX 2045

C. C. Dod of

HOBBS, NEW MEXICO

	DATE	June 21, 1960
GIL CONSERVATION COMMISSION BOX 871	Re:	Proposed NSP
SANTA FE, NEW MEXICO		Proposed NSL
٨		Proposed NFC
		Proposed DC X
Gentlemen:		

5/24/60 I have examined the application dated_____ for the <u>N. G. Penrose</u>, Inc. Grizzell #1-G 5-22-37 Lease and Well No. Operator S-T-R and my recommendations are as follows:

G.K.---E.F.E. DC-914 is for Tubb-Blinebry, however there are other DC for

Tubb-Drinkard

C.K.---J.W.R.

Yours very truly, OIL CONSERVATION COMMISSION