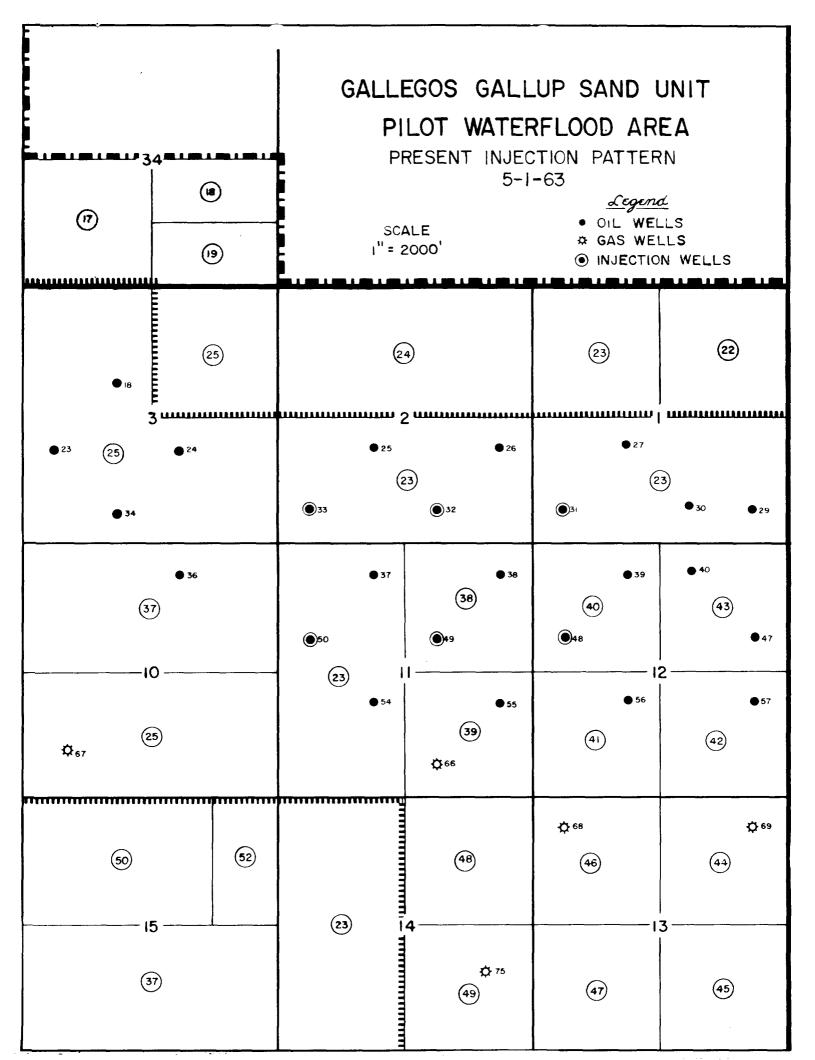

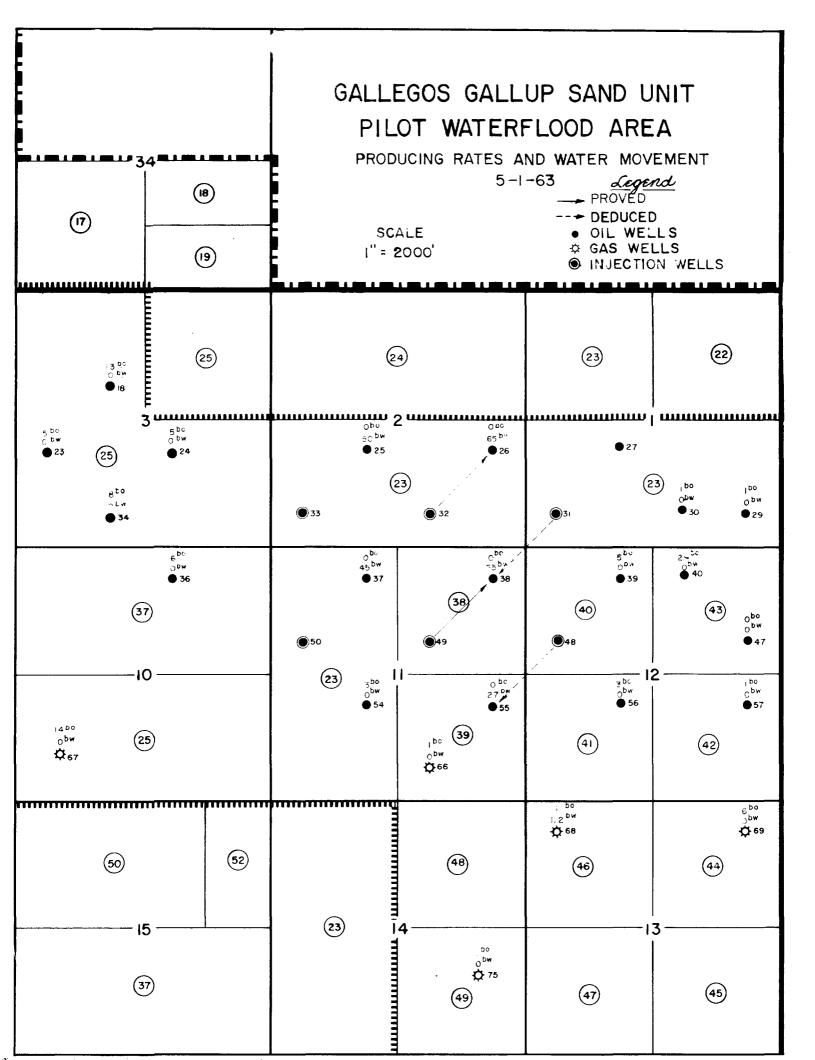


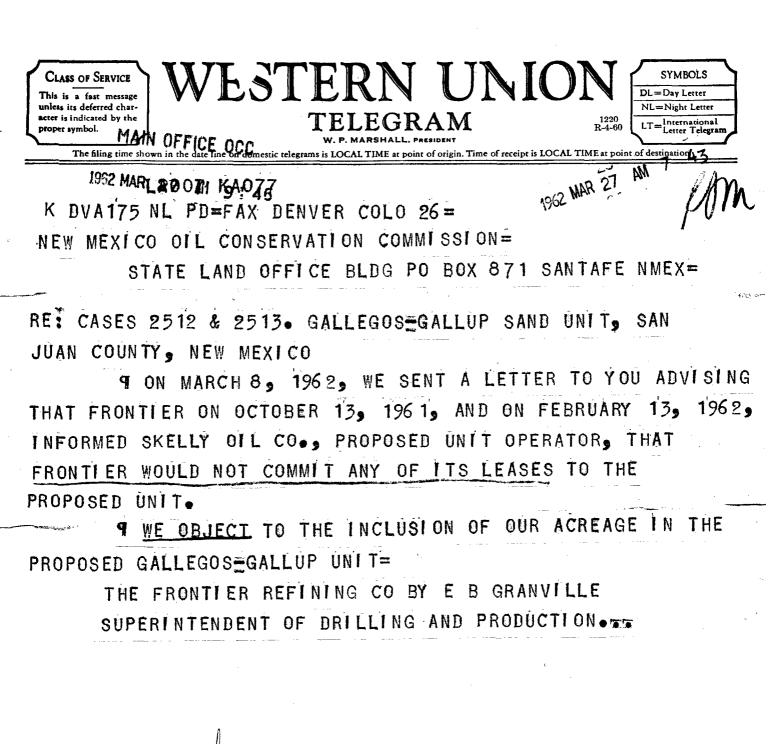
EXHIBIT NO. 1

Opr. Rig Time 2 HRS Truck No. 2515FARM Recorded By JUL IUS Witness CLAUSEN & BIZZELL	Joins Visc. 9.5 1300 Mud Resist. 1.7 0 80 °F 0 °F 0 °F Res. BHT 1.1 0 123 °F 0 °F 0 °F 0 °F Rmf 1.1 0 123 °F 0 °F 0 °F 0 °F Bit Size 7 7/8" °F 0 °F 0 °F SpcgsAM 16" 16" 10" 10" 10" 10" 10"	r d 5138 GEL 426	RUN No. ONE Date 9 - 18 - 58 First Reading 5 132 Last Reading 426 Feet Measured 4706 Csg. Schlum. 426	FIELD O LOCAT WELL COMPA STATE NEW MEXICO	ION_GALL NAVA	EGOS-G JO F FIELD GALLEGOS-GALLUP	COMPAN WELL HAVAJO F 2	COMPANY	And the second s
	CC 30 min. CC 30 min. CC 30 min. CC 30 min. CC 30 min. CC 30 min.			or G.L.: 0740 FILING No.	Elevation: D.F.: 5932 ' K.B.: 5933 '	EC. 12-26N-12W		Other Surveys	(1.1.) C. (1.1.) C.
		4800 				-20			
		4900				20		2	
		50000 				20			
		лана л л л л л л л л л л				70			









March 2 8th

2512

CERTIFICATE RELATING TO SECOND REVISION OF EXHIBIT "C" ATTACHED TO UNIT AGREEMENT - GALLEGOS GALLUP SAND UNIT SAN JUAN COUNTY, NEW MEXICO

THE STATE OF NEW MEXICO)) SS COUNTY OF SAN JUAN)

KNOW ALL MEN BY THESE PRESENTS:

THAT, SKELLY OIL COMPANY, in its capacity as Unit Operator of the above described unit and pursuant to the terms and provisions of said Unit Agreement of record in Book 515, Page 124, of the Records of the County Clerk of San Juan County, New Mexico, reference to such agreement and the record thereof being hereby made for all purposes, does hereby certify as follows, to-wit:

1. That it has, in compliance with said agreement, revised Exhibit "C" attached thereto, said revision being occasioned by and in accordance with the provisions thereof;

2. That true and correct copies of said Exhibit "C" as so revised are attached hereto and by reference made a part hereof; and

3. That in accordance with the provisions of said Unit Agreement the said revised Exhibit "C" is to become effective as of 7:00 A.M., February 1, 1963, in lieu of the preceding Exhibit "C" and said revised Exhibit "C" shall thereafter remain in full force and effect until again revised pursuant to the terms and provisions of said Unit Agreement.

IN WITNESS WHEREOF, SKELLY OIL COMPANY, acting in its capacity as Unit Operator, has on this 174 day of May, 1963, executed this instrument by and through its Vice President thereunto duly authorized.

ATTEST: <u>Rendall</u> <u>Assistant</u> Secretary

) SS

(

Ý

1

ベリック

SKELLY OIL COMPANY

Approv 1 250

Ву Vice President

The foregoing instrument was acknowledged before me this ______ day of _______, 1963, by _______, Vice President of SKELLY OIL COMPANY, a Delaware corporation, on behalf of said corporation.

Notary Public

My commission expires:

STATE OF OKLAHOMA

COUNTY OF TULSA

My Commission Expires May 31, 1963

REVISED EXHIBIT "C" 4-27-63 SCHEDULE OF TRACT PERCENTAGE PARTICIPATION GALLEGOS GALLUP SAND UNIT SAN JUAN COUNTY, NEW MEXICO

 $\overline{}$

Tract <u>Number</u>	Description	FEDERAL LANDS	Serial No. and Date of Lease or Application	Percentage <u>Participation</u>
1	<u>T27N-R13W</u> : Sec. 26: S/2 Sec. 35: N/2		SF-078105 12-1-47 H.B.P.	0.671851
2	<u>T27N-R13W</u> : Sec. 25: N/2 SW/4 Sec. 36: N/2 SW/4		SF-078391-C 6-14-54 H.B.P.	0.057624
3	<u>T27N-R13W</u> : Sec. 25: S/2 SW/4 Sec. 36: N/2 SW/4		SF-078391-C 6-14-54 H.B.P.	1.443535
4	<u>T27N-R13W</u> : Sec. 36: NW/4		SF-078391-B 6-1-49 H.B.P.	1.256399
5	<u>T27N-R13W</u> : Sec. 25: SE/4 Sec. 36: SE/4		SF-078391-A 6-1-49 H.B.P.	0.845196
6	<u>T27N-R12W</u> : Sec. 30: S/2		SF-078100 12-1-47 H.B.P.	0.106356
7	<u>T27N-R12W</u> : Sec. 31: NE/4		SF-080238 4-1-51 H.B.P.	1.135652
14	<u>T27N-R12W</u> : Sec. 32: S/2		SF-078858 4-1-48 H.B.P.	2.112104
15	<u>T27N-R12W:</u> Sec. 33: W/2		NM-03413 5-1-48 H.B.P.	0.476323
20	<u>T26N-R11W</u> : Sec. 6: E/2 SW/4		NM-03523 7-1-47 H.B.P.	0.980533

23	<u>T26N-R12W</u> : Sec. 1: NW/4; S/2 Sec. 2: S/2 Sec. 11: W/2 Sec. 14: W/2 Sec. 23: W/2; SE/4	SF-078953 2-1-48 H.B.P.	12.355918
25	<u>T26N-R12W</u> : Sec. 3: All Sec. 10: S/2	SF-080384-B 5-1-51 H.B.P.	8.391114
26	<u>T26N-R12W</u> : Sec. 4: NE/4	SF-078286 9-1-47 H.B.P.	1.791245
27	<u>T26N-R12W</u> : Sec. 4: NW/4	SF-078286-B 9-1-47 H.B.P.	2.308752
30	<u>T26N-R12W</u> : Sec. 5: NW/4	SF-078286-A 9-1-47 H.B.P.	1.569683
31	<u>T26N-R12W:</u> Sec. 5: SW/4	SF-081102-A 9-1-47 H.B.P.	0.625959
32	<u>T26N-R12W:</u> Sec. 8: N/2	SF-081100 9-1-47 H.B.P.	0.830293
34	<u>T26N-R12W</u> : Sec. 8: SE/4	SF-080008 9-1-47 H.B.P.	0.399059
35	<u>T26N-R12W</u> : Sec. 9: N/2	SF-078944-A 2-1-48 H.B.P.	2.424070
36	<u>T26N-R12W</u> : Sec. 9: S/2	SF-078944 2-1-48 H.B.P.	1,473749
37	<u>T26N-R12W:</u> Sec. 10: N/2 Sec. 15: S/2	SF-080384 5-1-51 H.B.P.	3.666228
43	<u>T26N-R12W</u> : Sec. 12: N E /4	SF-078918 2-1-48 H.B.P.	1.913564

74	<u>T26N-R11W</u> :		
	Sec. 8: W/2 SW/4	SF-078899	4.298366
	W/2 SE/4	7-1-47	
	Sec. 18: W/2 SE/4	H.B.P.	
	Sec. 20: W/2 NW/4		
	E/2 SW/4		
	W/2 NE/4		
	E/2 SE/4		
	Sec. 21: W/2 NW/4		
	E/2 SW/4		
	s/2 se/4		
75	<u>T26N-R11W</u> :		
	Sec. 8: N/2	SF-078899-A	5.296178
	E/2 SW/4	7-1-47	
	E/2 SE/4	H.B.P.	
	Sec. 18: E/2 SE/4		
	Sec. 20: E/2 NW/4		
	E/2 NE/4		
	W/2 SW/4		
	W/2 SE/4		
	Sec. 21: E/2 NW/4		
	W/2 SW/4		
76	T26N-R11W:		
	Sec. 17: All	SF-079679	6.847413
		12-1-47	
		H.B.P.	
~ 7			
77	$\frac{126N-R11W}{2}$	070007	6 500067
	Sec. 7: E/2 NW/4	SF-078897	6.580967
	E/2 NE/4	7-1-47	
	W/2 SW/4	H.B.P.	
	W/2 SE/4		
	Sec. 18: E/2 NE/4		
78	<u>T26N-R11W</u> :		
	Sec. 7: W/2 NE/4	SF-078897-A	4.520205
	Lots 1 and 2	7-1-47	
	E/2 SW/4	H.B.P.	
	E/2 SE/4		
	Sec. 18: W/2 NE/4		
79	<u>T26N-R11W</u> :		
	Sec. 6: W/2 SW/4	NM-03523	0.419215
		7-1-47	
		H.B.P.	
90	<u>T27N-R13W</u> :		
	Sec. 36: NE/4	SF-078391	1.615016
		6-1-49	
		H.B.P.	

Tract <u>Number</u>	Description		Serial No. and Date of Lease or Application	Percentage Participation
		INDIAN ALLOTTED LANDS		
38	<u>T26N-R12W</u> : Sec. 11: NE/4		14-20-603-294 5-11-54 H.B.P.	2.157640
39	<u>T26N-R12W</u> : Sec. 11: SE/4		14-20-603-295 5-11-54 H.B.P.	2.517019
40	<u>T26N-R12W</u> : Sec. 12: NW/4		14-20 - 603-296 5-11-54 H.B.P.	2.646002
41	<u>T26N-R12W</u> : Sec. 12: SW/4		14-20-603-297 5-11-54 H.B.P.	2.303519
42	<u>T26N-R12W</u> : Sec. 12: SE/4		14-20-603-298 5-11-54 H.B.P.	2.319216
44	<u>T26N-R12W</u> : Sec. 13: NE/4		14-20-603-299 5-11-54 H.B.P.	1.561061
45	<u>T26N-R12W</u> : Sec. 13: SE/4		14-20-603-300 5-11-54	1.067618
46	<u>T26N-R12W</u> : Sec. 13: NW/4		14-20-603-302 2-9-54 H.B.P.	1.543176
47	<u>T26N-R12W</u> : Sec. 13: SW/4		14-20-603-301 5-11-54	0.937516
48	<u>T26N-R12W</u> : Sec. 14: NE/4		14-20-603-303 5-11-54	0.892655
49	<u>T26N-R12W</u> : Sec. 14: SE/4		14-20-603-304 5-11-54 H.B.P.	0.963094
57	<u>T26N-R12W</u> : Sec. 24: NW/4		14-20-603-306 2-9-54 H.B.P.	0.970675
59	<u>T26N-R12W</u> : Sec. 24: NE/4		14-20-603-309 5-11-54	0.714041

Tract <u>Number</u>	Description	Serial No. and Date of Lease <u>or Application</u>	Percentage <u>Participation</u>
		STATE OF NEW MEXICO LANDS	
86	<u>T26N-R11W</u> : Sec. 16: N/2 NW/4 SW/4 NW/4	E-9895 3-20-56 H.B.P.	1.231380
87	<u>T26N-R11W</u> : Sec. 16: SE/4 NW/4	B-11240 5-16-44	0.374629
88	<u>T26N-R11W</u> : Sec. 16: SW/4	E-9989 4-17-56	1.388192

~

.....