NEW POOLS

a)

It is recommended that a new <u>oil</u> pool be created and designated as the 3 WEST ALLISON-PENNSYLVANIAN Pool.

م میں ہے۔ محمد میں ہے اور ہے۔ ا

Vertical limits to be the <u>Bough "C"</u>formation and the horizontal

Discovery well was Olen F. Featherstone-Stone Federal No. 1 located in Unit C Section 3 Township 8 Range 36 and was completed on perforations is at 9793 feet.

b) It is recommended that a new oil pool be created and designated as the CE GOODWIN-DRINKARD Pool.

Vertical limits to be the Drinkard formation and the horizontal limits should be the should be as shown in paragraph (b) Exhibit 1

Discovery well was CONTINENTAL OIL COMPANY-Goodwin 30 No. 1 located in Unit ^E Section 30 Township 18 Range 37 and was completed on perforations is at 7347 feet.

c) It is recommended that a new oil pool be created and designated as the MONUMENT DRAW-DEVONIAN Pool.

Vertical limits to be the Devonian formation and the horizontal limits #\$#\$#\$#\$#\$#\$#\$#\$#\$#\$#\$ shown in paragraph (c) Exhibit 1

Discovery well was Williamson Petroleum Co.-Wahlenmaier Federal No. 1 located in Unit ^P Section 17 Township 23 Range 38 and was completed on perforations is at 8226 feet.

CASE 2585: (a) CREATION OF AN OIL POOL

County ROOSEVELT POOL WEST ALLISON-PENNSYLVANIAN

WNSHIP	8		South,	RANGE	36	East ,		NEW .	MEXICO	PRINC	PAL MER	IDI
					_							
				2	-	-	3					,
												1
					NT PRODUCTION OF COMPACT		and a state of the second s					-
			-						-			-
							-10-	-	11		12-	-
	-	×.	-							-		_
		-	The second se									-
	12	1 · ·								1		-
18	1	-	17		10							
			14				-18			1	13	
										1	2.1	
		CA. SARAHAR MIT	a name a standard a sugar a		CONTRACTOR OF THE OWNER OF		N.NETHING ALL INCLUDING AN					1
19			-30				88		23		24	-
												-
					STREET, STREET, ST.		1.8.4.101 TO 2.000 MILLION					
							3					
	1				-28		-27-		20		25	-
		1									8	
							ALT IN A REAL PARTY OF THE PARTY OF THE REAL PAR					
					1							
- 81			- 92		-33		34		38		38	
							New York		1.			


PURPOSE: One (1) completed oil well capable of producing. Discovery well: OLEN F. FEATHERSTONE-Stone Federal No. 1 in Unit C of Section 31-8-36. Completed in Bough "C" January 9, 1962. Top of perforations 9793'

Proposed pool boundary colored in green: SECTION 31: NW/4

CASE 2585: (b) CREATION OF AN OIL POOL

County LEA

Pool GOODWIN-DRINKARD



PURPOSE: One (1) completed oil well capable of producing.

Discovery well-CONTINENTAL OIL CO.-Goodwin 30 No. 1 in Unit E of Section 30-18-37. Completed in Drinkard February 25, 1962. Top of perforations 7347'

Proposed pool boundary colored in green. SECTION 30: NW/4

CASE 25'85: (c) CREATION OF AN OIL POOL

County LEA

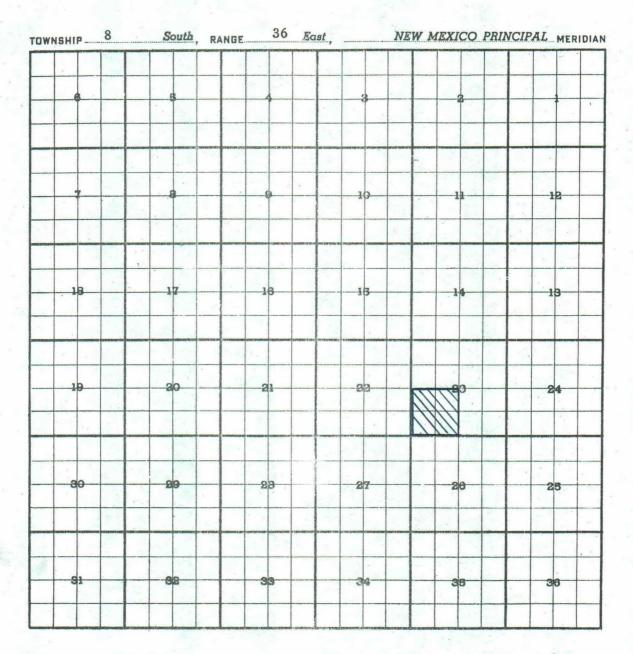
Pool MONUMENT DRAW-DEVONIAN

WNSHIP	23			So	uth,	RANG	E J	1	Kast			NE	W M	EXIC	20	PRII	VCIP.	AL	MER	IDIA
		-					-					-								
-	-							-		_	3			2						
	_	_		-						_			-					-		
				-			Contraction in the local state	Constraints		D. THE CO. OF THE R.	REAL PL STORE SHARE		- argunding of		Conturned on the					
													-					1		
-					1						10						-	1	2	
															1		1.4		-	
	1				-						-								- a - 1	
				Cart Children	anifataton) a		IN COLUMN OF TAXABLE PARTY.	- 3497 46.435		CITE POLY MILLER						-			1	
- 15		-		-1				3			15			-14				1	3	
			-															-		-
		+		A VOICEMUL IN				CONTRACTOR OF	Compare Point Contract	12817.) %148	the and on any line	-			er behat an under	-				
		+						-				10			-					
		-			9		2	1			83			-2	3			-2	4	
	-	+					-			-	-								1	
	Construction of the	+	NOTIFIC TO A	ID BURGHUND			KERTON ANYCARDONN AN	N HER PLUE		NAT SCON	n men bacadantara		minum		u Canada			N IN GROUP T		
		-+	-	-			-			-										
- 30	-	+		- 2	9		2	8			27			-20				-2	5	
		-	1 ⁻		-											-		-		-
	-						TWA PERSONAL PARTY	CONSIGNCED IN		5 16K GL 79 3	ester/019920464				-		-	-		-
	-	-								_										
- 31		-	-		8		- 3	3			34			3	3			3	8	
		-	-							-				-						
			-																	

PURPOSE: One (1) completed oil well capable of producing. Discovery well-WILLIAMSON PETROLEUM CO.-Wahlenmaier Federal No. 1 in Unit P of Section 17-23-38. Completed in Devonian February 19, 1962. Top of perforations 8226'

Proposed pool boundary colored in green. SECTION 17: SE/4

County_____ ROOSEVELT POOL_EAST PRAIRIE-PENNSYLVANIAN



PURPOSE: Abolishing pool because acreage is contiguous and it produces from the same reservoir as South Prairie-Pennsylvanian Pool.

Abolishment colored in blue. SECTION 23: SW/4

CASE 2585: (e) EXTENSION OF AN EXISTING OIL POOL (CONTINUED ON NEXT PAGE)

County LEA

Pool NORTH ANDERSON RANCH-WOLFCAMP

WNSHIP	15	South,	RANGE	32	East ,		NEW MEX	ICO PR	INCIPA	L MERIDI
		- 53		-		3		2		
THE R. S. STREET, STRE				A DESCRIPTION OF THE PARTY OF T	CENTRE CORTA	and the set of the set of the second s	* 1200 C TO 10			
7		.8				-10		11		12
_								-		
					-					
	1									
- 18		17		-18		-13		14		19
	-									
				-						
19		20		-21		- 23		20		24
19										
	-							18		
	10									20 C
- 30		29		1		27		88	T	25
				or or with a construction	a the Allocate Statement and					
									1+	
31		82		-33		34		38		36
									+	

PURPOSE: Two (2) completed oil wells capable of producing. AZTEC OIL & GAS COMPANY-State "AW" No. 1 in Unit K of Section 28-15-32. Completed in Wolfcamp April 5, 1962. Top of Perforations 9915fed

Pool boundary colored in red. Proposed extensions colored in green: SECTION 28: N/2 SW/4 CASE 2585: (e) EXTENSION OF AN EXISTING OIL POOL (CONTINUED)

County LEA

Pool NORTH ANDERSON RANCH-WOLFCAMP

	16				29				4	3	2	1	4	3	2	1
TOWNSHIP	10		South,	RANGE		Mast,		NE	W SM	EXI	cq	PIJI	ÇIP	AL	MERI	DIAN
														199		
						1										
		1			1	1 1 1 1 1 1 1 1 1 1 1 1 1 1 1 1 1 1 1					8	2				× .
	1	-											-			
					THORPANISHC MILLING		1/198 IR 451 14 1A 37 IRAN 10-180	NERVE OF NUMBER OF ST	Comment and the	Voli mengeti sor		-				
	15	-														
- 7	_		.8				-10-			-1	1			-1	2	-
			-					-							3.1	
											202				1	
	-										1			4		
			17		-13					-1	4			-1	3	
	-													-		
-							where the second se	AND						-	Color Reserves to	-
	_	-														
19			-20		-21		- 88			-2	3		5	-2	4	
										-						
															19 1	
	CORPORE ALL CALLOND				ACTUAL MARKET IN CONTRACTOR OF THE	- PINNER - PORPHETER	an a		COLUMN LOW CO							
	-								-					195	7	
	-		29		-28		-27			-2	8			-2	5	
		1														
		-					ur yan suna sterior enigenaan aan	-			-					-
											-					
			00						-	5						
31			-92		33		34		-	3	8			3	3	
																-
	and betty more than	Sur Lease and	NO. TOWNSON OF THE OWNER OF	- water and a state of the	NAME AND ADDRESS OF TAXABLE	IN LINE PROPERTY AND A DESCRIPTION OF A	המאות איז	TREASON RAIL HOLD	NAL BOOM		and the second second		COLUMN VIEW		of Designation of the local diversion	

PORPOSE: As stated on Page 1 of this exhibit.

Gulf Oil Corporation-Lea State "R" NCT-A No. 2 in Unit D of Section 1-16-32 Completed in Wolfcamp April 25, 1962. Top of perforations 9802'

Pool boundary colored in red. Proposed extension colored in green. SECTION 1: Lots 4 & 5 CASE 2585: (f) EXTENSION OF AN EXISTING OIL POOL (CONTINUED ON NEXT PAGE)

County_

ROOSEVELT

POOI ALLISON-PENNSYLVANIAN

					2				3
					2				•
				-					3
8				-	11				
		n oli manu di marratiro		-	11.				
8			10		10				-
			-10-		1 10	-			
ne acorostoniciones la acoradora acorado								12	
							1		
	179893079 929937297979999 + 588879929855 - 1	THE REAL PROPERTY AND A REAL PROPERTY AND	SAFTRANDO AN AND ADDRESS						-
	-						-		
17			-13		14			19	_
							-		
		unanan Faur - In Oran Barra	*********						
				-					
	21		- 23-		-23		- 1	4	
		LONING STREET, SOUTH LAD	CAN BE TREED LIGHTER		a standarda ar desidar				
29			27		-20			5	-
		Consummant of Camput Address	a range die state die	INTER CONSTRUCTION					-
			-				-		
- 82	- 33		34		33			6	
					-				-
	29	20 21	20 21	20 21 33	20 21 22	20 21 23 20 21 23 20 23 29 23 29 23	20 21 23 23 29 23 27 26	20 21 23 23 2 28 23 27 20 2	

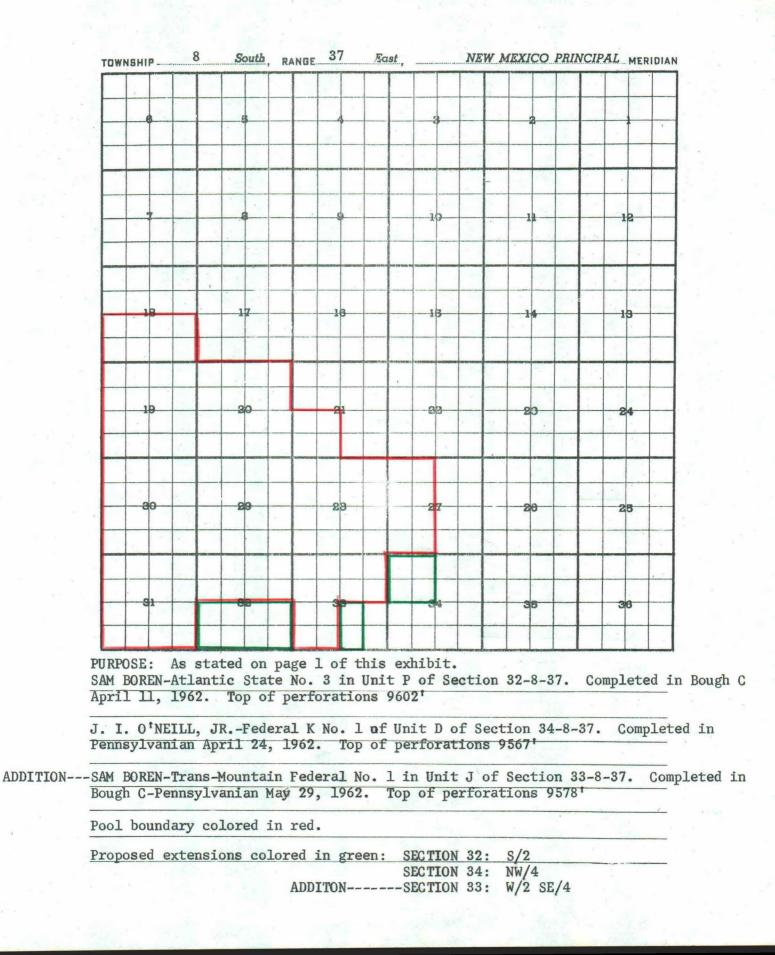
PURPOSE: To take in acreage overlooked in center of pool, and three (3) completed oil wells capable of producing.

Pool boundary colored in red.

Proposed extension colored in green: SECTION 36: E/2 NW/4

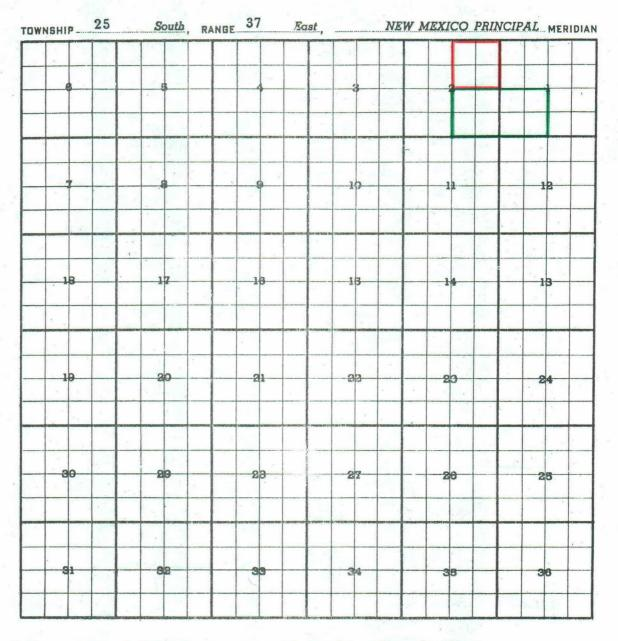
CASE 2585: (f) EXTENSION OF AN EXISTING OIL POOL (CONTINUED)

County	ROOSEVELT	Pool	ALLISON-PENNSYLVANIAN



CASE 2585: (g) EXTENSION OF AN EXISTING OIL POOL (CONTINUED ON NEXT PAGE)

County LEA Pool NORTH JUSTIS-DEVONIAN

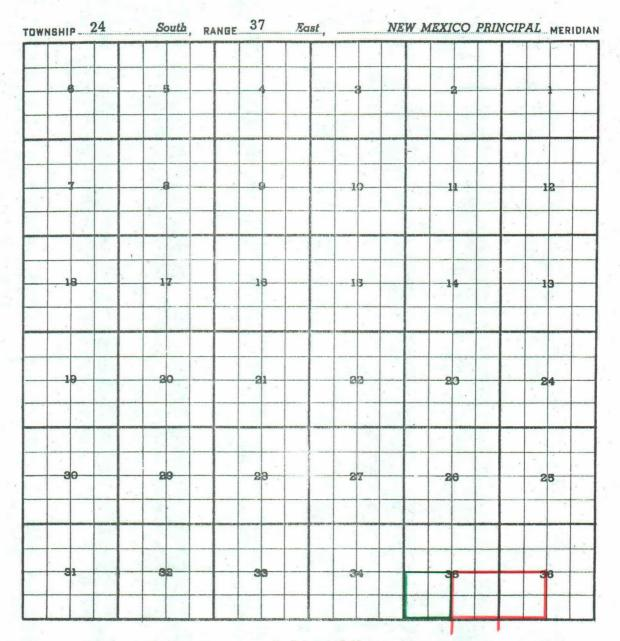


PURPOSE: Two (2) completed oil well capable of producing CITIES SERVICE PETROLEUM CO.-Hodges B No. 5 in Unit K of Section 1-25-37 Completed in Devonian April 19, 1962. Top of perforations 7186'

Pool boundary colored in red. Proposed extension colored in green. SECTION 1: SW/4 SECTION 2: SE/4 CASE 2585: (g) EXTENSION OF AN EXISTING OIL POOL (CONTINUED)

County LEA

POOINORTH JUSTIS-DEVONIAN



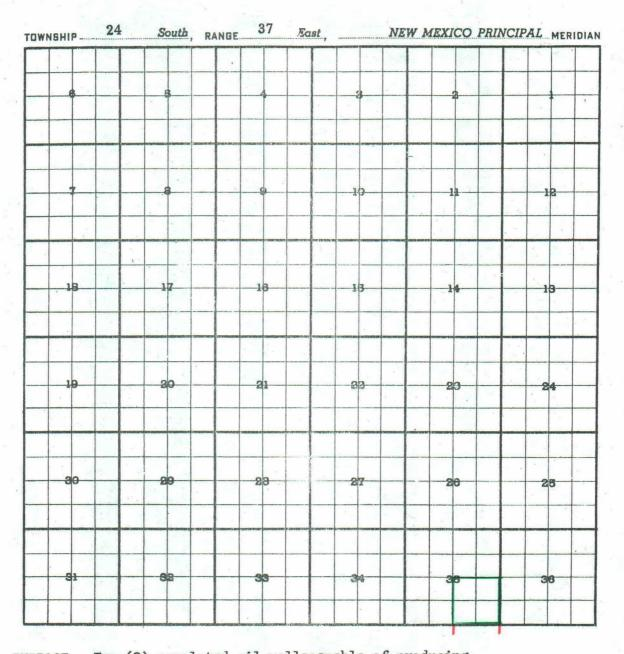
PURPOSE: As stated on page one of this exhibit.

ADDITION----TEXACO, INC.-G. L. Erwin (a) No. 1 in Unit N of Section 35-24-37. Completed April 6, 1962. Top of perforations 7066'. Completed in Devonian.

> Pool boundary colored in red. Proposed extension colored in green. ADDITION----SECTION 35: SW/4

CASE 2585; (h) EXTENSION OF AN EXISTING OIL POOL

County LEA Pool NORTH JUSTIS-FUSSELMAN

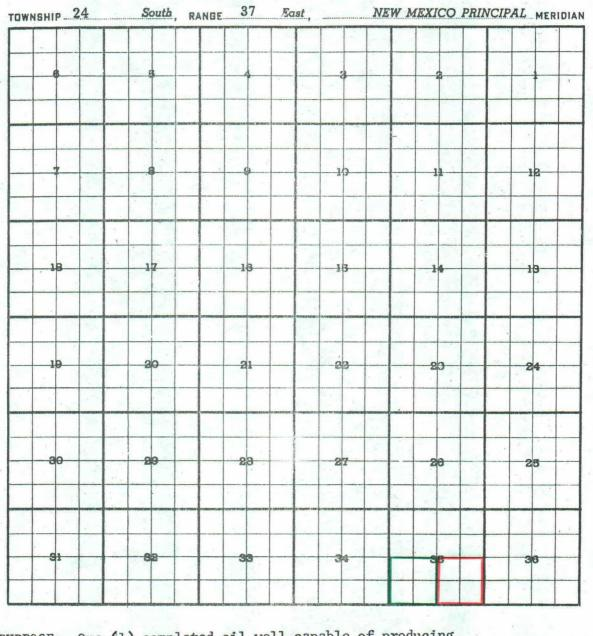


PURPOSE: **Cwe** (2) completed oil wellscapable of producing. <u>TEXACO, INC.-G. L. Erwin</u> "b" NCT-2 No. 3 in Unit I of Section 35-24-37. Completed in Fusselman April 21, 1962. Top of perforations 6961' <u>TEXACO, INC.-G. L. Erwin</u> "b" NCT-2 No. 4 in Unit 0 of Section 35-24-37. <u>Completed in Fusselman April 30, 1962</u>. Top of perforations 7137' <u>Pool boundary colored in red</u>.

Proposed extensions colored in green. SECTION 35: SE/4

County LEA

Pool NORTH JUSTIS-TUBB/DRINKARD

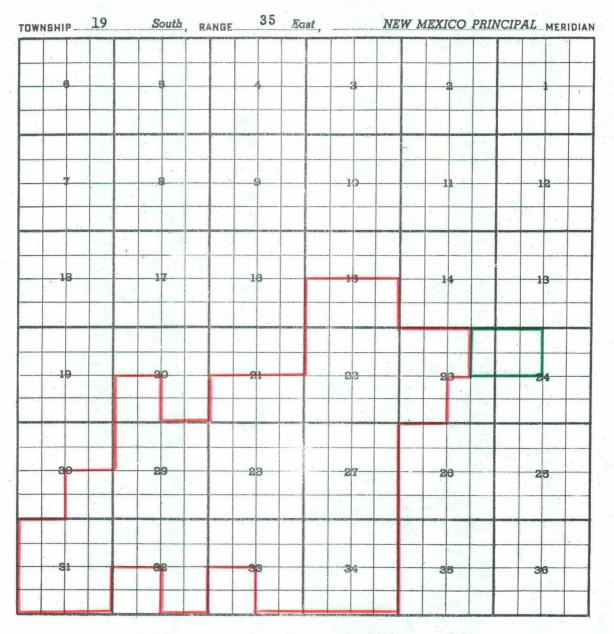


PURPOSE: One (1) completed oil well capable of producing. TEXACO, INC.-G. L. Erwin (a) No. 1 in Unit N of Section 35-24-37. Completed in Drinkard April 6, 1962. Top of perforations 6027'

Pool boundary colored in red. Proposed extension colored in green. SECTION 35: SW/4 CASE 2585: (j) EXTENSION OF AN EXISTING OIL POOL (CONTINUED ON NEXT PAGE)

County LEA

Pool PEARL-QUEEN



PURPOSE: Two (2) completed oil wells capable of producing.

EARL G. COLTON-Texaco Hamon A No. 1 in Unit E of Section 24-19-35. Completed in Queen April 23, 1962. Top of perforations 5024'

Pool boundary colored in red. Proposed extension colored in green. SECTION 23: E/2 NE/4 SECTION 24: NW/4 CASE 2585: (j) EXTENSION OF AN EXISTING OIL POOL (CONTINUED)

County LEA

POOL PEARL-QUEEN

OWNSHIP	20	South,	RANGE 35	East,		NEW MEXIC	O PRINCIPA	AL MERIDI
								R - 1
			and a set of the set o	IC DESIGNATION OF THE ADDRESS	t est as the an international			
					2 .			
		.8			-10	11		-12
				· .				
		and constant and configuration is	1999 - 1999 - 1997 - 1997 - 1997 - 1997 - 1997 - 1997 - 1997 - 1997 - 1997 - 1997 - 1997 - 1997 - 1997 - 1997 -	and a second discount of the state of the second				
	i i i i i i i i i i i i i i i i i i i	17			-16	14		13
				an a	NIN MARY IN CAMPAGE			
19		-20			-83			24
							1 1 1	
			THE PERSON NEW YORK AND A DESCRIPTION OF A		99 TELEVISION OF T			
							-	a.'
- 30		29			27			25
			nd an	B) + (BAANDERSAME) B) (BABNER) + BA - OLO		110000 00000 000 000 000 000 000 000 00		
31		82	- 33		34	38		36

PURPOSE: As stated on Page 1 of this exhibit.

JOHN H. TRIGG-Federal "PQ" No. 2-4 in Unit G of Section 4-20-35. Completed in Queen January 3, 1962. Top of perforations 4878'

Pool boundary colored in ged.

Proposed extension colored in green. SECTION 4: W/2 NE/4

CASE 2585: (k) EXTENSION OF AN EXISTING OIL POOL

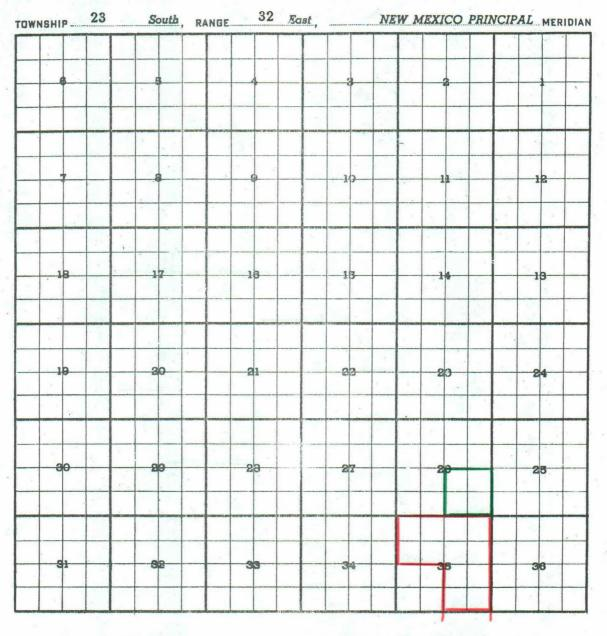
County_ ROOSEVELT Pool SOUTH PRAIRIE-PENNSYLVANIAN

WNSHIP_	8 5.	South,	RANGE 3636	East ,	NEW	MEXICO PH	INCIPAL	MERIDIA	N
							1 1 2		1.1.1
		-			2		1 1 1 1 1 1 1 1 1 1 1 1 1 1 1 1 1 1 1		
	1 1						1.1.1	ľ ľ	
								1.1	1
				-					
									1
	1 -2.				10	11			1
						and a star of the	-		1
0									1
18		17	16		18	14		3	1
									1
19		30	21		89		2	4	
							1		
- 30		29	23		27		2	5	
									-
					+-+		+		1 B
									e e el 1
31		- 98	- 33		34	38	3	8	1 J
+									
reage	from a	bolishe	npleted oil ed East Prai	rie-Penn	sylvaniar	n Pool.			
HELL O	IL COMP	ANY-Bat	e Federal N	o.lin	Unit B of	f Section	22-8-30	6. Con	npleted
			1 18, 1962.						
SDEN	PETROLE	UM CORE	PFederal "	J" No. 2	in Unit	D of Sect	tion 23	=8-36.	Comple
n Penn	sylvani	an Apri	1 26, 1962.	Topo	f perfora	ations 968	36*		
ool bo	undary	colored	l in red.			1.1.1.4			
				the second s					

CASE 2585: (1) EXTENSION OF AN EXISTING OIL POOL

County LEA

POOL TRISTE DRAW-DELAWARE



PURPOSE: Two (2) completed oil wells capable of producing. JOHN H. TRIGG-Federal "WL" No. 3-26 in Unit P of Section 26-23-32. Completed in Delaware April 9, 1962. Top of perforations 5071' JOHN H. TRIGG-Federal "WL" No. 4-26 in Unit 0 of Section 26-23-32. Completed in Delaware April 16, 1962. Top of perforations 5047' Pool boundary colored in red.

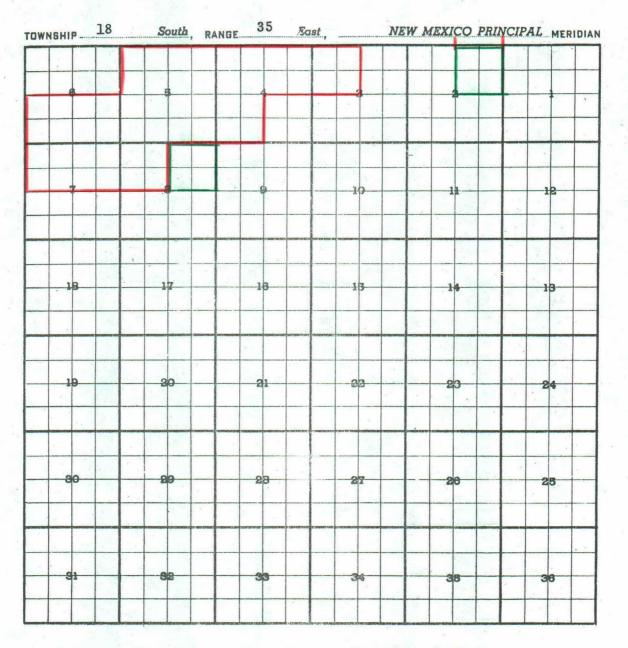
Proposed extension colored in green. SECTION 26: SE/4

CASE 2585: (m) EXTENSION OF AN EXISTING OIL POOL

County

LEA

POOL VACUUM-ABO



PURPOSE: Two (2) completed oil wells capable of producing.

AZTEC OIL & GAS COMPANY-Quebedeaux No. 1 in Unit A of Section 2-18-35. Completed January 20, 1962 in Abo. Top of perforations 8780'

ADDITION----SKELLY OIL COMPANY-Hobbs "N" No. 3 in Unit B of Section 8-18-35. Completed in Abo May 4, 1962. Top of perforations 8914'

Pool boundary colored in red.

Proposed extensions colored in green. SECTION 2: NE/4 ADDITION-----SECTION 8: NE/4