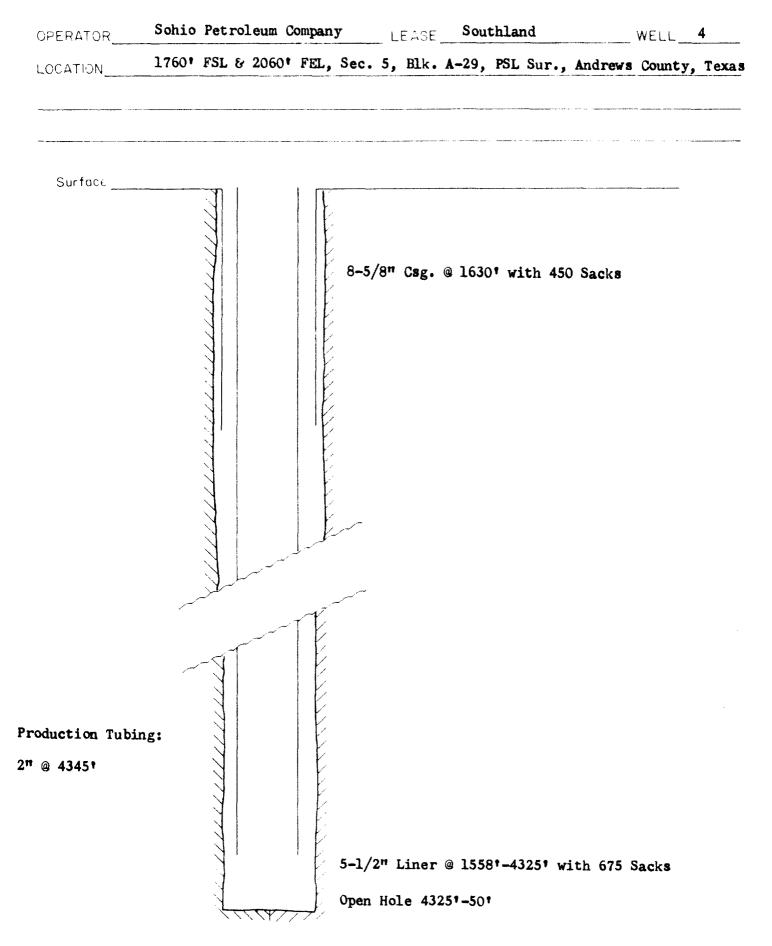
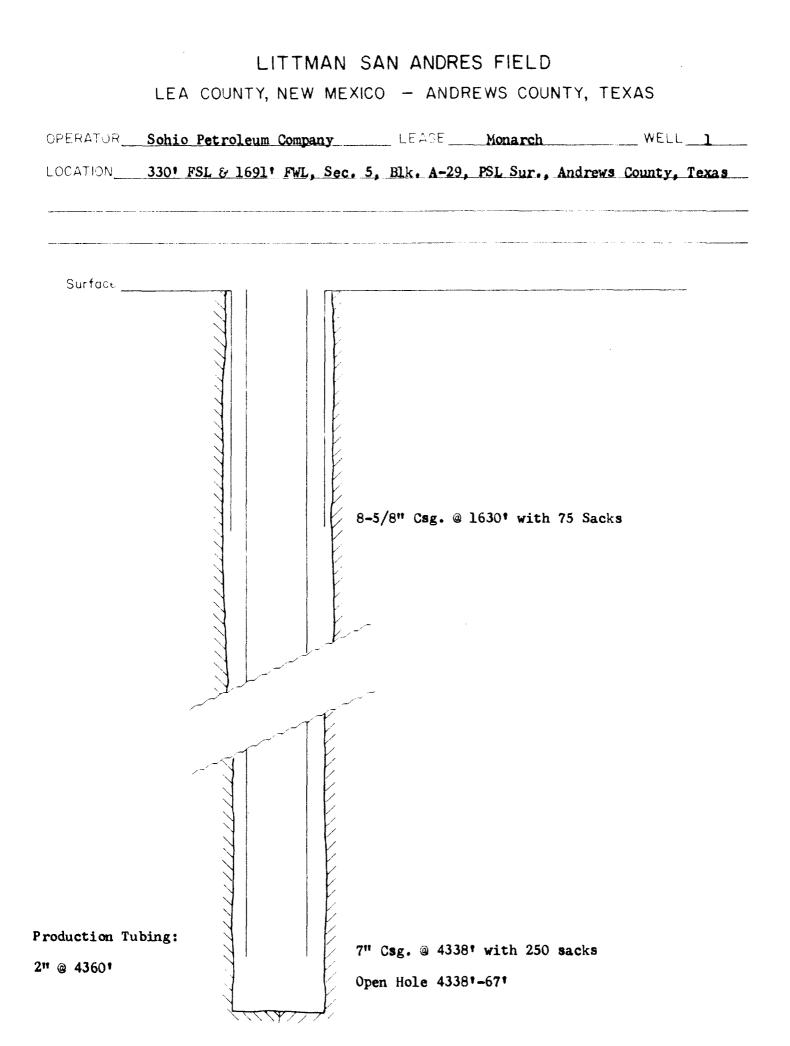


Open Hole 4338 -60\*

LEA COUNTY, NEW MEXICO - ANDREWS COUNTY, TEXAS





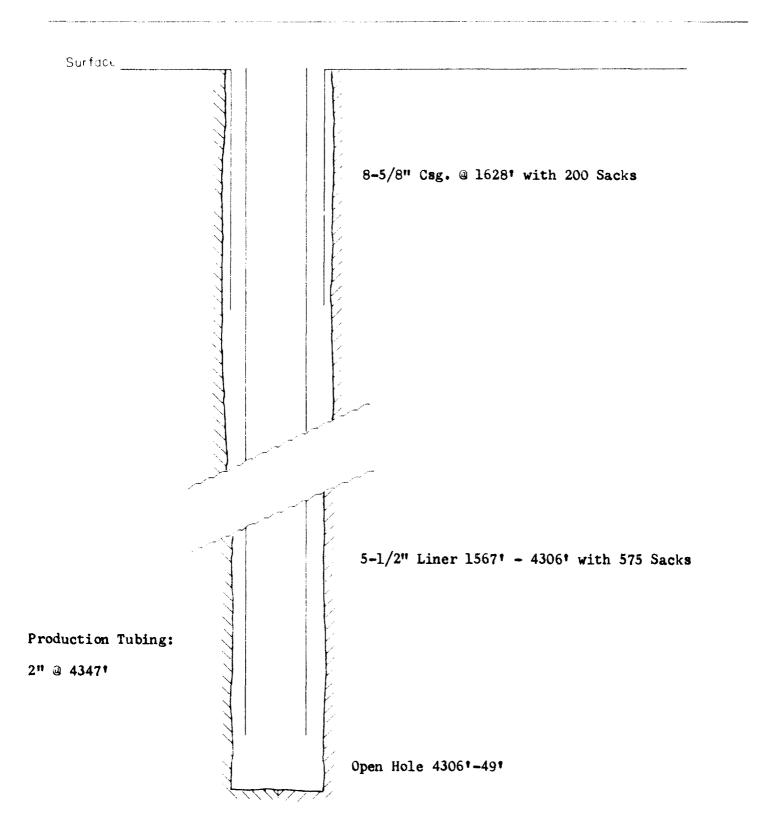
## LITTMAN SAN ANDRES FIELD LEA COUNTY, NEW MEXICO - ANDREWS COUNTY, TEXAS OPERATOR Sohio Petroleum Company LEASE Littman WELL 2 LOCATION 2173' FSL & 2027' FEL, Sec. 6, Blk. A-29, PSL Sur., Andrews County, Texas Surface 8-5/8" Csg. @ 1636' with 450 Sacks Production Tubing: 2" @ 43581 5-1/2" Csg. @ 4321' with 150 Sacks

Open Hole 4321\*-58\*

#### LEA COUNTY, NEW MEXICO - ANDREWS COUNTY, TEXAS

 OPERATOR
 Sohio Petroleum Company
 LEACE
 Littman
 WELL
 3

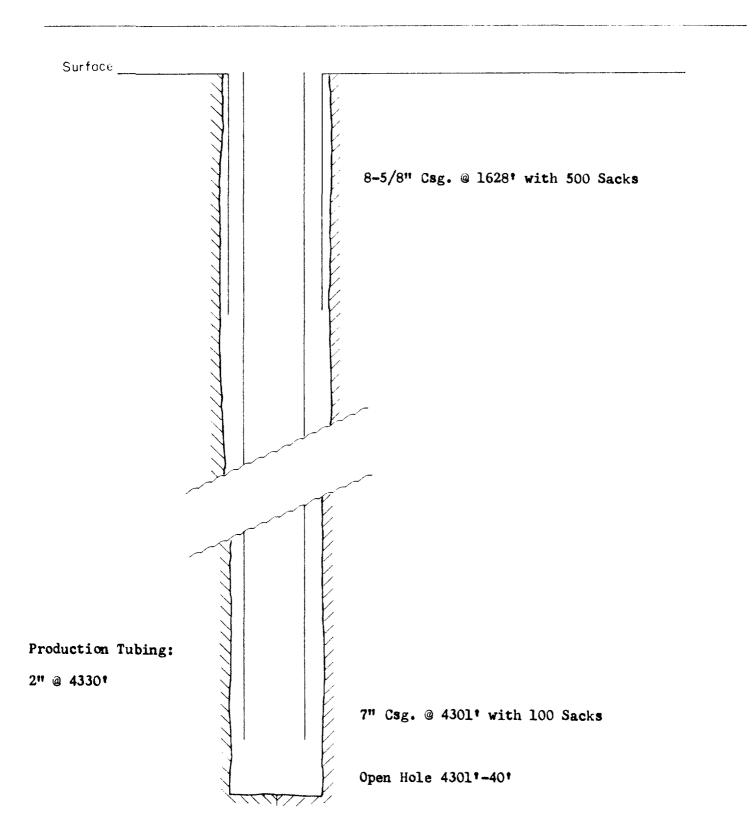
 LOCATION
 811' FEL & 880' FSL, Sec. 6, Blk. A-29, PSL Sur., Andrews County, Texas

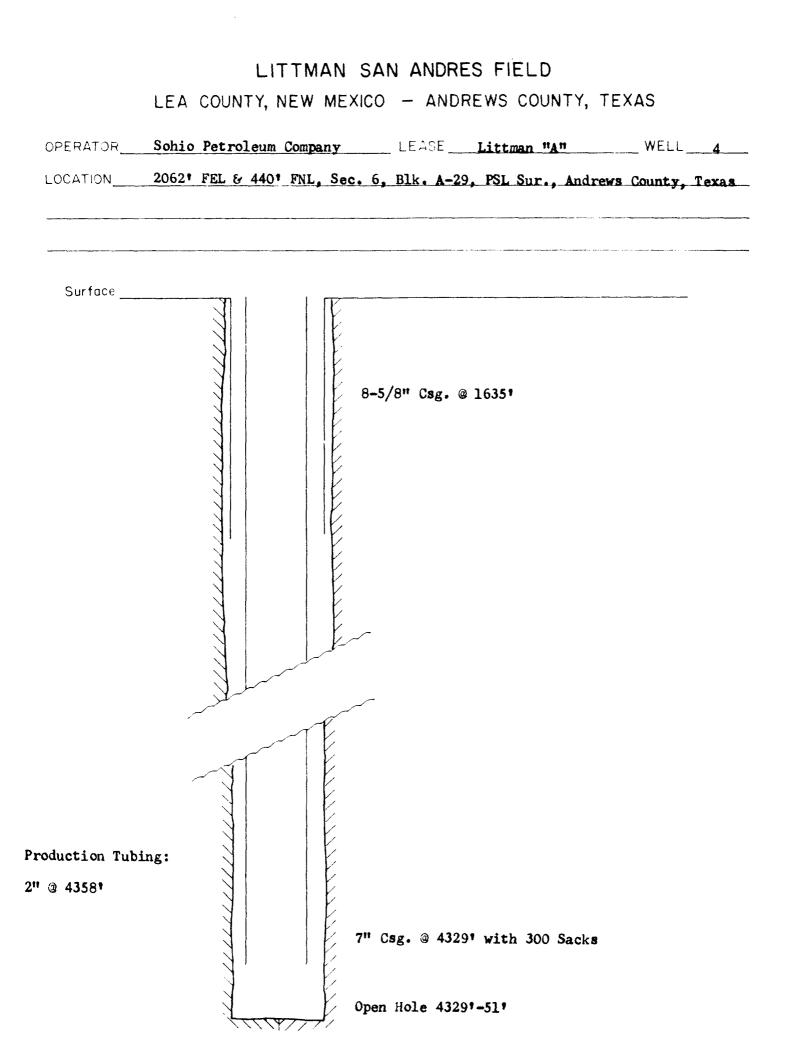


# LITTMAN SAN ANDRES FIELD LEA COUNTY, NEW MEXICO - ANDREWS COUNTY, TEXAS OPERATOR Sohio Petroleum Company LEASE Littman WELL 6 LOCATION 440' FWL & 2200' FSL, Sec. 6, Blk. A-29, PSL Sur., Andrews County, Texas Surface \_\_\_\_ 8-5/8" Csg. @ 1625' with 500 sacks Production Tubing: 2" @ 43501 5-1/2" Csg. @ 4323' with 100 sacks

Open Hole 43231-531

## LITTMAN SAN ANDRES FIELD LEA COUNTY, NEW MEXICO - ANDREWS COUNTY, TEXAS OPERATOR <u>Sohio Petroleum Company</u> LEASE <u>Littman "A"</u> WELL <u>1</u> LOCATION <u>467' FNL & 467' FWL, SE/4 NE/4 of Sec. 6, Blk. A-29, PSL Sur., Andrews County, Texas</u>





# LITTMAN SAN ANDRES FIELD LEA COUNTY, NEW MEXICO - ANDREWS COUNTY, TEXAS OPERATOR Sohio Petroleum Company LEASE Littman "A" WELL 5 LOCATION 1760' FNL & 1691' FWL, Sec. 6, Blk. A-29, PSL Sur., Andrews County, Texas Surface 8-5/8" Csg. @ 1622! Production Tubing: 2" @ 43531 7" Csg. @ 4323' with 125 Sacks

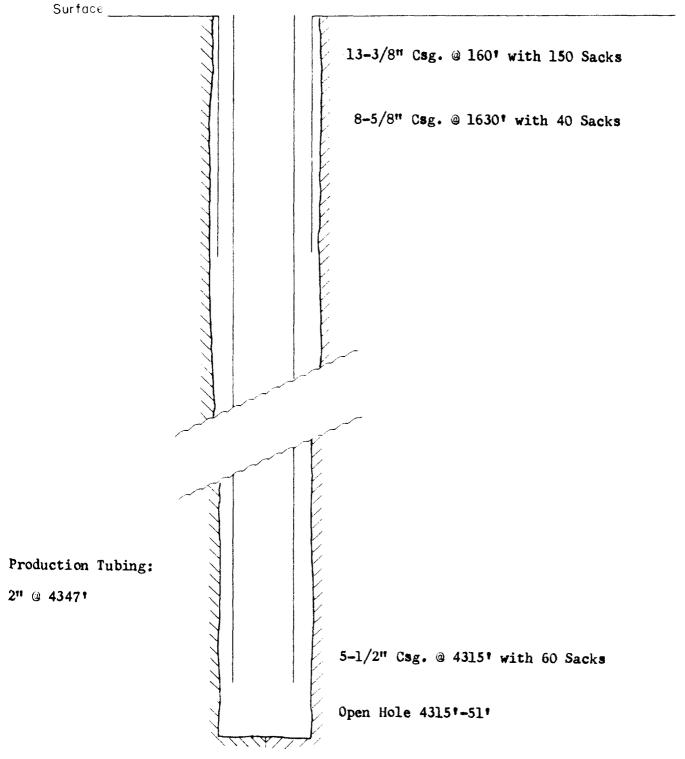
Open Hole 4323\*-56\*

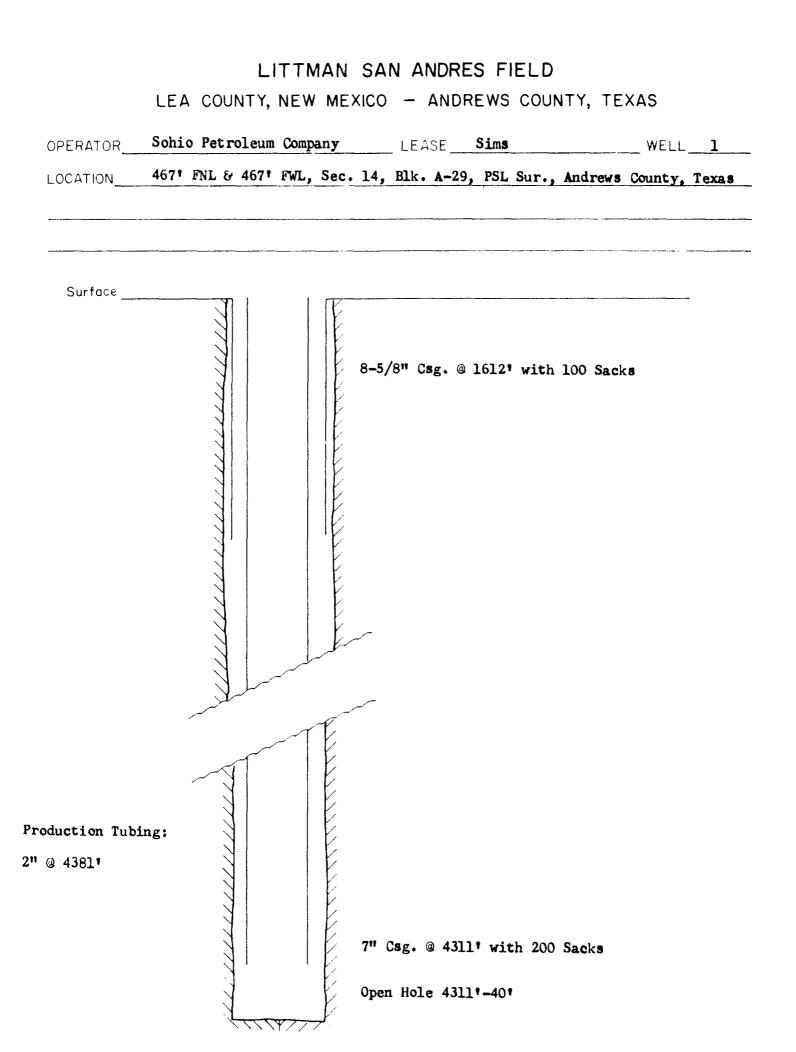
LEA COUNTY, NEW MEXICO - ANDREWS COUNTY, TEXAS

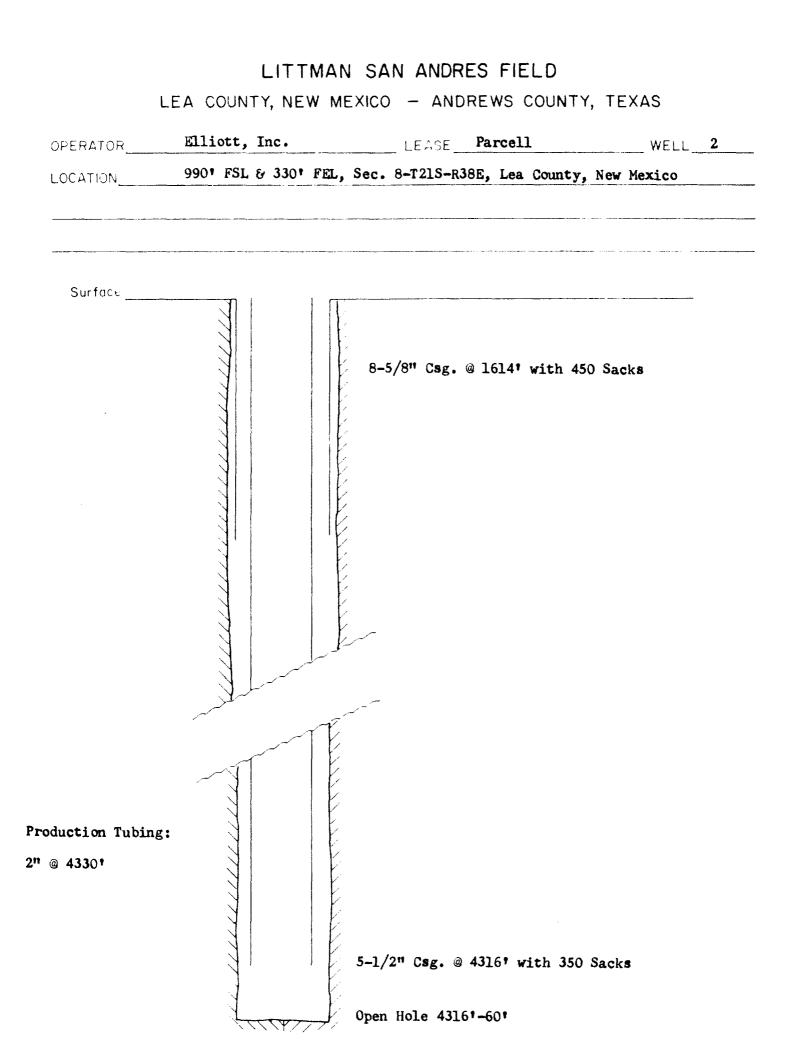
 OPERATOR
 Sohio Petroleum Company
 LEASE
 Littman "B"
 WELL 1

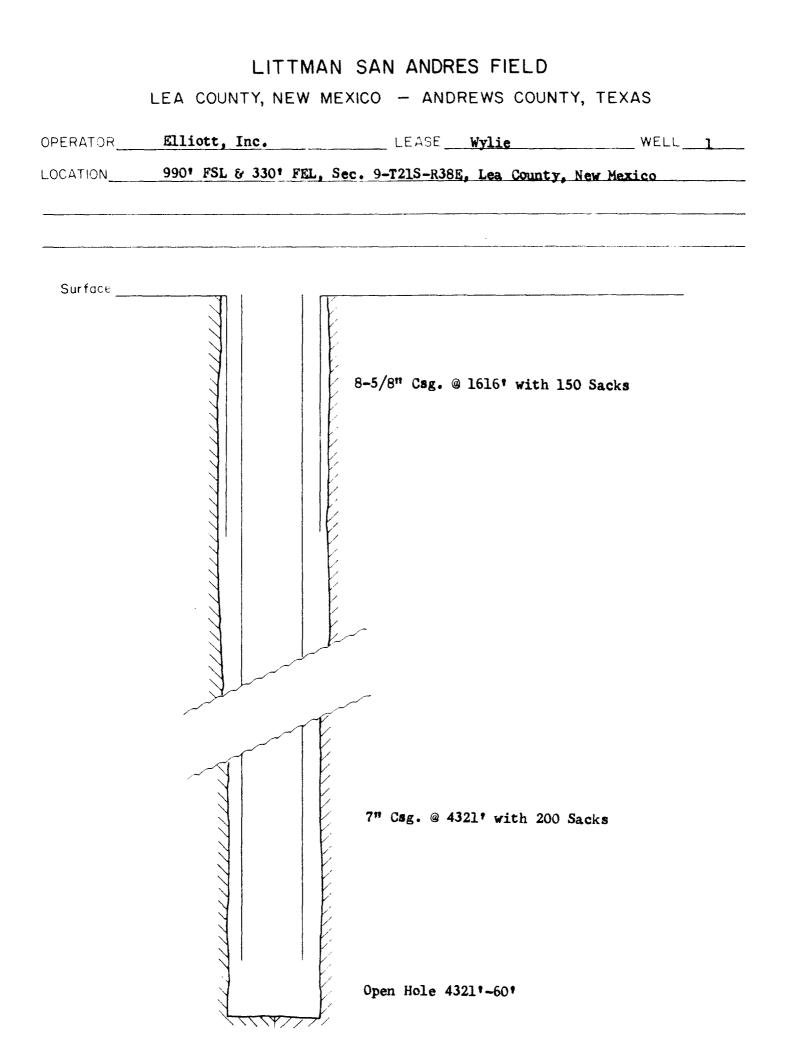
 LOCATION
 467' FNL & 467' FWL of S/2 Sec. 7, Blk. A-29, PSL Sur., Andrews County,

 Texas









## LITTMAN SAN ANDRES FIELD LEA COUNTY, NEW MEXICO - ANDREWS COUNTY, TEXAS OPERATOR Elliott, Inc. LEASE Wylie WELL 3 LOCATION 1650' FSL & 1650' FEL, Sec. 9-T21S-R38E, Lea County, New Mexico Surface 8-5/8" Csg. @ 1625' with 600 Sacks 5-1/2" Csg. @ 4327' with 350 Sacks Production Tubing: 2" @ 43371 Open Hole 4327\*-59\*

LEA COUNTY, NEW MEXICO - ANDREWS COUNTY, TEXAS

 OPERATOR
 Sohio Petroleum Company
 LEASE
 NuMex
 WELL
 2

 LOCATION
 1650' FEL, 330' FNL, Sec. 16-T21S-R38E, Lea County, New Mexico
 Mexico

