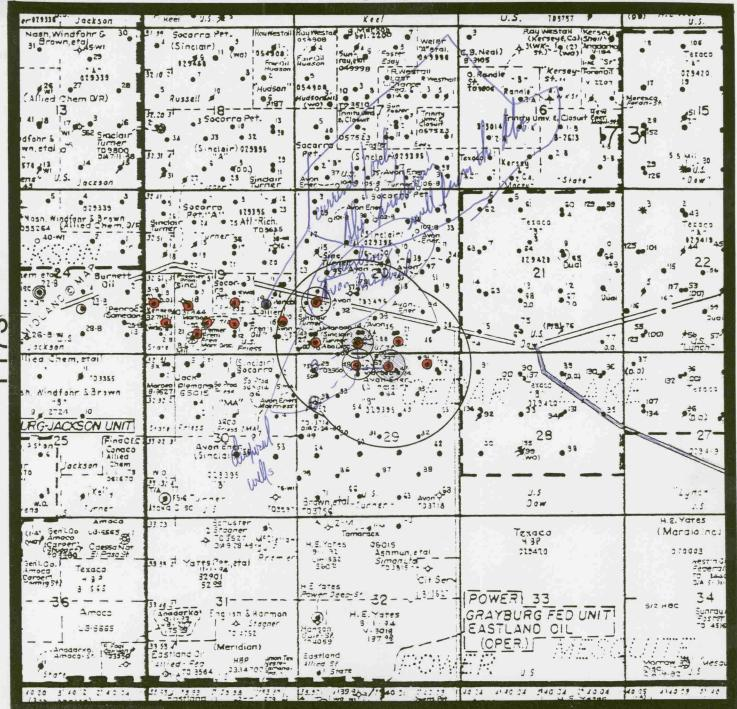
**R31E** 



## Cedar Lake Abo Pool Land Map

Area of Review within 1/2 mile radius circle

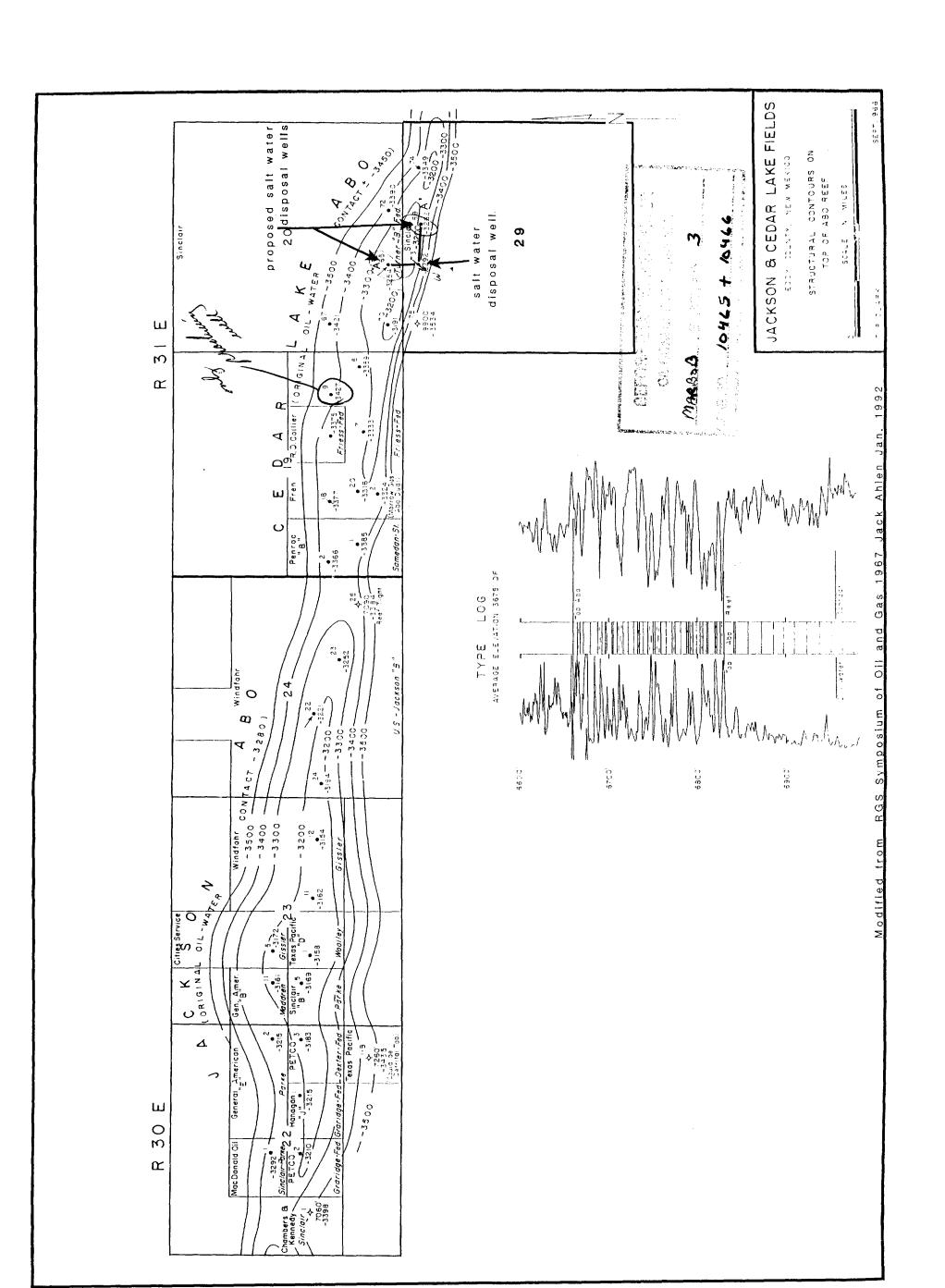
Oisposal wells

Abo abandoned producers

BEFORE EXAMINER STOGNER
OIL CONSERVATION DIVISION

MARBAB EXHIBIT NO. 2

CASE NO. 10465 + 10466



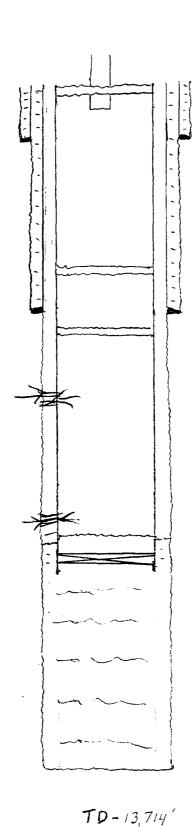
# Tabulation of Wells Within Area of Review Which Penetrated Disposal Zone

16465 + 104ch	MARGOS	E-29-17S-31E, 58 Turner B	D-29-17S-31E, 75 Turner B	C-29-17S-31E, 73 Turner B	B-29-17S-31E, 69 Turner B	A-29-17S-31E, 74 Turner B	0-20-17S-31E, 72 Turner B	N-20-17S-31E, 65 Turner B	M-20-17S-31E, 70 Turner B	L-20-17S-31E, 67 Turner B	P-19-17S-31E, 16 Friess	Location, Name
t buck	4	13 <sub>5</sub> <sup>3</sup> /8 @ 230/300 9-5/8-@-3825/2805 5½ @ 9900/150	8 <sup>5</sup> /8 @ 1600	8 <sup>5</sup> /8 @ 1600 w/800 4½csg @ 7145/1100	$13_5^{3}/8 @ 312/400  8^{5}/8 @ 1600/800  4\frac{1}{2}csg @ 7230 w/1100$	$8^{-5}/8$ @ 1600/700 $4\frac{1}{2}$ @ 7250/1300	$8^{-5}/8$ @ 1600 w/700 $4\frac{1}{2}$ @ 7233/1300	$\frac{13}{8}$ % @ 477/525 8 /8 @ 3726/3300 $4\frac{1}{2}$ cg @ 7497 w/1000	$8^{-5}/8 @ 1600/400$ $4\frac{1}{2} @ 7200/1300$	$13_5^{3/8}$ @ 470/100 8 $^{9/8}$ @ 3800/900 4 $^{1/2}$ L @ 7221/910	8 <sup>5</sup> /8 @ 1515 w/250 5½ @ 7067 w/900	Construction
		7/27/59 2/24/60	11/6/60 1/23/61	9/22/60 10/26/60	7/29/60 9/12/60	10/27/60 12/4/60	9/21/60 11/17/60	3/25/60 5/19/60	8/12/60 9/9/60	5/26/60 7/25/60	8/25/61 9/16/61	Spud/Comp Date
		Dry hole	Dry hole	Disposal well 7185	Temp abd, oil 7230	Oil, P&A	PB,Gybg Oil	Temp abd, Oil 7497	Oil, P&A	OWWO,PB, Gybg 7223 Oil, W.I.	Oil, T.A.	Well Type
		13,714	9900	7185	7230	7250	7233	7497	7200	7223	7067	Depth
		Temp abd	P&A	IPF 312 BOPD	IPF 364 BOPD	IPF 93 BO + 221 BWPD	IPP 48 BO + 144 BWPD	IPF 288 BOPD	IPF 356 BOPD	IPF 192 BOPD	IPF 175 BOPD	Record of Completion

133/8" x 35.6# @ 230'

9518 " x 36,40# @ 3825'

5/2" X 174, N-80 @ 9900'



DRY HOLE MARKER

CEMENT PLUG SET 3787-3843'

CEMENT PLUG SET 4895'-5000' 5'4" CASING SHOT-OFF 5003'

TOC - 9/27/11 ARCO fraginal 9430' TOC.

CAPPED WI CEMENT 9674' 5'2" TITAN CIBP 9694'

MARBOR

5

10465 + 10466

Dryhole Marker TOC @ Sunf. (circ) 85/8 × 24 # J55@ 1608 Circ Cement cement plus 1675-1575, 4037 cement pluy 2240-2140, 4054 cement plug 3140-2940,805x cement pluy 4625-4525, 405X 1 Tos of Yew Chirch not much foreril Cement plus 7260-7160, 405x Coment play 8466-8366, 405x 3 MARBOB TD 9900' 10465 + 10466

Subject TURNER "B" N	vo. 70	Page No	Or
File	M-20-175-31E	By RWC	Date 10-28-85

8 % X 24 \* J-55 @ 1600' W/900 5X 1 Jt 236" ENE BRD TBG W/2" valv

SALT @ UNK.

OTHER PRODUCING FM.
FREN 7 RIVERS 2200'
GKAYBEILG-SAN ANDRES 2900'-3:

MARBOB

5

10465 + 10466

7000' C.I. BRIDGE PLUG TO
ISOLATE PERFS @ 7042-7058

7165' PBD

7200' T.D.

4/2×11.6, 9.5# J-55 @ 7200' w/1300 <x

1.0 4070"

•				Post TD-2 2-13-87
APPROVED BY	Area Manager	TITLE		DATE 13087
	Hard South Page 2 1 Japlica	TITLE ENGY.	Tech. Spec.	DATE
18. I hereby certify tha	t the foregoing is true and correct	915-	-688-5672	1-22-87
		10465 +	10466	•
	MARBO	B	5	Stad, Hey Minds
	÷ .		. \	GDIST. 6 N.M.
		e.		JAN 26 1987
Instal	lled dry hole marker	. Well P&A'	d 12-6-87	SE LAND
•	0-425 2250-1894	30sx 25 sx	Spot	
3 \$		25sx 30sx	Spot Spot	OF THIND
3/	2594-2950 1294-1650	25sx	Spot	LEMB
. 2	3194-3550	25sx	Spot	
1	6624-6980	25sx	Tag top CIBP @ (	5980'. Spot 25 sx
Plug	Interval	Cmt	Remarks	
nent to this work.	it wen is directionally drined. Eive	subsurface location	etails, and give pertinent dates and measured and true verti	s. including estimated date of starting cal depths for all markers and zones p
(Other)			Note: Report result	ts of multiple completion on Well piction Report and Log form.)
RHOOT OR ACIDIZE REPAIR WELL	ABANDON®		Other)	ABANDONMENT* X
PRACTURE TREAT	MULTIPLE COMPLET	· <del></del> ,	FRACTURE TREATMENT	ALTREING CASING
TEST WATER BEUT-	OFF PULL OR ALTER CA	SING	WATER SHUT-OFF	BEPAIRING WELL
16.	Check Appropriate Box NOTICE OF INTENTION TO:	to Indicate Nat	ure of Notice, Report, or	Other Data Quant earces or:
	15-05301	3627 GR		12. COUNTY OR PARISE 13. STATE NM
				20-17S-31E
See also space 17 b	FSL & 660° FWL (Unit	· · · · · · · · · · · · · · · · · · ·	A STATE OF THE STA	Cedar Lake - Abo
P. 0. Box 1	610 Midland Texas	79702	te requirements.	7.0
ARCO Oil an	d Gas Company			Turner "B"  9. WBLL NO.
OIL GAS WELL  2. NAME OF OPERATOR	OTERR		The second secon	S. PARM OS LEASE NAME
1.	Use "APPLICATION FOR PERI	KIT—" for such prop	ossis.)	7. UNIT AGREEMENT NAME
SU (Do not year th	NDRY NOTICES AND is form for proposals to drill or to Use "APPLICATION FOR PERS	REPORTS OF	WELLS	6 IF INDIAN, ALLOTTEE OR TRIBE NA
				LC 029395 (b)

Title 18 U.S.C. Section 1001, makes it a crime for any person knowingly and willfully to make to any department or agency of the United States any false, fictitious or fraudulent statements or representations as to any matter within its jurisdiction.

7250' TD

7207' PBD

4½ 11.6,9.5# J-55 @ 7250' W/1300 SX

1.0. 4090"

(November 1983 (Pointerly 9–33	DEPARTM	I OF LAND	HE INTER	IOR verse side;	5. LE	C 029395 (	b)
(Do not t	CHNIDDY NOTE	CES AND	REPORTS		6 17	INDIAR, ALLOTTE	OR TRIBE NA
I. OIL 🔯	CAS [		) }	RECEIVED BY	7. 01	IT AGEBEMBET HA	ME
2. NAME OF OPER				FEP P & 1907		am on LEASE NAS	(8
ARCO Oil	and Gas Compa	ny		_	9. 41	BLL 80.	
4. INCATION OF V	17 below.)	early and th acco	79702 Price with any	State requirements.	, :	edar Lake	
At surface	330 FNL & 990	FEL			11. 5	SC., T., R., M., OR I	ILE. AND
						29-17S-31	E
14. PERMIT NO. 30-015-	-05456		Show whether bi	r, RT, GR. etc.)	1	ourtt on Parise Eddy	NM
16.	Check Apr	propriate Box	To Indicate N	Nature of Notice, Report	, or Other [	Data	
	NOTICE OF INTENT	ION TO:			IUBBRQUENT E	PORT OF:	
TEST WATER	SECT-OFF P	TLU OR ALTER CO	stra [	WATER SHCT-OFF		ESPAIRING !	W8LL
PRACTUBE TE	( <del></del> -)	CATIPLE COMPLE	TE	PRACTURE TREATMENT	i—-i	ALTERING C	- <del></del>
RHOOT OR AC		BANDON* Hange Plane	<b> -</b> -	SHOOTING OR ACIDIZII		ABANDONME	***   A
REPAIR WELL (Other)	<u> </u>	HANGE FLENT		Nors: Report		itiple completion leport and Log fo	
Plug	Interval	Cmt	Remarks			FEB 1	L 9 1987
1	3194-3550	25 sx	Spot. (B-	-Grybg/SA)		DIST.	6 N.M.
2	2594-2950	25 sx	-	-Grybg/SA)		Gy	•.5
3 4	1984-2250 675-1395	25 sx 200 sx	Perf @ 15	ren Seven Rivers)			HEW MENT
5	0-360	350 sx	Perf @ 36	395'. CR @ 685' w 50'. Pmpd 200 sx			
				te TOC @ 200'		_	
			Perf 0 70	75'. Pmpd 100 sx	Circ ont	circ. WO	C.
	dry hole marko A'd 12-14-86	er	ieli e /	o. tmpd 30 sk.	CITC CMC	to suri.	
	,	Mara -					Post ID
	,	MARBOB		<b>5</b>			2-17-
,		104	165 +	10466			P+A
18. I hereby certi	en W. Los	·	<del>t</del> 9	15-688-5672 gr. Tech. Spec.		DATE 1-	27-87
(This space f	or Their 24 State office	SaeDoh'en					
APPROVED 1	BYArea M		TITLE			DATE 2	2087
	Constitution and is	Compagnition of the compag	-100				
•	Lization to the control is c	ompicied.	See Instruction	s on Keverse Side			

Sp.d: 3/25/60 by Sinclair Dil Joas Co.

ARCO in 1971 TA the INJECTION WILL DATA SHEET will due to concerne (SBOPP/173BWD) Add for preside wif in 62/5/

	Marbob F			Sinclair Turner	В	· · · · · · · · · · · · · · · · · · ·
	65	330' FSL	1980 FWL	20	17S	31E RANGE
	Sch 2 3 Tubi	='	Surface	Surface Casing Size 13 5/8 O.D. "		
		477	13 5/8"	Hole size 17½"  Intermediate Casing		And the second
			·	Size 8 5/8 O.D. " TOC Surface '} Hole size 11"  Long string	eet determined b	y Centent Circula
***		3790'	8 5/8"	Size $4\frac{1}{2}$ O.D. "  TOC $1184$ ' f  Hole size $7.7/8$ "  Total depth $7497$ '	eet determined b	th 500 + 450 sx y Temperature Sur
			Perfo	Injection interval  rated 6890 feet to (perforated or open-hol	7480 e, indicate which	feet
		PBIID 7497'	ID 4½"	Marbob		Company
			·		+ 10466	en altre e are
				•		
	Tubing size	2 3/8"	linec	with Plastic Coati	ing	set in a
	Hallik	ourton Trump	Pkr.	packer at	6800'	feet
	,,,,	and and model) any other ca	sing-tubing	seal).		
	Other Data	•				
	1. Name of	the injection	formation	Abo		
•	2. Name of	Field or Pool	(if applic	able) <u>Cedar Lake Abo</u>		
	3. Is this	a new well dr	illed for i	njection? 🖊 Yes 📝	7 No	
	•	or what purpo o Formation.		well originally drilled?	Oil Well Prod	lucing from
•	4. Has the and give	well ever bec plugging det	n perforate ail (sacks	d in any other zone(s)? of cement or bridge plug(	List all such pe (s) used)	rforoted intervals
	this ore	8.		y overlying and/or underl		zones (pools) in
			Queen, Se	even Rivers, Grayburg,	San Andres,	
	190	1-4880				

Sport July 29, 1960 by Sinclair O. 1 & Gas Co. PROS. 1971 To find due economics () nove 195 ANPA) held well Sor wif in 64/50

INJECTION WELL DATA SHEET

		nergy Corporation			215
		330' FNL, 2310' FEL FOULAGE LOCATION	29 SECTION	17S TOWNSHITP	31E
	-				
		matic		oular Data	
	2 3/8 Tybing		Surface Casing		1.00
	ela A Tok	Surface	Size 13 3/8 O.D. "	Cemented with	100 ax.
目		312' 13 3/8	TOC 143'		
			Hole size 17½"	* <u>.</u>	er of the con-
			Intermediate Casing		
Į.		<b>1600'</b> 8 5/8	Size 8 5/8 O.D. "	Cemented with	1100 sx
_		<del></del>	TOC Surface	eet determined by	Coment Circula
	NNK		Hole size 11"		
	KIMM		Long string	P.A.	,0 ,
•	KNN		Size $4^{1}$ O.D. "	Cemented with	
	NUN		roc 1400' r		
	KI A KI	·	Hole size 7 7/8"		
	KI NI KI		Total depth 7230'		
	NIN		Injection interval	-	
	KIAN	Perforated	6430	7230	F k
		rerrorated	-6890 - feet to (perforated or open-hole	, indicate which)	_ reet
	NYK			·	
	KINN				
	KI KI	PBID	with electric control of the	e de la companya de	9 - 129 W
		7,2301 4½"			
					5
			MARBOD	·	The second second
* .	•	. ****		•	ئبو
			10-16-2	5+ 10466	ar and g
	Tubing size	lined	with Plastic Coating	(al)	set in a
		on Trump Pkr.	packer at	6800	feet
	•	nd and model)  any other casing-tubing	seal).		
	Other Data	any come occurs			
		the injection formation	Abo		
•		Field or Pool (if application		)	
	•	a new well drilled for i		√ No	
		or what purpose was the		Oil Well Produc	cing
		the Abo Formation.	· · · · · · · · · · · · · · · · · · ·		
	6 Yes the	well ever been nerforate	d in any other zone(s)?	List all such perfe	orated intervals
	and give	plugging detail (sacks	of cement or bridge plug(	s) used)	
	No				
	<u></u>				
· ,		depth to and name of any	y overlying and/or underl	ying oil or gas zor	nes (pools) in
•.	this ore: Grav	burg Jackson Queen, Se	even Rivers, Grayburg,	San Andres	
٠.		1-4880			
	200				

P.O. BOX 1499

707 NORTH LEECH STREET

HOBBS. NEW MEXICO 88240

Marbob Energy Corp.

Drawer 217

Artesia

. NM 88210

Report Date:

March 31, 1992

Lab In Date: February 5, 1992 Sample Date: February 5, 1992 Section 17

Dear Robert Chase

Listed below please find our water analysis report from Foster Eddy

Total Dissolved Solids:

Specific Gravity:

Ionic Strength:

CATIONS:

		mq/liter
Calcium:	(Ca++)	3200
Magnesium:	(++pM)	340
Sodium:	(Na+)	68544
Iron (Total)	(Fe++)	2.00
Barium	(Ba++)	2.30
Manganese:	. (Mn++)	.02

Restivity:

ANIONS:

Bicarbonate:	(HCO3-)	683
Carbonate:	(CO3)	0
Hydroxide:	(OH-)	0
Sulfate:	(\$04)	2669
Chloride:	(C1-)	110000

GASES:

Carbon Dioxide:	(CO2)	*****
Oxygen:	(02)	*****
Hydrogen Sulfide:	(H2S)	*****

SCALE INDEX (Positive Value Indicates Scale Tendency) \* indicates tests were not run.

Temps	erature	CaCO3 SI	CaSO4 SI
86F	30.0C	1.62	-14.54
104F	40.0C	1.85	-14.21
12 <u>2F</u>	50.0C	2.16	-13.88
140F	60.0C	2.47	-13.72
168F	70.0C	2.82	-13.88
176F	80.0C	3.22	-14.21

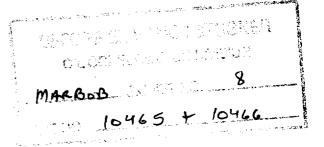
If you have any questions or require further information, please contact us.

Sincerely.

Sharon Wright Laboratory Technician

cc: John Bedingfield Marc Mitchell Johnny Gray Jr.

bc: Joe Hay Bill Polk



707 NORTH LEECH STREET P.O. BOX 1499

### HOBBS, NEW MEXICO 88240

Marbob Energy Corp. Report Date: Lab In Date: February 5, 1992 Drawer 217 Artesia . NM 88210

Sample Date: February 5, 1992

March 31, 1992

Dear Robert Chase

Listed below please find our water analysis report from Fren

Specific Gravity:

Total Dissolved Solids:

Ionic Strength:

1.021

CATIONS: mg/liter

Calcium: (Ca++) 2000 (Mq++)2187 Magnesium: Sodium: (Na+)13117 Iron (Total) (Fe++) 278.00 Barium (Ba++) 2,50 .38 Manganese: (Mn++)

Restivity:

ANIONS: Bicarbonate: (HCO3-1 1757 Carbonate: (003--)(OH-) 0 Hydroxide:

Sulfate: (\$04--) 2891 Chloride: (C1-)27000

GASES:

\*\*\*\*\* Carbon Dioxide: (002) Oxygen: (02) (H2S) \*\*\*\*\* Hydrogen Sulfide:

SCALE INDEX (Positive Value Indicates Scale Tendency) \* indicates tests were not run.

Temperature		CaCO3 SI	CaSO4 SI
86F	30.0C	1.14	-8.04
104F	40.0C	1.36	-8.00
122F	50.0C	1.62	-7.54
140F	60.0C	1.96	-7.04
168F	70.0C	2.30	-6.11
176F	80.0C	2.66	-3.81

If you have any questions or require further information, please contact us.

Sincerely.

Sharon Wright Laboratory Technician

cc: John Bedingfield Marc Mitchell Johnny Gray Jr.

bc: Joe Hay Bill Polk MARBOB

10465

### FRESH WATER ANALYSIS

There are no fresh water wells within one mile of the proposed water disposal wells. The New Mexico State Engineer's office in Roswell indicted that their only record of fresh water wells in the area were located over a mile away. One well was located in the SW/4SW/4SW/4 Section 22, T-17S, R-31E; and one well was located in the NE/4SE/4NE/4 Section 34, T-17S, R-31E.

MARBOB

9

10465 + 10466

# BEFORE THE OIL CONSERVATION DIVISION NEW MEXICO DEPARTMENT OF ENERGY, MINERALS AND NATURAL RESOURCES

IN THE MATTER OF THE APPLICATION OF MARBOB ENERGY CORPORATION FOR SALT WATER DISPOSAL, EDDY COUNTY, NEW MEXICO.

CASE NO. 10465

IN THE MATTER OF THE APPLICATION OF MARBOB ENERGY CORPORATION FOR SALT WATER DISPOSAL, EDDY COUNTY, NEW MEXICO.

CASE NO. 10466

	<u>AFFIDA</u>	vit   segues chamber stossed
STATE OF NEW MEXICO	)	OU CERESTANTON GROOM
SIMIL OF NEW MEXICO	) ss.	MARBOT PARET NO 10
COUNTY OF SANTA FE	)	CARRENO 10465 + 10466
		是工作企业,但是这种的大型的企业,并并不是一个企业的企业,但是一个企业的企业,但是一个企业的企业的企业的企业的企业的企业。

David Martin, authorized representative of Marbob Energy Corporation, the Applicant herein, being first duly sworn, upon oath, states that the notice provisions of Rule 1207 of the New Mexico Oil Conservation Division have been complied with, that Applicant has caused to be conducted a good faith diligent effort to find the correct addresses of all operators of proration or spacing units offsetting the unit for which this unorthodox location is sought, as shown by Exhibit "A" attached hereto, and that pursuant to Rule 1207, notice has been given by certified mail as provided by such rule.

David Martin

SUBSCRIBED AND SWORN to before me this 15th day of April, 1992.

Notary Public

My Commission Expires:

Nov. 5, 1994

### EXHIBIT A

Bureau of Land Management Post Office Box 1778 Carlsbad, New Mexico 88210 Attn: Shannon Shaw

Premier Production Company Post Office Box 1246 Artesia, New Mexico 88210

Texaco Exploration and Production Post Office Box 2100 Denver, Colorado 80201-2100

ARCO Post Office Box 1610 Midland, Texas 79702

Avon Energy, Inc. 410 17th Street, Suite 430 Denver, Colorado 80202

Socorro Petroleum Corporation Post Office Box 38 Loco Hills, New Mexico 88255



March 27, 1992

Bureau of Land Management P. O. Box 1778 Carlsbad, New Mexico 88210

Attn: Shannon Shaw

Re: Produced Water Injection App.

Cedar Lake Abo Pool

Federal Lease LC-029395 B Sinclair Turner B 65 & 69 Eddy County, New Mexico

Dear Mr. Shaw:

Enclosed herewith in duplicate is Marbob Energy Corporation's Application to the New Mexico Oil Conservation Division for the authority to inject produced water into the Sinclair Turner B 65 located 330' FSL and 1980 FWL Section 20, and the Sinclair Turner B 69 located 330' FNL and 2310' FEL Section 29; Township 29 South, Range 31 East, Eddy County, New Mexico. Also enclosed with the Application are BLM Sundry Notice Forms requesting BLM approval.

Please review this Application. If you have any questions concerning this matter, please call me at 505/748-3303. If you have no objections, please sign below and return one copy of this letter to Marbob Energy Corporation and one copy to the attention of Michael Stogner, Oil Conservation Division, P. O. Box 2088, Santa Fe. New Mexico 87501.

Thank you for your help in this matter.

Sincerely,


David Martin

David Martin Land Department

	1 wells as proposed 29 of T-17S, R-31E,		in	Sections
ву:	····			
Title:	<del></del>			
Date:				

The Bureau of Land Management, Carlsbad has no objection to the two

3 and 4. Put your address in the "RETURN TO" S from being returned to you. The return re the date of delivery. For additional fees t and check box(es) for additional servicel	pace on the reverse scept fee will provide he following services s) requested.	services are desired, and complete items side. Failure to do this will prevent this care you the name of the person delivered to are available. Consult postmaster for fee
1. Show to whom delivered, date, (Extra charge)		(Extra charge)
3. Article Addressed to:		Article Number
Bureau of Land Mana	gement	P 885 891 123
P. O. Box 1778 Carlsbad, NM 88220		Type of Service:  Registered Insured  COD Express Mail Return Receipt for Merchandise  Always obtain signature of addresse.
Water Injection App./Tu	rner B	or agent and DATE DELIVERED.
5. Signature - Addressee  X,  ( Signature - Agent  X  7. Date of Delivery	Hill ,	8. Addressee's Address (ONLY if requested and fee paid)
	3/3/9/9/ LU.S.G.P.O. 1989-238-815	DOMESTIC RETURN RECEIP





Premier Production Company P. O. Box 1246 Artesia, New Mexico 88210

RE: Proposed Water Disposal Wells Cedar Lake Abo Pool Sinclair Turner B 65 Sinclair Turner B 69 Eddy County, New Mexico

Gentlemen:

Enclosed is an application for two water disposal wells located in Sections 20 and 29 of Township 17 South, Range 31 East, Eddy County, New Mexico. As an offset operator to these wells, we ask that you review the proposed application. All attachments required by this Division Form are attached for your information except for the schematic drawings of each plugged well as required by paragraph VI of this application. These schematic drawings are on file and may be reviewed in the Oil Conservation Division's Artesia and Santa Fe offices, or by contacting David Martin, Marbob Energy Corporation, P. O. Drawer 217, Artesia, New Mexico 88210.

This application has been set for hearing before an Examiner of the Oil Conservation Division on April 16, 1992. As the owner of an interest who may be affected by this application, you may appear at that hearing and present testimony. Failure to appear at that time or otherwise become a party of record will preclude you from challenging this application.

Parties appearing in cases before the Division have been requested to file a Pre-hearing Statement substantially in the form prescribed by the Division (Oil Conservation Division Memorandum 2-90). Pre-hearing statements should be filed by 4:00 o'clock p.m. on the Friday before a scheduled hearing.

Sincerely,

David Martin Land Department

SENDER: Complete items 1 and 2 when additional 3 and 4.  Put your address in the "RETURN TO" Space on the reverse from being returned to you. The return receipt fee will provide the date of delivery. For additional fees the following service: and check boxies) for additional service(s) requested.  1 Show to whom delivered, date, and addressee's ad (Extra charge)	side. Failure to do this will prevent this car- you the name of the person delivered to an significant are available. Consult postmaster for fee
3. Article Addressed to:  Premier Production Company P. O. Box 1246 Artesia, NM 88210	4. Article Number P 885 891 122  Type of Service: Registered Insured COD Express Mail Return Receipt for Merchandise
Turner B 65 & 69 (Water Disposal)  5. Signature - Addressee	Always obtain signature of addressee or agent and <u>DATE DELIVERED</u> .  8. Addressee's Address (ONLY if requested and fee paid)
6. Signature – Agent  X.  7. Date of Delivery  24-1-97	
PS Form 3811, Apr. 1989 + U.S.G.P.O. 1989-238-819	DOMESTIC RETURN RECEI

PS Form <b>380</b>	<b>0</b> . Ju	ine 19	90									
Postmarko pate 15	NOTAL Podiage	Return Receipt Showing to Whom. Date, & Address ph Delivery	Return Receipt Showing to Whom & Date Delivered	Restricted Delivery Fee	Special Delivery Fee	Certified Fee	Postage \$	Code	P.O. Box 1246	FIGILLET FIGURELIANS	13 = -	Certified M.
	多名が		1,00		•	1,00	\$	5		Armodium 110	Coverage Provided International Mail	Mail Receipt

22T T59 599 A



Texaco Exploration and Production P. O. Box 2100 Denver, Colorado 80201-2100

RE: Proposed Water Disposal Wells

Cedar Lake Abo Pool Sinclair Turner B 65 Sinclair Turner B 69 Eddy County, New Mexico

Gentlemen:

Enclosed is an application for two water disposal wells located in Sections 20 and 29 of Township 17 South, Range 31 East, Eddy County, New Mexico. As an offset operator to these wells, we ask that you review the proposed application. All attachments required by this Division Form are attached for your information except for the schematic drawings of each plugged well as required by paragraph VI of this application. These schematic drawings are on file and may be reviewed in the Oil Conservation Division's Artesia and Santa Fe offices, or by contacting David Martin, Marbob Energy Corporation, P. O. Drawer 217, Artesia, New Mexico 88210.

This application has been set for hearing before an Examiner of the Oil Conservation Division on April 16, 1992. As the owner of an interest who may be affected by this application, you may appear at that hearing and present testimony. Failure to appear at that time or otherwise become a party of record will preclude you from challenging this application.

Parties appearing in cases before the Division have been requested to file a Pre-hearing Statement substantially in the form prescribed by the Division (Oil Conservation Division Memorandum 2-90). Pre-hearing statements should be filed by 4:00 o'clock p.m. on the Friday before a scheduled hearing.

Sincerely,

David Martin Land Department

Dandmarts

3 and 4 Put your address in the "RETURN TO" Si from being returned to you. The return rec	pace on the reverse ceipt fee will provide he following service s) requested. and addressee's as	es de. Failure to do this will prevent this context to the name of the person delivered to are as are available. Consult postmaster for tenderess.  2. Restricted Delivery (Extra charge)					
3. Article Addressed to:		4. Article Number					
Texaco Exploration & Pr	roduction	P 885 891 120					
P. O. Box 2100		Type of Service:					
Denver, CO 80201-2100		Registered Insured					
Dailed   D		COD  Express Mail  X Return Receipt					
		Express Mail X Return Receipt for Merchandise					
		Always obtain signature of addressee					
Turner B 65 & 69 (Water D	Disposal)	or agent and DATE DELIVERED.					
5. Signature – Addressee		8. Addressee's Address (ONLY if					
X		requested and fee paid)					
6. Signature - Agent							
x X. moe Lean							
7. Date of Delivery 3/17/92							
	U.S.G.P.O. 1989-238-81	DOMESTIC RETURN RECEIF					
Mail Receipt Coverage Provided International Mail	00	22'					
II F	<b>%</b>	16					
Ma Cove Cove							
、P 885 8円1 1:2日 Certified Mail Receip No Insurance Coverage Provide Mail Do not use for International Mail Mail See Reverse) Sent to Texaco Exploration & Prod.	Street & No.  P. O. Box 2100  P.O. State & All Code  Denver, CO 80201-2100  Post rep.	Special Delivery Fee Restricted Delivery Fee Heturn Receipt Showing to Whom & Uate Delivered Return Receipt Showing to Whom & Uate Delivered TOTAL Postage (2) Refers Postmark or Life 1992					

S Form 3800, June 1990



Arco P. O. Box 1610 Midland, Texas 79702

RE: Proposed Water Disposal Wells Cedar Lake Abo Pool Sinclair Turner B 65 Sinclair Turner B 69 Eddy County, New Mexico

Gentlemen:

Enclosed is an application for two water disposal wells located in Sections 20 and 29 of Township 17 South, Range 31 East, Eddy County, New Mexico. As an offset operator to these wells, we ask that you review the proposed application. All attachments required by this Division Form are attached for your information except for the schematic drawings of each plugged well as required by paragraph VI of this application. These schematic drawings are on file and may be reviewed in the Oil Conservation Division's Artesia and Santa Fe offices, or by contacting David Martin, Marbob Energy Corporation, P. O. Drawer 217, Artesia, New Mexico 88210.

This application has been set for hearing before an Examiner of the Oil Conservation Division on April 16, 1992. As the owner of an interest who may be affected by this application, you may appear at that hearing and present testimony. Failure to appear at that time or otherwise become a party of record will preclude you from challenging this application.

Parties appearing in cases before the Division have been requested to file a Pre-hearing Statement substantially in the form prescribed by the Division (Oil Conservation Division Memorandum 2-90). Pre-hearing statements should be filed by 4:00 o'clock p.m. on the Friday before a scheduled hearing.

Sincerely,

David Martin Land Department

SENDER: Complete items 1 and 2 when addition 3 and 4.  Put your address in the "RETURN TO" Space on the rever	se side. Failure to do this will prevent this co-
from being returned to you. The return receipt fee will provi	ide you the name of the person delivered to a lices are available. Consult postmaster for the
and check boxies! for additional service(s) requested.	
1. Show to whom delivered, date, and addressee's (Extra charge)	address. 2. The Restricted Delivery (Extra charge)
3. Article Addressed to:	4. Article Number
Arco	P 885 891 121
P. O. Box 1610	Type of Service:
Midland, TX 79702	Registered Insured
122224	COD  Express Mail  Return Receipt
	Express Mail Keturn Receipt for Merchandis-
	Always obtain signature of addressee
Turner B 65 & 69 (Water Disposal)	or agent and DATE DELIVERED.
5. Signature - Addressee	8. Addressee's Address (ONLY if
x ) /(c2/	requested and fee paid)
6. Signature - Agent	
x ·	
7. Date of Delivery R 2 8 1332	
1 4 6 ESS	
PS Form 3811, Apr. 1989 *U.S.G.P.O. 1989-238	-815 DOMESTIC RETURN RECEI
to be a	
Ceipt rovident al Mail	30 6 4
O = -	U 1 2 1 1 1 1 1 1 1 1 1 1 1 1 1 1 1 1 1

Certified Mail Recei,
No Insurance Coverage Provide.
Do not use for International Mail
Sent to
Arco 79702 Street & No. Pox 1610 Return Receipt Showing to Whom & Date Derryma Return Receipt Shiburn Live Date, & Adding of Halbery PO. State & ZIP Code
Midland, TX
Postage Restricted Delivery Fee Special Delivery Fee Certified Fee A Fees

. Form 3800, June 1990



Avon Energy, Inc. 410 17th St., Suite 430 Denver, Colorado 80202

> RE: Proposed Water Disposal Wells Cedar Lake Abo Pool

Sinclair Turner B 65 Sinclair Turner B 69 Eddy County, New Mexico

Gentlemen:

Enclosed is an application for two water disposal wells located in Sections 20 and 29 of Township 17 South, Range 31 East, Eddy County, New Mexico. As an offset operator to these wells, we ask that you review the proposed application. All attachments required by this Division Form are attached for your information except for the schematic drawings of each plugged well as required by paragraph VI of this application. These schematic drawings are on file and may be reviewed in the Oil Conservation Division's Artesia and Santa Fe offices, or by contacting David Martin, Marbob Energy Corporation, P. O. Drawer 217, Artesia, New Mexico 88210.

This application has been set for hearing before an Examiner of the Oil Conservation Division on April 16, 1992. As the owner of an interest who may be affected by this application, you may appear at that hearing and present testimony. Failure to appear at that time or otherwise become a party of record will preclude you from challenging this application.

Parties appearing in cases before the Division have been requested to file a Pre-hearing Statement substantially in the form prescribed by the Division (Oil Conservation Division Memorandum 2-90). Pre-hearing statements should be filed by 4:00 o'clock p.m. on the Friday before a scheduled hearing.

Sincerely,

David Martin Land Department

SENDER: Complete items 1 and 2 when additional 3 and 4.	services are desired, and complete iter					
Put your address in the "RETURN TO" Space on the reverse	side. Failure to do this will prevent this d					
from being returned to you. The return receipt fee will provide the date of delivery. For additional fees the following service:	you the name of the person delivered to a same available. Consult postmaster for the					
and check box(es) for additional service(s) requested.  1.  Show to whom delivered, date, and addressee's ad						
(Extra charge)	(Extra charge)					
3. Article Addressed to:	4. Article Number					
Avon Energy, Inc.	P 885 891 118					
410 17th St., Suite 430	Type of Service:					
Denver, CO 80202	Registered insured					
	COD Express Mail XX Return Receip:					
	tor werchandis					
Turner B 65 & 69 (Water Disposal)	Always obtain signature of addressee or agent and DATE DELIVERED.					
5. Signature – Addressee	8. Addressee's Address (ONLY if					
X	requested and fee majel					
6. Signature + Agent						
X VOMINIES	N. A. E.					
7. Date of Delivery	22					
1. 3-27-92	305 5					
PS Form 3811, Apr. 1989 + U.S.G.P.O. 1989-238-815	DOMESTIC REPURN RECE!					
	1139					
	•.					
<b>a</b> p =	·					
91 118  Mail Receipt Coverage Provided International Mail	20					
Pec Pec nge Pru attonat						
[ <b>c</b> egg   4   4						
e e e e e e e e e e e e e e e e e e e	9					
Certified Mail Receipt No Insurance Coverage Provider Do not use for International Mail See Reverse)  ergy, Inc.  h St., Suite 430  CO 80202	++++//					
Certified M No Insurance Co Do not use for in (See Reverse)  H St., Sui						
nusa nusa nusa nusa nusa nusa nusa nusa	men wered whom wered wered wered					
ertification of use and use an	owing elivered Personal Person					
Cer No I See The Strip Cook of	ST S					
日は一日は日本	Date Selvery					
	Addition of the control of the contr					
Cery Cery Cery Cery Cery Cery Cery Cery	Special Delivery Fee Restricted Delivery Fee Return Receipt Showing to Whom & Date Delivery Roturn Receipt Showing to Whom & Address of Delivery TOTAL Postage/Co					
C. 8 24 19 0 18						
Certifie  Certifie  No Insuran  No Insuran	.m. 3800, June 1990					



Socorro Petroleum Corporation P. O. Box 38 Loco Hills, New Mexico 88255

RE: Proposed Water Disposal Wells Cedar Lake Abo Pool Sinclair Turner B 65 Sinclair Turner B 69 Eddy County, New Mexico

Gentlemen:

Enclosed is an application for two water disposal wells located in Sections 20 and 29 of Township 17 South, Range 31 East, Eddy County, New Mexico. As an offset operator to these wells, we ask that you review the proposed application. All attachments required by this Division Form are attached for your information except for the schematic drawings of each plugged well as required by paragraph VI of this application. These schematic drawings are on file and may be reviewed in the Oil Conservation Division's Artesia and Santa Fe offices, or by contacting David Martin, Marbob Energy Corporation, P. O. Drawer 217, Artesia, New Mexico 88210.

This application has been set for hearing before an Examiner of the Oil Conservation Division on April 16, 1992. As the owner of an interest who may be affected by this application, you may appear at that hearing and present testimony. Failure to appear at that time or otherwise become a party of record will preclude you from challenging this application.

Parties appearing in cases before the Division have been requested to file a Pre-hearing Statement substantially in the form prescribed by the Division (Oil Conservation Division Memorandum 2-90). Pre-hearing statements should be filed by 4:00 o'clock p.m. on the Friday before a scheduled hearing.

Sincerely,

David Martin Land Department

Dankmeets

SENDER: Complete items 1 and 2 when additional services are desired, and complete item 3 and 4.  Put your address in the "RETURN TO" Space on the reverse side. Failure to do this will prevent this cut from being returned to you. The return receipt fee will provide you the name of the person delivered to 3 the date of delivery. For additional fees the following services are available. Consult postmaster for finand check boxies) for additional service(s) requested  1. Show to whom delivered, date, and addressee's address.  2. Restricted Delivery (Extra charge)													
1	3. Article Addressed to:							4. Article Number					
Socorro Petr	oleum Com	pora	tion	1	P 885 891 119								
P. O. Box 38	Type of Service:												
Loco Hills,	NM 8825	5			Registered Insured COD Reverses Mail Receipt								
					Exp	ress M	lail I	A for Me	rchandise				
Turner B 65 &	69 (Water	r Dis	posa	11)	1		_	ure of add					
5. Signature – Addr					<del></del>			dress (O					
X	00000						and fee						
6. Signature - Ager	nt .				1								
X. /www	CAIN!	11											
7. Date of Delivery		7			1								
7.	26-92												
PS Form 3811, Apr.		± U.S.G	.P.O. 19	89-238-81	5	D	OMEST	IC RETL	JRN RECE				
		Ö											
	<b>5</b> 5 = [					7	T		Τ				
	Certified Mail Receipt No Insurance Coverage Provided Do not use for International Mail (See Reverse)	Corporati		151	0		0		ļ				
P 1. 1.	Pr. Pr.	8.		10	Ü		0	1	<del></del> .				
7	age age	된		33	1		<b> </b> \	$\mathcal{X}_{\mathcal{A}}$	<b>—</b> ,				
-	ail ver	0		88255	[ [		1 1	1 40					
<u>6</u>	<b>≥</b> % = _	Petroleum		8	1-1-	$\top$	T						
=0	3e o o o	le l		5			,		/				
2	fie urar use	8	m	₹				2 <u>2</u>					
<b>6</b>	T To Ta	1	ကျန္	18,		98	liver	Showing of Delive					
_	Certified No Insurance Do not use for See Reverse		BOX 38	T	Fee	ery (	Showing a Deliver	or to	<u>e</u>				
<b>a</b>	(\ !8 :5)	8 8	M Z	Ħ	الح الم	ĕ	Receipt m & Date	A Address of Delivery Postage	Dal				
		H Z	State &		2 P	De I	Hec Sec	A Addres Postage	ž				
		Street & No.	P. O. BOX 3	Postage	Certified Fee Special Delivery Fee	Restricted Delivery Fee	Return Receipt Showing to Whom & Date Delivered	Date, & TOTAL!	Postmark or Date				
	3	Ø Ø	ماء	718	ර ශි	ĺς.							
•							0661	9nuL , <b>0</b>	<b>08£</b> m₁c²				