CASE NO 10561
EXHIBIT I

CASE 10561: In the matter of the hearing called by the Oil Conservation Division on its own motion for an order creating and extending certain pools in Eddy and Lea Counties, New Mexico.

CREATE a new pool in Lea County, New Mexico, classified as an oil pool for Strawn production and designated as the East Big Dog-Strawn Pool. The discovery well is the Charles B. Gillespie Jr. Hamilton Federal Well No. 1 located in Unit O of Section 33, Township 15 South, Range 35 East, NMPM. Said pool would comprise:

TOWNSHIP 15 SOUTH, RANGE 35 EAST, NMPM Section 33: SE/4

(b) CREATE a new pool in Lea County, New Mexico, classified as a gas pool for Atoka production and designated as the East Caprock-Mississippian Gas Pool. The discovery well is the WOG Inc. State Well No. 1 located in Unit A of Section 11, Township 11 South, Range 32 East, NMPM. Said pool would comprise:

TOWNSHIP 11 SOUTH, RANGE 32 EAST, NMPM Section 11: N/2

(c) CREATE a new pool in Lea County, New Mexico, classified as an oil pool for Grayburg production and designated as the Lone Ranger-Grayburg Pool. The discovery well is the Pogo Producing Company Buffalo Federal Well No. 1 located in Unit B of Section 11, Township 19 South, Range 33 East, NMPM. Said pool would comprise:

TOWNSHIP 19 SOUTH, RANGE 33 EAST, NMPM Section 11: NE/4

CREATE a new pool in Lea County, New Mexico, classified as an oil pool for Delaware production and designated as the Rattlesnake Flat-Delaware Pool. The discovery well is the Yates Petroleum Corporation Araphaho AKP Federal Well No. 1 located in Unit O of Section 29, Township 26 South, Range 33 East, NMPM. Said pool would comprise:

TOWNSHIP 26 SOUTH, RANGE 33 EAST, NMPM Section 29: SE/4

CREATE a new pool in Lea County, New Mexico, classified as an oil pool for Delaware production and designated as the West Triste Draw-Delaware Pool. The discovery well is the Harvard Petroleum Corporation State IG Well No. 1 located in Unit B of Section 32, Township 23 South, Range 32 East, NMPM. Said pool would comprise:

TOWNSHIP 23 SOUTH, RANGE 32 EAST, NMPM

Section 29: S/2 Section 32: NE/4

(f) EXTEND the North Airstrip-Bone Spring Pool in Lea County, New Mexico, to include therein:

TOWNSHIP 18 SOUTH, RANGE 34 EAST, NMPM

Section 23: NE/4

EXTEND the North Anderson Ranch-Wolfcamp Pool in Lea County, New Mexico, to include therein:

TOWNSHIP 15 SOUTH, RANGE 32 EAST, NMPM

Section 15: W/2 Section 16: SE/4

EXTEND the ARAB-C-San Andres Pool in Lea County, New Mexico, to include therein:

TOWNSHIP 16 SOUTH, RANGE 33 EAST, NMPM

Section 5: Lots 9, 10, 15 and .6

EXTEND the Bilbrey-Morrow Gas Pool in Lea County, New Mexico, to include therein:

TOWNSHIP 21 SOUTH, RANGE 32 EAST, NMPM

Section 33: S/2 Section 34: S/2

EXTEND the Buffalo-Queen Pool in Lea County, New Mexico, to include therein:

TOWNSHIP 18 SOUTH, RANGE 33 EAST, NMPM

Section 32: SW/4

(k) EXTEND the Buffalo-Yates Pool in Lea County, New Mexico, to include therein:

TOWNSHIP 19 SOUTH, RANGE 32 EAST, NMPM

Section 2: NE/4

EXTEND the Corbin-Bone Spring Pool in Lea County, New Mexico, to include therein:

TOWNSHIP 18 SOUTH, RANGE 33 EAST, NMPM

(m) EXTEND the South Corbin-Wolfcamp Pool in Lea County, New Mexico, to include therein:

Section 16: NE/4 Section 29: SE/4

(n) EXTEND the East Livingston Ridge-Delaware Pool in Lea County, New Mexico, to include therein:

TOWNSHIP 22 SOUTH, RANGE 32 EAST, NMPM

Section 15: NW/4 Section 16: NE/4 Section 22: NW/4

EXTEND the Lost Tank-Delaware Pool in Eddy and Lea Counties, New Mexico, to include therein:

TOWNSHIP 21 SOUTH, RANGE 32 EAST, NMPM

Section 19: SW/4 Section 30: NW/4

(p) EXTEND the East Lusk-Wolfcamp Pool in Lea County, New Mexico, to include therein:

TOWNSHIP 19 SOUTH, RANGE 32 EAST, NMPM

Section 1: NW/4 Section 2: NE/4

(q) EXTEND the Querecho Plains-Delaware Pool in Lea County, New Mexico, to include therein:

TOWNSHIP 18 SOUTH, RANGE 32 EAST, NMPM

Section 24: SW/4

EXTEND the Red Hills-Wolfcamp Gas Pool in Lea County, New Mexico, to include therein:

TOWNSHIP 25 SOUTH, RANGE 33 EAST, NMPM

Section 21: All

EXTEND the Rhodes Yates-Seven Rivers Gas Pool in Lea County, New Mexico, to include therein:

TOWNSHIP 26 SOUTH, RANGE 37 EAST, NMPM

Section 5: SW/4 Section 6: SE/4

EXTEND the Teaque-Blinebry Pool in Lea County, New Mexico, to include therein:

TOWNSHIP 23 SOUTH. RANGE 37 EAST. NMPM

Section 34: SE/4

(u) EXTEND the Teas-Bone Spring Pool in Lea County, New Mexico, to include therein:

TOWNSHIP 20 SOUTH, RANGE 33 EAST, NMPM Section 13: S/2


(v) EXTEND the Tonto-Bone Spring Pool in Lea County, New Mexico, to include therein:

TOWNSHIP 19 SOUTH, RANGE 33 EAST, NMPM

Section 9: SE/4

Section 15: W/2


POOL EAST BIG DOG-STRAWN



PURPOSE: One completed oil well capable of producing.

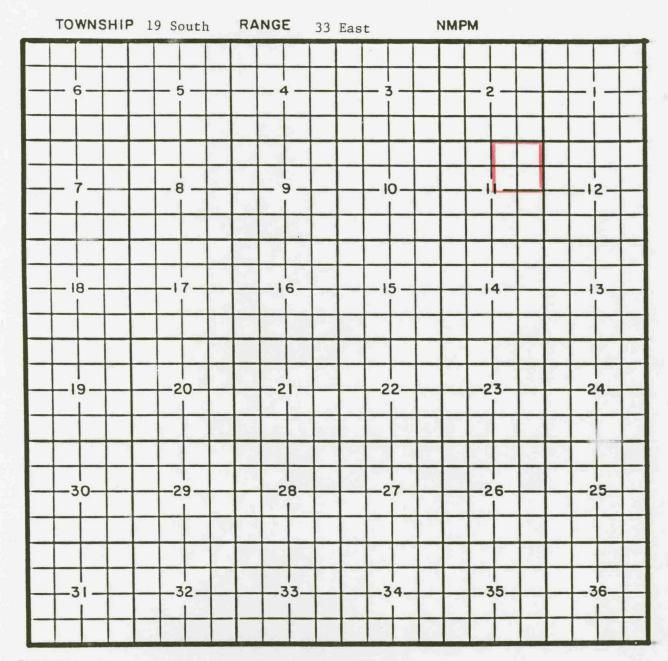
Charles B. Gillespie Jr. Hamilton Federal Well No. 1 located in Unit O of Section 33, Township 15 South, Range 35 East, NMPM. It was completed June 8, 1992, in the Strawn formation. The top of the perforations is at 11,500 feet.

Proposed pool boundary outlined in red. Section 33: SE/4



PURPOSE: One completed gas well capable of producing.
WOG Inc. State Well No. 1 located in Unit A of Section 11, Township 11
South, Range 32 East, NMPM. It was completed April 29, 1992, in the Atok
formation. The top of the perforations is at 10,558 feet.
Proposed pool boundary outlined in red. Section 11: N/2

POOL LONE RANGER-GRAYBURG

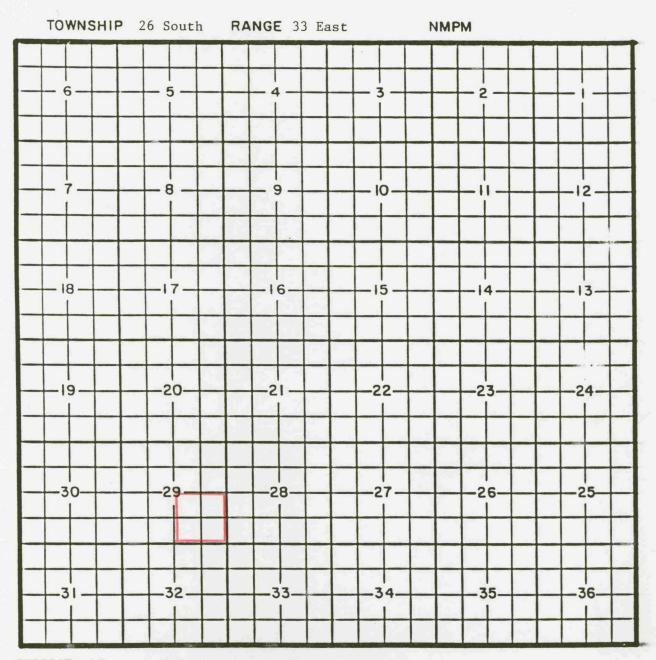


PURPOSE: Once completed oil well capable of producing.

Pogo Producing Company Buffalo Federal Well No. 1 located in Unit B of Section
11, Township 19 South, Range 33 East, NMPM. It was completed July 1, 1992, in
the Grayburg formation. The top of the perforations is at 4,935 feet.

Proposed pool boundary outlined in red. Section 11: NE/4


POOL RATTLESNAKE FLAT-DELAWARE



PURPOSE: One completed oil well capable of producing.

Yates Petroleum Corporation Arapaho AKP Federal Well No. 1 located in Unit O of Section 29, Township 26 South, Range 33 East, NMPM. It was completed April 28, 1992, in the Delaware formation. The top of the perforations is at 4,820 feet.

Proposed pool boundary outlined in red. Section 29: SE/4



PURPOSE: Two completed oil wells capable of producing.

Harvard Petroleum Corp. State IG Well No. 1 located in Unit B of Section 32,

Township 23 South, Range 32 East, NMPM. It was completed April 8, 1992, in the

Delaware formation. The top of the perforations is at 7,992 feet. Harvard Petrole

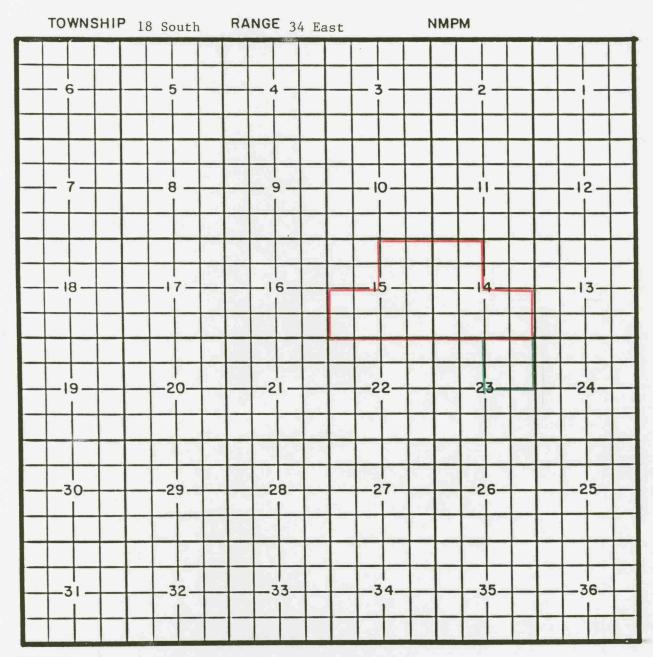
Corp. James Federal Well No. 2 located in Unit N of Section 29, Township 23 South,

Range 32 East, NMPM. It was completed June 30, 1992, in the Delaware formation.

The top of the perforations is at 4,753 feet.

Proposed pool bou. ry outlined in red. Section 2 S/2

POOL NORTH AIRSTRIP-BONE SPRING



PURPOSE: One completed oil well capable of producing.

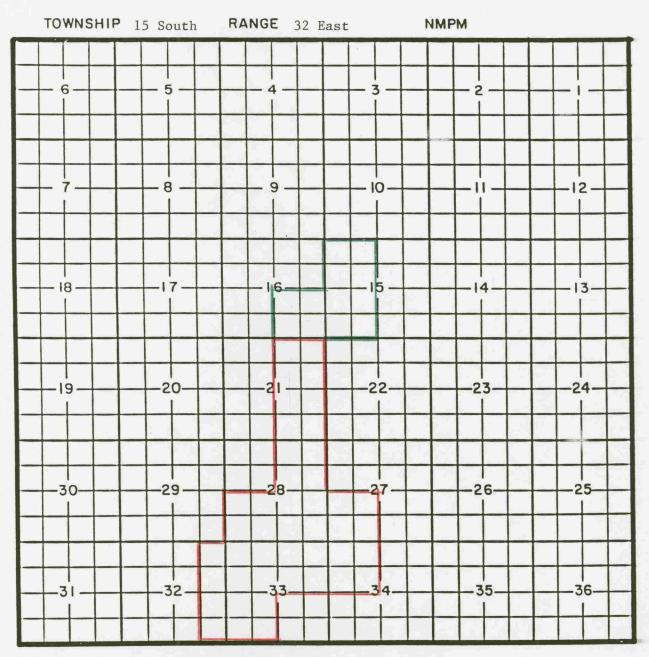
Meridian Oil Inc. Tonto 23 Well No. 1 located in Unit B of Section 23, Township

18 South, Range 34 East, NMPM. It was completed June 6, 1992, in the Bone

Spring formation. The top of the perforations is at 9,681 feet.

Pool boundary outlined in red.

Proposed pool extension outlined in green. Section 23: NE/4



PURPOSE: One completed oil well capable of producing.

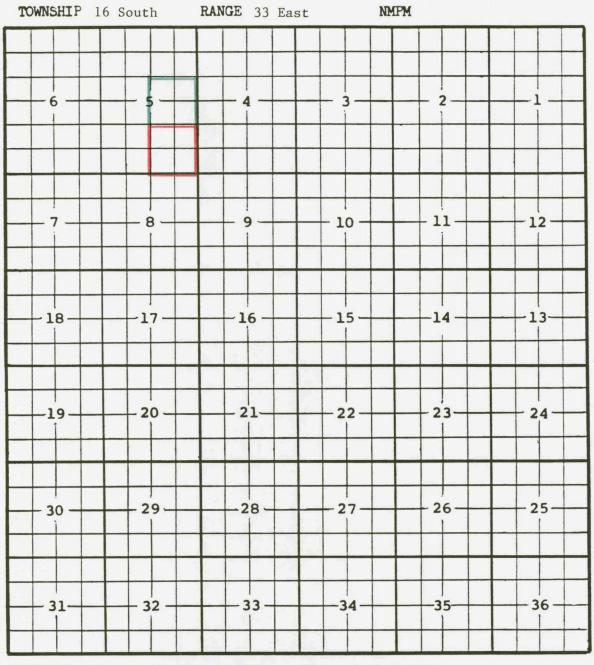
H. L. Brown Jr. Lovelady State Well No. 1 located in Unit E of Section 15,

Township 15 south, Range 32 East, NMPM. It was completed October 17, 1985,

in the Wolfcamp formation. The top of the perforations is at 9,812 feet.

Pool bour	ndary	outlined in red.				
Proposed	pool	extension outlined in gree	n. Section 1	5:	W/2	
	- 31		Section 1	6:	SE/4	

POOL ARAB-C-SAN ANDRES



PURPOSE: One completed oil well capable of producing.

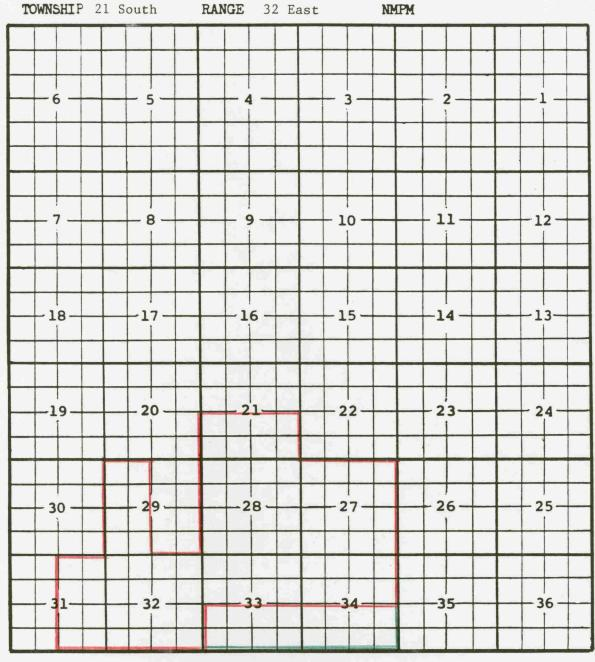
Yates Petroleum Corporation Juandell ALG Well No. 1 located in Unit P of Section 5, Township 16 South, Range 33 East, NMPM. It was completed August 1, 1992, in the San Andres formation. The top of the perforations is at 5,677 feet.

Poo1	boundary	outlined	in	red.				
------	----------	----------	----	------	--	--	--	--

Proposed pool extension outlined in green. Section 5: Lots 9, 10, 15 and 16

POOL

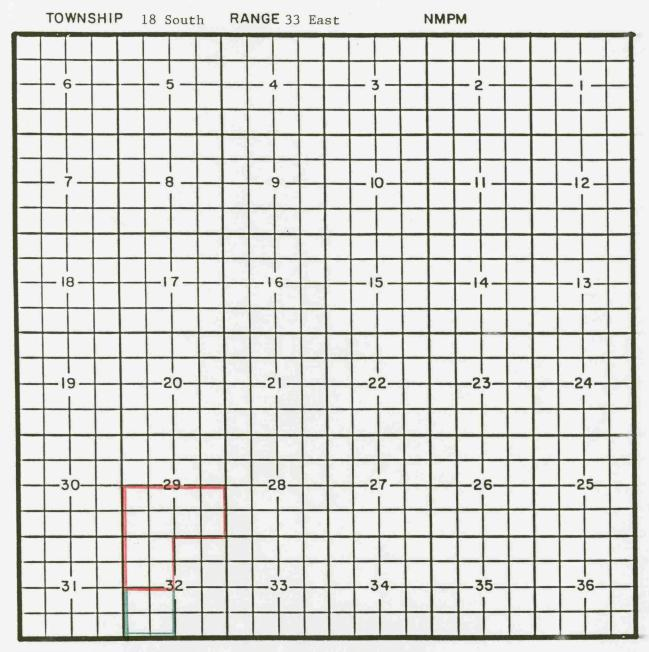
BILBREY-MORROW GAS



PURPOSE: One completed gas well capable of producing.

Phillips Petroleum Company bilbrey 34 Federal Com Well No. 1 located in Unit N of Section 34, Township 21 South, Range 32 East, NMPM. It was completed March 24, 1992, in the Morrow formation. The top of the perforations is at 14,467 feet.

Pool boundary outlined in red.		
Proposed pool extension outlined in green.	Section 33:	S/2
	Section 34:	S/2



PURPOSE: One completed oil well capable of producing.

Chi Operating Inc. Bison State Well No. 1 located in Unit L of Section 32,

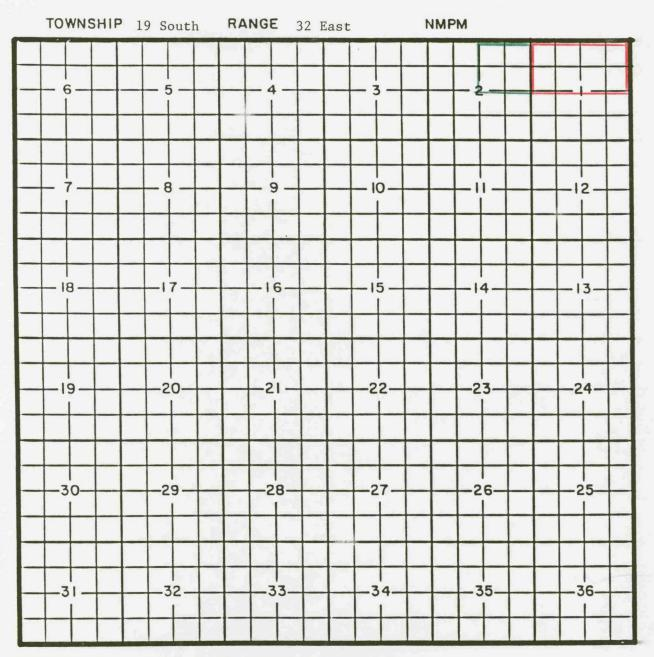
Township 18 South, Range 33 East, NMPM. It was completed May 23, 1992, in

the Queen formation. The top of the perforations is at 4,448 feet.

Pool boundary outlined in red.

Proposed pool extension outlined in green. Section 32: SW/4

POOL BUFFALO-YATES



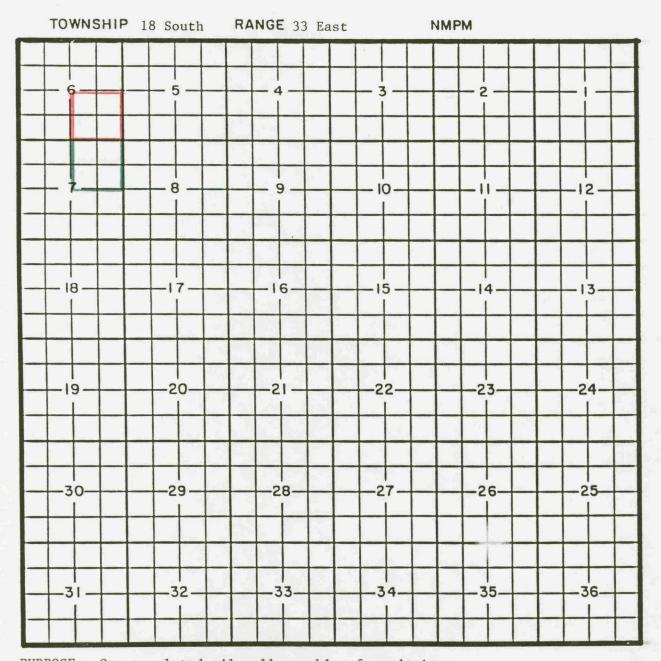
PURPOSE: One completed oil well capable of producing.

Mitchell Energy Corporation Cochise 2 State Well No. 1 located in Unit H of Section 2, Township 19 South, Range 32 East, NMPM. It was completed August 9, 1992, in the Yates formation. The top of the perforations is at 3,440 feet.

Pool boundary outlined in red.

Proposed pool extension outlined in green. Section 2: NE/4

POOL CORBIN-BONE SPRING



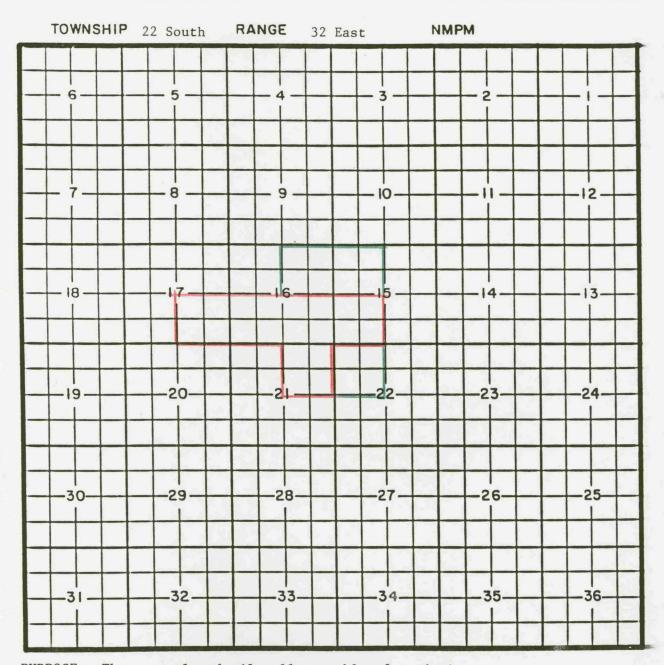
PURPOSE: One completed oil well capable of producing.

Southland Royalty Company West Corbin Federal Well No. 30 located in Unit H of Section 7, Township 18 South, Range 33 East, NMPM. It was completed June 27, 1992, in the Bone Spring formation. The top of the perforations is at 9,914 feet.

Pool boundary outlined in red.

Proposed pool exter on outlined in green. Section 7: NE/4

POOL EAST LIVINGSTON RIDGE-DELAWARE



PURPOSE: Three completed oil wells capable of producing.

Strata Prod. Co. Paisano Fed #1-E, 15-22-32 Completed 4/22/92. Top Perfs 7,278 ft.

Yates Petro Corp. Kiwi AKX St #3-H, 16-22-32 Completed 6/28/92. Top perfs 7,117 ft.

Strate Brod Co Coroion Fod #2 D 22 22 22 Completed 7/18/02 Ten porfe 6 005 ft

Strata Prod. Co. Cercion Fed #2-D, 22-22-32 Completed 7/18/92. Top perfs 6.995 ft.

Sectio

12:

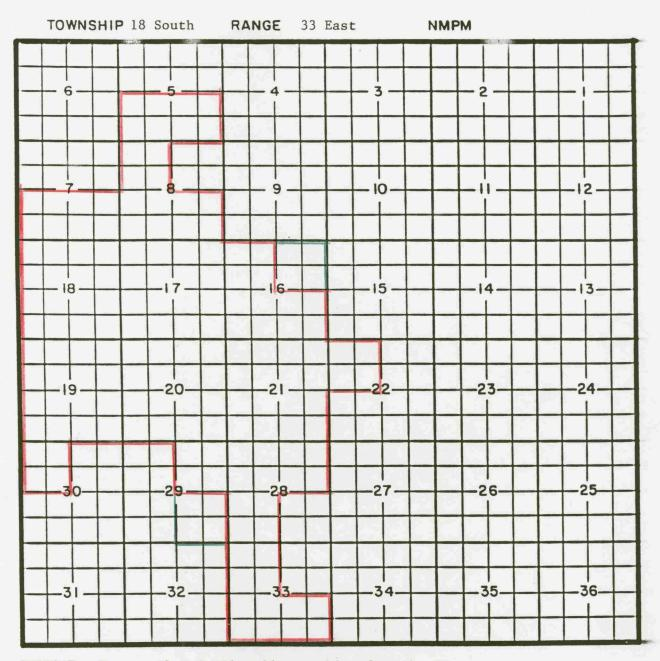
NW/4

Pool boundary outlined in red.

Proposed pool extension outlined in green. Section 15: NW/4

Section 16: NE/4

POOL SOUTH CORBIN-WOLFCAMP



PURPOSE: Two completed oil wells capable of producing.

Meridian Oil Inc. Corbin State Well No. 2 located in Unit H of Section 16, Township

18 South, Range 33 East, NMPM. It was completed June 6, 1992, in the Wolfcamp

formation. The top of the perforations is at 11,202 feet. Matador Operating Co.

Arco Federal 29 Com Well No. 1 located in Unit I of Section 29, Township 18 South,

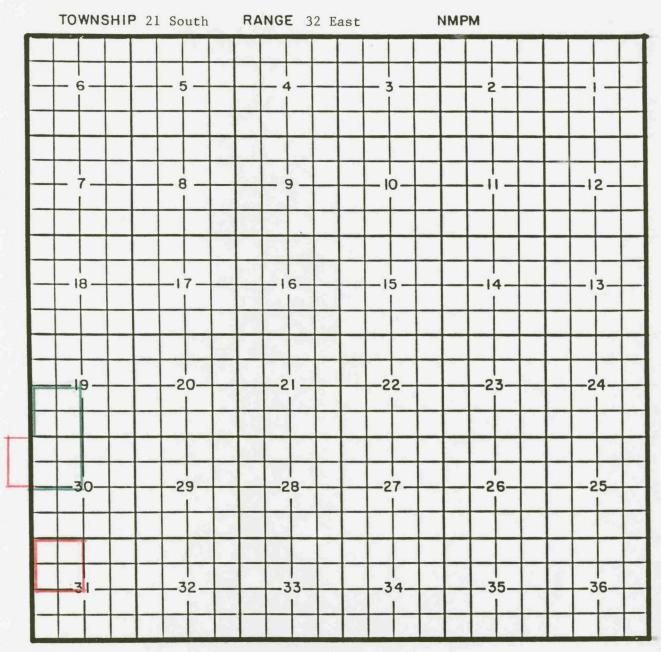
Range 33 East, NMPM. It was completed June 26, 1992, in the Wolfcamp formation.

The top of the perforations is at 11,150 feet.

Pool boundary outl' ad in red.

Proposed pool extension outlined in green. Section 16: NE/4; Section 29: SE/4

POOL LOST TANK-DELAWARE



PURPOSE: One completed oil well capable of producing.

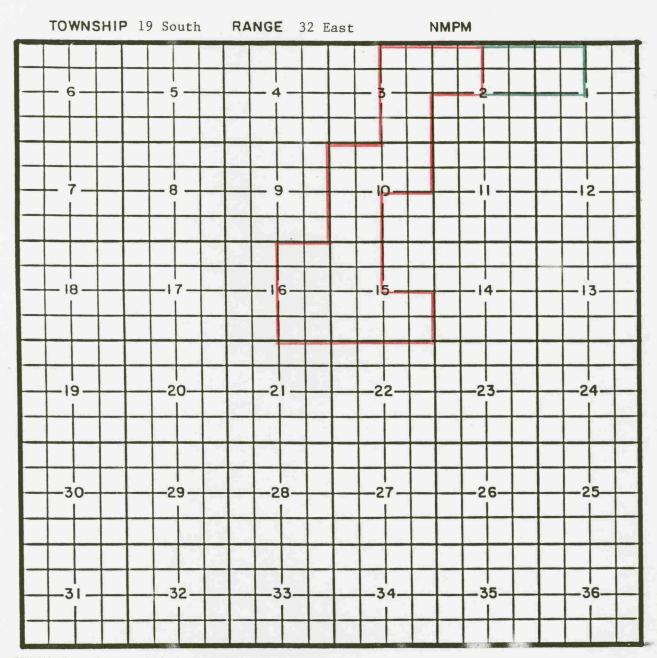
Yates Petroleum Corporation Bonneville AKK Federal Well No. 2 located in Unit M of Section 19, Township 21 South, Range 32 East, NMPM. It was completed June 10, 1992, in the Delaware formation. The top of the perforations is at 6,661 feet.

Pool boundary outlined in red.

Proposed pool exter ion outlined in green. Section 19: SW/4

Section 50: NW/4

COUNTY	LEA	POOL	East	Lusk-Wolfcamp

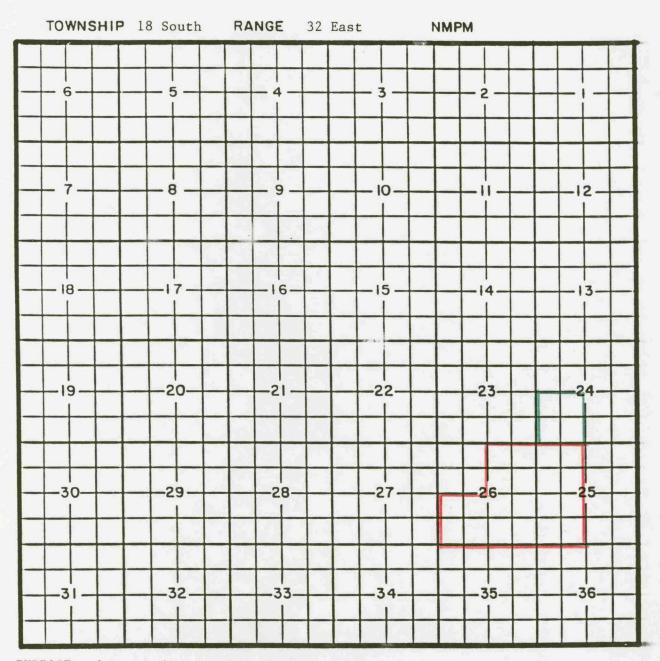


PURPOSE: One completed oil well capable of producing.

Mitchell Energy Corporation Cochise "1" Federal well No. 1 located in Unit E of Section 1, Township 19 South, Range 32 East, NMPM. it was completed July 29, 1992, in the Wolfcamp formation. The top of the perforations is at 11,104 feet.

Pool bour	ndary	outlined :	in red.					
Proposed	pool	extension	outlined i	in green.	Section	1:	NW/4	
	100				Contin).	NE / /	

POOL QUERECHO PLAINS-DELAWARE



PURPOSE: One completed oil well capable of producing.

Marathon Oil Company French Federal Well No. 1 located in Unit M of Section 24,

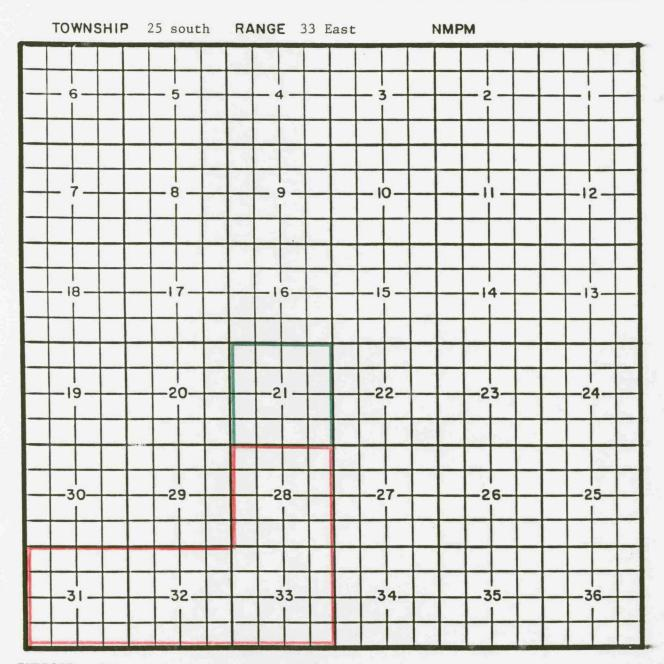
Township 18 South, Range 32 East, NMPM. It was completed March 13, 1992, in

the Delaware formation. The top of the perforations is at 6,650 feet.

Pool boundary outlined in red.

Proposed pool extension outlined in green. Section 24: SW/4

POOL RED HILLS-WOLFCAMP GAS

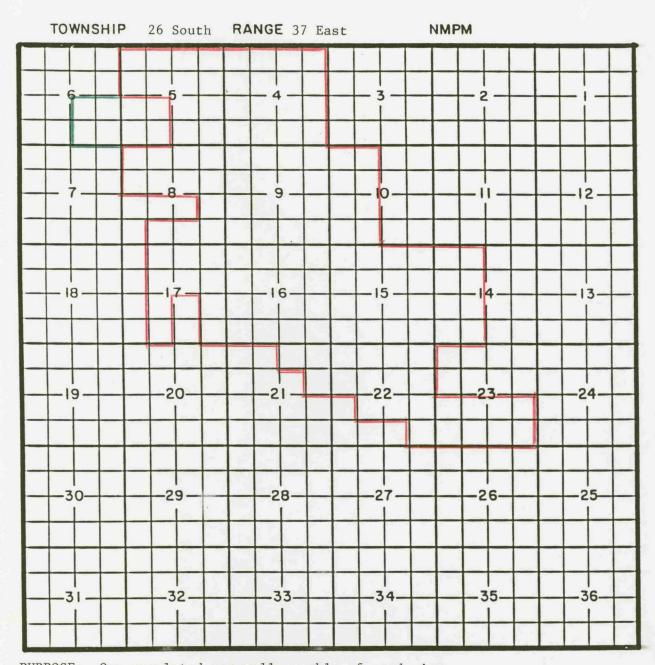


PURPOSE: One completed gas well capable of producing.

Enron Oil & Gas Company Brinninstool 21 Federal Well No. 1 located in Unit O of Section 21, Township 25 south, Range 33 East, NMPM. It was completed July 9, 1992, in the Wolfcamp formation. The top of the perforations is at 13,666 feet.

Pool boundary outlined in red.

Proposed pool exte ion outlined in green. Section 1: All



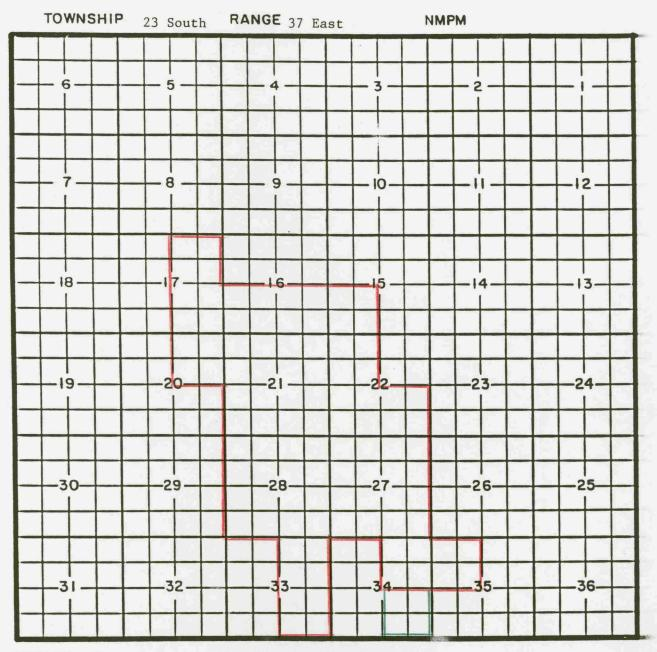
PURPOSE: One completed gas well capable of producing.

Meridian Oil Inc. C. W. Shepherd Federal Well No. 10 located in Unit P of Section 6, Township 26 South, Range 37 East, NMPM. it was completed July 24, 1992, in the Yates formation. The top of the perforations is at 2,861 feet.

Proposed pool extension outlined in green. Section 5: SW/4

Section 6: SE/4

POOL TEAGUE-BLINEBRY



PURPOSE: Two completed oil wells capable of producing.

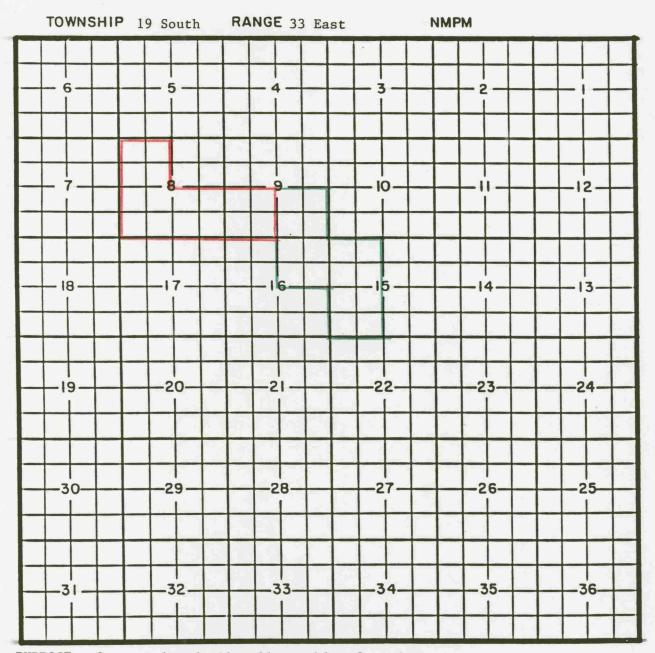
Plains Petroleum Operating Company E.C. Hill D Federal Well No. 6 located in Unit I of Section 34, Township 23 South, Range 37 East, NMPM. It was completed May 10, 1992, in the Blinebry formation. The top of the perforations is at 5,379 feet.

Plains Petroleum Operating Company E.C. Hill "B" Federal Well No. 7 located in Unit J of Section 34, Township 23 South, Range 37 East, NMPM. It was completed

July 23, 1992, in the Blinebry formation. The top of the perforations is at 5,297 f

Proposed pool extension outlined in green. Section 34: SE/4

POOL TONTO-BONE SPRING



PURPOSE: One completed oil well capable of producing.

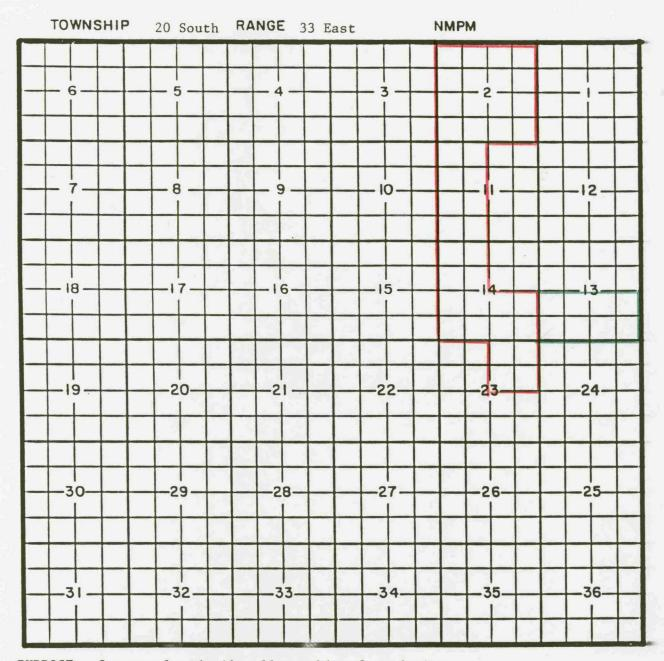
JFG Enterprises Lowell Federal WEll No. 1 located in Unit K of Section 15,

Township 19 South, Range 33 East, NMPM. It was completed May 31, 1992, in
the Bone Spring formation. The top of the perforations is at 9,156 feet.

Pool boundary outlined in red.	
Proposed pool extension outlined in gree	n. Section 9: SE/4
	Section 15: W/2

Section 6: NE/4

POOL TEAS-BONE SPRING



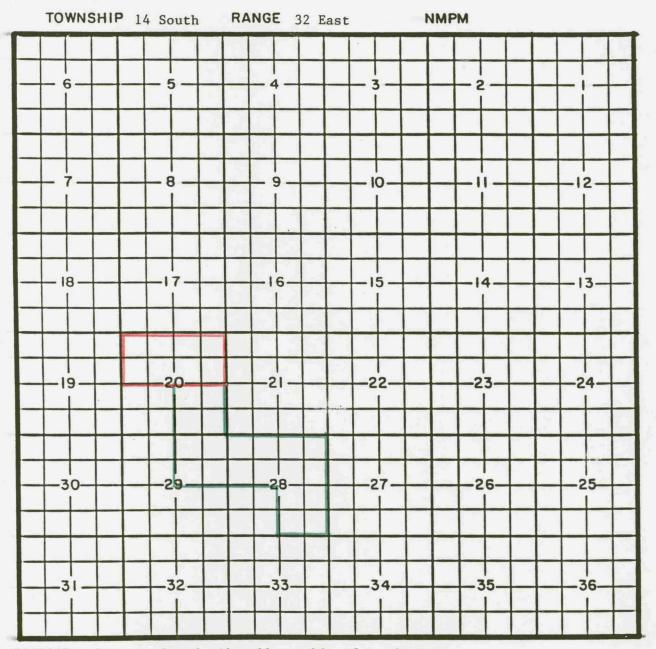
PURPOSE: One completed oil well capable of producing.

Collins & Ware Inc. Sharp Nose Federal Well No. 1 located in Unit J of Section 13, Township 20 South, Range 33 East, NMPM. It was completed June 20, 1992, in the Bone Spring formation. The top of the perforations is at 9,422 feet.

Pool boundary outlined in red.

Proposed pool extension outlined in green. Section 13: S/2

POOL NORTH TULK-WOLFCAMP



PURPOSE: One completed oil well capable of producing.

Yates Petroleum Corporation Tulk VV State Well No. 1 located in Unit I of
Section 28, Township 14 South, Range 32 East, NMPM. It was completed May 27,
1992, in the Wolfcamp formation. The top of the perforations is at 9,312 feet.

Pool boundary outlined in red.		
Proposed pool extension outlined in green	. Section 20:	SE/4
	Section 28:	E/2 and NW/4
	Section):	NE/4