
# CAMPBELL, CARR, BERGE 8 SHERIDAN, P.A.

LAWYERS

MICHAEL B. CAMPBELL
WILLIAM F. CARR
BRADFORD C. BERGE
MARK F. SHERIDAN
WILLIAM P. SLATTERY

PATRICIA A. MATTHEWS MICHAEL H. FELDEWERT DAVID B. LAWRENZ

> JACK M. CAMPBELL OF COUNSEL



JEFFERSON PLACE

SUITE 1 - 110 NORTH GUADALUPE
POST OFFICE BOX 2208

SANTA FE, NEW MEXICO 87504-2208

TELECOPIER: (505) 988-4421
TELECOPIER: (505) 983-6043

July 19, 1993

10791

# HAND-DELIVERED

William J. LeMay, Director Oil Conservation Division New Mexico Department of Energy, Minerals and Natural Resources State Land Office Building Santa Fe, New Mexico 87503

Re: Application of Yates Petroleum Corporation for an Unorthodox Gas Well

Location, Eddy County, New Mexico

Dear Mr. LeMay:

Enclosed in triplicate is the Application of Yates Petroleum Corporation in the above-referenced case as well as a copy of a legal advertisement. Yates Petroleum Corporation respectfully requests that this matter be placed on the docket for the August 12, 1993 Examiner hearings.

Very truly yours,

WILLIAM F. CARR

WFC:mlh Enclosures

cc w/enc.:

Mr. Robert Bullock

Yates Petroleum Corporation

105 South Fourth Street Artesia, New Mexico 88210 CASE \_\_\_\_\_:


Application of Yates Petroleum Corporation for an unorthodox gas well location, Eddy County, New Mexico. Applicant seeks approval to drill its Beauregard ANP State Com No. 1 Well to the Morrow formation, Illinois Camp-Morrow Gas Pool, at an unorthodox location 660 feet from the North line and 1980 feet from the East line (Unit B) of Section 14, Township 18 South, Range 27 East, N.M.P.M., Eddy County, New Mexico. The E/2 of said Section 14 is to be dedicated to the well. Applicant further requests approval of the unorthodox location as to all prospective pools or formations including but not limited to the Morrow spaced on 320-acres. Said well is located approximately \_\_\_ miles \_\_\_\_\_ of \_\_\_\_\_, New Mexico.

#### BEFORE THE

#### OIL CONSERVATION DIVISION

NEW MEXICO DEPARTMENT OF ENERGY, MINERALS AND NAT

IN THE MATTER OF THE APPLICATION OF YATES PETROLEUM CORPORATION FOR AN UNORTHODOX GAS WELL LOCATION, EDDY COUNTY, NEW MEXICO.



# **APPLICATION**

COMES NOW YATES PETROLEUM CORPORATION, through its undersigned attorneys, and hereby makes application for an order approving an unorthodox well location, and in support thereof states:

- 1. Applicant is the operator of the E/2 of Section 14, Township 18 South, Range 27 East, N.M.P.M., Eddy County, New Mexico and proposes to drill its Beauregard ANP State Com No. 1 Well in the Abo, Cisco, Canyon, Strawn, Atoka and Morrow formations, Illinois Camp-Morrow Gas Pool at an unorthodox location 660 feet from the North line and 1980 feet from the East line in Unit B of said Section 14.
- 2. Applicant seeks an exception to the Division's well location requirements to permit the drilling of said well to an approximate depth of 10,500 feet to test all formations to the base of the Morrow formation at the above-described location.
- 3. A standard 320-acre proration unit comprised of the E/2 of said Section 14 should be dedicated to the well.
- 4. Approval of this application will afford Applicant the opportunity to produce its just and equitable share of the gas in the Abo, Wolfcamp and Pennsylvanian formations and will otherwise be in the best interest of the conservation, the protection of correlative

rights and the prevention of waste.

WHEREFORE, Applicant requests that this matter be set for hearing before a duly appointed Examiner of the Oil Conservation Division on August 12, 1993, that notice be given as required by law and the rules of the Division, and that the Division enter its order granting this application and providing such other relief as is proper.

Respectfully submitted,

CAMPBELL, CARR, BERGE & SHERIDAN, P.A.

WILLIAM F. CARR

Post Office Box 2208

Santa Fe, New Mexico 87504 Telephone: (505) 988-4421


ATTORNEYS FOR YATES PETROLEUM CORPORATION

#### BEFORE THE

#### OIL CONSERVATION DIVISION

NEW MEXICO DEPARTMENT OF ENERGY, MINERALS AND NATURAL RESOURCES

IN THE MATTER OF THE APPLICATION OF YATES PETROLEUM CORPORATION FOR AN UNORTHODOX GAS WELL LOCATION, EDDY COUNTY, NEW MEXICO.



# **APPLICATION**

COMES NOW YATES PETROLEUM CORPORATION, through its undersigned attorneys, and hereby makes application for an order approving an unorthodox well location, and in support thereof states:

- 1. Applicant is the operator of the E/2 of Section 14, Township 18 South, Range 27 East, N.M.P.M., Eddy County, New Mexico and proposes to drill its Beauregard ANP State Com No. 1 Well in the Abo, Cisco, Canyon, Strawn, Atoka and Morrow formations, Illinois Camp-Morrow Gas Pool at an unorthodox location 660 feet from the North line and 1980 feet from the East line in Unit B of said Section 14.
- 2. Applicant seeks an exception to the Division's well location requirements to permit the drilling of said well to an approximate depth of 10,500 feet to test all formations to the base of the Morrow formation at the above-described location.
- 3. A standard 320-acre proration unit comprised of the E/2 of said Section 14 should be dedicated to the well.
- 4. Approval of this application will afford Applicant the opportunity to produce its just and equitable share of the gas in the Abo, Wolfcamp and Pennsylvanian formations and will otherwise be in the best interest of the conservation, the protection of correlative

rights and the prevention of waste.

WHEREFORE, Applicant requests that this matter be set for hearing before a duly appointed Examiner of the Oil Conservation Division on August 12, 1993, that notice be given as required by law and the rules of the Division, and that the Division enter its order granting this application and providing such other relief as is proper.

Respectfully submitted,

CAMPBELL, CARR, BERGE & SHERIDAN, P.A.

y: William C

Post Office Box 2208

Santa Fe, New Mexico 87504

Telephone: (505) 988-4421


ATTORNEYS FOR YATES PETROLEUM CORPORATION

#### BEFORE THE

#### OIL CONSERVATION DIVISION

NEW MEXICO DEPARTMENT OF ENERGY, MINERALS AND

IN THE MATTER OF THE APPLICATION OF YATES PETROLEUM CORPORATION FOR AN UNORTHODOX GAS WELL LOCATION, EDDY COUNTY, NEW MEXICO.



# **APPLICATION**

COMES NOW YATES PETROLEUM CORPORATION, through its undersigned attorneys, and hereby makes application for an order approving an unorthodox well location, and in support thereof states:

- 1. Applicant is the operator of the E/2 of Section 14, Township 18 South, Range 27 East, N.M.P.M., Eddy County, New Mexico and proposes to drill its Beauregard ANP State Com No. 1 Well in the Abo, Cisco, Canyon, Strawn, Atoka and Morrow formations, Illinois Camp-Morrow Gas Pool at an unorthodox location 660 feet from the North line and 1980 feet from the East line in Unit B of said Section 14.
- 2. Applicant seeks an exception to the Division's well location requirements to permit the drilling of said well to an approximate depth of 10,500 feet to test all formations to the base of the Morrow formation at the above-described location.
- 3. A standard 320-acre proration unit comprised of the E/2 of said Section 14 should be dedicated to the well.
- 4. Approval of this application will afford Applicant the opportunity to produce its just and equitable share of the gas in the Abo, Wolfcamp and Pennsylvanian formations and will otherwise be in the best interest of the conservation, the protection of correlative

rights and the prevention of waste.

WHEREFORE, Applicant requests that this matter be set for hearing before a duly appointed Examiner of the Oil Conservation Division on August 12, 1993, that notice be given as required by law and the rules of the Division, and that the Division enter its order granting this application and providing such other relief as is proper.

Respectfully submitted,

CAMPBELL, CARR, BERGE & SHERIDAN, P.A.

WILLIAM F. CARR

Post Office Box 2208

Santa Fe, New Mexico 87504

Telephone: (505) 988-4421

ATTORNEYS FOR YATES PETROLEUM CORPORATION