

MAP: LOWER STRAWN Porosity > 4%(d) C.l. 20'

BEFORE THE
OIL CONSERVATION DIVISION
Santa Fe, New Mexico

Case Nos. <u>11023, 11024, 11025 and 11026</u> (Consolidated) Exhibit No. <u>1</u>

Submitted by: AnSon Gas Corporation
Hearing Date: July 21, 1994

Exhibits 1 through 6 Complete Set

OD PROSPECT

ANIOONI

SE/4 NW/4 Section 33-16S-38E Lea County, New Mexico Case No. 11023 Mary 33 #1

Mineral Owners	Net Acres Leased	Percentage
Loma, Inc.	2.0000	5.0000
Bank of Oklahoma, Trustee	0.5000	1.2500
Bank of Oklahoma, Trustee	0.5000	1.2500
W.B. Collins	0.7500	1.8750
Paul L. Davis, Jr.	0.3750	0.9375
F. Ferrell Davis	0.3750	0.9375
American Exploration Company et al.	8.8334	22.0834
Virginia P. Selby	0.5000	1.2500
Hurley Oil Properties	1.8750	4.6875
Robert G. Anderson Trust	1.8750	4.6875
Kent C. Phipps Trust	0.5000	1.2500
Mary Elizabeth Roelke Trust	0.3080	0.7700
Boatmans Trustee - L. Randolph	0.3080	0.7700
Rollins M. & Amalie L. Koppel	0.0469	0.1172
Robert D. Snow Trust	0.3240	0.8100
Pacific Enterprises	0.6667	1.6667
Ruth T. Skaggs	0.0469	0.1172
Ann Steirnberg Stone	0.0469	0.1172
Dick C. Milam & Joyce H. Milam	0.2500	0.6250
W.C. Kimball Estate	0.0667	0.1667
David Thomas Ingram	0.7500	1.8750
Universal Resources Corporation	2.0000	5.0000
Barbara Sue Beller	0.7500	1.8750
Dannie A. Carter	0.0469	0.1172
J.S. Martin	2.0000	5.0000
✓ Wood Oil Company	10.0000	25.0000
	35.6942	89.2355

X - Committed

Mineral Owners	Net Acres Unleased	<u>Percentage</u>
Paul Balbaud (also NWC Gossett) V	0.0500	0.1250
W. Wayne Gill and Merle Gill	0.2500	0.6250
(Leased by Smith-Clement)		
√The Imperial Trusts Company of Canada	0.0667	0.1666
✓ Jack M. Hawkins	0.0667	0.1666
E. Lila Snow	0.0600	0.1500
Melinda Investment Corp.	3.5625	8.9063
Charla Brace Green	0.2500	0.6250
,	4.3058	10.7645
	4.3030	10.7045

BEFORE THE OIL CONSERVATION DIVISION

Santa Fe, New Mexico

Case Nos. <u>11023, 11024, 11025 and 11026</u> (Consolidated) Exhibit No. <u>2</u>

Submitted by: AnSon Gas Corporation
Hearing Date: July 21, 1994

V - Address Un Knowns

NE/4 SW/4 Section 33-16S-38E Lea County, New Mexico Case No. 11024 Lawrence 33 #1

Mineral Owners	Net Acres Leased	Percentage
Robert D. Snow Trust	0.3240	0.8100
Ann Stiernberg Stone	0.0469	0.1173
Hurley Oil Properties	1.8750	4.6875
Loma, Inc.	2.0000	5.0000
Bank of Oklahoma, Inc.	0.5000	1.2500
Bank of Oklahoma, Inc.	0.5000	1.2500
W.B. Collins	0.7500	1.8750
Paul L. Davis, Jr.	0.3750	0.9375
F. Ferrel Davis	0.3750	0.9375
Kent C. Phipps Trust	0.5000	1.2500
American Exploration Company et al.	8.8333	22.0833
Ruth T. Skaggs	0.0469	0.1173
Rollins M. & Amalie L. Koppel	0.0469	0.1173
Virginia P. Selby	0.5000	1.2500
Robert G. Anderson Trust	1.8750	4.6875
Mary Elizabeth Roelke Trust	0.3080	0.7700
Boatmans Trustee - L. Randolph	0.3080	0.7700
Pacific Enterprises	0.6666	1.6665
Dick C. Milam & Joyce H. Milam	0.2500	0.6250
W.C. Kimball Estate	0.0667	0.1668
David Thomas Ingram	0.6250	1.5625
Universal Resources Corporation	2.0000	5.0000
Barbara Sue Beller	0.6250	1.5625
Pauline M. Reeser Trust	1.0000	2.5000
Dannie A. Carter	0.0469	0.1173
J.S. Martin	1.0000	2.5000
Wood Oil Company	10.0000	25.0000
	35.4442	88.6105

Mineral Owners	Net Acres Unleased	Percentage
Paul Balbaud	0.0500	0.1250
W. Wayne Gill & Merle Gill (Leased by Smith-Clement)	0.2500	0.6250
The Imperial Trusts Company of Canada	0.0666	0.1665
Jack M. Hawkins	0.0667	0.1668
E. Lila Snow	0.0600	0.1500
Melinda Investment Corp.	3.5625	8.9063
Charla Brace Green	0.5000	1.2500
	4.5558	11.3895

NW/4 SE/4 Section 33-16S-38E Lea County, New Mexico Case No. 11025 Arthur 33 #1

Mineral Owners	Net Acres Leased	<u>Percentage</u>
Loma, Inc.	2.0000	5.0000
Bank of Oklahoma, Trustee	0.5000	1.2500
Bank of Oklahoma, Trustee	0.5000	1.2500
W.B. Collins	0.7500	1.8750
Paul L. Davis, Jr.	0.3750	0.9375
F. Ferrell Davis	0.3750	0.9375
American Exploration Company et al.	8.8334	22.0834
Virginia P. Selby	0.5000	1.2500
Hurley Oil Properties	1.8750	4.6875
Robert G. Anderson Trust	1.8750	4.6875
Kent C. Phipps Trust	0.5000	1.2500
Mary Elizabeth Roelke Trust	0.3080	0.7700
Boatmans Trustee - L. Randolph	0.3080	0.7700
Rollins M. & Amalie L. Koppel	0.0469	0.1172
Robert D. Snow Trust	0.3240	0.8100
Pacific Enterprises	0.6667	1.6667
Ruth T. Skaggs	0.0469	0.1172
Ann Steirnberg Stone	0.0469	0.1172
Dick C. Milam & Joyce H. Milam	0.2500	0.6250
W.C. Kimball Estate	0.0667	0.1667
David Thomas Ingram	0.7500	1.8750
Universal Resources Corporation	2.0000	5.0000
Barbara Sue Beller	0.7500	1.8750
Dannie A. Carter	0.0469	0.1172
J.S. Martin	2.0000	5.0000
Wood Oil Company	10.0000	25.0000
	35.6942	89.2355

Mineral Owners	Net Acres Unleased	<u>Percentage</u>
Paul Balbaud	0.0500	0.1250
W. Wayne Gill and Merle Gill (Leased by Smith-Clement)	0.2500	0.6250
The Imperial Trusts Company of Canada	0.0667	0.1666
Jack M. Hawkins	0.0667	0.1666
E. Lila Snow	0.0600	0.1500
Melinda Investment Corp.	3.5625	8.9063
Charla Brace Green	0.2500	0.6250
	4,3058	10.7645

ANSON COMPANY ESTIMATE OF COSTS AND AUTHORIZATION FOR EXPENDITURE

AFE#	1	Well Name and	d Number		LAWRENCE 33	#1	
Location	NE/4 SW/4 S	EC 33-16S-38E	County	LEA		State NE	W MEXICO
Prospect	Wood				Operator	ANSON COMPAN	IY
Project	Drill, Complet	te and Equip an 11,8	800' Strawn	Oil Well	-		
Date	6/28/94		AFE	Prepared B	J.C. NORTHCU	П	
	· · · · · · · · · · · · · · · · · · ·				Dry Hole	Completion	Takal
DRILLING ANI	O COMPLETION IN	ITANGIBLES			(721)	(731)	Total
002 Location a	nd Road Constructi	on			20,000		20,000
003 Damages	and Surveying				8,000		8,000
004 Mobilizatio	n, Demobilization						-
006 Daywork		11,800' @ \$16.50/ft + 3	3 days @ 4500/	/day	194,700	13,500	208,200
008 Cementing	Services				25,000	10,000	35,000
010 Formation	Testing	2 DST's			8,000		8,000
012 Wireline Se	ervices				25,000	10,000	35,000
014 Geological					5,000		5,000
	Solids Disposal			 			
016 Mud and C	hemicals				16,700	2,500	19,200
018 Trucking				-	5,000	5,000	10,000
019 Overhead					4,000	3,000	7,000
020 Field Supe					5,000	5,000	10,000
022 Contract S	ervices				8,000	7,000	15,000
024 Drill Bits 026 Fuel and U	Hilitiaa	Incl. Water			4 500	4 500	0.000
}					4,500	4,500	9,000
028 Completion 030 Rentals	i Onk	7 days @ \$1500/day			5,000	10,500	10,500
	stem Equipment				5,000	8,000	13,000
032 Stimulation						13,000	13,000
034 Tubular Ins					5,000	5,000	10,000
035 Inspect an	•		<u> </u>		3,000	3,000	10,000
038 Miscellane	•				5,000	5,000	10,000
042 Plug and A	Abandon						
	TOTAL DRILLI	IG AND COMPLETION	INTANGIBLES	3:	343,900	102,000	445,900
					Dry Hole	Completion	Total
TANGIBLE EC	UIPMENT				(725)	(735)	I Otal
002 Conductor				-	4,000		4,000
003 Short Surf	ace Csg	13-3/8" @ 450'			9,000		9,000
004 Long Surfa	ace Csg	9-5/8" @ 4500'	· · · · · · · · · · · · · · · · · · ·		67,500		67,500
005 Intermedia	te						
006 Drilling Lin	er						
007 Tieback							
008 Production	•	5-1/2" @ 11,800'				94,400	94,400
009 Production	Liner						
010 Tubing		2-3/8" @ 11,700'				41,000	41,000
012 Wellhead I					7,500	15,000	22,500
l	surface Equipment	-				7,500	7,500
	ollable Equipment				Supervision of the second section of the second	2,500	2,500
•	pment & Facilities				5 000	45,000	45,000
030 Miscellane	ous				5,000	10,000	15,000
1	20 2 T T	ODE WIFE					
_		ORE THE	ION				
C		VATION DIVIS	ION	<u></u>			
	Sama F	e, New Mexico			93,000	215,400	308,400
Coco	Joe 11022	11024, 11025 and	1 11026				
Case I	Nos. <u>11023,</u> (Consolida)		o. 3	s:	\$436,900	\$317,400	\$754,300
	(Consolida	LAMBOUT IN	- · <u></u>				
		on Gas Corporat	tion		_ Date:		
Hear	ing Date:	July 21, 1994	<u> </u>				

ANSON COMPANY ESTIMATE OF COSTS AND AUTHORIZATION FOR EXPENDITURE

AFE#	1	Well Name a	and Number	ARTHUR 33 #	1	
Location	NW/4 E/4 S	 ec 33-16S-38E	County Lea		State N	lew Mexico
Prospect	Wood		 	Operator	AnSon —	
Project		ete and Equip an 1	1,800' Strawn Oil Well	_		
Date	7/8/94	oto una Equip un i	AFE Prepared By	J.C. Northcutt		
Dale			AFE Plepaled by	J.C. NOTTHEULE		
				Dry Hole	Completion	Total
	DCOMPLETION			(721)	(731)	
	nd Road Construc	tion		20,000		20,000
003 Damages	and Surveying n, Demobilization			8,000		8,000
004 Mobilizatio	iii, Deiliobilizatioii		+ 3 days @ 4500/day	194,700	13,500	208,200
008 Cementing	Services	11,000 @ \$10.50/1	· o days @ +ooo/day	25,000	10,000	35,000
010 Formation		2 DST's		8,000	10,000	8,000
012 Wireline S				25,000	10,000	35,000
014 Geological	Services			5,000		5,000
015 Liquid and	Solids Disposal					
016 Mud and C	Chemicals			16,700	2,500	19,200
018 Trucking				5,000	5,000	10,000
019 Overhead				4,000	3,000	7,000
020 Field Supe	ervision			5,000	5,000	10,000
022 Contract S	ervices			8,000	7,000	15,000
024 Drill Bits						
026 Fuel and U	Jtilities	Incl. Water		4,500	4,500	9,000
028 Completion	n Unit	7 days @ \$1500/da	у		10,500	10,500
030 Rentals				5,000	8,000	13,000
-	stem Equipment				40.000	40.000
032 Stimulation				5 000	13,000	13,000
034 Tubular in:	-			5,000	5,000	10,000
035 Inspect an 038 Miscellane				5,000	5.000	10,000
042 Plug and A				3,000	5,000	10,000
		,			<u> </u>	
	TOTAL DRILL	ING AND COMPLETIC	ON INTANGIBLES:	343,900	102,000	445,900
				Der Holo	Completion	Total
TANGIBLE EC	QUIPMENT			Dry Hole (725)	Completion (735)	lotai
002 Conductor				4,000		4,000
003 Short Surf	ace Csg	13-3/8" @ 450'		9,000		9,000
004 Long Surfa	ace Csg	9-5/8" @ 4500'		67,500		67,500
005 Intermedia	ite					
006 Drilling Lin	er					
007 Tieback						
008 Production	n Csg	5-1/2" @ 11,800'			94,400	94,400
009 Production	n Liner		· · · · · · · · · · · · · · · · · · ·			
010 Tubing		2-3/8" @ 11,700'			41,000	41,000
012 Wellhead				7,500	15,000	22,500
	surface Equipmer				7,500	7,500
	ollable Equipment				2,500	2,500 45,000
030 Miscellane	ipment & Facilities			5,000	45,000 10,000	15,000
OSO WISCEIIANE	;ous			3,000	10,000	10,000
	TOTAL EQUIP	MENT COSTS:		93,000	215,400	308,400
						a Tables (1981)
		Т	OTAL WELL COSTS:	\$436,900	\$317,400	\$754,300
Approved B	у			Date:		
Company N	lame					

ANSON COMPANY ESTIMATE OF JOSTS AND AUTHORIZATION FOR EAPENDITURE

Dry Hole (731) (731) Drilling AND COMPLETION INTANCIBLES (721) (731) Drilling AND COMPLETION INTANCIBLES (721) (731) Drilling AND COMPLETION INTANCIBLES (731) Dry Hole (731) (731) Dry Mole and Commission (731) Dry Mole Cementing Services (731) Dry Mole Services (731) Dr	AFE#	2	Well Name	and Number		MARY 33 #1		
Drill	Location	NW/4 Sec. 3	33-16S-38E	County	LEA		State NE	W MEXICO
Date 6/20/94 AFE Prepared By J.C. NORTHCUTT Total Completion (731) Total (Prospect	Wood				Operator	ANSON COMPAN	IY
Date Si20/94 AFE Prepared By J.C. NORTHCUTT	Project	Drill, Comple	ete and Equip an	11,800' Straw	n Oil Well	-		
DRILLING AND COMPLETION INTANCIBLES 721 723	Date	6/20/94		AFE	Prepared B	y J.C. NORTHCUTT		
DRILLING AND COMPLETION INTANOIBLES 721 723 723 723 723 723 723 723 723 723 723 723 723 723 723 723 723 723 723 723 723 723 723 723 723 723 723 723 723 723 723 723 723 723 723 723 723 723 723 723 723 723 723 723 723 723 723 723 723 723 723 723 723 723 723 723 723 723 723 723 723 723 723 723 723 723 723 723 723 723 723 723 723 723 723 723 723 723 723 723 723 723 723 723 723 723 723 723 723 723 723 723 723 723 723 723 723 723 723 723 723 723 723 723 723 723 723 723 723 723 723 723 723 723 723 723 723 723 723 723 723 723 723 723 723 723 723 723 723 723 723 723 723 723 723 723 723 723 723 723 723 723 723 723 723 723 723 723 723 723 723 723 723 723 723 723 723 723 723 723 723 723 723 723 723 723 723 723 723 723 723 723 723 723 723 723 723 723 723 723 723 723 723 723 723 723 723 723 723 723 723 723 723 723 723 723 723 723 723 723 723 723 723 723 723 723 723 723 723 723 723 723 723 723 723 723 723 723 723 723 723 723 723 723 723 723 723 723 723 723 723 723 723 723 723 723 723 723 723 723 723 723 723 723 723 723 723 723 723 723 723 723 723 723 723 723 723 723 723 723 723 723 723 723 723 723 723 723 723 723 723 723 723 723 723 723 723 723 723 723 723 723 723 723 723 723 723 723 723 723 723 723 723 723 723 723 723 723 723 723 723 723 723 723 723 723 723 723 723 723 723 723 723 723 723 723 723 723 723 723 723 723 723 723 723 723 723 723 723 723 723 723 723 723 72					·	Dry Hole	Completion	Total
300 Damages and Surveying 8,000 8,000 8,000 8,000 10,000 13,500 208,000 208,000 208,000 208,000 208,000 208,000 208,000 208,000 208,000 208,000 208,000 208,000 208,000 208,000 208,000 208,000 208,000 208,000 208,000 208,000 208,000 208,000 208,000 208,000 208,000 208,000 208,000 208,000 208,000 208,000 208,000 208,000 208,000 208,000 208,000 208,000 208,000 208,000 208,000 208,000 208,000 208,000 208,000 208,000 208,000 208,000 208,000 208,000 208,000 208,000 208,000 208,000 208,000 208,000 208,000 208,000 208,000 208,000 208,000 208,000 208,000 208,000 208,000 208,000 208,000 208,000 208,000 208,000 208,000 208,000 208,000 208,000 208,000 208,000 208,000 208,000 208,000 208,000 208,000 208,000 208,000 208,000 208,000 208,000 208,000 208,000 208,000 208,000 208,000 208,000 208,000 208,000 208,000 208,000 208,000 208,000 208,000 208,000 208,000 208,000 208,000 208,000 208,000 208,000 208,000 208,000 208,000 208,000 208,000 208,000 208,000 208,000 208,000 208,000 208,000 208,000 208,000 208,000 208,000 208,000 208,000 208,000 208,000 208,000 208,000 208,000 208,000 208,000 208,000 208,000 208,000 208,000 208,000 208,000 208,000 208,000 208,000 208,000 208,000 208,000 208,000 208,000 208,000 208,000 208,000 208,000 208,000 208,000 208,000 208,000 208,000 208,000 208,000 208,000 208,000 208,000 208,000 208,000 208,000 208,000 208,000 208,000 208,000 208,000 208,000 208,000 208,000 208,000 208,000 208,000 208,000 208,000 208,000 208,000 208,000 208,000 208,000 208,000 208,000 208,000 208,000 208,000 208,000 208,000 208,000 208,000 208,000 208,000 208,000 208,000 208,000 208,000 208,000 208,000 208,000 208,000 208,00	DRILLING AND	COMPLETION	INTANGIBLES					lotai
1000 Mobilization 11,800° @ \$16.50/N + 3 days @ 4500/day 194,700 13,500 208	002 Location an	d Road Construc	tion			20,000		20,000
19.00 @ \$16.50/# > 1.00 @ \$16.50/# > 3 days @ \$4500/day	003 Damages a	nd Surveying				8,000		8,000
1986 Cementing Services 25,000 10,000 35,		, Demobilization						-
20 Street 20 20 38 30 30 38 30 30 30 3	<u> </u>	_	11,800' @ \$16.50/	ft + 3 days @ 450	00/day			208,200
12 Wirshine Services 25,000 10,000 35, 114 Geological Services 5,000 5,000 5, 15 Liquid and Solids Disposal 18,700 2,500 19, 15 Nucking 5,000 5,000 10, 15 Overhead 4,000 3,000 7, 15 Overhead 4,000 3,000 7, 16 Contract Services 8,000 5,000 10, 16 Contract Services 8,000 5,000 10, 16 Contract Services 8,000 5,000 10, 17 Contract Services 8,000 5,000 10, 18 Completion Unit 7 days @ \$1500/day 5,000 10, 18 Completion Unit 7 days @ \$1500/day 5,000 10, 18 Completion Unit 7 days @ \$1500/day 5,000 10, 18 Completion Unit 5,000 5,000 10, 18 Completion Unit 5,000 5,000 10, 18 Completion 5,000 5,000 10, 19 Completion 5,000 5,000 10, 10 Co			2 DCT-				10,000	35,000
114 Geological Services 15 (1000 15 15 15 16 16 16 16 16		•	20813				40,000	8,000
116 Liquid and Solids Disposal							10,000	35,000 5,000
116 Mod and Chemicals 116,700 2,500 199 178 Trucking 5,500 5,000 1,000 1,000 1,000 1,000 1,000 1,000 1,000 1,000 1,000 1,000 1,000 1,000 1,000 1,000 1,000 1,000 1,000 1,000 1,000 1,000 1,000 1,000 1,000 1,000 1,000 1,000 1,000 1,000 1,000 1,000 1,000 1,000 1,000 1,000 1,000 1,000 1,000 1,000 1,000 1,000 1,000 1,000 1,000 1,000 1,000 1,000 1,000 1,000 1,000 1,000 1,000 1,000 1,000 1,000 1,000 1,000 1,000 1,000 1,000 1,000 1,000 1,000 1,000 1,000 1,000 1,000 1,000 1,000 1,000 1,000 1,000 1,000 1,000 1,000 1,000 1,000 1,000 1,000 1,000 1,000 1,000 1,000 1,000 1,000 1,000 1,000 1,000 1,000 1,000 1,000 1,000 1,000 1,000 1,000 1,000 1,000 1,000 1,000 1,000 1,000 1,000 1,000 1,000 1,000 1,000 1,000 1,000 1,000 1,000 1,000 1,000 1,000 1,000 1,000 1,000 1,000 1,000 1,000 1,000 1,000 1,000 1,000 1,000 1,000 1,000 1,000 1,000 1,000 1,000 1,000 1,000 1,000 1,000 1,000 1,000 1,000 1,000 1,000 1,000 1,000 1,000 1,000 1,000 1,000 1,000 1,000 1,000 1,000 1,000 1,000 1,000 1,000 1,000 1,000 1,000 1,000 1,000 1,000 1,000 1,000 1,000 1,000 1,000 1,000 1,000 1,000 1,000 1,000 1,000 1,000 1,000 1,000 1,000 1,000 1,000 1,000 1,000 1,000 1,000 1,000 1,000 1,000 1,000 1,000 1,000 1,000 1,000 1,000 1,000 1,000 1,000 1,000 1,000 1,000 1,000 1,000 1,000 1,000 1,000 1,000 1,000 1,000 1,000 1,000 1,000 1,000 1,000 1,000 1,000 1,000 1,000 1,000 1,000 1,000 1,000 1,000 1,000 1,000 1,000 1,000 1,000 1,000 1,000 1,000 1,000 1,000 1,000 1,000 1,000 1,000 1,000 1,000 1,000 1,000 1,000 1,000 1,000 1,000 1,000 1,000 1,000 1,000 1,000 1,000 1,000 1,000 1,000 1,000 1,000 1,000 1,000 1,000 1,000 1,000 1,000 1,000 1,000 1,000 1,000 1,000 1,000 1,000 1,000 1,000 1,000 1,000 1,000 1,000 1,000 1,000 1,000 1,000 1,000 1,000 1,000 1,000 1,000 1,000 1,000 1,000 1,000 1,000 1,000 1,000 1,000 1,000 1,000 1,000 1,000 1,000 1,000 1,000 1,000 1,000 1,000 1,000 1,000 1,000 1,000 1,000 1,000 1,000 1,000 1,000 1,000 1,000 1,000 1,000 1,000 1,000 1,000 1,000 1,000 1,000 1,000 1,000 1,000 1,000 1,000 1,000 1,000 1,000 1,000 1,000 1,000 1,000 1,000 1,000 1,000 1,000						0,000		3,000
1916 Trucking	•	•				16,700	2,500	19,200
2019 Overhead 3,000 3,000 7, 2020 Field Supervision 5,000 5,000 10, 2020 Field Supervision 5,000 7,000 15 224 Onli Bits 224 Onli Bits 224 Onli Bits 225 Onli Bits		· ·						10,000
1020 Field Supervision								7,000
124 Drill Bits 1025 Fuel and Utilities	020 Field Super	vision				5,000		10,000
Total Drilling Incl. Water 4,500 4,500 9, 28 28 29 28 28 28 28 28	022 Contract Se	ervices				8,000	7,000	15,000
10,500 10,500 10,500 10,500 10,500 10,500 10,500 13,500 13,500 13,500 13,500 13,500 13,500 13,500 13,500 13,500 13,500 13,500 13,500 13,500 13,500 13,500 13,500 13,500 13,500 13,500 13,500 13,500 10,500 10,500 10,500 10,500 10,500 10,500 10,500 10,500 10,500 10,500 10,500 10,500 10,500 10,500 10,500 10,500 10,500 10,500 10,500 10,500 10,500 10,500 10,500 10,500 10,500 10,500 10,500 10,500 10,500 10,500 10,500 10,500 10,500 10,500 10,500 10,500 10,500 10,500 10,500 10,500 10,500 10,500 10,500 10,500 10,500 10,500 10,500 10,500 10,500 10,500 10,500 10,500 10,500 10,500 10,500 10,500 10,500 10,500 10,500 10,500 10,500 10,500 10,500 10,500 10,500 10,500 10,500 10,500 10,500 10,500 10,500 10,500 10,500 10,500 10,500 10,500 10,500 10,500 10,500 10,500 10,500 10,500 10,500 10,500 10,500 10,500 10,500 10,500 10,500 10,500 10,500 10,500 10,500 10,500 10,500 10,500 10,500 10,500 10,500 10,500 10,500 10,500 10,500 10,500 10,500 10,500 10,500 10,500 10,500 10,500 10,500 10,500 10,500 10,500 10,500 10,500 10,500 10,500 10,500 10,500 10,500 10,500 10,500 10,500 10,500 10,500 10,500 10,500 10,500 10,500 10,500 10,500 10,500 10,500 10,500 10,500 10,500 10,500 10,500 10,500 10,500 10,500 10,500 10,500 10,500 10,500 10,500 10,500 10,500 10,500 10,500 10,500 10,500 10,500 10,500 10,500 10,500 10,500 10,500 10,500 10,500 10,500 10,500 10,500 10,500 10,500 10,500 10,500 10,500 10,500 10,500 10,500 10,500 10,500 10,500 10,500 10,500 10,500 10,500 10,500 10,500 10,500 10,500 10,500 10,500 10,500 10,500 10,500 10,500 10,500 10,500 10,500 10,500 10,500 10,500 10,500 10,500 10,500 10,500 1	024 Drill Bits							
1330 Rentals	026 Fuel and Ut	ilities	Incl. Water			4,500	4,500	9,000
131 Closed System Equipment 13,000 13,000 13,000 13,000 13,000 13,000 13,000 13,000 13,000 13,000 13,000 10,003 finspect and Repair BHA 13,000 10,0042 Pfug and Abandon 10,000 10,000 10,000 10,000 10,000 10,000 10,000 10,000 10,000 10,000 10,000 10,000 10,000 10,000 10,000 10,000 10,000 10,000 10,000 10,000 10,000 10,000 10,000 10,000 10,000 10,000 10,000 10,000 10,000 10,000 10,000 10,000 10,000 10,000 10,000 10,000 10,000 10,000 10,000 10,000 10,000 10,000 10,000 10,000 10,000 10,000 10,000 10,000 10,000 10,000 10,000 10,000 10,000 10,000 10,000 10,000 10,000 10,000 10,000 10,000 10,000 10,000 10,000 10,000 10,000 10,000 10,000 10,000 10,000 10,000 10,000 10,000 10,000 10,000 10,000 10,000 10,000 10,000 10,000 10,000 10,000 10,000 10,000 10,000 10,000 10,000 10,000 10,000 10,000 10,000 10,000 10,000 10,000 10,000 10,000 10,000 10,000 10,000 10,000 10,000 10,000 10,000 10,000 10,000 10,000 10,000 10,000 10,000 10,000 10,000 10,000 10,000 10,000 10,000 10,000 10,000 10,000 10,000 10,000 10,000 10,000 10,000 10,000 10,000 10,000 10,000 10,000 10,000 10,000 10,000 10,000 10,000 10,000 10,000 10,000 10,000 10,000 10,000 10,000 10,000 10,000 10,000 10,000 10,000 10,000 10,000 10,000 10,000 10,000 10,000 10,000 10,000 10,000 10,000 10,000 10,000 10,000 10,000 10,000 10,000 10,000 10,000 10,000 10,000 10,000 10,000 10,000 10,000 10,000 10,000 10,000 10,000 10,000 10,000 10,000 10,000 10,000 10,000 10,000 10,000 10,000 10,000 10,000 10,000 10,000 10,000 10,000 10,000 10,000 10,000 10,000 10,000 10,000 10,000 10,000 10,000 10,000 10,000 10,000 10,000 10,000 10,000 10,000 10,000 10,000	028 Completion	Unit	7 days @ \$1500/d	ay	. · · <u> </u>			10,500
13,000 13,000 13,000 13,000 13,000 13,000 10,000 10,000 10,000 10,000 10,000 10,000 10,000 10,000 10,000 10,000 10,000 10,000 10,000 10,000 10,000 10,000 10,000 10,000 10,000 10,000 10,000 10,000 10,000 10,000 10,000 10,000 10,000 10,000 10,000 10,000 10,000 10,000 10,000 10,000 10,000 10,000 10,000 10,000 10,000 10,000 10,000 10,000 10,000 10,000 10,000 10,000 10,000 10,000 10,000 10,000 10,000 10,000 10,000 10,000 10,000 10,000 10,000 10,000 10,000 10,000 10,000 10,000 10,000 10,000 10,000 10,000 10,000 10,000 10,000 10,000 10,000 10,000 10,000 10,000 10,000 10,000 10,000 10,000 10,000 10,000 10,000 10,000 10,000 10,000 10,000 10,000 10,000 10,000 10,000 10,000 10,000 10,000 10,000 10,000 10,000 10,000 10,000 10,000 10,000 10,000 10,000 10,000 10,000 10,000 10,000 10,000 10,000 10,000 10,000 10,000 10,000 10,000 10,000 10,000 10,000 10,000 10,000 10,000 10,000 10,000 10,000 10,000 10,000 10,000 10,000 10,000 10,000 10,000 10,000 10,000 10,000 10,000 10,000 10,000 10,000 10,000 10,000 10,000 10,000 10,000 10,000 10,000 10,000 10,000 10,000 10,000 10,000 10,000 10,000 10,000 10,000 10,000 10,000 10,000 10,000 10,000 10,000 10,000 10,000 10,000 10,000 10,000 10,000 10,000 10,000 10,000 10,000 10,000 10,000 10,000 10,000 10,000 10,000 10,000 10,000 10,000 10,000 10,000 10,000 10,000 10,000 10,000 10,000 10,000 10,000 10,000 10,000 10,000 10,000 10,000 10,000 10,000 10,000 10,000 10,000 10,000 10,000 10,000 10,000 10,000 10,000 10,000 10,000 10,000 10,000 10,000 10,000 10,000 10,000 10,000 10,000 10,000 10,000 10,000 10,000 10,000 10,000 10,000 10,000 10,000 10,000 1						5,000	8,000	13,000
1034 Tubular Inspection 5,000 5,000 10, 10, 10, 10, 10, 10, 10, 10, 10, 10, 10, 10, 10, 10, 10, 10, 10, 10, 10, 10, 10, 10, 10, 10, 10, 10, 10, 10, 10, 10, 10, 10, 10, 10, 10, 10, 10, 10, 10, 10, 10, 10, 10, 10, 10, 10, 10, 10, 10, 10, 10, 10, 10, 10, 10, 10, 10, 10, 10, 10, 10, 10, 10, 10, 10, 10, 10, 10, 10, 10, 10, 10, 10, 10, 10, 10, 10, 10, 10, 10, 10, 10, 10, 10, 10, 10, 10, 10, 10, 10, 10, 10, 10, 10, 10, 10, 10, 10, 10, 10, 10, 10, 10, 10, 10, 10, 10, 10, 10, 10, 10, 10, 10, 10, 10, 10, 10, 10, 10, 10, 10, 10, 10, 10, 10, 10, 10, 10, 10, 10, 10, 10, 10, 10, 10, 10, 10, 10, 10, 10, 10, 10, 10, 10, 10, 10, 10, 10, 10, 10, 10, 10, 10, 10, 10, 10, 10, 10, 10, 10, 10, 10, 10, 10, 10, 10, 10, 10, 10, 10, 10, 10, 10, 10, 10, 10, 10, 10, 10, 10, 10, 10, 10, 10, 10, 10, 10, 10, 10, 10, 10, 10, 10, 10, 10, 10, 10, 10, 10, 10, 10, 10, 10, 10, 10, 10, 10, 10, 10, 10, 10, 10, 10, 10, 10, 10, 10, 10, 10, 10, 10, 10, 10, 10, 10, 10, 10, 10, 10, 10, 10, 10, 10, 10, 10, 10, 10, 10, 10, 10, 10, 10, 10, 10, 10, 10, 10, 10, 10, 10, 10, 10, 10, 10, 10, 10, 10, 10, 10, 10, 10, 10, 10, 10, 10, 10, 10, 10, 10, 10, 10, 10, 10, 10, 10, 10, 10, 10, 10, 10, 10, 10, 10, 10, 10, 10, 10, 10, 10, 10, 10, 10, 10, 10, 10, 10, 10, 10, 10, 10, 10, 10, 10, 10, 10, 10, 10, 10, 10, 10, 10, 10, 10, 10, 10, 10, 10, 10, 10, 10, 10, 10, 10, 10, 10, 10, 10, 10, 10, 10, 10, 10, 10, 10,	-	tem Equipment		-				
335 Inspect and Repair BHA 338 Miscellaneous 5,000 5,000 10								13,000
338 Miscellaneous						5,000	5,000	10,000
TOTAL DRILLING AND COMPLETION INTANGIBLES: 343,900 102,000 445,	•	-				5 000	F 000	40.000
TOTAL DRILLING AND COMPLETION INTANGIBLES: 343,900 102,000 445 Dry Hole						5,000	3,000	10,000
Dry Hole Completion Total	Over lug and ru							
TANGIBLE EQUIPMENT (725) Completion Total (725) (735) 002 Conductor 4,000 4,000 9,000 9,000 9,000 9,000 9,000 9,000 9,000 9,000 9,000 9,000 9,000 9,000 9,000 9,000 9,000 9,000 9,000 9,000 9,000 9,000 9,000 9,000 9,000 9,000 9,000 9,000 9,000 9,000 9,000 9,000 9,000 9,000 9,000 9,000 9,000 9,000 9,000 9,000 9,000 9,000 9,000 9,000 9,000 9,000 9,000 9,000 9,000 9,000 9,000 9,000 9,000 9,000 9,000 9,000 9,000 9,000 9,000 9,000 9,000 9,000 9,000 9,000 9,000 9,000 9,000 9,000 9,000 9,000 9,000 9,000 9,000 9,000 9,000 9,000 9,000 9,000 9,000 9,000 9,000 9,000 9,000 9,000 9,000 9,000 9,000 9,000 9,000 9,000 9,000 9,000 9,000 9,000 9,000 9,000 9,000 9,000 9,000 9,000 9,000 9,000 9,000 9,000 9,000 9,000 9,000 9,000 9,000 9,000 9,000 9,000 9,000 9,000 9,000 9,000 9,000 9,000 9,000 9,000 9,000 9,000 9,000 9,000 9,000 9,000 9,000 9,000 9,000 9,000 9,000 9,000 9,000 9,000 9,000 9,000 9,000 9,000 9,000 9,000 9,000 9,000 9,000 9,000 9,000 9,000 9,000 9,000 9,000 9,000 9,000 9,000 9,000 9,000 9,000 9,000 9,000 9,000 9,000 9,000 9,000 9,000 9,000 9,000 9,000 9,000 9,000 9,000 9,000 9,000 9,000 9,000 9,000 9,000 9,000 9,000 9,000 9,000 9,000 9,000 9,000 9,000 9,000 9,000 9,000 9,000 9,000 9,000 9,000 9,000 9,000 9,000 9,000 9,000 9,000 9,000 9,000 9,000 9,000 9,000 9,000 9,000 9,000 9,000 9,000 9,000 9,000 9,000 9,000 9,000 9,000 9,000 9,000 9,000 9,000 9,000 9,000 9,000 9,000 9,000 9,000 9,000 9,000 9,000 9,000 9,000 9,000 9,000 9,000 9,000 9,000 9,000 9,000 9,000 9,000 9,000 9,000 9,000 9,000 9,000 9,000 9,000 9,000 9,000 9,000 9,000 9,000 9,000 9,000 9,000 9,000 9,000 9,000 9,000 9,000 9,000 9,000 9,000 9,000 9,000 9,000 9,000 9,000 9,000 9,000 9,000 9,000 9,000 9,000 9,000 9,000 9,000 9,000 9,000 9,000 9,000 9,000 9,000 9,000 9,000 9,000 9,000 9,000 9,000 9,000 9,000 9,000 9,000 9,000 9,000 9,000 9,000 9,000 9,000 9,000 9,000 9,000 9,000 9,000 9,000 9,000 9,000 9,000 9,000 9,000 9,000 9,000 9,000 9,000 9,000 9,000 9,000 9,000 9,000 9,000 9,000 9,000 9,000 9,000 9,000 9,000 9,000 9,000 9,000 9,000 9,000 9,000 9,000 9,000 9,								
TANGIBLE EQUIPMENT (725) (736) 002 Conductor 4,000 4 4,000 9,000 9,000 9,000 9,000 67,500 67,500 67,500 67,500 67,500 67,500 67,500 67,500 67,500 67,500 67,500 67,500 67,500 67,500 67,500 67,500 67,500 67,500 67,500 67,500 67,500 67,500 67,500 67,500 67,500 67,500 67,500 67,500 67,500 67,500 67,500 67,500 67,500 67,500 67,500 67,500 67,500 67,500 67,500 67,500 67,500 67,500 67,500 67,500 67,500 67,500 67,500 67,500 67,500 67,500 67,500 67,500 67,500 67,500 67,500 67,500 67,500 67,500 67,500 67,500 67,500 67,500 67,500 67,500 67,500 67,500 67,500 67,500 67,500 67,500 67,500 67,500 67,500 67,500 67,500 67,500 67,500 67,500 67,500 67,500 67,500 67,500 67,500 67,500 67,500 67,500 67,500 67,500 67,500 67,500 67,500 67,500 67,500 67,500 67,500 67,500 67,500 67,500 67,500 67,500 67,500 67,500 67,500 67,500 67,500 67,500 67,500 67,500 67,500 67,500 67,500 67,500 67,500 67,500 67,500 67,500 67,500 67,500 67,500 67,500 67,500 67,500 67,500 67,500 67,500 67,500 67,500 67,500 67,500 67,500 67,500 67,500 67,500 67,500 67,500 67,500 67,500 67,500 67,500 67,500 67,500 67,500 67,500 67,500 67,500 67,500 67,500 67,500 67,500 67,500 67,500 67,500 67,500 67,500 67,500 67,500 67,500 67,500 67,500 67,500 67,500 67,500 67,500 67,500 67,500 67,500 67,500 67,500 67,500 67,500 67,500 67,500 67,500 67,500 67,500 67,500 67,500 67,500 67,500 67,500 67,500 67,500 67,500 67,500 67,500 67,500 67,500 67,500 67,500 67,500 67,500 67,500 67,500 67,500 67,500 67,500 67,500 67,500 67,500 67,500 67,500 67,500 67,500 67,500 67,500 67,500 67,500 67,500 67,500 67,500 67,500 67,500 67,500 67,500 67,500 67,500 67,500 67,500 67,500 67,500 67,500 67,500 67,500 67,500 67,500 67,500 67,500 67,500 67,500 67,500 67,500 67,500 67,500 67,500 67,500 67,500 67,500 67,500 67,500 67,500 67,500 67,500 67,500 67,500 67,500 67,500 67,500 67,500 67,500 67,500 67,500 67,500 67,500 67,500 67,500 67,500 67,500 67,500 67,500 67,500 67,500 67,500 67,500 67,500 67,500 67,500 67,500 67,500 67,500 67,500 67,500 67,500 67,500 67,500 67,500 67,500 67,500 67,500 67,500 67,500 6		TOTAL DRILL	ING AND COMPLET	ION INTANGIBL	ES:	343,900	102,000	445,900
13-3/8" @ 450' 9,000 9					53 F 5 F 7 F 7 F 7 F 7 F 7 F 7 F 7 F 7 F 7	-	•	Total
003 Short Surface Csg 13-3/8* @ 450′ 9,000 9,000 67,500 67,500 67,500 67,500 67,500 67,500 67,500 67,500 67,500 67,500 67,500 67,500 67,500 67,500 67,500 67,500 67,500 67,500 67,500 67,500 67,500 67,500 67,500 67,500 67,500 67,500 67,500 67,500 68,700 68,700 68,700 68,700 68,700 68,700 68,700 68,700 68,700 68,700 68,700 68,700 68,700 68,700 68,700 68,700 68,700 68,700 68,700 68,700 68,700 68,700 68,700 68,700 68,700 68,700 68,700 68,700 68,700 68,700 68,700 68,700 68,700 68,700 68,700 68,700 68,700 68,700 68,700 68,700 68,700 68,700 68,700 68,700 68,700 68,700 68,700 68,700 68,700 68,700 68,700 68,700 68,700 68,700 68,700 68,700 68,700 68,700 68,700 68,700 68,700 68,700 68,700 68,700 68,700 68,700 68,700 68,700 68,700 68,700 68,700 68,700 68,700 68,700 68,700 68,700 68,700 68,700 68,700 68,700 68,700 68,700 68,700 68,700 68,700 68,700 68,700 68,700 68,700 68,700 68,700 68,700 68,700 68,700 68,700 68,700 68,700 68,700 68,700 68,700 68,700 68,700 68,700 68,700 68,700 68,700 68,700 68,700 68,700 68,700 68,700 68,700 68,700 68,700 68,700 68,700 68,700 68,700 68,700 68,700 68,700 68,700 68,700 68,700 68,700 68,700 68,700 68,700 68,700 68,700 68,700 68,700 68,700 68,700 68,700 68,700 68,700 68,700 68,700 68,700 68,700 68,700 68,700 68,700 68,700 68,700 68,700 68,700 68,700 68,700 68,700 68,700 68,700 68,700 68,700 68,700 68,700 68,700 68,700 68,700 68,700 68,700 68,700 68,700 68,700 68,700 68,700 68,700 68,700 68,700 68,700 68,700 68,700 68,700 68,700 68,700 68,700 68,700 68,700 68,700 68,700 68,700 68,700 68,700 68,700 68,700 68,700 68,700 68,700 68,700 68,700 68,700 68,700 68,700 68,700 68,700 68,700 68,700 68,700 68,700 68,700 68,700 68,700 68,700 68,700 68,700 68,700 68,700 68,700 68,700 68,700 68,700 68,700 68,700 68,700 68,700 68,700 68,700 68,700 68,700 68,700 68,700 68,700 68,700 68,700 68,700 68,700 68,700 68,700 68,700 68,700 68,700 68,700 68,700 68,700 68,700 68,700 68,700 68,700 68,700 68,700 68,700 68,700 68,700 68,700 68,700 68,700 68,700 68,700 68,700 68,700 68,700 68,700 68,700 68,700 68,700 68,700 6		UIPMENT			 		(735)	4.000
9-5/8" @ 4500' 67,500 67 005 Intermediate 006 Drilling Liner 007 Tieback 008 Production Csg 5-1/2" @ 11,800' 94,400 94, 009 Production Liner 010 Tubing 2-3/8" @ 11,700' 41,000 41 012 Wellhead Equipment 7,500 15,000 22 024 Other Subsurface Equipment 2,500 7 026 Non-Controllable Equipment 2,500 2 029 Prod Equipment 8 Facilities 5,000 10,000 15 030 Miscellaneous 5,000 10,000 15 030 Miscellaneous 5,000 215,400 308 030 TOTAL EQUIPMENT COSTS: \$436,900 \$317,400 \$754, Approved By Date:	*		42 2/97 (B. 450)					4,000 9,000
005 Intermediate		-			,			67,500
100	_	_	3-3/6 (g 4300			07,500		01,000
1007 Tieback 1008 Production Csg 5-1/2* @ 11,800' 94,400 94,								
009 Production Liner 010 Tubing 2-3/8* @ 11,700* 41,000 41 012 Wellhead Equipment 7,500 15,000 22 024 Other Subsurface Equipment 7,500 7 026 Non-Controllable Equipment 2,500 2 029 Prod Equipment & Facilities 45,000 45 030 Miscellaneous 5,000 10,000 15 TOTAL EQUIPMENT COSTS: 93,000 215,400 308 TOTAL WELL COSTS: \$436,900 \$317,400 \$754, Approved By Date:	_							- · · · · · · · · · · · · · · · · · · ·
009 Production Liner 010 Tubing 2-3/8* @ 11,700* 41,000 41 012 Wellhead Equipment 7,500 15,000 22 024 Other Subsurface Equipment 7,500 7 026 Non-Controllable Equipment 2,500 2 029 Prod Equipment & Facilities 45,000 45 030 Miscellaneous 5,000 10,000 15 TOTAL EQUIPMENT COSTS: 93,000 215,400 308 TOTAL WELL COSTS: \$436,900 \$317,400 \$754, Approved By Date:		Csg	5-1/2" @ 11,800		_		94,400	94,400
15,000 15,000 22	009 Production	Liner						
1,500 7,500 7,500 7,500 7,500 7,500 7,500 7,500 2,500 2,500 2,500 2,500 45,000 45,000 45,000 10,000 15,000 10,000 15,000 10,000 15,000 10,000 15,000 10,000 15,000 10,000 15,000 10,000 15,000 10,000 15,000 10,000 15,000 10,000 15,000 10,000 15,000 10,000 15,000 10,000 15,000 10,000 15,000 10,000 15,000 15,000 15,000 10,000 15,000 15,000 15,000 15,000 15,000 15,000 15,000 15,000 15,000 15,000 15,000 15,000 15,000 15,000 15,000 15,000 15,000 15,000 15,000 15,000 15,000 15,000 15,000 15,000 15,000 15,000 15,000 15,000 15,000 15,000 15,000 15,000 15,000 15,000 15,000 15,000 15,000 15,000 15,000 15,000 15,000 15,000 15,000 15,000 15,000 15,000 15,000 15,000 15,000 15,000 15,000 15,000 15,000 15,000 15,000 15,000 15,000 15,000 15,000 15,000 15,000 15,000 15,000 15,000 15,000 15,000 15,000 15,000 15,000 15,000 15,000 15,000 15,000 15,000 15,000 15,000 15,000 15,000 15,000 15,000 15,000 15,000 15,000 15,000 15,000 15,000 15,000 15,000 15,000 15,000 15,000 15,000 15,000 15,000 15,000 15,000 15,000 15,000 15,000 15,000 15,000 15,000 15,000 15,000 15,000 15,000 15,000 15,000 15,000 15,000 15,000 15,000 15,000 15,000 15,000 15,000 15,000 15,000 15,000 15,000 15,000 15,000 15,000 15,000 15,000 15,000 15,000 15,000 15,000 15,000 15,000 15,000 15,000 15,000 15,000 15,000 15,000 15,000 15,000 15,000 15,000 15,000 15,000 15,000 15,000 15,000 15,000 15,000 15,000 15,000 15,000 15,000 15,000 15,000 15,000 15,000 15,000 15,000 15,000 15,000 15,000 15,000 15,000 15,000 15,000 15,000 15,000 15,000 15,000 15,000 15,000 15,000 15,000 15,000 15,000 15,000 15,000 15,000 15,000 15,000 15,0	010 Tubing		2-3/8" @ 11,700'				41,000	41,000
1026 Non-Controllable Equipment 2,500 2	012 Wellhead E	quipment				7,500	15,000	22,500
029 Prod Equipment & Facilities 45,000 45 030 Miscellaneous 5,000 10,000 15 TOTAL EQUIPMENT COSTS: 93,000 215,400 308 Approved By Date:	i							7,500
10,000 15 15 15 15 15 15 15	026 Non-Contro	ollable Equipmen	<u> </u>					2,500
TOTAL EQUIPMENT COSTS: 93,000 215,400 308 TOTAL WELL COSTS: \$436,900 \$317,400 \$754, Approved By			<u> </u>					45,000
TOTAL WELL COSTS: \$436,900 \$317,400 \$754, Approved By Date:	030 Miscellane	ous				5,000	10,000	15,000
TOTAL WELL COSTS: \$436,900 \$317,400 \$754, Approved By Date:								
TOTAL WELL COSTS: \$436,900 \$317,400 \$754, Approved By Date:								
Approved By Date:		TOTAL EQUI	PMENT COSTS:			93,000	215,400	308,400
Approved By Date:				TOTAL WELL CO	OSTS:	\$436.900	\$317.400 I	\$754,300
	Approved By	· · · · · · · · · · · · · · · · · · ·			-			
Company Name	-							



An Oklahoma GENERAL PARTNERSHIP

CERTIFIED MAIL RETURN RECEIPT REQUESTED

ANSON GAS CORPORATION MANAGING GENERAL PARTNER

June 29, 1994

Smith-Clement Exploration, Inc. 1802 Canyon Park Circle, #F Edmond, Oklahoma 73013

Attn: Mr. Jeff Smith

Re:

Mary 33 #1

SE/4 NW/4 Section 33-16S-38E Lea County, New Mexico

Wood Prospect

Gentlemen:

AnSon Company proposes to drill an 11,800' Strawn test at a location in the SE/4 NW/4 Section 33-16S-38E, Lea County, New Mexico. AnSon respectfully requests that you consider one of the following options:

- Participate as to your proportionate working interest by executing and 1) returning one (1) copy of the enclosed AFE, along with your check for your proportionate share of completed well costs.
- Sell your leasehold for \$100.00 per net mineral acre for a 3/16 royalty and a 2) three (3) year term.
- 3) Sell your leasehold for no bonus and a 1/4 royalty.

AnSon proposes to drill this well in the near future and will be force pooling this unit soon. If you have any questions or need additional information, please give me a call.

BEFORE THE OIL CONSERVATION DIVISION

Santa Fe, New Mexico

Case Nos. <u>11023, 11024, 11025 and 11026</u>

(Consolidated) Exhibit No. 4

AnSon Company

Sincerely,

Charles E. Lundeen Land Manager

Submitted by: <u>AnSon Gas Corporation</u> Hearing Date: July 21, 1994

W. Wayne Gill

P. O. BOX 3729 MIDLAND, TEXAS 79702

Ofc. (915) 683-6011

Res. (915) 683-3853

June 30, 1994



Anson Company P. O. Box 24060 Oklahoma City, Oklahoma 73124

ATTN: CHARLES E. LUNDEEN Land Manager

Gentlemen:

Reference is made to your certified letters dated June 23, 1994 regarding drilling the Mary 33 #1 and Anderson 33 #1 in Lea County, New Mexico.

Please be advised that all our mineral interest in the locations involved were previously leased to Smith-Clement Exploration, Incorporated of Edmond, Oklahoma and we suggest you contact them regarding the drilling of the above wells.

Very truly yours,

W. Wayne Gill

WWG/pb

CC: Smith-Clement Exploration, Inc. 1802 - F Canyon Park Circle Edmond, Oklahoma 73013



June 23, 1994

ANSON GAS CORPORATION MANAGING GENERAL PARTNER

W. Wayne Gill and Merle Gill P.O. Box 3729 Midland, Texas 79705

Re:

Mary 33 #1

SE/4 NW/4 Section 33-16S-38E

Lea County, New Mexico

Wood Prospect

Dear Mr. and Mrs. Gill:

AnSon Company proposes to drill an 11,800' Strawn test at a location in the SE/4 NW/4 Section 33-16S-38E, Lea County, New Mexico. AnSon respectfully requests that you consider one of the following options:

- 1) Participate as to your proportionate working interest by executing and returning one (1) copy of the enclosed AFE, along with your check for your proportionate share of completed well costs.
- 2) Lease your minerals for \$100.00 per net mineral acre for a 3/16 royalty and a three (3) year term.
- 3) Lease your minerals for no bonus and a 1/4 royalty.

AnSon proposes to drill this well in the near future and will be force pooling this unit soon. If you have any questions or need additional information, please give me a call.

Sincerely,

AnSon Company

Charles E. Lundeen

Land Manager

AN OKLAHOMA
GENERAL PARTNERSHIP

CERTIFIED MAIL RETURN RECEIPT REQUESTED

ANSON GAS CORPORATION MANAGING GENERAL PARTNER

June 28, 1994

Charla Brace Green P.O. Box 701 Richland, Washington 99352

Re:

Mary 33 #1

SE/4 NW/4 Section 33-16S-38E Lea County, New Mexico

Wood Prospect

Dear Ms. Green:

AnSon Company proposes to drill an 11,800' Strawn test at a location in the SE/4 NW/4 Section 33-16S-38E, Lea County, New Mexico. AnSon respectfully requests that you consider one of the following options:

- 1) Participate as to your proportionate working interest by executing and returning one (1) copy of the enclosed AFE, along with your check for your proportionate share of completed well costs.
- 2) Lease your minerals for \$100.00 per net mineral acre for a 3/16 royalty and a three (3) year term.
- 3) Lease your minerals for no bonus and a 1/4 royalty.

AnSon proposes to drill this well in the near future and will be force pooling this unit soon. If you have any questions or need additional information, please give me a call.

Sincerely,

AnSon Company

Charles E. Lundeen Land Manager

An Oklahoma General Partnership

CERTIFIED MAIL RETURN RECEIPT REQUESTED

ANSON GAS CORPORATION MANAGING GENERAL PARTNER

June 28, 1994

Betty Hawkins P.O. Box 5401 Midland, Texas 79704

Re:

Mary 33 #1

SE/4 NW/4 Section 33-16S-38E

Lea County, New Mexico

Wood Prospect

Dear Ms. Hawkins:

AnSon Company proposes to drill an 11,800' Strawn test at a location in the SE/4 NW/4 Section 33-16S-38E, Lea County, New Mexico. AnSon respectfully requests that you consider one of the following options:

- 1) Participate as to your proportionate working interest by executing and returning one (1) copy of the enclosed AFE, along with your check for your proportionate share of completed well costs.
- 2) Lease your minerals for \$150.00 per net mineral acre for a 3/16 royalty and a three (3) year term.
- 3) Lease your minerals for \$100.00 per net mineral acre for a 1/5 royalty and a three (3) year term.
- 4) Lease your minerals for no bonus and a 1/4 royalty.

AnSon proposes to drill this well in the near future and will be force pooling this unit soon. If you have any questions or need additional information, please give me a call.

Sincerely,

AnSon Company

Charles E. Lundeen

Land Manager

An Oklahoma General Partnership

June 23, 1994

ANSON GAS CORPORATION MANAGING GENERAL PARTNER

Judith Hawkins Moore, aka Judith H. Moore 100 Seven Hollys Drive Yorktown, Virginia 23692

Re:

Mary 33 #1

SE/4 NW/4 Section 33-16S-38E

Lea County, New Mexico

Wood Prospect

Dear Ms. Moore:

AnSon Company proposes to drill an 11,800' Strawn test at a location in the SE/4 NW/4 Section 33-16S-38E, Lea County, New Mexico. AnSon respectfully requests that you consider one of the following options:

- 1) Participate as to your proportionate working interest by executing and returning one (1) copy of the enclosed AFE, along with your check for your proportionate share of completed well costs.
- 2) Lease your minerals for \$100.00 per net mineral acre for a 3/16 royalty and a three (3) year term.
- 3) Lease your minerals for no bonus and a 1/4 royalty.

AnSon proposes to drill this well in the near future and will be force pooling this unit soon. If you have any questions or need additional information, please give me a call.

Sincerely,

AnSon Company

Charles E. Lundeen

Land Manager

AN OKLAHOMA
GENERAL PARTNERSHIP

June 23, 1994

ANSON GAS CORPORATION MANAGING GENERAL PARTNER

Betty Hawkins McRae P.O. Box 5401 Midland, Texas 79704

Re:

Mary 33 #1

SE/4 NW/4 Section 33-16S-38E Lea County, New Mexico

Wood Prospect

Dear Ms. McRae:

AnSon Company proposes to drill an 11,800' Strawn test at a location in the SE/4 NW/4 Section 33-16S-38E, Lea County, New Mexico. AnSon respectfully requests that you consider one of the following options:

- 1) Participate as to your proportionate working interest by executing and returning one (1) copy of the enclosed AFE, along with your check for your proportionate share of completed well costs.
- 2) Lease your minerals for \$100.00 per net mineral acre for a 3/16 royalty and a three (3) year term.
- 3) Lease your minerals for no bonus and a 1/4 royalty.

AnSon proposes to drill this well in the near future and will be force pooling this unit soon. If you have any questions or need additional information, please give me a call.

Sincerely,

AnSon Company

Charles E. Lundeen Land Manager

An Oklahoma General Partnership

June 23, 1994

ANSON GAS CORPORATION MANAGING GENERAL PARTNER

Melinda Investment Corp. P.O. Box 720389 McAllen, Texas 78504

Attn: Land Department

Re:

Mary 33 #1

SE/4 NW/4 Section 33-16S-38E Lea County, New Mexico

Wood Prospect

Gentlemen:

AnSon Company proposes to drill an 11,800' Strawn test at a location in the SE/4 NW/4 Section 33-16S-38E, Lea County, New Mexico. AnSon respectfully requests that you consider one of the following options:

- 1) Participate as to your proportionate working interest by executing and returning one (1) copy of the enclosed AFE, along with your check for your proportionate share of completed well costs.
- 2) Lease your minerals for \$100.00 per net mineral acre for a 3/16 royalty and a three (3) year term.
- 3) Lease your minerals for no bonus and a 1/4 royalty.

AnSon proposes to drill this well in the near future and will be force pooling this unit soon. If you have any questions or need additional information, please give me a call.

Sincerely,

AnSon Company

Charles E. Lundeen Land Manager

An Oklahoma General Partnership

CERTIFIED MAIL RETURN RECEIPT REQUESTED

ANSON GAS CORPORATION MANAGING GENERAL PARTNER

June 28, 1994

E. Lila Snow P.O. Box 700987 Tulsa, Oklahoma 74170

Re:

Mary 33 #1

SE/4 NW/4 Section 33-16S-38E Lea County, New Mexico

Wood Prospect

Dear Ms. Snow:

AnSon Company proposes to drill an 11,800' Strawn test at a location in the SE/4 NW/4 Section 33-16S-38E, Lea County, New Mexico. AnSon respectfully requests that you consider one of the following options:

- 1) Participate as to your proportionate working interest by executing and returning one (1) copy of the enclosed AFE, along with your check for your proportionate share of completed well costs.
- 2) Lease your minerals for \$100.00 per net mineral acre for a 3/16 royalty and a three (3) year term.
- 3) Lease your minerals for no bonus and a 1/4 royalty.

AnSon proposes to drill this well in the near future and will be force pooling this unit soon. If you have any questions or need additional information, please give me a call.

Sincerely,

AnSon Company

Charles E. Lundeen

Land Manager

June 23, 1994

ANSON GAS CORPORATION MANAGING GENERAL PARTNER

Wood Oil Company 320 S. Boston Avenue Suite 518 Tulsa, Oklahoma 74103

Attn: Mr. Bryan Smith

Remailed 6/28/94: 401 S. Boston ave, Ste 3100 74103-4001

Re:

Mary 33 #1

SE/4 NW/4 Section 33-16S-38E Lea County, New Mexico

Wood Prospect

Gentlemen:

AnSon Company proposes to drill an 11,800' Strawn test at a location in the SE/4 NW/4 Section 33-16S-38E, Lea County, New Mexico. AnSon respectfully requests that you consider one of the following options:

- 1) Participate as to your proportionate working interest by executing and returning one (1) copy of the enclosed AFE, along with your check for your proportionate share of completed well costs.
- 2) Lease your minerals for \$100.00 per net mineral acre for a 3/16 royalty and a three (3) year term.
- 3) Lease your minerals for no bonus and a 1/4 royalty.

AnSon proposes to drill this well in the near future and will be force pooling this unit soon. If you have any questions or need additional information, please give me a call.

Sincerely,

AnSon Company

Charles E. Lundeen Land Manager



CERTIFIED MAIL RETURN RECEIPT REQUESTED

ANSON GAS CORPORATION MANAGING GENERAL PARTNER

June 28, 1994

Betty Hawkins P.O. Box 5401 Midland, Texas 79704

Re:

Anderson 33 #1

NW/4 SE/4 Section 33-16S-38E

Lea County, New Mexico

Wood Prospect

Dear Ms. Hawkins:

AnSon Company proposes to drill an 11,800' Strawn test at a location in the NW/4 SE/4 Section 33-16S-38E, Lea County, New Mexico. AnSon respectfully requests that you consider one of the following options:

- 1) Participate as to your proportionate working interest by executing and returning one (1) copy of the enclosed AFE, along with your check for your proportionate share of completed well costs.
- 2) Lease your minerals for \$150.00 per net mineral acre for a 3/16 royalty and a three (3) year term.
- 3) Lease your minerals for \$100.00 per net mineral acre for a 1/5 royalty and a three (3) year term.
- 4) Lease your minerals for no bonus and a 1/4 royalty.

AnSon proposes to drill this well in the near future and will be force pooling this unit soon. If you have any questions or need additional information, please give me a call.

BEFORE THE OIL CONSERVATION DIVISION

Santa Fe, New Mexico

Case Nos. 11023, 11024, 11025 and 11026

(Consolidated)

Exhibit No. 4

AnSon Company

Sincerely,

Charles E. Lundeen

Land Manager

Submitted by: <u>AnSon Gas Corporation</u>
Hearing Date: <u>July 21, 1994</u>

AN OKLAHOMA GENERAL PARTNERSHIP

CERTIFIED MAIL RETURN RECEIPT REQUESTED

ANSON GAS CORPORATION MANAGING GENERAL PARTNER

June 28, 1994

Charla Brace Green P.O. Box 701 Richland, Washington 99352

Re:

Anderson 33 #1

NW/4 SE/4 Section 33-16S-38E Lea County, New Mexico

Wood Prospect

Dear Ms. Green:

AnSon Company proposes to drill an 11,800' Strawn test at a location in the NW/4 SE/4 Section 33-16S-38E, Lea County, New Mexico. AnSon respectfully requests that you consider one of the following options:

- 1) Participate as to your proportionate working interest by executing and returning one (1) copy of the enclosed AFE, along with your check for your proportionate share of completed well costs.
- 2) Lease your minerals for \$100.00 per net mineral acre for a 3/16 royalty and a three (3) year term.
- 3) Lease your minerals for no bonus and a 1/4 royalty.

AnSon proposes to drill this well in the near future and will be force pooling this unit soon. If you have any questions or need additional information, please give me a call.

Sincerely,

AnSon Company

Charles E. Lundeen Land Manager

AN OKLAHOMA GENERAL PARTNERSHIP

CERTIFIED MAIL RETURN RECEIPT REQUESTED

ANSON GAS CORPORATION MANAGING GENERAL PARTNER

June 28, 1994

E. Lila Snow P.O. Box 700987 Tulsa, Oklahoma 74170

Re:

Anderson 33 #1

NW/4 SE/4 Section 33-16S-38E

Lea County, New Mexico

Wood Prospect

Dear Ms. Snow:

AnSon Company proposes to drill an 11,800' Strawn test at a location in the NW/4 SE/4 Section 33-16S-38E, Lea County, New Mexico. AnSon respectfully requests that you consider one of the following options:

- 1) Participate as to your proportionate working interest by executing and returning one (1) copy of the enclosed AFE, along with your check for your proportionate share of completed well costs.
- 2) Lease your minerals for \$100.00 per net mineral acre for a 3/16 royalty and a three (3) year term.
- 3) Lease your minerals for no bonus and a 1/4 royalty.

AnSon proposes to drill this well in the near future and will be force pooling this unit soon. If you have any questions or need additional information, please give me a call.

Sincerely,

AnSon Company

Charles E. Lundeen

Land Manager

AN OKLAHOMA
GENERAL PARTNERSHIP

June 23, 1994

ANSON GAS CORPORATION MANAGING GENERAL PARTNER

Smith-Clement Exploration 1802 F. Canyon Park Circle Edmond, Oklahoma 73013

Attn: Mr. Jeff Smith

Re:

Anderson 33 #1

NW/4 SE/4 Section 33-16S-38E Lea County, New Mexico

Wood Prospect

Gentlemen:

By letter dated June 7, 1994 AnSon proposed an 11,550' Strawn test at a location in the SE/4 of Section 33-16S-38E, Lea County, New Mexico. Please be advised that AnSon has revised this proposal to reflect a depth of 11,800' at a location being in the NW/4 SE/4 of Section 33. We have also prepared a new AFE for your review and enclose two (2) copies herewith. AnSon respectfully requests that Smith-Clement consider one of the following options:

- 1) Participate as to your proportionate working interest by executing and returning one (1) copy of the enclosed AFE, along with your proportionate share of completed well costs.
- 2) Sell your leasehold for \$75.00 per net mineral acre for a 1/5 royalty and for the remainder of your lease term.
- 3) Sell your leasehold for no bonus and a 1/4 royalty.

AnSon proposes to drill this well in the near future and will be force pooling this unit soon. If you have any questions or need additional information, please give me a call.

Sincerely,

AnSon Company

Charles E. Lundeen Land Manager

WIFY

W. Wayne Gill

OIL & GAS
P. O. BOX 3729
MIDLAND, TEXAS 79702

Ofc. (915) 683-6011

Res. (915) 683-3853

June 30, 1994



Anson Company
P. O. Box 24060
Oklahoma City, Oklahoma 73124

ATTN: CHARLES E. LUNDEEN Land Manager

Gentlemen:

Reference is made to your certified letters dated dune 23, 1994 regarding drilling the Mary 33 #1 and Anderson 33 #1 in Lea County, New Mexico.

Please be advised that all our mineral interest in the locations involved were previously leased to Smith-Clement Exploration, Incorporated of Edmond, Oklahoma and we suggest you contact them regarding the drilling of the above wells.

1 7 - 7

Very truly your

W. Wayne Gill

WWG/pb

CC: Smith-Clement Exploration, Inc. 1802 - F Canyon Park Circle Edmond, Oklahoma 73013

AN OKLAHOMA
GENERAL PARTNERSHIP

June 23, 1994

ANSON GAS CORPORATION MANAGING GENERAL PARTNER

W. Wayne Gill and Merle Gill P.O. Box 3729 Midland, Texas 79705

Re:

Anderson 33 #1

NW/4 SE/4 Section 33-16S-38E Lea County, New Mexico

Wood Prospect

Dear Mr. and Mrs. Gill:

AnSon Company proposes to drill an 11,800' Strawn test at a location in the NW/4 SE/4 Section 33-16S-38E, Lea County, New Mexico. AnSon respectfully requests that you consider one of the following options:

- 1) Participate as to your proportionate working interest by executing and returning one (1) copy of the enclosed AFE, along with your check for your proportionate share of completed well costs.
- 2) Lease your minerals for \$100.00 per net mineral acre for a 3/16 royalty and a three (3) year term.
- 3) Lease your minerals for no bonus and a 1/4 royalty.

AnSon proposes to drill this well in the near future and will be force pooling this unit soon. If you have any questions or need additional information, please give me a call.

Sincerely,

AnSon Company

Charles E. Lundeen Land Manager



June 23, 1994

ANSON GAS CORPORATION MANAGING GENERAL PARTNER

Betty Hawkins McRae P.O. Box 5401 Midland, Texas 79704

Re:

Anderson 33 #1

NW/4 SE/4 Section 33-16S-38E Lea County, New Mexico

Wood Prospect

Dear Ms. McRae:

AnSon Company proposes to drill an 11,800' Strawn test at a location in the NW/4 SE/4 Section 33-16S-38E, Lea County, New Mexico. AnSon respectfully requests that you consider one of the following options:

- Participate as to your proportionate working interest by executing and 1) returning one (1) copy of the enclosed AFE, along with your check for your proportionate share of completed well costs.
- Lease your minerals for \$100.00 per net mineral acre for a 3/16 royalty and a 2) three (3) year term.
- 3) Lease your minerals for no bonus and a 1/4 royalty.

AnSon proposes to drill this well in the near future and will be force pooling this unit soon. If you have any questions or need additional information, please give me a call.

Sincerely,

AnSon Company

Charles E. Lundeen

Land Manager



June 23, 1994

ANSON GAS CORPORATION MANAGING GENERAL PARTNER

Judith Hawkins Moore, aka Judith H. Moore 100 Seven Hollys Drive Yorktown, Virginia 23692

Re:

Anderson 33 #1

NW/4 SE/4 Section 33-16S-38E Lea County, New Mexico

Wood Prospect

Dear Ms. Moore:

AnSon Company proposes to drill an 11,800' Strawn test at a location in the NW/4 SE/4 Section 33-16S-38E, Lea County, New Mexico. AnSon respectfully requests that you consider one of the following options:

- 1) Participate as to your proportionate working interest by executing and returning one (1) copy of the enclosed AFE, along with your check for your proportionate share of completed well costs.
- 2) Lease your minerals for \$100.00 per net mineral acre for a 3/16 royalty and a three (3) year term.
- 3) Lease your minerals for no bonus and a 1/4 royalty.

AnSon proposes to drill this well in the near future and will be force pooling this unit soon. If you have any questions or need additional information, please give me a call.

Sincerely,

AnSon Company

Charles E. Lundeen Land Manager



June 23, 1994

ANSON GAS CORPORATION MANAGING GENERAL PARTNER

Melinda Investment Corp. P.O. Box 720389 McAllen, Texas 78504

Attn: Land Department

Re:

Anderson 33 #1

NW/4 SE/4 Section 33-16S-38E Lea County, New Mexico

Wood Prospect

Gentlemen:

AnSon Company proposes to drill an 11,800' Strawn test at a location in the NW/4 SE/4 Section 33-16S-38E, Lea County, New Mexico. AnSon respectfully requests that you consider one of the following options:

- 1) Participate as to your proportionate working interest by executing and returning one (1) copy of the enclosed AFE, along with your check for your proportionate share of completed well costs.
- 2) Lease your minerals for \$100.00 per net mineral acre for a 3/16 royalty and a three (3) year term.
- 3) Lease your minerals for no bonus and a 1/4 royalty.

AnSon proposes to drill this well in the near future and will be force pooling this unit soon. If you have any questions or need additional information, please give me a call.

Sincerely,

AnSon Company

Charles E. Lundeen Land Manager

An Oklahoma General Partnership

CERTIFIED MAIL RETURN RECEIPT REQUESTED

ANSON GAS CORPORATION MANAGING GENERAL PARTNER

June 28, 1994

Charla Brace Green P.O. Box 701 Richland, Washington 99352

Re:

Lawrence 33 #1

NE/4 SW/4 Section 33-16S-38E Lea County, New Mexico

Wood Prospect

Dear Ms. Green:

AnSon Company proposes to drill an 11,800' Strawn test at a location in the NE/4 SW/4 Section 33-16S-38E, Lea County, New Mexico. AnSon respectfully requests that you consider one of the following options:

- 1) Participate as to your proportionate working interest by executing and returning one (1) copy of the enclosed AFE, along with your check for your proportionate share of completed well costs.
- 2) Lease your minerals for \$100.00 per net mineral acre for a 3/16 royalty and a three (3) year term.
- 3) Lease your minerals for no bonus and a 1/4 royalty.

AnSon proposes to drill this well in the near future and will be force pooling this unit soon. If you have any questions or need additional information, please give me a call.

Sincerely,

AnSon Company

Charles E. Lundeen Land Manager

AN OKLAHOMA
GENERAL PARTNERSHIP

CERTIFIED MAIL RETURN RECEIPT REQUESTED

ANSON GAS CORPORATION MANAGING GENERAL PARTNER

June 28, 1994

Betty Hawkins P.O. Box 5401 Midland, Texas 79704

Re:

Lawrence 33 #1

NE/4 SW/4 Section 33-16S-38E

Lea County, New Mexico

Wood Prospect

Dear Ms. Hawkins:

AnSon Company proposes to drill an 11,800' Strawn test at a location in the NE/4 SW/4 Section 33-16S-38E, Lea County, New Mexico. AnSon respectfully requests that you consider one of the following options:

- 1) Participate as to your proportionate working interest by executing and returning one (1) copy of the enclosed AFE, along with your check for your proportionate share of completed well costs.
- 2) Lease your minerals for \$150.00 per net mineral acre for a 3/16 royalty and a three (3) year term.
- 3) Lease your minerals for \$100.00 per net mineral acre for a 1/5 royalty and a three (3) year term.
- 4) Lease your minerals for no bonus and a 1/4 royalty.

AnSon proposes to drill this well in the near future and will be force pooling this unit soon. If you have any questions or need additional information, please give me a call.

Sincerely,

AnSon Company

Charles E. Lundeen Land Manager

AN OKLAHOMA
GENERAL PARTNERSHIP

CERTIFIED MAIL RETURN RECEIPT REQUESTED

ANSON GAS CORPORATION MANAGING GENERAL PARTNER

June 28, 1994

Judith Hawkins Moore a/k/a Judith H. Moore 100 Seven Hollys Drive Yorktown, Virginia 23692

Re:

Lawrence 33 #1

NE/4 SW/4 Section 33-16S-38E

Lea County, New Mexico

Wood Prospect

Dear Ms. Moore:

AnSon Company proposes to drill an 11,800' Strawn test at a location in the NE/4 SW/4 Section 33-16S-38E, Lea County, New Mexico. AnSon respectfully requests that you consider one of the following options:

- 1) Participate as to your proportionate working interest by executing and returning one (1) copy of the enclosed AFE, along with your check for your proportionate share of completed well costs.
- 2) Lease your minerals for \$150.00 per net mineral acre for a 3/16 royalty and a three (3) year term.
- 3) Lease your minerals for \$100.00 per net mineral acre for a 1/5 royalty and a three (3) year term.
- 4) Lease your minerals for no bonus and a 1/4 royalty.

AnSon proposes to drill this well in the near future and will be force pooling this unit soon. If you have any questions or need additional information, please give me a call.

Sincerely,

AnSon Company

Charles E. Lundeen Land Manager

An Oklahoma General Partnership

CERTIFIED MAIL RETURN RECEIPT REQUESTED

ANSON GAS CORPORATION MANAGING GENERAL PARTNER

June 28, 1994

Betty Hawkins McRae P.O. Box 5401 Midland, Texas 79704

Re:

Lawrence 33 #1

NE/4 SW/4 Section 33-16S-38E

Lea County, New Mexico

Wood Prospect

Dear Ms. McRae:

AnSon Company proposes to drill an 11,800' Strawn test at a location in the NE/4 SW/4 Section 33-16S-38E, Lea County, New Mexico. AnSon respectfully requests that you consider one of the following options:

- 1) Participate as to your proportionate working interest by executing and returning one (1) copy of the enclosed AFE, along with your check for your proportionate share of completed well costs.
- 2) Lease your minerals for \$150.00 per net mineral acre for a 3/16 royalty and a three (3) year term.
- 3) Lease your minerals for \$100.00 per net mineral acre for a 1/5 royalty and a three (3) year term.
- 4) Lease your minerals for no bonus and a 1/4 royalty.

AnSon proposes to drill this well in the near future and will be force pooling this unit soon. If you have any questions or need additional information, please give me a call.

Sincerely,

AnSon Company

Charles E. Lundeen Land Manager

AN OKLAHOMA GENERAL PARTNERSHIP

CERTIFIED MAIL RETURN RECEIPT REQUESTED

ANSON GAS CORPORATION MANAGING GENERAL PARTNER

June 28, 1994

Smith-Clement Exploration, Inc. 1802 Canyon Park Circle, #F Edmond, Oklahoma 73013

Attn: Mr. Jeff Smith

Re:

Lawrence 33 #1

NE/4 SW/4 Section 33-16S-38E

Lea County, New Mexico

Wood Prospect

Gentlemen:

AnSon Company proposes to drill an 11,800' Strawn test at a location in the NE/4 SW/4 Section 33-16S-38E, Lea County, New Mexico. AnSon respectfully requests that you consider one of the following options:

- 1) Participate as to your proportionate working interest by executing and returning one (1) copy of the enclosed AFE, along with your check for your proportionate share of completed well costs.
- 2) Sell your leasehold for \$100.00 per net mineral acre for a 3/16 royalty and a three (3) year term.
- 3) Sell your leasehold for no bonus and a 1/4 royalty.

AnSon proposes to drill this well in the near future and will be force pooling this unit soon. If you have any questions or need additional information, please give me a call.

Sincerely,

AnSon Company

Charles E. Lundeen Land Manager



CERTIFIED MAIL RETURN RECEIPT REQUESTED

ANSON GAS CORPORATION MANAGING GENERAL PARTNER

June 28, 1994

Florence M. Anderson, Individually and as Independent Executrix of the Estate of M.E. Anderson, deceased P.O. Box 720389
McAllen, Texas 78504

Re:

Lawrence 33 #1

NE/4 SW/4 Section 33-16S-38E

Lea County, New Mexico

Wood Prospect

Dear Ms. Anderson:

AnSon Company proposes to drill an 11,800' Strawn test at a location in the NE/4 SW/4 Section 33-16S-38E, Lea County, New Mexico. AnSon respectfully requests that you consider one of the following options:

- 1) Participate as to your proportionate working interest by executing and returning one (1) copy of the enclosed AFE, along with your check for your proportionate share of completed well costs.
- 2) Lease your minerals for \$100.00 per net mineral acre for a 3/16 royalty and a three (3) year term.
- 3) Lease your minerals for no bonus and a 1/4 royalty.

AnSon proposes to drill this well in the near future and will be force pooling this unit soon. If you have any questions or need additional information, please give me a call.

Sincerely,

AnSon Company

Charles E. Lundeen Land Manager

An Oklahoma General Partnership

CERTIFIED MAIL RETURN RECEIPT REQUESTED

ANSON GAS CORPORATION MANAGING GENERAL PARTNER

June 28, 1994

E. Lila Snow P.O. Box 700987 Tulsa, Oklahoma 74170

Re:

Lawrence 33 #1

NE/4 SW/4 Section 33-16S-38E

Lea County, New Mexico

Wood Prospect

Dear Ms. Snow:

AnSon Company proposes to drill an 11,800' Strawn test at a location in the NE/4 SW/4 Section 33-16S-38E, Lea County, New Mexico. AnSon respectfully requests that you consider one of the following options:

- 1) Participate as to your proportionate working interest by executing and returning one (1) copy of the enclosed AFE, along with your check for your proportionate share of completed well costs.
- 2) Lease your minerals for \$100.00 per net mineral acre for a 3/16 royalty and a three (3) year term.
- 3) Lease your minerals for no bonus and a 1/4 royalty.

AnSon proposes to drill this well in the near future and will be force pooling this unit soon. If you have any questions or need additional information, please give me a call.

Sincerely,

AnSon Company

Charles E. Lundeen Land Manager

AN OKLAHOMA
GENERAL PARTNERSHIP

CERTIFIED MAIL RETURN RECEIPT REQUESTED

ANSON GAS CORPORATION MANAGING GENERAL PARTNER

June 28, 1994

Wood Oil Company 401 South Boston Avenue Suite 3100 Tulsa, Oklahoma 74103-4001

Re:

Lawrence 33 #1

NE/4 SW/4 Section 33-16S-38E

Lea County, New Mexico

Wood Prospect

Gentlemen:

AnSon Company proposes to drill an 11,800' Strawn test at a location in the NE/4 SW/4 Section 33-16S-38E, Lea County, New Mexico. AnSon respectfully requests that you consider one of the following options:

- 1) Participate as to your proportionate working interest by executing and returning one (1) copy of the enclosed AFE, along with your check for your proportionate share of completed well costs.
- 2) Lease your minerals for \$100.00 per net mineral acre for a 3/16 royalty and a three (3) year term.
- 3) Lease your minerals for no bonus and a 1/4 royalty.

AnSon proposes to drill this well in the near future and will be force pooling this unit soon. If you have any questions or need additional information, please give me a call.

Sincerely,

AnSon Company

Charles E. Lundeen Land Manager

BEFORE THE

OIL CONSERVATION DIVISION

NEW MEXICO DEPARTMENT OF ENERGY, MINERALS AND NATURAL RESOURCES

IN THE MATTER OF THE APPLICATION OF ANSON GAS CORPORATION FOR COMPULSORY POOLING, LEA COUNTY, NEW MEXICO.

CASE NO. 11023

<u>AFFIDAVIT</u>

STATE OF NEW MEXICO)
) ss
COUNTY OF SANTA FE)

My Commission Expires:

William F. Carr, attorney in fact and authorized representative of AnSon Gas Corporation, the Applicant herein, being first duly sworn, upon oath, states that in accordance with the notice provisions of Rule 1207 of the New Mexico Oil Conservation Division the Applicant has attempted to find the correct addresses of all interested persons entitled to receive notice of this application and that notice has been given at the addresses shown on Exhibit "A" attached hereto as provided in Rule 1207.

William F. Carr

SUBSCRIBED AND SWORN to before me this 20th day of July, 1994.

Notary Public

BEFORE THE
OIL CONSERVATION DIVISION
Santa Fe, New Mexico

Case Nos. <u>11023, 11024, 11025 and 11026</u> (Consolidated) Exhibit No. <u>5A</u>

Submitted by: AnSon Gas Corporation
Hearing Date: July 21, 1994

EXHIBIT A

Wood Oil Company 401 South Boston Avenue Suite 3100 Tulsa, OK 74103-4001

E. Lila Snow Post Office Box 700987 Tulsa, OK 74170

Melinda Investment Corp. Post Office Box 720389 McAllen, TX 78504

W. Wayne Gill and Merle Gill, husband and wife Post Office Box 3729 Midland, TX 79705

Betty Hawkins McRae Post Office Box 5401 Midland, TX 79704

Judith Hawkins Moore a/k/a Judith H. Moore 100 Seven Hollys Drive Yorktown, VA 23692

Betty Hawkins Post Office Box 5401 Midland, TX 79704

Charla Brace Green Post Office Box 701 Richland, WA 99352

LAWYERS

MICHAEL B. CAMPBELL WILLIAM F. CARR BRADFORD C. BERGE MARK F. SHERIDAN

PATRICIA A. MATTHEWS MICHAEL H. FELDEWERT DAVID B. LAWRENZ TANYA M. TRUJILLO JACK M. CAMPBELL

OF COUNSEL

JEFFERSON PLACE SUITE I - IIO NORTH GUADALUPE POST OFFICE BOX 2208 SANTA FE, NEW MEXICO 87504-2208 TELEPHONE: (505) 988-4421

TELECOPIER: (505) 983-6043

June 29, 1994

CERTIFIED MAIL RETURN RECEIPT REQUESTED

Wood Oil Company 401 South Boston Avenue Suite 3100 Tulsa, OK 74103-4001

> Re: Application of AnSon Gas Corporation for Compulsory Pooling, Lea County,

New Mexico

Gentlemen:

This letter is to advise you that AnSon Gas Corporation has filed the enclosed application with the New Mexico Oil Conservation Division seeking the force pooling of certain mineral interests in all formations to the base of the Strawn formation, in and under the SE/4 NW/4 of Section 33, Township 16 South, Range 38 East, N.M.P.M., Lea County, New Mexico. AnSon Gas Corporation proposes to dedicate the referenced pooled units to its Mary 33 Well No. 1 to be drilled at a standard oil well location in the SE/4 NW/4 of said Section 33.

This application has been set for hearing before a Division Examiner on July 21, 1994. You are not required to attend this hearing, but as an owner of an interest that may be subject to pooling, you may appear and present testimony. Failure to appear at that time and become a party of record will preclude you from challenging the matter at a later date.

Parties appearing in cases have been requested by the Division (Memorandum 2-90) to file a Prehearing Statement substantially in the form prescribed by the Division. Prehearing statements should be filed by 4:00 o'clock p.m. on the Friday before a scheduled hearing.

Verly truly yours,

WILLIAM F. CARR

ATTORNEY FOR ANSON GAS CORPORATION

WFC:mlh



Wood Oil Company 401 South Boston Avenue **Suite 3100** Tulsa, OK 74103-4001

	Postage:	\$.29
PS Form 3800 , June 1991	Certified Fi	1.00
	Special Double	
	Restricted	
	Return Red Life (A.1). to Whom 6 Life (A.1).	00.1
	Return Receion and which is Date; and Automotive of Notice and Automotive of Notice and Automotive of Notice and Notice a	
	TOTAL Poster 8 Fees	\$ 2.29
	JUN 29 1994	

DOMESTIC RETURN RECEIPT	PS Form 3811, Mar. 1988 * U.S.G.P.O. 1988-212-865
	7. Date of Delivery 7-5-94
	Signature - Agent
8. Addressee's Address (ONLY if requested and fee paid)	5. Signature — Address X
Always obtain signature of addressee or agent and DATE DELIVERED.	
Express Meil COD Return Receipt for Merchandise	Tulsa, OK 74103-4001
Type of Service: Registered Insured	Boston Avenue
P 111 532 842	3. Article Addressed to: 4. A
2. Restricted Delivery (Extra charge)	Show to whom delivered, date, and addresses address. (Extra charge)
s. Failure to do this will prevent this you the name of the person delivered see available. Consult postmaster	Put your address in the "RETURN TO" Space on the reverse side. Failure to do this will prevent this card from being returned to you. The return receipt fee will provide you the name of the person delivered to gent the date of delivery. For additional fees the following services are available. Consult postmaster for fees and phock by/sal for additional services is requested.
s are desired, and complete items	SENDER: Complete items 1 and 2 when additional services are desired, and complete items

LAWYERS

MICHAEL B. CAMPBELL
WILLIAM F. CARR
BRADFORD C. BERGE
MARK F. SHERIDAN

PATRICIA A. MATTHEWS
MICHAEL H. FELDEWERT
DAVID B. LAWRENZ
TANYA M. TRUJILLO

JACK M CAMPBELL OF COUNSEL JEFFERSON PLACE

SUITE I - IIO NORTH GUADALUPE
POST OFFICE BOX 2208

SANTA FE, NEW MEXICO 87504-2208

TELECOPIER: (505) 988-4421
TELECOPIER: (505) 983-6043

June 29, 1994

<u>CERTIFIED MAIL</u> RETURN RECEIPT REQUESTED

E. Lila Snow Post Office Box 720389 Tulsa, OK 74170

Re: Application of AnSon Gas Corporation for Compulsory Pooling, Lea County,

New Mexico

Dear Ms Snow:

This letter is to advise you that AnSon Gas Corporation has filed the enclosed application with the New Mexico Oil Conservation Division seeking the force pooling of certain mineral interests in all formations to the base of the Strawn formation, in and under the SE/4 NW/4 of Section 33, Township 16 South, Range 38 East, N.M.P.M., Lea County, New Mexico. AnSon Gas Corporation proposes to dedicate the referenced pooled units to its Mary 33 Well No. 1 to be drilled at a standard oil well location in the SE/4 NW/4 of said Section 33.

This application has been set for hearing before a Division Examiner on July 21, 1994. You are not required to attend this hearing, but as an owner of an interest that may be subject to pooling, you may appear and present testimony. Failure to appear at that time and become a party of record will preclude you from challenging the matter at a later date.

Parties appearing in cases have been requested by the Division (Memorandum 2-90) to file a Prehearing Statement substantially in the form prescribed by the Division. Prehearing statements should be filed by 4:00 o'clock p.m. on the Friday before a scheduled hearing.

Very truly yours,

WILLIAM F. ČARR

ATTORNEY FOR ANSON GAS CORPORATION

WFC:mlh

P 111 332 843



E. Lila Snow Post Office Box 700987 Tulsa, OK 74170

Puntage -	\$,29
Special Charles To	1.00
Restricted Decises, Fee	
Return For aipt Showing to Whom & Date Do year	1.00
Return Foreign Snowing Program Process Snowing Date, and Addresses & Allin TOTAL Postage & Fees Postmark or Date	1.30
CTAL Postage & Fees Postmark or Date	\$ 2.29
JUN 29 195	34

-	-865 DOMESTIC RETURN RECEIPT	* U.S.G.P.O. 1988-212-865	PS Form 3811, Mar. 1988
		7-7-94	7. Date of Dellyery
		ment-	Signadure - Agent
	8. Addrossee's Address (ONLY if requested and fee paid)	<i>A</i>	5. Signature — Address X
-	Always obtain signature of addressee or agent and <u>DATE DELIVERED</u> .	<u>-</u> -	:
	Express Mail COD Return Receipt for Merchandise)987	Post Office Box 700987 Tulsa, OK 74170
	Type of Service:	<u> </u>	E. Lila Snow
	4. Article Number 7 111 332 843		3. Article Addressed to:
	dress. 2. Restricted Delivery	es and check box(es) for additional service(s) requested. Show to whom delivered, date, and addressee's address. (Extra charge)	for fees and check box(es) for additional service(s) requested. 1. Show to whom delivered, date, and addressee's
	Put your address in the "RETURN TO" Space on the reverse side. Failure to do this Wilhprevent this card from being returned to you. The return receipt fee will provide you the name of the person demored to and the date of delivery. For additional fees the following services are available. Consult postmaster	'URN TO" Space on the reversu. The return receipt fee will be additional fees the following	Put your address in the "RET card from being returned to yo to and the date of delivery. For
	SENDER: Complete items 1 and 2 when additional services are desired, and complete items 1	ns 1 and 2 when additional	SENDER: Complete iten 3 and 4

LAWYERS

MICHAEL B. CAMPBELL
WILLIAM F. CARR
BRADFORD C. BERGE
MARK F. SHERIDAN
PATRICIA A. MATTHEWS
MICHAEL H. FELDEWERT

DAVID B. LAWRENZ
TANYA M. TRUJILLO

JACK M. CAMPBELL

JACK M. CAMPBELL OF COUNSEL JEFFERSON PLACE
SUITE 1 - 110 NORTH GUADALUPE
POST OFFICE BOX 2208

SANTA FE, NEW MEXICO 87504-2208
TELEPHONE: (505) 988-4421

TELECOPIER: (505) 983-6043

June 29, 1994

CERTIFIED MAIL RETURN RECEIPT REQUESTED

Melinda Investment Corp. Post Office Box 720389 McAllen, TX 78504

Re: Application of AnSon Gas Corporation for Compulsory Pooling, Lea County,

New Mexico

Gentlemen:

This letter is to advise you that AnSon Gas Corporation has filed the enclosed application with the New Mexico Oil Conservation Division seeking the force pooling of certain mineral interests in all formations to the base of the Strawn formation, in and under the SE/4 NW/4 of Section 33, Township 16 South, Range 38 East, N.M.P.M., Lea County, New Mexico. AnSon Gas Corporation proposes to dedicate the referenced pooled units to its Mary 33 Well No. 1 to be drilled at a standard oil well location in the SE/4 NW/4 of said Section 33.

This application has been set for hearing before a Division Examiner on July 21, 1994. You are not required to attend this hearing, but as an owner of an interest that may be subject to pooling, you may appear and present testimony. Failure to appear at that time and become a party of record will preclude you from challenging the matter at a later date.

Parties appearing in cases have been requested by the Division (Memorandum 2-90) to file a Prehearing Statement substantially in the form prescribed by the Division. Prehearing statements should be filed by 4:00 o'clock p.m. on the Friday before a scheduled hearing.

Very truly yours,

WILLIAM **F**. CARR

ATTORNEY FOR ANSON GAS CORPORATION

WFC:mlh



Melinda Investment Corp. Post Office Box 720389 McAllen, TX 78504

	P. Huge	\$,29
	Colomed For	1.00
	Sceop Delivery Fe	
	Plastricted Deriver.	
33	Return Becelor Should Life to Whom & Date Delice	1.00
alle	Return Receipt Space 1 1 17 Date, and Addresse 1 1 1 15	
ر '	FOTAL Postage & Foes	\$ 2.29
200	Postmark or Date	
rs Form 3000 , June 1991	JUN 29 1994	

LAWYERS

MICHAEL B. CAMPBELL
WILLIAM F. CARR
BRADFORD C. BERGE
MARK F. SHERIDAN

PATRICIA A. MATTHEWS
MICHAEL H. FELDEWERT
DAVID B. LAWRENZ
TANYA M. TRUJILLO

JACK M CAMPBELL
OF COUNSEL

JEFFERSON PLACE

SUITE 1 - 110 NORTH GUADALUPE
POST OFFICE BOX 2208

SANTA FE, NEW MEXICO 87504-2208

TELECOPIER: (505) 988-4421
TELECOPIER: (505) 983-6043

June 29, 1994

CERTIFIED MAIL RETURN RECEIPT REQUESTED

W. Wayne Gill and Merle Gill, husband and wife Post Office Box 3729 Midland, TX 79705

Re: Application of AnSon Gas Corporation for Compulsory Pooling, Lea County,

New Mexico

Dear Mr. and Mrs. Gill:

This letter is to advise you that AnSon Gas Corporation has filed the enclosed application with the New Mexico Oil Conservation Division seeking the force pooling of certain mineral interests in all formations to the base of the Strawn formation, in and under the SE/4 NW/4 of Section 33, Township 16 South, Range 38 East, N.M.P.M., Lea County, New Mexico. AnSon Gas Corporation proposes to dedicate the referenced pooled units to its Mary 33 Well No. 1 to be drilled at a standard oil well location in the SE/4 NW/4 of said Section 33.

This application has been set for hearing before a Division Examiner on July 21, 1994. You are not required to attend this hearing, but as an owner of an interest that may be subject to pooling, you may appear and present testimony. Failure to appear at that time and become a party of record will preclude you from challenging the matter at a later date.

Parties appearing in cases have been requested by the Division (Memorandum 2-90) to file a Prehearing Statement substantially in the form prescribed by the Division. Prehearing statements should be filed by 4:00 o'clock p.m. on the Friday before a scheduled hearing.

Very truly yours,

WILLIAM F. CARR

ATTORNEY FOR ANSON GAS CORPORATION

WFC:mlh

P 111 332 845



W. Wayne Gill and Merle Gill, husband and wife Post Office Box 3729 Midland, TX 79705

	Postage		\$,29	_
	Certified 7+		1.00	
	Special De			
	Restricted De			
981	Return Relief to Whom N.D.		1.00	
Sour, June 1	Return Policie Date, or EArc	й А.,		
ر. پ	TGTA, P < : & Fee-		\$ 2.29	
200	Postmark trick			
S Form	JUN	29 199	4	

_RAS DOMESTIC RETURN RECEIPT	0044 1-1000 110000 1008-019-885
-	7. Date of Dallyery
	6. Signature - Agent
	x/other / / Trokmel
8. Addressee's Address (ONLY If requested and fee paid)	6. Signature - Address
Always obtain signature or addressee or agent and DATE DELIVERED.	Midland, TX 79705
for Merchandise	Post Office Box 3729
Confided COD Return Receipt	Merle Gill, husband and wife
Registered	W. Wayne Gill and
Type of Service:	
P111 332 845	
4. Article Number	Article Addressed to:
ress. 2. □ Restricted Delivery (Extra charge)	Figes and check box(es) for additional service(s) requested. ☐ Show to whom delivered, date, and addressee's address. (Extra charge)
se side. Failure to do this will prevent this ovide you the name of the person delivered services are available. Consult postmaster	3 and 4. Our address in the "RETURN TO" Space on the reverse side. Failure to do this will prevent this our address in the "RETURN TO" Space on the reverse side. Failure to do this will prevent delivered and from being returned to you. The return receipt fee will provide you the name of the person delivered and the date of delivery. For additional fees the following services are available. Consult postmaster of and the date of delivery. For additional fees the following services are available. Consult postmaster.
ervices are desired, and complete items	SENDER: Complete Items 1 and 2 when additional services are desired, and complete items

Form 3800 Case 16

LAWYERS

MICHAEL B. CAMPBELL
WILLIAM F. CARR
BRADFORD C. BERGE
MARK F. SHERIDAN

PATRICIA A. MATTHEWS
MICHAEL H. FELDEWERT
DAVID B. LAWRENZ
TANYA M. TRUJILLO

JACK M. CAMPBELL

OF COUNSEL

SUITE I - 110 NORTH GUADALUPE

POST OFFICE BOX 2208

SANTA FE, NEW MEXICO 87504-2208

TELEPHONE: (505) 988-4421

TELECOPIER: (505) 983-6043

JEFFERSON PLACE

June 29, 1994

CERTIFIED MAIL RETURN RECEIPT REQUESTED

Betty Hawkins McRae Post Office Box 5401 Midland, TX 79704

Re: Application of AnSon Gas Corporation for Compulsory Pooling, Lea County,

New Mexico

Dear Ms McRae:

This letter is to advise you that AnSon Gas Corporation has filed the enclosed application with the New Mexico Oil Conservation Division seeking the force pooling of certain mineral interests in all formations to the base of the Strawn formation, in and under the SE/4 NW/4 of Section 33, Township 16 South, Range 38 East, N.M.P.M., Lea County, New Mexico. AnSon Gas Corporation proposes to dedicate the referenced pooled units to its Mary 33 Well No. 1 to be drilled at a standard oil well location in the SE/4 NW/4 of said Section 33.

This application has been set for hearing before a Division Examiner on July 21, 1994. You are not required to attend this hearing, but as an owner of an interest that may be subject to pooling, you may appear and present testimony. Failure to appear at that time and become a party of record will preclude you from challenging the matter at a later date.

Parties appearing in cases have been requested by the Division (Memorandum 2-90) to file a Prehearing Statement substantially in the form prescribed by the Division. Prehearing statements should be filed by 4:00 o'clock p.m. on the Friday before a scheduled hearing.

Very truly yours,

WILLIAM F. CARR

ATTORNEY FOR ANSON GAS CORPORATION

WFC:mlh



Betty Hawkins McRae Post Office Box 5401 Midland, TX 79704

Postage	\$, 29
Certified Fee	1.00
Snecial Jeni.	
Bestri No. 1-	
Heru Sec. 1 M. Wright W.	1,00
Petur Silvi Date and Ali	
•	\$ 2.29
Pustmark	
JUN 29	1994 4

4	-865 DOMESTIC RETURN RECEIPT	PS Form 3811, Mar. 1988 * U.S.G.P.O. 1988-212-865
L_		7-164
		7. Date of Delivery /
		× My Jam
		6. Signature – Agent
	8. Addrosseo's Address (ONLY if requested and fee paid)	5. Signature — Address X
<u> </u>	or agent and DATE DELIVERED.	
	Always obtain signature of addressee	
<u>L</u>	Express Mail Return Receipt for Merchandise	Midland, TX 79704
_		Post Office Box 5401
	Registered Insured	Betty Hawkins McRae
1_	P 111 332 846	
	4. Article Number	3. Article Addressed to:
<u> </u>	dress. 2. Restricted Delivery (Extra charge)	1. Show to whom delivered, date, and addressee's ad (Eura charge)
715	services are available. Consult postmaster	care from being returned to you, file return receipt te s wind round you the heliable. Consult postmaster to and the date of delivery. For additional fees the following services are available. Consult postmaster for fees and check box(es) for additional service(s) requested.
	se side. Failure to do this will prevent this	Put your address in the "RETURN TO" Space on the space side. Failure to do this will prevent this
لـّــ	services are desired, and complete items	SENDER: Complete Items 1 and 2 when additional services are desired, and complete items

LAWYERS

MICHAEL B. CAMPBELL
WILLIAM F. CARR
BRADFORD C. BERGE
MARK F. SHERIDAN
PATRICIA A. MATTHEWS
MICHAEL H. FELDEWERT
DAVID B. LAWRENZ
TANYA M. TRUJILLO

JACK M. CAMPBELL OF COUNSEL SANTA FE, NEW MEXICO 87504-2208

TELEPHONE: (505) 988-4421

TELECOPIER: (505) 983-6043

June 29, 1994

<u>CERTIFIED MAIL</u> RETURN RECEIPT REQUESTED

Judith Hawkins Moore a/k/a Judith H. Moore 100 Seven Hollys Drive Yorktown, VA 23692

Re: Application of AnSon Gas Corporation for Compulsory Pooling, Lea County,

New Mexico

Dear Ms Moore:

This letter is to advise you that AnSon Gas Corporation has filed the enclosed application with the New Mexico Oil Conservation Division seeking the force pooling of certain mineral interests in all formations to the base of the Strawn formation, in and under the SE/4 NW/4 of Section 33, Township 16 South, Range 38 East, N.M.P.M., Lea County, New Mexico. AnSon Gas Corporation proposes to dedicate the referenced pooled units to its Mary 33 Well No. 1 to be drilled at a standard oil well location in the SE/4 NW/4 of said Section 33.

This application has been set for hearing before a Division Examiner on July 21, 1994. You are not required to attend this hearing, but as an owner of an interest that may be subject to pooling, you may appear and present testimony. Failure to appear at that time and become a party of record will preclude you from challenging the matter at a later date.

Parties appearing in cases have been requested by the Division (Memorandum 2-90) to file a Prehearing Statement substantially in the form prescribed by the Division. Prehearing statements should be filed by 4:00 o'clock p.m. on the Friday before a scheduled hearing.

Very truly yours,

WILLIAM F. CARR

ATTORNEY FOR ANSON GAS CORPORATION

WFC:mlh



Judith Hawkins Moore a/k/a Judith H. Moore 100 Seven Hollys Drive Yorktown, VA 23692

	Postari	\$,29
	Cert Sea F	1.00
	Scotts	
	Reskieter	
10 , June 1991	Back Samuel to Alexander	(.00
	Princer de Natur de la	
	SINO	\$ 2,29
3800,	Postman	
Form	JUN 29 1994	
က္		

-865 DOMESTIC RETURN RECEIPT	PS Form 3811, Mar. 1988 + U.S.G.P.O. 1988-212-865
	7-6-94
	7. Date of Delivery
	×
	6. Signature/- Agent
requestea ana jee paia)	
8. Addressee's Address (ONLY if	5. Signature - Andress A
or agent and DATE DELIVERED.	
Always obtain signature of addressee	Yorktown, VA 23692
Express Mail For Merchandise	100 Seven Hollys Drive
Certified COD	a/k/a Judith H. Moore
Registered Insured	Judith Hawkins Moore
Type of Service:	
P 111 332 847	
4. Article Number	3. Article Addressed to:
fress. 2. Restricted Delivery (Extra charge)	1. Show to whom delivered, date, and addressee's address. (Extra charge)
services are available. Consuit postmaster ed.	to and the date of delivery. For additional fees the following services are available. Consult posumaster for fees and check boxies) for additional service(s) requested.
se side. Fallure to do this will prevent this ovide you the name of the person delivered	Put your address in the "RETURN TO" Space on the reverse side. Failure to do this will prevent this card from being returned to you. The return receipt fee will provide you the name of the person delivered
services are desired, and complete nems	SENDER: Complete items 1 and 2 when additional services are desired, and complete remains and A

LAWYERS

MICHAEL B. CAMPBELL
WILLIAM F. CARR
BRADFORD C. BERGE
MARK F. SHERIDAN

PATRICIA A. MATTHEWS
MICHAEL H. FELDEWERT
DAVID B. LAWRENZ
TANYA M. TRUJILLO

JACK M. CAMPBELL

OF COUNSEL

JEFFERSON PLACE
SUITE I - 110 NORTH GUADALUPE
POST OFFICE BOX 2208

SANTA FE, NEW MEXICO 87504-2208
TELEPHONE: (505) 988-4421
TELECOPIER: (505) 983-6043

June 29, 1994

CERTIFIED MAIL RETURN RECEIPT REQUESTED

Betty Hawkins Post Office Box 5401 Midland, TX 79704

Re: Application of AnSon Gas Corporation for Compulsory Pooling, Lea County,

New Mexico

Dear Ms Hawkins:

This letter is to advise you that AnSon Gas Corporation has filed the enclosed application with the New Mexico Oil Conservation Division seeking the force pooling of certain mineral interests in all formations to the base of the Strawn formation, in and under the SE/4 NW/4 of Section 33, Township 16 South, Range 38 East, N.M.P.M., Lea County, New Mexico. AnSon Gas Corporation proposes to dedicate the referenced pooled units to its Mary 33 Well No. 1 to be drilled at a standard oil well location in the SE/4 NW/4 of said Section 33.

This application has been set for hearing before a Division Examiner on July 21, 1994. You are not required to attend this hearing, but as an owner of an interest that may be subject to pooling, you may appear and present testimony. Failure to appear at that time and become a party of record will preclude you from challenging the matter at a later date.


Parties appearing in cases have been requested by the Division (Memorandum 2-90) to file a Prehearing Statement substantially in the form prescribed by the Division. Prehearing statements should be filed by 4:00 o'clock p.m. on the Friday before a scheduled hearing.

Very truly yours,

WILLIAM F. CARR

ATTORNEY FOR ANSON GAS CORPORATION

WFC:mlh



Betty Hawkins Post Office Box 5401 Midland, TX 79704

	Postage	- T
		\$,29
	Certified F	
	Special Objects	1,00
	Restricted Deliving	
991	Return Receipt 5 to Whore & Date 1 1	1.00
June 1991	Return Receipt Striction Date, and Address - Striction	1,00
	TOTA - Postage & Fees	\$ 2.29
က္က	Postmark or Dar-	
rorm	JUN 29 1994	
3		!

PS Form 3811, Mar. 1988 6. Signature Signature – Address SENDER: Complete items 1 and 2 when additional services are desired, and complete items 3 and 4.

3 and 4.

9 and 4.

9 and 4.

10 and 4.

11 and 2 when additional services are desired, and complete items 3 and 4.

12 and 4.

13 and 4.

14 and 2 when additional fees on the reverse side. Failure to do this will prevent this card from being returned to you. The return receipt fee will provide you the name of the person delivered to and the date of delivery. For additional fees the following services are available. Consult postmaster for fees and check box(es) for additional service(s) requested.

1. □ Show to whom delivered, date, and addressee's address.

2. □ Restricted Delivery 3. Article Addressed to: 7. Date of Delivery Midland, TX 79704 Post Office Box 5401 Betty Hawkins Agent + U.S.G.P.O. 1988-212-865 1-02 or agent and <u>DATE DELIVERED</u>.

8. Addressee's Address (ONLY if requested and fee paid) Type of Service:

Registered
Certified Always obtain signature of addressee Express Mail Article Number 2. Restricted Delivery (Extra charge) DOMESTIC RETURN RECEIPT Insured
COD
Return Receipt
for Merchandise 378

0000 DO.

LAWYERS

MICHAEL B. CAMPBELL
WILLIAM F. CARR
BRADFORD C. BERGE
MARK F. SHERIDAN

PATRICIA A. MATTHEWS
MICHAEL H. FELDEWERT
DAVID B. LAWRENZ
TANYA M. TRUJILLO

JACK M. CAMPBELL OF COUNSEL JEFFERSON PLACE
SUITE 1 - 110 NORTH GUADALUPE
POST OFFICE BOX 2208

SANTA FE, NEW MEXICO 87504-2208

TELEPHONE: (505) 988-4421

TELECOPIER: (505) 983-6043

June 29, 1994

<u>CERTIFIED MAIL</u> RETURN RECEIPT REQUESTED

Charla Brace Green Post Office Box 701 Richland, WA 99352

Re: Application of AnSon Gas Corporation for Compulsory Pooling, Lea County,

New Mexico

Dear Ms Green:

This letter is to advise you that AnSon Gas Corporation has filed the enclosed application with the New Mexico Oil Conservation Division seeking the force pooling of certain mineral interests in all formations to the base of the Strawn formation, in and under the SE/4 NW/4 of Section 33, Township 16 South, Range 38 East, N.M.P.M., Lea County, New Mexico. AnSon Gas Corporation proposes to dedicate the referenced pooled units to its Mary 33 Well No. 1 to be drilled at a standard oil well location in the SE/4 NW/4 of said Section 33.

This application has been set for hearing before a Division Examiner on July 21, 1994. You are not required to attend this hearing, but as an owner of an interest that may be subject to pooling, you may appear and present testimony. Failure to appear at that time and become a party of record will preclude you from challenging the matter at a later date.

Parties appearing in cases have been requested by the Division (Memorandum 2-90) to file a Prehearing Statement substantially in the form prescribed by the Division. Prehearing statements should be filed by 4:00 o'clock p.m. on the Friday before a scheduled hearing.

Very truly yours,

WILLIAM F. CARR

ATTORNEY FOR ANSON GAS CORPORATION

WFC:mlh

P 111 332 649 Receipt for Certified Mail

No insurance Coverage Provided

Charla Brace Green Post Office Box 701 Richland, WA 99352

	Postaci-	\$,29
3800, June 1991	Centrey 1.	1.00
	Special Living	1.00
	destricted (%)	ļ
	Peturnine legt (1); to Where \$ 0.5 (1)	1,00
	Petuin Ps. Jobs Date: and Add - 11 Add - 12	1,00
	TOTAL Pustage & Fees	\$ 2,29
	Postmark or Dia	
'S Form	JUN 2 9 1994	

PS Form 3811, Mar. 1988 Put your address in the "RETURN TO" Space on the reverse side. Failure to do this will prevent this card from being returned to you. The return receipt fee will provide you the name of the person delivered to end the date of delivery. For additional fees the following services are available. Consult postmaster for fees and check boxies) for additional service(s) requested.

1. Show to whom delivered, date, and addressee's address.

2. Restricted Delivery Date of Delivery Article Addressed to: Richland, WA 99352 Post Office Box 701 Charla Brace Green Complete items 1 and 2 when additional services are desired, and complete items * U.S.G.P.O. 1988-212-865 RIC Type of Service:
Registered
Centified
Express Mail or agent and DATE DELIVERED. Always obtain signature of addressee 2.

Restricted Delivery

(Extra charge) DOMESTIC RETURN RECEIPT * Address (ONLY t) 332 849 Insured
COD
Return Receipt
for Merchandise

BEFORE THE

OIL CONSERVATION DIVISION

NEW MEXICO DEPARTMENT OF ENERGY, MINERALS AND NATURAL RESOURCES

IN THE MATTER OF THE APPLICATION OF ANSON GAS CORPORATION FOR COMPULSORY POOLING, LEA COUNTY, NEW MEXICO.

CASE NO. 11024

AFFIDAVIT

STATE OF NEW MEXICO) ss. COUNTY OF SANTA FE)

William F. Carr, attorney in fact and authorized representative of AnSon Gas Corporation, the Applicant herein, being first duly sworn, upon oath, states that in accordance with the notice provisions of Rule 1207 of the New Mexico Oil Conservation Division the Applicant has attempted to find the correct addresses of all interested persons entitled to receive notice of this application and that notice has been given at the addresses shown on Exhibit "A" attached hereto as provided in Rule 1207.

William F. Carr

SUBSCRIBED AND SWORN to before me this day of July, 1994.

Notary Public

My Commission Expires:

BEFORE THE
OIL CONSERVATION DIVISION
Santa Fe, New Mexico

Case Nos. <u>11023, 11024, 11025 and 11026</u> (Consolidated) Exhibit No. <u>5B</u>

Submitted by: AnSon Gas Corporation
Hearing Date: July 21, 1994

EXHIBIT A

Wood Oil Company 401 South Boston Avenue Suite 3100 Tulsa, OK 74103-4001

E. Lila Snow Post Office Box 700987 Tulsa, OK 74170

Florence M. Anderson, Ind. and as Independent Executrix of the Estate of M.E. Anderson, deceased Post Office Box 720389 McAllen, TX 78504

Smith-Clement Exploration, Inc. 1802 Canyon Park Circle, #F Edmond, OK 73013

Betty Hawkins McRae Post Office Box 5401 Midland, TX 79704

Judith Hawkins Moore a/k/a Judith H. Moore 100 Seven Hollys Drive Yorktown, VA 23692

Betty Hawkins Post Office Box 5401 Midland, TX 79704

Charla Brace Green Post Office Box 701 Richland, WA 99352

LAWYERS

MICHAEL B. CAMPBELL
WILLIAM F. CARR
BRADFORD C. BERGE
MARK F. SHERIDAN
PATRICIA A. MATTHEWS
MICHAEL H. FELDEWERT
DAVID B. LAWRENZ
TANYA M. TRUJILLO

OF COUNSEL

JEFFERSON PLACE
SUITE 1 - 110 NORTH GUADALUPE
POST OFFICE BOX 2208

SANTA FE, NEW MEXICO 87504-2208

TELEPHONE: (505) 988-4421

TELECOPIER: (505) 983-6043

June 29, 1994

CERTIFIED MAIL RETURN RECEIPT REQUESTED

Wood Oil Company 401 South Boston Avenue Suite 3100 Tulsa, OK 74103-4001

Re: Application of AnSon Gas Corporation for Compulsory Pooling, Lea County,

New Mexico

Gentlemen:

This letter is to advise you that AnSon Gas Corporation has filed the enclosed application with the New Mexico Oil Conservation Division seeking the force pooling of certain mineral interests in all formations to the base of the Strawn formation, in and under the NE/4 SW/4 of Section 33, Township 16 South, Range 38 East, N.M.P.M., Lea County, New Mexico. AnSon Gas Corporation proposes to dedicate the referenced pooled units to its Lawrence 33 Well No. 1 to be drilled at a standard oil well location in the NE/4 SW/4 of said Section 33.

This application has been set for hearing before a Division Examiner on July 21, 1994. You are not required to attend this hearing, but as an owner of an interest that may be subject to pooling, you may appear and present testimony. Failure to appear at that time and become a party of record will preclude you from challenging the matter at a later date.

Parties appearing in cases have been requested by the Division (Memorandum 2-90) to file a Prehearing Statement substantially in the form prescribed by the Division. Prehearing statements should be filed by 4:00 o'clock p.m. on the Friday before a scheduled hearing.

Very truly yours,

WILLIAM F. CARR

ATTORNEY FOR ANSON GAS CORPORATION

WFC:mlh

Receipt for Certified Mail
Wood Oil Company
401 South Roston Average

401 South Boston Avenue **Suite 3100** Tulsa, OK 74103-4001

JUN 2 9 1994	1
Postmer iz Di	- 24 mar
107At, Polyage al Fees	\$ 2.29
Return Receipt (†) Date, and Adones	!
Parign Bull projection Whose & Date (1997)	1.00
Restricted Texas	
Special Delivery	
Certified Fire	1.00
^D ostage	\$,29

865 DOMESTIC RETURN RECEIPT	8 Form 3811, Mar. 1988 + U.S.G.P.O. 1988-212-865
	7. Date of Delivery 7-5-9 y
	6. Signature - Agenty X Out the least
8. Addrossoo's Addross (ONLY if requested and fee paid)	5. Signature – Address X
Always obtain signature of addressee or agent and DATE DELIVERED.	
Express Mail God Return Receipt for Merchandise	Suite 3100 Tulsa, OK 74103-4001
Type of Service: Registered insured	401 South Boston Avenue
4. Article Number P 111 332 858	3. Article Addressed to:
d. Restricted Delivery ress. 2. □ Restricted Delivery (Extra charge)	for tees and check box(es) for additional service(s) requested. 1. Show to whom delivered, date, and addressee's address. 2. Restricted Delivery (Extra charge)
e side. Failure to do this will prevent this vide you the name of the person delivered services are available. Consult postmaster	Put your address in the "RETURN TO" Space on the reverse side. Failure to do this will prevent this card from being returned to you. The return receipt free will provide you the name of the person delivered to and the date of delivery. For additional fees the following services are available. Consult postmaster
ervices are desired, and complete Items	SENDER: Complete Items 1 and 2 when additional services are desired, and complete Items

LAWYERS

MICHAEL B. CAMPBELL
WILLIAM F. CARR
BRADFORD C. BERGE
MARK F. SHERIDAN

PATRICIA A. MATTHEWS
MICHAEL H. FELDEWERT
DAVID B. LAWRENZ
TANYA M. TRUJILLO

JACK M. CAMPBELL
OF COUNSEL

JEFFERSON PLACE
SUITE I - 110 NORTH GUADALUPE
POST OFFICE BOX 2208
SANTA FE, NEW MEXICO 87504-2208

TELEPHONE: (505) 988-4421
TELECOPIER: (505) 983-6043

June 29, 1994

CERTIFIED MAIL RETURN RECEIPT REQUESTED

E. Lila Snow Post Office Box 700987 Tulsa, OK 74170

Re: Application of AnSon Gas Corporation for Compulsory Pooling, Lea County,

New Mexico

Dear Ms Snow:

This letter is to advise you that AnSon Gas Corporation has filed the enclosed application with the New Mexico Oil Conservation Division seeking the force pooling of certain mineral interests in all formations to the base of the Strawn formation, in and under the NE/4 SW/4 of Section 33, Township 16 South, Range 38 East, N.M.P.M., Lea County, New Mexico. AnSon Gas Corporation proposes to dedicate the referenced pooled units to its Lawrence 33 Well No. 1 to be drilled at a standard oil well location in the NE/4 SW/4 of said Section 33.

This application has been set for hearing before a Division Examiner on July 21, 1994. You are not required to attend this hearing, but as an owner of an interest that may be subject to pooling, you may appear and present testimony. Failure to appear at that time and become a party of record will preclude you from challenging the matter at a later date.

Parties appearing in cases have been requested by the Division (Memorandum 2-90) to file a Prehearing Statement substantially in the form prescribed by the Division. Prehearing statements should be filed by 4:00 o'clock p.m. on the Friday before a scheduled hearing.

Very truly yours,

WILLIAM F. CARR

ATTORNEY FOR ANSON GAS CORPORATION

WFC:mlh

P 111 332 859 Receipt for Certified Mail
No Insurance Ceverage Provided

E. Lila Snow Post Office Box 700987 Tulsa, OK 74170

P stage	\$.29
Certified Fee	1.00
Special Delivers to	
Hestricted Device	
Return Rete of Strick Vision & Divin	1.00
Butum Peccat Science 1 177 Date, and Addres	
TOTAL Pristage. Silfaes	\$ 2.29
Postmark or Dat	
JUN 29 1994	

SENDER: Complete Items 1 and 2 when additional services are desired, and complete Items 2 and 4. Put your address in the "RETURN TO" Space on the reverse side. Failure to do this will prevent this card from being returned to you. The return receipt fee will provide you the name of the person delivered to and the date of delivery. For additional service(s) requested. 1. Show to whom delivered, date, and addressee's address. 2. Restricted Delivery (Extra charge) 3. Article Addressed to: E. Lila Show to whom delivered, date, and addressee's address. 2. Restricted Delivery (Extra charge) Type of Service: Registered COD Type of Service: Recurr charge) Always obtain signature of addressee or agent and DATE DELIVERED. 5. Signature — Agent Always obtain signature of addressee (ONLY V requested and fee paid) 7. Date of Delivery A 7. Date of Delivery	865 DOMESTIC RETURN RECEIPT	PS Form 3811, Mar. 1988 * U.S.Q.P.O. 1988-212-865	PS Form 3
SENDER: Complete Items 1 and 2 when additional services are desired, and complete Items 3 and 4. Put your address in the "RETURN TO" Space on the reverse side. Failure to do this will prevent this card from being returned to you. The return receipt fee will provide you the name of the person delivered to and the date of delivery. For additional fees the following services are available. Consult postmaster for fees and check box(es) for additional services in equested. 1. Show to whom delivered, date, and addressee's address. 2. Restricted Delivery (Extra charge) 3. Article Addressed to: 4. Article Number Post Office Box 700987 Type of Service: Registered Consult postmaster of Consult postmaster. Type of Service: Registered Consult postmaster of Extra charge) A. Article Number A. Article Number Registered Consult postmaster of the person delivery (Extra charge) A. Article Number A. Article Number Registered Consult postmaster of Extra charge) A. Article Number B. Article Number A. Article Number A. Article Number A. Article Number B. Article		F Bellyery () 1794	7. Date
SENDER: Complete items 1 and 2 when additional services are desired, and complete items 3 and 4. Put your address in the "RETURN TO" Space on the reverse side. Failure to do this will prevent this card from being returned to you. The return receipt fee will provide you the name of the person delivered to and the date of delivery. For additional services fee in colonwing services are available. Consult postmaster for fees and check box(es) for additional services is equested. 1. □ Show to whom delivered, date, and addresses a ddress. 2. □ Restricted Delivery (Extra charge) 3. Article Addressed to: 1. □ Show to whom delivered, date, and complete items of the person delivered to reduce a valiable. Consult postmaster for fees and check box(es) for addresses address. 2. □ Restricted Delivery (Extra charge) 4. Article Number Type of Service: □ Registered □ COD □ Express Mail □ Return Receipt or agent and DATE DELLYERED. 5. Signature — Address 6. Signature — Addresse (ONLY if requested and fee paid) 7. Certified □ COD □ Express Mail □ Return Receipt or agent and DATE DELLYERED. 8. Addressee's Addresse (ONLY if requested and fee paid)		VV^{-1}	
SENDER: Complete items 1 and 2 when additional services are desired, and complete items 3 and 4. Put your address in the "RETURN TO" Space on the reverse side. Failure to do this will prevent this card from being returned to you. The return receipt fee will provide you the name of the person delivered to and the date of delivery. For additional services is requested. 1. □ Show to whom delivered, date, and addressee's address. 2. □ Restricted Delivery (Extra charge) 3. Article Addressed to: 4. Article Number Post Office Box 700987 Type of Service: □ Registered □ cop □ Express Mail □ Return Receipt for Merchandise Always obtain signature of addressee or agent and DATE DELIVERED.	8. Addressee's Address (ONLY if requested and fee paid)	ure — Address	
SENDER: Complete Items 1 and 2 when additional services are desired, and complete Items 3 and 4. Put your address in the "RETURN TO" Space on the reverse side. Failure to do this will prevent this card from being returned to you. The return receipt fee will provide you the name of the person delivered to red to and the date of delivery. For additional service(s) requested. 1. Show to whom delivered, date, and addressee's address. 2. Restricted Delivery (Extra charge) 3. Article Addressed to: 4. Article Number Post Office Box 700987 Type of Service: Restricted Delivery (Extra charge) A. Article Number 3.32 & \$\frac{1}{2}\$ Certified Cob Return Receipt Cob Return R	Always obtain signature of addressee or agent and DATE DELIVERED.		
SENDER: Complete Items 1 and 2 when additional services are desired, and complete Items 3 and 4. 2 and 4. 2 and 4. 2 and 4. Put your address in the "RETURN TO" Space on the reverse side. Failure to do this will prevent this card from being returned to you. The return receipt fee will provide you the name of the person delivered to and the date of delivery. For additional services in services are available. Consult postmaster for fees and check box(es) for additional services!) requested. 1. □ Show to whom delivered, date, and addressee's address. 2. □ Restricted Delivery (Extra charge) 3. Article Addressed to: 4. Article Number 4. Article Number Type of Services: □ Registered □ Insured		st Office Box 700987 lsa, QK 74170	T ₁
SENDER: Complete Items 1 and 2 when additional services are desired, and complete Items 3 and 4. Put your address in the "RETURN TO" Space on the reverse side. Failure to do this will prevent this card from being returned to you. The return receipt fee will provide you the name of the person delivered to and the date of delivery. For additional fees the following services are available. Consult postmaster for fees and check box(es) for additional service(s) requested. 1. □ Show to whom delivered, date, and addressee's address. 2. □ Restricted Delivery (Extra charge) 3. Article Addressed to: 4. Article Number]□ <u>§</u>	Lila Snow	iπ
SENDER: Complete items 1 and 2 when additional services are desired, and complete items 3 and 4. 3 and 4. 3 and 4. Put your address in the "RETURN TO" Space on the reverse side. Failure to do this will prevent this card from being returned to you. The return receipt fee will provide you the name of the person delivered to and the date of delivery. For additional fees the following services are available. Consult postmaster for fees and check box(es) for additional service(s) requested. 1. □ Show to whom delivered, date, and addressee's address. 2. □ Restricted Delivery (Extra charge)	4. Article Number	Addressed to:	3. Artick
SENDER: Complete items 1 and 2 when additional services are desired, and complete items 3 and 4. 2 and 4. Put your address in the "RETURN TO" Space on the reverse side. Failure to do this will prevent this card from being returned to you. The return receipt fee will provide you the name of the person delivered to and the date of delivery. For additional fees the following services are available. Consult postmaster to and the date of delivery.	iress. 2. Restricted Delivery (Extra charge)	by to whom delivered, date, and addressee's addressee'	1. Ges
SENDER: Complete items 1 and 2 when additional services are desired, and complete items	se side. Failure to do this will prevent this ovide you the name of the person delivered services are available. Consult postmaster	ddress in the "RETURN TO" Space on the reverbeing returned to you. The return receipt fee will pudate of delivery. For additional fees the following	Put your card from to and the
	services are desired, and complete items	ER: Complete items 1 and 2 when additional	Nas •

LAWYERS

MICHAEL B. CAMPBELL
WILLIAM F. CARR
BRADFORD C. BERGE
MARK F. SHERIDAN

PATRICIA A. MATTHEWS
MICHAEL H. FELDEWERT
DAVID B. LAWRENZ
TANYA M. TRUJILLO

JACK M. CAMPBELL OF COUNSEL JEFFERSON PLACE

SUITE 1 - 110 NORTH GUADALUPE POST OFFICE BOX 2208 SANTA FE, NEW MEXICO 87504-2208

TELECOPIER: (505) 988-4421
TELECOPIER: (505) 983-6043

June 29, 1994

CERTIFIED MAIL RETURN RECEIPT REQUESTED

Florence M. Anderson, Ind. and as Independent Executrix of the Estate of M.E. Anderson, deceased Post Office Box 72089 McAllen, TX 78504

Re: Application of AnSon Gas Corporation for Compulsory Pooling, Lea County,

New Mexico

Dear Ms Anderson:

This letter is to advise you that AnSon Gas Corporation has filed the enclosed application with the New Mexico Oil Conservation Division seeking the force pooling of certain mineral interests in all formations to the base of the Strawn formation, in and under the NE/4 SW/4 of Section 33, Township 16 South, Range 38 East, N.M.P.M., Lea County, New Mexico. AnSon Gas Corporation proposes to dedicate the referenced pooled units to its Lawrence 33 Well No. 1 to be drilled at a standard oil well location in the NE/4 SW/4 of said Section 33.

This application has been set for hearing before a Division Examiner on July 21, 1994. You are not required to attend this hearing, but as an owner of an interest that may be subject to pooling, you may appear and present testimony. Failure to appear at that time and become a party of record will preclude you from challenging the matter at a later date.

Parties appearing in cases have been requested by the Division (Memorandum 2-90) to file a Prehearing Statement substantially in the form prescribed by the Division. Prehearing statements should be filed by 4:00 o'clock p.m. on the Friday before a scheduled hearing.

Very truly yours,

WILLIAM F. CARR

ATTORNEY FOR ANSON GAS CORPORATION

WFC:mlh



Florence M. Anderson, Ind. and as Independent Executrix of the Estate of M.E. Anderson, deceased Post Office Box 720389 McAllen, TX 78504

Postage	\$,29
Certified Fire	1.00
Special Dell'ery -	
Restricted Deliver	
Return Receipt Sricking to Whom & Date (1997)	1,00
Return Receipt Snowing a storier Date, and Address of Address	
TOTAL Postage & Fees	\$ 2.29
Postmark or Dat	
JUN 2 9 199	34

PS Form 3811, Mar. 1988 Signature - Address Article Addressed to: Date of Delivery McAlien, TX 78504 of M.E. Anderson, deceased Post Office Box 720389 Independent Executrix of the Estate Florence M. Anderson, Ind. and as Complete items 1 and 2 when additional services are desired, and complete items in the "RETURN TO" Space on the reverse side. Failure to do this will prevent this sturned to you. The return receipt fee will provide you the name of the person delivered delivery, For additional fees the following services are available. Consult postmaster * U.S.G.P.O. 1988-212-865 Type of Service:
Registered
Contilled
Express Mail Alwaya obtair ☐ Restricted Delivery (Extra charge) DOMESTIC RETURN RECEIPT 332 860 Insured
COD
Return Receipt
for Merchandise

LAWYERS

MICHAEL B. CAMPBELL
WILLIAM F. CARR
BRADFORD C. BERGE
MARK F. SHERIDAN
----PATRICIA A, MATTHEWS
MICHAEL H. FELDEWERT
DAVID B. LAWRENZ

JACK M. CAMPBELL
OF COUNSEL

JEFFERSON PLACE
SUITE 1 - 110 NORTH GUADALUPE
POST OFFICE BOX 2208

SANTA FE, NEW MEXICO 87504-2208
TELEPHONE: (505) 988-4421

TELECOPIER: (505) 983-6043

June 29, 1994

CERTIFIED MAIL RETURN RECEIPT REQUESTED

Smith-Clement Exploration, Inc. 1802 Canyon Park Circle, #F Edmond, OK 73013

Re: Application of AnSon Gas Corporation for Compulsory Pooling, Lea County,

New Mexico

Gentlemen:

This letter is to advise you that AnSon Gas Corporation has filed the enclosed application with the New Mexico Oil Conservation Division seeking the force pooling of certain mineral interests in all formations to the base of the Strawn formation, in and under the NE/4 SW/4 of Section 33, Township 16 South, Range 38 East, N.M.P.M., Lea County, New Mexico. AnSon Gas Corporation proposes to dedicate the referenced pooled units to its Lawrence 33 Well No. 1 to be drilled at a standard oil well location in the NE/4 SW/4 of said Section 33.

This application has been set for hearing before a Division Examiner on July 21, 1994. You are not required to attend this hearing, but as an owner of an interest that may be subject to pooling, you may appear and present testimony. Failure to appear at that time and become a party of record will preclude you from challenging the matter at a later date.

Parties appearing in cases have been requested by the Division (Memorandum 2-90) to file a Prehearing Statement substantially in the form prescribed by the Division. Prehearing statements should be filed by 4:00 o'clock p.m. on the Friday before a scheduled hearing.

Very truly yours,

WILLIAM F. CARR

ATTORNEY FOR ANSON GAS CORPORATION

WFC:mlh

b 717 335 9P7



Smith-Clement Exploration, Inc. 1802 Canyon Park Circle, #F Edmond, OK 73013

	Postage	\$,29
	Certinal Fer	1.00
	Special Delivery Fr	
	Restricted Deliver, F	
991	Return Receipt 5" to Whom & Date De:	1.00
ine 1	Return Rede bt Show is 1200 f Date, and Addresses 1912 for	
ט, טו	TOTAL Postage & Fees	\$ 2.29
081	Postmark or Date	
os Form 3800 , June 1991	JUN 2 9 1994	

	-865 DOMESTIC RETURN RECEIPT	PS Form 3811, Mar. 1988 * U.S.Q.P.O. 1988-212-865
		7. Date of Delivery 7 - 5 - 94
		× Ethnerson
		6. Signature Agent
	requested and fee paid)	x SIK
	8. Addressee's Address (ONLY if	 Signatuje → Address
	Always obtain-eignature of addresses or agent and DATE DELIVERED.	
	No.	Edmond, OK 73013
-	Contilled COD	1802 Canyon Park Circle, #F
	[ce:	Smith-Clement Exploration, Inc.
بحب	P 111 332 861	
	4. Article Number	3. Article Addressed to:
۰, ۵۰۰	dress. 2. Restricted Delivery 334	1. Show to whom delivered, data, and addressee's ed (Extra charge)
	rse side. Fallure to do this will prevent this rovide you the name of the parson delivered services are available. Consult postmaster	Put your address in the "RETURN TO" Space on the reverse side. Failure to do this will brevers this card from being returned to you. The return receipt fee will provide you the name of the parson delivered to and the date of the livery. For additional teached to and the date of delivery. For additional teached to any services are available. Consult posturaster for the party of th
	services are desired, affid complete tema.	SENDER: Complete items 1 and 2 when additional services are desired, affid complete from 3 and 4.

LAWYERS

MICHAEL B. CAMPBELL
WILLIAM F. CARR
BRADFORD C. BERGE
MARK F. SHERIDAN

PATRICIA A. MATTHEWS
MICHAEL H. FELDEWERT
DAVID B. LAWRENZ
TANYA M. TRUJILLO
JACK M. CAMPBELL

OF COUNSEL

JEFFERSON PLACE
SUITE I - 110 NORTH GUADALUPE
POST OFFICE BOX 2208

SANTA FE, NEW MEXICO 87504-2208
TELEPHONE: (505) 988-4421

TELECOPIER: (505) 988-4421 TELECOPIER: (505) 983-6043

June 29, 1994

CERTIFIED MAIL RETURN RECEIPT REQUESTED

Betty Hawkins McRae Post Office Box 5401 Midland, TX 79704

Re: Application of AnSon Gas Corporation for Compulsory Pooling, Lea County,

New Mexico

Dear Ms McRae:

This letter is to advise you that AnSon Gas Corporation has filed the enclosed application with the New Mexico Oil Conservation Division seeking the force pooling of certain mineral interests in all formations to the base of the Strawn formation, in and under the NE/4 SW/4 of Section 33, Township 16 South, Range 38 East, N.M.P.M., Lea County, New Mexico. AnSon Gas Corporation proposes to dedicate the referenced pooled units to its Lawrence 33 Well No. 1 to be drilled at a standard oil well location in the NE/4 SW/4 of said Section 33.

This application has been set for hearing before a Division Examiner on July 21, 1994. You are not required to attend this hearing, but as an owner of an interest that may be subject to pooling, you may appear and present testimony. Failure to appear at that time and become a party of record will preclude you from challenging the matter at a later date.

Parties appearing in cases have been requested by the Division (Memorandum 2-90) to file a Prehearing Statement substantially in the form prescribed by the Division. Prehearing statements should be filed by 4:00 o'clock p.m. on the Friday before a scheduled hearing.

Very truly yours,

WILLIAM F. CARR

ATTORNEY FOR ANSON GAS CORPORATION

WFC:mlh



Betty Hawkins McRae Post Office Box 5401 Midland, TX 79704

	Pastage	\$,29
3800, June 1991	Certinea Five	1,00
	Special Delivery Fre	
	Restricted Derivery	
	Peturn Reperct Show to Whom & Date Devicers	1.00
	Return Phoe of Snov (1995) Date, and Addressee (Althiss	i
	TOTAL Postage & Fees	\$ 2.29
	Postmark or Date	
PS Form	JUN 2 9 1994	

	-865 DOMESTIC RETURN RECEIPT	P8 Form 3811, Mar. 1988 * U.S.G.P.O. 1988-212-865
		7. Date of Delivery
		* Mus Ikm
_		6. Signature / Agent
	B. Addressee's Address (ONLY if requested and fee paid)	b. Signature — Address X
	Always obtain signature of addressee or agent and DATE DELIVERED.	
	Express Mail Return Receipt for Merchandise	Midland, TX 79704
		Post Office Box 5401
	Type of Service:	Betty Hawkins McRae
	P 111 332 862	
	4. Article Number	3. Article Addressed to:
	Idress. 2. Restricted Delivery (Extra charge)	1. Show to whom delivered, date, and addressee's ad (Extra charge)
تال	ree side. Failure to do this will preyent this rovide you the name of the person delivered services are available. Consult postmaster	Put your address in the "RE I WIN I O" Space on the reverse side. Failure to go this will preye card from being returned to you. The return receipt fee will provide you the nathout the person of to and the date of delivery. For additional fees the following services are available. Consult post for the person of the person
Ş	services are desired, and complete items	SENDER: Complete items 1 and 2 when additional services are desired, end complete items 3 and 4.
_		

LAWYERS

MICHAEL B. CAMPBELL
WILLIAM F. CARR
BRADFORD C. BERGE
MARK F. SHERIDAN

PATRICIA A. MATTHEWS
MICHAEL H. FELDEWERT
DAVID B. LAWRENZ
TANYA M. TRUJILLO

JACK M. CAMPBELL OF COUNSEL JEFFERSON PLACE
SUITE I - 110 NORTH GUADALUPE
POST OFFICE BOX 2208

SANTA FE, NEW MEXICO 87504-2208
TELEPHONE: (505) 988-4421

TELEPHONE: (505) 988-4421
TELECOPIER: (505) 983-6043

June 29, 1994

CERTIFIED MAIL RETURN RECEIPT REQUESTED

Judith Hawkins Moore a/k/a Judith H. Moore 100 Seven Hollys Drive Yorktown, VA 23692

Re: Application of AnSon Gas Corporation for Compulsory Pooling, Lea County,

New Mexico

Dear Ms Moore:

This letter is to advise you that AnSon Gas Corporation has filed the enclosed application with the New Mexico Oil Conservation Division seeking the force pooling of certain mineral interests in all formations to the base of the Strawn formation, in and under the NE/4 SW/4 of Section 33, Township 16 South, Range 38 East, N.M.P.M., Lea County, New Mexico. AnSon Gas Corporation proposes to dedicate the referenced pooled units to its Lawrence 33 Well No. 1 to be drilled at a standard oil well location in the NE/4 SW/4 of said Section 33.

This application has been set for hearing before a Division Examiner on July 21, 1994. You are not required to attend this hearing, but as an owner of an interest that may be subject to pooling, you may appear and present testimony. Failure to appear at that time and become a party of record will preclude you from challenging the matter at a later date.

Parties appearing in cases have been requested by the Division (Memorandum 2-90) to file a Prehearing Statement substantially in the form prescribed by the Division. Prehearing statements should be filed by 4:00 o'clock p.m. on the Friday before a scheduled hearing.

Very truly yours,

WILLIAM F. CARR

ATTORNEY FOR ANSON GAS CORPORATION

WFC:mlh

777 335 8P3



Judith Hawkins Moore a/k/a Judith H. Moore 100 Seven Hollys Drive Yorktown, VA 23692

	Pustage	\$,29
	Certifica Field	1.00
	Specia Convert	
	Restricted Delike :	
1991	Return Record 5 to Whom & Dati-	1.00
n) e	Return Revelot Selection (1) Date, and Addices to the	
ر 0	TOTA, P. stage, 8 Sees	\$ 2.29
Form 3800, June 1991	Postmark of Dat	
	JUN 2 9 1994	
န္		

PS Form 3811, Mar. 1988 Date of Delivery Article Addressed to: a/k/a Judith H. Moore Yorktown, VA 23692 Judith Hawkins Moore 100 Seven Hollys Drive Complete items 1 and 2 when additional services are desired, and complete items In the "RETURN TO" Space on the reverse side. Failure to do this will prevent this sturned to you. The return receipt fee will provide you the name of the person delivered f delivery. For additional fees the following services are available. Consult postmaster CK box(es) for additional service(s) requested.

whom delivered, date, and addressee's address.

2. Restricted Delivery * U.S.G.P.O. 1988-212-865 Type of Service:
Registered
Contilled
Express Mail 8. Addressee's Address (ONLY ij requested and fee paid) or agent and DATE DELIVERED. Always obtain signature of addressee 2. Restricted Delivery (Extra charge) DOMESTIC RETURN RECEIPT Insured
COD
Return Receipt
for Merchandise 863

LAWYERS

MICHAEL B. CAMPBELL
WILLIAM F. CARR
BRADFORD C. BERGE
MARK F. SHERIDAN
PATRICIA A. MATTHEWS

PATRICIA A. MATTHEWS
MICHAEL H. FELDEWERT
DAVID B. LAWRENZ
TANYA M. TRUJILLO

JACK M. CAMPBELL OF COUNSEL JEFFERSON PLACE
SUITE I - IIO NORTH GUADALUPE
POST OFFICE BOX 2208

SANTA FE, NEW MEXICO 87504-2208
TELEPHONE: (505) 988-4421

TELECOPIER: (505) 983-6043

June 29, 1994

CERTIFIED MAIL RETURN RECEIPT REQUESTED

Betty Hawkins Post Office Box 5401 Midland, TX 79704

Re: Application of AnSon Gas Corporation for Compulsory Pooling, Lea County,

New Mexico

Dear Ms Hawkins:

This letter is to advise you that AnSon Gas Corporation has filed the enclosed application with the New Mexico Oil Conservation Division seeking the force pooling of certain mineral interests in all formations to the base of the Strawn formation, in and under the NE/4 SW/4 of Section 33, Township 16 South, Range 38 East, N.M.P.M., Lea County, New Mexico. AnSon Gas Corporation proposes to dedicate the referenced pooled units to its Lawrence 33 Well No. 1 to be drilled at a standard oil well location in the NE/4 SW/4 of said Section 33.

This application has been set for hearing before a Division Examiner on July 21, 1994. You are not required to attend this hearing, but as an owner of an interest that may be subject to pooling, you may appear and present testimony. Failure to appear at that time and become a party of record will preclude you from challenging the matter at a later date.

Parties appearing in cases have been requested by the Division (Memorandum 2-90) to file a Prehearing Statement substantially in the form prescribed by the Division. Prehearing statements should be filed by 4:00 o'clock p.m. on the Friday before a scheduled hearing.

Very truly yours,

WILLIAM F. CARR

ATTORNEY FOR ANSON GAS CORPORATION

WFC:mlh



Betty Hawkins Post Office Box 5401 Midland, TX 79704

	Postage	\$,29
PS Form 3800 , June 1991	Certified Fale	1.00
	Special Content Fe	
	Restricted Devier, Fr	
	Return Recent Ships to Whom & Dute Deline	1.00
	Retail Relie; t Sr	
	TOPAL Postaga 8 Fees	\$ 2.29
	Postmurk or Date	
	JUN 29 19	94
ച് 🏻		

-865 DOMESTIC RETURN RECEIPT	PS Form 3811, Mar. 1988 + U.S.G.P.O. 1988-212-865
2 1994	7. Date of Delivery
ID	* My Jon
All JOL IN	6. Signature — Agent
requested and fee baid)	5. Signature — Address X
Always obtain signature of addressee or agent and DATE DELIVERED.	1
Express Mail Return Receipt for Merchandise	Midland, TX 79704
	Post Office Box 5401
Type of Service:	Betty Hawkins
P111 332 864	Č.
4. Article Number	3. Article Addressed to:
dress. 2. Restricted Delivery	1. Show to whom delivered, date, and addressee's address. 2. Restricted Delivery (Extra charge)
se side. Failure to do this will brevent this ovide you the name of the person delivered services are available. Consult postmaster	Put your address in the "RETURN TO" Space on the reverse side, Failure to do this will breven cerd from being returned to you. The return receipt fee will provide you the name of the person delity and the date of delivery. For additional fees the following services are available. Consult postm
services are desired, and complete items	SENDER: Complete items 1 and 2 when additional services are desired, and complete items 3 and 4.

LAWYERS

MICHAEL B. CAMPBELL
WILLIAM F. CARR
BRADFORD C. BERGE
MARK F. SHERIDAN

PATRICIA A. MATTHEWS
MICHAEL H. FELDEWERT
DAVID B. LAWRENZ
TANYA M. TRUJILLO

DAVID B. LAWRENZ
TANYA M. TRUJILLO

JACK M. CAMPBELL

OF COUNSEL

JEFFERSON PLACE
SUITE I - 110 NORTH GUADALUPE
POST OFFICE BOX 2208

SANTA FE, NEW MEXICO 87504-2208

TELEPHONE: (505) 988-4421

TELECOPIER: (505) 983-6043

June 29, 1994

CERTIFIED MAIL RETURN RECEIPT REQUESTED

Charla Brace Green Post Office Box 701 Richland, WA 99352

Re: Application of AnSon Gas Corporation for Compulsory Pooling, Lea County,

New Mexico

Dear Ms Green:

This letter is to advise you that AnSon Gas Corporation has filed the enclosed application with the New Mexico Oil Conservation Division seeking the force pooling of certain mineral interests in all formations to the base of the Strawn formation, in and under the NE/4 SW/4 of Section 33, Township 16 South, Range 38 East, N.M.P.M., Lea County, New Mexico. AnSon Gas Corporation proposes to dedicate the referenced pooled units to its Lawrence 33 Well No. 1 to be drilled at a standard oil well location in the NE/4 SW/4 of said Section 33.

This application has been set for hearing before a Division Examiner on July 21, 1994. You are not required to attend this hearing, but as an owner of an interest that may be subject to pooling, you may appear and present testimony. Failure to appear at that time and become a party of record will preclude you from challenging the matter at a later date.

Parties appearing in cases have been requested by the Division (Memorandum 2-90) to file a Prehearing Statement substantially in the form prescribed by the Division. Prehearing statements should be filed by 4:00 o'clock p.m. on the Friday before a scheduled hearing.

Very truly yours,

WILLIAM F. CARR

ATTORNEY FOR ANSON GAS CORPORATION

WFC:mlh

P 111 332 865 Receipt for Certified Mail
No Insurance Coverage Provided

Charla Brace Green Post Office Box 701 Richland, WA 99352

	Füstegr.			\$,29	
	Cartified len			1.00	_
	Spring in Let				_
	Pestricted Dis				_
1991	Return Provide 12 Who his full			1.00	
JEIG ,	Actum (A. esp. Date (a. d. Akto				_
3800 , June 1991	TOTA Fildes Sitems			\$2.29	_
088	Postmark ar				_
S Form	JUN 29 1994				

-865 DOMESTIC RETURN RECEIPT	PS Form 3811 13 Mar. 1988 * U.S.G.P.O. 1988-212-865
0500	7. Date of Ballvary)
1994	X Signature; Agent
8. Addressee Address (Chicago requested a regie paid)	X Signeture — Address
Always obtain signature of addresses or agent and DATE of the signature	
Express Mail Return Receipt for Merchandise	Richland, WA 99352
	Charla Brace Green Post Office Box 701
4. Article Number P 111 332 865	3. Article Addressed to:
ress. 2. Restricted Delivery (Estra charge)	for fees and check box(es) for additional service(s) requestion. 1. Show to whom delivered, date, and addressee and addressee and addressee and the state of th
se side. Failure to do this will prevent this ovide you the name of the person delivered services are available. Consult postmaster	Put your address in the "RETURN TO" Space on the reverse side. Failure to do this will prevent this card from being returned to you. The return receipt fee will provide you the name of the person delivered to and the date of delivery. For additional fees the following services are available. Consult postmaster
services are desired, and complete items	SENDER: Complete items 1 and 2 when additional services are desired, and complete items 3 and 4

BEFORE THE

OIL CONSERVATION DIVISION

NEW MEXICO DEPARTMENT OF ENERGY, MINERALS AND NATURAL RESOURCES

IN THE MATTER OF THE APPLICATION OF ANSON GAS CORPORATION FOR COMPULSORY POOLING, LEA COUNTY, NEW MEXICO.

CASE NO. 11025

$\mathbf{A}\mathbf{J}$	FF	ID	A	V	$\Gamma\Gamma$	7

STATE OF NEW MEXICO)
) ss
COUNTY OF SANTA FE)

William F. Carr, attorney in fact and authorized representative of AnSon Gas Corporation, the Applicant herein, being first duly sworn, upon oath, states that in accordance with the notice provisions of Rule 1207 of the New Mexico Oil Conservation Division the Applicant has attempted to find the correct addresses of all interested persons entitled to receive notice of this application and that notice has been given at the addresses shown on Exhibit "A" attached hereto as provided in Rule 1207.

William F. Carr

SUBSCRIBED AND SWORN to before me this 20th day of July, 1994.

Notary Public

My Commission Expires:

BEFORE THE
OIL CONSERVATION DIVISION
Santa Fe, New Mexico

Case Nos. <u>11023, 11024, 11025 and 11026</u> (Consolidated) Exhibit No. <u>5C</u>

Submitted by:	AnSon Gas Corporation	
Hearing Da	ate: <u>July 21, 1994</u>	

EXHIBIT A

Wood Oil Company 401 South Boston Avenue Suite 3100 Tulsa, OK 74103-4001

E. Lila Snow Post Office Box 700987 Tulsa, OK 74170

Melinda Investment Corp. Post Office Box 720389 McAllen, TX 78504

Smith-Clement Exploration, Inc. 1802 Canyon Park Circle, #F Edmond, OK 73013

Betty Hawkins McRae Post Office Box 5401 Midland, TX 79704

Judith Hawkins Moore a/k/a Judith H. Moore 100 Seven Hollys Drive Yorktown, VA 23692

Betty Hawkins Post Office Box 5401 Midland, TX 79704

Charla Brace Green Post Office Box 701 Richland, WA 99352

CAMPBELL, CARR, BERGE & SHERIDAN, P.A.

LAWYERS

MICHAEL B. CAMPBELL
WILLIAM F. CARR
BRADFORD C BERGE
MARK F. SHERIDAN

PATRICIA A. MATTHEWS
MICHAEL H. FELDEWERT
DAVID B. LAWRENZ
TANYA M TRUJILLO

JACK M CAMPBELL
OF COUNSEL

JEFFERSON PLACE
SUITE I - 110 NORTH GUADALUPE
POST OFFICE BOX 2208

SANTA FE, NEW MEXICO 87504-2208
TELEPHONE: (505) 988-4421

TELECOPIER: (505) 983-6043

June 29, 1994

CERTIFIED MAIL RETURN RECEIPT REQUESTED

Wood Oil Company 401 South Boston Avenue Suite 3100 Tulsa, OK 74103-4001

Re: Application of AnSon Gas Corporation for Compulsory Pooling, Lea County,

New Mexico

Gentlemen:

This letter is to advise you that AnSon Gas Corporation has filed the enclosed application with the New Mexico Oil Conservation Division seeking the force pooling of certain mineral interests in all formations to the base of the Strawn formation, in and under the NW/4 SE/4 of Section 33, Township 16 South, Range 38 East, N.M.P.M., Lea County, New Mexico. AnSon Gas Corporation proposes to dedicate the referenced pooled units to its Anderson 33 Well No. 1 located at a standard oil well location in the NW/4 SE/4 of said Section 33.

This application has been set for hearing before a Division Examiner on July 21, 1994. You are not required to attend this hearing, but as an owner of an interest that may be subject to pooling, you may appear and present testimony. Failure to appear at that time and become a party of record will preclude you from challenging the matter at a later date.

Parties appearing in cases have been requested by the Division (Memorandum 2-90) to file a Prehearing Statement substantially in the form prescribed by the Division. Prehearing statements should be filed by 4:00 o'clock p.m. on the Friday before a scheduled hearing.

Very truly yours,

WILLIAM F. CARR

ATTORNEY FOR ANSON GAS CORPORATION

WFC:mlh

P 111 332 850

Receipt for
Certified Mail
No Insurance Coverage Provided

Wood Oil Company 401 South Boston Avenue Suite 3100 Tulsa; OK 74103=4001

	#. d. 2e	\$,29
	sertined file	1.00
	State Driver, 199	
	Restricted facilies	
991	Return te van Silvini La Wrom & Diterring over	1,00
l aur	Return Receipt St grt Date lack Addres (Fr. 1997)	
ر ر	TOTAL Pistage & Faes	\$ 2,29
380	Postmark of Dale	
PS Form 3800, June 1991	JUN 29 ₁₉₉₄	

3 and 4. Put your address in the "RETURN TO" Space on the reverse side. Failure to do this will prevent this card from being returned to you. The return receipt fee will provide you the name of the person delivered to end the date of delivery. For additional service(s) requested and check box(es) for additional service(s) requested and delivery (Extra charge) 3. Article Addressed to: Wood Oil Company 401 South Boston Avenue Suite 3100 Tulsa, OK 74103-4001 5. Signature — Address Always obtain signature of addressee or agent and pate paid) 6. Signature — Address X 7. Date of Delivery Consult postmaster the ewill provide you the name of the person delivery (Extra charge) A Article Number Type of Service: Restricted Delivery (Extra charge) 4. Article Number Type of Service: Requested Requested and get paid) Always obtain signature of addressee or agent and pate paid) Requested and fee paid) Signature — Address N To Date of Delivery The person delivery A Article Number For Marge A Article Number A Article Number For Marge For Delivery Restricted Delivery A Article Number For Marge For Delivery Signature — Address For Marge For Delivery A Article Number For Marge For Delivery For Deliver	:	865 DOMESTIC RETURN RECEIPT	88 + U.S.G.P.O. 1988-212-865	PS Form 3811, Mar. 1988	7
the "RETURN TO" Space on the reverse side. Failure to do this will prevent this made to you. The return receipt fee will provide you the name of the person delivered services are available. Consult postmaster poxices for additional service(s) requested. 2. Restricted Delivery (Extra charge) 3. Article Number 4. Article Number 7.1103-4001 Type of Service: Registered COD Type of Service: Return Receipt fee will prevent this prevent this prevent delivery (Extra charge) Type of Service: Registered COD Express Mail Return Receipt fee paid (COD) Alweys obtain signeture of eddressee or agent and DATE DELIVERED. B. Addressee's Address (CNLY if requested and fee paid)			7-5-94	7. Date of Delivery	
the "RETURN TO" Space on the reverse side. Failure to do this will prevent this mane of type. The return receipt fee will provide you the name of the person delivered silvery. For additional services the following services are available. Consult postmaster obxies for additional services the following services are available. Consult postmaster requested. The return receipt fee will provide you the name of the person delivered person delivered. Restricted Delivery (Extra charge) 4. Article Number Type of Service: Registaned Return Receipt for Merchandise Always obtain signeture of addressee or agent and DATE DELIVERED. B. Addresse's Address (ONLY if requested and fee paid)				×	
the "RETURN TO" Space on the reverse side. Failure to do this will prevent this made to you. The return receipt fee will provide you the name of the person delivered silvery. For additional service(s) requested. In delivered, date, and addressee's address. Company Company A. Article Number A. Article Number Type of Service: Restricted Delivery (Extra charge) A. Article Number Type of Service: Registared Contified Return Receipt For Merchandies Always obtain signature of addressee or agent and DATE DELIVERED. Requested and fee paid)				ᆲ	
the "RETURN TO" Space on the reverse side. Failure to do this will prevent this med to you. The return receipt fee will provide you the name of the person delivered silvery. For additional tees the following services are evallable. Consult postmaster ooxies for additional service(s) requested. The return receipt fee will provide you the name of the person delivered belivered. The return delivered consult postmaster ooxies and tees. A Article Number A Article Number Type of Service: Registared COD Recturn Receipt for Merchandise or sgent and DATE DELIVERED. B. Addressee's Address (ONLY ff		requested and fee paid)	Ballen	x Betty	
the "RETURN TO" Space on the reverse side. Failure to do this will prevent this med to you. The return receipt fee will provide you the name of the person delivered silvery. For additional services is requested. The return receipt fee will provide you the name of the person delivered belivered. The return receipt fee will provide you the name of the person delivered delivered. The return receipt fee will provide. The return receipt fee will provide the name of the person delivered delivered. The return charge of the person delivered delivery. The return receipt fee will provide the name of edirected delivered delivered. The return receipt fee will provide the name of edirected delivered delivered. The return receipt fee will provide you the name of edirected delivered delivered. The return receipt fee will provide you the name of edirected delivered. The return receipt fee will provide you the name of edirected delivered. The return receipt fee will provide you the name of the person delivered delivered. The return receipt fee will provide you the name of the person delivered delivered. The return receipt fee will provide you the name of the person delivered. The return receipt fee will provide you the name of the person delivered. The return receipt fee will provide you the name of the person delivered. The return receipt fee will provide you the name of the person delivered. The return receipt fee will provide you the name of the person delivered. The return receipt fee will provide you the name of the person delivered. The return receipt fee will provide you the name of the person delivered. The return receipt fee will provide you the name of the person delivered. The return receipt feel person delivered feel person delivered. The return receipt feel person delivered feel person delivered. The return receipt feel person delivered. The return receipt feel person delivered feel person delivered. The return receipt feel person delivered. The return receipt feel person delivered. The r		8. Addressee's Address (ONLY If	, Cs.	 5. Signature — Address 	
the "RETURN TO" Space on the reverse side. Failure to do this will prevent this imped to you. The return receipt fee will provide you the name of the person delivered silvery. For additional services in equested. The return receipt fee will provide you the name of the person delivered belivered. The return receipt fee will provide you the name of the person delivered delivered. The return delivered belivery (Extra charge) A Article Number A Article Number Type of Service: Registered COD Type of Service: Registered Return Receipt for Merchandise		Always obtain signature of addressee or agent and DATE DELIVERED.			
the "RETURN TO" Space on the reverse side. Failure to do this will prevent this made to you. The return receipt fee will provide you the name of the person delivered silvery. For additional tees the following services are available. Consult postmaster oxiges for additional service(s) requested. In delivered, date, and addressee's address. 2. Restricted Delivery (Extra charge) 3 Article Number 4. Article Number 7 11 332 850 Type of Service: Insured 1. Registated COD		Mag.	03-4001	Tulsa, OK 74103-4001	
the "RETURN TO" Space on the reverse side. Failure to do this will prevent this grad to you. The return receipt fee will provide you the name of the person delivered slivery. For additional fees the following services are evaluable. Consult postmaster box(es) for additional service(s) requested. Type of Service: 1. Article Number 1. Avenue.				Suite 3100	
the "RETURN TO" Space on the reverse side. Failure to do this will prevent this rried to you. The return receipt fee will provide you the name of the person delivered slivery. For additional fees the following services are available. Consult postmaster box(es) for additional service(s) requested. The return delivered delivery and addressee's address. The return delivery (Extra charge) The return charge of the person delivery (Extra charge) A. Article Number of the person delivery (Extra charge)		Type of Service:	fon Avenue	401 South Bos	
the "RETURN TO" Space on the reverse side. Failure to do this will prevent this med to you. The return receipt fee will provide you the name of the person delivered silvery. For additional fees the following services are evallable. Consult postmaster book(s) for additional service(s) requested. The provided has been serviced and resservices and ress. The person delivered the person delivered belivery (Extra charge) 4. Article Number		P 111 332 850	one one	Wood Oil Con	
the "RETURN TO" Space on the reverse side. Failure to do this will prevent this made to you. The return receipt fee will provide you the name of the person delivered silvery. For additional fees the following services are available. Consult postmaster pox(es) for additional service(s) requested. orn delivered, date, and addressee's address. 2. (Extra charge)		4. Article Number	9:	3. Article Addressed to:	
the "RETURN TO" Space on the reverse side. Failure to do this will prevent this med to you. The return receipt fee will provide you the name of the person delivered elivery. For additional fees the following services are evallable. Consult postmaster that for additional services transpared.		ress. 2. Restricted Delivery (Estra charge)	lelivered, date, and addressee's add (Euro charge)	1. Show to whom	
		ovide you the name of the person delivered ovide you the name of the person delivered services are available. Consult postmaster of	ne ions io space on the reverse to you. The return receipt fee will but you. The return receipt fee will but you. For additional fees the following is anyloide; remeate	card from being returned to and the date of delive	
SENDER: Complete items 1 and 2 when additional services are desired, and complete items	1	ervices are desired, and complete items	items 1 and 2 when additional s	SENDER: Complete 3 and 4.	

CAMPBELL, CARR, BERGE 8 SHERIDAN, P.A.

LAWYERS

MICHAEL B CAMPBELL
WILLIAM F. CARR
BRADFORD C. BERGE
MARK F. SHERIDAN

PATRICIA A. MATTHEWS
MICHAEL H. FELDEWERT
DAVID B. LAWRENZ
TANYA M. TRUJILLO

JACK M. CAMPBELL OF COUNSEL JEFFERSON PLACE
SUITE I - 110 NORTH GUADALUPE
POST OFFICE BOX 2208

SANTA FE, NEW MEXICO 87504-2208

TELEPHONE: (505) 988-4421

TELECOPIER: (505) 983-6043

June 29, 1994

CERTIFIED MAIL RETURN RECEIPT REQUESTED

E. Lila Snow Post Office Box 700987 Tulsa, OK 74170

Re: Application of AnSon Gas Corporation for Compulsory Pooling, Lea County,

New Mexico

Dear Ms Snow:

This letter is to advise you that AnSon Gas Corporation has filed the enclosed application with the New Mexico Oil Conservation Division seeking the force pooling of certain mineral interests in all formations to the base of the Strawn formation, in and under the NW/4 SE/4 of Section 33, Township 16 South, Range 38 East, N.M.P.M., Lea County, New Mexico. AnSon Gas Corporation proposes to dedicate the referenced pooled units to its Anderson 33 Well No. 1 located at a standard oil well location in the NW/4 SE/4 of said Section 33.

This application has been set for hearing before a Division Examiner on July 21, 1994. You are not required to attend this hearing, but as an owner of an interest that may be subject to pooling, you may appear and present testimony. Failure to appear at that time and become a party of record will preclude you from challenging the matter at a later date.

Parties appearing in cases have been requested by the Division (Memorandum 2-90) to file a Prehearing Statement substantially in the form prescribed by the Division. Prehearing statements should be filed by 4:00 o'clock p.m. on the Friday before a scheduled hearing.

Very truly yours,

WILLIAM F. CARR

ATTORNEY FOR ANSON GAS CORPORATION

WFC:mlh

P 111 332 851 Receipt for Certified Mail
No Insurance Coverage Provided

E. Lila Snow Post Office Box 700987 Tulsa, OK 74170

-		
	Postage	\$,29
	Cerufied Fin	1.00
	Special Deliver Fix	
	Restricted 1 + 1+1.	
881 1	Rejure Relie of list to Whoma & Table	1.00
l aut	Return Religion on Control Con	
	TCTA: Pring - & Rees	\$ 2.29
3800	Postmark of Dat	
S Form	EUN 29 8	994
Ų j		

-865 DOMESTIC RETURN RECEIPT	P8 Form 3811, Mar. 1988 + U.S.G.P.O. 1988-212-865
	Date of Delivery 177-94
	6. Signatury - Agent
8. Addressee's Address (ONLY if requested and fee paid)	Signature — Address
Always obtain signature of addresses or agent and DATE DELIVERED.	
Express Mell	Post Office Box 700987 Tulsa, OK 74170
Type of Service: Registered Insured	E. Lila Snow
4. Article Number P 332 85	3. Article Addressed to:
dress. 2. Restricted Delivery (Eura charge)	Show to whom delivered, date, and addressee's address. (Extra charge)
se side. Failure to do this will/prevent this rovide you the name of the person delivered services are evaluate. Consult postmaster	Put your address in the "RETURN TO" Space on the reverse side. Failure to do this will brevent this card from being returned to you. The return receipt fee will provide you the name of the person delivered to and the date of delivery. For additional fees the following services are evailable. Consult postmaster
services are desired, and complete items	SENDER: Complete items 1 and 2 when additional services are desired, and complete items

CAMPBELL, CARR, BERGE 8 SHERIDAN, P.A.

LAWYERS

MICHAEL B. CAMPBELL WILLIAM F. CARR BRADFORD C. BERGE MARK F. SHERIDAN

PATRICIA A. MATTHEWS
MICHAEL H. FELDEWERT
DAVID B. LAWRENZ
TANYA M. TRUJILLO
JACK M. CAMPBELL

JEFFERSON PLACE
SUITE I - 110 NORTH GUADALUPE
POST OFFICE BOX 2208

SANTA FE, NEW MEXICO 87504-2208

TELEPHONE: (505) 988-4421

TELECOPIER: (505) 983-6043

JACK M. CAMPBELL OF COUNSEL

June 29, 1994

CERTIFIED MAIL RETURN RECEIPT REQUESTED

Melinda Investment Corp. Post Office Box 720389 McAllen, TX 78504

Re: Application of AnSon Gas Corporation for Compulsory Pooling, Lea County,

New Mexico

Gentlemen:

This letter is to advise you that AnSon Gas Corporation has filed the enclosed application with the New Mexico Oil Conservation Division seeking the force pooling of certain mineral interests in all formations to the base of the Strawn formation, in and under the NW/4 SE/4 of Section 33, Township 16 South, Range 38 East, N.M.P.M., Lea County, New Mexico. AnSon Gas Corporation proposes to dedicate the referenced pooled units to its Anderson 33 Well No. 1 located at a standard oil well location in the NW/4 SE/4 of said Section 33.

This application has been set for hearing before a Division Examiner on July 21, 1994. You are not required to attend this hearing, but as an owner of an interest that may be subject to pooling, you may appear and present testimony. Failure to appear at that time and become a party of record will preclude you from challenging the matter at a later date.

Parties appearing in cases have been requested by the Division (Memorandum 2-90) to file a Prehearing Statement substantially in the form prescribed by the Division. Prehearing statements should be filed by 4:00 o'clock p.m. on the Friday before a scheduled hearing.

Very truly yours,

WILLIAM F. CARR


ATTORNEY FOR ANSON GAS CORPORATION

WFC:mlh



Melinda Investment Corp. Post Office Box 720389 McAllen, TX 78504

Sestril		
Peter 15 We	7 . ;	1,00
Peter California Date la Total Silter Pietr	F	
-7:-A.	P. Proj	\$ 2.29



CAMPBELL, CARR, BERGE 8 SHERIDAN, P.A.

LAWYERS

MICHAEL B. CAMPBELL WILLIAM F. CARR BRADFORD C. BERGE MARK F. SHERIDAN

PATRICIA A, MATTHEWS
MICHAEL H, FELDEWERT
DAVID B, LAWRENZ
TANYA M, TRUJILLO

JACK M CAMPBELL
OF COUNSEL

JEFFERSON PLACE
SUITE I - IIO NORTH GUADALUPE
POST OFFICE BOX 2208

SANTA FE, NEW MEXICO 87504-2208
TELEPHONE: (505) 988-4421

TELECOPIER: (505) 983-6043

June 29, 1994

CERTIFIED MAIL RETURN RECEIPT REQUESTED

Smith-Clement Exploration, Inc. 1802 Canyon Park Circle, #F Edmond, OK 73013

Re: Application of AnSon Gas Corporation for Compulsory Pooling, Lea County,

New Mexico

Gentlemen:

This letter is to advise you that AnSon Gas Corporation has filed the enclosed application with the New Mexico Oil Conservation Division seeking the force pooling of certain mineral interests in all formations to the base of the Strawn formation, in and under the NW/4 SE/4 of Section 33, Township 16 South, Range 38 East, N.M.P.M., Lea County, New Mexico. AnSon Gas Corporation proposes to dedicate the referenced pooled units to its Anderson 33 Well No. 1 located at a standard oil well location in the NW/4 SE/4 of said Section 33.

This application has been set for hearing before a Division Examiner on July 21, 1994. You are not required to attend this hearing, but as an owner of an interest that may be subject to pooling, you may appear and present testimony. Failure to appear at that time and become a party of record will preclude you from challenging the matter at a later date.

Parties appearing in cases have been requested by the Division (Memorandum 2-90) to file a Prehearing Statement substantially in the form prescribed by the Division. Prehearing statements should be filed by 4:00 o'clock p.m. on the Friday before a scheduled hearing.

Very truly yours,

WILLIAM F. CARR

ATTORNEY FOR ANSON GAS CORPORATION

WFC:mlh



Smith-Clement Exploration, Inc. 1802 Canyon Park Circle, #F Edmond, OK 73013

, Pristance	
	\$,29
Listotlea Tr	1100
Sec. 1 1	1100
Bestra en Di	
Notice A. Sopie Selven A. S	1.00
Peturo Allino Date, principi	
TOTALL Ling & Feed	\$ 2.29
Fre strongers are	
JUN 29 1994	the state of the s
	Restry in De Button Parage 1 - White Parage Security Parage TOTA I string & Fuez Postmark and

-865 DOMESTIC RETURN RECEIPT	PS Form 3811, Mar. 1988 + U.S.G.P.O. 1988-212-865
	7. Date of Delivery 7 - 5 - 94
	13
	6. Signature - Agent
8. Addlessee's Address (UNLY if requested and fee paid)	x signature - Address
or egent and DATE DELIVERED.	1
Always obtain signature of addresses	
Express Mail	Edmond, OK 73013
	1802 Canyon Park Circle, #F
Type of Service: Registered Insured	Smith-Clement Exploration, Inc.
P 111 332 853	
4. Article Number	3. Article Addressed to:
dress. 2. Restricted Delivery (Extra charge)	1. Show to whom delivered, date, and addressee's ad (Extra charge)
services ere evallable. Consult postmaster ed.	to and the date of delivery. For additional fees the following services are available. Consult postmaster for fees and check box(es) for additional service(s) requested.
se side. Fallure to do this will prevent this covide you the name of the person delivered	Put your address in the "RETURN TO" Space on the reverse side. Fallure to do this will prevent this card from being returned to you. The return receipt fee will provide you the name of the person delivered
services are desired, and complete items	SENDER: Complete items 1 and 2 when additional services are desired, and complete items 3 and 4.

CAMPBELL, CARR, BERGE 8 SHERIDAN, P.A.

LAWYERS

MICHAEL B. CAMPBELL
WILLIAM F. CARR
BRADFORD C. BERGE
MARK F. SHERIDAN

PATRICIA A MATTHEWS
MICHAEL H. FELDEWERT
DAVID B. LAWRENZ
TANYA M. TRUJILLO

JACK M. CAMPBELL
OF COUNSEL

JEFFERSON PLACE
SUITE 1 - 110 NORTH GUADALUPE
POST OFFICE BOX 2208

SANTA FE, NEW MEXICO 87504-2208
TELEPHONE: (505) 988-4421

TELECOPIER: (505) 983-6043

June 29, 1994

CERTIFIED MAIL RETURN RECEIPT REQUESTED

Betty Hawkins McRae Post Office Box 5401 Midland, TX 79704

Re: Application of AnSon Gas Corporation for Compulsory Pooling, Lea County,

New Mexico

Dear Ms McRae:

This letter is to advise you that AnSon Gas Corporation has filed the enclosed application with the New Mexico Oil Conservation Division seeking the force pooling of certain mineral interests in all formations to the base of the Strawn formation, in and under the NW/4 SE/4 of Section 33, Township 16 South, Range 38 East, N.M.P.M., Lea County, New Mexico. AnSon Gas Corporation proposes to dedicate the referenced pooled units to its Anderson 33 Well No. 1 located at a standard oil well location in the NW/4 SE/4 of said Section 33.

This application has been set for hearing before a Division Examiner on July 21, 1994. You are not required to attend this hearing, but as an owner of an interest that may be subject to pooling, you may appear and present testimony. Failure to appear at that time and become a party of record will preclude you from challenging the matter at a later date.

Parties appearing in cases have been requested by the Division (Memorandum 2-90) to file a Prehearing Statement substantially in the form prescribed by the Division. Prehearing statements should be filed by 4:00 o'clock p.m. on the Friday before a scheduled hearing.

Very truly yours,

WILLIAM F. CARR

ATTORNEY FOR ANSON GAS CORPORATION

WFC:mlh



Betty Hawkins McRae Post Office Box 5401 Midland, TX 79704

	Postage	\$.29
	Certified Fee	\$.29
	C	1.00
	Special D _E (1997) E.	
	Restricted Denvicing Land	
1991	Return Receipt Street to Whom & Date	1.00
une .	Return Receipt Shring to 2017 - Date, and Address- Francisco	
3800, June 1991	TOTAL Postage & Feas	\$ 2.29
PS Form 380	Postmark or Date JUN 29 1994	

-865 DOMESTIC RETURN RECEIPT	PS Form 3811, Mar. 1988 * U.S.G.P.O. 1988-212-865
	1794
	₹
	× The Ven
	6. Signatyre – Agent /
requestea ana jee pata)	х .
8. Addressee's Address (ONLY if	5. Signature — Address
or agent and DATE DELIVERED.	
Always obtain signature of addresses	
Express Mail Heturn Receipt for Merchandise	Midland, TX 79704
	Post Office Box 5401
Registered Insured	Betty Hawkins McRae
P 111 332 854	
4. Article Number	3. Article Addressed to:
dress. 2. Restricted Delivery (Extra charge)	 Show to whom delivered, date, and addressee's ad (Extra charge)
services are available. Consult postmaster ad	to and the date of delivery. For additional fees the following for fees and check boxies for additional service(s) request
se side. Failure to do this will prevent this ovide you the name of the person delivered	Put your address in the "RETURN TO" Space on the reverse side. Failure to do this will prevent this card from being returned to you. The return receipt fee will provide you the name of the person delivered
services are desired, and complete items	SENDER: Complete items 1 and 2 when additional services are desired, and complete items 3 and 4.

CAMPBELL, CARR, BERGE & SHERIDAN, P.A.

LAWYERS

MICHAEL B. CAMPBELL
WILLIAM F CARR
BRADFORD C BERGE
MARK F. SHERIDAN

PATRICIA A. MATTHEWS
MICHAEL H. FELDEWERT
DAVID B. LAWRENZ
TANYA M. TRUJILLO

JACK M. CAMPBELL
OF COUNSEL

JEFFERSON PLACE
SUITE I - 110 NORTH GUADALUPE
POST OFFICE BOX 2208

SANTA FE, NEW MEXICO 87504-2208

TELECOPIER: (505) 988-4421
TELECOPIER: (505) 983-6043

June 29, 1994

CERTIFIED MAIL RETURN RECEIPT REQUESTED

Judith Hawkins Moore a/k/a Judith H. Moore 100 Seven Hollys Drive Yorktown, VA 23692

Re: Application of AnSon Gas Corporation for Compulsory Pooling, Lea County,

New Mexico

Dear Ms Moore:

This letter is to advise you that AnSon Gas Corporation has filed the enclosed application with the New Mexico Oil Conservation Division seeking the force pooling of certain mineral interests in all formations to the base of the Strawn formation, in and under the NW/4 SE/4 of Section 33, Township 16 South, Range 38 East, N.M.P.M., Lea County, New Mexico. AnSon Gas Corporation proposes to dedicate the referenced pooled units to its Anderson 33 Well No. 1 located at a standard oil well location in the NW/4 SE/4 of said Section 33.

This application has been set for hearing before a Division Examiner on July 21, 1994. You are not required to attend this hearing, but as an owner of an interest that may be subject to pooling, you may appear and present testimony. Failure to appear at that time and become a party of record will preclude you from challenging the matter at a later date.

Parties appearing in cases have been requested by the Division (Memorandum 2-90) to file a Prehearing Statement substantially in the form prescribed by the Division. Prehearing statements should be filed by 4:00 o'clock p.m. on the Friday before a scheduled hearing.

Very truly yours,

WILLIAM F. CARR

ATTORNEY FOR ANSON GAS CORPORATION

WFC:mlh

P 111 332 455 Receipt for Certified Mail
No Insurance Coverage Proceed

Judith Hawkins Moore a/k/a Judith H. Moore 100 Seven Hollys Drive Yorktown, VA 23692

~ps/pg/	\$, 29
Contined +-	1.00
Special District	
Restricted de.	
Return Primet (1) to Arrom & Dur (1) Peturn Remut (1) Date, and Accommon (1) TOTAL Pustage & Fees Postmark or D. N	1.00
Patum Releast to the Colored Andrews Colored	
TOTAL Pustage & Fees	\$ 2.29
Postmerk or D. N	
JUN 29 199	4

-865 DOMESTIC RETURN RECEIPT	PS Form 3811, Mar. 1988 * U.S.G.P.O. 1988-212-865
	7. Date of Delivery
	6. Signature — Agent X
8. Addresses's Address (ONLY if requested and fee paid)	S. Signature - Address X
Always obtain signature of addressee or agent and DATE DELIVERED.	YORKIOWN, VA 23692
	100 Seven Hollys Drive
Registered Insured	a/k/a Judith H. Moore
Type of Service:	Indith Hawking Moore
P 111 332 855	
4. Article Number	3. Article Addressed to:
dress. 2. Restricted Delivery (Extra charge)	1. Show to whom delivered, date, and addressee's address. (Extra charge)
se side. Failure to do this will prevent this rovide you the name of the person delivered revices are available. Consult postmaster bearings.	Put your address in the "RETURN TO" Space on the reverse side. Failure to do this will prevent this card from being returned to you. The return receipt tee will provide you the name of the person delivered to and the date of delivery. For additional security following services are available. Consult postmaster to and the date of delivery. For additional security is required.
services are desired, and complete items	SENDER: Complete items 1 and 2 when additional services are desired, and complete items 3 and 4.

CAMPBELL, CARR, BERGE & SHERIDAN, P.A.

LAWYERS

MICHAEL B. CAMPBELL
WILLIAM F. CARR
BRADFORD C. BERGE
MARK F. SHERIDAN

PATRICIA A. MATTHEWS
MICHAEL H. FELDEWERT
DAVID B. LAWRENZ
TANYA M. TRUJILLO

JACK M. CAMPBELL

OF COUNSEL

JEFFERSON PLACE
SUITE 1 - 110 NORTH GUADALUPE
POST OFFICE BOX 2208

SANTA FE, NEW MEXICO 87504-2208

TELECOPIER: (505) 988-4421
TELECOPIER: (505) 983-6043

June 29, 1994

CERTIFIED MAIL RETURN RECEIPT REQUESTED

Betty Hawkins Post Office Box 5401 Midland, TX 79704

Re: Application of AnSon Gas Corporation for Compulsory Pooling, Lea County,

New Mexico

Dear Ms Hawkins:

This letter is to advise you that AnSon Gas Corporation has filed the enclosed application with the New Mexico Oil Conservation Division seeking the force pooling of certain mineral interests in all formations to the base of the Strawn formation, in and under the NW/4 SE/4 of Section 33, Township 16 South, Range 38 East, N.M.P.M., Lea County, New Mexico. AnSon Gas Corporation proposes to dedicate the referenced pooled units to its Anderson 33 Well No. 1 located at a standard oil well location in the NW/4 SE/4 of said Section 33.

This application has been set for hearing before a Division Examiner on July 21, 1994. You are not required to attend this hearing, but as an owner of an interest that may be subject to pooling, you may appear and present testimony. Failure to appear at that time and become a party of record will preclude you from challenging the matter at a later date.


Parties appearing in cases have been requested by the Division (Memorandum 2-90) to file a Prehearing Statement substantially in the form prescribed by the Division. Prehearing statements should be filed by 4:00 o'clock p.m. on the Friday before a scheduled hearing.

Very truly yours,

WILLIAM FI CARR

ATTORNEY FOR ANSON GAS CORPORATION

WFC:mlh



Betty Hawkins Post Office Box 5401 Midland, TX 79704

Hirstage	\$,29
Certified 1.1	1.00
Spacial Levie	
Restricted Della	
Return Relieut (1997) to Whom & Tilk (1997)	1.00
Batum Recent of participation of Date and Applications of Application	
TOTAL Postova & Fees	\$ 2.29
Postmark or Direct	
Jun 29 ₁₉₉₄	

and complete iten this will prevent the person delivery charge) 3.2. & S.C. 3.2. & S.C. Insured COD Return Receipt for Merchandise are of addressee ELIVERED. dress (ONLY if paid)	6. Signature, Agent X 7. Date of Belivery PS Form 3811, Mar. 1988 * U.S.G.P.O. 1988-212-865 DOMESTIC RETURN RECEIPT	Always obtain signature of addressee or agent and DATE DELIVERED. 5. Signature — Address 8. Addressee's Address (ONLY if requested and fee paid)	Betty Hawkins Post Office Box 5401 Midland 79704 Type of Service: Registered Insured COD Contified Return Return For Mer	3. Article Addressed to: 4. Article Number	SENDER: Complete Items 1 and 2 when additional services are desired, and complete items 3 and 4. 4. 3 and 4. 4. 4. 4. 4. 4. 4. 4. 4. 4.
----------------------------------------------------------------------------------------------------------------------------------------------------------------------------------------	------------------------------------------------------------------------------------------------------------------------	----------------------------------------------------------------------------------------------------------------------------------------------------	------------------------------------------------------------------------------------------------------------------------------------------	--------------------------------------------	--------------------------------------------------------------------------------------------------------------------------------------------------------------------------------------------------------------------------------------------------------

CAMPBELL, CARR, BERGE & SHERIDAN, P.A.

LAWYERS

MICHAEL B. CAMPBELL

WILLIAM F. CARR
BRADFORD C. BERGE
MARK F. SHERIDAN

PATRICIA A. MATTHEWS
MICHAEL H. FELDEWERT
DAVID B. LAWRENZ
TANYA M. TRUJILLO

JACK M. CAMPBELL

OF COUNSEL

JEFFERSON PLACE
SUITE 1 - 110 NORTH GUADALUPE
POST OFFICE BOX 2208

SANTA FE, NEW MEXICO 87504-2208

TELEPHONE: (505) 988-4421

TELECOPIER: (505) 983-6043

June 29, 1994

CERTIFIED MAIL RETURN RECEIPT REQUESTED

Charla Brace Green Post Office Box 701 Richland, WA 99352

Re: Application of AnSon Gas Corporation for Compulsory Pooling, Lea County,

New Mexico

Dear Ms Green:

This letter is to advise you that AnSon Gas Corporation has filed the enclosed application with the New Mexico Oil Conservation Division seeking the force pooling of certain mineral interests in all formations to the base of the Strawn formation, in and under the NW/4 SE/4 of Section 33, Township 16 South, Range 38 East, N.M.P.M., Lea County, New Mexico. AnSon Gas Corporation proposes to dedicate the referenced pooled units to its Anderson 33 Well No. 1 located at a standard oil well location in the NW/4 SE/4 of said Section 33.

This application has been set for hearing before a Division Examiner on July 21, 1994. You are not required to attend this hearing, but as an owner of an interest that may be subject to pooling, you may appear and present testimony. Failure to appear at that time and become a party of record will preclude you from challenging the matter at a later date.

Parties appearing in cases have been requested by the Division (Memorandum 2-90) to file a Prehearing Statement substantially in the form prescribed by the Division. Prehearing statements should be filed by 4:00 o'clock p.m. on the Friday before a scheduled hearing.

Very/truly yours,

WILLIAM F. CARR

ATTORNEY FOR ANSON GAS CORPORATION


WFC:mlh

P 111 332 857

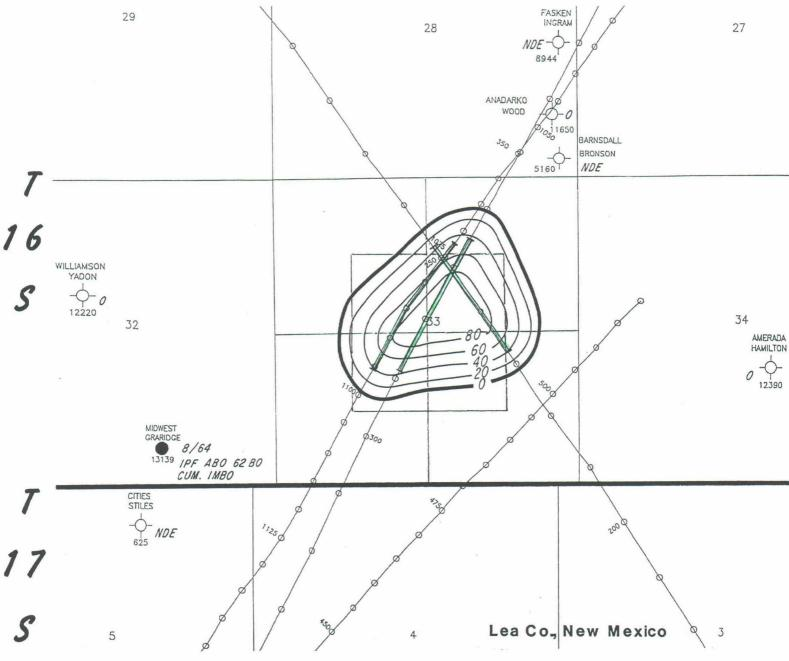


Charla Brace Green Post Office Box 701 Richland, WA 99352

Ī	Postay#	\$.29			
	Certified F	1.00			
	Special Deliver				
	Restricted 200				
991	Return Record to Wheel & J.	1.00			
l aur	Return Results of Communication of the Communicatio				
ر ا	TOTAL Finds & Reen	\$ 2.29			
8	Posts are of the				
PS Form 3800 , June 1991	JUN 2 9 1994				



R 38 E



ISOPACH MAP: LOWER STRAWN Porosity > 4%(d) C.I. 20'

BEFORE THE OIL CONSERVATION DIVISION Santa Fe, New Mexico

Case Nos. <u>11023, 11024, 11025 and 11026</u> (Consolidated) Exhibit No. <u>6</u>

Submitted by:_	AnSon	Gas Corporation	
Hearing	Date:	July 21, 1994	

WOOD PROSPECT

ANSON