REGENCED

July 27, 1989

AUG 4 1989

OIL COMPREMENTED BIV.

New Mexico Oil Conservation Division P. O. Box 2088 Santa Fe, New Mexico 87504-2088

Pase 9763

Attn: William J. LeMay

RE: RULE 111 (c) Williamson Federal #6 Parkway South (Strawn) Eddy County, New Mexico

Dear Mr. LeMay:

TXO Production Corp. respectfully requests administrative approval to intentionally deviate the subject well from vertical to an orthodox bottom hole location under the New Mexico State Rule No. 111 (c). Attached you will find a plat showing the surface location of 1500' FEL & 100' FNL of Section 15, T-20-S, R-29-E, Eddy County, New Mexico, and the targeted bottom hole location of 1815' FNL & 825' FEL, Section 15, T-20-S, R-29-E, Eddy County, New Mexico. The surface location was surveyed by John West Engineering and field inspected and approved by the BLM.

TXO is deviating the well in compliance with the NMOCD order No. R-111-P for protection of the potash mining interests. The order states that the subject well be drilled outside the one-half mile from life mine reserve line as indicated by the plat. The potash lessee (Eddy Potash Company) supplied TXO with their life mine reserves which are indicated on the plat by the red line which goes through Sections 14 & 15.

Attached you will find a list of operators of proration of spacing units offsetting the subject well's unit along with their addresses and copies of the certified mail receipts giving notification of deviation.

Please feel free to call me concerning any questions regarding this matter at (915) 682-7992.

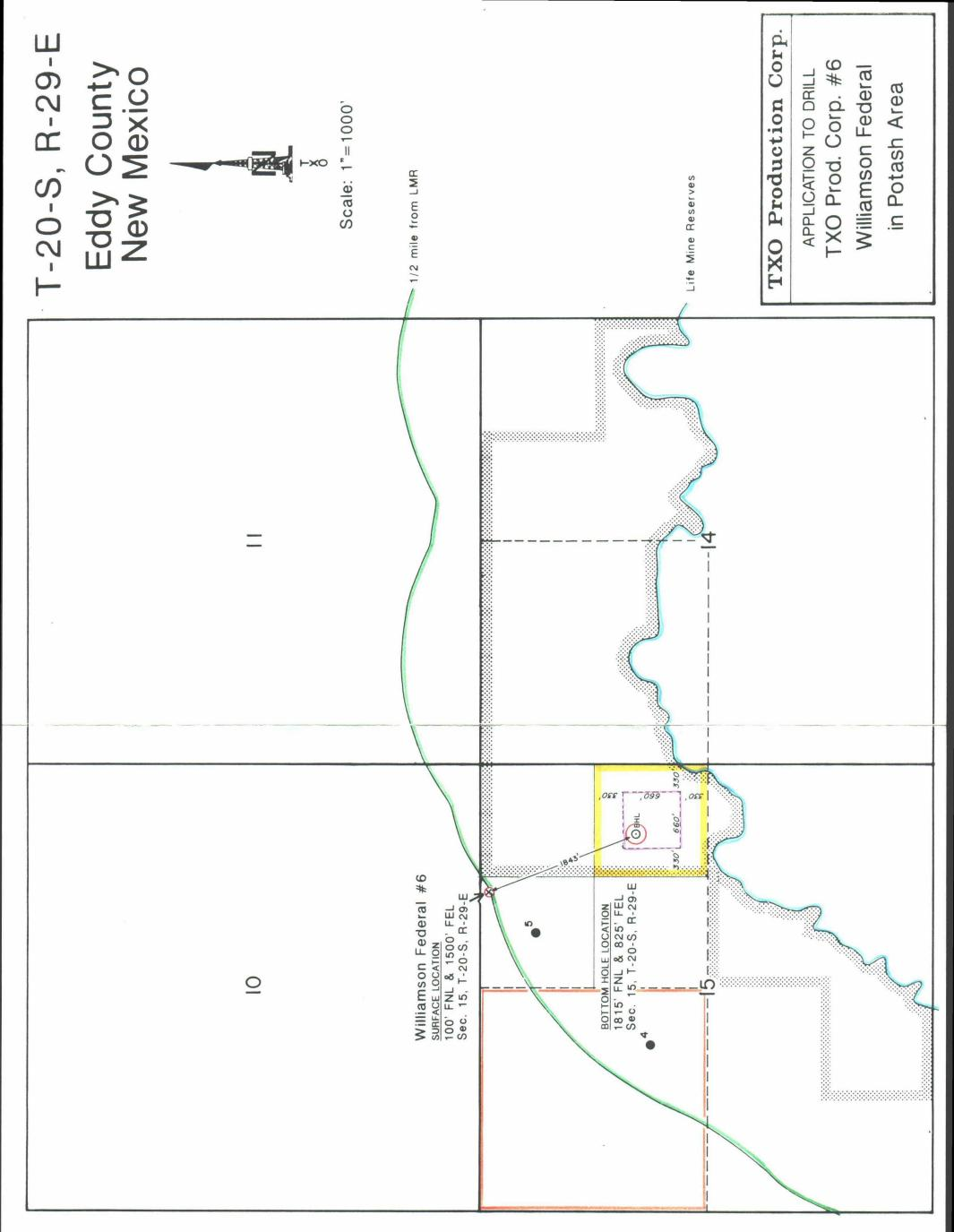
Sincerely,

TXO PRODUCTION CORP.

dear

Tim Goudeau Drilling and Production Engineer

TG/1c Enclosures



40 ACRES LEGAL LOCATION AREA 40 ACRES PRORATION UNIT



.



#### SW/4 of Section 14

- Harvey E. Yates Company
   P. O. Box 1933
   Roswell, New Mexico 88202-1933
- 2) Cibola Energy Corp.
   P. 0. Box 1668
   Albuquerque, New Mexico 87103

### NW/4 of Section 14

 TXO Production Corp.
 415 W. Wall Ave., Suite 900 Midland, Texas 79702

# SE/4 of Section 15

 Yates Petroleum Corp.
 105 S. 4th Street Artesia, New Mexico 88210

### SW/4 of Section 15

Exxon Company, U.S.A.
 P. 0. Box 1600
 Midland, Texas 79702-1600

### NW/4 of Section 15

- 1) TXO Production Corp.
- Great Western Drilling Company P. O. Box 1659 Midland, Texas 79702
- Barbara T. Fasken
   303 West Wall Ave., Suite 1901
   Midland, Texas 79701
- 4) Davoil, Inc. P. 0. Box 12507 Fort Worth, Texas 76116
- 5) Richard S. Brooks and wife, Annie May Brooks 303 West Wall Ave., Suite 608 Midland, Texas 79702
- 6) J. C. Williamson
   P. O. Box 16
   Midland, Texas 79702
- 7) D. W. Underwood505 N. Big Spring, Suite 100Midland, Texas 79701
- 8) Josephine Laughlin 1400 W. Pecan Midland, Texas 79701

### WILLIAMSON FEDERAL #6 OFFSET OPERATORS

NW/4 of Section 15 (Cont'd)

-

- 9) J. C. Barnes, Jr.
  Viola Barnes
  Christy Ray
  Steven C. Barnes
  Viola Elaine Byrum
  P. O. Box 505
  Midland, Texas 79702
- 10) Jane B. Ramsland
  P. 0. Box 10689
  Midland, Texas 79702
- 11) W. F. Wynn Shirley B. Wynn Preston State Bank Building, Suite 811 8111 Preston Road Dallas, Texas 75205
- 12) Claude F. Wynn P. O. Box 6832 Houston, Texas 77265
- 13) Russell J. Ramsland, Jr. Claudia R. Burch P. O. Box 10505 Midland, Texas 79702
- 14) Tenexplo Corporation Tenexplo Fund VII James E. Wheeler, Trustee for the Wheeler International Profit Sharing Plan J.E.R. Chilton, III Michael Pescatello Out West Exploration Alton D. Kelly C. R. Hefner c/o Tenexplo Corporation 660 Two Energy Square Dallas, Texas 75205

All of Section 11

Marico Exploration Inc. Weed Oil & Gas Yates Drilling Co. Payton Yates Richard Yates S. P. Yates John A. Yates Martin Yates Estate Lillie M. Yates S. P. Yates & Estelle H. Yates 1976 Trust Yates Petroleum Corporation c/o Yates Petroleum Corporation 105 S. 4th Street Artesia, New Mexico 88210

All of Section 10

Roger E. Canter
 2304 Maxwell
 Midland, Texas 79705

# WILLIAMSON FEDERAL #6 OFFSET OPERATORS

All of Section 10 (Cont'd)

-

- 2) J. C. Barnes P. O. Box 505 Midland, Texas 79702
- W. F. Wynn, Trustee of the Shirley B. Cummings Trust 8111 Preston Road, Suite 811 Dallas, Texas 75205
- 4) R. J. Ramsland Drawer 10505 Midland, Texas 79702
- 5) J. C. Barnes, Jr. P. O. Box 505 Midland, Texas 79702
- Barnes Adelante Trust
   P. O. Box 505
   Midland, Texas 79702
- 7) W. F. Wynn 8111 Preston Road, Suite 811 Dallas, Texas 75225
- 8) Boyd Laughlin 1400 W. Pecan Midland, Texas 79701
- 9) D. W. Underwood 505 N. Big Spring, Suite 100 Midland, Texas 79701
- 10) J. C. Williamson
  P. O. Box 16
  Midland, Texas 79702
- 11) Ralph E. Williamson P. O. Box 16 Midland, Texas 79702
- 12) Toni W. Croft 1511 "G" Street Anchorage, Alaska 99501-5031

July 27, 1989

Davoil, Inc. P. O. Box 12507 Fort Worth, Texas 76116

> RE: WILLIAMSON FEDERAL #6 Surface Location: 1500' FEL, 100' FNL, Section 15, T-20-S, R-29-E, Eddy County, New Mexico Targeted Bottomhole Location: 1815' FNL & 825' FEL, Section 15, T-20-S, R-29-E, Eddy County, New Mexico Pool: Parkway South (Strawn)

Gentlemen:

.

·...

÷

TXO Production Corp. plans to drill the subject well from the above surface location to the indicated targeted bottomhole location. This letter is in compliance with NMOCD Rule No. 111 (c) and will serve as notice of application to drill and deviate the subject well.

If you have any questions regarding this matter, please feel free to call me at (915) 682-7992.

Sincerely,

TXO PRODUCTION CORP.

Tim Goudeau Drilling and Production Engineer

TG/	1c 	PS Form	3800	, Jun	e 198	5									
CERTIFIED P 750 420 815	Fold at line over top of envelope to the right of the return address	8-1-89	Postmark or Date	TOTAL Postage and Fees S	Return Receipt showing to whom. Date, and Address of Delivery	Return Receipt showing to whom and Date Delivered	Restricted Delivery Fee	Special Delivery Fee	Centified Fee	Ω e	Fort Worth, TX 76116	Street and No. P. O. Box 12507	Sent to Davoil, Inc.	RECEIPT FOR CERTIFIED MAIL NO INSURANCE COVERACE PROVIDED NOT FOR INTERNATIONAL MAIL (See Reverse)	P 750 420 815

July 27, 1989

Tenexplo Corporation Tenexplo Fund VII James E. Wheeler, Trustee for the Wheeler International Profit Sharing Plan J.E.R. Chilton, III Michael Pescatello Out West Exploration Alton D. Kelly C. R. Hefner c/o Tenexplo Corporation 660 Two Energy Square Dallas, Texas 75205

> RE: WILLIAMSCN FEDERAL #6 Surface Location: 1500' FEL, 100' FNL, Section 15, T-20-S, R-29-E, Eddy County, New Mexico Targeted Bottomhole Location: 1815' FNL & 825' FEL, Section 15, T-20-S, R-29-E, Eddy County, New Mexico Pool: Parkway South (Strawn)

Gentlemen:

TXO Production Corp. plans to drill the subject well from the above surface location to the indicated targeted bottomhole location. This letter is in compliance with NMOCD Rule No. 111 (c) and will serve as notice of application to drill and deviate the subject well.

If you have any questions regarding this matter, please feel free to call me at (915) 682-7992.

			Sincerely	• 1
Fold at line over top of envelope to the right of the return address	Postmark or Date 8 - 1 - 89	Restricted Deliver Restricted Deliver Return Receipt st to whom and Dat Return Receipt st Date, and Addres	Sent to Tenexplo Corp., et al Street and No. 660 Two Energy Square P.O. State and ZIP Code Dallas, TX 75205 Postage Centified Fee Control Delivery Fee	P 750 420 AU P 750 420 B01 NOT FOR CERTIFIED MAIL NOT FOR INTERNATIONAL MAIL (See Reverse)

July 27, 1989

Roger E. Canter 2304 Maxwell Midland, Texas 79705

> RE: WILLIAMSON FEDERAL #6 Surface Location: 1500' FEL, 100' FNL, Section 15, T-20-S, R-29-E, Eddy County, New Mexico Targeted Bottomhole Location: 1815' FNL & 825' FEL, Section 15, T-20-S, R-29-E, Eddy County, New Mexico Pool: Parkway South (Strawn)

Gentlemen:


TXO Production Corp. plans to drill the subject well from the above surface location to the indicated targeted bottomhole location. This letter is in compliance with NMOCD Rule No. 111 (c) and will serve as notice of application to drill and deviate the subject well.

If you have any questions regarding this matter, please feel free to call me at (915) 682-7992.

Sincerely,

Tandeau

Tim Goudeaú Drilling and Production Engineer



July 27, 1989

W. F. Wynn, Trustee of the Shirley B. Cummings Trust 8111 Preston Road, Suite 811 Dallas, Texas 75205

> RE: WILLIAMSON FEDERAL #6 Surface Location: 1500' FEL, 100' FNL, Section 15, T-20-S, R-29-E, Eddy County, New Mexico Targeted Bottomhole Location: 1815' FNL & 825' FEL, Section 15, T-20-S, R-29-E, Eddy County, New Mexico Pool: Parkway South (Strawn)

Gentlemen:

TXO Production Corp. plans to drill the subject well from the above surface location to the indicated targeted bottomhole location. This letter is in compliance with NMOCD Rule No. 111 (c) and will serve as notice of application to drill and deviate the subject well.

If you have any questions regarding this matter, please feel free to call me at (915) 682-7992.

Sincerely,

ardeau lim Tim Goudeau

PS Form 3800, June 1985 Return Receipt showing to whom and Date Delivered Return Receipt showing to whom. Date, and Address of Delivery Special Delivery Certified Fee Postage Sent to P.O. Postmark or Date Restricted Delivery Fee TOTAL Postage and Fees iregrand No. RECEIPT FOR CERTIFIED I NO INSURANCE COVERAGE PROVIDED NOT FOR INTERNATIONAL MAIL (See Reverse) Fold at line over top of envelope to the right of the return address D., State and ZIP Code allas, TX σ 8-1-89 -1 너. -1 ហា Preston ഗ Fee Wynn, ÷ £ ករ с П П 75 Trustee L Road 205 ~1 ר-ב ۵. S MAIL ு \_0 ,#8 t

Drilling and Production Engineer

### **TXO PRODUCTION CORP.** 900 WILCO BUILDING MIDLAND, TEXAS 79701

July 19, 1989

Exxon Company, U.S.A. P. O. Box 1600 Midland, Texas 79702-1600

	Williamson Federal #6 1500' FEL, 100± FNL, Sec. 15, T-20S, R-29E, Eddy County, NM
Targeted Bottomhole	1815' FNL & 825' FEL, Sec. 15,
Location:	T-20-S, R-29-E, Eddy County, NM

Gentlemen:

TXO Production Corp. plans to drill the subject well from the above surface location to the indicated targeted bottomhole location. This letter is in compliance with NMOCD Rule No. 111 (c) and will serve as notice of application to drill and deviate the subject well. If you have any questions regarding this matter, please feel free to call me at (915) 682-7992.

Sincerely, Tandeau in Tim Goudeau

PS Form 3800, June 1985 strep and bo. Box 1600 Sen P.OMT&TBHTH CONTX Certified Fee Postage RECEIPT FOR CERTIFIED MAIL NO INSUBANCE COVERAGE PROVIDED NOT FOR INTERNATIONAL MAIL Special Delivery Fee Return Receipt showing to whom and Date Delivered Restricted Delivery Fee Return Receipt showing to whom. Date, and Address of Delivery Postmark or Date Exxon TOTAL Postage and Fees 7 Fold at line over top of envelope of the return address 8-1-89 ~1 'n σ α 750 (See Reverse) Company, F n 나고 envelope to the right u u -1 79702 هـ ഗ USA 9 P C œ ŝ

Engineer

# TXO PRODUCTION CORP. 900 WILCO BUILDING MIDLAND, TEXAS 79701

July 19, 1989

Marico Exploration Inc. Weed Oil & Gas Yates Drilling Co. Payton Yates Richard Yates S. P. Yates John A. Yates Martin Yates Estate Lillie M. Yates S. P. Yates & Estelle H. Yates 1976 Trust Yates Petroleum Corporation c/o Yates Petroleum Corporation 105 S. 4th Street Artesia, New Mexico 88210 Re: Williamson Federal #6

	T-20S, R-29E, Eddy County, NM
Targeted Bottomhole	1815' FNL & 825' FEL, Sec. 15,
Location:	T-20-S, R-29-E, Eddy County, NM

Gentlemen:

TXO Production Corp. plans to drill the subject well from the above surface location to the indicated targeted bottomhole location. This letter is in compliance with NMOCD Rule No. 111 (c) and will serve as notice of application to drill and deviate the subject well. If you have any questions regarding this matter, please feel free to call me at (915) 682-7992.

Sincerely, Fondeau Tim Goudeau

h Engineer

				PS Form	3800	, June	e 1985	5						· — · — ·		1	۲ ا
MAIL	7 P 7 5 D 4 2 D 7 P 7 5 D	CERTIFIED	Fold at line over top of envelope to the right of the return address	8-1-89	Postmark or Date	TOTAL Postage and Fees S	Return Receipt showing to whom. Date, and Address of Delivery	Return Receipt showing to whom and Date Delivered	Restricted Delivery Fee	Special Delivery Fee	Centred Fee	Postage	P.OAStreagerzy, 2009 NM 88210	Strept and No. 4th Street	Marico Expl. Inc. etal	RECEIPT FOR CERTIFIED MAIL NO INSURANCE COVERAGE PROVIDED NOT FOR INTERNATIONAL MAIL (See Reverse)	. 262 DZh D52 d

July 27, 1989

Russell J. Ramsland, Jr. Claudia R. Burch P. O. box 10505 Midland, Texas 79702

> RE: WILLIAMSON FEDERAL #6 Surface Location: 1500' FEL, 100' FNL, Section 15, T-20-S, R-29-E, Eddy County, New Mexico Targeted Bottomhole Location: 1815' FNL & 825' FEL, Section 15, T-20-S, R-29-E, Eddy County, New Mexico Pool: Parkway South (Strawn)

Gentlemen:

TXO Production Corp. plans to drill the subject well from the above surface location to the indicated targeted bottomhole location. This letter is in compliance with NMOCD Rule No. 111 (c) and will serve as notice of application to drill and deviate the subject well.

If you have any questions regarding this matter, please feel free to call me at (915) 682-7992.

Sincerely,

Foundeau Zin Tim Goudeau

Drilling and Production Engineer

		PS Form 3800,	June	1985	<del></del>					(2) (0)	1		
P 750 420 802 MAIL	Fold at line over top of envelope to the right of the return address	Postmark or Date $8-1-89$	TOTAL Postage and Fees S	Return Receipt showing to whom. Date, and Address of Delivery	Return Receipt showing to whom and Date Delivered	Restricted Delivery Fee	Centited Fee Special Delivery Fee	Midland, TX /9/04	State and ZIP Code	1 J. R	RECEIPT FOR CERTIFIED MAIL NO INSURANCE COVERAGE PROVIDED NOT FOR INTERNATIONAL MAIL (See Reverse)	P 750 420 802	

July 27, 1989

Claude F. Wynn P. O. Box 6832 Houston, Texas 77265

> RE: WILLIAMSON FEDERAL #6 Surface Location: 1500' FEL, 100' FNL, Section 15, T-20-S, R-29-E, Eddy County, New Mexico Targeted Bottomhole Location: 1815' FNL & 825' FEL, Section 15, T-20-S, R-29-E, Eddy County, New Mexico Pool: Parkway South (Strawn)

Gentlemen:

TXO Production Corp. plans to drill the subject well from the above surface location to the indicated targeted bottomhole location. This letter is in compliance with NMOCD Rule No. 111 (c) and will serve as notice of application to drill and deviate the subject well.

If you have any questions regarding this matter, please feel free to call me at (915) 682-7992.

Sincerely,

audean

Tim Goudeau Drilling and Production Engineer

	ç.	PS Form 38	00, Jun	e 198	5									
CERTIFIED p 750 420 803 MAIL	Fold at line over top of envelope to the right of the return address		Postmark or Date	Return Receipt showing to whom. Date, and Address of Delivery		Restricted Delivery Fee	Special Delivery Fee	Centiled Fee	Postage	Houston, TX 77265	P: Box 6832	Claude F. Wynn	RECEIPT FOR CERTIFIED MAIL NO INSURANCE COVERAGE PROVIDED NOT FOR INTERNATIONAL MAIL (See Reverse)	P 750 420 803

July 27, 1989

W. F. Wynn Shirley B. Wynn Preston State Bank Building, Suite 811 8111 Preston Road Dallas, Texas 75205

> RE: WILLIAMSON FEDERAL #6 Surface Location: 1500' FEL, 100' FNL, Section 15, T-20-S, R-29-E, Eddy County, New Mexico Targeted Bottomhole Location: 1815' FNL & 825' FEL, Section 15, T-20-S, R-29-E, Eddy County, New Mexico Pool: Parkway South (Strawn)

Gentlemen:

TXO Production Corp. plans to drill the subject well from the above surface location to the indicated targeted bottomhole location. This letter is in compliance with NMOCD Rule No. 111 (c) and will serve as notice of application to drill and deviate the subject well.

If you have any questions regarding this matter, please feel free to call me at (915) 682-7992.

Sincerely,

Tanleau Tim Goudeau Engineer PS Form 3800, June 1985 stant 118 Sent Postage Return Receipt showing to whom and Date Delivered Restricted Delivery Fee Special Delivery Dallas, TX RECEIPT FOR CERTIFIED MAIL NO INSURANCE COVERAGE PROVIDED NOT FOR INTERNATIONAL MAIL (See Reverse) Certified Fee Return Receipt showing to whom. Date, and Address of Delivery Postmark or Date TOTAL Postage and Fees τ N<sup>1</sup> Fold at line over top of a 8-1-89 ~J ס <sup>N</sup>Preston '되 • СП -1 Fee 50 Wynn F гU 부건 Road 5205 œ á в С F (A £ righ #  $\infty$ 

July 27, 1989

Toni W. Croft 1511 "G" Street Anchorage, Alaska 99501-5031

> RE: WILLIAMSON FEDERAL #6 Surface Location: 1500' FEL, 100' FNL, Section 15, T-20-S, R-29-E, Eddy County, New Mexico Targeted Bottomhole Location: 1815' FNL & 825' FEL, Section 15, T-20-S, R-29-E, Eddy County, New Mexico Pool: Parkway South (Strawn)

Gentlemen:


TXO Production Corp. plans to drill the subject well from the above surface location to the indicated targeted bottomhole location. This letter is in compliance with NMOCD Rule No. 111 (c) and will serve as notice of application to drill and deviate the subject well.

If you have any questions regarding this matter, please feel free to call me at (915) 682-7992.

Sincerely,

andem Tim Goudeau

Drilling and Production Engineer



July 27, 1989

Ralph E. Williamson P. O. Box 16 Midland, Texas 79702

> RE: WILLIAMSON FEDERAL #6 Surface Location: 1500' FEL, 100' FNL, Section 15, T-20-S, R-29-E, Eddy County, New Mexico Targeted Bottomhole Location: 1815' FNL & 825' FEL, Section 15, T-20-S, R-29-E, Eddy County, New Mexico Pool: Parkway South (Strawn)

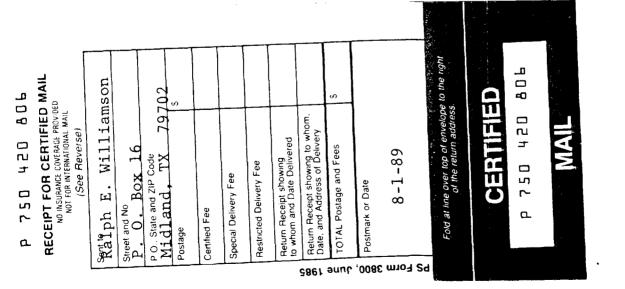
Gentlemen:

TXO Production Corp. plans to drill the subject well from the above surface location to the indicated targeted bottomhole location. This letter is in compliance with NMOCD Rule No. 111 (c) and will serve as notice of application to drill and deviate the subject well.

If you have any questions regarding this matter, please feel free to call me at (915) 682-7992.

Sincerely,

Tim Goudeau Drilling and Production Engineer



July 27, 1989

Boyd Laughlin 1400 W. Pecan Midland, Texas 79701

> RE: WILLIAMSON FEDERAL #6 Surface Location: 1500' FEL, 100' FNL, Section 15, T-20-S, R-29-E, Eddy County, New Mexico Targeted Bottomhole Location: 1815' FNL & 825' FEL, Section 15, T-20-S, R-29-E, Eddy County, New Mexico Pool: Parkway South (Strawn)

Gentlemen:


TXO Production Corp. plans to drill the subject well from the above surface location to the indicated targeted bottomhole location. This letter is in compliance with NMOCD Rule No. 111 (c) and will serve as notice of application to drill and deviate the subject well.

If you have any questions regarding this matter, please feel free to call me at (915) 682-7992.

Sincerely,

ordean

Tim Goudeau<sup>V</sup> Drilling and Production Engineer



July 27, 1989

Barnes Adelante Trust P. O. Box 505 Midland, Texas 79702

> RE: WILLIAMSON FEDERAL #6 Surface Location: 1500' FEL, 100' FNL, Section 15, T-20-S, R-29-E, Eddy County, New Mexico Targeted Bottomhole Location: 1815' FNL & 825' FEL, Section 15, T-20-S, R-29-E, Eddy County, New Mexico Pool: Parkway South (Strawn)

Gentlemen:

TXO Production Corp. plans to drill the subject well from the above surface location to the indicated targeted bottomhole location. This letter is in compliance with NMOCD Rule No. 111 (c) and will serve as notice of application to drill and deviate the subject well.

If you have any questions regarding this matter, please feel free to call me at (915) 682-7992.

Sincerely,

TXO PRODUCTION CORP.

Tim Goudeau Drilling and Production Engineer

																		34	
-	MAIL	Trust		2										あいとうたち	the right		8 0 8		
9 2 9	→  → → → → → → → → → → → → → → → → → →	ante T		79702	s					ry ry	S			the star is in factors	envelope lo address		р С С	2	
С Т Т		Adelar	x 505	Code			¢.	Fee	owing Delivered	Return Receipt showing to whom. Date, and Address of Delivery	and Fees		89	のでないのであり、	er top of 6 he return	ERTI	504	MAI	
750	IPT FOR ND INSURANCE NOT FOR INT (See	S	Box	le and ZIP		Fee	Delivery Fee	d Delivery	Return Receipt showing to whom and Date Delivered	Receipt sh	Postage a	irk or Date	8-1-8		Fold at line ove of t	CE	р Р С		
۵.		<sup>s</sup> B <sup>tl</sup> urne	street and	PO State Midle	Postage	Certified	Special C	Restricted	Return F to whom		TOTAL	Postmark			F.old				
		L		<u></u>						5861	ənuÇ	,0086	miof	Sd					1

July 27, 1989

Jane B. Ramsland P. O. Box 10689 Midland, Texas 79702

> RE: WILLIAMSON FEDERAL #6 Surface Location: 1500' FEL, 100' FNL, Section 15, T-20-S, R-29-E, Eddy County, New Mexico Targeted Bottomhole Location: 1815' FNL & 825' FEL, Section 15, T-20-S, R-29-E, Eddy County, New Mexico Pool: Parkway South (Strawn)

Gentlemen:

TXO Production Corp. plans to drill the subject well from the above surface location to the indicated targeted bottomhole location. This letter is in compliance with NMOCD Rule No. 111 (c) and will serve as notice of application to drill and deviate the subject well.

If you have any questions regarding this matter, please feel free to call me at (915) 682-7992.

Sincerely,

Surlean Lu

Tim Goudeau Drilling and Production Engineer

																		 7.	
	D MAIL	p		702	S						S			pe to the right		Ü	9 C 4		
4 2 0 Å	T FOR CERTIFIED I INSURANCE COVERACE PROVIDED NOT FOR INTERNATIONAL MAIL (See Reverse)	Ramsland	x 10689	<sup>code</sup> 79			Ð	Fee	belivered	owing to whom, of Delivery	and Fees		89	op of envelo		RTIFI	0240	MAIL	
p 750	RECEIPT FOR NO INSURANCE NOT FOR INT (See	sertane B.	Street and No P. O. BOX	Midland,	Postage	Certified Fee	Special Delivery Fee	Restricted Delivery	Return Receipt showing to whom and Date Delivered	Return Receipt showing to wh Date, and Address of Delivery	TOTAL Postage a	Postmark or Date	8-1-8	Fold at line over 1	0110	C	р 75		
	-	Se	Ъ.	4	ă	ŏ	Ū	ď			J	1	Form :	Sd					

July 27, 1989

J. C. Barnes, Jr. Viola Barnes Christy Ray Steven C. Barnes Viola Elaine Byrum P. O. Box 505 Midland, Texas 79702

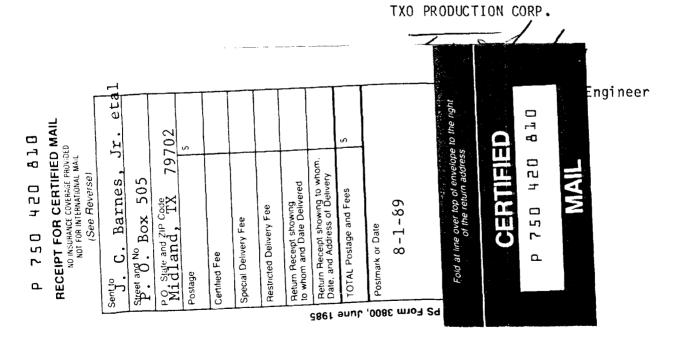
> RE: WILLIAMSON FEDERAL #6 Surface Location: 1500' FEL, 100' FNL, Section 15, T-20-S, R-29-E, Eddy County, New Mexico Targeted Bottomhole Location: 1815' FNL & 825' FEL, Section 15, T-20-S, R-29-E, Eddy County, New Mexico Pool: Parkway South (Strawn)

Gentlemen:

TXO Production Corp. plans to drill the subject well from the above surface location to the indicated targeted bottomhole location. This letter is in compliance with NMOCD Rule No. 111 (c) and will serve as notice of application to drill and deviate the subject well.

If you have any questions regarding this matter, please feel free to call me at (915) 682-7992.

Sincerely,



July 27, 1989

Josephine Laughlin 1400 W. Pecan Midland, Texas 79701

> RE: WILLIAMSON FEDERAL #6 Surface Location: 1500' FEL, 100' FNL, Section 15, T-20-S, R-29-E, Eddy County, New Mexico Targeted Bottomhole Location: 1815' FNL & 825' FEL, Section 15, T-20-S, R-29-E, Eddy County, New Mexico Pool: Parkway South (Strawn)

Gentlemen:

TXO Production Corp. plans to drill the subject well from the above surface location to the indicated targeted bottomhole location. This letter is in compliance with NMOCD Rule No. 111 (c) and will serve as notice of application to drill and deviate the subject well.

If you have any questions regarding this matter, please feel free to call me at (915) 682-7992.

Sincerely,

Toucheau

Tim Goudeau Drilling and Production Engineer

CERT	Fold at line over top of envelope to the right of the return address	8 Form 38 8 - 1 - 89	Postmark or Dat	Return Receipt showing to whom and Date Delivert	Restricted Delivery Fee	Special Delivery Fee	Centred Fee	state a .dla	Sent to Josephine Laughlin Street and No 1400 W. Pecan	CE	rre 024 052 d	
	the right										•	

July 27, 1989

D. W. Underwood 505 N. Big Spring, Suite 100 Midland, Texas 79701

> RE: WILLIAMSON FEDERAL #6 Surface Location: 1500' FEL, 100' FNL, Section 15, T-20-S, R-29-E, Eddy County, New Mexico Targeted Bottomhole Location: 1815' FNL & 825' FEL, Section 15, T-20-S, R-29-E, Eddy County, New Mexico Pool: Parkway South (Strawn)

Gentlemen:

TG/lc

TXO Production Corp. plans to drill the subject well from the above surface location to the indicated targeted bottomhole location. This letter is in compliance with NMOCD Rule No. 111 (c) and will serve as notice of application to drill and deviate the subject well.

If you have any questions regarding this matter, please feel free to call me at (915) 682-7992.

Sincerely,

Condenis Un

Tim Goudeau <sup>V</sup> Drilling and Production Engineer

															1
		-	PS Form 3800	, June	1985	i 									
MAL	P 750 420 812	Fold at line over top of envelope to the right of the return address	Postmark or Date 8 – 1 – 8 9	TOTAL Postage and Fees S	Return Receipt showing to whom, Date, and Address of Delivery	Return Receipt showing to whom and Date Delivered	Restricted Delivery Fee	Special Delivery Fee	Certified Fee	Postage	Midland, The Carls 79701	Syd 5 <sup>nd</sup> No. Big Spring, Ste 100	<sup>Sent to</sup> W. Underwood	OR CERTIFIED NANCE COVERAGE PROVIDED OR INTERNATIONAL MAIL See Reverse)	J
												õ			

July 27, 1989

J. C. Williamson P. O. Box 16 Midland, Texas 79702

> RE: WILLIAMSON FEDERAL #6 Surface Location: 1500' FEL, 100' FNL, Section 15, T-20-S, R-29-E, Eddy County, New Mexico Targeted Bottomhole Location: 1815' FNL & 825' FEL, Section 15, T-20-S, R-29-E, Eddy County, New Mexico Pool: Parkway South (Strawn)

Gentlemen:

TXO Production Corp. plans to drill the subject well from the above surface location to the indicated targeted bottomhole location. This letter is in compliance with NMOCD Rule No. 111 (c) and will serve as notice of application to drill and deviate the subject well.

If you have any questions regarding this matter, please feel free to call me at (915) 682-7992.

Sincerely,

oudean lim

Tim Goudeau Drilling and Production Engineer

	TG/lc		-					4 2000 2 2						nght Print an				
гл Г	D MAIL	я		79702	S						S			to the r	S	Q	н Ц	
420 Å	IPT FOR CERTIFIED 1 NO INSUBANCE COVERGE PROVIDED NOT FOR INTERNATIONAL MAIL (See Reverse)	Williamson	x 16				e	Fee	bwing Delivered	owing to whom, t of Delivery	and Fees		-89	er top of envelope	of the return address	RTIFIE	024 01	MAIL
P 750	RECEIPT FOR NO INSURANCE NOT FOR INT (See	Sertio C. Wi	Street and No. Box	Mistrand, CHK	Postage	Certihed Fee	Special Delivery Fee	Restricted Delivery	Return Receipt showing to whom and Date Delivered	Return Receipt showing to whom. Date, and Address of Delivery	TOTAL Postage a	Postmark or Date	8-1-89	Fold at Ine OV	l lo	CE	p 750	
		<u> </u>		<u> </u>	<u> </u>	10-	<u> </u>			5861	anuc	<b>'00</b> 8	Form 3	Sd				

July 27, 1989

Richard S. & Annie M. Brooks 303 W. Wall Ave., Suite 608 Midland, Texas 79702

> RE: WILLIAMSON FEDERAL #6 Surface Location: 1500' FEL, 100' FNL, Section 15, T-20-S, R-29-E, Eddy County, New Mexico Targeted Bottomhole Location: 1815' FNL & 825' FEL, Section 15, T-20-S, R-29-E, Eddy County, New Mexico Pool: Parkway South (Strawn)

Gentlemen:

TG/lc

TXO Production Corp. plans to drill the subject well from the above surface location to the indicated targeted bottomhole location. This letter is in compliance with NMOCD Rule No. 111 (c) and will serve as notice of application to drill and deviate the subject well.

If you have any questions regarding this matter, please feel free to call me at (915) 682-7992.

Sincerely,

Tordeau

Tim Goudeau Drilling and Production Engineer

197																
P 750 420 814 RECEIPT FOR CERTIFIED MAIL NO INSURANCE COVERGE PROVOED NOT FOR INTERNATIONAL MAIL (See Reverse)	<sup>s</sup> říčhard S. Brooks	Stoland No. Wall, Suite 608	PO State and ZIP Code Midland, TX 79702	Postage	Centiled Fee	Special Delivery Fee	Restricted Delivery Fee	Return Receipt showing to whom and Date Delivered	Return Receipt showing to whom. Date, and Address of Delivery	TOTAL Postage and Fees S	Postmark or Date	8-1-89	R Foid at line over top of envelope to the right of the return address.	CERTIFIED	p 750 420 Ål4	MAIL

July 27, 1989

Barbara T. Fasken 303 West Wall Ave., Suite 1901 Midland, Texas 79701

> RE: WILLIAMSON FEDERAL #6 Surface Location: 1500' FEL, 100' FNL, Section 15, T-20-S, R-29-E, Eddy County, New Mexico Targeted Bottomhole Location: 1815' FNL & 825' FEL, Section 15, T-20-S, R-29-E, Eddy County, New Mexico Pool: Parkway South (Strawn)

Gentlemen:

TXO Production Corp. plans to drill the subject well from the above surface location to the indicated targeted bottomhole location. This letter is in compliance with NMOCD Rule No. 111 (c) and will serve as notice of application to drill and deviate the subject well.

If you have any questions regarding this matter, please feel free to call me at (915) 682-7992.

Sincerely,

TXO PRODUCTION CORP.

lin Tanlear

Tim Goudeau Drilling and Production Engineer

	TG/1	С															
	-		þ01		r						7						
8 J b	D MAIL	en	Ste. 1	701	S						S			to the	â	ں۔ 17	
	IPT FOR CERTIFIED 1 No INSURANCE COVERAGE PROVIDED NOT FOR INTERNATIONAL MAIL (See Reverse)	Fasken	4	79					red	io whom. livery	S			Fold at line over top of envelope of the return address		4 2 0	AIL
1 4 2 0	FOR CERTIF AURANCE COVERAGE PF FOR INTERNATIONAL (See Reverse)	.⊢	t Wall	e and ZIP Code and, TX			Fee	ery Fee	showing ate Delive	showing t ess of De	Postage and Fees	<sup>Date</sup> -1-89		over top c if the retu	ERI	750	Z
750	EIPT FC NO INSUR NOT FO	sent to Barbara	street and No 303 West	ate and Z Iland		i Fee	Delivery	Restricted Delivery	Return Receipt showing to whom and Date Delivered	Return Receipt showing to whom. Date, and Address of Delivery		5 00 d		d at line (	ပ	с д	
α.	RECEIPT NO IN NO	Sent to Bar	Street a 303	PO State Midle	Postage	Certified	Special	Restric	<u> </u>	J	TOTAL	Postmark					
										5861	əunç	,008£ т	PS For	đ.,			

TCU

July 27, 1989

Great Western Drilling Company P. O. Box 1659 Midland, Texas 79702

> RE: WILLIAMSON FEDERAL #6 Surface Location: 1500' FEL, 100' FNL, Section 15, T-20-S, R-29-E, Eddy County, New Mexico Targeted Bottomhole Location: 1815' FNL & 825' FEL, Section 15, T-20-S, R-29-E, Eddy County, New Mexico Pool: Parkway South (Strawn)

Gentlemen:

TG/lc

TXO Production Corp. plans to drill the subject well from the above surface location to the indicated targeted bottomhole location. This letter is in compliance with NMOCD Rule No. 111 (c) and will serve as notice of application to drill and deviate the subject well.

If you have any questions regarding this matter, please feel free to call me at (915) 682-7992.

Sincerely,

Fordens lin Tim Goudeau

Drilling and Production Engineer

B17 FIED MAIL ReWUDED LMAIL Drilling 59 59 59 5 5 5 5 5 5 5 5 5 5 5 5 5 5 5		-
P       7 S D       4 Z D       8 L         RECEIPT FOR CERTIFIED       NOISUBANCE COVERAGE PROVIDED         NOI FORI MAILERATIONAL MAIL       (See Reverse)         No INSURANCE COVERAGE PROVIDED       Settion         Settion       Settion         Settion       Do X         Settion       Do X         Postage       Settion         Postage       Spectal Delivery Fee         Restricted Delivery Fee       Restricted Delivery Fee         Return Receipt showing to whom.       Date. and Address of Delivery         Date. and Address of Delivery fee       Return Receipt showing to whom.         Return Receipt showing to whom.       Date. and Address of Delivery         Date. and Address of Delivery fee       Return Receipt showing to whom.         Return Receipt showing to whom.       Date. and Address of Delivery         Return Receipt showing to whom.       Return Receipt showing to whom.         Return Receipt showing to whom.       Return Receipt showing to whom.         Return Receipt showing to whom.       Return Receipt showing to whom.         Return Receipt showing to whom.       Return Receipt showing to whom.         Rotates of Date Return Receipt showing to whom.       Return Receipt showing to whom.	Ī	MAIL

July 27, 1989

Yates Petroleum Corp. 105 S. 4th Street Artesia, New Mexico 88210

> RE: WILLIAMSON FEDERAL #6 Surface Location: 1500' FEL, 100' FNL, Section 15, T-20-S, R-29-E, Eddy County, New Mexico Targeted Bottomhole Location: 1815' FNL & 825' FEL, Section 15, T-20-S, R-29-E, Eddy County, New Mexico Pool: Parkway South (Strawn)

Gentlemen:

TG/1c

TXO Production Corp. plans to drill the subject well from the above surface location to the indicated targeted bottomhole location. This letter is in compliance with NMOCD Rule No. 111 (c) and will serve as notice of application to drill and deviate the subject well.

If you have any questions regarding this matter, please feel free to call me at (915) 682-7992.

Sincerely,

1soleur

Tim Goudeau Drilling and Production Engineer

	Č	PS Form 3800	, June	e 1985							
CERTIFIED P 750 420 818 MAIL	Fold at line over top of envelope to the right of the return address	Postmark or Date 8 – 1 – 89	TOTAL Postage and Fees S	Return Receipt snowing to whom and Date Delivered Return Receipt showing to whom. Date, and Address of Delivery	Restricted Delivery Fee	Special Delivery Fee	Centified Fee	PO. State and ZIP Code Artesia, NM 88210 Postage	Septio Yates Petroleum Corp. she0 3nd So. 4th Street	CEIPT FOR CERTIFIED I NO INSURANCE COVERACE PROVIDED NOT FOR INTERNATIONAL MAIL (See Reverse)	6 7 4 0 4 2 0 4 1 8

July 27, 1989

Cibola Energy Corp. P. O. Box 1668 Albuquerque, New Mexico 87103

RE: WILLIAMSCN FEDERAL #6
Surface Location: 1500' FEL,
100' FNL, Section 15, T-20-S,
R-29-E, Eddy County, New Mexico
Targeted Bottomhole Location:
1815' FNL & 825' FEL, Section 15,
T-20-S, R-29-E, Eddy County,
New Mexico
Pool: Parkway South (Strawn)

Gentlemen:

TXO Production Corp. plans to drill the subject well from the above surface location to the indicated targeted bottomhole location. This letter is in compliance with NMOCD Rule No. 111 (c) and will serve as notice of application to drill and deviate the subject well.

If you have any questions regarding this matter, please feel free to call me at (915) 682-7992.

Sincerely,

Touchean

Tim Goudeau Drilling and Production Engineer

	то	/1 ~																
P 954 385 887	RECEIPT FOR CERTIFIED MAIL NO INSURANCE COVERAGE PROVIDED NOT FOR INTERNATIONAL MAIL (See Reverse)	Sent to Cibola Energy Corp.	Preet 0. Box 1668	PO State and ZIP Code Albuquerque, NM 87103	S	Centiled Fee	Special Delivery Fee	Restricted Delivery Fee	Return Receipt showing to whom and Date Delivered	Beturn Receipt showing to whom. Date: and Address of Delivery	TOTAL Postage and Fees S	Postmark or Date	<b>E</b> 8-1-89		Fold at line over top of envelope to the right of the return address.	CERTIFIED	P 954 385 887	MAIL
										1005		0000						

July 27, 1989

Harvey E. Yates Company P. O. Box 1933 Roswell, New Mexico 88202-1933

> RE: WILLIAMSON FEDERAL #6 Surface Location: 1500' FEL, 100' FNL, Section 15, T-20-S, R-29-E, Eddy County, New Mexico Targeted Bottomhole Location: 1815' FNL & 825' FEL, Section 15, T-20-S, R-29-E, Eddy County, New Mexico Pool: Parkway South (Strawn)

Gentlemen:

TXO Production Corp. plans to drill the subject well from the above surface location to the indicated targeted bottomhole location. This letter is in compliance with NMOCD Rule No. 111 (c) and will serve as notice of application to drill and deviate the subject well.

If you have any questions regarding this matter, please feel free to call me at (915) 682-7992.

Sincerely,

Tim Goudeau Drilling and Production Engineer

TO	/1~																
P 954 385 888 RECEIPT FOR CERTIFIED MAIL NOI FOR INTERNATIONAL MAIL (See Reverse)	Sentio Harvey E. Yates Company	Street and No P. O. Box 1933	Roswell', NM 88202-1933	Postage	Centiled Fee	Special Delivery Fee	Restricted Delivery Fee	Return Receipt showing to whom and Date Delivered	Return Receipt showing to whom. Date. and Address of Delivery	TOTAL Postage and Fees S	Bootmark or Date	8-1-69	1 54	Fold at ing over the relation of the relation	CERTIFIED	P 954 385 888	MAIL

TOWNSHIP 2	0 South	RANGE 29 E	ast M	MPM	r
6	5	4	3	2	1
7	8	L b	10	- 11	12
				1	
			•	i i	
	17			14	
					15
				+ + + + + + + + + + + + + + + + + + +	
-19	20	21	22	23	24
	29	28	27	26	25
	32	33			36
	·				
rescript	ion: 5/2 5	ec 8 (R-5	252,9-1-	76)	
Ext: W/2 !	Sec H, W/2	Sec 9 (R-	5511, 9-1-	77)	
Kt; 1/25ec.	9, All Sec. 10,	All Sec. II C.	R-7158, 12-	8-82)	1. 12
<u>x+: All Sec.</u> -31-89)	5, All Sec. 6	N/2 Sec. 8 (A)	-7307,6-14-8	3) EXT: W/2	Sec 12 (R-
-01-07)					
· · · · · · · · · · · · · · · · · · ·					

TOWNSHIP	20 South	Range 2	9 East	NMPM	
6	5	4	3	2	
7		9	10		-12
	·	-			
			15	14	
*					
	20		22	23	24
	29	28	27	26	25
		1			
31				35	
escription	: Sec: 15,	NW/4 (R-)	1222, 2-25	-83)	

C

\_\_\_\_\_