### CAMPBELL & BLACK, P.A.

LAWYERS

JACK M. CAMPBELL
BRUCE D. SLACK
MICHAEL B. CAMPBELL
WILLIAM F. CARR
BRADFORD C. BERGE
MARK F. SHERIDAN
J. SCOTT HALL
JOHN H. BEMIS
WILLIAM P. SLATTERY
PATRICIA A. MATTHEWS

JEFFERSON PLACE
SUITE 1 - 110 NORTH GUADALUPE
POST OFFICE BOX 2208

SANTA FE, NEW MEXICO 87504-2208

TELEPHONE: (505) 988-4421
TELECOPIER: (505) 983-6043

November 13, 1989

MIN.

#### **HAND-DELIVERED**

William J. LeMay, Director Oil Conservation Division New Mexico Department of Energy, Minerals and Natural Resources State Land Office Building Santa Fe, New Mexico 87503 RECEIVED)

NOV 1 3 1959

ALCONSERVATION DIVISION

Re: Oil Conservation Division Case No. 9818:

Application of Blackwood & Nichols Co., Ltd. for an Unorthodox Coal Gas Well Location, San Juan County, New Mexico

Oil Conservation Division Case No. 9819:

Application of Blackwood & Nichols Co., Ltd. for Compulsory Pooling and an Unorthodox Gas Well Location, San Juan and Rio Arriba Counties, New Mexico

Oil Conservation Division Case No. 9820:

Application of Blackwood & Nichols Co., Ltd. for Compulsory Pooling and a Non-Standard Gas Proration Unit, San Juan County, New Mexico

Dear Mr. LeMay:

Blackwood & Nichols Co., Ltd. hereby requests that the above-referenced cases scheduled for hearing before the Oil Conservation Division on November 15, 1989 be continued to the Division's November 29, 1989 Examiner docket.

Your attention to this request is appreciated.

Very truly yours,

WILLIAM F. CARR

WFC:mlh

cc: Mr. William F. Clark

W. Thomas Kellahin, Esq. - "Hand-Delivered"



SEP > 9 1989

Same Hill

## MARCHOLS CO., LTD.

P.O. BOX 1237

DURANGO, COLORADO 81302-1237

(303) 247-0728

September 26, 1989

Mr. William LeMay New Mexico Oil Conservation Division P. O. Box 2088 Santa Fe, New Mexico 87501

Re: Unorthodox Gas Well Location

Northeast Blanco Unit Well No. 440

530' FNL, 2135' FEL

Sec. 11, T31N, R7W, San Juan County, NM

Dear Mr. LeMay:

Blackwood & Nichols Co., Ltd. requests administrative approval of an exception to the footage requirements of Rule 7, R-8768, for the subject well located in the Basin Fruitland Coal pool.

This request is for exception due to archaeology and topography. A vicinity map, archaeological report, and C-102 are attached for your reference. The current location is bounded on the south by archaeological site MAR-89-48. Well locations NEBU #65 and NEBU #202 along with Negro Andy Canyon occupy the south and west sides of the well spotting window. The proposed location is close to existing well locations and roads which will sponsor less environmental impact to the area. The north half of Section 11, T31N, R7W will be dedicated to this well.

A copy of this application is being submitted to Quinoco (offset Operator) by certified mail with a request that they furnish your Santa Fe office with a waiver of objection and return one copy to this office.

Faithfully submitted,

BLACKWOOD & NICHOLS CO., LTD.

William F. Clark
Operations Manager

Atta	chments
cc:	Quinoco

WAIVER:

			hereby <sup>·</sup>	waive	s o	bjection	to	Blackwoo	d &
Nichols Co	., Ltd.	¹s	application	for	an	unorthod	.ox	location	for
their NEBU	No. 440	as	proposed a	bove.					

By:	Date:	
-		

Submit to Appropriate District Office State Lease - 4 copies Fee Lease - 3 copies

# State of New Mexico Energy, Minerals and Natural Resources Department

Form C-102 Revised 1-1-89

DISTRICT I P.O. Box 1980, Hobbs, NM 88240

## **OIL CONSERVATION DIVISION**

P.O. Box 2088

Santa Fe, New Mexico 87504-2088

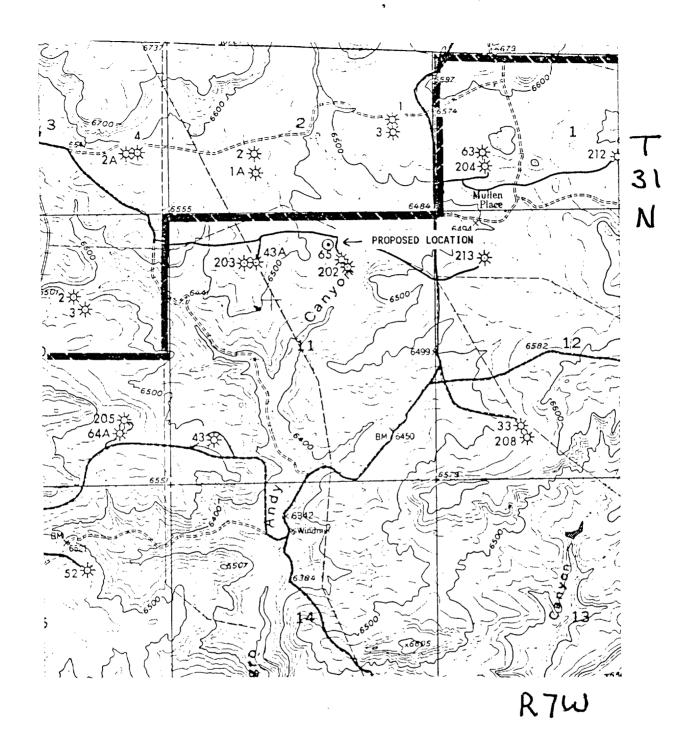
DISTRICT III
1000 Rio Brazos Rd., Aztea, NM 87410

DISTRICT II P.O. Drawer DD, Artesia, NM 88210

## WELL LOCATION AND ACREAGE DEDICATION PLAT

All Distances must be from the outer boundaries of the section

				Lcase				Well No.	
Blackwood	&: Nicho	ols Co.,	LTD.	Nort	heast Bla	nco Un	it	440	,
is Letter S	ction	Township	,	Range		· · · · · · · · · · · · · · · · · · ·	County	L	
Bi	11	31 No	orth	7/	West	NMPM	San	Juan	
ual Footage Location								· · · · · · · · · · · · · · · · · · ·	······································
530 <sub>6</sub>	W HOUL UP	orth	line and	21/35		feet from	the East	line	
and level Elev.	1	ng Formation		Pool				Dedicated Acre	age:
6475 *		and Coal		. 1	Fruitland Co			320.00	Acres
1. Outline th	acreage dedicate	ed to the subject	well by colored per	icil or hachura	marks on the plat be	low.			
2. If more th	na con leann is de	dicated to the w	ell, outline each and	l identify the o	waership thereof (bo	uh aa to work	ing interest and	royalty).	
3. If more th	es one lease of di	fferent ownershi	n is dedicated to the	s well, have th	s interest of all owne	rs hoes cons	didwad hy com	warnitization	
unitization	, force-pooling, e	tc.?					America by com	,	
	es	No II	answer is "yes" ty	pe of consolida	tion $\frac{N/I}{\text{consolidated. (Use }}$	·			
this form if		AR WING DIRECT COMM.	npuons wnich nave	schally been	consolidated. (Use	reverse ande o	•		
No allowable	will be assigned	to the well until	all interests have b	oca consolidat	ed (by communitizat	ioa, unitizatio	m, forced-pooli	ng, or otherwise)	
or until a no	e-standard unit, el	iminating such i	sterest, has been ap	proved by the	Division.				
	1						OPERA'	IOR CERTIF	CATIO
Blackwood + N	chels langery	41.	0					certify that t	
No. theast Bit		No 205	530			B 1 1		in in true and	
990'FNL-1490 50-1: 7128179			o-				best of my know	wiedge and belief.	
South her Pine	. Fro Hand Su	ad - Predreid	10C.		2135'		Signature		
C/1835	ر م ا						71.00	1. 10	
Completion	J∕ea	ase NM (	<b>)33</b> 58	8 2		11 }	Printed Name	can TE	ion
'		ract #21 ·	<u>-                                    </u>	/ «	\		William	E. Clark	
•		,	2. 1		Blue kwand & Me	hols	Position		
Blackwood & N	while to tel		Claukevand 1 Co., Like		Co. Lid.	11	Operati	ons Manage	r
Northeast Bla	no were will.	No 43 A		Blance Unit	Withen & Blan	ce Hait	Company		······································
990 FNL - 16.	scral		Will No	. 65	1070 FAK -176	O'FEL	Blackwoo	d & Nichol	. <b>s</b>
Sn.d. 10/15/7	8	• ·	820 FNL -		Speed: 8/2/79		Date		
Blance Alesa	ready comple	P'ez	Send 16,		South his Pines	ICI. Sic	August	9, 1989	
j		•	1 2	me fet ion	Completion	"""	SLIDAE	YOR CERTIF	ICATIO
			<del>/</del> 1/==-				SORVE	TOR CERTI	ICATIO
1	Ì		1 11		İ		I hereby cert	ify that the well	location
	i			•	j		•	was plotted from	•
	i		İ		i			ys made by m and that the sa	
	i	1			İ			he best of my	
	į				j		belief. H	JI TBOEON	
					i		Date Sturvey	Lex West	33/
				·			Ndal		e'b'LB
	i		ł		ĺ		Signature &	Sealiat (1 1, 7)	
	į				ĺ		Protestional	Surveyor	10-1
	i				j		1,000	Carlos Carrier	ノミノ
	i				İ			مرسید	
1	i		1		i				
	i				į	-	Lake	66.6	100
	İ				i		Certificate N		
l							Į.	6857	
	and the same of the same						·		



#### VICINITY MAP

Blackwood & Nichols Co., Ltd. Northeast Blanco Unit No. 440 530' FNL, 2135' FEL Section 11, T31N, R7W San Juan County, New Mexico An Archaeological Survey of an alternate well location for the NEBU 440 on Burnt Mesa, San Juan County, New Mexico.

for

Blackwood and Nichols Co., Ltd.

by

Susan K. Moore

Submitted by

Roger A. Moore, Jr. Principal Investigator

August 11, 1989

Moore Anthropological Research
Technical Report No. 89-41F
M.A.R., P.O. Box 1156, Aztec, New Mexico 87410

#### INTRODUCTION

On August 1, 1989 Moore Anthropological Research (M.A.R.) conducted a Class III archaeological survey for Blackwood and Nichols Co., Ltd. of Durango, Colorado. Jim Abbey of Blackwood and Nichols Co., Ltd. requested the survey on July 19, 1989 and administered the project. Roger A. Moore administered the project for M.A.R.

Over the years the people of the United States have become more aware of the nonrenewable nature of their archaeological resources and their cultural As a result of this growing concern federal, state and local governments have passed laws and enacted ordinances designed to protect and archaeological, historical, and anthropological resources. principal legislation affecting federal lands, federally administered projects, or federally funded projects includes the Federal Antiquities Act of 1906 (P.L.52-209), the Reservoir Salvage Act of 1960 as amended (16 U.S.C. 469), the National Historic Preservation Act of 1966 (P.L.89-665) as amended in 1980 (P.L.96-515), the National Environmental Policy Act of 1969 (P.L.91-852), No. 11593 of 1971 (36 F.R.8921, 16 U.S.C. 470), the Order Archaeological Resource Protection Act of 1979 (P.L.96-95; P.L.100-555), and the American Indian Religious Freedom Act of 1979 (P.L.95-341). The principal affecting non-federal lands in New Mexico is the Cultural Properties Act. Work conducted in the course of this project is intended to comply with the above-mentioned laws and is governed by the stipulations of Cultural Resource Permit 77-2920-89-A.

Roger A. Moore and Michael J. Proper, M.A.R. archaeologists, surveyed the project area for cultural remains. The Bureau of Land Management (B.L.M.) Farmington Resource Area was notified of the proposed survey prior to beginning fieldwork. Jim Abbey, Shawn Edwards surveyor and crew accompanied the archaeologist during the fieldwork.

#### **METHODS**

The project area was surveyed by walking parallel transects 10 to 15 meters apart across the proposed location. A construction zone 50 ft. wide and a buffer zone 100 ft. wide was included in the survey. The project area was marked with orange painted lath prior to conducting the survey. All cultural remains were recorded relative to known points within the project area. Archaeological sites were recorded on the appropriate state site forms, photographed, and a sketch map prepared. Isolated Loci were recorded according to the permitting agency guidelines. Pertinent environmental data were also recorded. Locational information presented in this report is derived from plats or vicinity maps provided by the client.

#### RECORDS SEARCH

A records search was conducted prior to field inspection at the B.L.M., Farmington Area office on July 20, 1989 to determine if any sites had been recorded within a one mile radius of the project area. Projects in this area for which previous cultural resource inspections have been conducted include oil and gas related development projects. The records search showed 12 previously recorded sites within one mile of the project (BLM Supplement Map [for BLM archaeologist only]). One site is within 1000 ft of the project; LA15920 is a Anasazi site with ceramics, groundstone and a possible masonry structure. LA15920 is located over 100 meters from the project area.

#### PROJECT AREA

#### Alternate Northeast Blanco Unit 440

Legal Description: T. 31N, R. 7 W, Section 11, NW1/4 NW1/4 NE1/4 Section 11, 530' F/NL, 2135' F/EL

New Mexico Prime Meridian, San Juan County, New Mexico, 6475' Elevation

Map Source: U.S.G.S. 7.5' Burnt Mesa, New Mexico 1954 (Photorevised 1971)

Land Jurisdiction: Bureau of Land Management, Farmington Resource Area

Project Area: 350' x 250' (Well Pad)

450' x 350' (Well pad with construction zone)

Surveyed Area: 650' x 550' (Well pad with construction and buffer zones)

8.21 Acres

Environment: The proposed location is on a rolling mesa top (Figure 1). The thick soil supports a scrubland (15-30% cover) of sagebrush, grama and galleta grass, snakeweed and some pinyon pine.

Project Description: This is a proposed alternate gas well location. The original location (T31N, R7W, Sec. 11, 715' F/NL, 1915' F/WL) was abandoned for non-archaeological reasons and is reported in M.A.R. Report 89-41E. The east side of this proposed location boarders on NEBU # 63 and access will be from an existing road to the northeast.

Cultural Resources: One archaeological site and five isolated loci (IL) were found during the survey (Figure 2 and Table 1). Documentation of the ILs has sufficiently exhausted their research potential for this project.

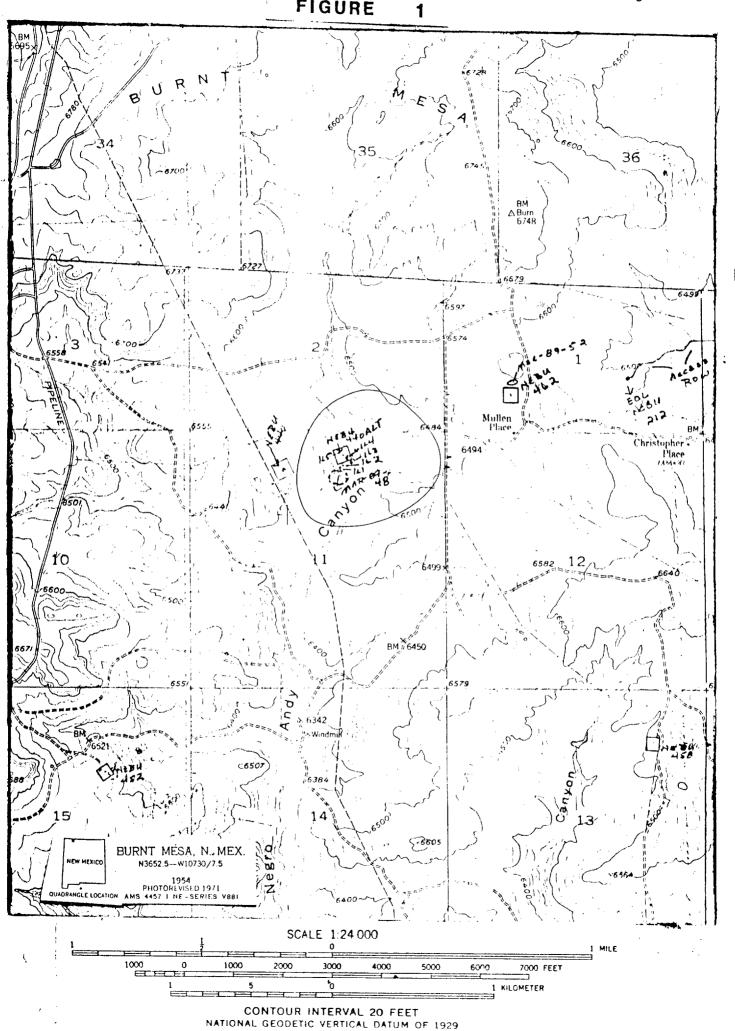
Site MAR-89-48 is a habitation site, from which both hunting and gathering activities seemed to have been conducted. There is a concentration of burned adobe with beam marks which seem to represent a structure of some kind. No ceramics were found. The lithic artifacts are primarily flaked stone but there are also 3 fragments of groundstone, there is the tip of a Jemez obsidian point and a small concretion which may have functioned as a bowl. Lithic materials include chert, obsidian, quartzite and sandstone. There may be intact buried deposit therefore the site may be eligible for nomination to the National Register of Historic Places.

Recommendations: Archaeological clearance is recommended with the stipulation that all construction near site MAR-89-48 be monitored.

#### REFERENCES

Moore, Susan K.

1989 An archaeological survey of proposed well location Northeast Blanco Unit 440 on Burnt Mesa, San Juan County, New Mexico. MAR Technical Report No. 89-41E FIGURE



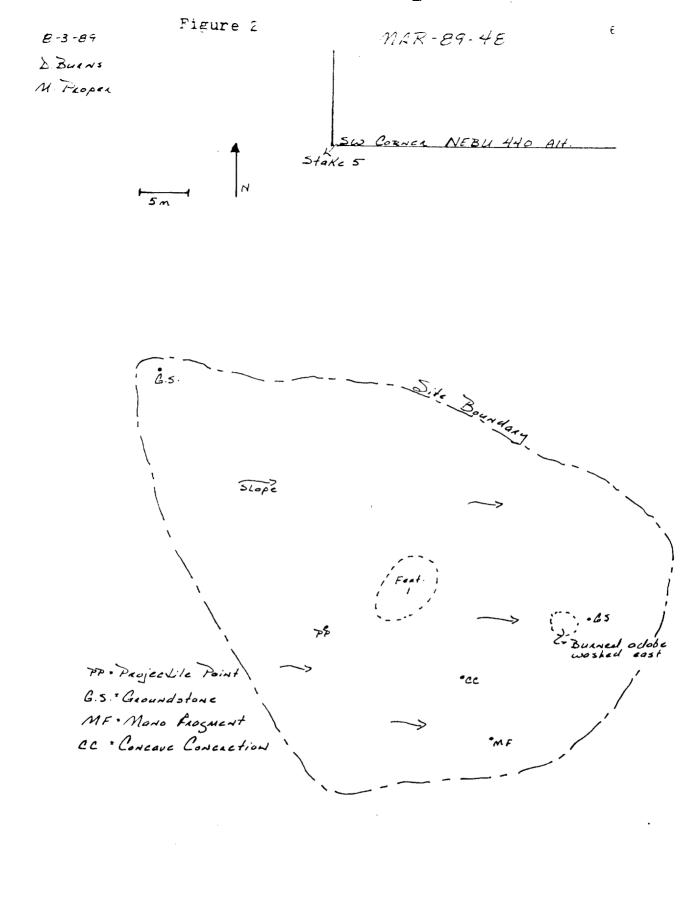


TABLE 1 ISOLATED ARTIFACTS

Legal Description						UTM Coordinates Map		p Veg.	Land-		
IL#	T. R	Sec.	1/4	1/4	1/4	(Zone 13)	)		_	form_	<u>Description</u>
1	31N 7W	11	SW	ИW	NE	N4088730	E273890	BM	SC	Mesa	Red chert
											angular debris.
2	31N 7W	11	NW	NW	NE	N4088740	E273900	BM	SC	Mesa	White chalcedony BFThF.
3	31N 7W	11	NW	ИM	NE	N4088780	E273890	BM	SC	Mesa	Coarse grained
											dark quartzite
											TCRF fragment.
4	31N 7W	11	NW	ИM	NE	N4088810	E273920	BM	SC	Mesa	Half of an un-
											shaped SS cobble
											mano with one
											grinding surface pecked with gen-
											eral grinding
											attrition.
5	31N 7W	11	NW	NW	NE	N4088850	E273880	BM	SC	Mesa	Fragment of flat
											SS cobble,
											possible mano w/
											1 possible grind-
											ing surface.

KEY

MAP: BM=Burnt Mesa 7.5, New Mexico 1954 (Photorevised 1971); N.M.P.M., San Juan

County, New Mexico.

Veg. Zone: SC=scrubland
Description: BFThF=biface thinning flake
TCRF=tertiary core reduction flake

SS=sandstone