#### BLACKWOOD & NICHOLS CO., LTD.

ुर जाशाडी उट्टा का P.O. BOX 1237 P.O. BOX 1237 190 SEP 18 时 8 42 DURANGO, COLORADO 81302-1237

(303) 247-0728

September 13, 1990

Mr. William LeMay New Mexico Oil Conservation Division P.O. Box 2088 Santa Fe, New Mexico 87504

> Re: Directionally Deviated Well Bore NEBU #475 Fruitland Coal Well 1470' FSL - 1760' FEL Section 19, T30N, R7W

Rio Arriba County, New Mexico

Dear Mr. LeMay:

Blackwood & Nichols requests administrative approval as allowed in Rule 9 R-8768 for a deviated well bore which will bottom within the standard NE Proration Unit boundaries.

The APD was approved June 12, 1989 to drill a vertical well at the referenced unorthodox location. However, recent completion in the area give cause for concern as to the productive potential of a vertical well at this location. The two nearest wells to the 475, one to the east and one to the west, tested less than 350 MCFPD. It is felt that by moving the downhole location north, away from bluff on the south side of the lake, a more productive well may be The intended 1500' horizontal displacement will place the bottom hole location within the NE proration unit to more effectively drain the reservoir.

The well plan for the NEBU #475 is to set 10-3/4 inch surface at 625' and at approximately 675 feet start a directional well bore at an angle build rate of  $5-6^{\circ}/100^{\circ}$  to a maximum angle of  $50^{\circ}-55^{\circ}$  due north. This angle will be held for a sufficient distance to allow a 5°/100' drop angle to return the well bore to vertical just above the uppermost Fruitland Coal stringer. The bottom of the hole will have a true vertical depth of 2940' and a measured depth of 3180'.

Seven and five eights inch, 29.70#/foot casing will be run to TD and cemented back to surface. The drilling rig will then be converted to completion operations and the completion will commence.

New Mexico Oil Conservation Division Page two September 13, 1990

The rig will drill through the coal and complete the well using the open hole completion method. A 5-1/2 inch pre-perforated and plugged liner will be run through the coal section. However, if hole conditions dictate, the liner may not be run and the well produced from the open hole.

The bottom of the well will be displaced approximately 1500' due north of the surface location and fall within the proration unit at 2310' ( $\pm$  50), FNL, 1760' ( $\pm$  50) FEL. The bottom of the well is planned to be orthodox and this bottom hole location would provide the base drainage for this area of the NEBU.

Please review this request and if you have any questions please contact our Operations Engineer, Al Rector at (303) 247-0728. Your prompt attention to this application is greatly appreciated.

Sincerely,

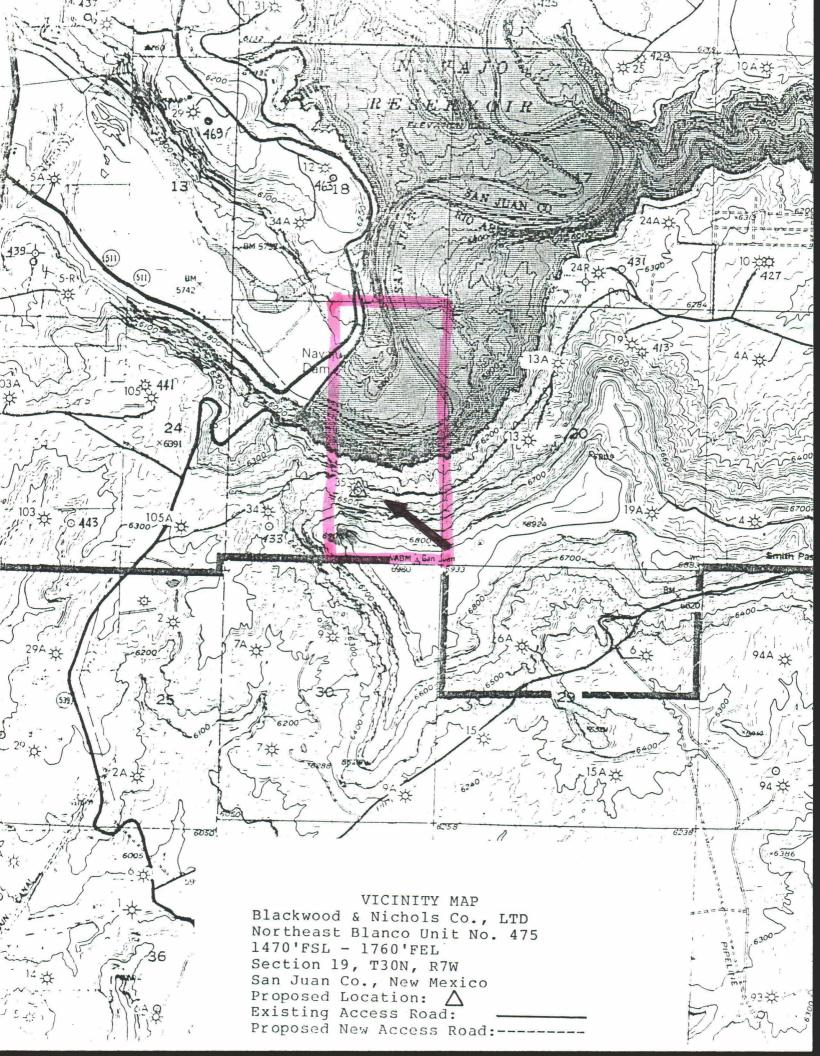
Roy W. Williams

Administrative Manager

RIW. William

RWW/avd

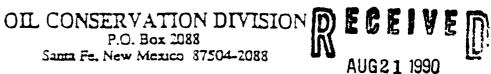
cc: Aztec OCD Office



## State of New Mexico vergy, Mineraus and Nanurai Resources De ument

Frank (7:102) Hartmest 1-1-27

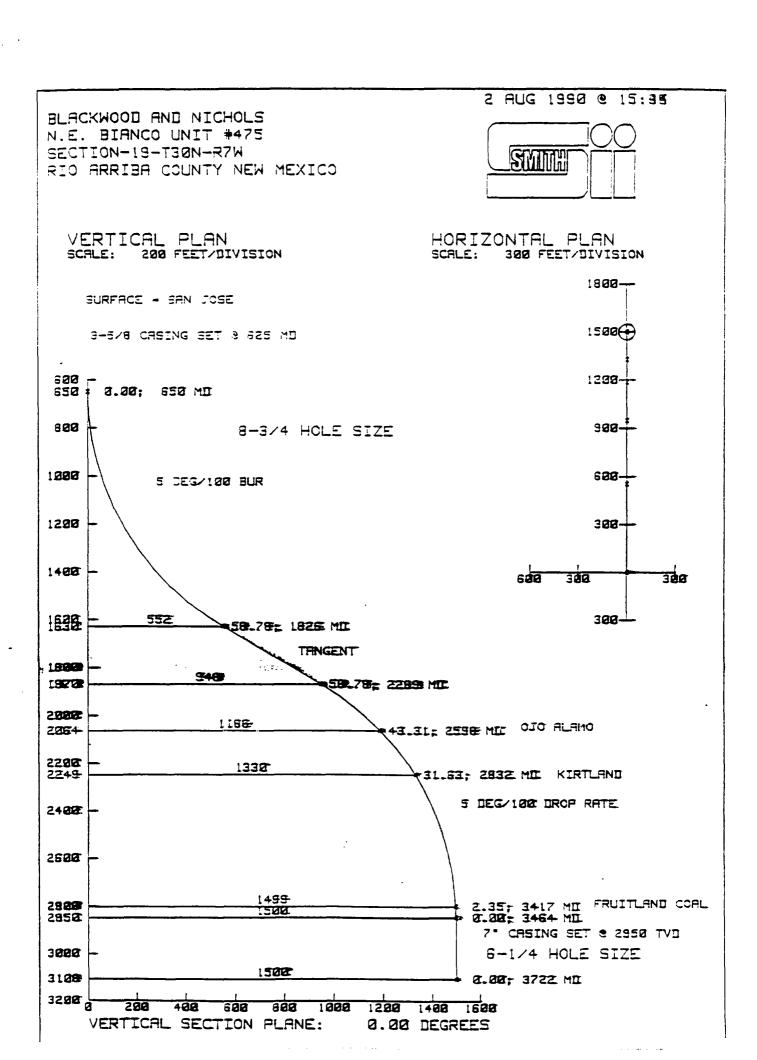
Santa Fe. New Mexico 87504-2088



NUTRICE! P.U. Box 1980, Hobbs, NM 88240 DITTRICT II 2.U. Drawer DD. Ariena, NM 12210

מביים ביים HALL HAD MERION Rd., ATTAC. NOM 17410 WELL LOCATION AND ACREAGE DEDICATION PLOIL CON. DIV. All Distances must be from the outer boundanes of the section DIST. 3

SULLON CONTRACTOR		عد.		તલા હત
Blackwood & Ni	ichols Co., LTD.		Blanco Uni	175
Leter Section	Towns	Amage		UDXY
J 19	30 North Bottom Hole; 2310	7 West	VIMPM :	Rio Arriba
ace: 1470 feet from the		7.760		East
	roducing Portugues	Pool	feet from the	Dodged Acts
	ruitland Coal	Basin Fruitlan	nd Coal	3.20
	estimated to the subject west by contrast p	MINIST OF DECIMEN WHITE OR USE O	LE bedw.	<del></del>
2.16	s is dedicated to the West, outline enco a		40	
		·	_	, , ,
], if more than one least unstation, loste-coo	o of different ownership is dedicated to t	the well, have the married of all	OWNERS DEED CORRECTED	d by communication.
Yes		type of consolidance Un:	itization	
	division and Stack descriptions which he			
the form if necessary.	ogned to the well that It interests here	here control dated the community	WITHING INNITARIA (OR	
	mit, cimponing such mores. has been a	•		carpoint of ourseless
				PERATOR CERTIFIC
				PERAIOR CERTIFIC THAT IN
	, ,		<b>,</b> ,	and heren in the and co
	1 1/65 /		Fract H	i my manuage and belief.
	N. J. W.		Signal	DIFE
	Cade and Pictor Williams I will		65 Signal	IN William
	Control of the contro			d Name
		lo lee	R.W.	Williams
		134	Poeu	
		2 500	· · · · · · · · · · · · · · · · · · ·	nistrative Manage
	ĮĘ.	/ الر	Comp	
	_	Hall / 23 /	- i i	ackwood & Nichol
	Hor	1760	Date	120/40
	Po', o'			
	110 /		S	URVEYOR CERTIFIC
	/	4	<b>-</b>	eny certify that the well I
			on 11	us plat was platted from
	L L	5F070060	1 actua	i surveys made by me vison, and that the sam
_ 82 33	i.	Track 13	corre	
	11	l ,	belief	4-14-50 50%
	- Luckfoca	LOC. 176	O Dava	SUPERIOR OF HEALTH
				ldale V. Edwa
出記 多付出				AULTE del Scalice : 1 (1)
回り上一種			1 1	CONTRACTOR VEYER
<u> </u>		2 !		
/ 鱼圆脚		4		الله والمساقدة المحرار
(의 원년				
			Tank	LICEUR NO.
				6857
	1659 1969 2219 2640	2000 1500 1000	500 7	



#### STATE OF NEW MEXICO



# ENERGY, MINERALS AND NATURAL RESOURCES DEPARTMENT

#### **OIL CONSERVATION DIVISION**

September 28, 1990

GARREY CARRUTHERS
GOVERNOR

POST OFFICE BOX 2088 STATE LAND OFFICE BUILDING SANTA FE. NEW MEXICO 87504 (505) 827-5800

Blackwood & Nichols Co., Ltd. P.O. Box 1237 Durango, CO 81302

Attention: William F. Clark

RE: Administrative application for directional drilling, NEBU

Well No. 475, Section 19, Township 30 North, Range 7

West, Rio Arriba County, New Mexico.

Dear Mr. Williams:

I am writing you subsequent to a telephone conversation I had with Mr. Steve Sacks of the Durango Projects Office of the US Bureau of Reclamation. It is my understanding that there is extensive negotiations at this time regarding several concerns and issues involving this well. It is my understanding also that all or parts of issues in the subject application could change (surface location, depth of KOP, and direction).

Since there is a chance that there will be amendments to the filing, this application will be held until all matters regarding this well can be resolved.

Finally, General Rule 111(e) requires applicants for directional drilling to notify all offsetting operators. Was the operator of the N/2 of adjoining Section 30 notified? If so, please provide a copy of the registered return receipt.

Thank you for your cooperation in this matter.

Sincerely,

Michael E. Stogner

Chief Hearing Officer/Engineer

MES/ag

cc: Oil Conservation Division - Aztec

US Bureau of Reclamation - Durango

US Bureau of Land Management - Farmington



# STATE OF NEW MEXICO

# ENERGY AND MINERALS DEPARTMENT

# OIL CONSERVATION DIVISION AZTEC DISTRICT OFFICE

GARREY CARRUTHERS GOVERNOR

OIL CONSERVE ON DIVISION

REDE VED

1000 PIO PRAZOS POAD AZTEC, PEW MEXICO 07410 (5051004-0178

om 9 29

'90 UCI 5 NO 3 23
Date: 10-3-40 ATTA; M. Troguer
Oll Conservation Division P.O. Box 2008 Santa Fe, NM 87504-2008
Re: Proposed MC
I have examined the application dated 9-17-90
for the Blockwood Mahala NEBU#475 Operator Lease & Well No.
J-19-30N-700 and my recommendations are as follows:
Approved.
Yours truly,

#### STATE OF NEW MEXICO



# ENERGY, MINERALS AND NATURAL RESOURCES DEPARTMENT

#### OIL CONSERVATION DIVISION

GARREY CARRUTHERS

POST OFFICE BOX 2088 STATE LAND OFFICE BUILDING SANTA FE, NEW MEXICO 87504 (505) 827-5800

September 28, 1990

US Bureau of Reclamation Durango Projects Office P.O. Box 640 Durango, CO 81302-0640

Attention: Steve Sacks

Projects Manager

RE: Blackwood & Nichols Co., Ltd., NEBU Well No. 475; Section 19, Townshiop 30 North, Range 7 West, NMPM, Rio Arriba

County, New Mexico.

Dear Mr. Sacks:

Enclosed please find a copy of an unorthodox surface location and directional drilling request that the NMOCD received on September 18, 1990. This information is being provided for your records since the well is within your jurisdiction. Should you have any comments or suggestions, please contact me.

Sincerely,

Michael E. Stogner

Chief Hearing Officer/Engineer

MES/ag

cc: US Bureau of Land Management - Farmington

Oil Conservation Division - Aztec Blackwood & Nichols Co., Ltd.

GIL CONTEN DE PI

# BLACKWOOD & NICHOLS CO., LTD.

90 SEP 18 11 8 42 DURANGO, COLORADO 81302-1237

(303) 247-0728

September 13, 1990

Mr. William LeMay New Mexico Oil Conservation Division P.O. Box 2088 Santa Fe, New Mexico 87504

Re: Directionally Deviated Well Bore
NEBU #475 Fruitland Coal Well
1470' FSL - 1760' FEL
Section 19, T30N, R7W
Rio Arriba County, New Mexico

Dear Mr. LeMay:

Blackwood & Nichols requests administrative approval as allowed in Rule 9 R-8768 for a deviated well bore which will bottom within the standard NE Proration Unit boundaries.

The APD was approved June 12, 1989 to drill a vertical well at the referenced unorthodox location. However, recent completion in the area give cause for concern as to the productive potential of a vertical well at this location. The two nearest wells to the 475, one to the east and one to the west, tested less than 350 MCFPD. It is felt that by moving the downhole location north, away from bluff on the south side of the lake, a more productive well may be realized. The intended 1500' horizontal displacement will place the bottom hole location within the NE proration unit to more effectively drain the reservoir.

The well plan for the NEBU #475 is to set 10-3/4 inch surface at 625' and at approximately 675 feet start a directional well bore at an angle build rate of 5-6°/100' to a maximum angle of 50°-55° due north. This angle will be held for a sufficient distance to allow a 5°/100' drop angle to return the well bore to vertical just above the uppermost Fruitland Coal stringer. The bottom of the hole will have a true vertical depth of 2940' and a measured depth of 3180'.

Seven and five eights inch, 29.70#/foot casing will be run to TD and cemented back to surface. The drilling rig will then be converted to completion operations and the completion will commence.

New Mexico Oil Conservation Division Page two September 13, 1990

The rig will drill through the coal and complete the well using the open hole completion method. A 5-1/2 inch pre-perforated and plugged liner will be run through the coal section. However, if hole conditions dictate, the liner may not be run and the well produced from the open hole.

The bottom of the well will be displaced approximately 1500' due north of the surface location and fall within the proration unit at 2310' ( $\pm$  50), FNL, 1760' ( $\pm$  50) FEL. The bottom of the well is planned to be orthodox and this bottom hole location would provide the base drainage for this area of the NEBU.

Please review this request and if you have any questions please contact our Operations Engineer, Al Rector at (303) 247-0728. Your prompt attention to this application is greatly appreciated.

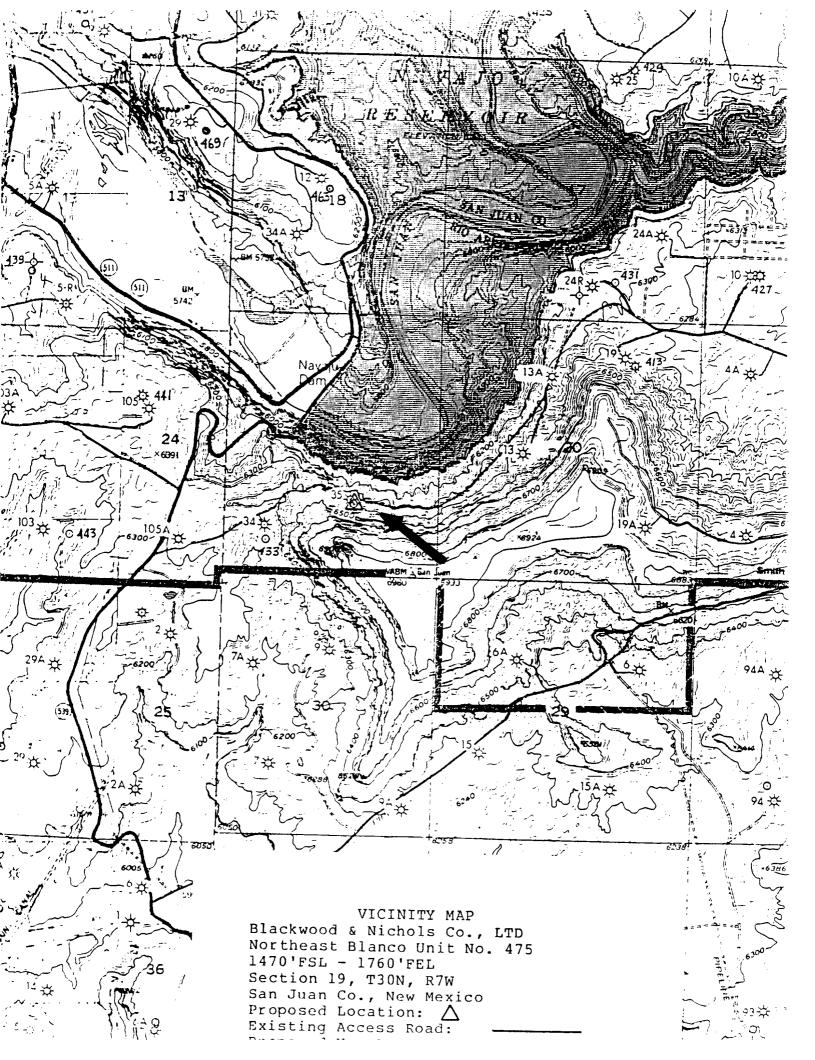
Sincerely,

Roy W. Williams

Administrative Manager

RWW/avd

cc: Aztec OCD Office



Sama Fe. New Mexico 87504-2088

# OIL CONSERVATION DIVISION DECEIVED. P.O. Box 2088 Same Fe. New Mexico. 87504-2088

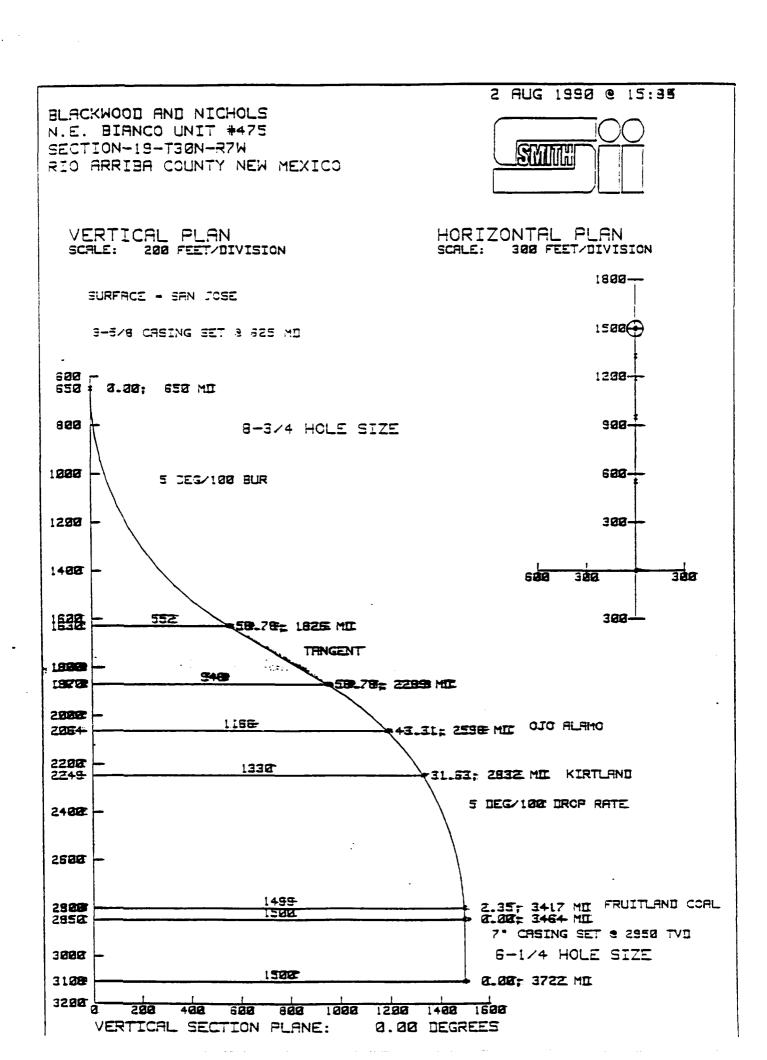
P.O. Box 1980, Hobbs, NM \$1240

P.U. Drawer DD. Ariema, NM 11210

PUTTER THE PLANT NAME AND ADDRESS NOW 17410

WELL LOCATION AND ACREAGE DEDICATION PLOIL CON. DIV.

					COLINCIANOS			<u> </u>
ensor			ما ر					7 est 1/40.
Blackwood	& Nicho		LTD.		theast	<u> Blancc</u>		<u> 1</u> <u>1</u> 7=
Sacra Sacra		Towns	A.	•	***		CREEY	
J	19	30 No			West	YMP	M: Ri	o Arribe
ON FORME LOCKED (	~	com Hore;		- 1/1	00 FEL		<b>-</b> -	
ace: 1470	HUM US	outh	line and		1760	feet fro	mana Za	S V line
MA HOVE BIEV.	1	:Land Coal	Pa		Fruitlan	d Coal		Dedicated Act
-6292"	<u> </u>		· · · · · · · · · · · · · · · · · · ·				·	
l. Quites the a	rands concern	TO ON MINIST WEST	pà contant beaut o	r <u>recruits</u> t	manta can aba b	LEL DESGW.		
2. If more than	CLUS MORES IN CORD	ismed to the well, or	nime over sed ide	ntal A spet occ	ensois desc	ow cz se gwod) k	ring interest to	M TOYMEY).
							-	
	one issue of diff orce-pooling, sic	enter emperation is d	indicated to the we	if peace are	market of all	DAMPINE DESIR COR	societates på co	mmumutsice,
Yes			erer is "yes" type of	consolidad	uni	tization		
if annual is "a	o" list the owner.						Œ	
the form if he								
	_	o the well that all it			•	uzzune, unuund	101C-00-000	me or organism
Grand a man-		200, 12, 20, 20, 20, 20, 20, 20, 20, 20, 20, 2	L 225 0000 40000					
	1				Het 05		OPER	NTOR CERTIF
	1		•		i		1	DA CELLIA CHEE
	i i	,			1	Fee		rem in true and omining and belle
	ļ.	, ,			1	Cract	Den of my an	• • • • • • • • • • • • • • • • • • •
	!	<i>y</i> `				1,-1	Zignania	. 11
		اُور ان کار کیا			!	65	1 Km	Mother
	1						Primed Name	
	<u> </u>	-3	<b>!</b>	ro -	Fee		R.W. Wil	
				12	64		Pomuos	
	l			23.	10,		Administ	rative Manad
	1				1	1	Соправу	
	1		Holu		ļ		Blackw	ood & Niche
	i	•		3/	1	. 3	Date ;	1 -
	ı		antho "		11760	1	8/20	140
	ĺ		ا ما ا	<b>*</b>			CT ID V	EYOR CERTIF
					<del></del>	<del></del>	. 3027	
	i	1			<del>:</del>		hereny ca	rufy that the well
	i			1	i			was platted fro
].	< 1			SEU.	7b060	1	i delinar inga	ers made 57 M and that the 34
_ %	경기		1		: 13	<b>#</b>	COFFECT 10	IM DOT TO
	16 (2)			(	1		beitef. 1_	10-50 ED!
2 =			face LOC.	<u> </u>	176	0	Dare Since:	TO CHAIR
/			1 page	<u> </u>			le al	
	1				<del></del>	- 11	Signague 4	Seanus : 71
	콢뭙					1	Protessuma	nSurveyor /
	<b>运筹</b>			İ	1	i i	\\\\\\\\\\\\\\\\\\\\\\\\\\\\\\\\\\\\\\\	
/ = =	55			1		7	· - ジ	
			7		1	1		
	<b>≟</b>			į	1	1	11/10	46
	1		11 1	Ī	}	14	منصرتناتث	Ya
	•			ł	_!			6857





United States Department of the Interior √ED

**BUREAU OF RECLAMATION** 

90 B MA

UPPER COLORADO REGION **DURANGO PROJECTS OFFICE** P.O. BOX 640 DURANGO, COLORADO 81302-0640

IN REPLY REFER TO

> DUR-452 LND-6.00

OCT 0 9 1990

Mr. Roy Williams Administrative Manager Blackwood & Nichols Co., LTD. P.O. Box 1237 Durango CO 81302-1237

RE I

Subject: Application for a Right-of-Use Permit for Blackwood & Nichols Co.

to Drill the NEBU 475, Navajo Unit, Colorado River Storage Project,

Colorado and New Mexico (Oil & Gas)

Dear Mr. Williams:

This letter is to inform you that the NEBU 475 falls within or near minimum guidelines set forth by our Dam Safety Program even with the new bearing you provided to us on October 4, 1990. We have requested assistance from our Regional Office staff in reviewing your application package. My staff will track the Regional Office review, and will keep you informed of its progress.

If you have any questions, please contact Steve Sacks of my staff at 385-6574.

Sincerely

Max J. Stodolski Projects Manager

Mr. Robert Fielder Property Management P.O. Box 2596 Farmington NM 87499-2596

> Area Manager Bureau of Land Management 1235 La Plata Highway Farmington NM 87401

Mr. Mike Stogner Hearing Officer New Mexico Oil Conservation Division P.O. Box 2088 Santa Fe NM 87504

ON OUT 29 AM 9 20 DURANGO, COLORADO 81302-1237

October 24, 1990

Meridian Oil Inc. P.O. Box 4289 Farmington, New Mexico 87499-4289 Attn: Mr. Alan Alexander

RE: Proposed Directional Well
NEBU #475
Surface: 1470' FSL, 1760' FEL
Bottom Hole: 2460' FNL, 1160' FEL
Sec. 19, T30N, R7W
Rio Arriba County, New Mexico

#### Dear Mr. Alexander:

Blackwood and Nichols Co. requests a waiver of objection for the referenced directional well which will be drilled from an unorthodox surface location to an orthodox down hole location.

Meridian previously waived objection to a vertical well at the unorthodox surface location (see enclosure).

Due to the results of other wells drilled and completed along the south side of the lake a directional well is now planned for the NEBU #475 rather than a vertical well.

The well plan is to set 625' of 10-3/4" surface casing, start a directional well bore below the surface casing which will result in a horizontal displacement of approximately 1500 feet in a direction N 26° E and be vertical just above the first Fruitland Coal stringer. The well will bottom in the NE proration unit and therefore have an orthodox bottom hole location. This is also moving away from Meridian's acreage.

Meridian Oil Inc. October 24, 1990 Page two

Your prompt attention to this waiver for the directional well will be greatly appreciated.

Sincerely,

Roy W. Williams

RWW/avd

Enclosures

cc: New Mexico OCD, Aztec, New Mexico New Mexico OCD, Santa Fe, New Mexico

# Waiver of Objection

+112

June 1, 1989

New Mexico Oil Conservation Division Attention: Mr. William LeMay Post Office Box 2088 Santa Fe, New Mexico 87501

> Re: Unorthodox Gas Well Location Northeast Blanco Unit #475 1470' FSL - 1760' FEL Section 19, T-30-N, R-7-W Rio Arriba County, New Mexico

Dear Mr. LeMay:

Blackwood & Nichols Co., Ltd., Operator of the referenced Unit, has requested Meridian Oil's waiver of objection to the proposed unorthodox location for the Northeast Blanco Unit #475 well. Please be advised that after careful evaluation of this proposal, Meridian has no objection as so indicated by the enclosed waiver.

Very truly yours,

Alan Alexander Senior Land Advisor

AA:gm Enclosure

cc: Blackwood & Nichols Post Office Box 1237

Durango, Colorado 81302-1237

Document 279+

MERIDIAN OIL



'90 NOV 5 AM 8 51

November 1, 1990

New Mexico Oil Conservation Division Attention: Mr. William LeMay Post Office Box 2088 Santa Fe, New Mexico 87501

Re: Proposed Directional Well
Northeast Blanco Unit #475
1470' FSL - 1760' FEL
Section 19, T30N, R7W

Rio Arriba County, New Mexico

Dear Mr. LeMay:

Blackwood & Nichols Co., Ltd., Operator of the referenced Unit, has requested Meridian Oil's waiver of objection to the proposed unorthodox location for the Northeast Blanco Unit #475 well. Please be advised that after careful evaluation of this proposal, Meridian has no objection as so indicated by the enclosed waiver.

Very truly yours,

Alan Alexander Senior Land Advisor

Han Hegander

AA:kaw Enclosure NM-4311

xc: Blackwood & Nichols

Post Office Box 1237

Durango, Colorado 81302-1237

1+107

#### BLACKWOOD & NICHOLS CO., LTD.

P.O. BOX 1237 DURANGO, COLORADO 81302-1237

(303) 247-0728



October 24, 1990

Meridian Oil Inc.
P.O. Box 4289
Farmington, New Mexico 87499-4289
Attn: Mr. Alan Alexander

RE: Proposed Directional Well

NEBU #475

Surface: 1470' FSL, 1760' FEL Bottom Hole: 2460' FNL, 1160' FEL

Sec. 19, T30N, R7W

Rio Arriba County, New Mexico

#### Dear Mr. Alexander:

Blackwood and Nichols Co. requests a waiver of objection for the referenced directional well which will be drilled from an unorthodox surface location to an orthodox down hole location.

Meridian previously waived objection to a vertical well at the unorthodox surface location (see enclosure).

Due to the results of other wells drilled and completed along the south side of the lake a directional well is now planned for the NEBU #475 rather than a vertical well.

The well plan is to set 625' of 10-3/4" surface casing, start a directional well bore below the surface casing which will result in a horizontal displacement of approximately 1500 feet in a direction N 26° E and be vertical just above the first Fruitland Coal stringer. The well will bottom in the NE proration unit and therefore have an orthodox bottom hole location. This is also moving away from Meridian's acreage.

Meridian Oil Inc. October 24, 1990 Page two

Your prompt attention to this waiver for the directional well will be greatly appreciated.

Sincerely,

Roy W. Williams

RWW/avd

Enclosures

cc: New Mexico OCD, Aztec, New Mexico New Mexico OCD, Santa Fe, New Mexico

# Waiver of Objection

Meridian Oil Co. hereby waives objection to t	
surface location and directional well bore o	f the Northeast Blanco
Unit No. 475. By:	
Ву:	Date: 10-30-90



June 1, 1989

New Mexico Oil Conservation Division Attention: Mr. William LeMay Post Office Box 2088 Santa Fe, New Mexico 87501

> Re: Unorthodox Gas Well Location Northeast Blanco Unit #475 1470' FSL - 1760' FEL Section 19, T-30-N, R-7-W Rio Arriba County, New Mexico

Dear Mr. LeMay:

Blackwood & Nichols Co., Ltd., Operator of the referenced Unit, has requested Meridian Oil's waiver of objection to the proposed unorthodox location for the Northeast Blanco Unit #475 well. Please be advised that after careful evaluation of this proposal, Meridian has no objection as so indicated by the enclosed waiver.

Very truly yours,

Alan Alexander

Senior Land Advisor

AA:gm Enclosure

cc: Blackwood & Nichols

Post Office Box 1237

Durango, Colorado 81302-1237

Document 279+

#### CAMPBELL & BLACK, P.A.

LAWYERS

JACK M. CAMPBELL
BRUCE D. BLACK
MICHAEL B. CAMPBELL
WILLIAM F. CARR
BRADFORD C. BERGE
MARK F. SHERIDAN
WILLIAM P. SLATTERY
ANNIE-LAURIE COOGAN

JEFFERSON PLACE
SUITE I - 110 NORTH GUADALUPE
POST OFFICE BOX 2208
SANTA FE, NEW MEXICO 87504-2208

TELECOPIER: (505) 988-4421
TELECOPIER: (505) 983-6043

December 18, 1990

# **HAND-DELIVERED**

William J. LeMay, Director Oil Conservation Division New Mexico Department of Energy, Minerals and Natural Resources State Land Office Building Santa Fe, New Mexico 87503 RECEIVED

DEC 1 8 1990

OIL CONSERVATION DIV. SANTA FE

10D01

Re: In the Matter of the Application of Blackwood & Nichols Co. a Limited Partnership for Directional Drilling, and an Unorthodox Well Location, Rio Arriba County, New Mexico

Dear Mr. LeMay:

Enclosed in triplicate is the Application of Blackwood & Nichols Co. a Limited Partnership in the above-referenced case. Blackwood & Nichols Co. a Limited Partnership respectfully requests that this matter be placed on the docket for the Examiner hearings scheduled on January 10, 1991.

Very truly yours,

WILLIAM F. CARR

WFC:mlh Enclosures

cc w/enc.: Mr. Al Rector

Mr. Bill Penhall

. 5/17/8/01

#### BLACKWOOD & NICHOLS CO., LTD.

P.O. BOX 1237

191 JEL 1 111 9 04 DURANGO, COLORADO 81302-1237

(303) 247-0728

January 4, 1991

Meridian Oil Inc. P.O. Box 4289

Farmington, New Mexico 87499-4289

Attn: Mr. Alan Alexander

(hou )10. 10201 RE: Proposed Directional Well NEBU #475

Surface: 2560' FSL, 1695' FWL

Sec. 20, T30N, R7W

Rio Arriba County, New Mexico Bottom Hole: 1750' FNL, 54' FEL

Sec. 19, T30N, R7W

San Juan County, New Mexico

Dear Mr. Alexander:

Blackwood and Nichols Co. requests a waiver of objection for the referenced directional well which will be drilled from an unorthodox surface location to an unorthodox down hole location.

Meridian previously waived objection to a directionally drilled 7NEBU #475 well. However, due to safety concerns for the Navajo Dam, the surface location and downhole location have been moved.

The well plan is to set 300' of 10-3/4" surface casing, start a directional well bore below the surface casing which will result in a horizontal displacement of approximately 2000 feet in a direction N 61° W and be vertical just above the first Fruitland Coal stringer.

Your prompt attention to this waiver for the directional well will be greatly appreciated.

Al Rector

AR/avd Enclosures

New Mexico OCD, Aztec, New Mexico New Mexico OCD, Santa Fe, New Mexico

# Waiver of Objection

Meridian Oil Co. hereby waives objection to t	the proposed unorthodox
surface location and directional well bore of	of the Northeast Blanco
Unit No. 475.	
By:	Date:

# A Part of the Part

#### STATE OF NEW MEXICO

# ENERGY, MINERALS AND NATURAL RESOURCES DEPARTMENT

## OIL CONSERVATION DIVISION

BRUCE KING GOVERNOR January 25, 1991

POST DFFICE BOX 2088 STATE LAND OFFICE BUILDING SANTA FE, NEW MEXICO 87504 (505) 827-5800

		SANTA FE, NEW ME) (505) 827-58
Mr. William F. Carr Campbell & Black Attorneys at Law Post Office Box 2208 Santa Fe, New Mexico	Re:	CASE NO. 10201 ORDER NO. R-9421 Applicant: Blackwood & Nichols Co. a Limited Partnership
Dear Sir:		
Enclosed herewith are two cop Division order recently enter		
FLORENE DAVIDSON OC Staff Specialist	<i>ک</i> ن	
Copy of order also sent to:		
Hobbs OCD x Artesia OCD x Aztec OCD x		
Other		