

#### **Amoco Production Company**

Houston Region 501 WestLake Park Boulevard Post Office Box 3092 Houston, Texas 77253

713-556-2000

James F. Trickett Regional Environmental Affairs and Safety Manager

February 23, 1988

File: JCA-986.51NM-450

Re:

Unorthodox Well Location Preisa AFF State No. 1

1980' FNL & 660' FEL, Sec. 16, T24S, R35E

Lea County, New Mexico

New Mexico Oil Conservation Commission P. O. Box 2088 Santa Fe, New Mexico 87501

Attention: William J. LeMay

Amoco Production Company has been advised that Yates Petroleum Corporation has made application to drill the referenced well at the above stated unorthodox location. This is to advise that Amoco has no objection to approval of the application.

Yours very truly,

MLC/

cc: Yates Petroleum Corporation 105 South Fourth Street

Artesia, NM 88210

anus I. Sielitta



S. P. YATES PRESIDENT JOHN A. YATES VICE PRESIDENT

105 SOUTH FOURTH STREET ARTESIA, NEW MEXICO 88210

TELEPHONE (505) 748-1471

February 8, 1988

New Mexico Oil Conservation Division P. O. Box 2088 Santa Fe, NM 87501

ATTENTION: Mr. William LeMay

Preisa AFF State #1 1980' FNL and 660' FWL Section 16-T24S-R35E Lea County, New Mexico

Dear Sir:

Yates Petroleum Corporation has been placed on the hearing docket for March 2, 1988, for the non-standard location for the captioned well.

The reason for requesting this non-standard location is geological. This is our preferred location as we feel that it is the best location to drill the 16,500' Morrow test.

Enclosed please find a copy of the lease map showing the offsetting lease operators, a topographic map of the area and a survey plat. Offset operators have been notified of our intentions by certified mail, via a xerox copy of this letter. A copy of the certifications are enclosed.

Formations that we expect to drill through are: Delaware, Bone Springs, Wolfcamp, Strawn, Atoka and Morrow. Our expected total depth is 16,500' Morrow.

Should you have any questions regarding this matter, please do not hesitate to call me at 505-748-1471.

Thank you.

Very truly yours,

YATES PETROLEUM CORPORATION

Regulatory Secretary

A 2/18/88 Plans inte my odyjeling

rj

Enclosures

OFFSET OPERATORS FOR PREISA AFF STATE #1 Section 16-T24S-R35E Lea County, New Mexico

Florida Exploration Suite 900 Vaughn Building Midland, TX 79701

Chessie Exploration Suite 900 Vaughn Building Midland, TX 79701

Amoco Production Company Box 3092 Houston, TX 77253 Attention: Mr. Chris Raper

Chevron USA, Inc.
Box 1150
15 Smith Road
Midland, TX 79702
Attention: Mr. Steve Burke

Texaco, Inc.
Box 3109
Midland, TX 79702
Attention: S. L. Chandler

Lynwood A. Payne P. O. Box 434 Jal, NM 88252

ACF Petroleum Suite 900 Vaughn Building Midland, TX 79701

Enron Oil and Gas Company Box 2267 Midland, TX 79702 Attention: Craig Duke

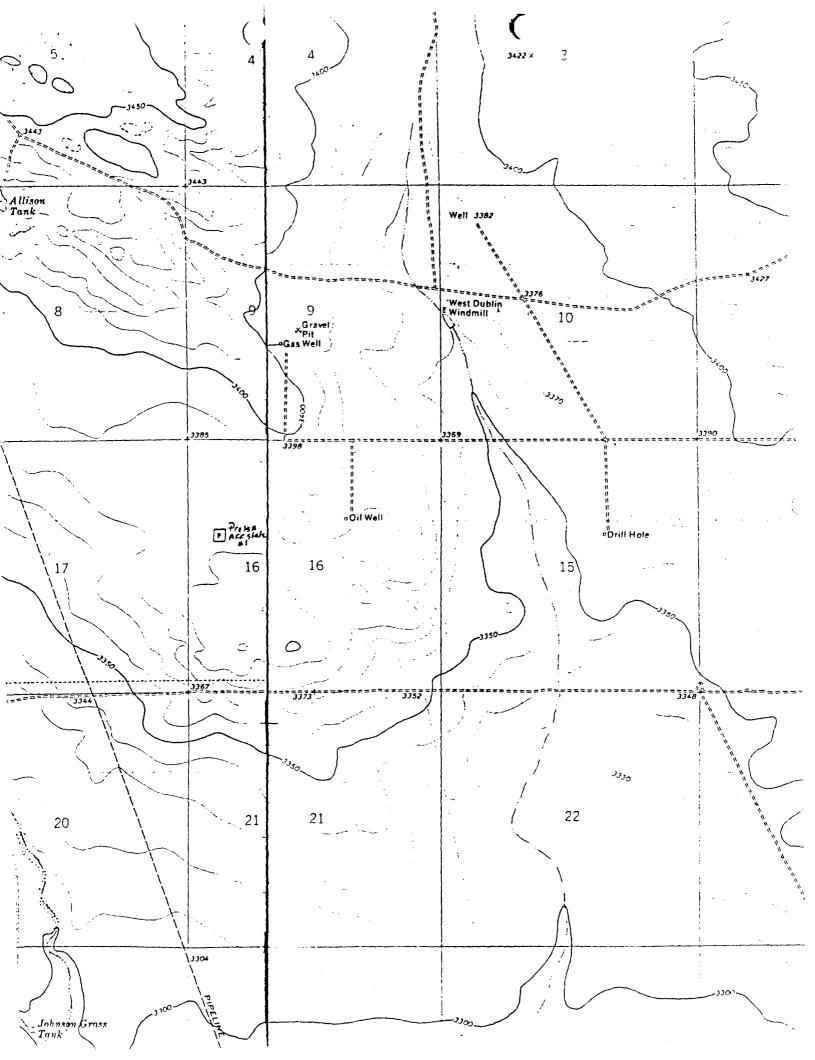
Arco Oil and Gas Company Box 1610 Midland, TX 79702 Attention: Mr. Mike Sullivan

Pogo Producing Company
Box 10340
Midland, TX 79702
Attention: Mr. A. T. Carleton

Mobil Exploration & Producing U.S. Box 633
Midland, TX 79702
Attention: J. B. Huckabay

Hamon Operating Company
1st Republic Bank Center
325 N. St. Paul
3900 Tower 2
Dallas, TX 75201-3902
Attention: Mr. Larry Smith

	Gulf 6 · ts 82	8.15.77	Poyne 11-1-28 Gu	Genty	Amoco 11-1 65(1) 91218 H B U Mobil, V2	Gulf 3-1-66(3)6	42 68 -	Texaco	(	- HNG	U & M. J.	. 3	4090		,
	ana 7 7		Rubert Mader	Amoco	Gulf An II-1-65(3) & M 01228 HBU	nece 07249	184989	4Mit. 10	Ì	Glodys 6	( - y eroi M.I.	1	2-12:00 A	d.	
	. t and	Gulf 6-1-02 14164	(Amoco) to	Mid 11-1-65(1)	(Midwest) MOTE DISC.   MIII.  Amoco	1900 /F	H.B.P. B-1505 Amoco Mobil W	1		6.1	76 - 12 - 12 - 12 - 12 - 12 - 12 - 12 - 1		Post Pres	erhbarbar	,,,,
	WMA. THIKEVE	U.S.MI. Puberd Modera	U.S., MI Rubert Matters	U.S.	May West	M.1.		Stote Cinta-	Reja"	F.M.R.	dford Est etal begins what with the state of	Mey 13	Washerth,	Two Ast	110
	4-25-89 etol 9-19-88	HNG Store  0.25.05 L.Ros- C.Allen endoum  HNG HNG LNG V2  Dage Ener- V2. 3 14-85	K65 1510 23 KG5	220 10   124003	Preisa	7 Aztec-St		2-1-86 2-1-86 L6-8106 256 4 1-GB	1	Yee loor th	10-1-93 7- 91 196760   59946	7-1-92 53246	⊗'	38193	jera
	Gulf 2 0	HamonOiletalk	U.S.,MI 7 10:	Soul Rubert	AAC SI	6 24	35	95000 E1 3 15 10 5 Del3.	417	Sa Roy.    00-1-52    58740   	Amoco Union	Tarvecol	13 Ch &	1 4	10071
	9-1-83 19009 TANA T U.S. Mine.	R.O.Conon 1-23-86 Neal King, etal R.F. & Rubert	1.614			i de	×			42819	Mobil   19453 H-1-85(19) 92458 HRU J. S. M.I.	8 F.H. 1	U.S., A		
	Pubert Maderals	HNG Page Ener, etal to	Rubert Modera Con Lichaton 6 6 - 1 - 9 66273	12	Amoco II-1-65 (3) 01228	Amoco 11-1-65 (3) 01228	Florida Gas Chesse Esp. A.C.F. Pet. Ys	/3 ! 4 !!!	94	Aminail So Rau	Aminoil	- Amini IPO	100 Wpolwor	Pertier.	Wit 10-1 587
- 1	Eddones etal, M.I. J.J. Jones, M.	9 - 25 - 84 5 7 - 85 R.O. Conon 12-13 84 17 M	300 m on 62273		Mobil V2 MBU	Mobil V2 HBU	36430		٠,		1   Marale Fragie: 170 4161	į.	24		-
1	J.J. Jones, M. d. Boren 6-1-88 21470 U.S. Mora. Rubert Modera	Z 9 86 Hamon Dil etal Vz				012 28 Amora					L	ואסוטכחו	I we file	Aminail	24
	GIL 4 (ILL) 6-1-RE (ILS.) Rubert Modern (S)	Veal King, etal, M.  Rybert  Modera		U.S., MI Ruber Indera, etal	U.S., MI A. E. Hartman	Mebil I	Zuk	US,MI. Bryont Wylie,e	-	U.S.   Pog	worth, etal	, M.	US M.	h, etal	457
	Yotes 12-1-88 16-6134 56 23	Page Ener Me	4 to 14 to 17	mon Oiletul, 4. HNG 1 · 29 · 86 7 · 26 · 88	HNG 5-9-88	343L 7 _U.S., MI _		Chevro 11-1-65 0122 Armoc Mobil	(3) . 28	Pogo Prod. 7 · 1 · 92 42819	7-1-5 5304	2 2-1-93 Au 54817 7	Phop Phop Phop Phop Phop Phop Phop Phop	Betsy Joyner 134897	が
	Store 3	1.50.00 1.54.00 HNE 644	662136 1 Supering 105436 29	9-1-84	112-1-97 L	18 Johnson	Jahnson	27 Pogo Pr	rod.	2	Pogo Prod	Two Rich Po	-25 gcProl Amino 11-39 7-1-99 4307 5374	Prophec 1 E-1-93	O.
	also of		is bearing	F. King, MI		us.MI	6-11-96 66273 V4-tes U.S.MI.	7-1-92 42819			7-1-94 42819 Ammoni 1-1-92 7exes Ten 59244		HNG	F000	
	Rubert Gulf 6-1-02	Modero Joly41Ct-nt-	Amoco	adera	A.E. Hortman	Texas Ten Ltd., etal (5) getman 4 art 6-1-96 64273	Texas Ten etal (S	HergEne	-	ous.	Ltd.ohol U.S., In	Moy		OFFICE NOS	Wrtt
	14164 	64273	5 · 1 · 90 LG-8905 S85 24			Lites.	ļi	6.6.451 12.1.91 6959	8	France Jerung 7-1-91 42162	Somo Pet. 4.1.33 54833	Crosy Horse	ASAMUSI ON TO 37'O ATM DAIO 26 TO 10	100 37 100 78)	20.
	31 mm p 31	·	32		weg emergy			POPU EM	PAGE				Amoco 8 · 1 · 89 L6 · 6405		9 d l
	CE Felcon Schie 10-1-99 9-3-90 56780 1-15-51 V.S. MI W. L. Barre Authorf Modern	U.S.	State Rubert Made	<del>-10</del>	12-1-97 11 US 798 US Texas T	i hits   M.I. en Ltd.,etal(5)	Control of the Contro	U.S. M.I. s Ten Ltd. etal (5	Married Special Street	Texas Ten	Union 1.84 70984 LS.M.I. Ltd. etal(5)	Enserch	The second second second		BW wide
	(X) 1 . C 10 1	Sorta Pe Ener. 1 · 1 · 89 . 35370	RE. ISol   RE. ISol  Landrethy 9.3   3.1.93   1.15	Dda 7 40 8; 40 1	50hio 4.1-94 57942	12-13 89 12-13 89	1 A	Amer Tr		So 3-1-12	190 190 190	Amer.Tri Pogo Vi 3.1.93	to	MW 5100"	CE.
	V 3	u.s.	U.S.,M 5	U 3 .MI	٠	Sorio 12:19:85 10:22:85 10:22:85		Amer. Tre Dovid Fast H B P 19209	ken 65%		2	Amoco 3-26-03 45706	w.J.B.	Hoore rumley, M	Ino WW
	Man Parto Fe	Ener:	W.E. Beird, Jr., A			Sohio 12-19-89 10-16-89				128		G.E.Conle 8 · 1 · 75 62233	1000		70 To 10 To
	Rubert Bill I Gulf	Modera		odera	THE RESERVE OF THE PARTY OF THE	Crowler etal	7e: Sohio 4-1-94 57542	U.S., M.I. as Ten, Lld, etc Amer Tro   Dovid Fash	d.	Apache Corp	Gerry Amer.	100	W Dinwidd	Too 'sut	687
	DM 3-1-68	to Fe Entr. 1 · 89 5370	TD 5800 D/A 9 - 3 - 65	15-91	8:M Self 6 - 23	98	57542	G.W.Go	US,MI	U.S. 601	Tod Erpl) Dovid	62139	Wilson Wi	U.S.	
	0.5	Sonta Fe Ener, 1 · 1 · 89 35870	F.R. Beird, J		5	ompson, etal 9	Amer Trada Dovid Fasken	10 Gett	Wa widad	G.W. Gayle 10 30.89 CSX, etal 12 5.82 [7 4.82 George 13 7 3.63 1 9 82 27 82 Elve Wylie, etal	Getty Brinso 1-12-11 Smith 1-1-11 Fortshi 1-24-11 10-1-91 6-1-91 56761		12- W.W. F. M.L. office S. R. W. Dimeridate		40
	Mande d U.S.A. Rubert M.	fins.	U.S.	Modera	Ru	.S. bert Madera	HBP 19209 U.S.,ML Tex	David Fasher U.S. M. HBP 191 as Ten Lld etal	109	10 21 m	11y - 100   Seren	Brimon S Portner Wilson 10	mith rahip		יי ע
	Sonta Fe	Ener:		HN6 : 14 · 66 · 7 · 88 · 31 · 66	Sohn 3 · 1 · · V 13 133 [	90	50h0 4 · J · 94 57542	G.E.Con 8-1-9 62239	ley 5	Getty 18:57:18		Robert 5	abin	Sema.	
	Joseph 1 18	HNG 5-19-69 5-8-89 6-14-88 Jewel Toxler tyll R Mocera et al	4-22-80 4-16 Januar 1 aylar 12 A L. Taylar 12	73 M. 7. 90		6 25	-35-	u S.M.I. as Ten Lid, etal	, [	Robert 2 - 1 645	. 96	(Emserch)	U.S.	Bell 1 29 79	73 M
1	tion 33A7 parts 5443 brist 5460	outhlood Pay-	Chevron HBP 0450818		Mates		5ohu 4:1.9 57942	, ,	_	USMI Pale	GE Conley 62233	Pogo Va Inc		1 17 65	CIM
ı	Me Cormack C	ION "	U.S. Pub		4-1-92	Maria (F Co.		u.s.		U.S.M.I. Robert Jexos 2.50bin 2.198 en 1 d. 2.4512 etal(S) U.S.	Sara Picos		W Dingiddie,	Schutten Jantane Hoff Blocker 75137	140
	35370	Ener   Exyon   1.1.89   57704   10879	So Roy and	49571 US		6 1 96	1 :		ı		Amer.Trad.	G E Con		i	ς



# NEW MEXICO OIL CONSERVATION COMMISSION WELL LOCATION AND ACREAGE DEDICATION PLAT

Form C-102 Supersedes C-1 Discrive 14-65

All distances must be from the outer boundaries of the Section YATES PETROLEUM CORPORATION PREISA AFF STATE Unit Letter Township 35E LEA Actual Footage Location of Well: 660 feet from the North Ground Level Elev. Producing Formation Dedicated Acreage: Morrou 3384.5 1. Outline the acreage dedicated to the subject well by colored pencil or hachure marks on the plat below. 2. If more than one lease is dedicated to the well, outline each and identify the ownership thereof (both as to working interest and royalty). 3. If more than one lease of different ownership is dedicated to the well, have the interests of all owners been consolidated by communitization, unitization, force-pooling. etc? If answer is "yes," type of coasolidation. Yes If answer is "no," list the owners and tract descriptions which have actually been consolidated. (Use reverse side of this form if necessary.)\_ No allowable will be assigned to the well until all interests have been consolidated (by communitization multiple) forced-pooling, or otherwise) or until a non-standard unit, eliminating such interests, has been approved by the Commission. CERTIFICATION I hereby certify that the information contained hersin is true and complete to the Cy Cowan Regulatory Agent Yates Petroleum Corporation 660 January 29, 1988 I hereby certify that the well location shown on this plat was platted from field true and correct to the best of my

18 50

MARTIN YATES, III 1912 - 1985 FRANK W. YATES 1936 - 1986



# 105 SOUTH FOURTH STREET ARTESIA, NEW MEXICO 88210 TELEPHONE (505) 748-1471

EXECUTIVE VICE PRESIDENT
RANDY G. PATTERSON
SECRETARY
DENNIS G. KINSEY
TREASURER

S. P. YATES CHAIRMAN OF THE BOARD

JOHN A. YATES

PRESIDENT

PEYTON YATES

February 15, 1988

RE: Non-Standard Location for Preisa AFF State #1 1980' FNL and 660' FWL of Section 16-T24S-R35E Lea County, New Mexico

Please sign and return one (1) copy to Yates Petroleum Corporation, 105 South Fourth Street, Artesia, New Mexico 88210, to the attention of Rusty Jernigan, and one (1) copy to the New Mexico Oil Conservation Division, P. O. Box 2088, Santa Fe, New Mexico 87501, to the attention of Mr. William LeMay, if you have no objections to the proposed non-standard location listed above. A xerox copy of a letter to Mr. William LeMay is attached to tell you of our intentions.

#### WAIVER

As an offset operator, Hondo Oil and Gas Company, has no objections to the non-standard location for the well listed above.

Signature

Title

 $\frac{2/23/88}{2}$ 



105 SOUTH FOURTH STREET ARTESIA, NEW MEXICO 89210 TELEPHONE (505) 748-1471

PRESIDENT JOHN A. YATES VICE PRESIDENT

RECEIVED

1988 FEB 9

> LAND DEFT. Midland, TX

February 8, 1988

RE: Non-Standard Location for Preisa AFF State #1 1980' FNL and 660' FWL of Section 16-T24S-R35E Lea County, New Mexico

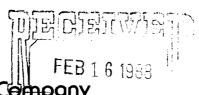
Please sign and return one (1) copy to Yates Petroleum Corporation, 105 South Fourth Street, Artesia, New Mexico 88210, to the attention of Rusty Jernigan, and one (1) copy to the New Mexico Oil Conservation Division, P. O. Box 2088, Santa Fe, New Mexico 87501, to the attention of Mr. William LeMay, if you have no objections to the proposed non-standard location listed above. A xerox copy of a letter to Mr. William LeMay is attached to tell you of our intentions.

#### WAIVER

As an offset operator, Chevron USA, Inc., has no objections to the non-standard location for the well listed above.

OIL CONSERVATION DIVIS! PANTA ST





Pogo Producing

600 United Bank Building • Post Office Box 10340 • Midfand Texas 79702-7340 • 915/682-6822

February 11, 1988

Yates Petroleum Corporation 105 South Fourth Street Artesia, New Mexico 88210

Attention: Rusty Jernigan

Re:

Non-Standard Location for

Preisa AFF State #1

1980' FNL and 660' FWL of Section 16, T-24-S, R-35-E Lea County, New Mexico

Gentlemen:

Reference is made to your letter dated February 8, 1988 pertaining to the Preisa AFF State #1 which is to be located 1980' FNL and 660' FWL of Section 16, T-24-S, R-35-E, Lea County, New Mexico. In accordance with your request, Pogo Producing Company has executed and encloses herewith your February 8, 1988 waiver letter signifying that we have no objections to your non-standard location for the subject well. As you have requested, we are also furnishing the New Mexico Oil Conservation Division with a duplicate copy of said waiver letter.

If we may of any further assistance, please contact us.

Yours very truly,

POGO PRODUCING COMPANY

Western Division Landman

JAC:bt

**Enclosure** 

New Mexico Oil Conservation Division (w/Enclosure)

> Attention: Mr. William LeMay

P. O. Box 2088

Santa Fe, New Mexico 87501



S. P. YATES
PRESIDENT

JOHN A. YATES
VICE PRESIDENT

#### 105 SOUTH FOURTH STREET ARTESIA, NEW MEXICO 88210 TELEPHONE (505) 748-1471

February 8, 1988

RE: Non-Standard Location for Preisa AFF State #1 1980' FNL and 660' FWL of Section 16-T24S-R35E Lea County, New Mexico

Please sign and return one (1) copy to Yates Petroleum Corporation, 105 South Fourth Street, Artesia, New Mexico 88210, to the attention of Rusty Jernigan, and one (1) copy to the New Mexico Oil Conservation Division, P. O. Box 2088, Santa Fe, New Mexico 87501, to the attention of Mr. William LeMay, if you have no objections to the proposed non-standard location listed above. A xerox copy of a letter to Mr. William LeMay is attached to tell you of our intentions.

#### WAIVER

As an offset operator, Pogo Producing Company, has no objections to the non-standard location for the well listed above.

Date

Signature A. T. Carleton

Vice President
Title
February 10, 1988



S. P. YATES
PRESIDENT

JOHN A. YATES
VICE PRESIDENT

105 SOUTH FOURTH STREET ARTESIA, NEW MEXICO 88210 TELEPHONE, (505) 748-1471

FEB 1 6 1989

February 8, 1988

RE: Non-Standard Location for Preisa AFF State #1 1980' FNL and 660' FWL of Section 16-T24S-R35E Lea County, New Mexico

Please sign and return one (1) copy to Yates Petroleum Corporation, 105 South Fourth Street, Artesia, New Mexico 88210, to the attention of Rusty Jernigan, and one (1) copy to the New Mexico Oil Conservation Division, P. O. Box 2088, Santa Fe, New Mexico 87501, to the attention of Mr. William LeMay, if you have no objections to the proposed non-standard location listed above. A xerox copy of a letter to Mr. William LeMay is attached to tell you of our intentions.

#### WAIVER

As an offset operator, Enron Oil and Gas Company, has no objections to the non-standard location for the well listed above.

Signature

B. H. MORRISON, Agent and Attorney-in-Fact

Title

2-10-88



105 SOUTH FOURTH STREET ARTESIA, NEW MEXICO 88210 TELEPHONE (505) 748-1471 S. P. YATES
PRESIDENT

JOHN A. YATES
VICE PRESIDENT

RECEIVED

FEB 9 1988

LAND DEFT.
Midland, YX

February 8, 1988



RE: Non-Standard Location for Preisa AFF State #1 1980' FNL and 660' FWL of Section 16-T24S-R35E Lea County, New Mexico

Please sign and return one (1) copy to Yates Petroleum Corporation, 105 South Fourth Street, Artesia, New Mexico 88210, to the attention of Rusty Jernigan, and one (1) copy to the New Mexico Oil Conservation Division, P. O. Box 2088, Santa Fe, New Mexico 87501, to the attention of Mr. William LeMay, if you have no objections to the proposed non-standard location listed above. A xerox copy of a letter to Mr. William LeMay is attached to tell you of our intentions.

#### WAIVER

As an offset operator, Chevron USA, Inc., has no objections to the non-standard location for the well listed above.

Signature

Signature

Title

ate

MARTIN YATES, III 1912 - 1985 FRANK W. YATES 1936 - 1986



### 105 South Fourth Street ARTESIA, NEW MEXICO 88210

TELEPHONE (505) 748-1471

CHAIRMAN OF THE BOARD

JOHN A. YATES

PRESIDENT

PEYTON YATES

EXECUTIVE VICE PRESIDENT

RANDY G. PATTERSON

S. P. YATES

SECRETARY
DENNIS G. KINSEY
TREASURER

February 15, 1988

(201 No. 9320

RE: Non-Standard Location for

Preisa AFF State #1 1980' FNL and 660' FWL of Section 16-T24S-R35E Lea County, New Mexico

Please sign and return one (1) copy to Yates Petroleum Corporation, 105 South Fourth Street, Artesia, New Mexico 88210, to the attention of Rusty Jernigan, and one (1) copy to the New Mexico Oil Conservation Division, P. O. Box 2088, Santa Fe, New Mexico 87501, to the attention of Mr. William LeMay, if you have no objections to the proposed non-standard location listed above. A xerox copy of a letter to Mr. William LeMay is attached to tell you of our intentions.

#### WAIVER

As an offset operator, Page Petroleum, has no objections to the non-standard location for the well listed above.

Signature	!		· · · · · · · · · · · · · · · · · · ·	
Title				
Date		<del></del>		



#### P 728 603 597

#### RECEIPT FOR CERTIFIED MAIL

NO INSURANCE COVERAGE PROVIDED NOT FOR INTERNATIONAL MAIL (See Reverse)

	(See Heverse)						
	Sent to Page Energy						
	Street and No. P. O. Box 734						
	P.O., State and ZIP Code Eldorado, TX 76936						
ĺ	Postage	S					
,	Certified Fee						
	Special Delivery Fee						
	Restricted Delivery Fee						
	Return Receipt showing to whom and Date Delivered						
	Return Receipt showing to whom, Date, and Address of Delivery						
	TOTAL Postage and Fees	S					
	Postmark or Date						
	February 16, 1988 Preisa AFF #1 - NSI						

These guys bought out Hamon Operating Company in the Orea of our well.



## GRANT OIL TOOL COMPANY

Odessa, Tex. (915) 332-0847

Sonora, Tex. (915) 387-2031 Hobbs, N.M. (505) 392-6555

2-16-88

Mile-

Page Energy has bought Out Hamon Operating in the area à our Preisa location.

Mile -

Aluft on the Preisa AFF.

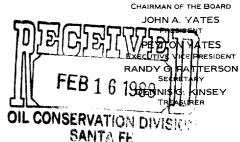
Any questions, give me
a call.

Rusty

MARTIN YATES, III 1912 - 1985 FRANK W. YATES 1936 - 1986



105 SOUTH FOURTH STREET
ARTESIA, NEW MEXICO 88210
TELEPHONE (505) 748-1471



S. P. YATES

February 15, 1988

RE: Non-Standard Location for Preisa AFF State #1 1980' FNL and 660' FWL of Section 16-T24S-R35E Lea County, New Mexico

Please sign and return one (1) copy to Yates Petroleum Corporation, 105 South Fourth Street, Artesia, New Mexico 88210, to the attention of Rusty Jernigan, and one (1) copy to the New Mexico Oil Conservation Division, P. O. Box 2088, Santa Fe, New Mexico 87501, to the attention of Mr. William LeMay, if you have no objections to the proposed non-standard location listed above. A xerox copy of a letter to Mr. William LeMay is attached to tell you of our intentions.

#### WAIVER

As an offset operator, Hondo Oil and Gas Company, has no objections to the non-standard location for the well listed above.

Signature		 	
Title		 · <del></del>	
Date	· · · · · · · · · · · · · · · · · · ·	 	

Care No. 9320

## P 728 603 594

RECEIPT FOR CERTIFIED MAIL

NO INSURANCE COVERAGE PROVIDED

NOT FOR INTERNATIONAL MAIL

(See Reverse)

	(See Heverse)	*						
	Sent to Hondo Oil and Gas Company Street and No. P. O. Box 2208							
	P.O., State and ZIP Code Roswell, NM 88201							
	Mestaggack McMinn	S						
	Certified Fee							
	Special Delivery Fee							
	Restricted Delivery Fee							
	Return Receipt showing to whom and Date Delivered							
	Return Receipt showing to whom, Date, and Address of Delivery							
, , , , , , , , , , , , , , , , , , ,	TOTAL Postage and Fees	S						
	Postmark or Date							
•	February 15, 1988							
•	Preisa AFF #1 - NSL							
•								

PS Form 3800, June 1985



U 7 <del>2</del> 8 E 0 3 56.4

YATES BUILDING - 105 SOUTH FOURTH STREET ARTESIA, NEW MEXICO 88210

FOR DO BOY 3711 Florida Exploration Suite 900

Mondon, A Suite 900

Midland, TX 79701

Midland, TX 79701

Jake Radov Swich All Sunday of The State of

2ND Notice

Return

Detached from PS Form 3849-A. Oct. 1985

110011 Claim Check No.

□ Hold



YATES BUILDING - 105 SOUTH FOURTH STREET ARTESIA, NEW MEXICO 88210

# CERTIFIED

728 603 581·

ס

Date 2-/0 IST Notice

2ND Notice
1 - 25
Return

Detached from PS Form 3849-A, Oct. 1985

726002

☐ Hold

Lynwcod A. Payne P. O. Box 434
Jal, NM 88252



ARTESIA, NEW MEXICO 88210

Vaughn Building Midland, TX 79701 Chessie Exploration Suite 900



Claim Check No:

☐ Hold

Date

2ND Notice

Return

Detacted from PS Form 3845 - A. Oct. 1935



ARTESIA, NEW MEXICO 88210

# CERTIFIED

ACF Petroleum Suite 900 Vaughn Building Midland, TX 79701

The state of the s

Claim Check No.

970219 Hold

Date

2ND Notice

Return

1ST Notice

Detached from PS Form 3849-A. Oct. 1985 So: Mike Stogner 2-9-88 Inom: Rusty J.


Mile,
Enclosed is a new
Address list showing the
Other 2 people I have
notified, copies of their
waver and certification on
the Preisa AFF State #1.
Bope this will living us
up to date.

any questions, que me

Kusty

MINATES ...

OFFSET OPERATORS FOR PREISA AFF STATE #1 Section 16-T24S-R35E Lea County, New Mexico



Case 9320

Florida Exploration Suite 900 Vaughn Building Midland, TX 79701

Chessie Exploration Suite 900 Vaughn Building Midland, TX 79701

Amoco Production Company Box 3092 Houston, TX 77253 Attention: Mr. Chris Raper

Chevron USA, Inc.
Box 1150
15 Smith Road
Midland, TX 79702
Attention: Mr. Steve Burke

Texaco, Inc.
Box 3109
Midland, TX 79702
Attention: S. L. Chandler

Lynwood A. Payne P. O. Box 434 Jal, NM 88252 ACF Petroleum Suite 900 Vaughn Building Midland, TX 79701

Enron Oil and Gas Company Box 2267 Midland, TX 79702 Attention: Craig Duke

Arco Oil and Gas Company
Box 1610
Midland, TX 79702
Attention: Mr. Mike Sullivan

Pogo Producing Company Box 10340 Midland, TX 79702 Attention: Mr. A. T. Carleton

Mobil Exploration & Producing U.S. Box 633
Midland, TX 79702
Attention: J. B. Huckabay

Hamon Operating Company 1st Republic Bank Center 325 N. St. Paul 3900 Tower 2 Dallas, TX 75201-3902 Attention: Mr. Larry Smith



S. P. VATES
PRESIDENT

JOHN A. YATES
VICE PRESIDENT

#### 105 SOUTH FOURTH STREET ARTESIA, NEW MEXICO 88210 TELEPHONE (505) 748-1471

February 8, 1988

RE: Non-Standard Location for Preisa AFF State #1 1980' FNL and 660' FWL of Section 16-T24S-R35E Lea County, New Mexico

Please sign and return one (1) copy to Yates Petroleum Corporation, 105 South Fourth Street, Artesia, New Mexico 88210, to the attention of Rusty Jernigan, and one (1) copy to the New Mexico Oil Conservation Division, P. O. Box 2088, Santa Fe, New Mexico 87501, to the attention of Mr. William LeMay, if you have no objections to the proposed non-standard location listed above. A xerox copy of a letter to Mr. William LeMay is attached to tell you of our intentions.

#### WAIVER

As an offset operator, Hamon Operating Company, has no objections to the non-standard location for the well listed above.

Signature		····	
Title			
Date	<del></del>		



S. P. YATES
PRESIDENT

JOHN A. YATES
VICE PRESIDENT

# 105 SOUTH FOURTH STREET ARTESIA, NEW MEXICO 88210 TELEPHONE (505) 748-1471

February 8, 1988

RE: Non-Standard Location for Preisa AFF State #1 1980' FNL and 660' FWL of Section 16-T24S-R35E Lea County, New Mexico

Please sign and return one (1) copy to Yates Petroleum Corporation, 105 South Fourth Street, Artesia, New Mexico 88210, to the attention of Rusty Jernigan, and one (1) copy to the New Mexico Oil Conservation Division, P. O. Box 2088, Santa Fe, New Mexico 87501, to the attention of Mr. William LeMay, if you have no objections to the proposed non-standard location listed above. A xerox copy of a letter to Mr. William LeMay is attached to tell you of our intentions.

#### WAIVER

As an offset operator, Lynwood A. Payne, has no objections to the non-standard location for the well listed above.

Signature	<del></del> .	 	
Title		 	
Date		 	

#### P 728 603 581

RECEIPT FOR CERTIFIED MAIL

NO INSURANCE COVERAGE PROVIDED

NOT FOR INTERNATIONAL MAIL

(See Reverse)

	(See neverse)						
	Sent to Lynwood A. Payne						
	Street and No. P. O. Box 434						
	P.O., State and ZIP Code Ja1, NM 88252						
	Postage	S					
	Certified Fee						
	Special Delivery Fee						
	Restricted Delivery Fee						
ıo ·	Return Receipt showing to whom and Date Delivered						
e 198	Return Receipt showing to whom, Date, and Address of Delivery						
PS Form 3800, June 1985	TOTAL Postage and Fees	S					
3800	Postmark or Date						
Ę	February 9, 1988						
PS F	Preisa AAF #1 - NSL						

#### P 728 603 580

#### RECEIPT FOR CERTIFIED MAIL

NO INSURANCE COVERAGE PROVIDED NOT FOR INTERNATIONAL MAIL

(See Reverse)

Hamon Operating Company
Ist Republic Bank Center

Sobiating Not. Paul

3900 Tower 2
P.O. State and ZIP Code
Dallas, TX 75201-3902

Mastage Larry Smith

S

Certified Fee

Special Delivery Fee

Restricted Delivery Fee

Return Receipt showing to whom and Date Delivery
TOTAL Postage and Fees

S

Postmark or Date
February 9, 1988
Preisa AAF #1 - NSL

Form 3800, June 1985

Called in by Chad Mickerson 2/8/88 From

FLORENE DAVIDSON OC Staff Specialist march 2, 1988 yates Petroleum Corporation Unorthodox Well Location 1980/N + 660/W 16-245-35E Cinta Roja - Morrow Has Pool all of Section 16 dedicated Lea County

Oil Conservation Division Santa Fe, New Mexico 87504-2088 827-5802

- Eopy of Special Roles
- Rould all hand food Branchine
- Chel size of providing unit
- Pull all folia in Suture 16.

•

#### (CINTA ROJA-MORROW GAS POOL - Cont'd.)

(6) That the special rules and regulations should provide for limited well locations in order to assure orderly development of the pool and protect correlative rights.

IT IS THEREFORE ORDERED:

- (1) That the vertical limits of the Cinta Roja-Morrow Gas Pool shall be the Morrow zone of the Pennsylvanian formation and the horizontal limits of said pool shall be extended to include the N/2 and SE/4 of Sec. 9, Township 24 South, Range 35 East, NMPM, Lea County, New Mexico.
- (2) That Special Rules and Regulations for the Cinta Roja-Morrow Gas Pool are hereby promulgated as follows:

## SPECIAL RULES AND REGULATIONS FOR THE CINTA ROJA-MORROW GAS POOL

- RULE 1. Each well completed or recompleted in the Cinta Roja-Morrow Gas Pool or in the Morrow formation within one mile thereof, and not nearer to or within the limits of another designated Morrow gas pool, shall be spaced, drilled, operated, and produced in accordance with the Special Rules and Regulations hereinafter set forth.
- RULE 2. Each well shall be located on a standard unit containing 640 acres, more or less, consisting of a governmental
- RULE 3. The Secretary-Director of the Commission may grant an exception to the requirements of Rule 2 without notice and hearing when an application has been filed for a non-standard unit and the unorthodox size or shape of the unit is necessitated by a variation in the legal subdivision of the United States Public Lands Survey, or the following facts exist and the following provisions are complied with:
- (a) The non-standard unit consists of quarter quarter sections or lots that are contiguous by a common bordering side.

(b) The non-standard unit lies wholly within a governmental

section and contains less acreage than a standard unit.

(c) The applicant presents written consent in the form of waivers from all offset operators and from all operators owning interests in the section in which the non-standard unit is situated and which acreage is not included in said non-standard unit.

(d) In lieu of paragraph (c) of this rule, the applicant may furnish proof of the fact that all of the aforesaid operators were notified by registered or certified mail of his intent to form such non-standard unit. The Secretary-Director may approve the application if no such operator has entered an objection to the formation of such non-standard unit within 30 days after the Secretary-Director has received the application.

RULE 4. Each well shall be legated to the outer boundary of the section and no pearer than 330 feet to any governmental quarter-quarter section line.

RULE 5. The Secretary-Director may grant an exception to the requirements of Rule 4 without notice and bearing when any

RULE 5. The Secretary-Director may grant an exception to the requirements of Rule 4 without notice and hearing when an application has been filed for an unorthodox location necessitated by topographical conditions or the recompletion of a well previously drilled to another horizon. All operators offsetting the proposed location shall be notified of the application by registered or certified mail, and the application shall state that such notice has been furnished. The Secretary-Director may approve the application upon receipt of written waivers from all operators offsetting the proposed location or if no objection to the unorthodox location has been entered within 20 days after the Secretary-Director has received the application. the Secretary-Director has received the application.

IT IS FURTHER ORDERED:

(1) That the locations of all wells presently drilling to or completed in the Cinta Roja-Morrow Gas Pool or in the Morrow formation within one mile thereof are hereby approved; that the operator of any well having an unorthodox location shall notify

- the Hobbs District Office of the Commission in writing of the name and location of the well on or before January 1, 1967.
  - (2) That the operator of each well presently drilling to or completed in the Cinta Roja-Morrow Gas Pool or in the Morrow formation within one mile thereof shall receive a 320-acre allowable until a Form C-102 dedicating 640 acres to the well has been filed with the Commission.
  - (3) That jurisdiction of this cause is retained for the entry of such further orders as the Commission may deem necessary.

DONE at Santa Fe, new Mexico, on the day and year hereinabove designated.

#### EAST PUERTO CHIQUITO MANCOS POOL WEST PUERTO CHIQUITO MANCOS POOL Rio Arriba County, New Mexico

Order No. R-2565-B, Abolishes Puerto Chiquito-Mancos Pool, Creates East Puerto Chiquito-Mancos Pool and West Puerto Chiquito-Mancos Pool and Adopts Temporary Operating Rules for the West Puerto Chiquito-Mancos Pool, Rio Arriba County, New Mexico, November 28, 1966, as Amended by Order No. R-2565-C, January 6, 1970, Order No. R-6469, September 10, 1980, Order No. R-6469-A, January 29, 1981, Order No. R-6469-B, February 1, 1986, and Order Nos. R-6469-C and R-3401-A, September 1, 1986.

Order No. R-2565-C, January 6, 1970, makes permanent the rules adopted in Order No. R-2565-B, as amended.

See separate Order No. R-3994, August 1, 1970, contracting the horizontal limits of the East Puerto Chiquito-Mancos Pool and extending the horizontal limits of the West Puerto Chiquito-Mancos Pool.

See separate Order No. R-6469-D, effective June 8, 1987, approving an allowable and gas-oil ratio limit for the West Puerto Chiquito-Mancos Oil Pool.

Application of Benson-Montin-Greer Drilling Corporation for Division of an Oil Pool into Two Pools and for Special Rules for Each, Rio Arriba County, New Mexico.

> **CASE NO. 3455** Order No. R-2565-B

ORDER OF THE COMMISSION
BY THE COMMISSION: This cause came on for hearing at 9 a.m. on November 16, 1966, at Santa Fe, New Mexico, before the Oil Conservation Commission of New Mexico, hereinafter referred to as the "Commission".

NOW, on this 28th day of November, 1966, the Commission, a quorum being present, having considered the testimony presented and the exhibits received at said hearing, and being fully advised in the premises,

#### (CINTA ROJA-MORROW GAS POOL - Cont'd.)

(6) That the special rules and regulations should provide for limited well locations in order to assure orderly development of the pool and protect correlative rights.

- IT IS THEREFORE ORDERED:
  (1) That the vertical limits of the Cinta Roja-Morrow Gas Pool shall be the Morrow zone of the Pennsylvanian formation and the horizontal limits of said pool shall be extended to include the N/2 and SE/4 of Sec. 9, Township 24 South, Range 35 East, NMPM, Lea County, New Mexico.
- (2) That Special Rules and Regulations for the Cinta Roja-Morrow Gas Pool are hereby promulgated as follows:

## SPECIAL RULES AND REGULATIONS FOR THE CINTA ROJA-MORROW GAS POOL

- RULE 1. Each well completed or recompleted in the Cinta Roja-Morrow Gas Pool or in the Morrow formation within one mile thereof, and not nearer to or within the limits of another designated Morrow gas pool, shall be spaced, drilled, operated, and produced in accordance with the Special Rules and Regulations hereinafter set forth.
- RULE 2. Each well shall be located on a standard unit containing 640 acres, more or less, consisting of a governmental
- RULE 3. The Secretary-Director of the Commission may grant an exception to the requirements of Rule 2 without notice and hearing when an application has been filed for a nonstandard unit and the unorthodox size or shape of the unit is necessitated by a variation in the legal subdivision of the United States Public Lands Survey, or the following facts exist and the following provisions are complied with:
- (a) The non-standard unit consists of quarter quarter sections or lots that are contiguous by a common bordering side.

  (b) The non-standard unit lies wholly within a governmental

section and contains less acreage than a standard unit.

(c) The applicant presents written consent in the form of waivers from all offset operators and from all operators owning interests in the section in which the non-standard unit is situated and which acreage is not included in said non-standard

(d) In lieu of paragraph (c) of this rule, the applicant may furnish proof of the fact that all of the aforesaid operators were notified by registered or certified mail of his intent to form such non-standard unit. The Secretary-Director may approve the application if no such operator has entered an objection to the formation of such non-standard unit within 30 days after the Secretary-Director has received the application.

RULE 4. Each well shall be located in mearer than 1650 feet to the outer boundary of the section and no nearer than 330 feet to any governmental quarter-quarter section line.

RULE 5. The Secretary-Director may grant an exception to

the requirements of Rule 4 without notice and hearing when an application has been filed for an unorthodox location necessitated by topographical conditions or the recompletion of a well previously drilled to another horizon. All operators offsetting the proposed location shall be notified of the application by proposed location shall be notified of the application by registered or certified mail, and the application shall state that such notice has been furnished. The Secretary-Director may approve the application upon receipt of written waivers from all operators offsetting the proposed location or if no objection to the unorthodox location has been entered within 20 days after the Secretary-Director has received the application.

IT IS FURTHER ORDERED:

(1) That the locations of all wells presently drilling to or completed in the Cinta Roja-Morrow Gas Pool or in the Morrow formation within one mile thereof are hereby approved; that the operator of any well having an unorthodox location shall notify

- the Hobbs District Office of the Commission in writing of the name and location of the well on or before January 1, 1967.
- (2) That the operator of each well presently drilling to or completed in the Cinta Roja-Morrow Gas Pool or in the Morrow formation within one mile thereof shall receive a 320-acre allowable until a Form C-102 dedicating 640 acres to the well has been filed with the Commission.
- (3) That jurisdiction of this cause is retained for the entry of such further orders as the Commission may deem necessary.

DONE at Santa Fe, new Mexico, on the day and year hereinabove designated.

#### EAST PUERTO CHIQUITO MANCOS POOL WEST PUERTO CHIQUITO MANCOS POOL Rio Arriba County, New Mexico

Order No. R-2565-B, Abolishes Puerto Chiquito-Mancos Pool, Creates East Puerto Chiquito-Mancos Pool and West Puerto Chiquito-Mancos Pool and Adopts Temporary Operating Rules for the West Puerto Chiquito-Mancos Pool, Rio Arriba County, New Mexico, November 28, 1966, as Amended by Order No. R-2565-C, January 6, 1970, Order No. R-6469, September 10, 1980, Order No. R-6469-A, January 29, 1981, Order No. R-6469-B, February 1, 1986, and Order Nos. R-6469-C and R-3401-A, September 1, 1986.

Order No. R-2565-C, January 6, 1970, makes permanent the rules adopted in Order No. R-2565-B, as amended.

See separate Order No. R-3994, August 1, 1970, contracting the horizontal limits of the East Puerto Chiquito-Mancos Pool and extending the horizontal limits of the West Puerto Chiquito-Mancos Pool.

See separate Order No. R-6469-D, effective June 8, 1987, approving an allowable and gas-oil ratio limit for the West Puerto Chiquito-Mancos Oil Pool.

Application of Benson-Montin-Greer Drilling Corporation for Division of an Oil Pool into Two Pools and for Special Rules for Each, Rio Arriba County, New Mexico.

**CASE NO. 3455** Order No. R-2565-B

ORDER OF THE COMMISSION
BY THE COMMISSION: This cause came on for hearing at 9 a.m. on November 16, 1966, at Santa Fe, New Mexico, before the Oil Conservation Commission of New Mexico, hereinafter

referred to as the "Commission".

NOW, on this 28th day of November, 1966, the Commission, a quorum being present, having considered the testimony presented and the exhibits received at said hearing, and being fully advised in the premises,

## Dickerson, Fisk & Vandiver

ATTORNEYS AT LAW

SEVENTH & MAHONE / SUITE E ARTESIA, NEW MEXICO 88210 (505) 746-9841

CHAD DICKERSON JOHN FISK OAVID R. VANDIVER REBLECA REESE DICKERSON

March 1, 1988

Energy and Minerals Department Oil Conservation Division P. O. Box 2088 Santa Fe, New Mexico 87501

Re: Case No. 9320

Examiner Hearing of March 2, 1988 Preisa "AFF" State No. 1 Well

Township 24 South, Range 33 East, NMPM

Section 16: All Lea County, New Mexico

#### Gentlemen:

Please dismiss the Application of Yates Petroleum Corporation for an Unorthodox Well Location and an Exception to the Special Rules and Regulations of the Cinta Roja Pool, Lea County, New Mexico, covering the above referenced lands, which has been set for the Examiner Hearing of March 2, 1988.

Thank you.

Sincerely yours,

DICKERSON, FISK & VANDIVER

1 Duhwon

Chad Dickerson

CD:pvw

cc: Ms. Kathy Colbert

#### STATE OF NEW MEXICO



### ENERGY AND MINERALS DEPARTMENT

OIL CONSERVATION DIVISION

GARREY CARRUTHERS

March 8, 1988

POST OFFICE BOX 2088 STATE LAND OFFICE BUILDING SANTA FE, NEW MEXICO 87501

OVERNOH	Haron	J, 130	,,,	SANTA FE, NEW MEXICO (505) 827-58()0
Mr. Chad Dickerson Dickerson, Fisk & Vandiv Attorneys at Law	ACT		CASE NO. 9320 ORDER NO. R-8610	
Seventh & Mahone, Suite Artesia, New Mexico 882	E 210	I	Applicant:	
		<u> 7</u>	Mates Petroleum Corp	oration
Dear Sir:				
Enclosed herewith are to Division order recently	wo copie	es of d in t	the above-reference	d
Sincerely,				
FLORENE DAVIDSON OC Staff Specialist	San			-
Copy of order also sent	to:			
Hobbs OCD x Artesia OCD x Aztec OCD				
Other				