CASE NO. 9212

EXHIBIT I

CASE 9212: In the matter of the hearing called by the Oil Conservation Division called on its own motion for an order creating and extending certain pools in Chaves and Lea Counties, New Mexico:

(a) CREATE a new pool in Chaves County, New Mexico, classified as a gas pool for Abo production and designated as the Oasis-Abo Gas Pool. The discovery well is the Tom Brown, Inc. Middlebrook "3" Well No. 1 located in Unit K of Section 3 , Township 10 South, Range 30 East, NHM. Said pool would comprise:

TOWNSHIP 10 SOUTH, RANKE 30 EAST, NAIM Section 3: SW/4

(b) EXIEND the North Hume-Wolfcamp Pool in Lea County, New Mexico, to include therein:

TOWNSHIP 15, SOUTH, RANGE 33 FAST, HIPM Section 36: SW/4

(c) EXTEND the Pitchfork Ranch-Atoka Gas Pool in Lea County, New Mexico, to include therein:

TOWNSHIP 25, SOUTH, RANGE 34 EAST, NIMEM Section 3: NE/4

(d) EMTEAD the Pitchfork Ranch-Morrow Gas Pool in Lea County, New Mexico, to include therein:

TOWNSHIP 24, SOUTH, PANGE 34 EAST, NMIM Section 27: W/2

Section 28: N/2

TOWNSHIP 25, SOUTH, RANGE 34 EAST, HAITH

Section 4: S/2 Section 9: N/2

(e) EXTEND the Reeves-Delaware Pool in Lea County, New Mexico, to include therein:

TOWNSHIP 18, SOUTH, NAMES 35 EAST, NAMEM Section 11: 5E/4
Section 14: NE/4

(f) EXTEND the San Simon-Yates Pool in Lea Coutny, New Mexico, to include therein:

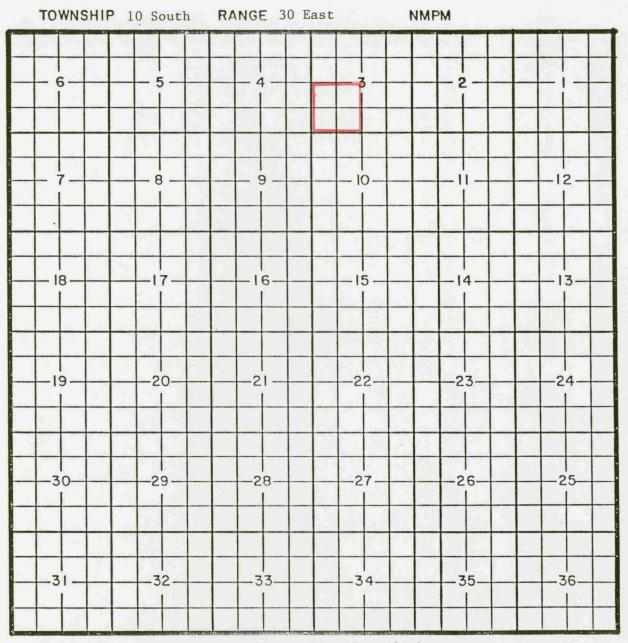
TABLET 22, SOUTH, RANGE 35 EAST, NATM Section 4: NE/4

(g) EXTEND the Shipp-Strawn Pool in Lea County, New Mexico, to include therein:

TOWNSHIP 16, SOUTH, RANGE 37 EAST , LATTM Section 33: SE/4


(h) EXTEND the North Young-Bone Spring Pool in Lea County, New Mexico, to include therein:

TUNISHIP 18, SOUTH, RANGE 32 EAST, WHIM Section 11: NE/4



Tom Brown, Inc. Middlebrook "3" #1-K, in Section 3, Township 10 South, Range 30 East, completed March 7, 1987, in the Abo formation. The top of the perforations is at 7,430 feet.


Proposed	pool	boundary	outlined	in	red.	Section	3:	SW/4



V-F Petroleum Chevron State #1-M in Section 36, Township 15 South, Range 33
East, completed July 28, 1987, in the Wolfcamp formation. The top of the
perforations is at 10,222 feet.

Pool Boundary outlined in red.

Proposed pool extension outlined in green. Section 36: SW/4



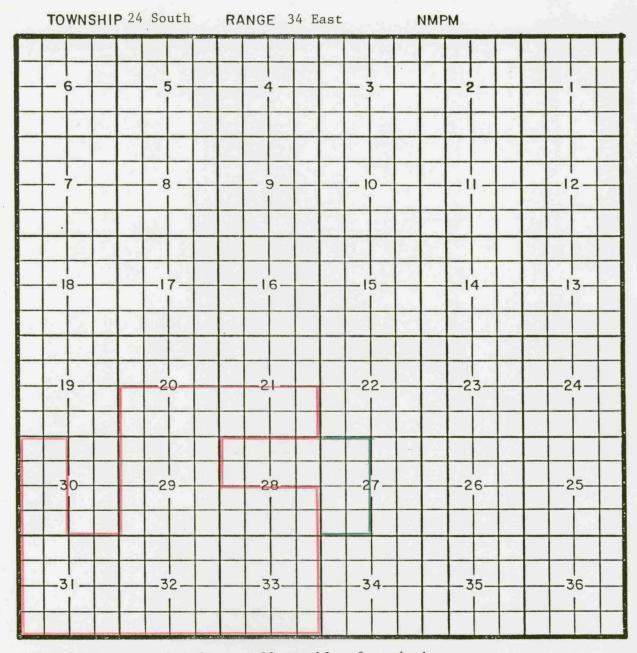
Enron Oil & Gas Company Page 3 Com #2-C in Section 3, Township 25 South,

Range 34 East, completed July 16, 1987, in the Atoka formation. The top

of the perforations is at 14,006 feet.

Pool boundary outlined in red.

Proposed pool extension outlined in green. Section 3: NE/4



BTA Oil Producers Madera 8706 JV-P #1-E in Section 27, Township 24 South,

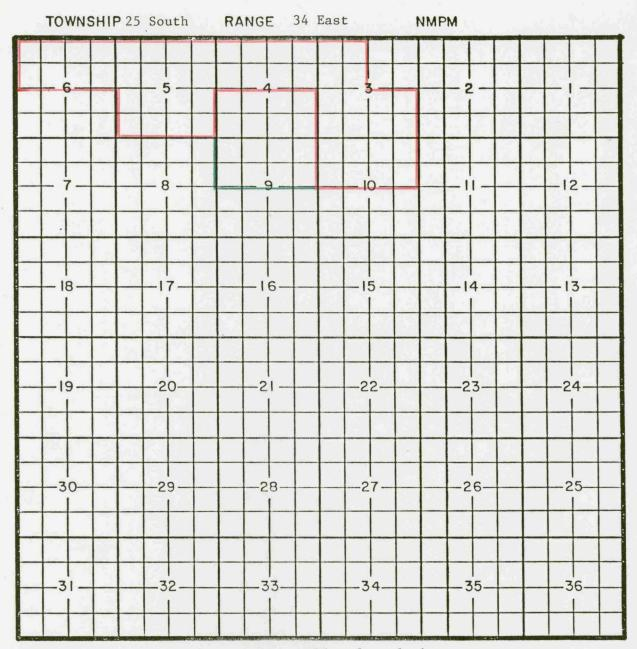
Range 34 East, completed July 28, 1987, in the Morrow formation. The top

of the perforations is at 14,934 feet.

Pool boundary outlined in red.

Proposed pool extension outlined in green. Section 27: W/2

Section 28: N/2



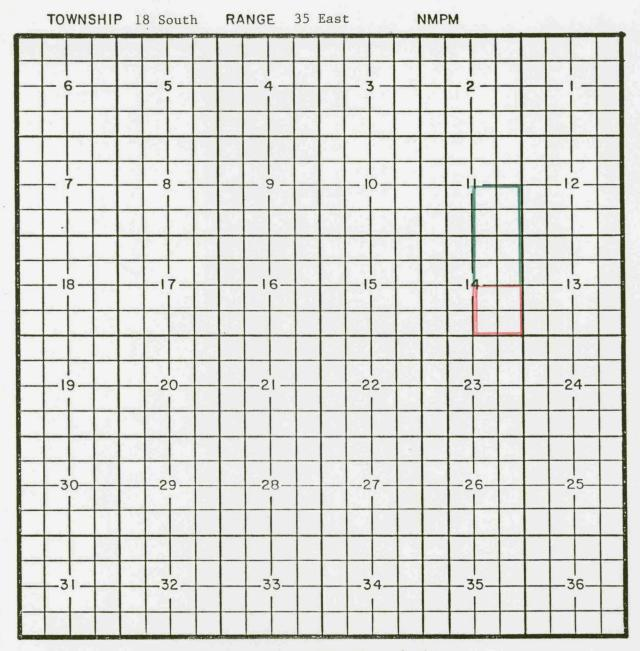
BTA Oil Producers Pitchfork 8703 JV-P #1-B in Section 9, Township 25 South,

Range 34 East, completed July 5, 1987, in the Morrow formation. The top of
the perforations is at 14,826 feet.

Pool boundary outlined in	red.
---------------------------	------

Proposed pool extension outlined in green. Section 4: S/2

Section 9: N/2



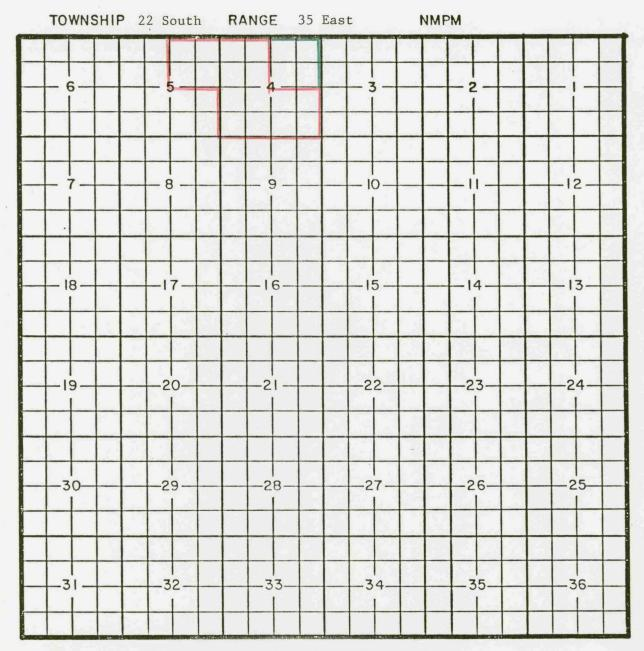
Yates Petroleum Corporation Shooting Star AEA State #1-J in Section 11,

Township 18 South, Range 35 East, completed March 21, 1987 in the Delaware formation. The top of the perforations is at 5,746 feet.

Pool boundary outlined	in	red.
------------------------	----	------

Proposed pool extension outlined in green. Section 11: SE/4

Section 14: NE/4




Tempo Energy Inc. San Simon State #6-H in Section 4, Township 22 South,

Range 35 East, completed July 10, 1987, in the Yates formation. The top of
the perforations is at 3,892 feet.

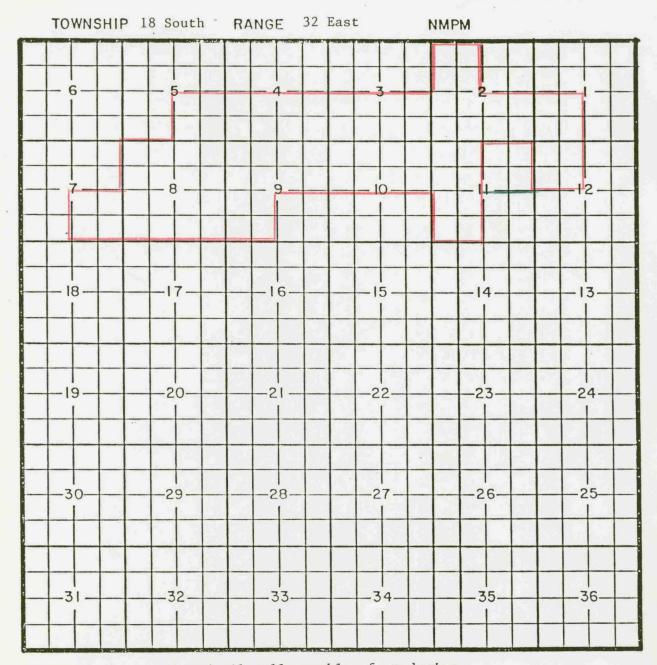
Pool boundary outlined in red.

Proposed pool extension outlined in green. Section 4: NE/4



Amerind Oil Company Hager #1-P in Section 33, Township 16 South, Range 37 East, completed June 23, 1987, in the Strawn formation. The top of the perforations is at 11,197 feet.

roposed pool extension outlined in green. Section 33: SE/4	Transfer received in green, beeting 33, bij 4	rroposed pool	extension o	outlined in	green.	Section 33:	SE/4
					- 810011	Bección 55.	51/1



Union Texas Petroleum Corporation Short Fuse Federal #1-H in Section 11,

Township 18 South, Range 32 East, completed June 28, 1987, in the Bone

Spring formation. The top of the perforations is at 8,478 feet.

Pool boundary outlined in re	ed.
------------------------------	-----

Proposed pool extension outlined in green. Section 11: NE/4

## **Insert**

## Color Page/Photo

Here