

#361

AY 0 5 2003

CIL CONSERVATION BIVISION



Williams Production Company, LLC One Williams Center P.O. Box 3102 Tulsa, Oklahoma 74101 918/573-6169

April 30, 2003

Assistant District Manager, Minerals Bureau of Land Management Farmington Resource Area 1235 LaPlata Highway Farmington, New Mexico 87401 Commissioner of Public Lands State of New Mexico P. O. Box 1148 Santa Fe, New Mexico 87504-1148

Oil Conservation Commission State of New Mexico 1220 South St. Francis Drive Santa Fe, New Mexico 87505-4000

Re: Cox Canyon Unit I, Sec.No.946 San Juan County, New Mexico 2003 Plan of Development

Gentlemen:

By letters dated March 26 and August 29, 2002, Williams Production Company, as Cox Canyon Unit Operator, filed the 2002 Plan of Development for the referenced Unit. Following is a summary of operations proposed under the 2002 Plans of Development:

Well Name	Formation	Operation Status
New Mexico 32-11 Com #1B	Mesaverde	Carry over to 2003 POD
(Mesaverde/Dakota Dual)	Dakota	Carry over to 2003 POD
Cox Canyon Unit #1C	Mesaverde	Carry over to 2003 POD
Cox Canyon Unit #4B	Mesaverde	Carry over to 2003 POD
Cox Canyon Unit #4C	Mesaverde	Carry over to 2003 POD
Cox Canyon Unit #5B	Mesaverde	Carry over to 2003 POD
(Mesaverde/Dakota Dual)	Dakota	Carry over to 2003 POD
Cox Canyon Unit #5C	Mesaverde	Carry over to 2003 POD
Cox Canyon Unit #6B	Mesaverde	Carry over to 2003 POD
Cox Canyon Unit #6C	Mesaverde	Carry over to 2003 POD
Cox Canyon Unit #7B	Mesaverde	Carry over to 2003 POD
Cox Canyon Unit #7C	Mesaverde	Carry over to 2003 POD
Cox Canyon Unit #8B	Mesaverde	Carry over to 2003 POD
(Mesaverde/Dakota Dual)	Dakota	Carry over to 2003 POD
Cox Canyon Unit #8C	Mesaverde	Carry over to 2003 POD
Cox Canyon Unit Com #9B	Mesaverde	Carry over to 2003 POD

Well Name	Formation	Operation Status
Cox Canyon Unit Com #9C	Mesaverde	Carry over to 2003 POD

The Participating Areas which have been established in the Cox Canyon Unit are as follows:

<u>Formation</u>	Revision	<u>Effective</u>
Pictured Cliffs	Fifth	October 2, 1977
Mesaverde	Initial	July 23, 1953

Attached are maps of each of the producing formations within the Cox Canyon Unit showing the boundaries of the Participating Areas as applicable. There were no wells commingled, recompleted or abandoned within the Cox Canyon Unit during 2002.

Pursuant to Section 10 the Cox Canyon Unit Agreement, Williams Production Company, as Unit Operator, proposes a Plan of Development providing for the completion of the following wells during 2003:

Well Name	Drilling Block	<u>Formation</u>
New Mexico 32-11 Com #1B	S/2 Sec.20,T32N,R11W	Mesaverde
(Mesaverde/Dakota Dual)	S/2 Sec.20,T32N,R11W	Dakota
Cox Canyon Unit #1C	W/2 Sec.16,T32N,R11W	Mesaverde
Cox Canyon Unit #4B	E/2 Sec.21,T32N,R11W	Mesaverde
Cox Canyon Unit #4C	E/2 Sec.21,T32N,R11W	Mesaverde
Cox Canyon Unit #5B	W/2 Sec.21,T32N,R11W	Mesaverde
(Mesaverde/Dakota Dual)	W/2 Sec.21,T32N,R11W	Dakota
Cox Canyon Unit #5C	W/2 Sec.21,T32N,R11W	Mesaverde
Cox Canyon Unit #6B	E/2 Sec.16,T32,R11W	Mesaverde
Cox Canyon Unit #6C	E/2 Sec.16,T32N,R11W	Mesaverde
Cox Canyon Unit #7B	W/2 E/2 & E/2 W/2 Sec.17,T32N,R11W	Mesaverde
Cox Canyon Unit #7C	W/2 E/2 & E/2 W/2 Sec.17,T32N,R11W	Mesaverde
Cox Canyon Unit #8B	E/2 Sec.8,E/2E/2 Sec.17,T32N,R11W	Mesaverde
(Mesaverde/Dakota Dual)	E/2 Sec.8,E/2E/2 Sec.17,T32N,R11W	Dakota
Cox Canyon Unit #8C	E/2 Sec.8, E/2 E/2 Sec.17,T32N,R11W	Mesaverde
Cox Canyon Unit Com #9B	N/2 Sec.20,T32N,R11W	Mesaverde
Cox Canyon Unit Com #9C	N/2 Sec.20,T32N,R11W	Mesaverde

Williams Production Company, as Unit Operator, will drill any offset wells that may be required to prevent drainage of unitized substances and any other wells deemed necessary or which are requested by the Unit Operator or Working Interest Owners.

If this Plan of Development is acceptable, please signify your approval, as required under Section 10 of the Unit Agreement, in the space provided on the enclosed sheet and return an approved copy to Williams Production Company.

Copies of this Plan of Development are being sent to the Working Interest Owners as shown on the enclosed sheets.

Sincerely your	s,	
M. Vern Hanse Staff Landman		
	ussell	
APPROVED:	Assistant District Manager, Mineral Bureau of Land Management Subject to like approval by the Commissioner of Public Lands and the Oil Conservation Commission	DATE:
APPROVED:	Commissioner of Public Lands Subject to like approval by the Area Oil and Gas Supervisor and	DATE:
APPROVED:	Oil Conservation Commission Oil Conservation Commission Subject to like approval by the Area Oil and Gas Supervisor and the Commissioner of Public Lands	DATE: <u>5/16/03</u>

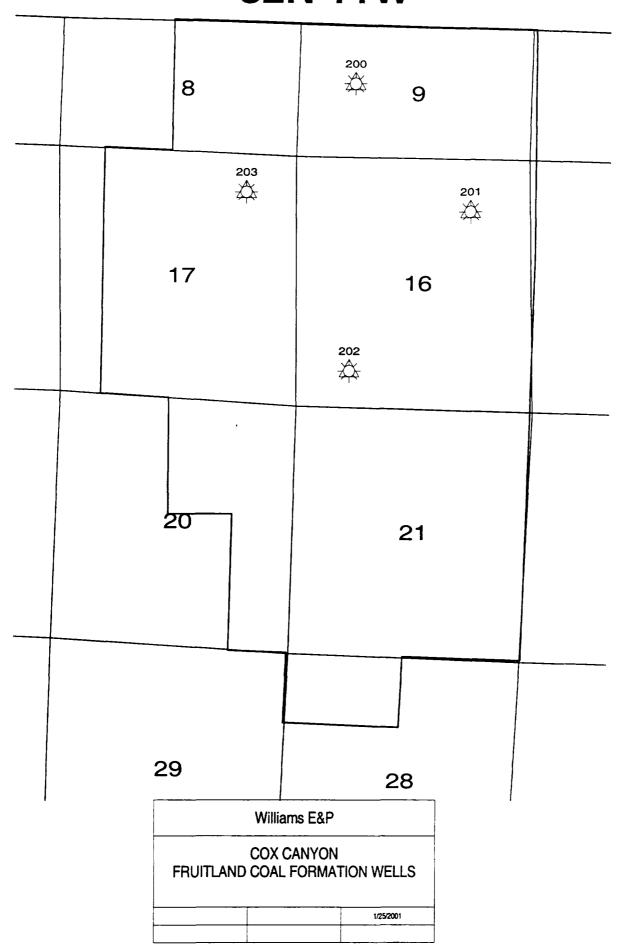
The foregoing approvals are for the 2003 Plan of Development for the Cox Canyon Unit I, Sec.No.946, San Juan County, New Mexico.

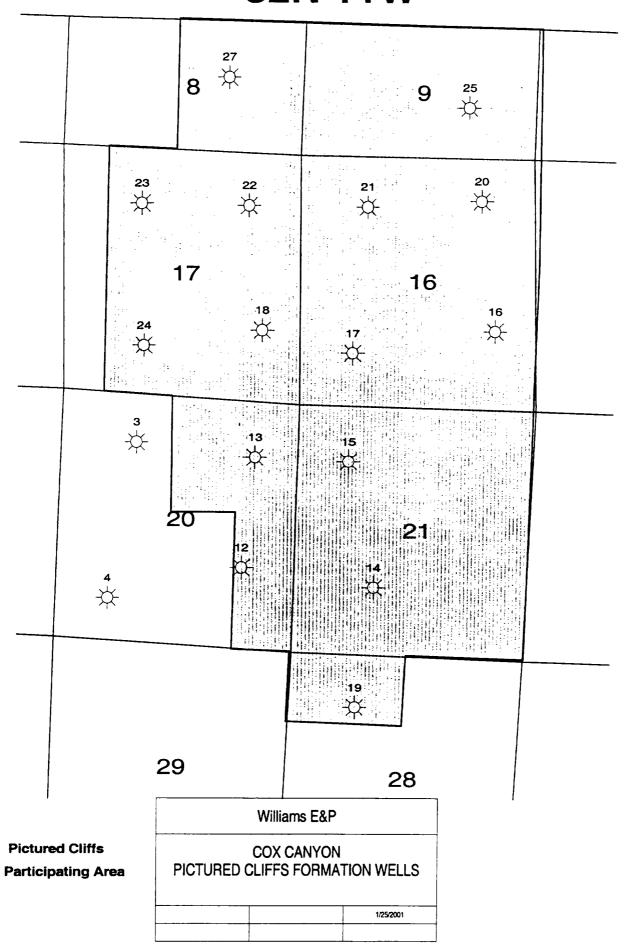
WORKING INTEREST OWNERS COX CANYON UNIT

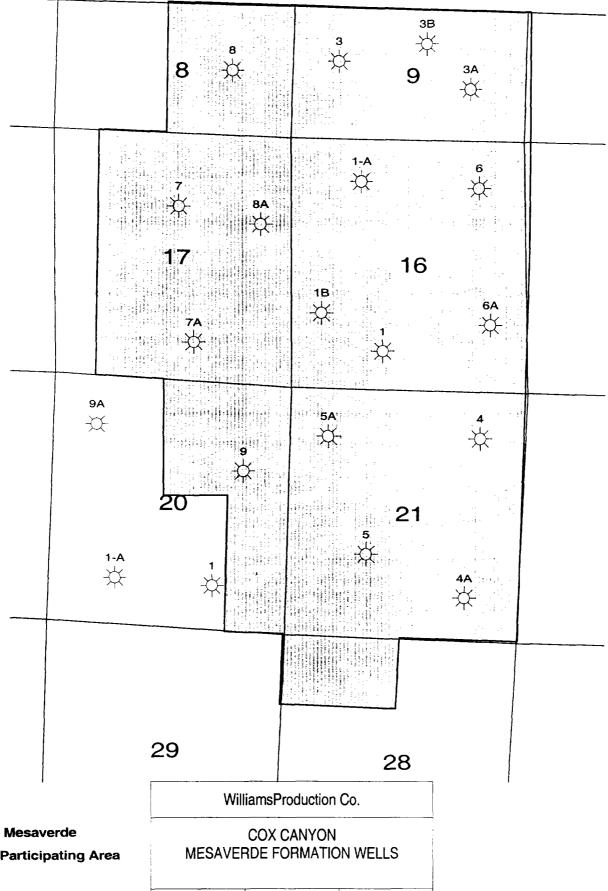
Amoco Production Company Attn: Bryan Anderson 501 WestLake Boulevard Houston, TX 77079-3092

Burlington Resources Attn: Land Department P. O. Box 4289 Farmington, NM 87499-4289

ConocoPhillips Company Attn: Chief Landman, San Juan/Rockies P. O. Box 2197 Houston, TX 77252









Participating Area

COX CANYO)N
MESAVERDE FORMA	

PATRICK H. LYONS COMMISSIONER

State of New Mexico Commissioner of Public Lands 310 OLD SANTA FE TRAIL

310 OLD SANTA FE TRAIL P.O. BOX 1148 SANTA FE, NEW MEXICO 87504-1148

COMMISSIONER'S OFFICE

Phone (505) 827-5760 Fax (505) 827-5766 www.nmstatelands.org

Carlos Sons

March 5, 2003

Williams Production Company, LLC P.O. Box 3102 One Williams Center Tulsa, Oklahoma 74101

Attn: Mr. M. Vern Hansen

Re: 2002 Plan of Development

First Supplemental Cox Canyon Unit

San Juan County, New Mexico

Dear Mr. Hansen:

The Commissioner of Public Lands has, of this date, approved the above-captioned Supplemental Plan of Development. Our approval is subject to like approval by all other appropriate agencies.

If you have any questions or if we may be of further help, please contact Pete Martinez at (505) 827-5791.

Very truly yours,

PATRICK H. LYONS COMMISSIONER OF PUBLIC LANDS

BY:

JAMI BAILEY, Director Oil, Gas and Minerals Division (505) 827-5744

PL/JB/cpm

xc: Reader File

OCD

BLM

#361



Williams Production Company.LLC

One Williams Center P.O. Box 3102 Tulsa, Oklahoma 74101 918/573-6169

August 29, 2002

Assistant District Manager, Minerals Bureau of Land Management Farmington Resource Area 1235 LaPlata Highway Farmington, New Mexico 87401 Commissioner of Public Lands State of New Mexico P. O. Box 1148 Santa Fe, New Mexico 87504-1148

Oil Conservation Commission State of New Mexico 1220 South St. Francis Drive Santa Fe, New Mexico 87505-4000

Re: Cox Canyon Unit I, Sec.No.946 San Juan County, New Mexico

First Supplemental 2002 Plan of Development

Gentlemen:

By letter date March 26, 2002, Williams Production Company, as Unit Operator, filed the 2002 Plan of Development for the Cox Canyon Unit. Subsequent to filing the 2002 Plan of Development, it has been proposed that eleven additional Mesaverde formation wells be placed on the 2002 Plan of Development for the Cox Canyon Unit:

The well information is as follows:

<u>Well Name</u>	Drilling Block	Formation
Cox Canyon Unit #1C	W/2 Sec.16,T32N,R11W	Mesaverde
Cox Canyon Unit #4B	E/2 Sec.21,T32N,R11W	Mesaverde
Cox Canyon Unit #4C	E/2 Sec.21,T32N,R11W	Mesaverde
Cox Canyon Unit #5C	W/2 Sec.21,T32N,R11W	Mesaverde
Cox Canyon Unit #6B	E/2 Sec.16,T32,R11W	Mesaverde
Cox Canyon Unit #6C	E/2 Sec.16,T32N,R11W	Mesaverde
Cox Canyon Unit #7B	W/2 E/2 & E/2 W/2 Sec.17,T32N,R11W	Mesaverde
Cox Canyon Unit #7C	W/2 E/2 & E/2 W/2 Sec.17,T32N,R11W	Mesaverde
Cox Canyon Unit #8C	E/2 Sec.8, E/2 E/2 Sec.17,T32N,R11W	Mesaverde
Cox Canyon Unit Com #9B	N/2 Sec.20,T32N,R11W	Mesaverde
Cox Canyon Unit Com #9C	N/2 Sec.20,T32N,R11W	Mesaverde

Williams Production Company, as Unit Operator, will drill any offset wells that may be required to prevent drainage of unitized substances and any other wells deemed necessary or which are requested by the Unit Operator or Working Interest Owners.

If this Plan of Development is acceptable, please signify your approval, as required under Section 10 of the Unit Agreement, in the space provided on the enclosed sheet and return an approved copy to Williams Production Company.

Copies of this Plan of Development are being sent to the Working Interest Owners as shown on the enclosed sheet.

Sincerely yours,

M. Vern Hansen, CP

 $Staff\ Landman$

cc: Working Interest Owners

Mike Turnbaugh Tracy Ross Kris Russell Sandra Schmidt Rick Ward

APPROVED:		DATE:
	Assistant District Manager, Mineral Bureau of Land Management	
	Subject to like approval by the	
	Commissioner of Public Lands and	
	the Oil Conservation Commission	
APPROVED:		DATE:
	Commissioner of Public Lands	
	Subject to like approval by the	
	Area Oil and Gas Supervisor and	
	the Oil Conservation Commission	
APPROVED:	Fy Clofum	DATE: 9/4/02
	Oil Conservation Commission	
	Subject to like approval by the	
	Area Oil and Gas Supervisor and	
	the Commissioner of Public Lands	

The foregoing approvals are for the First Supplemental 2002 Plan of Development for the Cox Canyon Unit I, Sec.No.946, San Juan County, New Mexico.

WORKING INTEREST OWNERS COX CANYON UNIT

Amoco Production Company Vastar Resources Attn: Bryan Anderson P. O. Box 3092 Houston, TX 77253-3092

Burlington Resources Attn: Land Department P. O. Box 4289 Farmington, NM 87499-4289

Conoco Inc. Attn: Bill Franklin Dubai 3092 600 North Dairy Ashford Houston, TX 77079





Williams Production Company, LLC One Williams Center P.O. Box 3102 Tulsa, Oklahoma 74101 918/573-6169

March 26, 2002

Assistant District Manager, Minerals Bureau of Land Management Farmington Resource Area 1235 LaPlata Highway Farmington, New Mexico 87401 Mr. Floyd O. Prando Commissioner of Public Lands State of New Mexico P. O. Box 1148 Santa Fe, New Mexico 87504-1148

Oil Conservation Commission State of New Mexico 1220 South St. Francis Drive Santa Fe, New Mexico 87505-4000

Re: Cox Canyon Unit I, Sec.No.946 San Juan County, New Mexico 2002 Plan of Development

Gentlemen:

By letter date March 21, 2001, Williams Production Company, as Unit Operator, filed the 2001 Plan of Development for the referenced Unit. Following is a summary of operations proposed under the 2001 Plans of Development:

Well Name	Formation	Operation Status
Cox Canyon Unit #1B (Mesaverde/	Mesaverde	Drilled and completed
Dakota Dual)	Dakota	Not drilled, dropped from P.O.D.
Cox Canyon Unit #3B (Mesaverde/	Mesaverde	Drilled and completed
Dakota Dual)	Dakota	Not drilled, dropped from P.O.D.
Cox Canyon Unit #5B (Mesaverde/	Mesaverde	Carry Over to 2002 P.O.D.
Dakota Dual)	Dakota	Carry Over to 2002 P.O.D.
Cox Canyon Unit #8B (Mesaverde/	Mesaverde	Carry Over to 2002 P.O.D.
Dakota Dual)	Dakota	Carry Over to 2002 P.O.D.
New Mexico 32-11 Com #1B(Mesaverde/	Mesaverde	Carry Over to 2002 P.O.D.
Dakota Dual)	Dakota	Carry Over to 2002 P.O.D.

The Participating Areas which have been established in the Cox Canyon Unit are as follows:

<u>Formation</u>	Revision	Effective
Pictured Cliffs	Fifth	October 2, 1977
Mesaverde	Initial	July 23, 1953

Attached are maps of each of the producing formations within the Cox Canyon Unit showing the boundaries of the Participating Areas as applicable. There were no wells commingled, recompleted or abandoned within the Cox Canyon Unit during 2001.

Pursuant to Section 10 the Cox Canyon Unit Agreement, Williams Production Company, as Unit Operator, proposes a Plan of Development providing for the completion of the following wells during 2002:

Well Name	Drilling Block	Formation
Cox Canyon Unit #5B (Mesaverde/	W/2 Sec.21,T32N,R11W	Mesaverde
Dakota Dual)	W/2 Sec.21,T32N,R11W	Dakota
Cox Canyon Unit #8B (Mesaverde/	E/2 Sec.8,E/2E/2 Sec.17,T32N,R11W	Mesaverde
Dakota Dual)	E/2 Sec.8,E/2E/2 Sec.17,T32N,R11W	Dakota
New Mexico 32-11 Com #1B(Mesaverde/	S/2 Sec.20,T32N,R11W	Mesaverde
Dakota Dual)	S/2 Sec.20,T32N,R11W	Dakota

Williams Production Company, as Unit Operator, will drill any offset wells that may be required to prevent drainage of unitized substances and any other wells deemed necessary or which are requested by the Unit Operator or Working Interest Owners.

If this Plan of Development is acceptable, please signify your approval, as required under Section 10 of the Unit Agreement, in the space provided on the enclosed sheet and return an approved copy to Williams Production Company.

Copies of this Plan of Development are being sent to the Working Interest Owners as shown on the enclosed sheets.

Sincerely yours,

Senior Landman

M. Vern Hansen, CPL

cc: Working Interest Owners

Mike Turnbaugh Tracy Ross Kris Russell Sandra Schmidt Rick Ward

APPROVED:	Assistant District Manager, Mineral Bureau of Land Management Subject to like approval by the Commissioner of Public Lands and the Oil Conservation Commission	DATE:
APPROVED:	Commissioner of Public Lands Subject to like approval by the Area Oil and Gas Supervisor and the Oil Conservation Commission	DATE:
APPROVED:	Oil Conservation Commission Subject to like approval by the Area Oil and Gas Supervisor and the Commissioner of Public Lands	DATE: 4/1/02

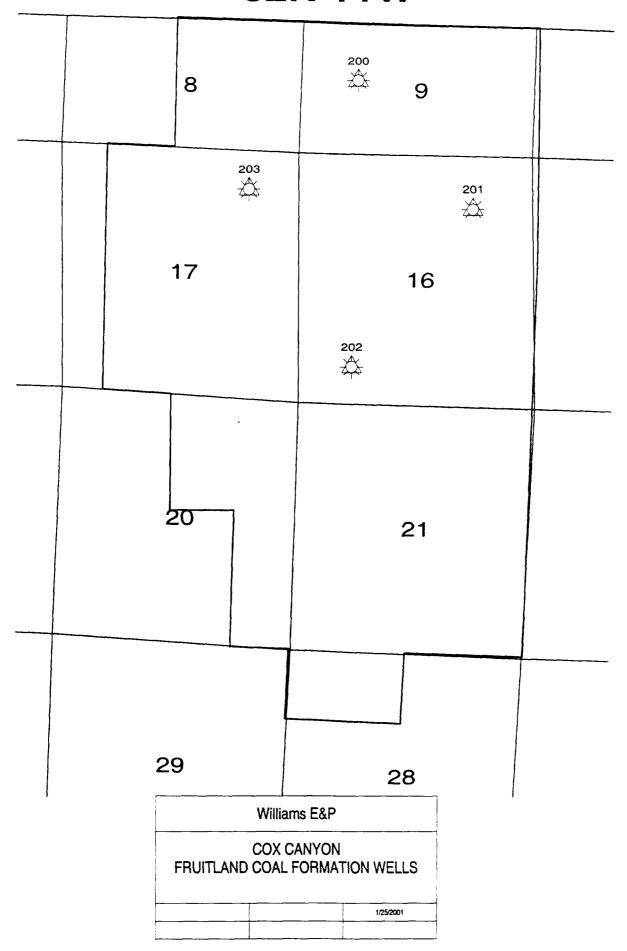
The foregoing approvals are for the 2002 Plan of Development for the Cox Canyon Unit I, Sec.No.946, San Juan County, New Mexico.

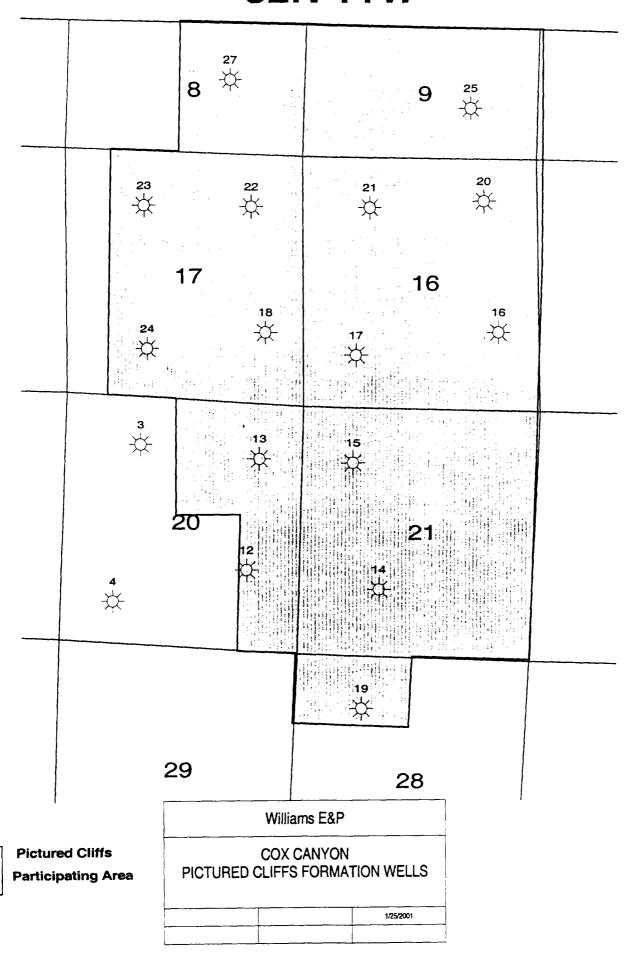
WORKING INTEREST OWNERS COX CANYON UNIT

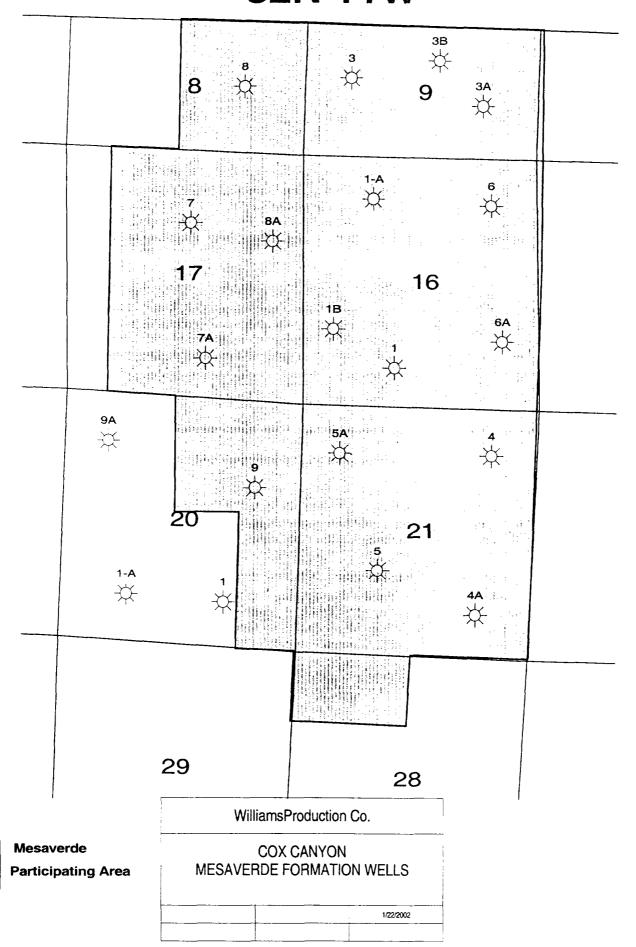
Amoco Production Company Vastar Resources Attn: Bryan Anderson P. O. Box 3092 Houston, TX 77253-3092

Burlington Resources Attn: Land Department P. O. Box 4289 Farmington, NM 87499-4289

Conoco Inc. Attn: Bill Franklin Dubai 3092 600 North Dairy Ashford Houston, TX 77079







COMMISSIONER'S OFFICE Phone (505) 827-5760 Fax (505) 827-5766

ADMINISTRATION Phone (505) 827-5700 Fax (505) 827-5853

GENERAL COUNSEL Phone (505) 827-5713 Fax (505) 827-4262

PUBLIC AFFAIRS Phone (505) 827-1245 Fax (505) 827-5766

New Mexico State Land Office Commissioner of Public Lands Ray Powell, M.S., D.V.M.

COMMERCIAL RESOURCES Phone (505) 827-5724 Fax (505) 827-6157

MINERAL RESOURCES Phone (505) 827-5744 Fax (505) 827-4739

ROYALTY MANAGEMENT Phone (505) 827-5772 Fax (505) 827-4739

SURFACE RESOURCES Phone (505) 827-5793 Fax (505) 827-5711

April 11, 2002

Williams Production Company P.O. Box 3102 One Williams Center Tulsa, Oklahoma 74101

Attn: Mr. M. Vern Hansen

Re: 2002 Plan of Development

Cox Canyon Unit

San Juan County, New Mexico

Dear Mr. Hansen:

The Commissioner of Public Lands has, of this date, approved the above-captioned Plan of Development. Our approval is subject to like approval by all other appropriate agencies.

If you have any questions or if we may be of further help, please contact Pete Martinez at (505) 827-5791.

Very truly yours,

RAY POWELL, M.S., D.V.M. COMMISSIONER OF PUBLIC LANDS

JAMI BAILEY, Director
Oil, Gas and Minerals Division

(505) 827-5744

RP/JB/cpm xc: Reader File

OCD

BLM

361



March 21, 2001

Williams Production Company
One Williams Center
P.O. Box 3102

P.O. Box 3102 Tulsa, Oklahoma 74101

Assistant District Manager, Minerals Bureau of Land Management Farmington Resource Area 1235 LaPlata Highway Farmington, New Mexico 87401 Mr. Floyd O. Prando
Commissioner of Public Lands
State of New Mexico
P. O. Box 1148
Santa Fe, New Mexico 87504-1148

Oil Conservation Commission State of New Mexico 2040 South Pacheco Santa Fe, New Mexico 87505

MAR 2 3 2001

Re: Cox Canyon Unit I, Sec.No.946 San Juan County, New Mexico 2001 Plan of Development

Gentlemen:

By letter date January 25, 2000, Williams Production Company, as Unit Operator, filed the 2000 Plan of Development for the referenced Unit. The Plan of Development indicated that no wells would be drilled during 2000 in the Unit.

The Participating Areas which have been established in the Cox Canyon Unit are as follows:

<u>Formation</u>	Revision	Effective
Pictured Cliffs	Fifth	October 2, 1977
Mesaverde	Initial	July 23, 1953

Attached are maps of each of the producing formations within the Cox Canyon Unit showing the boundaries of the Participating Areas as applicable. There were no wells commingled, recompleted or abandoned within the Cox Canyon Unit during 2000.

Pursuant to Section 10 the Cox Canyon Unit Agreement, Williams Production Company, as Unit Operator, proposes a Plan of Development providing for the completion of the following wells during 2001:

Well Name	Drilling Block	Formation
Cox Canyon Unit #1B (Mesaverde/	W/2 Sec.16,T32N,R11W	Mesaverde
Dakota Dual)	W/2 Sec.16,T32N,R11W	Dakota
Cox Canyon Unit #3B (Mesaverde/	ALL Sec.9,T32N,R11W	Mesaverde
Dakota Dual)	ALL Sec.9,T32N,R11W	Dakota

Well Name	Drilling Block	Formation
Cox Canyon Unit #5B (Mesaverde/	W/2 Sec.21,T32N,R11W	Mesaverde
Dakota Dual)	W/2 Sec.21,T32N,R11W	Dakota
Cox Canyon Unit #8B (Mesaverde/	E/2 Sec.8,E/2E/2 Sec.17,T32N,R11W	Mesaverde
Dakota Dual)	E/2 Sec.8,E/2E/2 Sec.17,T32N,R11W	Dakota
New Mexico 32-11 Com #1B(Mesaverde/	S/2 Sec.20,T32N,R11W	Mesaverde
Dakota Dual)	S/2 Sec.20,T32N,R11W	Dakota

Williams Production Company, as Unit Operator, will drill any offset wells that may be required to prevent drainage of unitized substances and any other wells deemed necessary or which are requested by the Unit Operator or Working Interest Owners.

If this Plan of Development is acceptable, please signify your approval, as required under Section 10 of the Unit Agreement, in the space provided on the enclosed sheet and return an approved copy to Williams Production Company.

Copies of this Plan of Development are being sent to the Working Interest Owners as shown on the enclosed sheets.

Sincerely yours,

M. C. en Hansen

M. Vern Hansen

Senior Landman

cc: Working Interest Owners

Mike Turnbaugh Kris Russell Sandra Schmidt

The foregoing approvals are for the 2001 Plan of Development for the Cox Canyon Unit I, Sec.No.946, San Juan County, New Mexico.

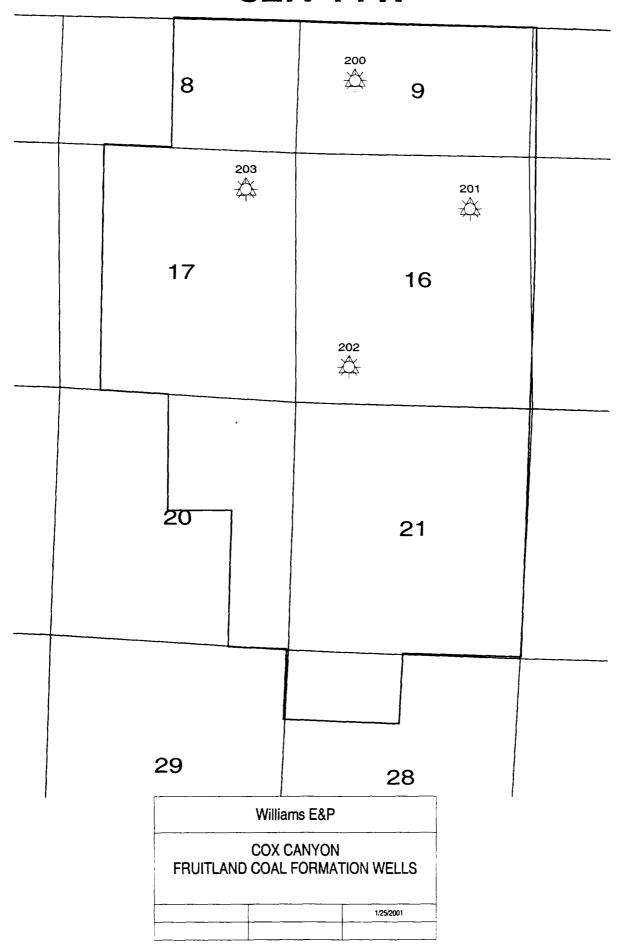
WORKING INTEREST OWNERS

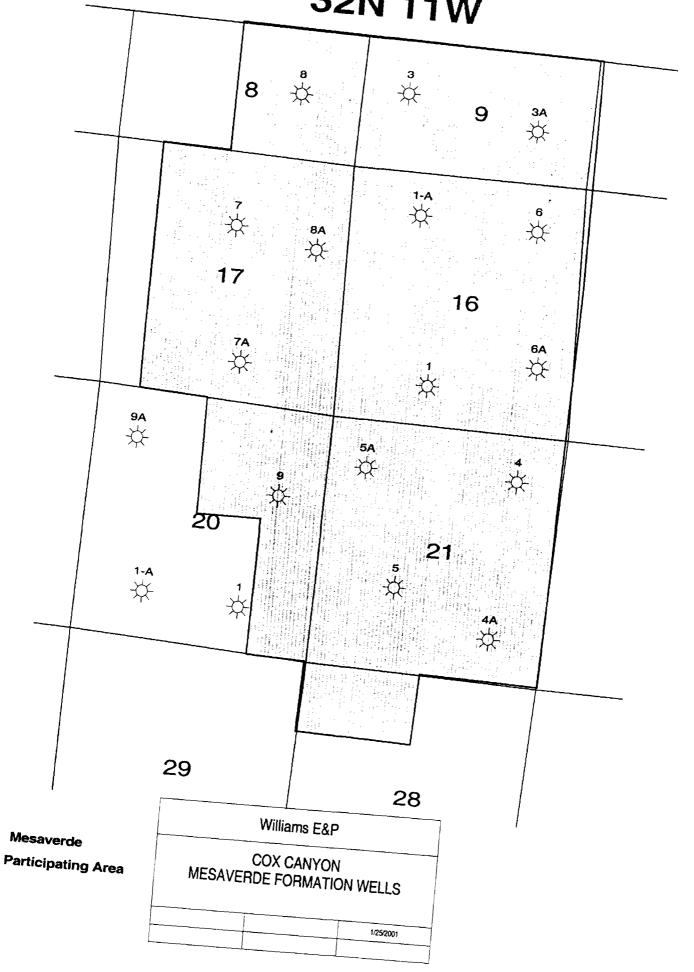
COX CANYON UNIT

Amoco Production Company Vastar Resources Attn: San Juan Asset Team P. O. Box 3092 Houston, TX 77253-3092

Burlington Resources Attn: Land Department P. O. Box 4289 Farmington, NM 87499-4289

Conoco Inc. Attn: Bill Franklin Dubai 3092 600 North Dairy Ashford Houston, TX 77079





	8 **	9 25
23 \(\times \)	17	21 20
3 **	20	21
	29 Willia	28 ms E&P
Pictured Cliffs Participating Area		CANYON FORMATION WELLS

Williams E&P	
COX CANYON PICTURED CLIFFS FORMATION WELLS	
	1/25/2001



January 25, 2000

ENERGY SERVICES
One Williams Center, MD 37
P.O. Box 3102

Tulsa, Oklahoma 74101 918/573-4592

Assistant District Manager, Minerals Bureau of Land Management Farmington Resource Area 1235 LaPlata Highway Farmington, New Mexico 87401 Mr. Floyd O. Prando
Commissioner of Public Lands
State of New Mexico
P. O. Box 1148
Santa Fe, New Mexico 87504-1148

Oil Conservation Commission State of New Mexico 2040 South Pacheco Santa Fe. New Mexico 87505

Re:

Cox Canyon Unit I, Sec.No.946 San Juan County, New Mexico 2000 Plan of Development

Gentlemen:

By letter date February 22, 1999, Williams Production Company, as Unit Operator, filed the 1999 Plan of Development for the referenced Unit. The Plan of Development indicated that no wells would be drilled during 1999 in the Unit.

The Participating Areas which have been established in the Cox Canyon Unit are as follows:

Formation	Revision	Effective
Pictured Cliffs	Fifth	October 2, 1977
Mesaverde	Initial	July 23, 1953

Attached are maps of each of the producing formations within the Cox Canyon Unit showing the boundaries of the Participating Areas as applicable. There were no wells commingled, recompleted or abandoned within the Cox Canyon Unit during 1999.

Pursuant to Section 10 the Cox Canyon Unit Agreement, Williams Production Company, as Unit Operator, proposes a Plan of Development for the drilling of no wells during 2000.

Williams Production Company, as Unit Operator, will drill any offset wells that may be required to prevent drainage of unitized substances and any other wells deemed necessary or which are requested by the Unit Operator or Working Interest Owners.

Copies of this Plan of Development are being sent to the Working Interest Owners as shown on the enclosed sheets.

Sincerely yours	5,	
M. Vern Hanse Senior Landma		
Mike T Kris Rı	ng Interest Owners Furnbaugh assell Scheiper	
APPROVED:	Assistant District Manager, Mineral Bureau of Land Management Subject to like approval by the Commissioner of Public Lands and the Oil Conservation Commission	DATE:
APPROVED:	Commissioner of Public Lands Subject to like approval by the Area Oil and Gas Supervisor and the Oil Conservation Commission	DATE:
APPROVED:	Oil Conservation Commission Subject to like approval by the	DATE: 2/1/00

The foregoing approvals are for the 2000 Plan of Development for the Cox Canyon Unit I, Sec.No.946, San Juan County, New Mexico.

Area Oil and Gas Supervisor and the Commissioner of Public Lands

WORKING INTEREST OWNERS

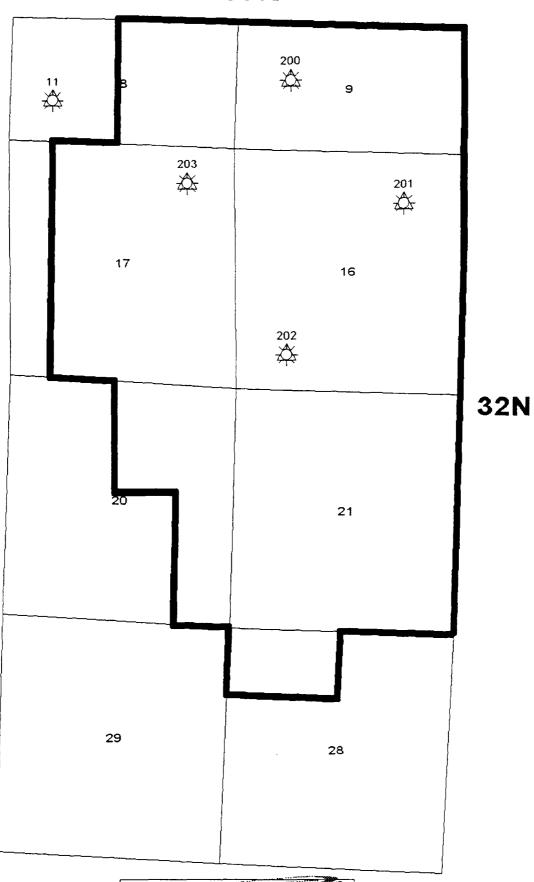
COX CANYON UNIT

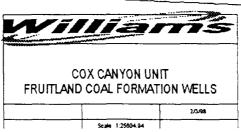
Amoco Production Company Attn: San Juan Asset Team P. O. Box 3092 Houston, TX 77253-3092

Vastar Resources Attn: Michael Rodgers 15375 Memorial Drive Houston, TX 77079

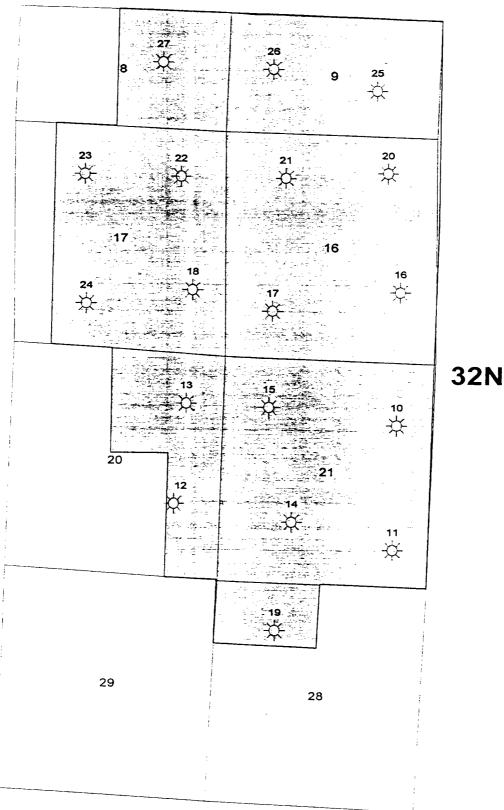
Burlington Resources Attn: Land Department P. O. Box 4289 Farmington, NM 87499-4289

Conoco Inc. Attn: Bill Franklin Dubai 3092 600 North Dairy Ashford Houston, TX 77079 11W






11W



PICTURED CLIFFS
PARTICIPATING AREA





February 22, 1999

Assistant District Manager, Minerals Bureau of Land Management Farmington Resource Area 1235 LaPlata Highway Farmington, New Mexico 87401

Mr. Floyd O. Prando Commissioner of Public Lands State of New Mexico P. O. Box 1148

Santa Fe, New Mexico 87504-1148

Oil Conservation Commission
State of New Mexico

2040 South Pacheco Santa Fe, New Mexico 87505

Re: Cox Canyon Unit I, Sec.No.946 San Juan County, New Mexico 1999 Plan of Development

Gentlemen:

By letter date February 23, 1998, Williams Production Company, as Unit Operator, filed the 1998 Plan of Development for the referenced Unit. The Plan of Development indicated that no wells would be drilled during 1998 in the Unit.

The Participating Areas which have been established in the Cox Canyon Unit are as follows:

<u>Formation</u>	Revision	Effective
Pictured Cliffs	Fifth	October 2, 1977
Mesaverde	Initial	July 23, 1953

Attached are maps of each of the producing formations within the Cox Canyon Unit showing the boundaries of the Participating Areas as applicable. There were no wells commingled, recompleted or abandoned within the Cox Canyon Unit during 1998.

Pursuant to Section 10 the Cox Canyon Unit Agreement, Williams Production Company, as Unit Operator, proposes a Plan of Development for the drilling of no wells during 1999.

Williams Production Company, as Unit Operator, will drill any offset wells that may be required to prevent drainage of unitized substances and any other wells deemed necessary or which are requested by the Unit Operator or Working Interest Owners.

If this Plan of Development is acceptable, please signify your approval, as required under Section 10 of the Unit Agreement, in the space provided on the enclosed sheet and return an approved copy to Williams Production Company.

Copies of this Plan of Development are being sent to the Working Interest Owners as shown on the enclosed sheets.

Sincerely yours	,	
11.7/	en Hansen	
M. Vern Hanse	$_{ m n}$ / $^{ m width}$	
Senior Landma	n	
APPROVED:	Assistant District Manager, Mineral Bureau of Land Management Subject to like approval by the Commissioner of Public Lands and the Oil Conservation Commission	DATE:
APPROVED:	Commissioner of Public Lands Subject to like approval by the	DATE:
APPROVED:	Area Oil and Gas Supervisor and the Oil Conservation Commission Oil Conservation Commission Subject to like approval by the Area Oil and Gas Supervisor and the Commissioner of Public Lands	DATE: <u>3/3/99</u>

The foregoing approvals are for the 1999 Plan of Development for the Cox Canyon Unit I, Sec.No.946, San Juan County, New Mexico.

WORKING INTEREST OWNERS

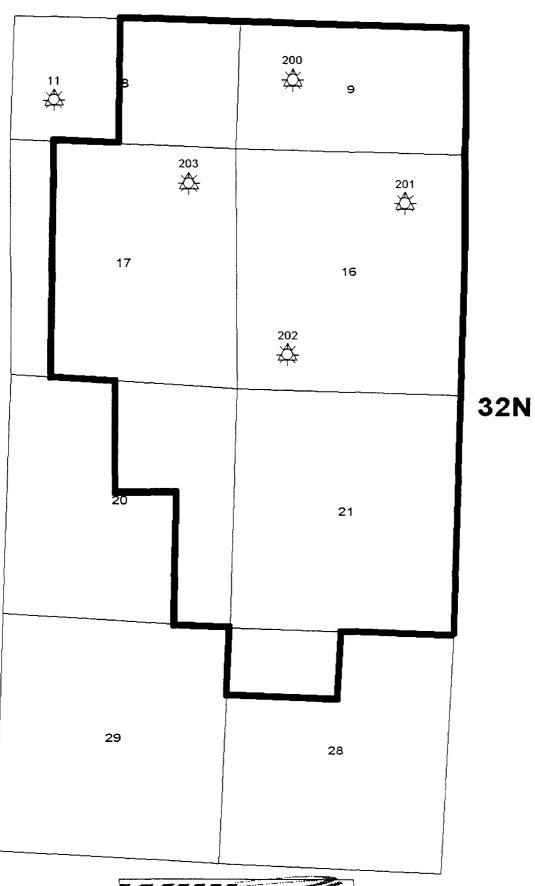
COX CANYON UNIT

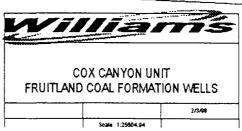
Amoco Production Company Attn: Hilary Searles P. O. Box 800 Denver, CO 80202

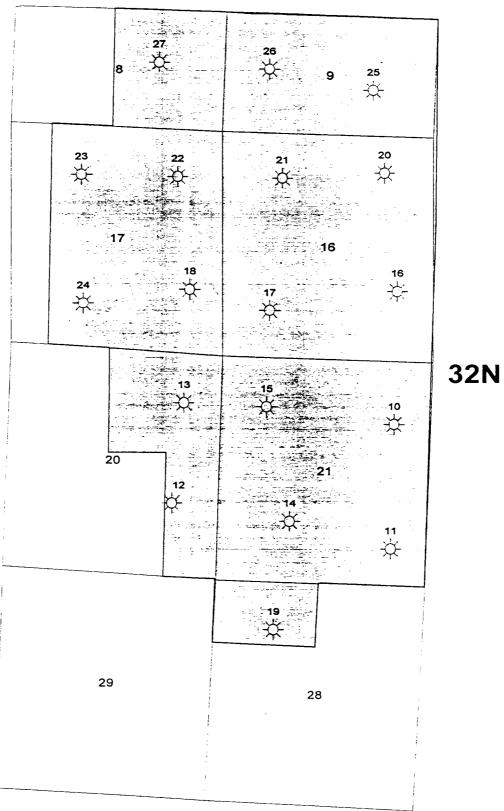
Vastar Resources Attn: Michael Rodgers 15375 Memorial Drive Houston, TX 77079

Burlington Resources Attn: Land Department P. O. Box 4289 Farmington, NM 87499-4289


Conoco Inc. Land Supervisor 10 Conoco Plaza 10 Desta Drive, #100W Midland, TX 79705-4500 11W









PICTURED CLIFFS
PARTICIPATING AREA







32N

MESAVERDE PARTICIPATING AREA





MESAVERDE PARTICIPATING AREA



#361



COMMERCIAL RESOURCES (\$05)-827-5724

SURFACE RESOURCES (505)-827-5795

MINERAL RESOURCES (505)-827-5744

> ROYALTY (505)-827-5772

State of New Mexico Commissioner of Public Lands

Ray Powell, M.S., D.V.M. 310 Old Santa Fe Trall, P. O. Box 1148 Santa Fe, New Mexico 87504-1148 Phone (505)-827-5760, Fax (505)-827-5766 PUBLIC AFFAIRS (505)-827-5765

ADMINISTRATIVE MQMT. (505)-827-5700

> LEGAL (505)-827-5713

PLANNING (505)-827-5752

August 5, 1998

Williams Production Company One Williams Center P.O. Box 3102 Tulsa, Oklahoma 74101

Attn:

Mr. M. Vern Hansen

Re:

1998 Plan of Development

Cox Canyon Unit

San Juan County, New Mexico

Dear Mr. Hansen:

The Commissioner of Public Lands has, of this date, approved the above-captioned Plan of Development. Our approval is subject to like approval by all other appropriate agencies.

The possibility of drainage by wells outside of the unit area and the need for further development of the unit may exist. You may be contacted at a later date regarding these possibilities.

If you have any questions or if we may be of further help, please contact Pete Martinez at (505) 827-5791.

Very truly yours,

RAY POWELL, M.S., D.V.M.

COMMISSIONER OF PUBLIC LANDS

JAMI BAILEY, Director

Oil, Gas and Minerals Division .

(505) 827-5744

RP/JB/cpm

BY:

cc: Reader File

OND

BLM



February 23, 1998

Assistant District Manager, Minerals

Bureau of Land Management

Farmington Resource Area 1235 La Plata Highway

Farmington, New Mexico 87401

Mr. Floyd O. Prando

Commissioner of Public Lands

State of New Mexico

P.O. Box 1148

Santa Fe, New Mexico 87504-1148

Oil Conservation Commission State of New Mexico 2040 S. Pacheco Santa Fe, New Mexico 87505

Cox Canyon Unit I, Sec.No.946 San Juan County, New Mexico 1998 Plan of Development FEB 2 5 1998

Gentlemen:

Re-

By letter dated March 10, 1997, Williams Production Company, as Unit Operator, filed the 1997 Plan of Development for the referenced Unit. The Plan of Development indicated that no wells would be drilled during 1997 in the Unit.

The Participating Areas which have been established in the Cox Canyon Unit are as follows:

<u>Formation</u>	Revision	<u>Effective</u>
Pictured Cliffs	Fifth	October 2, 1977
Mesaverde	Initial	July 23, 1953

Attached are maps of each of the producing formations within the Cox Canyon Unit showing the boundaries of the Participating Areas as applicable. There were no wells commingled, recompleted or abandoned within the Cox Canyon Unit during 1997.

Pursuant to Section 10 the Cox Canyon Unit Agreement, Williams Production Company, as Unit Operator, proposes a Plan of Development for the drilling of no wells during 1998.

Williams Production Company, as Unit Operator, will drill any offset wells that may be required to prevent drainage of unitized substances and any other wells deemed necessary or which are requested by the Unit Operator or Working Interest Owners.

If this Plan of Development is acceptable, please signify your approval, as required under Section 10 of the Unit Agreement, in the space provided on the enclosed sheet and return an approved copy to Williams Production Company.

Copies of this Plan of Development are being sent to the Working Interest Owners as shown on the enclosed sheet.

Sincerely yours,	
M. Vern Hansen Senior Landman	
Demoi Dandman	
cc: Working Interest Owners M. J. Turnbaugh Kris Russell Tony Scheiper	
APPROVED:	DATE:
Assistant District Manager, Mineral Bureau of Land Management Subject to like approval by the Commissioner of Public Lands and the Oil Conservation Commission	
APPROVED:	DATE:
Commissioner of Public Lands Subject to like approval by the Area Oil and Gas Supervisor and the Oil Conservation Commission APPROVED: Oil Conservation Commission Subject to like approval by the Area Oil and Gas Supervisor and the Commissioner of Public Lands	DATE: <u>2/25/98</u>

The foregoing approvals are for the 1998 Plan of Development for the Cox Canyon Unit I, Sec.No.946, San Juan County, New Mexico.

WORKING INTEREST OWNERS

COX CANYON UNIT

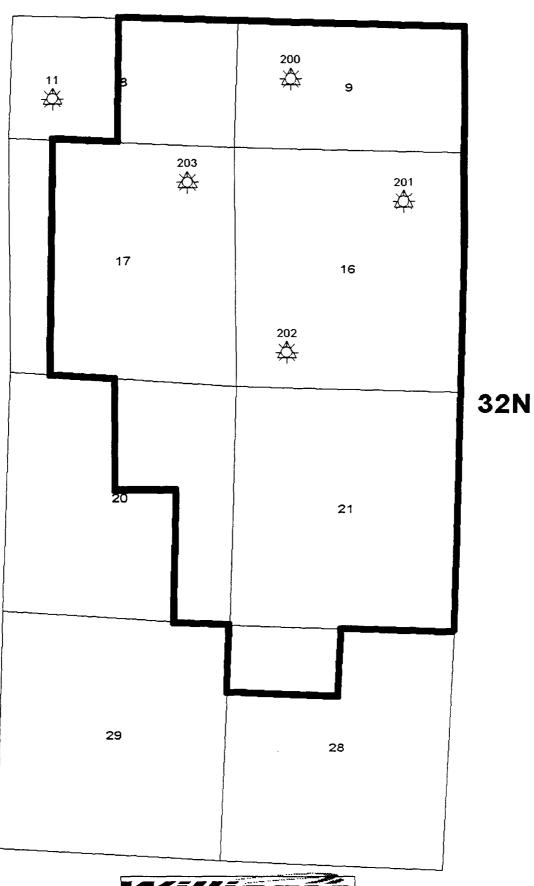
Amoco Production Company Attn: Hilary Searles P.O. Box 800 Denver, CO 80202


Vastar Resources Attn: Michael Rodgers 15375 Memorial Dr. Houston, TX 77079

Coastal Oil & Gas Corporation Attn: Bart Vahls 9 Greenway Plaza, RM #1582 Houston, TX 77046

Conoco Inc. Land Supervisor 10 Conoco Plaza 10 Desta Dr., #100W Midland, TX 79705-4500

.





2	12	21 14 14	
:	13	15	32N
24	17 	16 17 **	
23	22	9 25	
	27 8 X	26 \$\frac{1}{2}\$ 9 25	

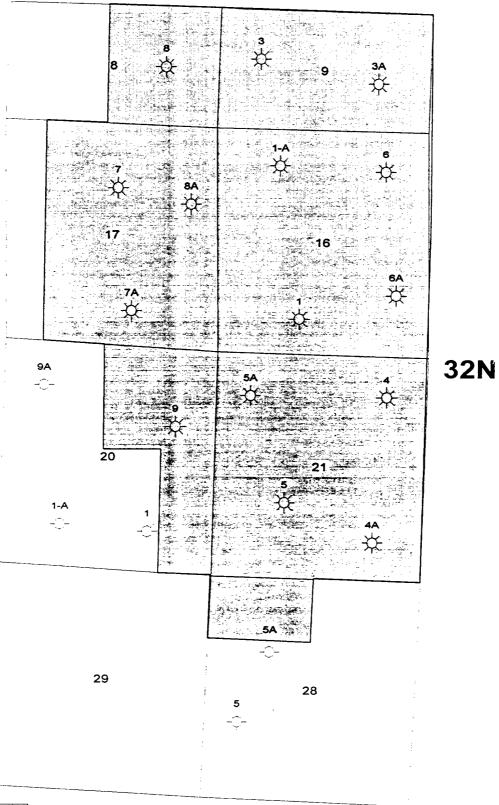
PICTURED CLIFFS PARTICIPATING AREA



COX CANYON PICTURED CLIFFS FORMATION WELLS

2/3/96

Scale 1:27339.77



MESAVERDE PARTICIPATING AREA



COX CANYON
MESAVERDE FORMATION WELLS

/3/98



COMMERCIAL RESOURCES (505)-827-5724

SURFACE RESOURCES (505)-827-5795

MINERAL RESOURCES (505)-827-5744

> ROYALTY (505)-827-5772

State of New Mexico
Commissioner of Public Lands

Ray Powell, M.S., D.V.M.
310 Old Santa Fe Trail, P. O. Box 1148
Santa Fe, New Mexico 87504-1148
Phone (505)-827-5760, Fax (505)-827-5766

PUBLIC AFFAIRS (505)-827-5765

ADMINISTRATIVE MOMT. (505)-827-5700

> LEOAL (505)-827-5713

PLANNING (505)-827-5752

March 12, 1997

Williams Production Company One Williams Center P.O. Box 3102 Tulsa, Oklahoma 74101

Attn: Mr. M. Vern Hansen

Re:

1997 Plan of Development

Cox Canyon Unit

San Juan County, New Mexico

Dear Mr. Hansen:

The Commissioner of Public Lands has, of this date, approved the above-captioned Plan of Development. Our approval is subject to like approval by all other appropriate agencies.

The possibility of drainage by wells outside of the unit area and the need for further development of the unit may exist. You may be contacted at a later date regarding these possibilities.

If you have any questions or if we may be of further help, please contact Pete Martinez at (505) 827-5791.

Very truly yours,

RAY POWELL, M.S., D.V.M. COMMISSIONER OF PUBLIC LANDS

BY:

JAMI BAILEY, Director Oil, Gas and Minerals Division

(505) 827-5744

RP/JB/cpm

cc: Reader File

OCD

BLM



MAR 1 2 1997

March 10, 1997

Assistant District Manager, Minerals Bureau of Land Management Farmington Resource Area 1235 La Plata Highway Farmington, NM 87401 Mr. Floyd O. Prando Commissioner of Public Lands State of New Mexico P.O. Box 1148 Santa Fe, NM 87504-1148

Oil Conservation Commission State of New Mexico 2040 S. Pacheco Santa Fe, NM 87505

Re: Cox Canyon Unit I, Sec.No.946 San Juan County, New Mexico 1997 Plan of Development

Gentlemen:

By letter dated February 27, 1996, Williams Production Company, as Unit Operator, filed the 1996 Plan of Development for the referenced Unit. The Plan of Development indicated that no wells would be drilled during 1996 in the Unit.

The Participating Areas which have been established in the Cox Canyon Unit are as follows:

<u>Formation</u>	Revision	<u>Effective</u>
Pictured Cliffs	Fifth	October 2, 1977
Mesaverde	Initial	July 23, 1953

Pursuant to Section 10 the Cox Canyon Unit Agreement, Williams Production Company, as Unit Operator, has contacted all of the Working Interest Owners and has received the necessary concurrences to propose a Plan of Development for the drilling of no wells during 1997.

Williams Production Company, as Unit Operator, will drill any offset wells that may be required to prevent drainage of unitized substances and any other wells deemed necessary or which are requested by the Unit Operator or Working Interest Owners.

If this Plan of Development is acceptable, please signify your approval, as required under Section 10 of the Unit Agreement, in the space provided on the enclosed sheet and return an approved copy to Williams Production Company.

Copies of this Plan of Development are being sent to the Working Interest Owners as shown on the enclosed sheet.

Sincerely yours,

M. Vern Hansen Senior Landman

cc: Working Interest Owners

M. Ven Hame

M. J. Turnbaugh

APPROVED:		DATE:
	Assistant District Manager, Mineral Bureau of Land Management	
	Subject to like approval by the	
	Commissioner of Public Lands and	
	the Oil Conservation Commission	
ADDOCKED		D 4 275
APPROVED:	Commissioner of Public Lands	DATE:
	Subject to like approval by the	
	Area Oil and Gas Supervisor and	
	the Oil Conservation Commission	
	(4 20 1)	-1./
APPROVED:	Uly Cpottime	DATE: 3/14/97
	Oil Conservation Commission	
	Subject to like approval by the	
	Area Oil and Gas Supervisor and	
	the Commissioner of Public Lands	

The foregoing approvals are for the 1997 Plan of Development for the Cox Canyon Unit I, Sec.No.946, San Juan County, New Mexico.

WORKING INTEREST OWNERS

COX CANYON UNIT

Amoco Production Company Attn: Bob Wilbanks P.O. Box 800 Denver, CO 80202

Vastar Resources Attn: Kemper Howe 15375 Memorial Dr. Houston, TX 77079

Coastal Oil & Gas Corporation Attn: Dwayne Jammal 9 Greenway Plaza, RM #1582 Houston, TX 77046

Conoco Inc. Land Supervisor 10 Conoco Plaza 10 Desta Dr., #100W Midland, TX 79705-4500



#36/

State of New Mexico Commissioner of Public Lands

RAY POWELL, M.S., D.V.M. COMMISSIONER

310 OLD SANTA FE TRAIL P.O. BOX 1148

(505) 827-5760 FAX (505) 827-5766

SANTA FE, NEW MEXICO 87504-1148

March 6, 1996

Williams Production Company Post Office Box 3102 Tulsa, Oklahoma 74101

Attn:

Mr. Darrell L. Gillen

Re:

1996 Plan of Development

Cox Canyon Unit

San Juan County, New Mexico

Dear Mr. Gillen:

The Commissioner of Public Lands has this date approved the above-captioned Plan of Development. Our approval is subject to like approval by all other appropriate agencies.

The possibility of drainage by wells outside of the Unit Area and the need for further development of the unit may exist. You may be contacted at a later date regarding these possibilities.

If you have any questions, or if we may be of further help, please contact Pete Martinez at (505) 827-5791.

Very truly yours,

RAY POWELL, M.S., D.V.M.

COMMISSIONER OF PUBLIC LANDS

pv.

LARRY KEHOE, Director Oil, Gas and Minerals Division

(505) 827-5744

RP/LK/cpm Enclosure

cc: Reader File

OCD

TRD

BLM

Commissioner's File



1001 (100 m) 8 52

February 27, 1996

Assistant District Manager, Minerals Bureau of Land Management Farmington Resource Area 1235 La Plata Highway Farmington, NM 87401

Mr. Floyd O. Prando Commissioner of Public Lands State of New Mexico P. O. Box 1148 Santa Fe, NM 87504-1148

Oil Conservation Commission State of New Mexico 2040 S. Pacheco Santa Fe, NM 87505

RE:

Cox Canyon Unit I, Sec. No. 946 San Juan County, New Mexico 1996 Plan of Development

Gentlemen:

By letter dated March 16, 1995, Williams Production Company, as Unit Operator, filed the 1995 Plan of Development for the referenced Unit. The Plan of Development indicated that no wells would be drilled during 1995 in the Unit.

The Participating Areas which have been established in the Cox Canyon Unit are as follows:

Formation	Revision	Effective
Pictured Cliffs	Fifth	October 1, 1977
Mesaverde	Initial	July 23, 1953

Pursuant to Section 10 of the Cox Canyon Unit Agreement, Williams Production Company, as Unit Operator, has contacted all of the Working Interest Owners and has received the necessary concurrences to propose a Plan of Development for the drilling of no wells during 1996.

Cox Canyon Unit I, Sec. No. 946 1996 Plan of Development Page 2 February 27, 1996

Williams Production Company, as Unit Operator, will drill any offset wells that may be required to prevent drainage of unitized substances and any other wells deemed necessary or which are requested by the Unit Operator or Working Interest Owners.

If this Plan of Development is acceptable, please signify your approval, as required under Section 10 of the Unit Agreement, in the space provided on the enclosed sheet and return an approved copy to Williams Production Company.

Copies of this Plan of Development are being sent to the Working Interest Owners as shown on the enclosed sheet.

Sincerely yours,

Darrell L. Gillen

Manager, Leasehold Operations

xc: Working Interest Owners

M. J. Turnbaugh

Cox Canyon Unit I, Sec. No. 946 1996 Plan of Development Page 3 February 27, 1996

APPROVED:		DATE:	
	Assistant District Manager, Mineral		-
	Bureau of Land Management		
	Subject to like approval by the		
	Commissioner of Public Lands and the		
	Oil Conservation Commission		
0			
APPROVED:		DATE:	
	Commissioner of Public Lands		
	Subject to the approval by the		
	Area Oil and Gas Supervisor and the		
	Oil Conservation Commission		
	huban		3-5-96
APPROVED:	Dy Mun	DATE:	3-3-16
	Oil Conservation Commission		
	Subject to like approval by the		
	Area Oil and Gas Supervisor and the		
	Commsssioner of public Lands		

The foregoing approvals are for the 1996 Plan of Development for the Cox Canyon Unit I, Sec. No. 946, San Juan County, New Mexico.

WORKING INTEREST OWNERS

COX CANYON UNIT

Amoco Production Company Attn: Bob Wilbanks P. O. Box 800 Denver, CO 80202

Vastar Resources Attn: Jacob Thomas 15375 Memorial Dr. Houston, Tx 77079

Coastal Oil & Gas Corporation Attn: Dwayne Jammal 9 Greenway Plaza, RM #1582 Houston, TX 77046

Conoco Inc.
Land Supervisor
10 Conoco Plaza
10 Desta Dr., #100W
Midland, TX 79705-4500

WILLIAMS PRODUCTION COMPANY ONE OF THE WILLIAMS COMPANIES A

P.O.BOX 58900 SALT LAKE CITY, UTAH 84158-0900

March 16, 1995

#36/

Assistant District Manager, Minerals **Bureau of Land Management** Farmington Resource Area 1235 La Plata Highway Farmington, NM 87401

Mr. Floyd O. Prando Commissioner of Public Lands State of New Mexico P O Box 1148 Santa Fe, NM 87504-1148

Mr. William J. LeMay Oil Conservative Commission State of New Mexico 310 Old Santa Fe Trail, Room 206 Santa Fe, NM 87503

RE:

COX CANYON UNIT I, SEC. NO. 946 SAN JUAN COUNTY, NEW MEXICO 1995 PLAN OF DEVELOPMENT

Gentlemen:

By letter dated February 16, 1994, Northwest Pipeline Corporation, as Unit Operator, filed the 1994 Plan of Development for the referenced Unit. The plan of Development indicated that no wells would be drilled during 1994 in the Unit.

As of this date, the total number of wells drilled in the Cox Canyon Unit on acreage committed to the Unit is as follows:

Fruitland Coal, undetermined	4
Pictured Cliffs, commercial	18
Mesaverde, commercial	<u>20</u>
TOTAL	42

COX CANYON UNIT I, SEC NO. 946 PAGE 2

The Participating Areas which have been established in the Cox Canyon Unit are as follows:

Formation
Pictured Cliffs
Mesaverde

Revision Fifth **Effective**

Initial

October 1, 1977 July 23, 1953

Effective March 12, 1995 the Bureau of Land Management approved the change of the Unit Operator from Northwest Pipeline Corporation to Williams Production Company.

Pursuant to Section 10 of the Cox Canyon Unit Agreement, Williams Production Company, as Unit Operator, has contacted all of the Working Interest Owners and has received the necessary concurrence to propose a Plan of Development providing for the drilling of no wells during 1995.

Williams Production Company, as Unit Operator, will drill any offset wells that may be required to prevent drainage of unitized substances and any other wells deemed necessary or which are requested by the Unit Operator or the Working Interest Owners.

If this Plan of Development is acceptable, please signify your approval as required under Section 10 of the Unit Agreement in the space provided on the enclosed sheet and return an approved copy to Williams Production Company.

Copies of this Plan of Development are being sent to the Working Interest Owners as shown on the enclosed sheet.

Sincerely,

Williams Production Company

Darrell L. Gillen, Manager Leasehold Properties

Daniel Lbulla

DLG:jw Enclosure

cc:

Working Interest Owners

M. J. Turnbaugh

Cox Canyon Unit I Sec. No. 946 PAGE 3

APPROVED:	Assistant District Manager, Minerals Bureau of Land Management	DATE:
	Subject to like approval by the Commissioner of Public Lands and the Oil Conservation Commission	
APPROVED:	Commissioner of Public Lands Subject to like approval by the Area Oil and Gas Supervisor and the Oil Conservation Commission	DATE:
APPROVED:	Oil Conservation Commission Subject to like approval by the Area Oil and Gas Supervisor and the Commissioner of Public Lands	DATE: <u>3/29/95</u>

The foregoing approvals are for the 1995 Plan of Development for the Cox Canyon Unit I, Sec. No. 946, San Juan County, New Mexico.

Cox Canyon Unit I Sec. No. 946 PAGE 4

WORKING INTEREST OWNERS COX CANYON

AMOCO PRODUCTION COMPANY ATTN JOHN HASCHE 1670 BROADWAY P O BOX 800 DENVER CO 80201

VASTAR RESOURCES INC ATTN CARRIE SHULL 15375 MEMORIAL DRIVE HOUSTON TX 77079

COASTAL OIL & GAS CORPORATION ATTN: B J YOUNG P O BOX 749 DENVER CO 80201 0749

CONOCO INC LAND SUPERVISOR 3817 NW EXPRESSWAY OKLAHOMA CITY OK 73112



State of New Mexico Commissioner of Public Lands

RAY POWELL, M.S., D.V.M. COMMISSIONER

310 OLD SANTA FE TRAIL P.O. BOX 1148 SANTA FE, NEW MEXICO 87504-1148 (505) 827-5760 FAX (505) 827-5766

SLO REF NO. OG-1369

March 21, 1994

Northwest Pipeline Corporation P.O. Box 58900 Salt Lake City, Utah 84158-0900

Attn: Mr. Darrell L. Gillen

Re: 1994 Plan of Development

Cox Canyon Unit

San Juan County, New Mexico

Gentlemen:

The Commissioner of Public Lands has this date approved the above captioned Plan of Development. Our approval is subject to like approval by all other appropriate agencies.

The possibility of drainage by wells outside of the Unit Area and the need for further development of the unit may exist. You will be contacted at a later date regarding these possibilities.

If you have any questions, or if we may be of further help, please contact Pete Martinez at (505) 827-5791.

Very truly yours,

RAY B. POWELL, M.S., D.V.M. COMMISSIONER OF PUBLIC LANDS

BY: FLOYD (O) name FLOYD O. PRANDO, Director Oil and Gas Division (505) 827-5744

RBP/FOP/pm

cc: OCD-Roy Johnson

BLM

P.O. BOX 58900 SALT LAKE CITY, UTAH 84158-0900 801-583-8800 FAX: (801) 584-6483

February 16, 1994

Assistant District Manager, Minerals Bureau of Land Management Farmington Resource Area 1235 La Plata Highway Farmington, NM 87401

Mr. Floyd O. Prando Commissioner of Public Lands State of New Mexico P O Box 1148 Santa Fe, NM 87504-1148

Mr. William J. LeMay Oil Conservative Commission State of New Mexico 310 Old Santa Fe Trail, Room 206 Santa Fe, NM 87503

RE:

COX CANYON UNIT I, SEC. NO. 946 SAN JUAN COUNTY, NEW MEXICO 1994 PLAN OF DEVELOPMENT

Gentlemen:

By letter dated February 16, 1993, Northwest Pipeline Corporation, as Unit Operator, filed the 1993 Plan of Development for the referenced Unit. The plan of Development indicated that no wells would be drilled during 1993 in the Unit.

As of this date, the total number of wells drilled in the Cox Canyon Unit on acreage committed to the Unit is as follows:

Fruitland Coal, undetermined	4
Pictured Cliffs, commercial	18
Mesaverde, commercial	<u>20</u>
TOTAL	42

WPTEXT\MVH\L94018

COX CANYON UNIT I, SEC NO. 946 PAGE 2

The Participating Areas which have been established in the Cox Canyon Unit are as follows:

FormationRevisionEffectivePictured CliffsFifthOctober 1, 1977MesaverdeInitialJuly 23, 1953

Pursuant to Section 10 of the Cox Canyon Unit Agreement, Northwest Pipeline Corporation, as Unit Operator, has contacted all of the Working Interest Owners and has received the necessary concurrence to propose a Plan of Development providing for the drilling of no wells during 1994.

Northwest Pipeline Corporation, as Unit Operator, will drill any offset wells that may be required to prevent drainage of unitized substances and any other wells deemed necessary or which are requested by the Unit Operator or the Working Interest Owners.

If this Plan of Development is acceptable, please signify your approval as required under Section 10 of the Unit Agreement in the space provided on the enclosed sheet and return an approved copy to Northwest Pipeline Corporation.

Copies of this Plan of Development are being sent to the Working Interest Owners as shown on the enclosed sheet.

Sincerely,

Northwest Pipeline Corporation

Darrell L. Gillen, Manager Leasehold Properties

DLG:jw Enclosure

cc: Working Interest Owners

M. J. Turnbaugh

APPROVED:	Assistant District Manager, Minerals Bureau of Land Management Subject to like approval by the Commissioner of Public Lands and the Oil Conservation Commission	DATE:
APPROVED:	Commissioner of Public Lands Subject to like approval by the Area Oil and Gas Supervisor and the Oil Conservation Commission	DATE:
APPROVED:	Oil Conservation Commission Subject to like approval by the Area Oil and Gas Supervisor and the	DATE: 3/4/84

The foregoing approvals are for the 1994 Plan of Development for the Cox Canyon Unit I, Sec. No. 946, San Juan, New Mexico.

Commissioner of Public Lands

WORKING INTEREST OWNERS COX CANYON

AMOCO PRODUCTION COMPANY SOUTHERN DIVISION PRODUCTION MANAGER 1670 BROADWAY P O BOX 800 DENVER CO 80201

ATLANTIC RICHFIELD COMPANY JOINT INTEREST SUPERINTENDENT P O BOX 800 MIDLAND TX 79702

COASTAL OIL & GAS CORPORATION ATTN: MR JOHN R KENNEDY P O BOX 749 DENVER CO 80201 0749

CONOCO INC LAND SUPERVISOR 10 CONOCO PLAZA 10 DESTA DRIVE SUITE 100W MIDLAND TX 79705 4500



State of New Mexico

OFFICE OF THE

Commissioner of Public Lands

Santa Te

P.O. BOX 1148 SANTA FE, NEW MEXICO 87504-1148

SLO REF NO. OG-1254

March 11, 1993

Northwest Pipeline Corporation P.O. Box 8900 Salt Lake City, Utah 84108-0900

Attn: Mr. Darrell L. Gillen

Re: 1993 Plan of Development

Cox Canyon Unit

San Juan County, New Mexico

Gentlemen:

The Commissioner of Public Lands has this date approved the above captioned Plan of Development. Our approval is subject to like approval by all other appropriate agencies.

The possibility of drainage by wells outside of the Unit Area and the need for further development of the unit may exist. You will be contacted at a later date regarding these possibilities.

If you have any questions, or if we may be of further help, please contact Pete Martinez at (505) 827-5791.

Very truly yours,

JIM BACA

COMMISSIONER OF PUBLIC LANDS

BY: Poyl (Thank FLOYD O. PRANDO, Director

Oil and Gas Division

(505) 827-5744

JB/FOP/pm cc: OCD BLM P O BOX 8900 SALT LAKE CITY, UTAH 84108-0900 801-583-8800

February 16, 1993

PE PED

03 FE- 15 AM 9 15

Assistant District Manager, Minerals Bureau of Land Management Farmington Resource Area 1235 La Plata Highway Farmington, NM 87401

Mr. Floyd O. Prando Commissioner of Public Lands State of New Mexico P. O. Box 1148 Santa Fe, NM 87504-1148

Mr. William J. LeMay
Oil Conservation Commission
State of New Mexico
310 Old Santa Fe Trail, Room 206
Santa Fe, NM 87503

RE:

COX CANYON UNIT I, SEC. NO. 946 SAN JUAN COUNTY, NEW MEXICO 1993 PLAN OF DEVELOPMENT

Gentlemen:

By letter dated February 19, 1992, Northwest Pipeline Corporation, as Unit Operator, filed the 1992 Plan of Development for the referenced unit. The Plan of Development indicated that four Fruitland Coal formation wells would be drilled during 1992 in the Unit. The Cox Canyon #204, #205, #206, and #207 were not drilled and will be dropped from the 1993 Plan of Development for the Cox Canyon Unit.

As of this date, the total number of wells drilled in the Cox Canyon Unit on acreage committed to the Unit is as follows:

Fruitland Coal, undetermined	4
Pictured Cliffs, commercial	18
Mesaverde, commercial	<u>20</u>
TOTAL	42

Cox Canyon Unit I, Sec. No. 946 February 12, 1993 Page 2

The Participating Areas which have been established in the Cox Canyon Unit are as follows:

<u>Formation</u>	Revision	<u>Effective</u>
Pictured Cliffs	Fifth	October 1, 1977
Mesaverde	Initial	July 23, 1953

Pursuant to Section 10 of the Cox Canyon Unit Agreement, Northwest Pipeline Corporation, as Unit Operator, has contacted all of the Working Interest Owners and has received the necessary concurrence to propose a Plan of Development providing for the drilling of no wells during 1993.

Northwest Pipeline Corporation, as Unit Operator, will drill any offset wells that may be required to prevent drainage of unitized substances and any other wells deemed necessary or which are requested by the Unit Operator or the Working Interest Owners.

If this Plan of Development is acceptable, please signify your approval as required under Section 10 of the Unit Agreement in the space provided on the enclosed sheet and return an approved copy to Northwest Pipeline Corporation.

Copies of this Plan of Development are being sent to the Working Interest Owners as shown on the enclosed sheet.

Sincerely,

NORTHWEST PIPELINE CORPORATION

Darrell L. Gillen, Supervisor Leasehold Properties

DLG:jjw

CC:

Enclosure

Working Interest Owners

W. O. Curtis M. J. Turnbaugh

\uptext\dig\L93034

Cox Canyon Unit I, Sec. No. 946 February 12, 1993 Page 3

APPROVED:		DATE:
	Assistant District Manager, Minerals Bureau of Land Management Subject to like approval by the Commissioner of Public Lands and the Oil Conservation Commission	
APPROVED:	Commissioner of Bublic Lands	DATE:
	Commissioner of Public Lands Subject to like approval by the Area Oil and Gas Supervisor and the Oil Conservation Commission	
APPROVED:	Ly Elgina	DATE: 3-8-93
	Oil Conservation Commission Subject to like approval by the Area Oil and Gas Supervisor and the Commissioner of Public Lands	

The foregoing approvals are for the 1993 Plan of Development for the Cox Canyon Unit I, Sec. No. 946, San Juan County, New Mexico.

Cox Canyon Unit I, Sec. No. 946 February 12, 1993 Page 4

WORKING INTEREST OWNERS

COX CANYON UNIT

AMOCO PRODUCTION COMPANY SOUTHERN DIVISION, PRODUCTION MANAGER 1670 BROADWAY P O BOX 800 DENVER CO 80201

ATLANTIC RICHFIELD COMPANY JOINT INTEREST SUPERINTENDENT P O BOX 1610 MIDLAND TX 79702

COASTAL OIL & GAS CORPORATION ATTN: MR JOHN R KENNEDY P O BOX 749 DENVER CO 80201 0749

CONOCO INC LAND SUPERVISOR 3817 NW EXPRESSWAY OKLAHOMA CITY OK 73112

#361



P.O. BOX 58900 SALT LAKE CITY, UTAH 84158-0900 801-583-8800 FAX: (801) 584-6483

February 19, 1992

Assistant District Manager, Minerals Bureau of Land Management Farmington Resource Area 1235 La Plata Highway Farmington NM 87401

State of New Mexico Commissioner of Public Lands ATTN: Mr. Floyd O. Prando P.O. Box 1148 Santa Fe NM 87504-1148

State of New Mexico
Oil Conservation Commission
ATTN: Mr. William J. LeMay
310 Old Santa Fe Trail, Room 206
Santa Fe NM 87503

Re: Cox Canyon Unit I, Sec. No. 946 San Juan County, New Mexico 1992 Plan of Development

Gentlemen:

By letter dated March 26, 1992, Northwest Pipeline Corporation, as Unit Operator, filed the 1991 Plan of Development for the referenced unit. The Plan of Development indicated that four Fruitland Coal formation wells would be drilled during 1991 in the Unit. The Cox Canyon Unit #204, #205, #206, and #207 were not drilled and will be carried over to the 1992 Plan of Development for the Cox Canyon Unit.

As of this date, the total number of wells drilled in the Cox Canyon Unit on acreage committed to the unit is as follows:

Assistant District Manager, Minerals Commissioner of Public Lands Oil Conservation Commission February 19, 1992 page 2

Fruitland Coal, undetermined	4
Pictured Cliffs, commercial	18 <u>20</u>
Mesaverde, commercial	
TOTAL	42

The Participating Areas which have been established in the Cox Canyon Unit are as follows:

<u>Formation</u>	Revision	<u>Effective</u>
Pictured Cliffs	Fifth	October 1, 1977
Mesaverde	Initial	July 23, 1953

Pursuant to Section 10 of the Cox Canyon Unit Agreement, Northwest Pipeline Corporation, as Unit Operator, has contacted all of the Working Interest Owners and has received the necessary concurrence to propose the drilling of the following wells during the calendar year 1992:

Well No.	Drilling Block	<u>Formation</u>
Cox Canyon Unit #204* Cox Canyon Unit #205* Cox Canyon Unit #206* Cox Canyon Unit #207*	W/2 Sec. 17, T32N, R11W E/2 Sec. 20, T32N, R11W E/2 Sec. 21, T32N, R11W W/2 Sec. 21, T32N, R11W	Fruitland Coal Fruitland Coal Fruitland Coal Fruitland Coal

^{*}Carried over from 1991 Plan of Development.

Northwest Pipeline Corporation, as Unit Operator, will drill any offset wells that may be required to prevent drainage of unitized substances and any other wells deemed necessary or which are requested by the Unit Operator or the Working Interest Owners.

If this Plan of Development is acceptable, please signify your approval as required under Section 10 of the Unit Agreement in the space provided on the attached sheet and return an approved copy to Northwest Pipeline Corporation.

Assistant District Manager, Minerals Commissioner of Public Lands Oil Conservation Committee February 19, 1992 page 3

Copies of this Plan of Development are being sent to the Working Interest Owners as shown on the attached sheet.

Sincerely,

1

NORTHWEST PIPELINE CORPORATION

Darrell L. Gillen Land Manager

DLG: dpg FN:L92032.DLG

cc:

Attachment

Working Interest Owners

W.O. Curtis P.C. Thompson Assistant District Manager, Minerals Commissioner of Public Lands Oil Conservation Committee February 19, 1992 page 4

APPROVED		DATE		
	Assistant District Manager, Minerals Bureau of Land Management Subject to like approval by the Commissioner of Public Lands and the Oil Conservation Commission	_		
APPROVED		DATE		
	Commissioner of Public Lands	-		•
	Subject to like approval by the			
	Area Oil and Gas Supervisor and the Oil Conservation Commission			
	the off conservation commission			
APPROVED	Ty Cohm	DATE	3-13-92	
	Oil Conservation Commission			
	Subject te like approval by the			
	Area Oil and Gas Supervisor and the Commissioner of Public Lands			
	THE COMMISSIONER OF PUBLIC LARGS			

The foregoing approvals are for the 1992 Plan of Development for the Cox Canyon Unit I, Sec. No. 946, San Juan County, New Mexico.

AMOCO PRODUCTION COMPANY
SOUTHERN DIVISION, PRODUCTION MGR.
1670 BROADWAY
P.O. BOX 800
DENVER, CO 80201

ATLANTIC RICHFIELD COMPANY ATTN: JOINT INTEREST SUPERINTENDENT P.O. BOX 1610 MIDLAND, TX 79702

CONOCO INC. UPERVISOR ATTN: LAND SUPERVISOR 3817 N.W. EXPRESSWAY OKLAHOMA CITY, OK 73112 COASTAL OIL & GAS CORP. ATTN: MR. JOHN R. KENNEDY P.O. BOX 749 DENVER, CO 80201-0749

#361



P O BOX 8900 SALT LAKE CITY UTAH 84108-0900 801-583-8800

March 26, 1991

Assistant District Manager, Minerals Bureau of Land Management Farmington Resource Area 1235 La Plata Highway Farmington NM 87401

State of New Mexico Commissioner of Public Lands ATTN: Mr. Floyd O. Prando P.O. Box 1148 Santa Fe NM 87504-1148

State of New Mexico Oil Conservation Commission ATTN: Mr. William J. LeMay 310 Old Santa Fe Trail, Room 206 Santa Fe NM 87503

> Re: Cox Canyon Unit I, Sec. No. 946 San Juan County, New Mexico 1991 Plan of Development

Gentlemen:

By letter dated February 26, 1990 and April 26, 1990, Northwest Pipeline Corporation, as Unit Operator, filed the 1990 Plan of Development and supplemental 1990 Plan of Development for the referenced unit. The Plan of Development indicated that eight Fruitland Coal formation wells would be drilled during 1990 in the Unit. The Cox Canyon Unit #200, #201, #202, and #203 wells were drilled on a timely basis. The Cox Canyon Unit #204, #205, #206, and #207 were not drilled and will be carried over to the 1991 Plan of Development for the Cox Canyon Unit.

As of this date, the total number of wells drilled in the Cox Canyon Unit on acreage committed to the unit is as follows:

Assistant District Manager, Minerals Commissioner of Public Lands Oil Conservation Commission March 26, 1991 page 2

Fruitland Coal, undetermined	4
Pictured Cliffs, commercial	18
Mesaverde, commercial	<u>20</u>
TOTAL	42

The Participating Areas which have been established in the Cox Canyon Unit are as follows:

Formation	Revision	<u>Effective</u>
Pictured Cliffs	Fifth	October 1, 1977
Mesaverde	Initial	July 23, 1953

Pursuant to Section 10 of the Cox Canyon Unit Agreement, Northwest Pipeline Corporation, as Unit Operator, has contacted all of the Working Interest Owners and has received the necessary concurrence to propose the drilling of the following wells during the calendar year 1991:

Well No.	Drilling Block	<u>Formation</u>
Cox Canyon Unit #204*	W/2 Sec. 17, T32N, R11W	Fruitland Coal
Cox Canyon Unit #205*	E/2 Sec. 20, T32N, R11W	Fruitland Coal
Cox Canyon Unit #206*	E/2 Sec. 21, T32N, R11W	Fruitland Coal
Cox Canyon Unit #207*	W/2 Sec. 21, T32N, R11W	Fruitland Coal

^{*}Carried over from 1990 Plan of Development.

Northwest Pipeline Corporation, as Unit Operator, will drill any offset wells that may be required to prevent drainage of unitized substances and any other wells deemed necessary or which are requested by the Unit Operator or the Working Interest Owners.

If this Plan of Development is acceptable, please signify your approval as required under Section 10 of the Unit Agreement in the space provided on the attached sheet and return an approved copy to Northwest Pipeline Corporation.

Assistant District Manager, Minerals Commissioner of Public Lands Oil Conservation Committee March 26, 1991 page 3

Copies of this Plan of Development are being sent to the Working Interest Owners as shown on the attached sheet.

Sincerely,

NORTHWEST PIPELINE CORPORATION

Danell Lhiller Darrell L. Gillen

Land Manager

DLG:jb1

Attachment

cc: Working Interest Owners

W.O. Curtis
P.C. Thompson

Assistant District Manager, Minerals Commissioner of Public Lands Oil Conservation Committee March 26, 1991 page 4

APPROVED		DATE	
	Assistant District Manager, Minerals Bureau of Land Management Subject to like approval by the Commissioner of Public Lands and the Oil Conservation Commission		
APPROVED		DATE	
	Commissioner of Public Lands		
	Subject to like approval by the		
	Area Oil and Gas Supervisor and		
	the Oil Conservation Commission		
	(.)a\		
APPROVED	Ty Eldhum	DATE _	4-8-91
	Oil Conservation Commission		
	Subject to like approval by the		
	Area Oil and Gas Supervisor and		
	the Commissioner of Public Lands		

The foregoing approvals are for the 1991 Plan of Development for the Cox Canyon Unit I, Sec. No. 946, San Juan County, New Mexico.

AMOCO PRODUCTION COMPANY SOUTHERN DIVISION, PRODUCTION MGR. 1670 BROADWAY P.O. BOX 800 DENVER, CO 80201

ATLANTIC RICHFIELD COMPANY ATTN: JOINT INTEREST SUPERINTENDENT P.O. BOX 1610 MIDLAND, TX 79702

COASTAL OIL & GAS CORP.
ATTN: MR. JOHN R. KENNEDV
P.O. BOX 749
DENVER, CO 80201-0749

CONOCO, INC. 3817 NORTHWEST EXPRESSWAY OKLAHOMA CITV, OK 73112



309-89

LAND DEPARTMENT

June 5, 1989

P O BOX 8900 SALT LAKE CITY, UTAH 84108-0899 801-584-7215

Assistant District Manager, Minerals Bureau of Land Management 425 Montano, N.E. Albuquerque, NM 87107

State of New Mexico Commissioner of Public Lands Attn: Mr. Floyd O. Prando P.O. Box 1148 Santa Fe. NM 87504-1148

State of New Mexico
Oil Conservation Commission
Attn: Mr. William J. LeMay
310 Old Santa Fe Trail, Room 206
Santa Fe, NM 87503

Re: Cox Canyon Unit I, Sec. No. 946 San Juan County, New Mexico 1989 Drilling Program

Gentlemen:

The 1989 Drilling Program filed by letter dated March 3, 1989, for the Cox Canyon Unit has been approved by the regulatory agencies as follows:

Bureau of Land Management 5/10/89 Commissioner of Public Lands 4/3/89 Oil Conservation Commission 3/13/89

Copies of this letter are being sent to the Working Interest Owners shown on the attached sheet.

Sincerely,

NORTHWEST PIPELINE CORPORATION

#361

Darrell L. Gillen Land Manager

DLG:cg Attachment

cc: Working Interest Owners

W. O. Curtis
P. C. Thompson

295 CHIPETA MAY SALF LAKE CITY UTAH 84108

ATLANTIC RICHFIELD COMPANY
ALTN: JOINT INTEREST SUPERINTENDENT
P.O. BOX 1610
MIDLAND, TX 79702

COASTAL OIL & GAS CORP.
ATTN: MR. JOHN R. KENNEDV
P.O. BOX 749
DENVER, CO 80201-0749

CONOCO, INC. P.O. BOX 460 HOBBS, NM 88241 0460

TENNECO OTE COMPANY ATTN: JOINT INTEREST DEPARTMENT P.O. BOX 3249 ENGLEWOOD, CO 80155

State of New Mexico





Commissioner of Public Lands

P.O. BOX 1148 SANTA FE, NEW MEXICO B7504-1148

April 4, 1989

#361

Northwest Pipeline Corporation

P.O. Box 8900

Salt Lake City, Utah 84108-0899

ATTN: Darrell L. Gillen

RE: 1989 Plan of Development

Cox Canyon Unit

San Juan County, New Mexico

Gentlemen:

The Commissioner of Public Lands has this date approved the above captioned 1989 Plan of Development. Our approval is subject to like approval by all other appropriate agencies.

Enclosed is a copy for your files.

If we may be of further help, please do not hesitate to contact us.

Very truly yours,

W.R. HUMPHRIES

COMMISSIONER OF PUBLIC LANDS

BY:

FLOYD O. PRANDO, Director Oil and Gas Division (505) 827-5744

cc:OCD BLM

NORTHWEST PIPELINE CORPORATION ONE OF THE WILLIAMS COMPANIES

98-89


PO BOX 8900 SALT LAKE CITY, UTAH 84108-0899 801-584-7215

March 3, 1989

Assistant District Manager, Minerals Bureau of Land Management 425 Montano, N.E. Albuquerque, NM 87107

State of New Mexico Commissioner of Public Lands Attn: Mr. Floyd O. Prando P.O. Box 1148 Santa Fe, NM 87504-1148

State of New Mexico Oil Conservation Commission Attn: Mr. William J. LeMay 310 Old Santa Fe Trail, Room 206 Santa Fe, NM 87503



Re: Cox Canyon Unit I, Sec. No. 946 San Juan County, New Mexico 1989 Drilling Program

Gentlemen:

LAND DEPARTMENT

By letter dated April 13, 1988, Northwest Pipeline Corporation, as Unit Operator, filed a Drilling Program for the referenced Unit. The Drilling Program indicated that no additional wells would be drilled during 1988 in the Unit.

As of this date, the total number of wells drilled in the Cox Canyon Unit on acreage committed to the unit is as follows:

Pictured Cliffs, commercial Mesaverde, commercial		18 <u>20</u>
	TOTAL	38

The Participating Areas which have been established in the Cox Canyon Unit are as follows:

Formation	Revision	<u>Effective</u>
Pictured Cliffs	Fifth	October 1, 1977
Mesaverde	Initial	July 23, 1953

295 CHIPETA WAY SALT LAKE CITY, UTAH 84108

Assistant District Manager, Minerals Commissioner of Public Lands Oil Conservation Commission March 3, 1989 Page 2

Pursuant to the Bureau of Land Management's new requirements to provide maps and the latest geologic interpretations of each of the Participating Areas within the unit, and our discussions with Robert Kent and Gail Keller of BLM, it was agreed that new maps are not required at this time due to the fact that Northwest Pipeline Corporation has provided maps for the Participating Areas listed above at the time of application, and there have been no changes to the Participating Areas listed. Additionally, the geology of the San Juan Basin is well established, therefore as agreed, we are not including our geologic interpretations.

Attached is a production history of each Participating Area within the Cox Canyon Unit area.

Pursuant to Section 10 of the Cox Canyon Unit Agreement, Northwest Pipeline Corporation is submitting a Drilling Program for the calendar year 1989. No additional wells are proposed to be drilled during 1989.

All of the Working Interest Owners have been contacted and this Drilling Program reflects the desires of a majority of the Working Interest Owners. Northwest Pipeline Corporation, as Unit Operator, and the Working Interest Owners believe that all current obligations have been satisfied.

Northwest Pipeline Corporation, as Unit Operator, will drill any offset wells that may be required to prevent drainage of unitized substances and any other wells deemed necessary or which are requested by the Unit Operator or the Working Interest Owners.

If this Drilling Program is acceptable, please signify your approval as required under Section 10 of the Unit Agreement in the space provided on the attached sheet and return an approved copy to Northwest Pipeline Corporation.

Copies of this Drilling Program are being sent to the Working Interest Owners as shown on the attached sheet.

Sincerely,

NORTHWEST PIPELINE CORPORATION

Darell J. Gillen
Darrell L. Gillen

Land Manager

DLG:cg Attachment

cc: Working Interest Owners

W. O. Curtis P. C. Thompson Assistant District Manager, Minerals Commissioner of Public Lands Oil Conservation Commission March 3, 1989 Page 3

APPROVED		DATE
	Assistant District Manager, Minerals	
	Bureau of Land Management	
	Subject to like approval by the	
	Commissioner of Public Lands and the	
	Oil Conservation Commission	
APPROVED		DATE
	Commissioner of Public Lands	
	Subject to like approval by the	
	Area Oil and Gas Supervisor and	
	the Oil Conservation Commission	
	1/00//	
	(X) ()	J.19 U9
APPROVED	19CHThum	DATE 3~13-89
	Oil Consérvation Commission	
	Subject to like approval by the	
	Area Oil and Gas Supervisor and	
	the Commissioner of Public Lands	

The foregoing approvals are for the 1989 Drilling Program for the Cox Canyon Unit I, Sec. No. 946, San Juan County, New Mexico.

ATLANTIC RICHFIELD COMPANY ATTN: JOINT INTEREST SUPERINTENDENT P.O. BOX 1610 MIDLAND, TX 79702

COASTAL OIL & GAS CORP.
ATTN: MR. JOHN R. KENNEDV
P.O. BOX 749
DENVER, CO 80201-0749

CONOCO, INC. P.O. BOX 460 HOBBS, NM 88241-0460 TENNECO OIL COMPANY ATTN: JOINT INTEREST DEPARTMENT P.O. BOX 3249 ENGLEWOOD, CO 80155

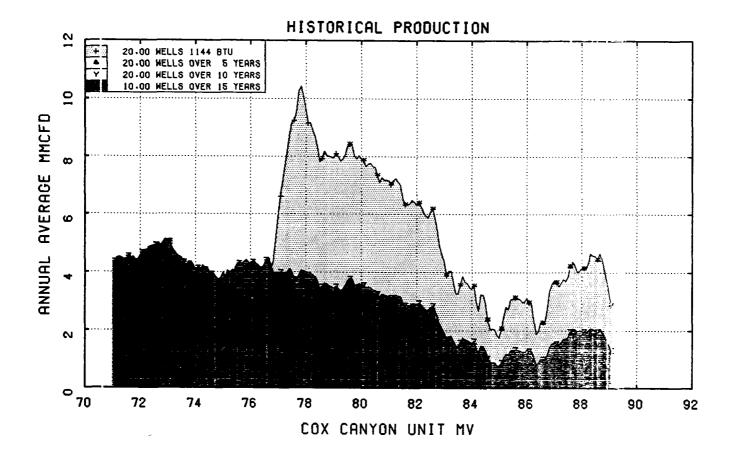
NORTHWEST PIPELINE CORPORATION RESERVOIR ENGINEERING HISTORY FILE EXTRACT @ 14.73 PSIA COX CANYON MESA VERDE

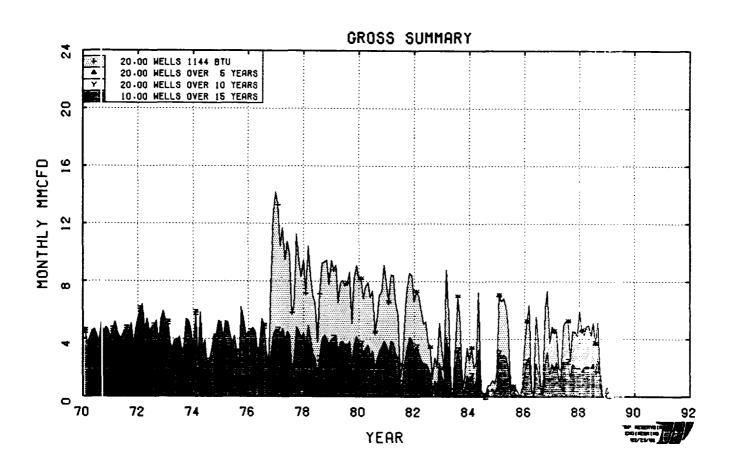
	G DAVS 0 0 0 0 0 0 0 0 0 0 0 0 0 0 0 0 0 0 0	DAV DAY 15.	13. 13. 13. 10. 10. 10. 6.	3 6
	197 PSI 26 26 31 28 28 28 28 28 28	198 198 198 304 30	221 333 333 323 333 333 333 333 333 333	35
	MCF 411872 292387 362857 2842657 2934066 293416 181193 191193 191193 293582 293582 293582 2935879	707 MC 943 619 619)4 <u>0</u> 6-20000141 04 1	4348
	×0000000000000000000000000000000000000	> • • •	0 0 0 0 0 0 0 0 0 0 0 0 0 0 0 0 0 0 0	133
	9767 876 0 0 0 0 0 0 0 0 0	0 882 11G 772 665	279 279 286 301 308 308 308 298 298 285 285 285 286 286 286 313 313 323	292
	MCF 139531 133632 141022 99072 99072 107487 161772 152403 86667 72866 239052 376223 439301	MCF MCF	MCF 158048 15289 158048	1194218
	×000000000000	· · · · · ·	A C C C C C C C C C C C C C C C C C C C	160
	2526 000 000 000 000 000 000 000	0 8448	2554 3321 3321 3321 3321 2331 234 2356 2367 2367 2367 2367 2367 2367 2367 236	280
	MCF F 114211 146319 160218 128920 1725547 95730 61078 165309 125939 125939 125939	MCF 2385 7379	MCF	1513017
	%0000000000000000000000000000000000000	★ 1000	20.22 20.22 20.23	140
000 984 4	450 00 00 00 00 00 00 00 00 00 00	0 11G 146 146	250 260 260 260 260 260 260 260 260 260 26	288
= 57010. = -57010.	MCF P 181148 63355 181327 97222 12111 59163 76978 99147 129465 133500 157648	MCF 89463 36280	23/814 213368 220153 137665 172420 212499 225013 273741 242925 2614039 177221 177221 172997 116936 20873 176228 227340 110850 150145	1352582
MMCF	¥0000000000000000000000000000000000000	₹	2 2 2 2 2 2 2 3 3 3 3 3 3 3 3 3 3 3 3 3	143
IVE	0 0 0 0 0 0 0 0 0 0 0 0 0 0 0 0 0 0 0	0 979 816 256 261	2563 2 2 2 2 2 2 2 2 2 2 2 2 2 2 2 2 2 2 2	
INITIAL CUMULATIVE REMAINING.	MCF P 160115 102289 99869 117724 1224083 95970 106990 162392 162392 132667	8538 8538 7314 7314 0186	235721 230236 243709 267914 151545 25154191 2725491 2725491 272543 251255 MCF P 2119915 185894 141744 141744 141744 17799 10292 10292 105245	1132
24 4 5 5 5 4 4 5 6 7 5 6	¥000000000000000000000000000000000000		8.5 4.	=
1. 6.0	.S16 0	978 274 270	2893 2969 2979 3352 207 207 207 207 207 207 207 207 207 20	305
SUMMARY = BTU/SCF = GRAVITY =	1 2 2 4 2 8 4 5 5 5 5 5 5 5 5 5 5 5 5 5 5 5 5 5 5	6525 6525 22863 6044	210433 201396 112310 221566 286884 281151 293201 293201 292752 296678 104233 56607 73709 216617 16234 4019 4019 4181 221653 25053 35059 27350	:
WELLS IN S AVERAGE BT AVERAGE GR R.L. RATIO	MAN	MONTH FEB	MANULU I I I I I I I I I I I I I I I I I I	TOTALS

NORTHWEST PIPELINE CORPORATION RESERVOIR ENGINEERING HISTORY FILE EXTRACT @ 14.73 PSIA COX CANYON MESA VERDE

U53N0580 JANUARY 1989 WED FEBRUARY 22, 1989 7:49:42 AM

7 MAX PSIG 0 0 0 0 0 0 0 0 0 0 0 0 0 0 0 0 0 0 0	466	8 D D D D D D D D D D D D D D D D D D D	432
WELLS WELLS FLOWING 19 19 19 19 18 18 19 19	19	WELLS FLOWING 20 20 20 20 20 20 20 10 14 19 WELLS FLOWING	8
76 MAX PSIG 0 0 0 0 0 0 0 0	0	x	400
WELLS FLOWING 10 10 10 10 10 10 10 10 10	19	WELLS FLOWING 20 20 20 20 20 20 20 20 19 19 19 19 19 19	20
D MA	0	MAX PSIG 287 2297 2297 3313 3328 3338 3338 3328 3338 3338 3343 3343	376
WELLS FLOWING 10 10 10 10 10 10 10 10	10	WELLS WELLS 20 20 20 20 20 20 18 17 17 17 18 20 20 20 20 20 20 20 20 20 20 20 20 20	20
A M M M M M M M M M M M M M M M M M M M	0	0	373
WELLS PLOWING OWIN	6	o	20
E S S S S S S S S S S S S S S S S S S S	0	9 MAX	337
WELLS WELLS FLOWING 9 7 7 8 8 8 8 9 9	0	WELLS FLOWING 20 20 20 20 20 20 20 20 20 20 20 20 20	20
2 M	0	P M M M M M M M M M M M M M M M M M M M	535
WELLS WELLS FLOWING OG OG OG OG OG OG OG OG OG OG OG OG OG	6	WELLS FLOWING 19 19 19 19 19 20 20 20 20 20 20 20 20 20 13 13 13 13 19 19 19 19 11 11 11 11 11 11 11 11 11	18
M ON ON ON ON ON ON ON ON ON ON ON ON ON	TOTALS	MONTH TOUR APR REPORT TOUR APPR REPORT TOUR TOUR TOUR TOUR TOUR TOUR TOUR T	TOTALS





U53N0580 JANUARY 1989 WED FEBRUARY 22, 1989 7:39:33 AM

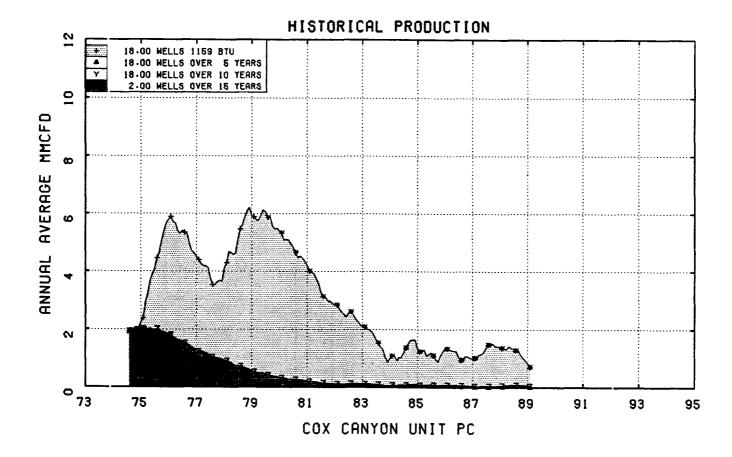
NORTHWEST PIPELINE CORPORATION RESERVOIR ENGINEERING HISTORY FILE EXTRACT @ 14.73 PSIA COX CANVON PICTURED CLIFFS

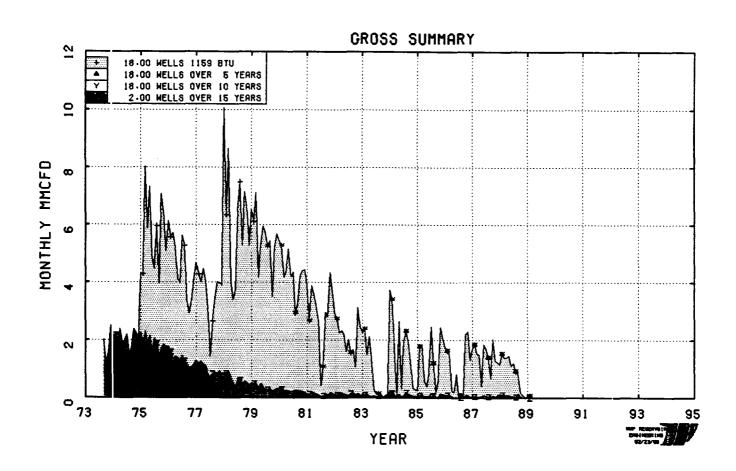
	DAY 3 3 3 2 4 6 0 0 0 0 0 0 0 0 0 0 0 0 0 0 0 0 0 0		25
	PSIG 000000000000000000000000000000000000		336
	MCF 132763 11189681 138681 120994 96414 43054 120708 123703 117249 312104	4444 10 10 10 10 10 10 10	1873
	A 0 0 0 0 0 0 0 0 0 0 0 0 0 0 0 0 0 0 0	DAVS 222:23 221:0	210
	\$15000000000000000000000000000000000000	2598	288
	MCF 173221 160058 161691 124718 122870 163623 104487 16489 104489 125149 145242	8 0 0 0 0 0 0 0 0 0 0 0 0 0 0 0 0 0 0 0	306365
	W0000000000000000000000000000000000000	DAYS 188.6 224.9 226.5 230.0 230.0 230.0 230.0 240.0 240.0 240.0	269
	818 818 818 818 818 818 818 818 818 818		276
	MCF 132891 224818 182270 219747 152581 134187 122997 212285 199979 151986	01 0826 0 0 0 0 0 0 0 0 0 0 0 0 0 0 0 0 0 0 0	505208
	× 0 0 0 0 0 0 0 0 0 0 0 0 0 0 0 0 0 0 0		201
.000 .728 .728	4784 2000000000000000000000000000000000000	255 255 255 255 255 255 255 255 255 255	279
= 16372 = 16372 = -16372	MCF 67598 53354 73960 56296 61585 65794 46083 53387 71438 69295 59636		364863
MMCF	×0000000000000000000000000000000000000	A800000000000000000000000000000000000	101
IVE	816 0 0 0 0 0 0 0 0 0 0 0		270
INITIAL CUMULATIVE REMAINING.	6653322 A S S S S S S S S S S S S S S S S S S	MCF P 189584 199062 129014 158951 170432 162343 104849 104	490709
18 160 673 0.0	%0000000000000000000000000000000000000	DAVS 221.4 330.5 13.2 10.6 330.5 22.9 22.9 23.1 20.0 20.0 30.0 20.0 20.0 20.0 20.0 20.0	233
. 0	2167 200 00 00 00 00 00 00 00 00	1978 335 335 335 336 336 336 337 227 227 309 309 2292 2292 2293 2293 2293 2294 2294 229	274
IN SUMMARY = E BTU/SCF = E GRAVITY = ATIO	1	MCF 197070 242723 1242723 124200 101738 116442 196099 232513 163253 214573 2155738 203023 2155738 79546 79540 72037 72037 8330	498279
WELLS IN S AVERAGE BT AVERAGE GR R.L. RATIO		MONTH MAYR MARR MARR MARR MARR MARR MARR MARR	TOTALS

NORTHWEST PIPELINE CORPORATION RESERVOIR ENGINEERING HISTORY FILE EXTRACT @ 14.73 PSIA COX CANYON PICTURED CLIFFS

U53N0580 JANUARY 1989 WED FEBRUARY 22, 1989 7:39:33 AM

P S S S S S S S S S S S S S S S S S S S	501	MAX P S I G 3 G S G S G 3 G	336
1977 WELLS FLOW ING 9 9 9 9 9 9 9	17	WELLS FLOWING 18 18 18 2 2 2 2 2 2 2 2 18 18 18 18 18 18 18 18 18 18 18 18 18	
MAA)	0	Z N N N N N N N N N N N N N N N N N N N	391
WELLS WELLS FLOWING 9 9 9 9 9 9 9 9		#ELLS 1982 1982 1983 1984 1988 1984 1984 1984 1984 1985 1	18
8 N N N N N N N N N N N N N N N N N N N	0	MAX PSMAX 2900 2900 2900 3315 3315 3310 3310 3310 3310 3310 33	356
MELLS FLOWING FLOWING B B B B B B B B B B B B B B B B B B B	6 1	WELLS FLOWING 18 18 18 18 18 18 18 18 18 18 18 198 WELLS FLOWING 17 17 17 17 17 17 17 17 17 17 17 17 17	18
4 M M M M M M M M M M M M M M M M M M M	0	86 MAX MAX PS1G 359 308 308 308 308 308 308 308 308	373
197 WELLS FLOWING 2 2 2 2 2 2 2 2 2 2 2 2 2 2 2 2 3 3 4 5 5 5 6 7 7 7 7 7 7 7 7 7 7 7 7 7 7 7 7	5	WELLS FLOWING 18 18 18 18 18 18 18 18 18 18 18 18 18	18
XAN N S S S S S S S S S S S S S S S S S S	0	P M A S S S S S S S S S S S S S S S S S S	334
1973 WELLS FLOWING 0 0 0 0 0 0 1 2 2 2 2	2	WELLS FLOWING 18 18 18 18 18 18 18 18 18 198 WELLS FLOWING 17 17 17 17 18 18 18 18 18	18
2 M M S I W	0	M A A A A A A A A A A A A A A A A A A A	459
WELLS VELLS FLOWING CO	0	WELLS WELLS FLOWING 17 17 17 17 18 18 18 18 18 18 18 18 18 18 11 17 17 17 17 17 18 18	18
M M M M M M M M M M M M M M M M M M M	TOTALS	M A M A B B B B B B B B B B B B B B B B	TOTALS





NORTHWEST PIPELINE CORPORATION ONE OF THE WILLIAMS COMPANIES

370-88

LAND DEPARTMENT

June 8, 1988

P.O. BOX 8900 SALT LAKE CITY, UTAH 84108-0899 801-584-7215

#361

Assistant District Manager, Minerals Bureau of Land Management 425 Montano, N.E. Albuquerque, NM 87107

State of New Mexico Commissioner of Public Lands Attn: Mr. Floyd O. Prando P.O. Box 1148 Santa Fe, NM 87501

State of New Mexico Oil Conservation Commission Attn: Mr. William J. LeMay P.O. Box 2088 Santa Fe, NM 87501

> Re: Cox Canyon Unit I, Sec. No. 946 San Juan County, New Mexico 1988 Drilling Program

Gentlemen:

The 1988 Drilling Program filed on April 13, 1988, for the Cox Canyon Unit has been approved by the Regulatory Agencies as follows:

Bureau of Land Management 5/18/88 Commissioner of Public Lands 4/20/88 Oil Conservation Commission 4/20/88

Copies of this letter are being sent to the Working Interest Owners on the attached list.

Sincerely,

NORTHWEST PIPELINE CORPORATION

Darrell L. Gillen Supervisor, Land/NGPA

DLG/cg Attachment

cc: Working Interest Owners

K. J. Stracke P. C. Thompson

295 CHIPETA WAY SALT LAKE CITY, UTAH 84108

ATLANTIC RICHFIELD COMPANY
ATTN: OUTSIDE OPERATIONS UNIT
P.O. BOX 2819
DALLAS, TX 75221

COASTAL OIL & GAS CORP.
ATTN: MR. JOHN R. KENNEDV
P.O. BOX 749
DENVER, CO 80201-0749

CONOCO, INC. P.O. BOX 460 HOBBS, NM 88241-0460

TENNECO OIL COMPANY ATTN: JOINT INTEREST DEPARTMENT P.O. BOX 3249 ENGLEWOOD, CO 80155

MAY 1 8 1988

Cox Canyon (200) 3180 (015)

Northwest Pipeline Corp. Attn: Earcell L. Cilien P.O. Box 8900 Salt Lake City, Utah 84108

Gentlemen:

Two approved copies of your 1986 Plan of Development for the Cox Canyon Unit area, San Juan County, New Mexico are enclosed. Such plan, proposing no additional wells to be drilled during 1988 was approved this date subject to like approval by the appropriate officials of the State of New Mexico.

Starting with the 1989 Plan of Development, please provide the following information in your annual Plan of Development.

- 1. A summary of operations for the past year which should include up-to-date maps showing the latest geologic interpretations, all wells and participating area boundaries. Should there be no changes from one year to another, reference may be made to the most recent map submitted.
- 2. A list showing the status of all wells.
- 3. Performance curves covering the productive life of each horizon under a participating area, including injectivity curves.
- 4. Your plans for development within the unit area for the next year.
- 5. Pertinent data as to the effectiveness of the enhanced recovery project (if applicable). This information should include data on current and cumulative water injection rates, current and cumulative water, gas, and oil production and current water-oil ratios. A short discussion as to the general progress of the flood and any significant changes in any phase of the project should also be included.

All plans of development are to be filed in triplicate.

The possibility might exist of drainage by wells outside of the unit boundary. You will be contacted at a later date about this possibility.

If you have any questions, please contact Gail Reller at the above address or telephone (505) 761-4503.

Sincerely,

(Orig. Signed) - Sid Vogelpohl

Assistant District Manager Nineral Resources

1

Enclosure

cc:
NH-019
NMOCD, Santa Fe w/o encl.
Comm. of Pub. Lands, Santa Fe w/o encl.
015:GKeller:ag:5/9/88:0016M

NORTHWEST PIPELINE CORPORATION ONE OF THE WILLIAMS COMPANIES

158-88

LAND DEPARTMENT

P O BOX 8900 SALT_AKE CITY_UTAH 84108_0899 801-584-7215

April 13, 1988

Assistant District Manager, Minerals Bureau of Land Management 425 Montano, N.E. Albuquerque, NM 87107

State of New Mexico Commissioner of Public Lands ATTN: Mr. Floyd O. Prando P.O. Box 1148 Santa Fe. NM 87501

State of New Mexico Oil Conservation Commission ATTN: Mr. William J. LeMay P.O. Box 2088 Santa Fe, NM 87501

> Re: Cox Canyon Unit I, Sec. No. 946 San Juan County, New Mexico 1988 Drilling Program

Gentlemen:

By letter dated March 3, 1987, Northwest Pipeline Corporation, as Unit Operator, filed a Drilling Program for the referenced Unit. The Drilling Program indicated that no additional wells would be drilled during 1987 in the Unit.

As of this date, the total number of wells drilled in the Cox Canyon Unit on acreage committed to the unit is as follows:

Pictured Cliffs, commercial Mesaverde, commercial		18 20
	TOTAL	38

Pursuant to Section 10 of the Cox Canyon Unit Agreement, Northwest Pipeline Corporation is submitting a Drilling Program for the callendar year 1988. No additional wells are proposed to be drilled during 1988.

All of the Working Interest Owners have been contacted and this Drilling Program reflects the desires of a majority of the Working Interest Owners. Northwest Pipeline Corporation, as Unit Operator, and the Working Interest Owners believe that all current obligations have been satisfied.

295 CHIPETA WAY SALT LAKE CITY, UTAH 84108

Assistant District Manager, Minerals Commissioner of Public Lands Oil Conservation Commission April 13, 1988 Page 2

Northwest Pipeline Corporation, as Unit Operator, will drill any offset wells that may be required to prevent drainage of unitized substances and any other wells deemed necessary or which are requested by the Unit Operator or the Working Interest Owners.

If this Drilling Program is acceptable, please signify your approval as required under Section 10 of the Unit Agreement in the space provided on the attached sheet and return an approved copy to Northwest Pipeline Corporation.

Copies of this Drilling Program are being sent to the Working Interest Owners as shown on the attached sheet.

Sincerely,

NORTHWEST PIPELINE CORPORATION

Darrell L. Gillen

Supervisor, Land/NGPA

DLG:cg

Attachment

cc: Working Interest Owners

K. J. Stracke P. C. Thompson Assistant District Manager, Minerals Commissioner of Public Lands Oil Conservation Commission April 13, 1988 Page 3

APPROVED		DATE
	Assistant District Manager, Minerals	
	Bureau of Land Management	
	Subject to like approval by the	
	Commissioner of Public Lands and the	
	Oil Conservation Commission	
		2475
APPROVED		DATE
	Commissioner of Public Lands	
	Subject to like approval by the	
	Area Oil and Gas Supervisor and	
	the Oil Conservation Commission	
	$\langle \rangle \circ 1 / \rangle$	
APPROVED	Dos Clohum	DATE 4-20-88
	Oil Conservation Commission	
	Subject to like approval by the	
	Area Oil and Gas Supervisor and	
	the Commissioner of Public Lands	

The foregoing approvals are for the 1988 Drilling Program for the Cox Canyon Unit I, Sec. No. 946, San Juan County, New Mexico.

ATLANTIC RICHFIELD COMPANY
ATTN: OUTSIDE OPERATIONS UNIT
P.O. BOX 2819
DALLAS, TX
75221

COASTAL OIL & GAS CORP.
ATTN: MR. JOHN R. KENNEDV P.O. BOX 749
DENVER, CO BOZOI

CONOCO, INC. P.O. BOX 460 HOBBS, NM 88240

TENNECO OIL COMPANY
ATTN: JOINT INTEREST DEPARTMENT
P.O. BOX 3249
ENGLEWOOD, CO
80155

State of New Mexico



SLO REF NO OG-764

#361

P.O. BOX 1148 SANTA FE, NEW MEXICO 87504-1148

W.R. HUMPHRIES COMMISSIONER

Commissioner of Public Lands

April 20, 1988

Northwest Pipeline Corp. Attn: Mr. Darrell L. Gillen P. O. Box 8700 Salt Lake City, UT 84108-0899

> Re: 1988 Plan of Development Cox Canyon Unit

> > San Juan County, New Mexico

Gentlemen:

The Commissioner of Public Lands has this date approved your 1988 Plan of Development for the above captioned unit area.

Our approval is subject to like approval by all other appropraiate agencies.

Enclosed is an approved copy for your files.

If we may be of further help please do not hesitate to call on us.

Very truly yours,

W. R. HUMPHRIES

COMMISSIONER OF PUBLIC LANDS

BY:
FLOYD O. PRANDO, Director
Oil and Gas Division

(505) 827-5744

WRH/FOP/pm encis. cc: OCD BLM





SLO REF. NO. OG-345

Commissioner of Public Lands

P.O. BOX 1148 SANTA FE, NEW MEXICO 87504-1148

August 17, 1987

Northwest Pipeline Corp.

Attention: Darrell L. Gillen

P. O. Box 8900

Salt Lake City, Utah 87108-0900

Re: Cox Canyon Unit

1987 Plan of Development

Gentlemen:

The Commissioner of Public Lands has this date approved the above captioned Plan of Development. Our approval is subject to like approval by all appropriate agencies.

In future Plan of Developments, please submit a plat of the Unit Area.

If we may be of further help, please do not hesitate to call on $\ensuremath{\mathbf{us}}$.

Very truly yours,

W. R. HUMPHRIES COMMISSIONER OF PUBLIC LANDS

BY: Dayle Vhan FLOYD O. PRANDO, Director


Oil & Gas Division (505) 827-5744

WRH/FOP/ams enclosure

cc:Bureau of Land Management Oil Conservation Division Bureau of Land Management Minerals Division 435 Montano 112 Albuquerque, NM 87107

MAY 1 1 1987

Cox Canyon 3160 (015) (POD)



Northwest Pipeline Corporation

ATTN: Darrell L. Gillen

P.O. Box 8900

Salt Lake City, UT 84108-0900

Gentlemen:

Two approved copies of your 1987 Plan of Development for the Cox Canyon Unit area, Rio Arriba County, New Mexico are enclosed. Such plan, proposing no drilling in 1987, is approved this date subject to like approval by the appropriate officials of the State of New Mexico.

If you have any questions, please contact Shirley Bryant at the above address or telephone (505) 761-4503.

Sincerely,

(Orig. Signed) - Sid Vogelpohl

For District Manager

Enclosures

cc:

NMOCD, Santa Fe

Comm. of Pub. Lands, Santa Fe 015:SBryant:klm:5-9-87:3061%

NORTHWEST PIPELINE CORPORATION ONE OF THE WILLIAMS COMPANIES

LAND DEPARTMENT

139-87

1/211號?

PO BOX 8900 SALT LAKE CITY UTAH 84108-0900 801-584-6669 801-584-7215

March 3, 1987

Assistant Area Oil and Gas Supervisor Bureau of Land Management Western National Bank Building 505 Marquette NW, Suite 815 Albuquerque, NM 87102

State of New Mexico Commissioner of Public Lands Attn: Mr. Floyd O. Prando P. O. Box 1148 Santa Fe. NM 87501

State of New Mexico 011 Conservation Commission Attn: William J. LeMay P. O. Box 2088 Santa Fe, NM 87501

> Re: Cox Canyon Unit I, Sec. No. 946 San Juan County, New Mexico 1987 Drilling Program

Gentlemen:

By letter dated March 27, 1986, Northwest Pipeline Corporation, as Unit Operator, filed a Drilling Program for the captioned Unit providing for the drilling of no wells.

As of this date, the total number of wells drilled in the Cox Canyon Unit on acreage committed to the unit is as follows:

Pictured Cliffs, commercial 18 Mesaverde, commercial 20 TOTAL 38

Assistant Area Oil and Gas Supervisor Commissioner of Public Lands Oil Conservation Commission Cox Canyon 1987 Drilling Program March 3, 1987 Page -2-

Pursuant to Section 10 of the Cox Canyon Unit Agreement, Northwest Pipeline Corporation is submitting a Drilling Program providing for the drilling of no wells during the calendar year 1987.

All of the Working Interest Owners have been contacted and this Drilling Program reflects the desires of a majority of the Working Interest Owners. Northwest Pipeline Corporation, as Unit Operator, and the Working Interest Owners believe that all current obligations have been satisfied.

Northwest Pipeline Corporation, as Unit Operator, will drill any offset wells that may be required to prevent drainage of unitized substances and any other wells deemed necessary or which are requested by the Unit Operator or the Working Interest Owners.

If this Drilling Program is acceptable, please signify your approval as required under Section 10 of the Unit Agreement in the space provided on the attached sheet and return an approved copy to Northwest Pipeline Corporation.

Copies of this Drilling Program are being sent to the Working Interest Owners as shown on the attached sheet.

Sincerely,

NORTHWEST PIPELINE CORPORATION

Davel I Gellen
Darrell L. Gillen
Land Coordinator

DLG:js

Attachment

cc: Working Interest Owners

K. J. Stracke

W. O. Curtis

P. C. Thompson

Assistant Area Oil and Gas Supervisor Commissioner of Public Lands Oil Conservation Commission Cox Canyon 1987 Drilling Program March 3, 1987 Page -3-

APPROVED	Assistant District Manager for Minerals Bureau of Land Management Subject to like approval by the Commissioner of Public Lands and the Oil Conservation Commission	DATE	
APPROVED	Commissioner of Public Lands Subject to like approval by the Assistant Area Oil and Gas Supervisor and the Oil Conservation Commission	DATE	
APPROVED	Oil Conservation Commission Subject to like approval by the Assistant Area Oil and Gas Supervisor and the Commissioner of Public Lands	DATE	

The foregoing approvals are for the 1987 Drilling Program for the Cox Canyon Unit I, Sec. No. 946, San Juan County, New Mexico.

COX CANYON UNIT WORKING INTEREST OWNERS

Coastal Oil and Gas Corporation Attn: Mr. John F. Kennedy P. O. Box 749 Denver, Colorado 80291

Tenneco Oil Company Joint Interest Department P. O. Box 3249 Englewood, Colorado 80155

Conoco P. O. Box 2197 Houston, TX 77252

0043t

Cox Canyon Unit POD 3180 (015)

MA") 1986

Northwest Pipeline Corporation ATTN: Darrell L. Gillen P.O. Box 8900 Salt Lake City, UT 84108-0900

Gentlemen:

Two approved copies of your 1986 Plan of Development for the Cox Canyon Unit area, San Juan County, New Mexico are enclosed. Such plan, proposing no drilling, is approved this date subject to like approval by the appropriate officials of the State of New Mexico.

If you have any questions, please contact Shirley Bryant at the above address or telephone (505) 766-2841.

Sincerely,

Fig. Staned) - Sid Vogelpohl

For District Manager

Enclosures

Micrographics 943B-1
Fluids Section FRAH
NMOCD, Santa Fe
Comm. of Pub. Lands, Santa Fe
O&G Chron

015:SBryant:klm:5-13-86:1865M

State of New Mexico



August 1



JIM BACA

Commissioner of Public Lands

April 28, 1986

P.O. 80X 1148 SANTA FE. NEW MEXICO 87504-1148 Express Mail Delivery Uses 310 Old Santa Fe Trail Santa Fe, New Mexico 87501

Northwest Pipeline Corporation

Attn: Darrall D. Gillen P. O. Box 8900

Salt Lake Sity Utah 84108-0900

Re: Cox Canyon Unit

San Juan County, New Mexico

1986 Drilling Program

Gentlemen:

The Commissioner of Public Lands has this date approved your 1986 Drilling Program for the Cox Canyon Unit Area, San Juan County, New Mexico. Such plan calls for the drilling of no wells during the calendar year 1986.

Our approval is subject to like approval by the New Mexico Oil Conservation Division and the Bureau of Land Management.

Enclosed is an approved copy for your files.

Very truly yours,

JIM BACA

COMMISSIONER OF PUBLIC LANDS

BY: 4 Conto Man

FLOYD O. PRANDO, Director

Oil and Gas Division

(505) 827-5744

JB/FOP/pm encls.

cc: CCD-Santa Fe, New Mexico

BLM-Albuquerque, New Mexico Attn: Fluids Branch



LAND DEPARTMENT

263-86

P.O. BOX 8900 SALT LAKE CITY UTAH 84108-0900 801-584-6669 801-584-7215

March 27, 1986

Assistant Area Oil and Gas Supervisor Bureau of Land Management Western National Bank Building 505 Marquette NW, Suite 815 Albuquerque, NM 87102

State of New Mexico Commissioner of Public Lands Attn: Mr. Floyd O. Prando P. O. Box 1148 Santa Fe, NM 87501

State of New Mexico
Oil Conservation Commission
Attn: Richard L. Stamets
P. O. Box 2088
Santa Fe, NM 87501

* 0

Re: Cox Canyon Unit I, Sec. No. 946
San Juan County, New Mexico
1986 Drilling Program

Gentlemen:

By letter dated March 29, 1985, Northwest Pipeline Corporation, as Unit Operator, filed a Drilling Program for the captioned Unit providing for the drilling of no wells.

As of this date, the total number of wells drilled in the Cox Canyon Unit on acreage committed to the unit is as follows:

Pictured Cliffs, commercial 18
Mesaverde, commercial 20

TOTAL

38

Assistant Area Oil and Gas Supervisor Commissioner of Public Lands Oil Conservation Commission Cox Canyon 1986 Drilling Program March 27, 1986 Page -2-

Pursuant to Section 10 of the Cox Canyon Unit Agreement, Northwest Pipeline Corporation is submitting a Drilling Program providing for the drilling of no wells during the calendar year 1986.

All of the Working Interest Owners have been contacted and this Drilling Program reflects the desires of a majority of the Working Interest Owners. Northwest Pipeline Corporation, as Unit Operator, and the Working Interest Owners believe that all current obligations have been satisfied.

Northwest Pipeline Corporation, as Unit Operator, will drill any offset wells that may be required to prevent drainage of unitized substances and any other wells deemed necessary or which are requested by the Unit Operator or the Working Interest Owners.

If this Drilling Program is acceptable, please signify your approval as required under Section 10 of the Unit Agreement in the space provided on the attached sheet and return an approved copy to Northwest Pipeline Corporation.

Copies of this Drilling Program are being sent to the Working Interest Owners as shown on the attached sheet.

Sincerely,

NORTHWEST PIPELINE CORPORATION

Danell Streller

(Darrell L. Gillen Land Coordinator

DL6:js

Attachment

cc: Working Interest Owners

Assistant Area Oil and Gas Supervisor Commissioner of Public Lands Oil Conservation Commission Cox Canyon 1986 Drilling Program March 27, 1986 Page -3-

APPROVED		DATE	
	Assistant District Manager for Minerals		
	Bureau of Land Management		
	Subject to like approval by the		
	Commissioner of Public Lands and the		
	Oll Conservation Commission		
APPROVED		DATE	
	Commissioner of Public Lands		
	Subject to like approval by the		
	Assistant Area Oil and Gas Supervisor		
	and the Oil Conservation Commission		
	$\left(\cdot \right) \sim A \left(\cdot \right)$		
		_	1 01
APPROVED	1/9 - some	DATE 5	6-36
	Oil Conservation Pommission		
	Subject to like approval by the		
	Assistant Area Oil and Gas Supervisor		
	and the Commissioner of Public Lands		

The foregoing approvals are for the 1986 Drilling Program for the Cox Canyon Unit (1), Sec. No. 946, San Juan County, New Mexico.

COX CANYON UNIT WORKING INTEREST OWNERS

Atlantic Richfield Company Attention: Mr. W. A. Walther, Jr. 717 17th Street - Suite 1201 P. O. Box 5540 Denver, Colorado 80217

Continental Oll Company Attention: M. K. Mosley P. O. Box 460 Hobbs, New Mexico 88240

Meridian Oil Land Department P. O. Box 4289 Farmington, NM 87499

Coastal Oil and Gas Corporation Attn: Mgr., Joint Interest Operation P. O. Box 749 Denver, Colorado 80291

Tenneco Oil Company Attention: Mr. R. J. Gibb P. O. Box 3249 Englewood, Colorado 80155 Bureau of Land Management Albuquerque District Office Minerals Division P.O. Box 6770 Albuquerque, NM 87197-6770

Northwest Pipeline Corporation Attention: Mr. Darrell L. Gillen P.O. Box 1526 Salt Lake City, Utah 84110-1526

Gentlemen:

Two approved copies of your 1985 Plan of Development for the Cox Canyon Unit area, San Juan County, New Mexico are enclosed. Such plan, proposing no new wells during 1985, was approved on this date subject to like approval by the appropriate officials of the State of New Mexico.

The possibility might exist of drainage by wells outside of the unit boundary. You will be contacted at a later date about this possibility.

If you have any questions, please contact Robert Kent at the above address or telephone (505) 766-2841.

Sincerely yours,

(Orig. Signed) - Sid Vogelpohl

For District Manager

Enclosure(s)

MMOCD, Santa Fe
Comm. of Pub. Lands, Santa Fe
Micrographics 943B-1
Fluids Section FRAH
File: Cox Canyon Unit POD
O&G Chron

015:RKent:tt:5/13/85:0699M



STATE OF NEW MEXICO ENERGY AND MINERALS DEPARTMENT OIL CONSERVATION DIVISION



1935 - 198

POST OFFICE BOX 2088 STATE LAND OFFICE BUILDING SANTA FE. NEW MEXICO 87501 (505) 827-5800

April 9, 1985

#36/

Northwest Pipeline Corporation P.O. Box 1526 Salt Lake City, Utah 84110-1526

Attention: Darrell L. Gillen

Re: Cox Canyon Unit I, Sec.

No. 946, San Juan County, NM, 1985 Drilling Program

Dear Mr. Gillen:

Enclosed please find an approved copy of the material referenced above. Such approval is contingent upon like approval by the Commissioner of Public Lands and the Bureau of Land Management.

Sincerely,

ROY E. JOHNSON

Senior Petroleum Geologist

REJ/dp

cc: Commissioner of Public Lands - Santa Fe Bureau of Land Management - Albuquerque OCD District Office - Aztec

NORTHWEST PIPELINE CORPORATION ONE OF THE WILLIAMS COMPANIES

LAND DEPARTMENT

P O BOX 1526 SALT LAKE CITY UTAH 84110-1526 801-584-7215

241-85

March 29, 1985

361

Assistant Area Oil and Gas Supervisor Bureau of Land Management Western National Bank Building 505 Marquette NW, Suite 815 Albuquerque, NM 87102

State of New Mexico Commissioner of Public Lands Attn: Mr. Ray D. Graham P. O. Box 1148 Santa Fe, NM 87501

State of New Mexico
Oil Conservation Commission
Attn: Richard L. Stamets
P. O. Box 2088
Santa Fe, NM 87501

Re: Cox Canyon Unit I, Sec. No. 946 San Juan County, New Mexico 1985 Drilling Program

Gentlemen:

By letter dated March 20, 1984, Northwest Pipeline Corporation, as Unit Operator, filed a Drilling Program for the captioned Unit providing for the drilling of no wells.

As of this date, the total number of wells drilled in the Cox Canyon Unit on acreage committed to the unit is as follows:

Pictured Cliffs, Commercial 20
Mesaverde, Commercial 18

Total 38

Assistant Area Oil and Gas Supervisor Commissioner of Public Lands Oil Conservation Commission Cox Canyon 1985 Drilling Program March 29, 1985 Page -2-

Pursuant to Section 10 of the Cox Canyon Unit Agreement, Northwest Pipeline Corporation is submitting a Drilling Program providing for the drilling of no wells during the calendar year 1985.

All of the Working Interest Owners have been contacted and this Drilling Program reflects the desires of a majority of the Working Interest Owners. Northwest Pipeline Corporation, as Unit Operator, and the Working Interest Owners believe that all current obligations have been satisfied.

Northwest Pipeline Corporation, as Unit Operator, will drill any offset wells that may be required to prevent drainage of unitized substances and any other wells deemed necessary or which are requested by the Unit Operator or the Working Interest Owners.

If this Drilling Program is acceptable, please signify your approval as required under Section 10 of the Unit Agreement in the space provided on the attached sheet and return an approved copy to Northwest Pipeline Corporation.

Copies of this Drilling Program are being sent to the Working Interest Owners as shown on the attached sheet.

Very truly yours,

NORTHWEST PIPELINE CORPORATION

D L. Gillen
Land Coordinator

DLG:js

Attachment

cc: Working Interest Owners

Assistant Area Oil and Gas Supervisor Commissioner of Public Lands Oil Conservation Commission Cox Canyon 1985 Drilling Program March 29, 1985 Page -3-

APPROVED:		Date
	Assistant Area Oil and Gas Supervisor Minerals Management Service	
	Subject to like approval by the	
	Commissioner of Public Lands and	
	the O11 Conservation Commission	
APPROVED:		Date
	Commissioner of Public Lands	
	Subject to like approval by the Minerals Management Service and	
	the Oil Conservation Commission	
	2510	
APPROVED:	Day Clothum	Date 4-1-85
	011 Conservation Commission	
	Subject to like approval by the	
	Minerals Management Service and	
	the Commissioner of Public Lands	

The foregoing approvals are for the 1985 Drilling Program for the Cox Canyon Unit #1, Sec. No. 946, San Juan County, New Mexico.