

United States Department of the Interior

GEOLOGICAL SURVEY

Drawer 1857 Roswell, New Mexico 88201

January 28, 1974

El Paso Natural Gas Company Attention: Mr. D. N. Canfield P.O. Box 1492 El Paso, Texas 79978

Gentlemen:

Three approved copies of your 1974 plan of development for the San Juan 27-5 unit area, Rio Arriba County, New Mexico, proposing the drilling of 17 Pictured Cliffs wells and two Dakota wells, are enclosed. Such plan was approved on this date subject to like approval by the appropriate officials of the State of New Mexico.

/C1 // (-----

Sincerely yours,

CARL C. TRAYWICK Acting Area Oil and Gas Supervisor

Cc: NMOCC, Santa Fe (ltr only) Com. Pub. Lands, Santa Fe (ltr only) Durango (w/cy plan)

JAGillham:ds

State of New Mexico

TELEPHONE 505-827-2748



Commissioner of Public Lands
January 22, 1974

0

P. O. BOX 8148 SANTA FE, NEW MEXICO

ALEX J. ARMIJO COMMISSIONER

El Paso Matural Gas Company

F. O. Box 1492

El Paso, Texas 79999

Re: Sem Juan 27-5 Unit Rie Arriba County, New Mexico 1974 DRILLING PROGRAM

ATTENTION: Mr. D. H. Canfield

Gent lemen!

The Commissioner of Public Lands has this date approved your 1974 Drilling Program for the Sen Juan 27-5 Unit, Rio Arriba County, New Mexico, this program proposes the drilling of seventeen Pietured Cliffs and two Dakota wells. This approval is subject to like approval by the United States Geological Survey and the Oil Conservation Commission.

One approved copy of the plan is enclosed.

Please remit a three (\$3.00) Dollar filing fee.

Very truly yours,

RAY D. GRAHAM, Director Oil and Gas Division

AJA/RDG/s encls.

661

USGS-Roswell, New Mexico OCC- Sente Fe, New Mexico

ILLEGIBLE

OIL ONSERVATION COMMISION

STATE OF NEW MEXICO P. O. BOX 2088 - SANTA FE 87501

January 16, 1974

I. R. TRUJILLO CHAIRMAN

LAND COMMISSIONER
ALEX J. ARMIJO
MEMBER

STATE GEOLOGIST
A. L. PORTER, JR.
SECRETARY - DIRECTOR

El Paso Natural Gas Company P. O. Box 1492 El Paso, Texas 79978

Attention: Mr. D. N. Canfield

Re: 1974 Drilling Program

San Juan 27-5 Unit, Rio Arriba County,

New Mexico

Gentlemen:

This is to advise that the New Mexico Oil Conservation Commission has this date approved the Drilling Program providing for the drilling of seventeen Pictured Cliffs and two Dakota wells during the calendar year 1974 for the San Juan 27-5 Unit, Rio Arriba County, New Mexico, subject to like approval by the United States Geological Survey and the Commissioner of Public Lands of the State of New Mexico.

One approved copy of the program is returned herewith.

A. L. PORTER, Jr. Secretary-Director

ALP/JEK/og

cc: Commissioner of Public Lands Santa Fe, New Mexico

> United States Geological Survey Box 1857 Roswell, New Mexico

El Paso Natural Gas Company

El Paso, Texas 79478

January 9, 1974

Regional Oil & Gas Supervisor United States Geological Survey Drawer 1857 Roswell, New Mexico 88201

Commissioner of Public Lands State of New Mexico Post Office Box 1148 Santa Fe, New Mexico 87501

Oil Conservation Commission State of New Mexico Post Office Box 2088 Santa Fe, New Mexico 87501

> Re: San Juan 27-5 Unit #14-08-001-950 Rio Arriba County, New Mexico 1974 DRILLING PROGRAM

Gentlemen:

By letter dated March 28, 1973, El Paso Natural Gas Company, as Unit Operator of the San Juan 27-5 Unit, filed a Drilling Program covering the subject Unit for the calendar year 1973. This Program provided for the drilling of eight (8) Dakota wells and seventeen (17) Pictured Cliffs wells. Each of these wells was timely drilled.

Pictured Cliffs wells #81 and #148 through #160 were drilled within the existing Pictured Cliffs Participating Area; therefore, an Expansion of the Participating Area was not necessary. Dakota wells #147, #163, #164 and #165 were drilled within the Dakota Participating Area; consequently, they also did not cause an expansion of the Dakota Participating Area. The Twenty-third Expansion of the Dakota Participating Area was occasioned by completion of the #166 well, and the Twenty-fourth Expansion was occasioned by the completion of the #167, #169 and #170 wells. The Twenty-second Expansion of the Pictured Cliffs Participating Area was occasioned by the completion of the #161 well. Pictured Cliffs wells #162 and #171 have been completed, but determination has not yet been made as to whether or not they are commercial and will cause an expansion of the Pictured Cliffs Participating Area.

With the completion of the above-described wells, the total number of wells in the San Juan 27-5 Unit is as follows:

Regional Oil and Gas Supervisor Commissioner of Public Lands Oil Conservation Commission Page Two

Pictured Cliffs	33
Mesaverde	23
Dual, Pictured Cliffs-	
Mesaverde	39
Dual, Mesaverde-Dakota	3
Dakota	66
Mesaverde, Non-commercial	7
Dakota, Non-commercial	1
•	166

Pursuant to Section 10 of the San Juan 27-5 Unit Agreement, El Paso Natural Gas Company, as Unit Operator, is submitting this Drilling Program providing for the drilling of the following-described wells during the calendar year 1974:

Well No.	Drilling Block or Spacing Unit	Formation
172	E/2 Sec. 34, T-27-N, R-5-W	Pictured Cliffs
173	E/2 Sec. 9, T-27-N, R-5-W	Pictured Cliffs
174	W/2 Sec. 7, T-27-N, R-5-W	Pictured Cliffs
175	E/2 Sec. 7 T-27-N, R-5-W	Pictured Cliffs
176	E/2 Sec. 8, T-27-N, R-5-W	Pictured Cliffs
177	W/2 Sec. 9, T-27-N, R-5-W	Pictured Cliffs
178	W/2 Sec. 15, T-27-N, R-5-W	Pictured Cliffs
179	E/2 Sec. 17; T-27-N, R-5-W	Pictured Cliffs
180	W/2 Sec. 17, T-27-N, R-5-W	Pictured Cliffs

Regional Oil and Gas Supervisor Commissioner of Public Lands Oil Conservation Commission Page Three

Well No.	Drilling Block or Spacing Unit	<u>Formation</u>
181	W/2 Sec. 23, T-27-N, R-5-W	Pictured Cliffs
182	E/2 Sec. 23, T-27-N, R-5-W	Picturéd Cliffs
183	W/2 Sec. 24, T-27-N, R-5-W	Pictured Cliffs
184	W/2 Sec. 25, T-27-N, R-5-W	Pictured Cliffs
185	E/2 Sec. 27, T-27-N, R-5-W	Pictured Cliffs
186	W/2 Sec. 18, T-27-N, R-5-W	Pictured Cliffs
187	W/2 Sec. 19, T-27-N, R-5-W	Pictured Cliffs
188	W/2 Sec. 30, T-27-N, R-5-W	Pictured Cliffs
189	E/2 Sec. 32, T-27-N, R-5-W	Dakota
190	E/2 Sec. 25, T-27-N, R-5-W	Dakota

Pictured Cliffs wells #172, #174 through #184, #186, #187 and #188 will be drilled as development wells within the existing Pictured Cliffs Participating Area. Pictured Cliffs wells #173 and #185 will be drilled on drilling blocks presently not within the existing Pictured Cliffs Participating Area, in order to extend the limits of the Participating Area. Dakota well #190 will be drilled as a development well within the existing Dakota Participating Area. Dakota well #189 will be drilled on a spacing unit presently not within the existing Dakota Participating Area, in order to extend the Participating Area.

In addition to the above wells, El Paso Natural Gas Company, as Unit Operator, will drill any offset wells that may be required to prevent drainage of unitized substances and any other wells subsequently deemed necessary or desirable by the Unit Operator and the working interest owners.

Regional Oil and Gas Supervisor Commissioner of Public Lands Oil Conservation Commission Page Four

All of the working interest owners have been contacted, and this Drilling Program reflects the desire of a majority of these working interest owners. El Paso Natural Gas Company, as Unit Operator, and the working interest owners believe that all current obligations have been satisfied.

If this Drilling Program is acceptable, please signify your approval as required under Section 10 of the Unit Agreement in the space provided on the attached sheet and return an approved copy to El Paso Natural Gas Company.

Copies of this letter are being sent to the working interest owners shown on the attached sheet.

Yours very truly,

D. N. Canfield

Manager

Land Department

Energy Resource Development

DNC:DW:1j Enclosures

SJ 27-5 Unit 3.0

APPROVED :	Regional Oil and Gas Supervisor United States Geological Survey Subject to like approval by the Commissioner of Public Lands and the Oil Conservation Commission	DATE:
APPROVED		DATE:
APPROVED	Oil Conservation Commission Subject to like approval by the	DATE: <u>January</u> 16,19

United States Geological Survey and the Commissioner of Public Lands

The foregoing approvals are for the proposed 1974 Drilling Program for the San Juan 27-5 Unit #140-08-001-950, Rio Arriba County, New Mexico.

SAN JUAN 27-5 UNIT Working Interest Owners

Mr. J. R. Abercrombie

Dr. W. E. Alsup

Amoco Production Company (3) Denver, Colorado

Amoco Production Company Farmington, New Mexico

Mrs. Lela L. Barkley

Mrs. Evelyn G. Brown

Mr. James A. Brown

Mr. Donald R. Candelaria

Mrs. Eulogia C. Candelaria

Mrs. Eulogia C. Candelaria, Guardian of Nickie G. Candelaria, a minor

Paul M. Candelaria

Mr. J. Fidel Candelaria

Mr. Orlando Candelaria

Mr. Pablo Leopoldo Candelaria

Central National Bank & Trust Co. of Des Moines, Trustee under the Will of Gerald F. Harrington, Deceased

Colorado Oil & Gas Corporation

Mr. Sam Dazzo & Frances Joy Dazzo

General American Oil Company of Texas

Mr. Thomas H. Harrington

Lt. Col. Langdon Dewey Harrison

Mr. Ralph H. McCullough

Mrs. Catherine B. McElvain, Individually & as Executrix of the Estate of T. H. McElvain, Deceased

Mr. Forrest B. Miller

Mrs. Curzelia C. Montoya

Mrs. Ophelia C. Montoya

N.B.S. Corporation

Northwest Pipeline Corporation

Northwest Production Corporation

Mr. H. O. Pool

Mr. Joe Quinn

PWG Partnership

Mr. M. A. Romero

Mrs. Mercedes Candelaria Skidmore

Texas Commerce Bank N. A., Ancillary Guardian of the Estate of John L. Abercrombie

Mr. Robert P. Tinnin

Mrs. Evelyn Ellen Wallace & Mrs. James A. Brown, Trustees under the Last Will & Testament of A. W. Brown

The Wiser Oil Company

El Paso Natural Gas Company

El Paso, Texas 79978

January 4, 1974

Regional Oil & Gas Supervisor United States Geological Survey Drawer 1857 Roswell, New Mexico 88201

Commissioner of Public Lands State of New Mexico Post Office Box 1148 Santa Fe, New Mexico 87501

Oil Conservation Commission State of New Mexico Post Office Box 2088 Santa Fe, New Mexico 87501

> Re: San Juan 27-5 Unit #14-08-001-950 Rio Arriba County, New Mexico NOTICE OF COMPLETION OF ADDITIONAL WELLS, Dakota Formation

Gentlemen:

Pursuant to Section 11(b) of the San Juan 27-5 Unit Agreement #14-08-001-950 approved on August 31, 1953, El Paso Natural Gas Company, as Unit Operator, determined on the dates set out below that two (2) additional wells capable of producing unitized substances in commercial quantities from the Dakota Formation have been completed upon acreage committed to the subject Unit. These wells are as follows:

The San Juan 27-5 Unit #147 well, located 1025' from the North line and 800' from the East line of Section 36, Township 27 North, Range 5 West, N.M.P.M. was spudded on September 9, 1973, and completed on October 31, 1973, in the Dakota Formation at a total depth of 8541'. The Dakota Formation in the intervals of 8300', 8322', 8324', 8340', 8436', 8478', 8480' and 8510' was treated with a sand-water fracturing process on October 5, 1973. The well was shut-in on October 6, 1973, and after being shut-in

for twenty-five (25) days the well was tested on October 31, 1973, and following a three (3) hour blow-down period, the Dakota Formation gauged 3305 MCF/D through a 3/4" choke and 4618 MCF/D by the calculated absolute open-flow method, with an SIPC of 2427 psia and an SIPT of 1497 psia. The spacing unit for this well is described as the E/2 of Section 36, Township 27 North, Range 5 West, containing 320.00 acres.

The spacing unit for this well was included in the San Juan 27-5 Unit, Twenty-second Expanded Dakota Participating Area effective May 1, 1972 and the completion of this well does not warrant any further expansion of the Dakota Participating Area.

The San Juan 27-5 Unit #163 well, located 1650' from the South line and 1190' from the West line of Section 18, Township 27 North, Range 5 West, N.M.P.M., was spudded on August 15, 1973, and completed on November 14, 1973, in the Dakota Formation at a total depth of 7677'. The Dakota Formation in the intervals of 7430', 7532', 7534', 7570', 7581', 7608', 7624' and 7646' was treated with a sand-water fracturing process on October 23, 1973. The well was shut-in on October 25, 1973, and after being shut-in for twenty (20) days the well was tested on November 14, 1973, and following a three (3) hour blow-down period, the Dakota Formation gauged 3415 MCF/D through a 3/4" choke and 3535 MCF/D by the calculated absolute open-flow method, with an SIPC of 2660 psia and an SIPT of 1267 psia. The spacing unit for this well is described as the (W/2) Lots 1,2,3,4, E/2 W/2 of Section 18, Township 27 North, Range 5 West, containing 321.08 acres for Unit purposes.

The spacing unit for this well was included in the San Juan 27-5 Unit, Nineteenth Expanded Dakota Participating Area effective August 1, 1971, and the completion of this well does not warrant any further expansion of the Dakota Participating Area.

Regional Oil & Gas Supervisor Commissioner of Public Lands Oil Conservation Commission Page Three

Copies of this letter are being sent to the working interest owners as shown on the attached sheet.

Yours very truly,

James R. Permenter Supervising Landman

Land Department

Energy Resource Development

James R. Permentera

JRP: DW: sn

S.J. 27-5 Unit 4.3.1 NM-2106, Tr. #13, #16

cc: Mr. Antonio Martinez, Executive Director
New Mexico Oil & Gas Accounting Commission
Post Office Box 2308
Santa Fe, New Mexico 87501

SAN JUAN 27-5 UNIT Working Interest Owners

Mr. J. R. Abercrombie

Dr. W. E. Alsup

Amoco Production Company (3) Denver, Colorado

Amoco Production Company Farmington, New Mexico

Mrs. Lela L. Barkley

Mrs. Evelyn G. Brown

Mr. Donald R. Candelaria

Mrs. Eulogia C. Candelaria

Mr. Eulogia C. Candelaria, Guardian of Nickie G. Candelaria, a minor

Paul M. Candelaria

Mr. J. Fidel Candelaria

Mr. Orlando Candelaria

Mr. Pablo Leopoldo Candelaria

Central National Bank & Trust Co. of Des Moines, Trustee under the Will of Gerald F. Harrington, Deceased

Colorado Oil & Gas Corporation

Mr. Sam Dazzo & Frances Joy Dazzo

General American Oil Company of Texas

Mr. Thomas H. Harrington

Lt. Col. Langdon Dewey Harrison

Mr. Ralph H. McCullough

Mrs. Catherine B. McElvain, Individually & as Executrix of the Estate of T. H. McElvain, Deceased

Mr. Forrest B. Miller

Mrs. Curzelia C. Montoya

Mrs. Ophelia C. Montoya

N.B.S. Corporation

Northwest Pipeline Corporation

Northwest Production Corporation

PWG Partnership

Mr. H. O. Pool

Mr. Joe Quinn

Mr. M. A. Romero

Mrs. Mercedes Candelaria Skidmore

Texas Commerce Bank N.A., Ancillary Guardian of the Estate of John L.

Abercrombie

Mr. Robert P. Tinnin

Mrs. Evelyn Ellen Wallace & Mr. James A. Brown, Trustees under the Last Will & Testament of A. W. Brown

The Wiser Oil Company



El Paso, Texas 79978

November 9, 1973

Regional Oil and Gas Supervisor United States Geological Survey Drawer 1857 Roswell, New Mexico 88201

Section Fo

Commissioner of Public Lands State of New Mexico Post Office Box 1148 Santa Fe, New Mexico 87501

Otl Conservation Commission State of New Mexico Post Office Box 2088 Santa Fe, New Mexico 87501

> e: San Juan 27-5 Unit #14-08-001-950 Rio Arriba County, New Mexico NOTICE OF COMPLETION OF ADDITIONAL WELL, Pictured Cliffs Formation

Gentlemen:

Pursuant to Section 11(b) of the San Juan 27-5 Unit Agreement, #14-08-001-950, approved August 31, 1953, El Paso Natural Gas Company, as Unit Operator, determined on the date set out below that one (1) additional well capable of producing unitized substances in paying quantities from the Pictured Cliffs Formation has been completed upon acreage committed to the Unit. This well is as follows:

The San Juan 27-5 Unit #157 well, located 1090' from the South line and 1600' from the East line of Section 24, Township 27 North, Range 5 West, N.M.P.M., was spudded on June 27, 1973, and completed on October 19, 1973, in the Pictured Cliffs Formation in the intervals between 3428'-3448' and 3478'-3494' was treated with a sand-water fracturing process on September 7, 1973. The well was shut-in on September 18, 1973. After being shut-in for 30 days, the well was tested on October 19, 1973, and following a three (3) hour blow-down period, the Pictured Cliffs Formation gauged 1485 MCF/D through a 3/4" choke and 1501 MCF/D by the calculated absolute open-flow method, with an SIPC OF 1065 psia. The spacing unit for this well is described as the E/2 of Section 24, Township 27 North, Range 5 West, N.M.P.M., containing 320.00 acres.

Regional Oil and Gas Supervisor Commissioner of Public Lands Oil Conservation Commission Page Two

The foregoing drilling block was included in the San Juan 27-5 Unit Sixth Expanded Participating Area of the Pictured Cliffs Formation, effective August 1, 1958 as a result of the completion of the San Juan 27-5 Unit #31 (PM) well. Therefore, the Participating Area is not enlarged.

Copies of this letter are being sent to the working interest owners as shown on the attached sheet.

Yours very truly,

James R. Permenter Supervising Landman Land Department

Energy Resource Development

JRP:DW:sv

S.J. 27-5 Unit 4.1.1

cc: Mr. Antonio Martinez Executive Director

New Mexico Oil & Gas Accounting Commission

Post Office Box 2308

Santa Fe, New Mexico 87501

SAN JUAN 27-5 UNI.
Working Interest Owners

Mr. J. R. Abercrombie

Dr. W. E. Alsup

Amoco Production Company (3) Denver, Colorado

Amoco Production Company Farmington, New Mexico

Mrs. Lela L. Barkley

Mrs. Evelyn G. Brown

Mr. James A. Brown

Mr. Donald R. Candelaria

Mrs. Eulogia C. Candelaria

Mrs. Eulogia C. Candelaria, Guardian of Nickie G. Candelaria, a minor

Mrs. Eulogia C. Candelaria, Guardian of Paul M. Candelaria, a minor

Mr. J. Fidel Candelaria

Mr. Orlando Candelaria

Mr. Pablo Leopoldo Candelaria

Central National Bank & Trust Co. of Des Moines, Trustee under the Will of Gerald F. Harrington, Deceased

Colorado Oil & Gas Corporation

Mr. Sam Dazzo & Frances Joy Dazzo

General American Oil Company of Texas

Mr. Thomas H. Harrington

Lt. Col. Langdon Dewey Harrison

Mr. Ralph H. McCullough

Mrs. Catherine B. McElvain, Ind. & as Executrix of the Estate of T. H. McElvain, Deceased

Mr. Forrest B. Miller

Mrs. Curzelia C. Montoya

Mrs. Ophelia C. Montoya

N.B.S. Corporation

Northwest Production Corporation

Mr. H. O. Pool

Mr. Joe Quinn

PWG Partnership

Mr. M. A. Romero

Mrs. Mercedes Candelaria Skidmore

Texas Commerce Bank N.A., Ancillary Guardian of the Estate of John L. Abercrombie

Mr. Robert P. Tinnin

Mrs. Evelyn Ellen Wallace & Mr. James A. Brown, Trustees under the Last Will & Testament of A. W. Brown

The Wiser Oil Company

El Paso Natural Gas Company

El Paso, Texas 79978

October 2, 1973

Regional Oil & Gas Supervisor United States Geological Survey Drawer 1857 Roswell, New Mexico 88201

Commissioner of Public Lands State of New Mexico Post Office Box 1148 Santa Fe, New Mexico 87501

Oil Conservation Commission State of New Mexico Post Office Box 2088 Santa Fe, New Mexico 87501 The Transfer of the Control of the C

Re: San Juan 27-5 Unit #14-08-001-950 Rio Arriba County, New Mexico NOTICE OF COMPLETION OF ADDITIONAL WELLS, Dakota Formation

Gentlemen:

Pursuant to Section 11(b) of the San Juan 27-5 Unit Agreement #14-08-001-950 approved on August 31, 1953, El Paso Natural Gas Company, as Unit Operator, determined on the dates set out below that two (2) additional wells capable of producing unitized substances in commercial quantities from the Dakota Formation have been completed upon acreage committed to the subject Unit. These wells are as follows:

The San Juan 27-5 Unit #164 well, located 840' from the North line and 1000' from the East line of Section 30, Township 27 North, Range 5 West, N.M.P.M. was spudded on June 19, 1973, and completed on September 7, 1973, in the Dakota Formation at a total depth of 7759'. The Dakota Formation in the intervals between 7542', 7610', 7642', 7648', 7681', 7700', and 7734' was treated with a sand-water fracturing process on August 22, 1973. The well was shut-in on August 24, 1973, and after being shut-in for twenty (20) days the well was tested on September 7, 1973, and following a three (3) hour blow-down period, the Dakota Formation gauged 3886 MCF/D through a 3/4" choke and 4069 MCF/D by the calculated absolute open-flow method, with an SIPC of

United States Geological Survey Commissioner of Public Lands Oil Conservation Commission Page Two

2662 psia and an SIPT of 2666 psia. The spacing unit for this well is described as the E/2 of Section 30, Township 27 North, Range 5 West, containing 320.00 acres.

The spacing unit for this well was included in the San Juan 27-5 Unit, Twenty-First Expanded Dakota Participating Area effective April 1, 1972 and the completion of this well does not warrant any further expansion of the Dakota Participating Area.

The San Juan 27-5 Unit #165 well, located 835' from the South line and 810' from the West line of Section 29, Township 27 North, Range 5 West, N.M.P.M., was spudded on July 28, 1973, and completed on September 7, 1973, in the Dakota Formation at a total depth of 7564' The Dakota Formation in the intervals between 7330', 7430', 7436', 7488', 7512', 7528', and 7532' was treated with a sand-water fracturing process on August 25, 1973. The well was shut-in on August 27, 1973, and after being shut-in for seventeen (17) days the well was tested on September 7, 1973, and following a three (3) hour blow-down period, the Dakota Formation gauged 2396 MCF/D through a 3/4" choke and 2402 MCF/D by the calculated absolute open-flow method, with an SIPC of 2665 psia and an SIPT of 1389 psia. The spacing unit for this well is described as the W/2 of Section 29, Township 27 North, Range 5 West, containing 320.00 acres for Unit purposes.

The spacing unit for this well was included in the San Juan 27-5 Unit, Twenty-First Expanded Dakota Participating Area effective April 1, 1972, and the completion of this well does not warrant any further expansion of the Dakota Participating Area.

Copies of this letter are being sent to the working interest owners as shown on the attached sheet.

Yours very truly,

James R. Permenter Supervising Landman

Land Department

Energy Resource Development

JRP:DW:sn SJ 27-5 Unit 4.3.1 NM-2102, NM-2101

cc: Mrs. Pepita O. Jeffus, Executive Director New Mexico Oil & Gas Accounting Commission Post Office Box 2308 Santa Fe, New Mexico 87501

SAN JUAN 27-5 UNIT Working Interest Owners

Mr. J. R. Abercrombie

Dr. W. E. Alsup

Amoco Production Company (3) Denver, Colorado

Amoco Production Company Farmington, New Mexico

Mrs. Lela L. Barkley

Mrs. Evelyn G. Brown

Mr. James A. Brown

Mr. Donald R. Candelaria

Mrs. Eulogia C. Candelaria

Mrs. Eulogia C. Candelaria, Guardian of Nickie G. Candelaria, a minor

Mrs. Eulogia C. Candelaria, Guardian of Paul M. Candelaria, a minor

Mr. J. Fidel Candelaria

Mr. Orlando Candelaria

Mr. Pablo Leopoldo Candelaria

Central National Bank & Trust Co. of Des Moines, Trustee under the Will of Gerald F. Harrington, Deceased

Colorado Oil & Gas Corporation

Mr. Sam Dazzo & Frances Joy Dazzo

General American Oil Company of Texas

Mr. Thomas H. Harrington

Lt. Col. Langdon Dewey Harrison

Mr. Ralph H. McCullough

Mrs. Catherine B. McElvain, Individually & as Executrix of the Estate of T. H. McElvain, Deceased

Mr. Forrest B. Miller

Mrs. Curzelia C. Montoya

Mrs. Ophelia C. Montoya

N. B. S. Corporation

Northwest Production Corporation

Mr. H. O. Pool

Mr. Joe Quinn

Rincon Oil & Gas Corporation.

Mr. M. A. Romero

Mrs. Mercedes Candelaria Skidmore

Texas Commerce Bank N. A., Ancillary Guardian of the Estate of John L. Abercrombie

Mr. Robert P. Tinnin

Mrs. Evelyn Ellen Wallace & Mr. James A. Brown, Trustees under the Last Will & Testament of A. W. Brown

The Wiser Oil Company

El Paso Natural Gas Company

El Paso, Texas 79978

September 24, 1973

Regional Oil and Gas Supervisor United States Geological Survey Drawer 1857 Roswell, New Mexico 88201

Commissioner of Public Lands State of New Mexico P. O. Box 1148 Santa Fe, New Mexico 87501

Oil Conservation Commission State of New Mexico P. O. Box 2088 Santa Fe, New Mexico 87501



Re: San Juan 27-5 Unit #14-08-001-950
Rio Arriba County, New Mexico
TWENTY-SECOND EXPANDED PARTICIPATING
AREA, Pictured Cliffs Formation,
Effective September 1, 1973

Gentlemen:

Pursuant to Section 11(a) of the San Juan 27-5 Unit Agreement, #14-08-001-950, approved August 31, 1953, El Paso Natural Gas Company, as Unit Operator, determined on the date set out below that one (1) additional well capable of producing unitized substances in paying quantities from the Pictured Cliffs Formation has been completed upon acreage committed to the said San Juan 27-5 Unit. This well is as follows:

The San Juan 27-5 Unit #161 (PC) Well, located 800' from the North line and 1500' from the West line of Section 35, Township 27 North, Range 5 West, Rio Arriba County, New Mexico was spudded on June 20, 1973 and completed on August 24, 1973 as a tubingless completion in the Pictured Cliffs Formation at a total depth of 3472'. The Pictured Cliffs Formation in the intervals between 3360'-3390' was treated with a sand-water fracturing process on July 18, 1973. The well was shut-in for gauge on August 7, 1973 and after being shut-in for sixteen (16) days, the Pictured Cliffs Formation was tested on August 24, 1973 and following a three (3) hour blow-down period gauged 2150 MCF/D through a 3/4" choke and 3234 MCF/D by the calculated absolute open flow method, with an SIPC of 374 psia. The committed drilling block upon which this

Regional Oil and Gas Supervisor Commissioner of Public Lands Oil Conservation Commission Page Two

well is located is described as the W/2 of Section 35, Township 27 North, Range 5 West, N.M.P.M., containing 320.00 acres, more or less.

The foregoing drilling block is included in the San Juan 27-5 Unit Twenty-second Expanded Participating Area of the Pictured Cliffs Formation, effective September 1, 1973.

The completion of the San Juan 27-5 Unit #161 Well in the Pictured Cliffs Formation creates one (1) intervening drilling block described as the E/2 of Section 34, Township 27 North, Range 5 West, N.M.P.M., containing 320.00 acres. Under the terms of the Unit Agreement, this intervening drilling block is admitted to the Pictured Cliffs Participating Area effective September 1, 1973 and a well must be commenced on said intervening drilling block by September 1, 1974.

Attached hereto is Schedule XXIII showing the Twenty-second Expanded Participating Area for the Pictured Cliffs Formation in the San Juan 27-5 Unit Area. This Schedule describes the Expanded Participating Area, shows the percentage of unitized substances allocated to each unitized tract, and the exact breakdown of percentages allocated to each tract according to the various ownerships in said tract. Inasmuch as this needs no official approval, no provision is made therefor, and in the absence of disapproval, this Expanded Participating Area will become effective as of September 1, 1973.

Copies of this letter are being sent to the Working Interest Owners shown on the attached sheet.

Yours very truly,

James R. Permenter Supervising Landman Land Department

James & Permen =

Energy Resource Development

JRP:DW:sv Attachments S.J. 27-5, 4.1 SAN JUAN 27-5 UNIT Working Interest Owners

Mr. J. R. Abercrombie

Dr. W. E. Alsup

Amoco Production Company Denver, Colorado

Amoco Production Company Farmington, New Mexico

Mrs. Lela L. Barkley

Mrs. Evelyn G. Brown

Mr. James A. Brown

Mr. Donald R. Candelaria

Mrs. Eulogia C. Candelaria

Mrs. Eulogia C. Candelaria, Guardian of Nickie G. Candelaria, a minor

Mrs. Eulogia C. Candelaria, Guardian of Paul M. Candelaria, a minor

Mr. J. Fidel Candelaria

Mr. Orlando Candelaria

Mr. Pablo L. Candelaria

Central National Bank & Trust Co. of Des Moines, Trustee under the will of Gerald F. Harrington, Deceased

Mr. Sam Dazzo & Frances Joy Dazzo

General American Oil Company of Texas

Mr. Thomas H. Harrington

Lt. Col. Langdon Dewey Harrison, Trustee

Mr. Ralph H. McCullough

Mrs. Catherine B. McElvain, Individually and as Executrix of the Estate of T. H. McElvain, Deceased

Mr. Forrest B. Miller

Mrs. Curzelia C. Montoya

Mrs. Ophelia C. Montoya

N.B.S. Corporation

Northwest Production Corporation

Mr. H. O. Pool

Mr. Joe Quinn

Rincon Oil & Gas Corporation

Mr. M. A. Romero

Mrs. Mercedes Candelaria Skidmore

Texas Commerce Bank N.A., Ancillary Guardian of the Estate of John L. Abercrombie

Mrs. Evelyn Ellen Wallace & Mr. James A. Brown, Trustees under the last will and Testament of A. W. Brown

The Wiser Oil Company

El Paso Natural Gas Company


El Paso, Texas 79978

September 21, 1973

Regional Oil and Gas Supervisor United States Geological Survey Drawer 1857 Roswell, New Mexico 88201

Commissioner of Public Lands State of New Mexico Post Office Box 1148 Santa Fe, New Mexico 87501

Oil Conservation Commission State of New Mexico Post Office Box 2088 Santa Fe, New Mexico 87501



Re: San Juan 27-5 Unit #14-08-001-950 Rio Arriba County, New Mexico NOTICE OF COMPLETION OF ADDITIONAL WELL, Pictured Cliffs Formation

Gentlemen:

Pursuant to Section 11(b) of the San Juan 27-5 Unit Agreement, #14-08-001-950, approved August 31, 1953, El Paso Natural Gas Company, as Unit Operator, determined on the date set out below that one (1) additional well capable of producing unitized substances in paying quantities from the Pictured Cliffs Formation has been completed upon acreage committed to the Unit. This well is as follows:

The San Juan 27-5 Unit #81 well, located 1000' from the North line and 1650' from the West line of Section 27, Township 27 North, Range 5 West, N.M.P.M., was spudded on June 8, 1973, and completed on August 24, 1973 in the Pictured Cliffs Formation at a total depth of 3376'. The Pictured Cliffs Formation in the intervals between 3222'-3232', 3260'-3270', 3288'-3298', 3310'-3320' was treated with a sand-water fracturing process on July 18, 1973. The well was shut-in on August 7, 1973, and after being shut-in for sixteen (16) days the well was tested on August 24, 1973, and following a three (3) hour blow down period, the Pictured Cliffs Formation gauged 714 MCF/D through a 3/4" choke and 718 MCF/D by the calculated absolute open-flow method, with an SIPC of 1006 The spacing unit for this well is described as the W/2 of Section 27, Township 27 North, Range 5 West, containing 320.00 acres, for Unit purposes.

Regional Oil and Gas Supervisor Commissioner of Public Lands Oil Conservation Page Two

The foregoing drilling block was included in the San Juan 27-5 Unit Fourteenth Expanded Participating Area of the Pictured Cliffs Formation, effective September 1, 1960 as a result of the completion of the San Juan 27-5 Unit #56 (PM) well. Therefore, the Participating Area is not enlarged.

Copies of this letter are being sent to the working interest owners as shown on the attached sheet.

Yours very truly,

James R. Permenter Supervising Landman Land Department

Energy Resource Development

JRP:DW:1j SJ 27-5 Unit 4.1.1

cc: Mrs. Pepita O. Jeffus
Executive Director
New Mexico Oil & Gas Accounting Commission
Post Office Box 2308
Santa Fe, New Mexico 87501

SAN JUAN 27-5 UNIT Working Interest Owners

Mr. J. R. Abercrombie

Dr. W. E. Alsup

Amoco Production Company (3) Denver, Colorado

Amoco Production Company Farmington, New Mexico

Mrs. Lela L. Barkley

Mrs. Evelyn G. Brown

Mr. James A. Brown

Mr. Donald R. Candelaria

Mrs. Eulogia C. Candelaria

Mrs. Eulogia C. Candelaria, Guardian of Nickie G. Candelaria, a minor

Mrs. Eulogia C. Candelaria, Guardian of Paul M. Candelaria, a minor

Mr. J. Fidel Candelaria

Mr. Orlando Candelaria

Mr. Pablo Leopoldo Candelaria

Central National Bank & Trust Co. of Des Moines, Trustee under the Will of Gerald F. Harrington, Deceased

Colorado Oil & Gas Corporation

Mr. Sam Dazzo & Frances Joy Dazzo

General American Oil Company of Texas

Mr. Thomas H. Harrington

Lt. Col. Langdon Dewey Harrison

Mr. Ralph H. McCullough

Mrs. Catherine B. McElvain, Ind. & as Executrix of the Estate of T. H. McElvain, Deceased

Mr. Forrest B. Miller

Mrs. Curzelia C. Montoya

Mrs. Ophelia C. Montoya

N.B.S. Corporation

Northwest Production Corporation

Mr. H. O. Pool

Mr. Joe Quinn

Rincon Oil & Gas Corporation

Mr. M. A. Romero

Mrs. Mercedes Candelaria Skidmore

Texas Commerce Bank N.A., Ancillary Guardian of the Estate of John L. Abercrombie

Mr. Robert P. Tinnin

Mrs. Evelyn Ellen Wallace & Mr. James A. Brown, Trustees under the Last Will & Testament of A. W. Brown

The Wiser Oil Company

El Paso Natural Gas Company

El Paso, Texas 79978 August 29, 1973

Regional Oil and Gas Supervisor United States Geological Survey Drawer 1857 Roswell, New Mexico 88201

Commissioner of Public Lands State of New Mexico P. O. Box 1148 Santa Fe, New Mexico 87501

Oil Conservation Commission State of New Mexico P. O. Box 2088 Santa Fe, New Mexico 87501



e: San Juan 27-5 Unit #14-08-001-950 Rio Arriba County, New Mexico NOTICE OF COMPLETION OF ADDITIONAL WELLS, Pictured Cliffs Formation

Gentlemen:

Pursuant to Section 11(a) of the San Juan 27-5 Unit Agreement, #14-08-001-950, approved August 31, 1953, El Paso Natural Gas Company, as Unit Operator, determined on the dates set out below that nine (9) additional wells capable of producing unitized substances in paying quantities from the Pictured Cliffs Formation have been completed upon acreage committed to the Unit. These wells are as follows:

The San Juan 27-5 #153 well, located 1460' from the North line and 1680' from the West line of Section 21, Township 27 North, Range 5 West, N.M.P.M., was spudded on May 17, 1973, and completed on July 6, 1973, in the Pictured Cliffs Formation at a total depth of 3480'. The Pictured Cliffs Formation in the intervals between 3354'-3374' was treated with a sand-water fracturing process on June 22, 1973. The well was shut-in on June 27, 1973, and after being shut-in for eight (8) days the well was tested on July 6, 1973, and following a three (3) hour blow-down period, the Pictured Cliffs Formation gauged 1000 MCF/D through a 3/4" choke and 1019 MCF/D by the calculated absolute open-flow method, with an SIPC of 724 psia. The spacing unit for this well is described as the NW/4 of Section 21, Township 27 North, Range 5 West, containing 160.00 acres, for Unit purposes.

United States Geological Survey Commissioner of Public Lands Oil Conservation Commission Page Two

The San Juan 27-5 #154 well, located 1750' from the South line and 1025' from the East line of Section 21, Township 27 North, Range 5 West, N.M.P.M., was spudded on May 20, 1973, and completed on July 17, 1973, in the Pictured Cliffs Formation at a total depth of 3398'. The Pictured Cliffs Formation in the intervals between 3268-3284' was treated with a sand-water fracturing process on July 3, 1973. The well was shut-in on July 5, 1973, and after being shut-in for twelve (12) days the well was tested on July 17, 1973, and following a three (3) hour blow-down period, the Pictured Cliffs Formation gauged 943 MCF/D through a 3/4" choke and 961 MCF/D by the calculated absolute open-flow method, with an SIPC of 679 psia. The spacing unit for this well is described as the SE/4 of Section 21, Township 27 North, Range 5 West, containing 160.00 acres, for Unit purposes.

The foregoing drilling blocks were included in the San Juan 27-5 Unit Fifth Expanded Participating Area of the Pictured Cliffs Formation, effective July 1, 1958, as a result of the completion of the San Juan 27-5 Unit #30 (PM) Well. Therefore, the Participating Area is not enlarged.

The San Juan 27-5 #151 well, located 990' from the South line and 1550' from the East line of Section 16, Township 27 North, Range 5 West, N.M.P.M., was spudded on May 14, 1973, and completed on July 6, 1973, in the Pictured Cliffs Formation at a total depth of 3500'. The Pictured Cliffs Formation in the intervals between 3410-3430' and 3440-3455' was treated with a sandwater fracturing process on July 22, 1973. The well was shutin on June 27, 1973, and after being shut-in for eight (8) days the well was tested on July 6, 1973, and following a three (3) hour blow-down period, the Pictured Cliffs Formation gauged 2946 MCF/D through a 3/4" choke and 3540 MCF/D by the calculated absolute open-flow method, with an SIPC of 721 psia. The spacing unit for this well is described as the SE/4 of Section 16, Township 27 North, Range 5 West, containing 160.00 acres, for Unit purposes.

The San Juan 27-5 #152 well, located 1500' from the North line and 1000' from the West line of Section 16, Township 27 North, Range 5 West, N.M.P.M., was spudded on May 8, 1973, and completed on July 6, 1973, in the Pictured Cliffs Formation at a total depth of 3508'. The Pictured Cliffs Formation in the intervals between 3368-3388' and 3398-3408' was treated with a sandwater fracturing process on June 22, 1973. The well was shutin on June 26, 1973, and after being shut-in for nine (9) days the well was tested on July 6, 1973, and following a three (3) hour blow-down period, the Pictured Cliffs Formation gauged

United States Geological Survey Commissioner of Public Lands Oil Conservation Commission Page Three

2647 MCF/D through a 3/4" choke and 2964 MCF/D by the calculated absolute open-flow method, with an SIPC of 807 psia. The spacing unit for this well is described as the NW/4 of Section 16, Township 27 North, Range 5 West, containing 160.00 acres, for Unit purposes.

The foregoing drilling blocks were included in the San Juan 27-5 Unit Sixth Expanded Participating Area of the Pictured Cliffs Formation, effective August 1, 1958, as a result of the completion of the San Juan 27-5 Unit #38-16 (PM) Well. Therefore, the Participating Area is not enlarged.

The San Juan 27-5 #148 well, located 1800' from the North line and 850' from the West line of Section 6, Township 27 North, Range 5 West, N.M.P.M., was spudded on April 27, 1973, and completed on July 2, 1973, in the Pictured Cliffs Formation at a total depth of 3415'. The Pictured Cliffs Formation in the intervals between 3268'-3300', and 3308'-3328' was treated with a sandwater fracturing process on June 15, 1973. The well was shutin on June 20, 1973, and after being shut-in for twelve (12) days the well was tested on July 2, 1973, and following a three (3) hour blow-down period, the Pictured Cliffs Formation gauged 2658 MCF/D through a 3/4" choke and 2822 MCF/D by the calculated absolute open-flow method, with an SIPC of 1086 psia. The spacing unit for this well is described as Lots 3, 4, 5, SW/4 of the NW/4 of Section 6, Township 27 North, Range 5 West, containing 160.66 acres, for Unit purposes.

The foregoing drilling block was included in the San Juan 27-5 Unit Ninth Expanded Participating Area of the Pictured Cliffs Formation, effective April 1, 1959, as a result of the completion of the San Juan 27-5 Unit #45 (PM) Well. Therefore, the Participating Area is not enlarged.

The San Juan 27-5 #155 well, located 1550' from the North line and 800' from the West line of Section 22, Township 27 North, Range 5 West, N.M.P.M., was spudded on May 21, 1973, and completed on July 17, 1973, in the Pictured Cliffs Formation at a total depth of 3447'. The Pictured Cliffs Formation in the intervals between 3330'-3346' and 3356'-3372' was treated with a sand-water fracturing process on July 7, 1973. The well was shut-in on July 5, 1973, and after being shut-in for twelve (12) days the well was tested on July 17, 1973, and following a three (3) hour blow-down period, the Pictured Cliffs Formation gauged 3917 MCF/D through a 3/4" choke and 6069 MCF/D by the calculated absolute open-flow method, with an SIPC of 654 psia. The spacing unit for this well is described as the NW/4 of Section 22, Township 27 North, Range 5 West, containing 160.00 acres, for Unit purposes.

United States Geological Survey Commissioner of Public Lands Oil Conservation Commission Page Four

The foregoing drilling block was included in the San Juan 27-5 Unit Eleventh Expanded Participating Area of the Pictured Cliffs Formation, effective August 1, 1959, as a result of the completion of the San Juan 27-5 Unit #42 (PM) Well. Therefore, the Participating Area is not enlarged.

The San Juan 27-5 #149 well, located 1840' from the South line and 1550' from the East line of Section 6, Township 27 North, Range 5 West, N.M.P.M., was spudded on May 1, 1973, and completed on July 2, 1973, in the Pictured Cliffs Formation at a total depth of 3458'. The Pictured Cliffs Formation in the intervals between 3340'-3350' and 3361'-3381' was treated with a sand-water fracturing process on June 15, 1973. The well was shut-in on June 21, 1973, and after being shut-in for eleven (11) days the well was tested on July 2, 1973, and following a three (3) hour blow-down period, the Pictured Cliffs Formation gauged 2511 MCF/D through a 3/4" choke and 2650 MCF/D by the calculated absolute open-flow method, with an SIPC of 1082 psia. The spacing unit for this well is described as the SE/4 of Section 6, Township 27 North, Range 5 West, containing 160.00 acres, for Unit purposes.

The foregoing drilling block was included in the San Juan 27-5 Unit Seventeenth Expanded Participating Area of the Pictured Cliffs Formation, effective January 1, 1961, as a result of the completion of the San Juan 27-5 Unit #53 (PM) Well. Therefore, the Participating Area is not enlarged.

The San Juan 27-5 #150 well, located 1725' from the North line and 1170' from the West line of Section 8, Township 27 North, Range 5 West, N.M.P.M., was spudded on May 5, 1973, and completed on July 6, 1973, in the Pictured Cliffs Formation at a total depth of 3504'. The Pictured Cliffs Formation in the intervals between 3420'-3450' was treated with a sand-water fracturing process on June 22, 1973. The well was shut-in on June 28, 1973, and after being shut-in for seven (7) days the well was tested on July 6, 1973, and following a three (3) hour blow-down period, the Pictured Cliffs Formation gauged 2883 MCF/D through a 3/4" choke and 3116 MCF/D by the calculated absolute open-flow method, with an SIPC of 1044 psia. The spacing unit for this well is described as the NW/4 of Section 8, Township 27 North, Range 5 West, containing 160.00 acres, for Unit purposes.

The foregoing drilling block was included in the San Juan 27-5 Unit Eighteenth Expanded Participating Area of the Pictured Cliffs Formation, effective October 1, 1961, as a result of the completion of the San Juan 27-5 Unit #65 Well. Therefore, the Participating Area is not enlarged.

United States Geological Survey Commissioner of Public Lands Oil Conservation Commission Page Five

The San Juan 27-5 #156 well, located 1840' from the North line and 1600' from the East line of Section 22, Township 27 North, Range 5 West, N.M.P.M., was spudded on May 22, 1973, and completed on July 17, 1973, in the Pictured Cliffs Formation at a total depth of 3481'. The Pictured Cliffs Formation in the intervals between 3360'-3386' was treated with a sandwater fracturing process on July 3, 1973. The well was shutin on July 9, 1973, and after being shut-in for 16 days the well was tested on July 17, 1973, and following a three (3) hour blow-down period, the Pictured Cliffs Formation gauged 2400 MCF/D through a 3/4" choke and 2589 MCF/D by the calculated absolute open-flow method, with an SIPC of 879 psia. The spacing unit for this well is described as the NE/4 of Section 22, Township 27 North, Range 5 West, containing 160.00 acres, for Unit purposes.

The foregoing drilling block was included in the San Juan 27-5 Unit Twentieth Expanded Participating Area of the Pictured Cliffs Formation, effective July 1, 1962. Therefore, the Participating Area is not enlarged.

Copies of this letter are being sent to the working interest owners as shown on the attached sheet.

Yours very truly,

James R. Permenter Supervising Landman

Land Department

Energy Resource Development

JRP:DW:sn S.J. 27-5 Unit 4.1.1

cc: Mrs. Pepita O. Jeffus
Executive Director
New Mexico Oil & Gas
Accounting Commission

San Juan 27-5 Unit WORKING INTEREST OWNERS

Mr. J. R. Abercrombie

Dr. W. E. Alsup

Amoco Production Company (3) Denver, Colorado

Amoco Production Company Farmington, New Mexico

Mrs. Lela L. Barkley

Mrs. Evelyn G. Brown

Mr. James A. Brown

Mr. Donald R. Candelaria

Mrs. Eulogia C. Candelaria

Mrs. Eulogia C. Candelaria, Guardian of Nickie G. Candelaria, a minor

Mrs. Eulogia C. Candelaria, Guardian of Paul Mr. Candelaria, a minor

Mr. J. Fidel Candelaria

Mr. Orlando Candelaria

Mr. Pablo Leopoldo Candelaria

Central National Bank & Trust Co. of Des Moines, Trustee under the Will of Gerald F. Harrington, Deceased

Colorado Oil & Gas Corporation

Mr. Sam Dazzo & Frances Joy Dazzo

General American Oil Company of Texas

Mr. Thomas H. Harrington

Lt. Col. Langdon Dewey Harrison

Mr. Ralph H. McCullough

Mrs. Catherine B. McElvain, Individually & as Executrix of the Estate of T. H. McElvain, Deceased

Mr. Forrest B. Miller

Mrs. Curzelia C. Montoya

Mrs. Ophelia C. Montoya

N. B. S. Corporation

Northwest Production Corporation

Mr. H. O. Pool

Mr. Joe Quinn

Rincon Oil & Gas Corporation

Mr. M. A. Romero

Mrs. Mercedes Candelaria Skidmore

Texas Commerce Bank N. A., Ancillary Guardian of the Estate of John L. Abercrombie

Mr. Robert P. Tinnin

Mrs. Evelyn Ellen Wallace & Mr. James A. Brown, Trustees under the Last Will & Testament of A. W. Brown

The Wiser Oil Company

El Paso Natural Gas Company


El Paso, Texas 79978

April 18, 1973

Regional Oil & Gas Supervisor United States Geological Survey Drawer 1857 Roswell, New Mexico 88201

Commissioner of Public Lands State of New Mexico Post Office Box 1148 Santa Fe, New Mexico 87501

Oil Conservation Commission State of New Mexico Post Office Box 2088 Santa Fe, New Mexico 87501



Re: San Juan 27-5 Unit #14-08-001-950 Rio Arriba County, New Mexico 1973 DRILLING PROGRAM

Gentlemen:

The 1973 Drilling Program for the San Juan 27-5 Unit dated March 28, 1973, was approved by the regulatory bodies on the following dates:

United States Geological Survey April 3, 1973 Commissioner of Public Lands April 2, 1973 Oil Conservation Commission April 5, 1973

Copies of this letter are being sent to the working interest owners of the referenced Unit.

Larry A. Pridgeon Landman, Land Department

Energy Resource Development

LAP: dkc S.J. 27-5, 3.0



United States Department of the Interior

GEOLOGICAL SURVEY

Drawer 1857 Roswell, New Mexico 88201

In Reply Refer To: JAG111ham/Engr.

April 3, 1973

El Paso Natural Gas Company Attention: Mr. D. N. Canfield

P. O. Box 1492

El Paso, Texas 79978

Gentlemen:

Two approved copies of your 1973 plan of development for the San Juan 27-5 unit area, Rio Arriba County, New Mexico, proposing the drilling of 17 Pictured Cliffs wells and eight Dakota wells, are enclosed. Such plan was approved on this date subject to like approval by the appropriate officials of the State of New Mexico.

Sincerely yours,

(ORIG. SGD.) CARL I

CARL C. TRAYWICK
Acting Area Oil and Gas Supervisor

cc:

Washington (w/cy plan) (thru Reg. Mgr., Denver)
Durango (w/cy plan)
NMOCC, Santa Fe (ltr. only)
Com. Pub. Lands, Santa Fe (ltr. only)

JAGillham: 1h

OIL CONSERVATION COMMISSION P. O. BOX 2088

SANTA FE, NEW MEXICO 87501

April 5, 1973

El Paso Natural Gas Company Box 1492 El Paso, Texas 79978

Attention: Mr. D. N. Canfield

Re: 1973 Drilling Program
San Juan 27-5 Unit,
Rio Arriba County, New Mexico

Gentlemen:

This is to advise that the New Mexico Oil Conservation Commission has this date approxed the Drilling Program providing for the drilling of 25 wells during the calendar year 1973 for the San Juan 27-5 Unit, Rio Arriba County, New Mexico, subject to like approval by the United States Geological Survey and the Commissioner of Public Lands of the State of New Mexico.

One approved copy of the program is returned herewith.

Very truly yours,

A. L. PORTER, Jr. Secretary-Director

ALP/JEK/og

cc: United States Geological Survey Roswell, New Mexico

> Commissioner of Public Lands Santa Fe, New Mexico

State of New Mexico

305-82**7-**2748



ALEX J. ARMIJO COMMISSIONER



Commissioner of Public Lands
April 2, 1973



ni Paso Matural Gas Company P. O. Box 1492 nl Paso, Paxas 79999

> Re: San Juan 27-5 Unit Rio Arriba County, New Mexico 1973 DRILLING PROGRAM

ATTENTION: Mr. D. M. Cenfield

Gentlemen:

The Commissioner of Public Lands has this date approved your 1973 Drilling Program for the San Juan 27-5 Unit, Rio Arriba County, New Mexico, this program proposes the drilling of seventeen Pictured Cliffs and eight Dakota Wells. This approval is subject to like approval by the United States Geological Survey and the Oil Conservation Commission.

one approved copy of the plan is enclosed.

Please remit a three (\$3.00) Dollar filing fee.

Very truly yours,

RAY D. GRAHAM, Director Oll and Gas Department

AJA/RDG/s encis.

cc:

USGS-Roswell, New Mexico OCC- Santa Fe, New Hexico

ILLEGIBLE

Regional Oil & Gas Supervisor United States Geological Survey Drawer 1857 Roswell, New Mexico 88201

Commissioner of Public Lands State of New Mexico P. O. Box 1148 Santa Fe, New Mexico 87501

Oil Conservation Commission State of New Mexico P. O. Box 2088 Santa Fe, New Mexico 87501

> Re: San Juan 27-5 Unit #14-08-001-950 Rio Arriba County, New Mexico 1973 DRILLING PROGRAM

Gentlemen:

By letter dated March 20, 1972, El Paso Natural Gas Company, as Unit Operator of the San Juan 27-5 Unit, filed a Drilling Program covering the subject Unit for the calendar year 1972. This Program provided for the drilling of ten (10) Dakota wells and three (3) Pictured Cliffs wells. Each of these wells was timely drilled.

Pictured Cliffs wells #134, #135, and #136 were drilled within the existing Pictured Cliffs Participating Area; therefore, an Expansion of the Participating Area was not necessary. Dakota wells #137, #138, and #139 were drilled within the Dakota Participating Area; consequently, they also did not cause an Expansion of the existing Participating Area. The Twenty-First Expansion of the Dakota Participating Area was occasioned by completion of the #140 and #141 wells; and the Twenty-Second Expansion was occasioned by the completion of the #142, #143, #144, #145, and #146 wells.

With the completion of the above-described wells, the total number of wells in the San Juan 27-5 Unit is as follows:

Pictured Cliffs	16
Mesaverde	23
Dual, Pictured Cliffs-Mesaverde	39
Dual, Mesaverde-Dakota	3
Dakota	58
Mesaverde, Non-commercial	1
Dakota, Non-commercial	1
	141

Pursuant to Section 10 of the San Juan 27-5 Unit Agreement, El Paso Natural Gas Company, as Unit Operator, is submitting this Drilling Program providing for the drilling of the following-described wells during the calendar year 1973:

	Well No.	Location	Formation
1.	81	NW/4 Sec. 27, T-27-N, R-5-W	Pictured Cliffs
2.	148	NW/4 Sec. 6, T-27-N, R-5-W	Pictured Cliffs
3.	149	SE/4 Sec. 6, T-27-N, R-5-W	Pictured Cliffs
4.	150	NW/4 Sec. 8, T-27-N, R-5-W	Pictured Cliffs
5.	151	SE/4 Sec. 16, T-27-N, R-5-W	Pictured Cliffs
6.	152	NW/4 Sec. 16, T-27-N, R-5-W	Pictured Cliffs
7.	153	NW/4 Sec. 21, T-27-N, R-5-W	Pictured Cliffs
8.	154	SE/4 Sec. 21, T-27-N, R-5-W	Pictured Cliffs
9.	155	NW/4 Sec. 22, T-27-N, R-5-W	Pictured Cliffs
10.	156	NE/4 Sec. 22, T-27-N, R-5-W	Pictured Cliffs

United States Geological Survey Commissioner of Public Lands Oil Conservation Commission Page Three

March 28, 1973

	Well No.	Location	Formation
11.	157	SE/4 Sec. 24, T-27-N, R-5-W	Pictured Cliffs
12.	158	SE/4 Sec. 25, T-27-N, R-5-W	Pictured Cliffs
13.	159	SE/4 Sec. 35, T-27-N, R-5-W	Pictured Cliffs
14.	160	NW/4 Sec. 31, T-27-N, R-5-W	Pictured Cliffs
15.	161	NW/4 Sec. 35, T-27-N, R-5-W	Pictured Cliffs
16.	162	SE/4 Sec. 27, T-27-N, R-5-W	Pictured Cliffs
17.	171	SW/4 Sec. 10, T-27-N, R-5-W	Pictured Cliffs
18.	147	E/2 Sec. 36, T-27-N, R-5-W	Dakota
19.	163	W/2 Sec. 18, T-27-N, R-5-W	Dakota
20.	164	E/2 Sec. 30, T-27-N, R-5-W	Dakota
21.	165	W/2 Sec. 29, T-27-N, R-5-W	Dakota
22.	166	E/2 Sec. 31, T-27-N, R-5-W	Dakota
23.	167	W/2 Sec. 32, T-27-N, R-5-W	Dakota
24.	169	S/2 Sec. 33, T-27-N, R-5-W	Dakota
25.	170	S/2 Sec. 34, T-27-N, R-5-W	Dakota

United States Geological Survey Commissioner of Public Lands Oil Conservation Commission Page Four

March 28, 1973

Pictured Cliffs wells #81, #148, #149, #150, #151, #152, #153, #154, #155, #156, #157, #158, #159, and #160 will be drilled as development wells within the existing Pictured Cliffs Participating Area. Pictured Cliffs wells #161, #162, and #171 will be drilled on drilling blocks presently not within the existing Pictured Cliffs Participating Area, in order to extend the limits of the Participating Area. Dakota wells #147, #163, #164, and #165 will be drilled as development wells within the existing Dakota Participating Area. Dakota wells #166, #167, #169, and #170 will be drilled on spacing units presently not within the existing Dakota Participating Area, in order to extend the Participating Area.

In addition to the above wells, El Paso Natural Gas Company, as Unit Operator, will drill any offset wells that may be required to prevent drainage of unitized substances and any other wells subsequently deemed necessary or desirable by the Unit Operator and the working interest owners.

All of the working interest owners have been contacted, and this Drilling Program reflects the desires of a majority of these working interest owners. El Paso Natural Gas Company, as Unit Operator, and the working interest owners believe that all current obligations have been satisfied.

If this Drilling Program is acceptable, please signify your approval as required under Section 10 of the Unit Agreement in the space provided on the attached sheet and return an approved copy to El Paso Natural Gas Company.

Copies of this letter are being sent to the working interest owners shown on the attached sheet.

Yours very truly,

D. N. Canfield

Manager

Land Department

Energy Resource Development

DNC:LAP:nja Enclosures

S.J. 27-5 Unit 3.0

APPROVED):	DATE:
	Regional Oil and Gas Supervisor	
	United States Geological Survey	
	Subject to like approval by the	
	Commissioner of Public Lands and	
	the Oil Conservation Commission	
APPROVED):	DATE:
	Commissioner of Public Lands	
	Subject to like approval by the	
	United States Geological Survey and	
	the Oil Conservation Commission	
APPROVED	a.L. Faitu la	DATE: (-13.11 5, / 7 7 3
	Oil Conservation Commission	
	Subject to like approval by the	ſ
	United States Geological Survey and	

The foregoing approvals are for the proposed 1973 Drilling Program for the San Juan 27-5 Unit #14-08-001-950, Rio Arriba County, New Mexico.

the Commissioner of Public Lands

SAN JUAN 27-5 UNIT Working Interest Owners

Mr. J. R. Abercrombie

Dr. W. E. Alsup

Amoco Production Company (3) Denver, Colorado

Amoco Production Company Farmington, New Mexico

Mrs. Lela L. Barkley

Mrs. Evelyn G. Brown

Mr. James A. Brown

Mr. Donald R. Candelaria

Mrs. Eulogia C. Candelaria

Mrs. Eulogia C. Candelaria, Guardian of Nickie G. Candelaria, a minor

Mrs. Eulogia C. Candelaria, Guardian of Paul M. Candelaria, a minor

Mr. J. Fidel Candelaria

Mr. Orlando Candelaria

Mr. Pablo Leopoldo Candelaria

Central National Bank & Trust Co. of Des Moines, Trustee under the Will of Gerald F. Harrington, Deceased

Colorado Oil & Gas Corporation

Mr. Sam Dazzo & Frances Joy Dazzo

General American Oil Company of Texas

Mr. Thomas H. Harrington

Lt. Col. Langdon Dewey Harrison

Mr. Ralph H. McCullough

Mrs. Catherine B. McElvain, Individually & as Executrix of the Estate of T. H. McElvain, Deceased

Mr. Forrest B. Miller

Mrs. Curzelia C. Montoya

Mrs. Ophelia C. Montoya

N. B. S. Corporation

Northwest Production Corporation

Mr. H. O. Pool

Mr. Joe Quinn

Rincon Oil & Gas Corporation

Mr. M. A. Romero

Mrs. Mercedes Candelaria Skidmore

Texas Commerce Bank N. A., Ancillary Guardian of the Estate of John L. Abercrombie

Mr. Robert P. Tinnin

Mrs. Evelyn Ellen Wallace & Mr. James A. Brown, Trustees under the Last Will & Testament of A. W. Brown

The Wiser Oil Company

El Paso Natural Gas Company 194


El Paso, Texas 79478

March 14, 1973

Regional Oil & Gas Supervisor United States Geological Survey Drawer 1857 Roswell, New Mexico 88201

Commissioner of Public Lands State of New Mexico Post Office Box 1148 Santa Fe, New Mexico 87501

Oil Conservation Commission State of New Mexico Post Office Box 2088 Santa Fe, New Mexico 87501



Re: San Juan 27-5 Unit #14-08-001-950
Rio Arriba County, New Mexico
TWENTY-SECOND EXPANDED PARTICIPATING
AREA, Dakota Formation, Effective
May 1, 1972

Gentlemen:

The captioned Expansion was approved by the Regulatory Agencies on the dates indicated:

United States Geological Survey - February 16, 1973 Commissioner of Public Lands - February 1, 1973 Oil Conservation Commission - February 5, 1973

Copies of this letter are being furnished to the working interest owners of the above-described Unit.

Yours very truly,

Larry A. Pridgeon

Landman

Land Department

Energy Resource Development

Parry a. Gridgion

LAP:1j SJ 27-5 Unit 4.3

cc: Mrs. Pepita O. Jeffus
Executive Director
New Mexico Oil & Gas Accounting Commission



United States Department of the Interior

GEOLOGICAL SURVEY

Grawer 1857 Roswell, New Mexico 88201

February 16, 1973

El Paso Natural Gas Company Attention: Mr. James R. Permenter P.O. Box 1492 El Paso, Texas 79999

Gentlemen:

Your application of January 29, 1973, requesting approval of the twentysecond revision of the Dakota participating area for the San Juan 27-5 unit agreement, Rio Arriba County, New Mexico, No. 14-08-001-950, was approved on Pebruary 16, 1973, by the Acting Oil and Gas Supervisor, U. S. Beological Survey, effective as of May 1, 1972.

The twenty-second revision adds 1,920 acres described as the Na sec. 33, the Ht sec. 34, all of secs. 35 and 36, all in T. 27 N., E. 5 W., N.M.P.M., which enlarges the Dakota participating area to 21,403.99 acres. Such revision is based on the information obtained by the completion of the following unit wells:

Well lo.	Location T. 27 N., R. 5 W.	Dakota Interval	Completion Date	Calculated Potential ACFO
142	NE'z sec. 33	7,480-7,650	5-4-72	2.710
143	NE k sec. 34	7,514-7,702	5-5-72	2,185
144	SWk sec. 35	7,586-7,792	5-15-72	1,891
145	NE' sec. 35	7,622-7,846	5-15-72	1,849
146	SW& sec. 36	8,200-8,416	5-15-72	2.092

Copies of the approved application are being distributed to the appropriate Federal offices and two approved copies are returned herewith. You are requested to furnish the State of New Mexico and all other interested parties with appropriate evidence of this approval.

Sincerely yours.

CARL C. TRAYNICK Acting Area Oil and Gas Supervisor

Regional Mgr., Denver (ltr only) Washington (w/cy appln) Durango (w/cy appln) BLM, Santa Fe (ltr only) WMOCC, Santa Fe (ltr only) Com. Pub. Lands, Santa Fe (1tr only)

=GIBLE

JGillham:ds

OIL CONSERVATION COMMISSION P. O. BOX 2088 SANTA FE, NEW MEXICO 87501

February 7, 1973

El Paso Matural Gas Company Box 1492 El Paso, Texas 79999

Attention: Mr. James R. Permenter

Re: Twenty-Second Expanded Dakota Participating Area, San Juan 27-5 Unit, Rio Arriba County, New Mexico.

Gentlemen:

This is to advise that the New Mexico Oil Conservation Commission has two date approved the Twenty-Second Expanded Participating Area, Pakota Formation, for the San Juan 27-5 Unit, Rio Arriba County, low Mexico, subject to like approval by the United States Ceological Survey and the Possaissioner of Public Lands of the State of New Mexico.

Tive approved copies of the expansion are being forwarded to the United States Geological Survey, Roswell, and two copies are being returned to the Commissioner of Public Lands.

Very truly yours,

A. L. PORTER, Jr. Secretary-Director

ALP/JEIJog

cc: United States Geological Survey - Roswell Commissioner of Public Lands - Santa Fe

State of New Mexico

TELEPHONE 505-827-2748



ALEX J. ARMIJO COMMISSIONER

STULE TRANS

Commissioner of Public Lands

February 1, 1973

P. O. BOX 1148 SANTA FE, NEW MEXICO

El Paso Natural Gas Company

P. O. Box 1492

El Paso, Texas 79970

Re: San Juan 27-5 Unit
Rio Arriba County, New Mexico,
APPLICATION FOR APPROVAL OF THE
TWENTY-SECOND EXPANDED PARTICIPATING
AREA, Dakota Formation, Effective
May 1, 1972

ATTENTION: Mr. James R. Permenter

Gentlemen:

The Commissioner of Public Lands has this date approved the Twenty-Second Participating Area, Dakota Formation, for the San Juan 27-5 Unit, subject to like approval by the United States Geological Survey and the Oil Conservation Commission.

We are handing all eight (8) copies to the Oil Conservation Commission for their approval. After they approve two copies should be returned to the Commissioner of Public Lands, one copy should be retained by them and five (5) copies should be forwarded to the United States Geological Survey at Roswell for their consideration. After approval by the United States Geological Survey, two (2) copies should be returned to El Paso.

Very truly yours,

JACK PIERCE, Assistant Director 011 and Gas Department

AJA/JP/s

ce i

OCG-Santa Fe, New Maxico USGS-Roswell, New Maxico El Paso Natural Gas Companyol CONSERVATION COMM.
Santa Fe

El Paso, Texas 79999

January 30, 1973

Commissioner of Public Lands State of New Mexico Post Office Box 1148 Santa Fe, New Mexico 87501

Re: San Juan 27-5 Unit #14-08-001-950,
Rio Arriba County, New Mexico,
APPLICATION FOR APPROVAL OF THE
TWENTY-SACOND EXPANDED PARTICIPATING
AREA, Dakota Formation, Effective
May 1, 1972

Gentlemen:

We are enclosing for your approval eight (8) cobies of an Application for Approval of the Twenty-second Expanded Participating Area of the Dakota Formation for the referenced Unit.

If this Application meets with your approval, please execute all copies and forward them to the Oil Conservation Commission for its approval and execution. After this Application has been signed by the Commissioner of Public Lands and the Oil Conservation Commission, the Commissioner of Public Lands should retain two (2) copies for his file and the Oil Conservation Commission should retain one (1) copy for its file, and five (5) copies should be forwarded to the United States Geological Survey in Roswell, New Mexico, for its approval and further handling. After this Application has been approved and signed by the United States Geological Survey, two (2) copies should be returned to El Paso.

Yours very truly,

James R. Permenter Supervising Landman Land Department

Energy Resource Development

JRP:CTR:1j Enclosures

cc: Regional Oil & Gas Supervisor United States Geological Survey Drawer 1857 Roswell, New Mexico 88201

Oil Conservation Commission State of New Mexico Post Office Box 2088 Santa Fe, New Mexico 37501

El Paso Natural Gas Company

El Paso, Texas 79999

January 29, 1973

Regional Oil & Gas Supervisor United States Geological Survey Drawer 1857 Roswell, New Mexico 88201

Commissioner of Public Lands State of New Mexico Post Office Box 1148 Santa Fe, New Mexico 87501

Oil Conservation Commission State of New Mexico Post Office Box 2088 Santa Fe, New Mexico 87501

> Re: San Juan 27-5 Unit #14-08-001-950, Rio Arriba County, New Mexico, APPLICATION FOR APPROVAL OF THE TWENTY-SECOND EXPANDED PARTICIPATING AREA, Dakota Formation, Effective May 1, 1972

Gentlemen:

Pursuant to Section 11(b) of the San Juan 27-5 Unit Agreement #14-08-001-950, approved on August 31, 1953, El Paso Natural Gas Company, as Unit Operator, hereby respectfully requests approval of the Twenty-second Expanded Participating Area for the Dakota formation, to wit:

TWENTY-SECOND EXPANDED PARTICIPATING AREA - Effective May 1, 1972

Description of Lands	Acres
Township 27 North, Range 5 West, N.M.P.M.	
Section 33: N/2	320.00
Section 34: N/2	320.00
Section 35: All	640.00
Section 36: All	640.00
TOTAL	1,920.00

This proposed Twenty-second Revision of the Participating Area for the Dakota formation is predicated upon the determination by El Paso Natural Gas Company, as Unit Operator, that the following Dakota wells, which

Regional Oil & Gas Supervisor Commissioner of Public Lands Oil Conservation Commission Page Two

were completed outside the limits of the existing Dakota Participating Area, prove these lands to be capable of producing unitized substances in paying quantities from the Dakota formation, and brings such lands into participation on an inference basis. Production from these wells was also observed for a number of months, which further served to substantiate the commerciality thereof. These wells are as follows:

The San Juan 27-5 Unit #142 Well is located 990' from the North line and 1460' from the East line of Section 33, Township 27 North, Range 5 West, N.M.P.M. Said well was spudded on March 10, 1972, and completed on April 24, 1972, in the Dakota formation at a total depth of 7676'. The Dakota formation in the intervals between 7480'-7486', 7580'-7586', 7644'-7650' was treated with a sand-water fracturing process on April 19 and 21, 1972. The Dakota formation was shut-in on April 24, 1972, and after being shut-in for eleven (11) days the Dakota formation was tested on May 4, 1972, and following a three (3) hour blow-down period, gauged 2618 MCFGPD through a 3/4" choke and 2710 MCFGPD by the calculated absolute open-flow method, with an SIPC of 2564 psia and an SIPT of 2054 psia.

The San Juan 27-5 Unit #143 Well is located 1460' from the North line and 1460' from the East line of Section 34, Township 27 North, Range 5 West, N.M.P.M. Said well was spudded on February 27, 1972, and completed on April 26, 1972, in the Dakota formation at a total depth of 7722'. The Dakota formation in the intervals between 7514'-7526', 7622'-7632', 7660'-7668', 7692'-7702' was treated with a sand-water fracturing process on April 24, 1972. The Dakota formation was shut-in on April 27, 1972, and after being shut-in for nine (9) days the Dakota formation was tested on May 5, 1972, and following a three (3) hour blow-down period, gauged 2130 MCFGPD through a 3/4" choke and 2185 MCFGPD by the calculated absolute open-flow method, with an SIPC of 2587 psia and an SIPT of 1732 psia.

The San Juan 27-5 Unit #144 Well is located 1650' from the South line and 1840' from the West line of Section 35, Township 27 North, Range 5 West, N.M.P.M. Said well was spudded on February 17, 1972, and completed on April 29, 1972, in the Dakota formation at a total depth of 7814'. The Dakota formation in the intervals between 7586'-7592',

Regional Oil & Gas Supervisor Commissioner of Public Lands Oil Conservation Commission Page Three

7694'-7700', 7764'-7770', 7786'-7792' was treated with a sand-water fracturing process on April 28, 1972. The Dakota formation was shut-in for retest (was initially tested on May 15, 1972) on July 10, 1972, and after being shut-in for ten (10) days, the Dakota formation was tested on July 20, 1972, and following a three (3) hour blow-down period, gauged 1860 MCFGPD through a 3/4" choke and 1891 MCFGPD by the calculated absolute open-flow method, with an SIPC of 2581 psia and an SIPT of 2155 psia.

The San Juan 27-5 Unit #145 Well is located 800' from the North line and 800' from the East line of Section 35, Township 27 North, Range 5 West, N.M.P.M. Said well was spudded on February 5, 1972, and completed on May 1, 1972, in the Dakota formation at a total depth of 7900'. The Dakota formation in the intervlas between 7622'-7634', 7670'-7676', 7737'-7743', 7754'-7766', 7803'-7809', 7834'-7846' was treated with a sand-water fracturing process on April 30, 1972. The Dakota formation was shut-in on May 2, 1972, and after being shut-in for thirteen (13) days, the Dakota formation was tested on May 15, 1972, and following a three (3) hour blowdown period, gauged 1696 MCFGPD through a 3/4" choke and 1849 MCFGPD by the calculated absolute open-flow method, with an SIPC of 2547 psia and SIPT of 1711 psia.

San Juan 27-5 Unit #146 Well is located 890' from the South line and 840' from the West line of Section 36, Township 27 North, Range 5 West, N.M.P.M. Said well was spudded on March 22, 1972, and completed on May 4, 1972, in the Dakota formation at a total depth of 8469'. The Dakota formation in the intervals between 8200'-8208', 8244'-8252', 8332'-8340', 8380'-8388', 8408'-8416' was treated with a sand-water fracturing process on May 3, 1972. The Dakota formation was shut-in on May 5, 1972, and after being shut-in for ten (10) days, the Dakota formation was tested on May 15, 1972, and following a three (3) hour blow-down period, gauged 1718 MCFGPD through a 3/4" choke and 2092 MCFGPD by the calculated absolute open-flow method, with an SIPC of 2470 psia and an SIPT of 1262 psia.

In support of this application the following listed Exhibits are made a part hereof:

Regional Oil & Gas Supervisor Commissioner of Public Lands Oil Conservation Commission Page Four

EXHIBIT "A"

Ownership map reflecting the boundaries of the Unit and the proposed Twenty-second Expanded Participating Area of the Dakota formation within the San Juan 27-5 Unit.

EXHIBIT "B"

Geological Report on the Twenty-second Expanded Participating Area of the Dakota formation within the San Juan 27-5 Unit.

EXHIBIT "C"

Plate No. 1: San Juan 27-5 Dakota Structure Map Plate No. 2: San Juan 27-5 Dakota Isopach Map

EXHIBIT "D"

Table 1: Schedule of San Juan 27-5 Unit Dakota production and deliverability.

Attached hereto is Schedule XXIII showing the proposed Twenty-second Expanded Participating Area for the Dakota formation in the San Juan 27-5 Unit Area. This Schedule describes the Participating Area, shows the percentage of unitized substances allocated to each unitized tract, and the percentages of ownership in the tracts.

If this Twenty-second Expanded Participating Area of the Dakota formation meets with your approval, please indicate such approval in the space provided on the attached sheet and return an approved copy hereof for our files.

Copies of this letter and the Schedule are being sent to the working interest owners shown on the attached sheet.

acretery-Director

RES WORK NO COLUMN COMMISSION TRP-CTR-1:

JRP:CTR:1j Enclosures

SJ 27-5 Unit 4.3, TR.#14, NM-2100, NM-2005, NM-6850

cc: Mrs. Pepita O. Jeffus Executive Director

New Mexico Oil & Gas Accounting Commission

Yours very truly,

James R. Permenter Supervising Landman

Land Department

Energy Resource Development

All Commy, 197

SAN JUAN 27-5 UNIT Working Interest Owners

Mr. J. R. Abercrombie

Dr. W. E. Alsup

Amoco Production Company (3) Denver, Colorado

Amoco Production Company Farmington, New Mexico

Mrs. Lela L. Barkley

Mrs. Evelyn G. Brown

Mr. James A. Brown

Mr. Donald R. Candelaria

Mrs. Eulgoia C. Candelaria

Mrs. Eulogia C. Candelaria, Guardian of Nickie G. Candelaria, a minor

Mrs. Eulogia C. Candelaria, Guardian of Paul M. Candelaria, a minor

Mr. J. Fidel Candelaria

Mr. Orlando Candelaria

Mr. Pablo Leopoldo Candelaria

Central National Bank & Trust Co. of Des Moines, Trustee under the Will of Gerald F. Harrington, Deceased

Colorado Oil & Gas Corporation

Mr. Sam Dazzo & Frances Joy Dazzo

General American Oil Company of Texas

Mr. Thomas H. Harrington

Lt. Col. Langdon Dewey Harrison

Mr. Ralph H. McCullough

Mrs. Catherine B. McElvain, Individually and as Executrix of the Estate of T. H. McElvain, Deceased

Mr. Forrest B. Miller

Mrs. Curzelia C. Montoya

Mrs. Ophelia C. Montoya

N. B. S. Corporation

Northwest Production Corporation

Mr. H. O. Pool

Mr. Joe Quinn

Rincon Oil & Gas Corporation

Mr. M. A. Romero

Mrs. Mercedes Candelaria Skidmore

Texas Commerce Bank N.A., Ancillary Guardian of the Estate of John L. Abercrombie

Mr. Robert P. Tinnin

Mrs. Evelyn Ellen Wallace & Mr. James A. Brown, Trustees under the Last Will & Testament of A. W. Brown

The Wiser Oil Company

El Paso Malural Gas Company

El Paso, Texas 79999

September 15, 1972

Regional Oil & Gas Supervisor United States Geological Survey Drawer 1857 Roswell, New Mexico 88201

Commissioner of Public Lands State of New Mexico P. O. Box 1148 Santa Fe, New Mexico 87501

Oil Conservation Commission State of New Mexico P. O. Box 2088 Sarta Fe, New Mexico 87501

Re: San Juan 27-5 Unit #14-08-001-950
Rio Arriba County, New Mexico
TWENTY-FIRST EXPANDED PARTICIPATING
AREA, Dakota Formation, Effective

April 1, 1972

Gentlemen:

The captioned Expansion was approved by the Regulatory Bodies on the dates indicated:

United States Geological Survey - September 12, 1972 Commissioner of Public Lands - August 29, 1972 Oil Conservation Commission - August 31, 1972

Copies of this letter are being furnished to the working interest owners of the above-described Unit.

Yours very truly,

Charles T. Richardson

Senior Landman Land Department

Energy Resource Development

CTR:1j SJ 27-5 Unit 4.3


cc: Mrs. Pepita O. Jeffus, Executive Director, New Mexico Oil & Gas Accounting Commission
P. O. Box 2308
Santa Fe, New Mexico 87501



United States Department of the I

GEOLOGICAL SURVEY

Drawer 1857 Roswell, New Mexico 88201



September 12, 1972

El Paso Natural Gas Company

P. O. Box 1492

El Paso, Texas 79978

Attention: Mr. James R. Permenter

Gentlemen:

Your application of August 16, 1972, requesting approval of the twenty-first revision of the Dakota participating area for the San Juan 27-5 unit agreement, Rio Arriba County, New Mexico, No. 14-08-001-950 was approved on September 12, 1972, by the Oil and Gas Supervisor, U. S. Geological Survey, effective as of April 1, 1972.

The twenty-first revision embracing all of sec. 29 and the R½ sec. 30 all in T. 27 N., R. 5 W., N.M.P.M., enlarges the Dekota participating area from 18,523.99 acres to 19,483.99 acres. Such revision is based on unit well Nos. 140 in the NR½ sec. 29 and M1 in the SW½ sec. 30. Well No. 140 was completed August 24, 1972, for a calculated open flow potential of 3,383 MCFGPD from the Dakota interval 7,440 to 7,648 feet and well No. 141 was completed August 26, 1972, from the Dakota interval 7,280 to 7,492 feet for a calculated open flow potential of 4,512 MCFGPD

Copies of the approved application are being distributed to the appropriate Federal offices and two approved copies are returned herewith. You are requested to furnish the State of New Mexico and all other interested parties with appropriate evidence of this approval.

Sincerely yours,

TORIG. SELL) THE LERICK

N. O. FREDERICK Area Oil and Gas Supervisor

cc:

Washington (w/cy appln.)
Durango (w/cy appln.)
BIM, Santa Fe (ltr. only)
NMOCC, Santa Fe (ltr. only)
Com. of Pub. Lands, Santa Fe (ltr. only)

JAG111ham: 1h

OIL CONSERVATION COMMISSION

P. O. BOX 2088

SANTA FE, NEW MEXICO 87501

August 31, 1972

540

El Paso Natural Gas Company Box 1492 El Paso, Texas 79978

Attention: Mr. James R. Permenter

Re: Twenty-First Expanded
Dakota Participating
Area, San Juan 27-5
Unit, Rio Arriba County,
New Mexico

Gentlemen:

This is to advise that the New Mexico Oil Conservation Commission has this date approved the Twenty-First Revision of the Participating Area for the Dakota Formation for the San Juan 27-5 Unit, Rio Arriba County, New Mexico, subject to like approval by the United States Geological Survey and the Commissioner of Public Lands of the State of New Mexico.

Five approved copies of the application are being forwarded to the United States Geological Survey, Roswell, New Mexico.

Very truly yours,

A. L. PORTER, Jr. Secretary-Director

ALP/JEK/og

cc: United States Geological Survey - Roswell


Commissioner of Public Lands - Santa Fe

State of New Mexico



Commissioner of Public Lands

August 29, 1972



P. O. BOX 1148 SANTA FE, NEW MEXICO

ALEX J. ARMIJO COMMISSIONER

El Paso Natural Gas Company

P. O. Box 1492

El Paso, Texas 79978

Re: San Juan 27-5 Unit
Rio Arriba County, New Mexico
APPLICATION FOR APPROVAL OF THE
TWENTY-FIRST EXPANDED PARTICIPATING
AREA, Dakota Formation, effective
April 1, 1972

ATTENTION: Mr. James R. Permenter

Centlemen:

The Commissioner of Public Lands has this date approved the Twenty-First Expanded Farticipating Area, Dakota Formation, for the San Juan 27-5 Unit, subject to like approval by the United States Geological Survey and the Oil Conservation Commission.

We are handing all eight (8) copies to the Oil Conservation commission for their approval. After they approve two copies should be returned to the Commissioner of Public Lands, one copy should be retained by them and five (5) copies should be forwarded to the United States Geological Survey at Roswell for their consideration. After approval by the United States Geological Survey, two (2) copies should be returned to El Paso.

We have attached ε copy of the Exhibit "A" to each of the eight copies of the Twenty-First Expanded Participating Area and are returning five copies of the Exhibit surplus to our need.

Very truly yours,

RAY D. GRAHAM, Director Oil and Gas Department

AJA/RDG/s encls (5cpys of Exhibit "A")

cc: OCC-Santa Fe, New Mexico

El Paso Natural Gas Company AUG 1 & 1972

El Paso, Texas 79999

August 16, 1972

OIL CONSERVATION COMM.

Santa Fe

Commissioner of Public Lands State of New Mexico Post Office Box 1148 Santa Fe, New Mexico 87501

> San Juan 27-5 Unit #14-08-001-950, Rie Afriba County, New Mexico APPLICATION FOR APPROVAL OF THE TWENTY-FIRST EXPANDED PARTICIPATING AREA, Dakota Formation, effective April 1, 1972

Gentlemen:

We are enclosing for your approval eight (8) copies of an Application for Approval of the Twenty-first Expanded Participating Area of the Dakota Formation for the referenced Unit.

If this Application meets with your approval, please execute all copies and forward them to the Oil Conservation Commission for its approval and execution. After this Application has been signed by the Commissioner of Public Lands and the Oil Conservation Commission, the Commissioner of Public Lands should retain two (2) copies for his file and the Oil Conservation Commission should retain one (1) copy for its file, and five (5) copies should be forwarded to the United States Geological Survey in Roswell, New Mexico, for its approval and further handling. After this Application has been approved and signed by the United States Geological Survey, two (2) copies should be returned to El Paso.

Yours very truly,

James R. Permenter
Supervising Landman
Land Department

Energy Resource Development

JRP:CTR:1j Enclosures SJ 27-5 Unit 4.3

cc: Regional Oil & Gas Supervisor United States Geological Survey Drawer 1857 Roswell, New Mexico 88201 Oil Conservation Commission State of New Mexico P. O. Box 2088 Santa Fe, New Mexico 87501

El Paso Natural Gas Company


El Paso, Texas 79978

August 16, 1972

Regional Oil & Gas Supervisor United States Geological Survey Drawer 1857 Roswell, New Mexico 88201

Commissioner of Public Lands State of New Mexico Post Office Box 1148 Santa Fe, New Mexico 87501

Oil Conservation Commission State of New Mexico Post Office Box 2088 Santa Fe, New Mexico 87501



Re: San Juan 27-5 Unit, #14-08-001-950, Rio Arriba County, New Mexico, APPLICATION FOR APPROVAL OF THE TWENTY-FIRST EXPANDED PARTICIPATING AREA, Dakota Formation, Effective April 1, 1972

Gentlemen:

Pursuant to Section 11(b) of the San Juan 27-5 Unit Agreement #14-08-001-950, approved on August 31, 1953, El Paso Natural Gas Company, as Unit Operator, hereby respectfully requests approval of the Twenty-first Expanded Participating Area for the Dakota formation, to wit:

TWENTY-FIRST EXPANDED PARTICIPATING AREA - Effective April 1, 1972

Description of Lands		Acres
Township 27 North, Range 5 West, N.M.P.M.		
Section 29: All		640.00
Section 30: E/2		320.00
	Total	960.00

This proposed Twenty-first Revision of the Participating Area for the Dakota formation is predicated upon the determination by El Paso Natural Gas Company, as Unit Operator, that the San Juan 27-5 Unit #140 well, which was completed outside the limits of the existing Dakota Participating Area, and the #141 well, which was completed within the limits of the present

Regional Oil & Gas Supervisor Commissioner of Public Lands Oil Conservation Commission Page Two

Dakota Participating Area, prove these lands to be capable of producing unitized substances in paying quantities from the Dakota formation, and brings these lands into participation on an inference basis. These wells are as follows:

The San Juan 27-5 Unit #140 Well is located 890' from the North line and 850' from the East line of Section 29, Township 27 North, Range 5 West, N.M.P.M. Said well was spudded on March 8, 1972, and completed on April 14, 1972, in the Dakota formation at a total depth of 7667'. The Dakota formation in the intervals between 7440'-7452', 7546'-7556', 7580'-7586', 7598'-7608', 7618'-7628', 7638'-7648' was treated with a sandwater fracturing process on April 14, 1972. The Dakota formation was shut-in on April 15, 1972, and after being shut-in for nine (9) days the Dakota formation was tested on April 24, 1972, and following a three (3) hour blowdown period, gauged 3280 MCFGPD through a 3/4" choke and 3383 MCFGPD by the calculated absolute open-flow method, with an SIPC of 2604 psia and an SIPT of 2388 psia.

The San Juan 27-5 Unit #141 well is located 1460' from the South line and 1190' from the West line of Section 30, Township 27 North, Range 5 West, N.M.P.M. Said well was spudded on March 29, 1972, and completed on April 18, 1972, in the Dakota formation at a total depth of 7578'. The Dakota formation in the intervals between 7280'-7292', 7384'-7396', 7418'-7424', 7440'-7446', 7456'-7462', 7472'-7478', 7486'-7492' was treated with a sand-water fracturing process on April 18, 1972. The Dakota formation was shutin on April 19, 1972 and after being shut-in for seven (7) days, the Dakota formation was tested on April 26, 1972, and following a three (3) hour blow-down period, gauged 4311 MCFGPD through a 3/4" choke and 4512 MCFGPD by the calculated absolute open-flow method, with an SIPC of 2712 psia and an SIPT of 1999 psia.

In support of this application the following listed Exhibits are made a part hereof:

EXHIBIT "A"

Ownership map reflecting the boundaries of the Unit and the proposed Twenty-first Expanded Participating Area of the Dakota formation within the San Juan 27-5 Unit.

EXHIBIT "B"

Geological Report on the Twenty-first Expanded Participating Area of the Dakota formation within the San Juan 27-5 Unit.

Regional Oil & Gas Supervisor Commissioner of Public Lands Oil Conservation Commission Page Three

EXHIBIT "C"

Plate No. 1: San Juan 27-5 Dakota Structure Map Plate No. 2: San Juan 27-5 Dakota Isopach Map

EXHIBIT "D"

Table 1: Schedule of San Juan 27-5 Unit Dakota production and deliverability.

Attached hereto is Schedule XXII showing the proposed Twenty-first Expanded Participating Area for the Dakota formation in the San Juan 27-5 Unit Area. This Schedule describes the Participating Area, shows the percentage of unitized substances allocated to each unitized tract, and the percentages of ownership in the tracts.

If the Twenty-first Expanded Participating Area of the Dakota formation meets with your approval, please indicate such approval in the space provided on the attached sheet and return an approved copy hereof for our files.

Copies of this letter and the Schedule are being sent to the working interest owners shown on the attached sheet.

Yours very truly,

James R. Permenter Supervising Landman Land Department

Energy Resource Development

JRP:CTR:1j Enclosures SJ 27-5 Unit 4.3

cc: Mrs. Pepita O. Jeffus
Executive Director
New Mexico Oil & Gas Accounting Commission
Post Office Box 2308
Santa Fe, New Mexico 87501

APPROVES		DATE:
	Regional Oil and Gas Supervisor United States Geological Survey Subject to like approval by the Commissioner of Public Lands and the Oil Conservation Commission	
APPROVEL	Commissioner of Public Lands Subject to like approval by the United States Geological Survey and the Oil Conservation Commission	DATE: 8-29-72
APPROVE	Oil Conservation Commission Subject to like approval by the United States Geological Survey and the Commissioner of Public Lands	DATE: (mges 31, 1972

The foregoing approvals are for the Twenty-first Expanded Participating Areas of the Dakota formation, San Juan 27-5 Unit, #14-08-001-950, Rio Arriba County, New Mexico.

SAN JUAN 27-5 UNIT Working Interest Owners

Mr. J. R. Abercrombie

Dr. W. E. Alsup

Amoco Production Company (3) Denver, Colorado

Amoco Production Company Farmington, New Mexico

Mrs. Lela L. Barkley

Mrs. Evelyn G. Brown

Mr. James A. Brown

Mr. Donald R. Candelaria

Mrs. Eulogia C. Candelaria

Mrs. Eulogia C. Candelaria, Guardian of Nickie G. Candelaria, a minor

Mrs. Eulogia C. Candelaria, Guardian of Paul M. Candelaria, a minor

Mr. J. Fidel Candelaria

Mr. Orlando Candelaria

Mr. Pablo Leopoldo Candelaria

Central National Bank & Trust Co. of Des Moines, Trustee under the Will of Gerald F. Harrington, Deceased

Colorado Oil & Gas Corporation

Mr. Sam Dazzo & Frances Joy Dazzo

General American Oil Company of Texas

Mr. Thomas H. Harrington

Lt. Col. Langdon Dewey Harrison

Mr. Ralph H. McCullough

Mrs. Catherine B. McElvain, Individually & as Executrix of the Estate of T. H. McElvain, Deceased

Mr. Forrest B. Miller

Mrs. Curzelia C. Montoya

Mrs. Ophelia C. Montoya

N.B.S. Corporation

Northwest Production Corporation

Mr. H. O. Pool

Mr. Joe Quinn

Rincon Oil & Gas Corporation

Mr. M. A. Romero

Mrs. Mercedes Candelaria Skidmore

Texas Commerce Bank N.A., Ancillary Guardian of the Estate of John L. Abercrombie

Mr. Robert P. Tinnin

Mrs. Evelyn Ellen Wallace & Mr. James A. Brown, Trustees under the Last Will & Testament of A. W. Brown

The Wiser Oil Company

El Paso Natural Gas Company 540

El Paso, Texas 79978

June 20, 1972



Regional Oil and Gas Supervisor United States Geological Survey Drawer 1857 Roswell, New Mexico 88201

Commissioner of Public Lands State of New Mexico P. O. Box 1148 Santa Fe, New Mexico 87501

Oil Conservation Commission State of New Mexico P. O. Box 2088 Santa Fe, New Mexico 87501

Re: San Juan 27-5 Unit #14-08-001-950
Rio Arriba County, New Mexico
NOTICE OF COMPLETION OF ADDITIONAL
WELLS, Pictured Cliffs Formation

Gentlemen:

Pursuant to Section 11(a) of the San Juan 27-5 Unit Agreement, #14-08-001-950, approved August 31, 1953, El Paso Natural Gas Company, as Unit Operator, determined on the dates set out below that three (3) additional wells capable of producing unitized substances in paying quantities from the Pictured Cliffs Formation have been completed upon acreage committed to the Unit. These wells are as follows:

The San Juan 27-5 Unit #134 Well, located 1600' from the North line and 1090' from the West line of Section 26, Township 27 North, Range 5 West, N.M.P.M., Rio Arriba County, New Mexico, was spudded on April 27, 1972, and completed on May 2, 1972, in the Pictured Cliffs Formation at a total depth of 3432'. The Pictured Cliffs Formation in the intervals between 3294'-3300', 3326'-3332', 3354'-3360' was treated with a sand-water fracturing process on

United States Geological Survey Commissioner of Public Lands Oil Conservation Commission Page Two

June 20, 1972

May 10, 1972. The well was completed as a tubingless completion on May 2, 1972, and the Pictured Cliffs Formation was shut-in on May 17, 1972. After being shut-in for eight (8) days, the well was tested on May 25, 1972, and following a three-hour blow-down period gauged 642 MCFGPD through a 3/4" choke and 646 MCFGPD by the calculated absolute openflow method, with an SPIC of 782 psia. The committed drilling block upon which this well is located is described as the NW/4 of Section 26, Township 27 North, Range 5 West, N.M.P.M., containing 160.00 acres, for Unit purposes.

The foregoing drilling block was included in the San Juan 27-5 Unit Fourth Expanded Participating Area of the Pictured Cliffs Formation, effective August 1, 1957, as a result of the completion of the San Juan 27-5 Unit #27 (PM) Well. Therefore, the Participating Area is not enlarged.

The San Juan 27-5 Unit #135 Well, located 850' from the South line and 1500' from the East line of Section 26, Township 27 North, Range 5 West, N.M.P.M., Rio Arriba County, New Mexico, was spudded on April 20, 1972, and completed on April 27, 1972, in the Pictured Cliffs Formation at a total depth of The Pictured Cliffs Formation in the intervals between 3390'-3400', 3410'-3420' was treated with a sand-water fracturing process on April 28, 1972. The well was completed as a tubingless completion on April 27, 1972, and the Pictured Cliffs Formation was shut-in on May 2, 1972. After being shut-in for thirteen (13) days, the Pictured Cliffs Formation was tested on May 15, 1972, and following a three-hour blow-down period gauged 2194 MCFGPD through a 3/4" choke and 2732 MCFGPD by the calculated absolute open-flow method, with an SPIC of 495 psia. The committed drilling block upon which this well is located is described as the SE/4 of Section 26, Township 27 North, Range 5 West, N.M.P.M., containing 160.00 acres, for Unit purposes.

The foregoing drilling block was included in the San Juan 27-5 Unit Sixth Expanded Participating Area of the Pictured Cliffs Formation, effective August 1, 1958, as a result of the completion of the San Juan 27-5 Unit #33 (PM) Well. Therefore, the Participating Area is not enlarged.

United States Geological Survey Commissioner of Public Lands Oil Conservation Commission Page Three

June 20, 1972

The San Juan 27-5 Unit #136 Well, located 1175' from the North line and 1490' from the West line of Section 36. Township 27 North, Range 5 West, N.M.P.M., Rio Arriba County, New Mexico, was spudded on April 12, 1972, and completed on April 20, 1972, in the Pictured Cliffs Formation at a total depth of 3617'. The Pictured Cliffs Formation in the intervals between 3494'-3504', 3512'-3520' was treated with a sand-water fracturing process on April 28. 1972. The well was completed as a tubingless completion on April 20, 1972, and the Pictured Cliffs Formation was shutin on May 2, 1972. After being shut-in for thirteen (13) days, the Pictured Cliffs Formation was tested on May 15, 1972, and following a three-hour blow-down period gauged 2496 MCFGPD through a 3/4" choke and 3466 MCFGPD by the calculated absolute open-flow method, with an SIPC of 477 psia. The committed drilling block upon which this well is located is described as the NW/4 of Section 36, Township 27 North, Range 5 West, N.M.P.M., containing 160.00 acres, for Unit purposes.

The foregoing drilling block was included in the San Juan 27-5 Unit Initial Expanded Participating Area of the Pictured Cliffs Formation, effective October 26, 1956, as a result of the completion of the San Juan 27-5 Unit #18 (PM) Well. Therefore, the Participating Area is not enlarged.

Copies of this letter are being sent to the working interest owners as shown on the attached sheet.

Yours very truly,

∄ames R. Permenter Supervising Landman

Land Department

Energy Resource Development

JRP: CTR: nja S.J. 27-5 Unit 4.1.1, TR 14 NM-2005 NM-4940 NM-6850

cc: Mrs. Pepita O. Jeffus Executive Director New Mexico Oil & Gas Accounting Commission

Mr. J. R. Abercrombie

Dr. W. E. Alsup

Amoco Production Company (3) Denver, Colorado

Amoco Production Company Farmington, New Mexico

Mrs. Lela L. Barkley

Mrs. Evelyn G. Brown

Mr. James A. Brown

Mr. Donald R. Candelaria

Mrs. Eulogia C. Candelaria

Mrs. Eulogia C. Candelaria, Guardian of Nickie G. Candelaria, a minor

Mrs. Eulogia C. Candelaria, Guardian of Paul M. Candelaria, a minor

Mr. J. Fidel Candelaria

Mr. Orlando Candelaria

Mr. Pablo Leopoldo Candelaria

Central National Bank & Trust Co. of Des Moines, Trustee under the Will of Gerald F. Harrington, Deceased

Colorado Oil & Gas Corporation

Mr. Sam Dazzo & Frances Joy Dazzo

General American Oil Company of Texas

Mr. Thomas H. Harrington

Lt. Col. Langdon Dewey Harrison

Mr. Ralph H. McCullough

Mrs. Catherine B. McElvain, Individually & as Executrix of the Estate of T. H. McElvain, Deceased

Mr. Forrest B. Miller

Mrs. Curzelia C. Montoya

Mrs. Ophelia C. Montoya

N. B. S. Corporation

Northwest Production Corporation

Mr. H. O. Pool

Mr. Joe Quinn

Rincon Oil & Gas Corporation

Mr. M. A. Romero

Mrs. Mercedes Candelaria Skidmore

Texas Commerce Bank N. A., Ancillary Guardian of the Estate of John L. Abercrombie

Mr. Robert P. Tinnin

Mrs. Evelyn Ellen Wallace & Mr. James A. Brown, Trustees under the Last Will & Testament of A. W. Brown

The Wiser Oil Company

El Paso Natural Gas Company

June 8, 1972

JUN-12 1972

OIL CONSERVATION CULVA

Santa Fe

Regional Oil & Gas Supervisor United States Geological Survey Drawer 1857 Roswell, New Mexico 88201

Commissioner of Public Lands State of New Mexico Post Office Box 1148 Santa Fe, New Mexico 87501

Oil Conservation Commission State of New Mexico Post Office Box 2088 Santa Fe, New Mexico 87501

> Re: San Juan 27-5 Unit #14-08-001-950, Rio Arriba County, New Mexico NOTICE OF COMPLETION OF ADDITIONAL WELLS, Dakota Formation

Gentlemen:

Pursuant to Section 11(b) of the San Juan 27-5 Unit Agreement #14-08-001-950 approved on August 31, 1953, E1 Paso Natural Gas Company, as Unit Operator, determined on the dates set out below that three (3) additional wells capable of producing unitized substances in commercial quantities from the Dakota Formation have been completed upon acreage committed to the subject Unit. These wells are as follows:

The San Juan 27-5 Unit #137 Well, located 1750' from the North line and 1500' from the East line of Section 18, Township 27 North, Range 5 West, N.M.P.M., Rio Arriba County, New Mexico, was spudded on February 4, 1972 and completed on April 9, 1972, in the Dakota Formation at a total depth of 7753'. The Dakota Formation in the intervals between 7496'-7502', 7522'-7534', 7636'-7648', 7668'-7684', 7686'-7692', 7714'-7730' was treated with a sand-water fracturing process on April 8, 1972. The well was shut-in on April 9, 1972, and after being shut-in for eight (8) days, the well was tested on April 17, 1972, and following a three (3) hour blow-down period, the Dakota Formation gauged 3964 MCFGPD through a 3/4" choke, and 4123 MCFGPD by the calculated absolute open-flow method, with an SIPC of 2623 psia and an SIPT of

Regional Oil & Gas Supervisor Commissioner of Public Lands



Page 2

2618 psia. The committed spacing unit upon which this well is located is described as the E/2 of Section 18, Township 27 North, Range 5 West, N.M.P.M., containing 320.00 acres, for Unit purposes.

The spacing unit for this well was included in the San Juan 27-5 Unit Nineteenth Expanded Dakota Participating Area effective August 1, 1971, and the completion of this well does not warrant any further expansion of the Dakota Participating Area.

The San Juan 27-5 Unit #138 Well, located 1800' from the North line and 1600' from the East line of Section 19, Township 27 North, Range 5 West, N.M.P.M., Rio Arriba County, New Mexico, was spudded on February 17, 1972 and completed on April 11, 1972, in the Dakota Formation at a total depth of 7622'. The Dakota Formation in the intervals between 7386'-7398', 7494'-7510', 7528'-7536', 7548'-7560', 7578'-7590', was treated with a sand-water fracturing process on April 9, 1972. The well was shutin on April 11, 1972, and after being shut-in for ten (10) days, the well was tested on April 21, 1972, and following a three (3) hour blow-down period, the Dakota Formation gauged 2025 MCFGPD through a 3/4" choke, and 2082 MCFGPD by the calculated absolute open-flow method, with an SIPC of 2697 psia and an SIPT of 2227 psia. The committed spacing unit upon which this well is located is described as the E/2 of Section 19, Township 27 North, Range 5 West, N.M.P.M., containing 320.00 acres, for Unit purposes.

The spacing unit for this well was included in the San Juan 27-5 Unit, Twentieth Expanded Dakota Participating Area effective September 1, 1971, and the completion of this well does not warrant any further expansion of the Dakota Participating Area.

The San Juan 27-5 Unit #139 Well, located 1840' from the South line and 1840' from the West line of Section 20, Township 27 North, Range 5 West, N.M.P.M., Rio Arriba County, New Mexico, was spudded on February 27, 1972 and completed on March 7, 1972, in the Dakota Formation at a total depth of 7871'. The Dakota Formation in the intervals between 7624'-7632', 7722'-7734', 7760'-7768', 7778'-7790', 7802'-7814', 7822'-7830', was treated with a sand-water fracturing process on April 12, 1972. The well was shut-in on April 13, 1972, and after being shut-in for seven (7) days, the well was tested on April 20, 1972, and following a three (3) hour blow-down period, the Dakota Formation gauged 2151 MCFGPD through a 3/4" choke, and 2229 MCFGPD by the calculated absolute open-flow method, with an SIPC of 2574 psia and an SIPT of 2562 psia. The committed spacing unit upon which this well is located is

Regional Oil & Gas Supervisor Commissioner of Public Lands Oil Conservation Commission Page Three

described as the W/2 of Section 20, Township 27 North, Range 5 West, N.M.P.M., containing 320.00 acres, for Unit purposes.

The spacing unit for this well was included in the San Juan 27-5 Unit Nineteenth Expanded Dakota Participating Area effective August 1, 1971, and the completion of this well does not warrant any further expansion of the Dakota Participating Area.

Copies of this letter are being sent to the working interest owners as shown on the attached sheet.

Yours very truly,

James R. Permenter Supervising Landman

Land Department

Energy Resource Development

JRP:CTR:1j SJ 27-5 Unit 4.3.1 NM-2106 NM-697

cc: Mrs. Pepita O. Jeffus
Executive Director
New Mexico Oil & Gas Accounting Commission
Post Office Box 2308
Santa Fe, New Mexico 87501

SAN JUAN 27-5 UNIT Working Interest Owners

Mr. J. R. Abercrombie

Dr. W. E. Alsup

Amoco Production Company Farmington, New Mexico

Amoco Production Company (3) Denver, Colorado

Mrs. Lela L. Barkley

Mrs. Evelyn G. Brown

Mr. James A. Brown

Mr. Donald R. Candelaria

Mrs. Eulogia C. Candelaria

Mrs. Eulogia C. Candelaria, Guardian of Nickie G. Candelaria, a minor

Mrs. Eulogia C. Candelaria, Guardian of Paul M. Candelaria, a minor

Mr. J. Fidel Candelaria

Mr. Orlando Candelaria

Mr. Pablo Leopoldo Candelaria

Central National Bank & Trust Co. of Des Moines, Truesee under the Will of Gerald F. Harrington, Dec'd.

Colorado Oil & Gas Corporation

Mr. Sam Dazzo & Frances Joy Dazzo

General American Oil Company of Texas

Mr. Thomas H. Harrington

Lt. Col. Langdon Dewey Harrison

Mr. Ralph H. McCullough

Mrs. Catherine B. McElvain, Individually and as Executrix of the Estate of T. H. McElvain, Deceased

Mr. Forrest Miller

Mrs. Curzelia C. Montoya

Mrs. Ophelia C. Montoya

N. B. S. Corporation

Northwest Production Corporation

Mr. H. O. Pool

Mr. Joe Quinn

Rincon Oil & Gas Corporation

Mr. M. A. Romero

Mrs. Mercedes Candelaria Skidmore

Texas Commerce Bank N.A., Ancillary Guardian of the Estate of John L. Abercrombie

Mr. Robert P. Tinnin

Mrs. Evelyn Ellen Wallace & Mr. James A. Brown, Trustees under the Last Will and Testament of A. W. Brown

The Wiser Oil Company

El Paso Natural Gas Company



Regional Oil & Gas Supervisor United States Geological Survey Drawer 1857 Roswell, New Mexico 88201

Commissioner of Public Lands State of New Mexico Post Office Box 1148 Santa Fe, New Mexico 87501

Oil Conservation Commission State of New Mexico Post Office Box 2088 Santa Fe, New Mexico 87501

> Re: San Juan 27-5 Unit #14-08-001-950, Rio Arriba County, New Mexico NINETEENTH AND TWENTIETH EXPANDED PARTICIPATING AREAS, Dakota Formation, Effective August 1, 1971 and September 1, 1971, Respectively

Gentlemen:

The captioned Expansions were approved by the Regulatory Bodies on the dates indicated:

> United States Geological Survey - May 12, 1972 Commissioner of Public Lands - April 24, 1972 Oil Conservation Commission - April 28, 1972

Copies of this letter are being furnished to the working interest owners of the above described Unit.

Yours very truly,

Charles T. Richardson

Senior Landman Land Department

Energy Resource Development

CTR:1j SJ 27-5 Unit 4.3

cc: Mrs. Pepita O. Jeffus Executive Director New Mexico Oil & Gas Accounting Commission



United States Department of the Interior 540

GEOLOGICAL SURVEY

Drawer 1857 Roswell, New Mexico 88201

May 12, 1972

El Paso Natural Gas Company

P. O. Box 1492

El Paso, Texas 79999

Attention: Mr. James R. Permenter

Gentlemen:

Your application of April 18, 1972, requesting approval of the nineteenth and twentieth revisions of the Dakota participating area for the San Juan 27-5 unit agreement, Rio Arriba County, New Mexico, No. 14-08-001-950, was approved on May 12, 1972, by the Regional Oil and Gas Supervisor, U. S. Goolegical Survey, effective as of August 1, 1971, and September 1, 1971, respectively.

The mineteenth revision adds 961.08 acres described as all of sec. 18 and the Wa of sec. 20 all in T. 27 N., R. 5 W., M.M.P.M., which enlarges the Dakota participating area to 17,361.95 acres. Such revision is based on unit well Nos. 123, 126, and ill located in the SWk of secs. 17 and 7 and the NEk sec. 20, respectively. Well No. 123 was completed August 17, 1971, for a calculated open flow potential of 3,509 MCFGFD from the Dakota interval 7,366 to 7,581 feet. Well No. 126 was completed August 20, 1971, for a calculated open flow potential of 4,937 MCFGFD from the Dakota interwal 7,526 to 7,758 feet and well Me. 131 was also completed August 17, 1971, for a calculated open flow potential of 3,258 MCFGFD from the Dakota interval 7.433 to 7.666.

The twentieth revision adds 962.04 acres described as all of sec. 19 and Lots 1, 2, 3, 4, and ElWk sec. 30 all in T. 27 N., R. 5 W., N.M.P.H., thereby enlarging the Dakota perticipating area to 18,523.99 acres and is based on the completion of unit well No. 133 located in the SWk of sec. 19. Such well was completed September 1, 1971, for a calculated open flow potential of 5,438 MCFCFD from the Dakota interval 7,274 to 7,474 feet.

ILLEGIBLE

Copies of the approved application are being distributed to the appropriate Federal offices and two approved capies are being returned herewith. You are requested to furnish the State of New Mexico and all other interested perties with appropriate evidence of this approval.

Sincerely yours,

(ORIG. SGD.) N. O. FREDERICK

N. O. FREINGICK Regional Oil and Gos Supervisor

Washington (w/cy appln.) Durango (w/cy appln.) BLM, Santa Fe (Itr. only) NAOCC, Santa Fe (itr. only) Com. Pub. Lands, Santa Fe (1tr. only)

JAGillham: 1h

ILLEGIBLE

El Paso Natural Gas Company El Paso, Textes

El Paso, Texas May 9, 1972

Regional Oil & Gas Supervisor United States Geological Survey Drawer 1857 Roswell, New Mexico 88201

Commissioner of Public Lands State of New Mexico Post Office Box 1148 Santa Fe, New Mexico 87501

Oil Conservation Commission State of New Mexico Post Office Box 2088 Santa Fe, New Mexico 87501

Re: San Juan 27-5 Unit #14-08-001-950
Rio Arriba County, New Mexico
SEVENTEENTH AND REVISED EIGHTEENTH
EXPANDED PARTICIPATING AREAS, Dakota
Formation, Effective May 1, 1971 and
June 1, 1971, Respectively

Gentlemen:

The captioned Expansions were approved by the Regulatory Bodies on the dates indicated:

United States Geological Survey - May 4, 1972 Commissioner of Public Lands - April 24, 1972 Oil Conservation Commission - April 28, 1972

Copies of this letter are being furnished to the working interest owners of the above described Unit.

Yours very truly,

James R. Permenter Supervising Landman Land Department

Energy Resource Development

JRP:1j

cc: Mrs. Pepita O. Jeffus
 Executive Director
 New Mexico Oil & Gas Accounting Commission



United States Department of the Interior


GEOLOGICAL SURVEY

Drawer 1857 Reswell, New Maxico 88201

May 4, 1972

El Paso Natural Gas Company P.O. Box 1492 El Paso, Texas 79999

Attention: Mr. James R. Permenter



Gentlemen:

Your application of April 18, 1972, requesting approval of the seventeenth and eighteenth revisions of the Bekota participating area for the San Juan 27-5 unit agreement, Rio Arriba County, New Mexico, No. 14-G8-G01-950, was approved on May 4, 1972, by the Regional Oil and Gas Supervisor, U. S. Geological Survey, effective as of May 1, and June 1, 1971, respectively.

The seventeenth revision adds 960 acres described as all of sec. 26 and the Sk sec. 27 all in T. 27 N., R. 5 W., N.M.F.M., which enlarges the Dakota participating area to 15,960.87 acres and is based on the completion of unit well Nos. 128 and 129 located in the SWk of sec. 27 and sec. 26, respectively. Unit well No. 128 was completed May 28, 1971, for a calculated open flow potential of 3,321 MCFGFD from the Dakota interval 7,444 to 7,670 feet. Unit well No. 129 was also completed May 28, 1971, for a calculated open flow potential of 3,756 MCFGFD from the Dakota interval 7,474 to 7,732 feet.

The eighteenth revision adds 640 acres described as all of sec. 25, T. 27 N., R. 5 W., N.M.P.M., which enlarges the Bakota participating area to 16,600.87 acres and is based on the completion of unit well No. 127 located in the SWk of sec. 25. Such well was completed June 29, 1971, for a calculated open flow potential of 3,678 MCFGPD from the Dakota interval 7,641 to 7,856 feet.

Copies of the approved application are being distributed to the appropriate Federal offices and two approved copies are being returned

herewith. You are requested to furnish the State of New Mexico and all other interested parties with appropriate evidence of this approval.

Sincerely yours,

(OF.

N. O. FREDERICK Regional Oil and Gas Supervisor

Washington (w/cy appln)
Durango (w/cy appln)
BIM, Santa Fe (ltr only)
MMOCC, Santa Fe (ltr only)
Com. Pub. Lands, Santa Fe (ltr only)

JAG111ham:ds

OIL CONSERVATION COMMISSION P. O. BOX 2088

SANTA FE, NEW MEXICO 87501

April 28, 1972

540

El Paso Natural Gas Company Box 1492 El Paso, Texas 79999

Attention: Mr. James R. Permenter

: Nineteenth and Twentieth Expanded Dakota Participating Areas, San Juan 27-5 Unit, Rio Arriba County, New Mexico

Gentlemen:

This is to advise that the New Mexico Oil Conservation Commission has this date approved the Nineteenth and Twentieth Participating Areas for the Dakota Formation for the San Juan 27-5 Unit, Rio Arriba County, New Mexico, subject to like approval by the United States Geological Survey and the Commissioner of Public Lands of the State of New Mexico.

Five approved copies are being forwarded to the United States Geological Survey, Roswell, New Mexico.

Very truly yours,

A. L. PORTER, Jr. Secretary-Director

ALP/JEK/oq

cc: United States Geological Survey - Roswell Commissioner of Public Lands - Santa Fe

OIL CONSERVATION COMMISSION

P. O. BOX 2088

SANTA FE, NEW MEXICO 87501

April 28, 1972

540

El Paso Natural Gas Company Box 1492 El Paso, Texas 79978

Attention: Mr. James R. Permenter

Re: Seventeenth and Revised
Eighteenth Expanded Dakota
Participating Areas, San Juan
27-5 Unit, Rio Arriba County,
New Mexico.

Gentlemen:

This is to advise that the New Mexico Oil Conservation Commission has this date approved the Seventeenth and Revised Eighteenth Expanded Participating Areas for the Dakota Formation for the San Juan 27-5 Unit, Rio Arriba County, New Mexico, subject to like approval by the United States Geological Survey and the Commissioner of Public Lands of the State of New Mexico.

Five approved copies are being forwarded to the United States Geological Survey, Roswell, New Mexico.

Very truly yours,

A. L. PORTER, Jr. Secretary-Director

ALP/JEK/og

cc: United States Geological Survey - Roswell Commissioner of Public Lands - Santa Fe April 24, 1972

El Paso Natural Cas Company

P. O. Box 1492

El Paso, Texas 79978

Re: San Juan 27-5 Unit
Rio Arriba County, New Mexico
APPLICATION FOR APPROVAL OF THE
SEVENTEENTH, REVISED EIGHTSENTH,
HIMSTERNTH AND TWENTIETH EXPANDED
PARTICIPATING AREAS, Dakota Yornation
Effective May 1, 1971, June 1, 1971,
August 1, 1971 and September 1, 1971,
Respectively

ATTENTION: Mr. James R. Permenter

Centlemen:

The Commissioner of Public Lands has this date approved the Seventeenth and the <u>Revised Eighteenth</u> Expanded Participating areas, also the Nineteenth and Twentieth Expanded Participating Areas, Dakota formation, for the captioned unit, subject to like approval by the United States Geological Survey and the Oil Conservation Commission.

We are retaining two copies and handing (6) copies to the Oil Conservation Commission for their approval and requesting that they forward five (5) copies to the United States Geological Survey at Roswell for their consideration.

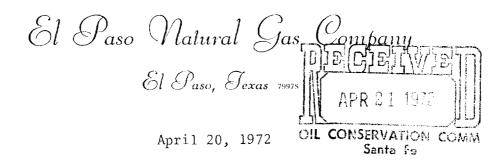
Very truly yours,

RAY D. GRAHAM, Director Oil and Gas Department

AJA/RDG/s

ce:

USGS-Roswell, New Mexico OCC- Santa Fe, New Mexico



Commissioner of Public Lands State of New Mexico P. O. Box 1148 Santa Fe, New Mexico 87501

> San Juan 27-5 Unit #14-08-001-950, Rio Arriba County, New Mexico, APPLICATION FOR APPROVAL OF THE SEVENTEENTH, REVISED EIGHTEENTH, NINETEENTH AND TWENTIETH EXPANDED PARTICIPATING AREAS, Dakota Formation Effective May 1, 1971, June 1, 1971, August 1, 1971 and September 1, 1971, Respectively

Gentlemen:

Enclosed are eight (8) copies of an Application for Approval of the Seventeenth and Revised Eighteenth Expanded Participating Areas for the Dakota Formation of the subject Unit. These Expansions were initially submitted on January 10, 1972, and you approved same January 19, 1972, with the Oil Conservation Commission joining in such approval on January 20, 1972. The United States Geological Survey in Roswell, New Mexico, however, returned both Expansions on March 1, 1972, and requested that the Eighteenth Expansion be revised to additionally include the E/2 of Sec. 25, T-27-N, R-5-W, N.M.P.M. This revision in the Eighteenth Expansion has been effected (the Seventeenth Expansion remains as originally submitted), and both Expansions are hereby resubmitted for approval.

We are also enclosing eight (8) copies of an Application for Approval of the Nineteenth and Twentieth Expanded Participating Areas for the Dakota Formation in the Unit for your further action.

If these Applications meet with your approval, please execute all copies and forward them to the Oil Conservation Commission for approval and execution. After these Applications have been

Commissioner of Public Lands Page Two

signed by the Commissioner of Public Lands and the Oil Conservation Commission, the Commissioner of Public Lands should retain two (2) copies of each Application for its files and the Oil Conservation Commission should retain one (1) copy each for its files, and five (5) copies of each Application should then be forwarded to the United States Geological Survey in Roswell, New Mexico, for approval and further handling. After the Applications have been approved and signed by the United States Geological Survey, two (2) copies should be returned to El Paso.

Yours very truly,

Original Clare Co. Carles R. PEll (1949)

James R. Permenter
Supervising Landman
Land Department
Energy Resource Development

JRP:CTR:1j S.J. 27-5 Unit 4.3

cc: Regional Oil & Gas Supervisor United States Geological Survey Drawer 1857 Roswell, New Mexico 88201

> Oil Conservation Commission State of New Mexico P. O. Box 2088 Santa Fe, New Mexico 87501

El Paso Natural Gas Company

SI Paso, Texas SPIE CIETY/TEND APR 21 1972

April 19, 1972 CONSERVATION COMM.

64

Regional Oil & Gas Supervisor United States Geological Survey Drawer 1857 Roswell, New Mexico 88201

Commissioner of Public Lands State of New Mexico Post Office Box 1148 Santa Fe, New Mexico 87501

Oil Conservation Commission State of New Mexico Post Office Box 2088 Santa Fe, New Mexico 87501

Re: San Juan 27-5 Unit #130 Dakota Well, NE/4 Sec. 26, T-27-N, R-5-W, N.M.P.M., Rio Arriba County, New Mexico

Gentlemen:

Enclosed is a Notice of Completion of Additional Well covering the captioned.

This Completion Notice was originally submitted on January 12, 1972, but was returned by the United States Geological Survey, Roswell, New Mexico, without action, when the Seventeenth and Eighteenth Dakota Expansions were sent back for a revision in the Eighteenth Expansion. The Eighteenth Expansion has now been revised and resubmitted for approval with the Seventeenth Expansion, and the enclosed Notice is therefore furnished as a matter pertaining to the Seventeenth Expansion.

Yours very truly,

Charles J. Richardson
Charles T. Richardson

Senior Landman Land Department

Energy Resource Development

CTR:1j S.J. 27-5 Unit 4.3.1

El Paso Malural Gas Company Nachtal

El Paso, Texas 79999

March 6 20 11. 72

April 18, 1972



Regional Oil & Gas Supervisor United States Geological Survey Drawer 1857 Roswell, New Mexico 88201

Commissioner of Public Lands State of New Mexico Post Office Box 1148 Santa Fe, New Mexico 87501

Oil Conservation Commission State of New Mexico Post Office Box 2088 Santa Fe, New Mexico 87501

Re: San Juan 27-5 Unit, #14-08-001-950,
Rio Arriba County, New Mexico,
APPLICATION FOR APPROVAL OF THE NINETEENTH
AND TWENTIETH EXPANDED PARTICIPATING AREAS,
Dakota Formation, Effective August 1, 1971,
and September 1, 1971, Respectively.

Gentlemen:

Pursuant to Section 11(b) of the San Juan 27-5 Unit Agreement #14-08-001-950 approved on August 31, 1953, El Paso Natural Gas Company, as Unit Operator, hereby respectfully requests approval of the Nineteenth and Twentieth Expanded Participating Areas for the Dakota formation, to wit:

NINETEENTH EXPANDED PARTICIPATING AREA - Effective August 1, 1971

Description of Lands		Acres
Township 27 North, Range 5 West, N.M.P.M.		
Section 18: Lots 1,2,3,4, E/2 W/2, E/2 (A11)		641.08
Section 20: W/2		320.00
	Total	961.08

This proposed Nineteenth Revision of the Participating Area for the Dakota formation is predicated upon the determination by El Paso Natural Gas Company, as Unit Operator, that the San Juan 27-5 Unit #123, #126 and #131 Wells,

which were completed within the limits of the existing Dakota Participating Area, prove these lands to be capable of producing unitized substances in paying quantities from the Dakota formation, and brings these lands into participation on an inference basis. These wells are as follows:

The San Juan 27-5 Unit #123 Well is located 1180' from the South line and 1465' from the West line of Section 17, Township 27 North, Range 5 West, N.M.P.M. Said well was spudded on July 25, 1971, and completed on August 6, 1971, in the Dakota formation at a total depth of 7625'. The Dakota formation in the intervals between 7366'-7372', 7388'-7400', 7492'-7504', 7532'-7538', 7548'-7560' was treated with a sandwater fracturing process on August 5, 1971. The Dakota formation was shut-in on August 6, 1971, and after being shut-in for eleven (11) days the Dakota formation was tested on August 17, 1971, and following a three (3) hour blow-down period, gauged 3393 MCFGPD through a 3/4" choke and 3509 MCFGPD by the calculated absolute open-flow method, with an SIPC of 2647 psia and an SIPT of 2309 psia.

The San Juan 27-5 Unit #126 Well is located 1650' from the South line and 1550' from the West line of Section 7, Township 27 North, Range 5 West, N.M.P.M. Said well was spudded on July 30, 1971, and completed on August 10, 1971, in the Dakota formation at a total depth of 7776'. The Dakota formation in the intervals between 7526'-7532', 7550'-7562', 7652'-7664', 7694'-7700', 7710'-7722', 7746'-7758' was treated with a sandwater fracturing process on August 9, 1971. The Dakota formation was shut-in on August 11, 1971 and after being shut-in for nine (9) days, the Dakota formation was tested on August 20, 1971, and following a three (3) hour blow-down period gauged 4754 MCFGPD through a 3/4" choke and 4937 MCFGPD by the calculated absolute open-flow method, with an SIPC of 2642 psia and an SIPT of 2450 psia.

The San Juan 27-5 Unit #131 Well is located 810' from the North line and 1460' from the East line of Section 20, Township 27 North, Range 5 West, N.M.P.M. Said well was spudded on July 16, 1971, and completed on July 30, 1971, in the Dakota formation at a total depth of 7700'. The Dakota formation in the intervals between 7433'-7439', 7460'-7466', 7560'-7572', 7601'-7605', 7618'-7626', 7634'-7644', 7654'-7666' was treated with a sand-water fracturing process on July 29, 1971. The Dakota formation was shut-in on July 31, 1971, and after being shut-in for seventeen (17) days, the Dakota formation was tested on August 17, 1971, and following a three (3) hour blow-down period gauged 3184 MCFGPD through a 3/4" choke and 3258 MCFGPD by the calculated absolute open-flow method, with an SIPC of 2634 psia and an SIPT of 2371 psia.

TWENTIETH EXPANDED PARTICIPATING AREA - Effective September 1, 1971

Description of Lands		Acres
Township 27 North, Range 5 West, N.M.P.M.		
Section 19: Lots 1,2,3,4, E/2 W/2, E/2 (All)		641.76
Section 30: Lots 1,2,3,4, E/2 W/2 (W/2)		320.28
	Tota1	962.04

Page Three April 18, 1972

This proposed Twentieth Expanded Participating Area of the Dakota formation is predicated upon the determination by El Paso Natural Gas Company, as Unit Operator, that the San Juan 27-5 Unit #133 Well is capable of producing unitized substances in paying quantities from the Dakota formation. This well is as follows:

The San Juan 27-5 Unit #133 Well is located 1150' from the South line and 1150' from the West line of Section 19, Township 27

North, Range 5 West, N.M.P.M. Said well was spudded on August 8, 1971, and completed on August 18, 1971, in the Dakota formation at a total depth of 7552'. The Dakota formation in the intervals between 7274'-7280', 7344'-7350', 7372'-7384', 7412'-7418', 7432'-7438', 7450'-7456', 7468'-7474' was treated with a sand-water fracturing process on August 17, 1971. The Dakota formation was shut-in on August 18, 1971, and after being shut-in for thirteen (13) days, the Dakota formation was tested on September 1, 1971, and following a three (3) hour blow-down period gauged 5220 MCFGPD through a 3/4" choke and 5438 MCFGPD by the calculated absolute open-flow method, with an SIPC of 2727 psia and an SIPT of 2727 psia.

In support of this application the following listed Exhibits are made a part hereof:

EXHIBIT "A"

Ownership map reflecting the boundaries of the Unit and the proposed Nineteenth and Twentieth Expanded Participating Areas of the Dakota formation within the San Juan 27-5 Unit.

EXHIBIT "B"

Geological Report on the Nineteenth and Twentieth Expanded Participating Areas of the Dakota formation within the San Juan 27-5 Unit.

EXHIBIT "C"

Plate No. 1: San Juan 27-5 Dakota Structure Map Plate No. 2: San Juan 27-5 Dakota Isopach Map

EXHIBIT "D"

Table 1: Schedule of San Juan 27-5 Unit Dakota production and deliverability.

Attached hereto are Schedules XX and XXI showing the proposed Nineteenth and Twentieth Expanded Participating Areas for the Dakota formation in the San Juan 27-5 Unit Area. These Schedules describe the Participating Area, show the percentage of unitized substances allocated to each unitized tract, and the percentages of ownership in the tracts.

If the Nineteenth and Twentieth Expanded Participating Areas of the Dakota formation meet with your approval, please indicate such approval

in the space provided on the attached sheet and return an approved copy hereof for our files.

Copies of this letter and the Schedules are being sent to the working interest owners shown on the attached sheet.

Yours very truly,

James R. Permenter Supervising Landman Land Department

Energy Rescurce Development

James R. Permanter

JRP:CTR:khs Enclosures San Juan 27-5, 4.3

cc: Mrs. Pepita O. Jeffus Executive Director

New Mexico Oil & Gas Accounting Commission

Post Office Box 2308

Santa Fe, New Mexico 87501

APPROVED:	DATE:
Regional Oil and Gas Supervisor	-
United States Geological Survey	
Subject to like approval by the	
Commissioner of Public Lands and	
the Oil Conservation Commission	
APPROVED: Commissioner of Public Lands) Subject to like approval by the United States Geological Survey and the Oil Conservation Commission	DATE: april 24/1972
APPROVED: A. H. Carter. L.	DATE:
Oil Conservation Commission	

Subject to like approval by the United States Geological Survey and the Commissioner of Public Lands

The foregoing approvals are for the Nineteenth and Twentieth Expanded Participating Areas of the Dakota formation, San Juan 27-5 Unit, #14-08-001-950, Rio Arriba County, New Mexico.

SAN JUAN 27-5 UNIT Working Interest Owners

Mr. J. R. Abercrombie

Dr. W. E. Alsup

Amoco Production Company (3) Denver, Colorado

Amoco Production Company Farmington, New Mexico

Mrs. Lela L. Barkley

Mrs. Evelyn G. Brown

Mr. James A. Brown

Mr. Donald R. Candelaria

Mrs. Eulogia C. Candelaria

Mrs. Eulogia C. Candelaria, Guardian of Nickie G. Candelaria, a minor

Mrs. Eulogia C. Candelaria, Guardian of Paul M. Candelaria, a minor

Mr. J. Fidel Candelaria

Mr. Orlando Candelaria

Mr. Pablo Leopoldo Candelaria

Central National Bank & Trust Co. of Des Moines, Trustee under the Will of Gerald F. Harrington, Deceased

Colorado Oil & Gas Corporation

Mr. Sam Dazzo & Frances Joy Dazzo

General American Oil Company of Texas

Mr. Thomas H. Harrington

Lt. Col. Langdon Dewey Harrison

Mr. Ralph H. McCullough

Mrs. Catherine B. McElvain, Individually & as Executrix of the Estate of T. H. McElvain, Deceased

Mr. Forrest B. Miller

Mrs. Curzelia C. Montoya

Mrs. Ophelia C. Montoya

N. B. S. Corporation

Northwest Production Corporation

Mr. H. O. Pool

Mr. Joe Quinn

Rincon Oil & Gas Corporation

Mr. M. A. Romero

Mrs. Mercedes Candelaria Skidmore

Texas Commerce Bank N. A., Ancillary Guardian of the Estate of John L. Abercrombic

Mr. Robert P. Tinnin

Mrs. Evelyn Ellen Wallace & Mr. James A. Brown, Trustees under the Last Will & Testament of A. W. Brown

The Wiser Oil Company

El Paso Natural Gas Company

El Paso, Jexas 79978 APR 21 1 55 PM 72

April 18, 1972

Regional Oil & Gas Supervisor United States Geological Survey Drawer 1857 Roswell, New Mexico 88201

Commissioner of Public Lands State of New Mexico Post Office Box 1148 Santa Fe, New Mexico 87501

Oil Conservation Commission State of New Mexico Post Office Box 2088 Santa Fe, New Mexico 87501



San Juan 27-5 Unit #14-08-001-950, Rio Arriba County, New Mexico APPLICATION FOR APPROVAL OF THE SEVENTEENTH AND REVISED EIGHTEENTH EXPANDED PARTICIPATING AREAS, Dakota Formation, Effective May 1, 1971, and June 1, 1971, respectively

Gentlemen:

Pursuant to Section 11(b) of the San Juan 27-5 Unit Agreement #14-08-001-950 approved on August 31, 1953, El Paso Natural Gas Company, as Unit Operator, hereby respectfully requests approval of the Seventeenth and Revised Eighteenth Expanded Participating Areas for the Dakota formation, to wit:

SEVENTEENTH EXPANDED PARTICIPATING AREA - Effective May 1, 1971

Description of Lands	Acres
Township 27 North, Range 5 West, N.M.P.M.	
Section 26: All	640.00*
Section 27: S/2	320.00*
Total	960.00

*Per GLO Plat of February 18, 1884, since the Dakota Participating Area was established prior to the August 23, 1960 Resurvey.

This proposed Seventeenth Expanded Participating Area of the Dakota formation is predicated upon the determination by El Paso Natural Gas Company, as Unit Operator, that the San Juan 27-5 Unit #128 and #129 Wells are capable of producing unitized substances in paying quantities from the Dakota formation. These wells are as follows:

The San Juan 27-5 Unit #128 Well is located 1700' from the South line and 1840' from the West line of Section 27, Township 27 North, Range 5 West, N.M.P.M. Said well was spudded on April 9, 1971, and completed on April 22, 1971, in the Dakota formation at a total depth of 7699'. The Dakota formation in the intervals between 7444'-7450', 7476'-7482', 7572'-7584', and 7658'7670' was treated with a sand-water fracturing process on April 21, 1971. The Dakota formation was shut-in on May 17, 1971, and after being shut-in for eleven (11) days the Dakota formation was tested on May 28, 1971, and following a three (3) hour blow-down period, gauged 3199 MCFGPD through a 3/4" choke and 3321 MCFGPD by the calculated absolute open-flow method, with an SIPC of 1734 psia and an SIPT of 2029 psia.

The San Juan 27-5 Unit #129 Well is located 1550' from the South line and 810' from the West line of Section 26, Township 27 North, Range 5 West, N.M.P.M. Said well was spudded on May 7, 1971, and completed on May 20, 1971, in the Dakota formation at a total depth of 7798'. The Dakota formation in the intervals between 7474'-7486', 7510'-7526', 7600'-7616', 7649'-7657', 7680'-7688' and 7724'-7732' was treated with a sand-water fracturing process on May 19, 1971. The Dakota formation was shut-in on May 20, 1971 and after being shut-in for eight (8) days, the Dakota formation was tested on May 28, 1971, and following a three (3) hour blow-down period gauged 3620 MCFGPD through a 3/4" choke and 3756 MCFGPD by the calculated absolute open-flow method, with an SIPC of 2659 psia and an SIPT of 2325 psia.

REVISED EIGHTEENTH EXPANDED PARTICIPATING AREA - Effective June 1, 1971

Description of Lands

Acres

Township 27 North, Range 5 West, N.M.P.M. Section 25: All

640.00

This proposed Revised Eighteenth Expanded Participating Area of the Dakota formation is predicated upon the determination by El Paso Natural Gas Company, as Unit Operator, that the San Juan 27-5 Unit #129 Well is capable of producing unitized substances in paying quantities from the Dakota formation, and has been revised in accordance with the United States Geological Survey's letter of March 1, 1972. This well is as follows:

The San Juan 27-5 Unit #127 Well is located 1750' from the South line and 900' from the West line of Section 25, Township 27 North, Range 5 West, N.M.P.M., Rio Arriba County, New Mexico. Said well was spudded on June 3, 1971, and completed on June 14, 1971, in the Dakota formation at a total depth of 7906'. The Dakota formation in the intervals between 7641'-7649', 7659'-7667', 7768'-7780', 7816'-7824' and 7844'7856'

was treated with a sand-water fracturing process on June 13, 1971. The Dakota formation was shut-in on June 15, 1971, and after being shut-in for fourteen (14) days, the Dakota formation was tested on June 29, 1971, and following a three (3) hour blow-down period gauged 3544 MCFGPD through a 3/4" choke and 3678 MCFGPD by the calculated absolute open-flow method, with an SIPC of 2583 psia and an SIPT of 2582 psia.

In support of this application the following listed Exhibits are made a part hereof:

EXHIBIT "A"

Ownership map reflecting the boundaries of the Unit and the proposed Seventeenth and Revised Eighteenth Expanded Participating Areas of the Dakota formation within the San Juan 27-5 Unit.

EXHIBIT "B"

Geological Report on the Seventeenth and Revised Eighteenth Expanded Participating Areas of the Dakota formation within the San Juan 27-5 Unit.

EXHIBIT "C"

Plate No. 1: San Juan 27-5 Unit Dakota Structure Map

Plate No. 2: San Juan 27-5 Unit Isopach Map

EXHIBIT "D"

Table 1: Schedule of San Juan 27-5 Unit Dakota production and deliverability.

Attached hereto are Schedules XVIII and XIX showing the proposed Seventeenth and Revised Eighteenth Expanded Participating Areas for the Dakota formation in the San Juan 27-5 Unit Area. These Schedules describe the Participating Area, show the percentage of unitized substances allocated to each unitized tract, and the percentages of ownership in the tracts.

If the Seventeenth and Revised Eighteenth Expanded Participating Areas of the Dakota formation meet with your approval, please indicate such approval in the space provided on the attached sheet and return an approved copy hereof for our files.

Copies of this letter and the Schedules are being sent to the working interest owners shown on the attached sheet.

Yours very truly,

James R. Permenter
Supervising Landman
Land Department
Energy Resource Development

JRP:CTR:1j Enclosures S.J. 27-5, 4.3

cc: Mrs. Pepita O. Jeffus
Executive Director
New Mexico Oil & Gas Accounting Commission

APPROVED:	DATE:
Regional Oil and Gas Supervisor	
United States Geological Survey	
Subject to like approval by the Commissioner of Public Lands and	
the Oil Conservation Commission	
APPROVED:	DATE: april 24, 1972
Commissioner of Public Lands	m. 14, 14/1
Subject to Tike approval by the	/
United States Geological Survey and	
the Oil Conservation Commission	
Care	
	-
APPROVED: (. T. Lattu .)	DATE: (28, 1972
Oil Conservation Commission	
Subject to like approval by the	b
United States Geological Survey and	
the Commissioner of Public Lands	

The foregoing approvals are for the Seventeenth and Revised Eighteenth Expanded Participating Areas of the Dakota formation, San Juan 27-5 Unit, #14-08-001-950, Rio Arriba County, New Mexico

SAN JUAN 27-5 UNIT Working Interest Owners

Mr. J. R. Abercrombie

Dr. W. E. Alsup

Amoco Production Company (3) Denver, Colorado

Amoco Production Company Farmington, New Mexico

Mrs. Lela L. Barkley

Mrs. Evelyn G. Brown

Mr. James A. Brown

Mr. Donald R. Candelaria

Mrs. Eulogia C. Candelaria

Mrs. Eulogia C. Candelaria, Guardian of Nickie G. Candelaria, a minor

Mrs. Eulogia C. Candelaria, Guardian of Paul M. Candelaria, a minor

Mr. J. Fidel Candelaria

Mr. Orlando Candelaria

Mr. Pablo Leopoldo Candelaria

Central National Bank & Trust Co. of Des Moines, Trustee under the Will of Gerald F. Harrington, Deceased

Colorado Oil & Gas Corporation

Mr. Sam Dazzo & Frances Joy Dazzo

General American Oil Company of Texas

Mr. Thomas H. Harrington

Lt. Col. Langdon Dewey Harrison

Mr. Ralph H. McCullough

Mrs. Catherine B. McElvain, Individually & as Executrix of the Estate of T. H. McElvain, Deceased

Mr. Forrest B. Miller

Mrs. Curzelia C. Montoya

Mrs. Ophelia C. Montoya

N. B. S. Corporation

Northwest Production Corporation

Mr. H. O. Pool

Mr. Joe Quinn

Rincon Oil & Gas Corporation

Mr. M. A. Romero

Mrs. Mercedes Candelaria Skidmore

Texas Commerce Bank N. A., Anciliary Guardian of the Estate of John L. Abercrombic

Mr. Robert P. Tinnin

Mrs. Evelyn Ellen Wallace & Mr. James A. Brown, Trustees under the Last Will & Testament of A. W. Brown

The Wiser Oil Company

April 17, 1972

Regional Oil & Gas Supervisor United States Geological Survey Drawer 1857 Roswell, New Mexico 88201

Commissioner of Public Lands State of New Mexico Post Office Box 1148 Santa Fe, New Mexico 87501

Oil Conservation Commission State of New Mexico Post Office Box 2088 Santa Fe, New Mexico 87501

> Re: San Juan 27-5 Unit #14-08-001-950, Rio Arriba County, New Mexico, NOTICE OF COMPLETION OF ADDITIONAL WELL, Dakota Formation

Gentlemen:

Pursuant to Section 11(b) of the San Juan 27-5 Unit Agreement #14-08-001-950 approved on August 31, 1953, El Paso Natural Gas Company, as Unit Operator, determined on the date set out below that one (1) additional well capable of producing unitized substances in commercial quantities from the Dakota Formation has been completed upon acreage committed to the Unit. This well is as follows:

The San Juan 27-5 Unit #130 Well, located 1090' from the North line and 1840' from the East line of Section 26, Township 27 North, Range 5 West, N.M.P.M., Rio Arriba County, New Mexico, was spudded on May 20, 1971 and completed on June 1, 1971, in the Dakota Formation at a total depth of 7822'. The Dakota Formation in the intervals between 7518' - 7528', 7538' - 7544', 7642' - 7650', 7692' - 7698', 7722' - 7734', 7764' - 7770', was treated with a sand-water fracturing process on May 31, 1971. The well was shut-in on June 2, 1971, and after being shut-in for fifteen (15) days, the well was tested on June 17, 1971, and following a three (3) hour blow-down period, the Dakota Formation gauged 5431 MCFGPD through a 3/4" choke, and 5720 MCFGPD by the calculated absolute openflow method, with an SIPC of 2504 psia and an SIPT of 2439 psia. The committed

spacing unit upon which this well is located is described, as the N/2 of Section 26, Township 27 North, Range 5 West, N.M.P.M., containing 320.00 acres, for Unit purposes.

The spacing unit for this well was included in the San Juan 27-5 Unit Seventeenth Expanded Dakota Participating Area effective May 1, 1971, and the completion of this well does not warrant any further expansion of the Dakota Participating Area.

Copies of this letter are being sent to the working interest owners as shown on the attached sheet.

Yours very truly,

James R. Permenter Supervising Landman

Land Department

Energy Resource Development

James R. Permenter

JRP:CTR:1j S.J. 27-5 Unit - 4.3.1 NM-2005, NM-4940

cc: Mrs. Pepita O. Jeffus
Executive Director
New Mexico Oil & Gas
Accounting Commission
Post Office Box 2308
Santa Fe, New Mexico 87501

SAN JUAN 27-5 UNIT Working Interest Owners

Mr. J. R. Abercrombie

Dr. W. E. Alsup

Amoco Production Company (3) Denver, Colorado

Amoco Production Company Farmington, New Mexico

Mrs. Lela L. Barkley

Mrs. Evelyn G. Brown

Mr. James A. Brown

Mr. Donald R. Candelaria

Mrs. Eulogia C. Candelaria

Mrs. Eulogia C. Candelaria, Guardian of Nickie G. Candelaria, a minor

Mrs. Eulogia C. Candelaria, Guardian of Paul M. Candelaria, a minor

Mr. J. Fidel Candelaria

Mr. Orlando Candelaria

Mr. Pablo Leopoldo Candelaria

Central National Bank & Trust Co. of Des Moines, Trustee under the Will of Gerald F. Harrington, Deceased

Colorado Oil & Gas Corporation

Mr. Sam Dazzo & Frances Joy Dazzo

General American Oil Company of Texas

Mr. Thomas H. Harrington

Lt. Col. Langdon Dewey Harrison

Mr. Ralph H. McCullough

Mrs. Catherine B. McElvain, Individually & as Executrix of the Estate of T. H. McElvain, Deceased

Mr. Forrest B. Miller

Mrs. Curzelia C. Montoya

Mrs. Ophelia C. Montoya

N. B. S. Corporation

Northwest Production Corporation

Mr. H. O. Pool

Mr. Joe Quinn

Rincon Oil & Gas Corporation

Mr. M. A. Romero

Mrs. Mercedes Candelaria Skidmore

Texas Commerce Bank N. A., Ancillary Guardian of the Estate of John L. Abercrombie

Mr. Robert P. Tinnin


Mrs. Evelyn Ellen Wallace & Mr. James A. Brown, Trustees under the Last Will & Testament of A. W. Brown

The Wiser Oil Company

El Paso Natural Gas Company

El Paso, Texas 79978

April 14, 1972



Regional Oil & Gas Supervisor United States Geological Survey Drawer 1857 Roswell, New Mexico 88201

Commissioner of Public Lands State of New Mexico Post Office Box 1148 Santa Fe, New Mexico 87501

Oil Conservation Commission State of New Mexico Post Office Box 2088 Santa Fe, New Mexico 87501

Re: San Juan 27-5 Unit #14-08-001-950

Rio Arriba County, New Mexico

1972 DRILLING PROGRAM

Gentlemen:

The 1972 Drilling Program for the San Juan 27-5 Unit dated March 20, 1972, was approved by the regulatory bodies on the following dates:

United States Geological Survey - April 11, 1972 Commissioner of Public Lands - March 23, 1972 Oil Conservation Commission - March 27, 1972

Copies of this letter are being sent to the working interest owners of the referenced Unit.

Yours very truly,

James R. Permenter Supervising Landman Land Department

Energy Resource Development

James & Permen To

JRP:nja S.J. 27-5, 3.0, 4.1, 4.3



United States Department of the Interior

APR 1 3 1972

Interior

OIL CONSERVATION COMM.

Santa Fo

GEOLOGICAL SURVEY

Drawer 1857 Roswell, New Mexico 88201

April 11, 1972

El Paso Natural Gas Company P.O. Box 1492 El Paso, Texas 79978

Attention: Mr. D. N. Canfield

Gentlemen:

Your 1972 plan of development for the San Juan 27-5 unit area, Rio Arriba County, New Mexico, proposing the drilling of three Pictured Cliffs wells and ten Dakota wells has been approved on this date subject to like approval by the appropriate State officials.

Two approved copies of the plan are enclosed.

Sincerely yours,

(ORIG. SGT)

N. O. FEEDERICK Regional Oil and Gas Supervisor

cc:

Washington (w/cy plan)
Durango (w/cy plan)

NMOCC, Santa Fe (ltr only)
Com. Pub. Lands, Santa Fe (ltr only)

JWillock:ds

OIL CONSERVATION COMMISSION

P. O. BOX 2088

SANTA FE, NEW MEXICO 87501

March 27, 1972

El Paso Natural Gas Company Box 1492

El Paso, Texas 79978

Attention: Mr. D. N. Canfield

Re: 1972 Drilling Program
San Juan 27-5 Unit,
Rio Arriba County,
New Mexico

Gentlemen:

This is to advise that the New Mexico Oil Conservation Commission has this date approved the Drilling Program providing for the drilling of thirteen wells during the calendar year 1972 for the San Juan 27-5 Unit, Rio Arriba County, New Mexico, subject to like approval by the United States Geological Survey and the Commissioner of Public Lands of the State of New Mexico.

One approved copy of the program is returned herewith.

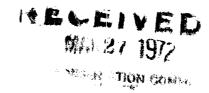
Very truly yours,

A. L. PORTER, Jr. Secretary-Director

ALP/JEK/og

CC: United States Geological Survey Box 1857 Roswell, New Mexico

> Commissioner of Public Lands Santa Fe, New Mexico



March 23, 1972

540

El Paso Natural Gas Company

P. O. Box 1492

El Paso, Texas 79999

Re: San Juan 27-5 Unit Rio Arriba County, New Mexico 1972 DRILLING PROGRAM

ATTENTION: Mr. T. W. Bittick

Gentlemen:

The Commissioner of Public Lands has this date approved your 1972 Drilling Program for the San Juan 27-5 Unit, Rio Arriba County, New Mexico, this program proposes the drilling of thirteen wells. Our approval is subject to like approval by the United States Geological Survey and the Oil Conservation Commission.

One approved copy of the plan is enclosed.

Please remit a three (\$3.00) Dollar filing fee.

Very truly yours,

RAY D. GRAHAM, Director Oil and Gas Department

AJA/RDG/s encls.

CC:

USGS-Roswell, New Mexico



El Paso Natural Gas Company

El Paso, Texas 79978

March 20, 1972



Regional Oil & Gas Supervisor United States Geological Survey Drawer 1857 Roswell, New Mexico 88201

Commissioner of Public Lands State of New Mexico Post Office Box 1148 Santa Fe, New Mexico 87501

Oil Conservation Commission State of New Mexico Post Office Box 2088 Santa Fe, New Mexico 87501

> Re: San Juan 27-5 Unit #14-08-001-950 Rio Arriba County, New Mexico 1972 DRILLING PROGRAM

Gentlemen:

By letter dated January 19, 1971, El Paso Natural Gas Company, as Unit Operator of the San Juan 27-5 Unit, filed a Drilling Program covering the subject Unit for the calendar year 1971. This Program provided for the drilling of eleven (11) Dakota wells during the year, however, a Supplemental Drilling Program was submitted on March 26, 1971, providing for the drilling of one (1) additional Dakota well in 1971. All of these wells were timely drilled.

Dakota wells #128 and #129 occasioned the Seventeenth Dakota Expansion, the #127 occasioned the Eighteenth Expansion, the #123, #126 and #131 occasioned the Nineteenth Expansion and the #133 occasioned the Twentieth Expansion. These Expansions are either pending final approval by the United States Geological Survey, or are being submitted to the regulatory agencies for approval. Dakota wells #79, #122, #124, #125 and #130 were drilled within the limits of the existing or proposed Dakota Participating Area and did not cause Expansions.

With the completion of the above-described wells, the total number of

wells in the San Juan 27-5 Unit is as follows:

Pictured Cliffs	13
Mesaverde	23
Dual, Pictured Cliffs-Mesaverde	39
Dual, Mesaverde-Dakota	3
Dakota	48
Mesaverde, Non-Commercial	1
Dakota, Non-Commercial	1
	128

Pursuant to Section 10 of the San Juan 27-5 Unit Agreement, El Paso Natural Gas Company, as Unit Operator, is submitting this Drilling Program providing for the drilling of the following-described wells during the calendar year 1972:

Loc	cation	Formation
1.	San Juan 27-5 Unit #134 Well NW/4 Sec. 26, T-27-N, R-5-W	Pictured Cliffs
2.	San Juan 27-5 Unit #135 Well SE/4 Sec. 26, T-27-N, R-5-W	Pictured Cliffs
3.	San Juan 27-5 Unit #136 Well NW/4 Sec. 36, T-27-N, R-5-W	Pictured Cliffs
4.	San Juan 27-5 Unit #137 Well E/2 Sec. 18, T-27-N, R-5-W	Dakota
5.	San Juan 27-5 Unit #138 Well E/2 Sec. 19, T-27-N, R-5-W	Dakota
6.	San Juan 27-5 Unit #139 Well W/2 Sec. 20, T-27-N, R-5-W	Dakota
7.	San Juan 27-5 Unit #140 Well E/2 Sec. 29, T-27-N, R-5-W	Dakota
8.	San Juan 27-5 Unit #141 Well W/2 Sec. 30, T-27-N, R-5-W	Dakota
9.	San Juan 27-5 Unit #142 Well N/2 Sec. 33, T-27-N, R-5-W	Dakota
10.	San Juan 27-5 Unit #143 Well N/2 Sec. 34, T-27-N, R-5-W	Dakota
11.	San Juan 27-5 Unit #144 Well S/2 Sec. 35, T-27-N, R-5-W	Dakota
12.	San Juan 27-5 Unit #145 Well N/2 Sec. 35, T-27-N, R-5-W	Dakota
13.	San Juan 27-5 Unit #146 Well W/2 Sec. 36, T-27-N, T-5-W	Dakota

Pictured Cliffs wells #134, #135 and #136 are being drilled as development wells within the existing Pictured Cliffs Participating Area. Dakota wells #137, #138, #139 and #141 are also being drilled as development wells inside the limits of the presently proposed Dakota Participating Area. However, Dakota wells #140, #142, #143, #144, #145 and #146 will be drilled on spacing units not presently within, or currently proposed for inclusion in, the existing Dakota Participating Area, in order to extend the limits of the Participating Area.

All of the working interest owners have been contacted, and this Drilling Program reflects the desires of a majority of the working interest owners. El Paso Natural Gas Company, as Unit Operator, and the working interest owners believe that all current obligations have been satisfied.

El Paso Natural Gas Company, as Unit Operator, will drill any offset wells that may be required to prevent drainage of unitized substances, and any other wells usbsequently deemed necessary or desirable by the Unit Operator and the working interest owners.

If this Drilling Program is acceptable, please signify your approval as required under Section 10 of the Unit Agreement in the space provided on the attached sheet and return an approved copy to El Paso Natural Gas Company.

Copies of this letter are being sent to the working interest owners shown on the attached sheet.

W. 1. Ca

Manager

Land Department

Energy Resource Development

DNC:CTR:khs Enclosures

S.J. 27-5, 3.0, 4.1, 4.3

APPROVED		DATE:
	Regional Oil and Gas Supervisor United States Geological Survey Subject to like approval by the Commissioner of Public Lands and the Oil Conservation Commission	
APPROVED	Commissioner of Public Lands Subject to like approval by the United States Geological Survey and the Oil Conservation Commission	DATE:
APPROVED:	Oil Conservation Commission Subject to like approval by the United States Geological Survey and	DATE: <u>Onurch 27, 197</u> 2

The foregoing approvals are for the proposed 1972 Drilling Program for the San Juan 27-5 Unit #14-08-001-950, Rio Arriba County, New Mexico.

the Commissioner of Public Lands

SAN JUAN 27-5 UNIT Working interest Owners

Mr. J. R. Abercrombie

Dr. W. E. Alsup

Amoco Production Company (3)

Mrs. Lela L. Barkley

Mrs. Evelyn G. Brown

Mr. James A. Brown

Mr. Donald R. Candelaria

Mrs. Eulogia C. Candelaria

Mrs. Eulogia C. Candelaria, Guardian of Nickie G. Candelaria, a minor

Mrs. Eulogia C. Candelaria, Guardian of Paul M. Candelaria, a minor

Mr. J. Fidel Candelaria

Mr. Orlando Candelaria

Mr. Pablo Leopoldo Candelaria

Central National Bank & Trust Co. of Des Moines, Trustee under the Will of Gerald F. Harrington, Deceased

Colorado Oil & Gas Corporation

Mr. Sam Dazzo & Frances Joy Dazzo

General American Oil Company of Texas

Mr. Thomas H. Harrington

Lt. Col. Langdon Dewey Harrison

Mr. Ralph H. McCullough

Mrs. Catherine B. McElvain, Individually & as Executrix of the Estate of T. H. McElvain, Deceased

Mr. Forrest B. Miller

Mrs. Curzelia C. Montoya

Mrs. Ophelia C. Montoya

N. B. S. Corporation

Northwest Production Corporation

Mr. H. O. Pool

Mr. Joe Quinn

Rincon Oil & Gas Corporation

Mr. M. A. Romero

Mrs. Mercedes Candelaria Skidmore

Texas Commerce Bank N. A., Ancillary Guardian of the Estate of John L. Abercrombie

Mr. Robert P. Tinnin

Mrs. Evelyn Ellen Wallace & Mr. James A. Brown, Trustees under the Last Will & Testament of A. W. Brown

The Wiser Oil Company



UNITED STATES DEPARTMENT OF THE INTERIOR

GEOLOGICAL SURVEY

Drawer 1857 Resuell, New Mexico 88201 IR on co

Merch 1, 1972

340

El Paso Natural Gas Company P.O. Box 1492 El Pase, Texas 79978

Attention: Mr. James R. Permenter

Centlemen:

Your application for the 17th and 18th Dekota participating area revisions for the San Juan 27-5 unit, Rio Arriba County, New Mexico, are herewith returned unapproved. Span consideration and evaluation of the geologic and engineering data upon which the 18th revision is based, we believe that the My sec. 25, T. 27 H., R. 5 W., is reasonably proved productive by the completion of unit well No. 127 in the SWk of sec. 25 and is qualified for participation in unitized substances by the 18th revision of the participating area, for the following reasons:

- 1. The Eig of sec. 25 is offset to the northwest by San Juan 27-5 well No. 119 which had 26 feet of set pay, directly to the east by San Juan 27-4 unit well No. 33 which had 30 feet of set pay and caused the inclusion of sec. 30, T. 27 N., R. 4 N., in the 27-4 Beliets participating area, and directly to the west by well No. 127 the 18th revision control well in the Sik sec. 25 which you interpret to have 32 feet of set pay. Thus, the Eig of sec. 25 is offset to the morth, east, and west by participating land and will be subject to drainage from both the San Juan 27-5 unit and the San Juan 27-4 unit operations, if not included in the participating area at this time.
- 2. Examination of the electric lags for the San Juan 27-4 unit well No. 53 in the NEk sec. 30 and the San Juan 27-5 unit well No. 127 in the SWk of sec. 25 indicates that the Dahota porosity between these two points could be reasonably inferred as a continuous gas productive porosity interval with a mot pay thickness of approximately 30 feet.

Please consider this mather and advise us of your decision as to the inclusion of the $E_2^{\rm h}$ of one. 25, E_2 27 H., R. 5 W., in the 18th revision. We believe that the above described reasons for our position, and the



production data causing your reservations as to whether such acreage is reasonably proved productive have been adequately covered by telephone, and our opinion remains firm as to the inclusion of this acreage. We have no objection to the lands proposed for inclusion by the 17th revision.

Sincerely yours.

H. O. FREDERICK Regional Gil and Gas Supervisor

Carlo

cc:

Mr. R. F. Lemon (ltr only) El Paso Natural Gas Co.

Washington
BMC, Roswell
Accounts
Com. Pub. Lands, Senta Fe
NMOCC, Santa Fe

ILLEGIBLE

OIL CONSERVATION COMMISSION

P. O. BOX 2088

SANTA FE, NEW MEXICO 87501

January 20, 1972

540

El Paso Matural Gas Company

P. O. Box 1492

El Paso, Texas 79999

Attention: Mr. James R. Permenter

Re: Seventeenth and Eighteenth Expansions of the Dakota Participating Area, San Juan 27-5 Unit, Rio Arriba County, New Mexico

Gentlemen:

This is to advise that the New Mexico Oil Conservation Commission has this date approved the Seventeenth and Eighteenth Expansions to the Dakota Participating Area for the San Juan 27-5 Unit, Rio Arriba County, New Mexico, subject to like approval by the United States Geological Survey and the Commissioner of Public Lands of the State of New Mexico.

Five approved copies of the application are being forwarded to the United States Geological Survey, Roswell, New Mexico.

Very truly yours,

A. L. PORTER, Jr. Secretary-Director

ALP/JEK/og cc: United States Geological Survey, Roswell Commissioner of Public Lands - Santa Pe

RECEIVED
JAN 1 9 1972

January 19, 1972

THE PONSERVATION COMM.

El Paso Natural Gas Company

P. O. Box 1492

El Paso, Texas 79999

Re: San Juan 27-5 Unit
Rio Arriba County, New Mexico
APPLICATION FOR APPROVAL OF THE
SEVENTEENTH & EIGHTEENTH EXPANDED
PARTICIPATING AREAS, DAKOTA
FORMATION, Effective May 1, 1971,
and June 1, 1971,

ATTENTION: Mr. James R. Permenter

Gentlemen:

The Commissioner of Public Lands has this date approved the Seventeenth and Eighteenth Expanded Participating Areas, Dakota Formation, for the captioned unit, subject to like approval by the United States Geological Survey and the Oil Conservation Commission.

We are retaining two copies and handing (6) copies to the Oil Conservation Commission for their approval and requesting that they forward five (5) copies to the United States Geological Survey at Roswell for their consideration.

Very truly yours,

RAY D. GRAHAM, Director Oil and Gas Department

AJA/RDG/s

cc: USGS-Roswell, New Mexico
OCC- Santa Fe, New Mexico

El Paso Natural Gas Company

El Paso, Texas 79999

January 12, 1972

JAN 17 1972

CONSERVATION COMM

Commissioner of Public Lands State of New Mexico Post Office Box 1148 Santa Fe, New Mexico 87501

Re: San Juan 27-5 Unit, #14-08-001-950,
Rio Arriba County, New Mexico,
APPLICATION FOR APPROVAL OF THE SEVENTEENTH
AND EIGHTEENTH EXPANDED PARTICIPATING AREAS,
Dakota Formation, Effective May 1, 1971,
and June 1, 1971, Respectively.

Gentlemen:

We are enclosing for your approval eight (8) copies of an Application for Approval of the Seventeenth and Eighteenth Expanded Participating Areas for the Dakota Formation.

If this Application meets with your approval, please execute all copies and forward them to the Oil Conservation Commission for its approval and execution. After this Application has been signed by the Commissioner of Public Lands and the Oil Conservation Commission, the Commissioner of Public Lands should retain two (2) copies for his file and the Oil Conservation Commission should retain one (1) copy for its file, and five (5) copies should be forwarded to the United States Geological Survey in Roswell, New Mexico, for its approval and further handling. After this Application has been approved and signed by the United Stated Geological Survey, two (2) copies should be returned to El Paso.

Yours very truly,

James R. Permenter Supervising Landman Land Department

Energy Resource Development

JRP:CTR:khs Enclosures S.J. 27-5, 4.3

cc: Regional Oil & Gas Supervisor
United States Geological Survey
Drawer 1857
Roswell, New Mexico 88201

Oil Conservation Commission > State of New Mexico Post Office Box 2088 Santa Fe, New Mexico 87501 El Paso Natural Gas Company ED RECEIVED

January 12, 1972

CONSERVATION COMM.

Regional Oil & Gas Supervisor United States Geological Survey Drawer 1857 Roswell, New Mexico 88201 540

Commissioner of Public Lands State of New Mexico Post Office Box 1148 Santa Fe, New Mexico 87501

Oil Conservation Commission State of New Mexico Post Office Box 2088 Santa Fe, New Mexico 87501

> Re: San Juan 27-5 Unit #14-08-001-950, Rio Arriba County, New Mexico, NOTICE OF COMPLETION OF ADDITIONAL WELL, Dakota Formation

Gentlemen:

Pursuant to Section 11(b) of the San Juan 27-5 Unit Agreement #14-08-001-950 approved on August 31, 1953, El Paso Natural Gas Company, as Unit Operator, determined on the date set out below that one (1) additional well capable of producing unitized substances in commercial quantities from the Dakota Formation has been completed upon acreage committed to the Unit. This well is as follows:

The San Juan 27-5 Unit #130 Well, located 1090' from the North line and 1840' from the East line of Section 26, Township 27 North, Range 5 West, N.M.P.M., Rio Arriba County, New Mexico, was spudded on May 20, 1971 and completed on June 1, 1971, in the Dakota Formation at a total depth of 7822'. The Dakota Formation in the intervals between 7518' - 7528', 7538' - 7544', 7642'- 7650', 7692' - 7698', 7722' - 7734', 7764' - 7770', was treated with a sand-water fracturing process on May 31, 1971. The well was shut-in on June 2, 1971, and after being shut-in for fifteen (15) days, the well was tested on June 17, 1971, and following a three (3) hour blow-down period, the Dakota Formation gauged 5431 MCFGPD through a 3/4" choke, and 5720 MCFGPD by the calculated absolute openflow method, with an SIPC of 2504 psia and an SIPT of 2439 psia. The committed

spacing unit upon which this well is located is described, as the N/2 of Section 26, Township 27 North, Range 5 West, N.M.P.M., containing 320.00 acres, for Unit purposes.

The spacing unit for this well was included in the San Juan 27-5 Unit Seventeenth Expanded Dakota Participating Area effective May 1, 1971, and the completion of this well does not warrant any further expansion of the Dakota Participating Area.

Copies of this letter are being sent to the working interest owners as shown on the attached sheet.

Yours very truly,

Charles T. Richardson

Senior Landman Land Department

Energy Resource Development

CTR: ra S.J. 27-5 Unit - 4.3.1 NM-2005, NM-4940

cc: Mrs. Pepita O. Jeffus
Executive Director
New Mexico Oil & Gas
Accounting Commission
Post Office Box 2308
Santa Fe, New Mexico 87501

SAN JUAN 27-5 UNIT
Working Interest Owners

Mr. J. R. Abercrombie

Dr. W. E. Alsup

Amoco Production Company (3)

Mrs. Lela L. Barkley

Mrs. Evelyn G. Brown

Mr. James A. Brown

Mr. Donald R. Candelaria

Mrs. Eulogia C. Candelaria

Mrs. Eulogia C. Candelaria, Guardian of Nickie G. Candelaria, a minor

Mrs. Eulogia C. Candelaria, Guardian of Paul M. Candelaria, a minor

Mr. J. Fidel Candelaria

Mr. Orlando Candelaria

Mr. Pablo Leopoldo Candelaria

Central National Bank & Trust Co. of Des Moines, Trustee under the Will of Gerald F. Harrington, Deceased

Colorado Oil & Gas Corporation

Mr. Sam Dazzo & Frances Joy Dazzo

General American Oil Company of Texas

Mr. Thomas H. Harrington

Lt. Col. Langdon Dewey Harrison

Mr. Ralph H. McCullough

Mrs. Catherine B. McElvain, Individually & as Executrix of the Estate of T. H. McElvain, Deceased

Mr. Forrest B. Miller

Mrs. Curzelia C. Montoya

Mrs. Ophelia C. Montoya

N. B. S. Corporation

Northwest Production Corporation

Mr. H. O. Pool

Mr. Joe Quinn

Rincon Oil & Gas Corporation

Mr. M. A. Romero

Mrs. Mercedes Candelaria Skidmore

Texas Commerce Bank N. A., Ancillary Guardian of the Estate of John L. Abercrombie

Mr. Robert P. Tinnin

Mrs. Evelyn Ellen Wallace & Mr. James A. Brown, Trustees under the Last Will & Testament of A. W. Brown

The Wiser Oil Company

El Paso Natural Gas Company

El Paso, Texas 79978

January 10, 1972

PARSERVATION COMM.

Regional Oil & Gas Supervisor United States Geological Survey Drawer 1857 Roswell, New Mexico 88201

Commissioner of Public Lands State of New Mexico Post Office Box 1148 Santa Fe, New Mexico 87501

Oil Conservation Commission State of New Mexico Post Office Box 2088 Santa Fe, New Mexico 87501 JAN 1 9 1972

OU CONSERVATION COMM.

Re: San Juan 27-5 Unit, #14-08-001-950, Rio Arriba County, New Mexico, APPLICATION FOR APPROVAL OF THE SEVENTEENTH AND EIGHTEENTH EXPANDED PARTICIPATING AREAS, Dakota Formation, Effective May 1, 1971, and June 1, 1971, Respectively.

Gentlemen:

Pursuant to Section 11(b) of the San Juan 27-5 Unit Agreement #14-08-001-950 approved on August 31, 1953, El Paso Natural Gas Company, as Unit Operator, hereby respectfully requests approval of the Seventeenth and Eighteenth Expanded Participating Areas for the Dakota formation, to wit:

SEVENTEENTH EXPANDED PARTICIPATING AREA - Effective May 1, 1971

Description of Lands	Acres
Township 27 North, Range 5 West, N.M.P.M.	
Section 26: All	640.00*
Section 27: S/2	320.00*
Total	960.00

^{*}Per GLO Plat of February 18, 1884, since the Dakota Participating Area was established prior to the August 23, 1960 Resurvey.

This proposed Seventeenth Expanded Participating Area of the Dakota formation is predicated upon the determination by El Paso Natural Gas Company, as Unit Operator, that the San Juan 27-5 Unit #128 and #129 Wells are capable of producing unitized substances in paying quantities from the Dakota formation. These wells are as follows:

The San Juan 27-5 Unit #128 Well is located 1700' from the South line and 1840' from the West line of Section 27, Township 27 North, Range 5 West, N.M.P.M. Said well was spudded on April 9, 1971, and completed on April 22, 1971, in the Dakota formation at a total depth of 7699'. The Dakota formation in the intervals between 7444'-7450', 7476'-7482', 7572'-7584' and 7658'-7670' was treated with a sand-water fracturing process on April 21, 1971. The Dakota formation was shut-in on May 17, 1971, and after being shut-in for eleven (11) days the Dakota formation was tested on May 28, 1971, and following a three (3) hour blow-down period, gauged 3199 MCFGPD through a 3/4" choke and 3321 MCFGPD by the calculated absolute open-flow method, with an SIPC of 1734 psia and an SIPT of 2029 psia.

The San Juan 27-5 Unit #129 Well is located 1550' from the South line and 810' from the West line of Section 26, Township 27 North, Range 5 West, N.M.P.M. Said well was spudded on May 7, 1971, and completed on May 20, 1971, in the Dakota formation at a total depth of 7798'. The Dakota formation in the intervals between 7474'-7486', 7510'-7526', 7600'-7616', 7649'-7657', 7680'-7688' and 7724'-7732' was treated with a sand-water fracturing process on May 19, 1971. The Dakota formation was shut-in on May 20, 1971 and after being shut-in for eight (8) days, the Dakota formation was tested on May 28, 1971, and following a three (3) hour blow-down period gauged 3620 MCFGPD through a 3/4" choke and 3756 MCFGPD by the calculated absolute open-flow method, with an SIPC of 2569 psia and an SIPT of 2325 psia.

EIGHTEENTH EXPANDED PARTICIPATING AREA - Effective June 1, 1971

Description of Lands

Acres

Township 27 North, Range 5 West, N.M.P.M. Section 25: W/2

320.00

This proposed Eighteenth Expanded Participating Area of the Dakota formation is predicated upon the determination by El Paso Natural Gas Company, as Unit Operator, that the San Juan 27-5 Unit #129 Well is capable of producing unitized substances in paying quantities from the Dakota formation. This well is as follows:

The San Juan 27-5 Unit #127 Well is located 1750' from the South line and 900' from the West line of Section 25, Township 27 North, Range 5 West, N.M.P.M., Rio Arriba County, New Mexico. Said well was spudded on June 3, 1971, and completed on June 14, 1971, in the Dakota formation at a total depth of 7906'. The Dakota formation in the intervals between 7641'-7649', 7659'-7667', 7768'-7780'-7816'-7824' and 7844'-7856' was treated with a sand-water fracturing

process on June 13, 1971. The Dakota formation was shut-in on June 15, 1971, and after being shut-in for fourteen (14) days, the Dakota formation was tested on June 29, 1971, and following a three (3) hour blow-down period gauged 3544 MCFGPD through a 3/4" choke and 3678 MCFGPD by the calculated absolute open-flow method, with an SIPC of 2583 psia and an SIPT of 2582 psia.

In support of this application the following listed Exhibits are made a part hereof:

EXHIBIT "A"

Ownership map reflecting the boundaries of the Unit and the proposed Seventeenth and Eighteenth Expanded Participating Areas of the Dakota formation within the San Juan 27-5 Unit.

EXHIBIT "B"

Geological Report on the Seventeenth and Eighteenth Expanded Participating Areas of the Dakota formation within the San Juan 27-5 Unit.

EXHIBIT "C"

Plate No. 1: San Juan 27-5 Dakota Structure Map Plate No. 2: San Juan 27-5 Dakota Isopach Map

EXHIBIT "D"

Table 1: Schedule of San Juan 27-5 Unit Dakota production and deliverability.

Attached hereto are Schedules XVIII and XIX showing the proposed Seventeenth and Eighteenth Expanded Participating Areas for the Dakota formation in the San Juan 27-5 Unit Area. These Schedules describe the Participating Area, show the percentage of unitized substances allocated to each unitized tract, and the percentages of ownership in the tracts.

If the Seventeenth and Eighteenth Expanded Participating Areas of the Dakota formation meet with your approval, please indicate such approval in the space provided on the attached sheet and return an approved copy hereof for our files.

Copies of this letter and the Schedules are being sent to the working interest owners shown on the attached sheet.

Yours very truly,

JRP:CTR:khs Enclosures San Juan 27-5, 4.3 James R. Permenter
Supervising Landman
Land Department
Energy Resource Development

cc: Mrs. Pepita O. Jeffus Executive Director New Mexico Oil & Gas Accounting Commission

APPROVED:	DATE:	
Regional Oil and Gas Supervisor United States Geological Survey Subject to like approval by the Commissioner of Public Lands and the Oil Conservation Commission		
APPROVED: Commissioner of Public Lands Subject to like approval by the United States Geological Survey and the Oil Conservation Commission	DATE: 1-19-72	
APPROVED: Oil Conservation Commission Subject to like approval by the United States Geological Survey and the Commissioner of Public Lands	DATE: January 20, 1972-	

The foregoing approvals are for the Seventeenth and Eighteenth Expanded Participating Areas of the Dakota formation, San Juan 27-5 Unit, #14-08-001-950, Rio Arriba County, New Mexico.

SAN JUAN 27-5 UNIT Working Interest Owne.

Mr. J. R. Abercrombie

Dr. W. E. Alsup

Amoco Production Company (3)

Mrs. Lela L. Barkley

Mrs. Evelyn G. Brown

Mr. James A. Brown

Mr. Donald R. Candelaria

Mrs. Eulogia C. Candelaria

Mrs. Eulogia C. Candelaria, Guardian of Nickie G. Candelaria, a minor

Mrs. Eulogia C. Candelaria, Guardian of Paul M. Candelaria, a minor

Mr. J. Fidel Candelaria

Mr. Orlando Candelaria

Mr. Pablo Leopoldo Candelaria

Central National Bank & Trust Co. of Des Moines, Trustee under the Will of Gerald F. Harrington, Deceased

Colorado Oil & Gas Corporation

Mr. Sam Dazzo & Frances Joy Dazzo

General American Oil Company of Texas

Mr. Thomas H. Harrington

Lt. Col. Langdon Dewey Harrison

Mr. Ralph H. McCullough

Mrs. Catherine B. McElvain, Individually & as Executrix of the Estate of T. H. McElvain, Deceased

Mr. Forrest B. Miller

Mrs. Curzelia C. Montoya

Mrs. Ophelia C. Montoya

N. B. S. Corporation

Northwest Production Corporation

Mr. H. O. Pool

Mr. Joe Quinn

Rincon Oil & Gas Corporation

Mr. M. A. Romero

Mrs. Mercedes Candelaria Skidmore

Texas Commerce Bank N. A., Ancillary Guardian of the Estate of John L. Abercrombie

Mr. Robert P. Tinnin

Mrs. Evelyn Ellen Wallace & Mr. James A. Brown, Trustees under the Last Will & Testament of A. W. Brown

The Wiser Oil Company

El Paso Natural Gas Company

El Paso, Texas 79978

September 23, 1971

540

RECEIVED

SEP 24 1971

Regional Oil & Gas Supervisor United States Geological Survey Drawer 1857

CIL CONSERVATION COMM. Roswell, New Mexico 88201

Commissioner of Public Lands State of New Mexico Post Office Box 1148 Santa Fe, New Mexico 87501

Oil Conservation Commission State of New Mexico Post Office Box 2088 Santa Fe, New Mexico 87501

> San Juan 27-5 Unit #14-08-001-950, Rio Arriba County, New Mexico NOTICE OF COMPLETION OF ADDITIONAL WELL, Dakota Formation

Gentlemen:

Pursuant to Section 11(b) of the San Juan 27-5 Unit Agreement #14-08-001-950 approved on August 31, 1953, El Paso Natural Gas Company, as Unit Operator, determined on the date set out below that one (1) additional well capable of producing unitized substances in commercial quantities from the Dakota Formation has been completed upon acreage committed to the Unit. This well is as follows:

The San Juan 27-5 Unit #122 Well, located 800' from the North line and 900' from the East line of Section 21, Township 27 North, Range 5 West, N.M.P.M., Rio Arriba County, New Mexico, was spudded on June 29, 1971 and completed on July 15, 1971, in the Dakota Formation at a total depth of 7852'. The Dakota Formation in the intervals between 7542'-7554', 7574'-7586', 7648'-7654', 7667'-7679', 7722'-7734', 7754'-7766' was treated with a sand-water fracturing process on July 14, 1971. The well was shut-in on July 15, 1971, and after being shutin for eight (8) days, the well was tested on July 23, 1971, and following a three (3) hour blow-down period, the Dakota Formation gauged 6958 MCFGPD through a 3/4" choke, and 7585 MCFGPD by the calculated absolute openflow method, with an SIPC of 2391 psia and a SIPT of

Regional Oil & Ga. upervisor Commissioner of Public Lands Oil Conservation Commission Page Two

2551 psia. The committed spacing unit upon which this well is located is described as the N/2 of Section 21, Township 27 North, Range 5 West, N.M.P.M., containing 320.00 acres, for Unit purposes.

The spacing unit for this well was included in the San Juan 27-5 Unit Fourteenth Expanded Dakota Participating Area effective July 1, 1969, and the completion of this well does not warrant any further expansion of the Dakota Participating Area.

Copies of this letter are being sent to the working interest owners as shown on the attached sheet.

Yours very truly,

James R. Permenter Supervising Landman

Land Department

Energy Resource Development

JRP:CTR:1j S.J. 27-5 Unit - 4.3.1 NM-2100 NM-697

cc: Mrs. Pepita O. Jeffus
Executive Director
New Mexico Oil & Gas
Accounting Commission
Post Office Box 2308
Santa Fe, New Mexico 87501

SAN JUAN 27-5 UNIT Working Interest Owners

Amoco Production Company (2)

Dr. W. E. Alsup

Mrs. Lela L. Barkley

Mrs. Evelyn G. Brown

Mr. James A. Brown

Mr. Donald R. Candelaria

Mrs. Eulogia C. Candelaria

Mrs. Eulogia C. Candelaria, Guardian of Nickie G. Candelaria, a minor

Mrs. Eulogia C. Candelaria, Guardian of Paul M. Candelaria, a minor

Mr. J. Fidel Candelaria

Mr. Orlando Candelaria

Mr. Pablo Leopoldo Candelaria

Central National Bank & Trust Co. of Des Moines, Trustee under the Will of Gerald F. Harrington, Deceased

Colorado Oil & Gas Corporation

Mr. Sam Dazzo & Frances Joy Dazzo

General American Oil Company of Texas

Mr. Thomas H. Harrington

Lt. Col. Langdon Dewey Harrison

Mr. Ralph H. McCullough

Mrs. Catherine B. McElvain, Individually & as Executrix of the Estate of T. H. McElvain, Deceased

Mr. Forrest B. Miller

Mrs. Curzelia C. Montoya

Mrs. Ophelia C. Montoya

N. B. S. Corporation

Northwest Production Corporation

Mr. H. O. Pool

Mr. Joe Quinn

Rincon Oil & Gas Corporation

Mr. M. A. Romero

Mrs. Mercedes Candelaria Skidmore

Texas Commerce Bank N. A., Ancillary Guardian of the Estate of John L. Abercrombie

Mr. Robert P. Tinnin

Mrs. Evelyn Ellen Wallace & Mr. James A. Brown, Trustees under the Last Will & Testament of A. W. Brown

The Wiser Oil Company

El Paso Natural Gas Competible D

El Paso, Texas 79978

UL CONSERVATION COMM

August 5, 1971

Regional Oil & Gas Supervisor United States Geological Survey Drawer 1857 Roswell, New Mexico 88201

Commissioner of Public Lands State of New Mexico Post Office Box 1148 Santa Fe, New Mexico 87501

Oil Conservation Commission State of New Mexico Post Office Box 2088 Santa Fe, New Mexico 87501 540

Re: San Juan 27-5 Unit #14-08-001-950, Rio Arriba County, New Mexico, NOTICE OF COMPLETION OF ADDITIONAL WELL, Dakota Formation

Gentlemen:

Pursuant to Section 11(b) of the San Juan 27-5 Unit Agreement #14-08-001-950 approved on August 31, 1953, El Paso Natural Gas Company, as Unit Operator, determined on the date set out below that one (1) additional well capable of producing unitized substances in commercial quantities from the Dakota Formation has been completed upon acreage committed to the Unit. This well is as follows:

The San Juan 27-5 Unit #125 Well, located 1450' from the South line and 1500' from the West line of Section 21, Township 27 North, Range 5 West, N.M.P.M., Rio Arriba County, New Mexico, was spudded on June 15, 1971 and completed on June 27, 1971, in the Dakota Formation at a total depth of 7728'. The Dakota Formation in the intervals between 7460'-7466', 7488'-7496', 7590'-7602', 7628'-7634', 7642'-7648', 7664'-7670', 7684'-7692' was treated with a sand-water fracturing process on June 26, 1971. The well was shut-in on June 28, 1971, and after being shut-in for seventeen (17) days, the well was tested on July 15, 1971, and following a three (3) hour blow-down period, the Dakota Formation gauged 4527 MCFGPD through a 3/4" choke, and 4966 MCFGPD by the calculated absolute open-flow method, with an SIPC of 1712 psia and an SIPT of

Regional Oil & Gas Supervisor Commissioner of Public Lands Oil Conservation Commission Page Two

1772 psia. The committed spacing unit upon which this well is located is described as the S/2 of Section 21, Township 27 North, Range 5 West, N.M.P.M., containing 320.00 acres, for Unit purposes.

The spacing unit for this well was included in the San Juan 27-5 Unit Sixteenth Expanded Dakota Participating Area effective June 1, 1970, and the completion of this well does not warrant any further expansion of the Dakota Participating Area.

Copies of this letter are being sent to the working interest owners as shown on the attached sheet.

Yours very truly,

J. P. Musick, Jr.

Manager
Special Land Activities
Land Department
Energy Resource Development

JPM:CTR:1j S.J. 27-5 Unit - 4.3.1 NM-697 NM-2100

cc: Mrs. Pepita O. Jeffus
Executive Director
New Mexico Oil & Gas Accounting Commission
Post Office Box 2308
Santa Fe, New Mexico

SAN JUAN 27-5 UNIT Working Interest Owners

Mr. J. R. Abercrombie

Dr. W. E. Alsup

Mrs. Lela L. Barkley

Mrs. Evelyn G. Brown

Mr. James A. Brown

Mr. Donald R. Candelaria

Mrs. Eulogia C. Candelaria

Mrs. Eulogia C. Candelaria, Guardian of Nickie G. Candelaria, a minor

Mrs. Eulogia C. Candelaria, Guardian of Paul M. Candelaria, a minor

Mr. J. Fidel Candelaria

Mr. Orlando Candelaria

Mr. Pablo Leopoldo Candelaria

Central National Bank & Trust Co. of Des Moines, Trustee under the Will of Gerald F. Harrington, Deceased

Colorado Oil & Gas Corporation

Mr. Sam Dazzo & Frances Joy Dazzo

General American Oil Company of Texas

Mr. Thomas H. Harrington

Lt. Col. Langdon Dewey Harrison

Mr. Ralph H. McCullough

Mr. Catherine B. McElvain, Individually & as Executrix of the Estate of T. II. McElvain, Deceased

Mr. Forrest B. Miller

Mrs. Curzelia C. Montoya

Mrs. Ophelia C. Montoya

N.B.S. Corporation

Northwest Production Corporation

Pan American Petroleum Corporation (2)

Mr. H. O. Pool

Mr. Joe Quinn

Rincon Oil & Gas Corporation

Mr. M. A. Romero

Mrs. Mercedes Candelaria Skidmore

Texas Commerce Bank N. A., Ancillary Guardian of the Estate of John L. Abercrombie

Mr. Robert P. Tinnin

Mrs. Evelyn Ellen Wallace & Mr. James A Brown, Trustees under the Last Will & Testament of A. W. Brown

The Wiser Oil Company

El Paso Watural Gas Company

El Paso, Texas 79978

Regional Oil & Gas Supervisor United States Geological Survey Drawer 1857 Roswell, New Mexico 88201

Commissioner of Public Lands State of New Mexico Post Office Box 1148 Santa Fe, New Mexico 87501

Oil Conservation Commission State of New Mexico Post Office Box 2088 Santa Fe, New Mexico 87501 11 Jun 17 AX 8 27

Re: San Juan 27-5 Unit #14-08-001-950, Rio Arriba County, New Mexico, NOTICE OF COMPLETION OF ADDITIONAL WELL, Dakota Formation

Gentlemen:

Pursuant to Section 11(b) of the San Juan 27-5 Unit Agreement #14-08-001-950 approved on August 31, 1953, El Paso Natural Gas Company, as Unit Operator, determined on the date set out below that one (1) additional well capable of producing unitized substances in commercial quantities from the Dakota Formation has been completed upon acreage committed to the Unit. This well is as follows:

The San Juan 27-5 Unit #79 Well, located 850' from the North line and 1500' from the East line of Section 27, Township 27 North, Range 5 West, N.M.P.M., Rio Arriba County, New Mexico, was spudded on April 23, 1971 and completed on May 6, 1971, in the Dakota Formation at a total depth of 7741'. The Dakota Formation in the intervals between 7454'-7466', 7488'-7500', 7581'-7589', 7642'-7646'. 7656'-7662', 7672'-7676' was treated with a sand-water fracturing process on May 5, 1971. The well was shut-in on May 7, 1971, and after being shut-in for eleven (11) days, the well was tested on May 18, 1971, and following a three (3) hour blow-down period, the Dakota Formation gauged 3851 MCFGPD through a 3/4" choke, and 4003 MCFGPD by the calculated absolute openflow method, with an SIPC of 2547 psia and an SIPT of

Regional Oil & Gas Supervisor Commissioner of Public Lands Oil Conservation Commission Page Two

2616 psia. The committed spacing unit upon which this well is located is described as the N/2 of Section 27, Township 27 North, Range 5 West, N.M.P.M., containing 320.00 acres, for Unit purposes.

The spacing unit for this well was included in the San Juan 27-5 Unit Sixteenth Expanded Dakota Participating Area effective June 1, 1970, and the completion of this well does not warrant any further expansion of the Dakota Participating Area.

Copies of this letter are being sent to the working interest owners as shown on the attached sheet.

Yours very truly,

James R. Permenter Supervising Landman

Land Department

Energy Resource Development

JRP:CTR:1j S. J. 27-5 Unit - 4.3.1

cc: Mrs. Pepita O. Jeffus
Executive Director
New Mexico Oil & Gas
Accounting Commission
Post Office Box 2308
Santa Fe, New Mexico 87501

SAN JUAN 27-5 UNIT Working Interest Owners

Mr. J. R. Abercrombie

Dr. W. E. Alsup

Mrs. Lela L. Barkley

Mrs. Evelyn G. Brown

Mr. James A. Brown

Mr. Donald R. Candelaria

Mrs. Eulogia C. Candelaria

Mrs. Eulogia C. Candelaria, Guardian of Nickie G. Candelaria, a minor

Mrs. Eulogia C. Candelaria, Guardian of Paul M. Candelaria, a minor

Mr. J. Fidel Candelaria

Mr. Orlando Candelaria

Mr. Pablo Leopoldo Candelaria

Central National Bank & Trust Co. of Des Moines, Trustee under the Will of Gerald F. Harrington, Deceased

Colorado Oil & Gas Corporation

Mr. Sam Dazzo & Frances Joy Dazzo

General American Oil Company of Texas

Mr. Thomas H. Harrington

Lt. Col. Langdon Dewey Harrison

Mr. Ralph H. McCullough

Mrs. Catherine B. McElvain, Individually & as Executrix of the Estate of T. H. McElvain, Deceased

Mr. Forrest B. Miller

Mrs. Curzelia C. Montoya

Mrs. Ophelia C. Montoya

N.B.S. Corporation

Northwest Production Corporation

Pan American Petroleum Corporation (2)

Mr. H. O. Pool

Mr. Joe Quinn

Rincon Oil & Gas Corporation

Mr. M. A. Romero

Mrs. Mercedes Candelaria Skidmore

Texas Commerce Bank N. A., Ancillary Guardian of the Estate of John L. Abercrombie

Mr. Robert P. Tinnin

Mrs. Evelyn Ellen Wallace & Mr. James A Brown, Trustees under the Last Will & Testament of A. W. Brown

The Wiser Oil Company

El Paso Natural Gas Company

El Paso, Texas 79978

KECEIVED

JUN 1 1 1070

June 7, 1971

OF SERVATION TO

Regional Oil & Gas Supervisor United States Geological Survey Drawer 1857 Roswell, New Mexico 88201

Commissioner of Public Lands State of New Mexico Post Office Box 1148 Santa Fe, New Mexico 87501

Oil Conservation Commission State of New Mexico Post Office Box 2088 Santa Fe, New Mexico 87501

> e: San Juan 27-5 Unit #14-08-001-950, Rio Arriba County, New Mexico, NOTICE OF COMPLETION OF ADDITIONAL WELL, Dakota Formation

Gentlemen:

Pursuant to Section 11(b) of the San Juan 27-5 Unit Agreement #14-08-001-950 approved on August 31, 1953, El Paso Natural Gas Company, as Unit Operator, determined on the date set out below that one (1) additional well capable of producing unitized substances in commercial quantities from the Dakota Formation has been completed upon acreage committed to the Unit. This well is as follows:

The San Juan 27-5 Unit #124 Well, located 1550' from the North line and 850' from the East line of Section 28, Township 27 North, Range 5 West, N.M.P.M., Rio Arriba County, New Mexico, was spudded on March 26, 1971 and completed on April 9, 1971, in the Dakota Formation at a total depth of 7660'. The Dakota Formation in the intervals between 7437'-7445', 7538'-7550', 7592'-7604', 7620'-7632' was treated with a sand-water fracturing process on April 8, 1971. The well was shut-in on April 9, 1971, and after being shut-in for ten (10) days, the well was tested on April 19, 1971, and following a three (3) hour blow-down period, the Dakota Formation gauged 3881 MCFGPD through a 3/4" choke, and 4272 MCFGPD by the calculated absolute open-flow method, with an SIPC of 1457 psia and an SIPT of 1277 psia. The committed spacing unit upon which this well

Jun 7, 1971

is located is described as the E/2 of Section 28, Township 27 North, Range 5 West, N.M.P.M., containing 320.00 acres, for Unit purposes.

The spacing unit for this well was included in the San Juan 27-5 Unit Sixteenth Expanded Dakota Participating Area effective June 1, 1970, and the completion of this well does not warrant any further expansion of the Dakota Participating Area.

Copies of this letter are being sent to the working interest owners as shown on the attached sheet.

Yours very truly,

James R. Permenter Supervising Landman Land Department

Energy Resource Development

JRP:CTR:khs S.J. 27-5 Unit - 4.3.1

cc: Mrs. Pepita O. Jeffus, Executive Director New Mexico Oil & Gas Accounting Commission Post Office Box 2308 Santa Fe, New Mexico 87501 Mr. J. R. Abercrombie

Dr. W. E. Alsup

Amoco Production Company (3)

Mrs. Lela L. Barkley

Mrs. Evelyn G. Brown

Mr. James A. Brown

Mr. Donald R. Candelaria

Mrs. Eulogia C. Candelaria

Mrs. Eulogia C. Candelaria, Guardian of Nickie G. Candelaria, a minor

Mrs. Eulogia C. Candelaria, Guardian of Paul M. Candelaria, a minor

Mr. J. Fidel Candelaria

Mr. Orlando Candelaria

Mr. Pablo Leopoldo Candelaria

Central National Bank & Trust Co. of Des Moines, Trustee under the Will of Gerald F. Harrington, Deceased

Colorado Oil & Gas Corporation

Mr. Sam Dazzo & Frances Joy Dazzo

General American Oil Company of Texas

Mr. Thomas H. Harrington

Lt. Col. Langdon Dewey Harrison, Trustee for Omega E. Quinn

Mr. Ralph H. McCullough

Mrs. Catherine B. McElvain, Individually & as Executrix of the Estate of T. H. McElvain, Deceased

Mr. Forrest B. Miller

Mrs. Curzelia C. Montoya

Mrs. Ophelia C. Montoya

N. B. S. Corporation

Northwest Production Corporation

Mr. H. O. Pool

Mr. Joe Quinn

Rincon Oil & Gas Corporation

Mr. M. A. Romero

Mrs. Mercedes Candelaria Skidmore

Texas Commerce Bank N. A., Ancillary Guardian of the Estate of John L. Abercrombie

Mr. Robert P. Tinnin

Mrs. Evelyn Ellen Wallace & Mr. James A. Brown, Trustees under the Last Will & Testament of A. W. Brown

The Wiser Oil Company

El Paso Natural Gas Company

El Paso, Texas 79978

May 17, 1971

Regional Oil & Gas Supervisor United States Geological Survey Drawer 1857 Roswell, New Mexico 88201

Commissioner of Public Lands State of New Mexico Post Office Box 1148 Santa Fe, New Mexico 87501

Oil Conservation Commission State of New Mexico Post Office Box 2088 Santa Fe, New Mexico 87501

1971 SUPPLEMENTAL DRILLING

PROGRAMS, Rio Arriba County,

New Mexico

Gentlemen:

The 1971 Supplemental Drilling Programs for the following units were approved by the Regulatory Bodies on the dates indicated.

<u>Unit</u>	<u>USGS</u>	CPL	<u>occ</u>
San Juan 27-5 Unit #14-08-001-950	4-12-71	3-30-71	5-14-71
San Juan 29-5 Unit #14-08-001-437	4-12-71	4-5-71	5-14-71

Copies of this letter are being sent to the working interest owners of the above described Units.

Yours very truly,

Charles T. Richardson

Senior Landman Land Department

Energy Resource Development

CTR:1j S.J. 27-5 and 29-5 Units - 3.0



UNITED STATES DEPARTMENT OF THE INTERIOR

GEOLOGICAL SURVEY

Drawer 1857 Roswell, New Mexico 88201 540

April 12, 1971

₩ :

El Paso Natural Gas Company P.O. Box 1492 El Paso, Texas 79999

Attention: Mr. T. W. Bittick

Gentlemen:

Your supplemental 1971 plan of development, dated March 26, 1971, for the San Juan 27-5 unit area, Rio Arriba County, New Mexico, proposing the drilling of one Dakota well, has been approved on this date subject to like approval by the appropriate State officials.

Two approved copies of the plan are enclosed.

Sincerely yours,

10

N. O. FREDERICK Regional Oil and Gas Supervisor

cc:
Washington (w/cy plan)
Durango (w/cy plan)
NMOCC, Santa Fe (ltr. only)
Com. Pub. Lands, Santa Fe (ltr. only)

OIL CONSERVATION COMMISSION

P. O. BOX 2088

SANTA FE. NEW MEXICO 87501

May 14, 1971

540

El Paso Natural Gas Company

P. O. Box 1492

El Paso, Texas 79999

Attention: Mr. T. W. Bittick

Re: 1971 Supplemental Drilling Program, San Juan 27-5
Unit, Rio Arriba County,
New Mexico.

Gentlemen:

This is to advise that the New Mexico Oil Conservation Commission has this date approved the 1971 Supplemental Drilling Program dated March 26, 1971, for the San Juan 27-5 Unit, Rio Arriba County, New Mexico, subject to like approval by the United States Geological Survey and the Commissioner of Public Lands of the State of New Mexico.

One approved copy of the program is returned herewith.

Very truly yours,

A. L. PORTER, Jr. Secretary-Director

ALP/JEK/og

cc: United States Geological Survey
Drawer 1857, Roswell, New Mexico 88201

Commissioner of Public Lands Santa Fe, New Mexico March 30, 1971

540

El Paso Matural Gas Company P. O. Box 1492 El Paso, Texas 79999

> Re: San Juan 27-5 Unit Rio Arriba County, New Mexico 1971 SUPPLEMENTAL DRILLING PROGRAM

ATTENTION: Mr. T. W. Bittick

Gentlemen:

The Commissioner of Public Lands has this date approved your supplemental Drilling Program for the San Juan 27-5 Unit, Rio Arriba County, New Mexico. The amendment to the 1971 program provides for the drilling of one (1) additional unit Dakota well during 1971. This twelfth (12) Dakota well will be designated the San Juan 27-5 Unit # 133 Well. This approval is subject to like approval by the United States Geological "There and the Oil Conservation Commission.

One approved copy of the plan is enclosed.

Please remit a Three (\$3.00) Dollar filing fee.

Sincerely yours,

GORDON G. MARCUM, II, Director oil and Gas

AJA/GGM/s encl.

cc: USGS-Roswell, New Mexico OCC- Santa Fe, New Mexico

El Paso Natural Gas Company

El Paso, Texas 79999

March 26, 1971

Regional Oil & Gas Supervisor United States Geological Survey Drawer 1857 Roswell, New Mexico 88201

Commissioner of Public Lands State of New Mexico Post Office Box 1148 Santa Fe, New Mexico 87501

Oil Conservation Commission State of New Mexico Post Office Box 2088 Santa Fe, New Mexico 87501

> Re: San Juan 27-5 Unit #14-08-001-950 Rio Arriba County, New Mexico 1971 SUPPLEMENTAL DRILLING PROGRAM

Gentlemen:

By letter dated January 19, 1971, El Paso Natural Gas Company, as Unit Operator, submitted a Drilling Program on the captioned Unit for the calendar year 1971, providing for the drilling of eleven (11) Dakota Wells during 1971. The Commissioner of Public Lands and the Oil Conservation Commission approved this Program on January 22, 1971, and the United States Geological Survey approved same on March 19, 1971.

However, El Paso, as Unit Operator, now desires, with the concurrence of a majority of the Unit working interest owners, to amend this 1971 Program and provide for the drilling of one (1) additional Unit Dakota Well during 1971. This twelfth (12) Dakota Well will be designated the San Juan 27-5 Unit #133 Well, and the spacing unit thereof will cover the W/2 of Section 19, T-27-N, R-5-W, N.M.P.M.

The #133 Well shall be drilled in the same manner as is set out in our January 9, 1971, letter, and Unit Operator will also drill any offset wells required to prevent drainage of unitized substances and any other wells deemed necessary or desirable by the Unit Operator or the working interest owners.

If this 1971 Supplemental Drilling Program is acceptable, please signify your approval as required under Section 10 of the Unit Agreement in the space provided on the attached sheet and return an approved copy to this office.

Copies of this letter are being sent to the working interest owners shown on the attached sheet.

Yours very truly,

'. W. Bittick

Director

Lands and Administration Energy Resource Development

TWB:CTR:khs

San Juan 27-5 Unit - 3.0, 4.3

APPROVED	:	DATE:
Regional Oil and Gas Supervisor		
	United States Geological Survey	
	Subject to like approval by the	
	Commissioner of Public Lands and	
	the Oil Conservation Commission	
APPROVED	:	DATE:
	Commissioner of Public Lands	
	Subject to like approval by the	
	United States Geological Survey and	
	the Oil Conservation Commission	
	and Day	.a4 1
${\tt APPROVED}$		DATE: Dear Set 1977
,	Oil Conservation Commission	4
	Subject to like approval by the	
	United States Geological Survey and	

The foregoing approvals are for the 1971 Supplemental Drilling Program for the San Juan 27-5 Unit #14-08-001-950, Rio Arriba County, New Mexico.

the Commissioner of Public Lands

Mr. J. R. Abercrombie

Dr. W. E. Alsup

Amoco Production Company (3)

Mrs. Lela L. Barkley

Mrs. Evelyn G. Brown

Mr. James A. Brown

Mr. Donald R. Candelaria

Mrs. Eulogia C. Candelaria

Mrs. Eulogia C. Candelaria, Guardian of Nickie G. Candelaria, a minor

Mrs. Eulogia C. Candelaria, Guardian of Paul M. Candelaria, a minor

Mr. J. Fidel Candelaria

Mr. Orlando Candelaria

Mr. Pablo Leopoldo Candelaria

Central National Bank & Trust Co. of Des Moines, Trustee under the Will of Gerald F. Harrington, Deceased

Colorado Oil & Gas Corporation

Mr. Sam Dazzo & Frances Joy Dazzo

General American Oil Company of Texas

Mr. Thomas H. Harrington

Lt. Col. Langdon Dewey Harrison

Mr. Ralph H. McCullough

Mrs. Catherine B. McElvain, Individually & as Executrix of the Estate of T. H. McElvain, Deceased

Mr. Forrest B. Miller

Mrs. Curzelia C. Montoya

Mrs. Ophelia C. Montoya

N. B. S. Corporation

Northwest Production Corporation

Mr. H. O. Pool

Mr. Joe Quinn

Rincon Oil & Gas Corporation

Mr. M. A. Romero

Mrs. Mercedes Candelaria Skidmore

Texas Commerce Bank N. A., Ancillary Guardian of the Estate of John L. Abercrombie

Mr. Robert P. Tinnin

Mrs. Evelyn Ellen Wallace & Mr. James A. Brown, Trustees under the Last Will & Testament of A. W. Brown

The Wiser Oil Company

El Paso Natural Gas Company

El Paso, Texas 79999

March 24, 1971

2/1

Regional Oil & Gas Supervisor United States Geological Survey Drawer 1857 Roswell, New Mexico 88201

Commissioner of Public Lands State of New Mexico Post Office Box 1148 Santa Fe, New Mexico 87501

Oil Conservation Commission State of New Mexico Post Office Box 2088 Santa Fe, New Mexico 87501

Re: 1971 DRILLING PROGRAM

San Juan 27-5 Unit #14-08-001-950 Rio Arriba County, New Mexico

Gentlemen:

The 1971 Drilling Program for the captioned Unit was approved by you on the dates indicated:

United States Geological Survey - March 19, 1971 Commissioner of Public Lands - January 22, 1971 Oil Conservation Commission - January 22, 1971

Copies of this letter are being sent to the working interest owners of this Unit.

Yours very truly,

Charles T. Richardson

Senior Landman Land Department

CTR:khs San Juan 27-5 Unit 3.0



UNITED STATES DEPARTMENT OF THE INTERIOR GEOLOGICAL SURVEY

Drawer 1857 Roswell, New Mexico 88201

March 19, 1971

ر.

540

El Paso Natural Cas Company P. O. Box 1492 El Paso, Texas 79999

Attention: Mr. T. W. Bittick

Gentlemen:

Your 1971 plan of development for the San Juan 27-5 unit area, Rio Arriba County, New Mexico, proposing the drilling of 11 Dakota wells, has been approved on this data subject to like approval by the appropriate State officials.

Two approved copies of the plan are enclosed.

Sincerely yours,

(ORIG. SGD.) N. O. FREDERICK

* N. 6. FREDERICK Regional 011 and Gas Supervisor

cc:

Washington (w/cy plan)
Durango (w/cy plan)
NMOCC, Santa Fe (ltr. only)
Com. Pub. Lands, Santa Fe (ltr. only)

January 22, 1971

El Pero Metural Gas Company

P. O. Box 1492

El Paso, Terms 79999

Re: San Juan 27-5 Unit Rio Arriba County, New Mexico 1971 DRILLING PROGRAM

ATTRACTION: Mr. T. W. Bittick

Gentlemen:

The Commissioner of Public Lands has this date approved your 1971 Drilling Program for the San Juan 27-5 Unit, Rio Arriba County, New Mexico, this program proposes the drilling of eleven Dakota wells. Our approval is subject to like approval by the United States Geological Survey and the Oil Conservation Commission.

One approved copy of the plan is enclosed.

Please remit a Three (\$3.00) Dollar filing fee.

Sincerely yours,

GORDON G. MARCUM, II, Director Oil and Ges Department

AJA/GEN/e

CC:

USGS-Roswell, New Mexico OCC- Santa Pe, New Mexico -



OIL CONSERVATION CC 415SION

P. O. BOX 2088

SANTA FE. NEW MEXICO 87501

January 22, 1971

547

El Paso Natural Gas Company P. O. Box 1492 El Paso, Texas 79999

Attention: Mr. T. W. Bittick

Re: 1971 Drilling Program
San Juan 27-5 Unit,
Rio Arriba County, New
Mexico

Gentlemen:

This is to advise that the New Mexico Oil Conservation Commission has this date approved the Drilling Program for the calendar year 1971 providing for the drilling of eleven Dakota wells in the San Juan 27-5 Unit Area, Rio Arriba County, New Mexico, subject to like approval by the United States Geological Survey and the Commissioner of Public Lands of the State of New Mexico.

One approved copy of the program is returned helewith.

Very truly yours,

A. L. PORTER, Jr. Secretary-Director

ALP/JEK/og

cc: United States Geological Survey Drawer 1857 Roswerl, New Mexico 88291

> Commissioner of Public Lands P. O. Box 1148 Santa Fe, New Mexico 87501

El Paso Natural Gas Company El Paso, Texas 19999 January 20, 1971

Regional Oil & Gas Manager United States Geological Survey Drawer 1857 Roswell, New Mexico 88201

Commissioner of Public Lands State of New Mexico Post Office Box 1148 Santa Fe, New Mexico 87501

Oil Conservation Commission State of New Mexico Post Office Box 2088 Santa Fe, New Mexico 87501

> Re: San Juan 27-5 Unit, #14-08-001-950 Rio Arriba County, New Mexico FIFTEENTH AND SIXTEENTH EXPANDED PARTICIPATING AREAS, Dakota Formation, Effective April 1, 1970 and June 1, 1970, Respectively

Gentlemen:

The captioned Expansions were approved by the Regulatory Bodies on the dates indicated:

> United States Geological Survey January 14, 1971 Commissioner of Public Lands January 4, 1971 Oil Conservation Commission January 5, 1971

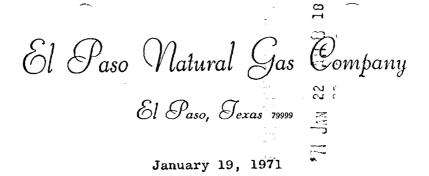
Copies of this letter are being furnished to the working interest owners of the above-described Unit.

Yours very truly,

Sails Common Charles Higgins Supervising Landman Land Department

CH:CTR:nja SJ 27-5, 4.3

cc: Mrs. Pepita O. Jeffus Executive Director, New Mexico Oil & Gas Accounting Commission



Regional Oil & Gas Supervisor United States Geological Survey Drawer 1857 Roswell, New Mexico 88201

Commissioner of Public Lands State of New Mexico P. O. Box 1148 Santa Fe, New Mexico 87501

Oil Conservation Commission State of New Mexico P. O. Box 2088 Santa Fe, New Mexico 87501

> Re: San Juan 27-5 Unit #14-08-001-950 Rio Arriba County, New Mexico 1971 DRILLING PROGRAM

Gentlemen:

By letter dated February 25, 1970, El Paso Natural Gas Company, as Unit Operator of the San Juan 27-5 Unit, filed a Drilling Program covering said Unit for the calendar year 1970. This Program provided for the drilling of four (4) Dakota wells by the Unit Operator during the year.

All of these wells were drilled during 1970, and the San Juan 27-5 Unit Nos. 121 and 118 wells occasioned the Fifteenth and Sixteenth Expansions, respectively, of the Dakota Participating Area. The remaining two (2) wells were completed in the existing Dakota Participating Area and did not cause an expansion.

With the completion of the above-described wells, the total number of wells in the San Juan 27-5 Unit is as follows:

Regional Oil & Gas Supervisor Commissioner of Public Lands Oil Conservation Commission Page Two

January 19, 1970

Pictured Cliffs	13
Mesaverde	23
Dual, Pictured Cliffs-Mesaverde	39
Dual, Mesaverde-Dakota	3
Dakota	36
Mesaverde, Non-Commercial	1
Dakota, Non-Commercial	1
	116

Pursuant to Section 10 of the San Juan 27-5 Unit Agreement, El Paso Natural Gas Company, as Unit Operator, is submitting this Drilling Program providing for the drilling of the following-described wells during the calendar year 1971:

Loc	ation		Formation
1.		27-5 Unit #79 Well 27, T-27-N, R-5-W	Dakota
2.		27-5 Unit #122 Well 21, T-27-N, R-5-W	
3.		27-5 Unit #123 Well 17, T-27-N, R-5-W	Dakota
4.		27-5 Unit #124 Well 28, T-27-N, R-5-W	Dakota
5.		27-5 Unit #125 Well 21, T-27-N, R-5-W	Dakota
6.		27-5 Unit #126 Well 7, T-27-N, R-5-W	Dakota
7.		27-5 Unit #127 Well 25, T-27-N, R-5-W	Dakota
8.		27-5 Unit #128 Well 27, T-27-N, R-5-W	Dakota
9.		27-5 Unit #129 Well 26, T-27-N, R-5-W	Dakota

Regional Oil & Gas Supervisor

Commissioner of Public Lands Oil Conservation Commission Page Three

January 19, 1971

Location

Formation

10. San Juan 27-5 Unit #130 Well N/2 Sec. 26, T-27-N, R-5-W

Dakota

11. San Juan 27-5 Unit #131 Well E/2 Sec. 20, T-27-N, R-5-W

Dakota

El Paso Natural Gas Company intends to drill wells to the base of the Dakota Formation using rotary tools. Surface casing will be set to the depth of approximately 200 feet and an intermediate string will be run through the Pictured Cliffs Formation to a depth of approximately 3,700 feet and then a production casing string will be run to the base of the Dakota Formation. The casing in the Dakota Formation will then be perforated and the Dakota Formation subjected to a hydraulic fracturing process. Mud will be used in setting the intermediate string of casing when said casing is run and the hole below the intermediate string of casing will be drilled with gas. Due care will be taken to protect all horizons.

In addition to the above wells, El Paso Natural Gas Company, as Unit Operator, plans to drill any offset wells required to prevent drainage of unitized substances and any other wells later deemed necessary or desirable by the Unit Operator and the working interest owners.

All of the working interest owners have been contacted and this Drilling Program reflects, insofar as possible, their desires for additional drilling.

If this Drilling Program is acceptable, please signify your approval as required under Section 10 of the Unit Agreement in the spaces provided on the attached sheet and return an approved copy to El Paso Natural Gas Company.

Copies of this Drilling Program are being sent to the working interest owners shown on the attached sheet.

Yours very truly,

T. W. Bittick

Director

Lands and Administration Energy Resource Development

TWB:CTR:nja Enclosures

APPROVED	:	DATE:
	Regional Oil and Gas Supervisor United States Geological Survey Subject to like approval by the Commissioner of Public Lands and the Oil Conservation Commission	
APPROVED	Commissioner of Public Lands Subject to like approval by the United States Geological Survey and the Oil Conservation Commission	DATE:
APPROVED	Oil Conservation Commission Subject to like approval by the United States Geological Survey and	DATE: Canaling Tol. 1-17

The foregoing approvals are for the proposed 1971 Drilling Program for the San Juan 27-5 Unit #14-08-001-950, Rio Arriba County, New Mexico.

the Commissioner of Public Lands

SAN JUAN 27-5 UNIT Working Interest Owners

Mr. J. R. Abercrombie

Dr. W. E. Alsup

Mrs. Lela L. Barkley

Mrs. Evelyn G. Brown

Mr. James A. Brown

Mr. Donald R. Candelaria

Mrs. Eulogia C. Candelaria

Mrs. Eulogia C. Candelaria, Guardian of Nickie G. Candelaria, a minor

Mrs. Eulogia C. Candelaria, Guardian of Paul M. Candelaria, a minor

Mr. J. Fidel Candelaria

Mr. Orlando Candelaria

Mr. Pablo Leopoldo Candelaria

Central National Bank & Trust Co. of Des Moines, Trustee under the Will of Gerald F. Harrington, Deceased

Colorado Oil & Gas Corporation

Mr. Sam Dazzo & Frances Joy Dazzo

General American Oil Company of Texas

Mr. Thomas H. Harrington

Lt. Col. Langdon Dewey Harrison

Mr. Ralph H. McCullough

Mrs. Catherine B. McElvain, Individually and as Executrix of the Estate of T. H. McElvain, Deceased

Mr. Forrest B. Miller

Mrs. Curzelia C. Montoya

Mrs. Ophelia C. Montoya

N.B.S. Corporation

Northwest Production Corporation

Pan American Petroleum Corporation (3)

Mr. H. O. Pool

Mr. Joe Quinn

Rincon Oil & Gas Corporation

Mr. M. A. Romero

Mrs. Mercedes Candelaria Skidmore

Texas Commerce Bank N.A., Ancillary Guardian of the Estate of John L. Abercrombie

Mr. Robert P. Tinnin

Mrs. Evelyn Ellen Wallace & Mr. James A. Brown, Trustees under the Last Will and Testament of A. W. Brown

The Wiser Oil Company



UNITED STATES DEPARTMENT OF THE INTERIOR

GEOLOGICAL SURVEY

Drawer 1857 Roswell, New Mexico 88201

January 14, 1971

(O IN REPLY REFER TO:

El Paso Natural Gas Company P.O. Box 1492 El Paso, Texas 79999

Attention: Mr. Charles Higgins

Gentlemen:

The 15th and 16th revisions of the Dakota participating area for the San Juan 27-5 unit agreement, Rio Arriba County, New Mexico, No. 14-08-001-950, were approved on January 14, 1971, by the Acting Oil and Gas Supervisor, U. S. Geological Survey, effective as of April 1, and June 1, 1970, respectively. By such revisions the Dakots participating area is enlarged from 13,400.87 acres to 15,000.87 acres.

The 15th revision of the Dakota participating area adds 320 acres described as the W¹₂ sec. 28, T. 27 N., R. 5 W., N.M.P.M., and is based on the completion of unit well No. 121 in the NRASS sec. 28 as a paying well pursuant to the terms of the unit agreement. Unit well No. 121 was completed on April 23, 1970, for a calculated absolute open flow potential of 3,089 MCFGPD from the Dakota 7,400 to 7,598 feet.

The 16th revision of the Dakota participating area adds 1,280 acres described as the E½ sec. 20, S½ sec. 21, N½ sec. 27, and E½ sec. 28, T. 27 N., R. 5 W., N.M.P.M., and is based on the completion of unit well No. 118 in the NE½SW½ sec. 22, as a paying well pursuant to the terms of the unit agreement and geological information contributed by unit well No. 40 in the NW½SW½ sec. 16, which had been previously completed. Unit well No. 118 was completed on June 26, 1970, for a calculated absolute open flow potential of 3,943 MCFGPD from the Dakots 7,533 to 7,756 feet.

Copies of the approved application are being distributed to the Federal offices involved, and two approved copies are returned herewith. You are requested to furnish the State of New Mexico and all interested parties with appropriate evidence of this approval.

Sincerely yours,

MORIG. SGEN BULLY IN SHOGER

BILLY J. SHOGER Acting Oil and Gas Supervisor

Washington (w/cy of appln)
Durango (w/cy of appln)
NMOCC, Santa Fe (1tr only)

Compact Pub Lands, Santa Fe (1tr only)

OIL CONSERVATION COMMISSION

P. O. BOX 2088

SANTA FE, NEW MEXICO 87501

January 11, 1971

El Paso Natural Gas Company

P. O. Box 1492

El Paso, Texas 79999

Attention: Mr. Charles Higgins

Re: Resubmission of Fifteen and Sixteenth Expanded

Dakota Participating Area

San Juan 27-5 Unit

Rio Arriba County, New Mexico

Gentlemen:

This is to advise that the New Mexico Oil Conservation Commission has this date approved the Fifteenth and Sixteenth Expanded Dakota Participating Area as resubmitted by application dated December 31, 1970, for the San Juan 27-5 Unit, Rio Arriba County, New Mexico, subject to like approval by the United States Geological Survey and the Commissioner of Public Lands of the State of New Mexico.

Five approved copies of the application are being forwarded to the United States Geological Survey, Roswell.

Very truly yours,

A. L. PORTER, Jr. Secretary-Director

ALP/JEK/og

cc: United States Geological - Roswell

Commissioner of Public Lands - Santa Fe

January 4, 1971

El Paso Natural Gas Company

P. O. Box 1492

El Paso, Texas 79999

Re: San Juan 27-5 Unit
Rio Arriba County, New Mexico
RESUMNISSION OF APPLICATION FOR
APPROVAL OF THE FIFTEENTH AND
SIXTEENTH EXPANDED PARTICIPATING
AREAS, Dakota Formation

ATTENTION: Mr. Charles Higgins

Gentlemen:

The Commissioner of Public Lands has this date approved the Resubmission of Application for approval of the Fifteenth and Sixteenth Expanded Participating Areas, Dakota Formation, for the captioned unit. This resubmission includes the E/2 of Section 20 in the 16th revision of the Dakota Participating area. This approval is subject to like approval by the United States Geological Survey and the Oil Conservation Commission.

We are retaining two copies and handing (6) copies to the Oil Conservation Commission for their approval and requesting that they forward five (5) copies to the United States Geological Survey at Roswell for their consideration. After this application has been approved and signed by the United States Geological Survey, two (2) copies should be returned to El Paso.

GORDON G. MARCUM II, Director Oil and Gas Department

AJA/GGM/s

CC:

USGS-Roswell, New Mexico (ltr only)
OCC-Santa Fe, New Mexico (6 cepies of appl)

ILLEGIBLE

El Paso Natural Gas Company

El Paso, Texas 79999

December 31, 1970

Regional Oil & Gas Supervisor United States Geological Survey Drawer 1857 Roswell, New Mexico 88201

Commissioner of Public Lands State of New Mexico P. O. Box 1148 Santa Fe, New Mexico 87501

Oil Conservation Commission State of New Mexico P. O. Box 2088 Santa Fe, New Mexico 87501

Re: San Juan 27-5 Unit, #14-08-001-950, Rio Arriba County, New Mexico, RESUBMISSION OF APPLICATION FOR APPROVAL OF THE FIFTEENTH AND SIXTEENTH EXPANDED PARTICIPATING AREAS, Dakota Formation, Effective April 1, 1970 and June 1, 1970, Respectively

Gentlemen:

The captioned Expansions were initially submitted for approval on September 25, 1970, but were returned by the United States Geological Survey November 23, 1970, for the inclusion of additional acreage under the Sixteenth Expansion. In the opinion of the United States Geological Survey, the E/2 of Section 20, Township 27 North, Range 5 West, N.M.P.M. was also proven capable of producing unitized substances in paying quantities, and they requested that these lands be included within the Sixteenth Expansion. The requested revision has been approved by the working interest owners and El Paso Natural Gas Company, as Unit Operator, hereby resubmits the Fifteenth and Sixteenth Expanded Participating Areas for the Dakota Formation, to wit:

Regional Oil & Gas Supervisor Commissioner of Public Lands Oil Conservation Commission Page Two

FIFTEENTH EXPANDED PARTICIPATING AREA - Effective April 1, 1970

Description of Lands

Acres

Township 27 North, Range 5 West, N.M.P.M. Section 28: W/2

320.00*

*Per GLO Survey of February 18, 1884, since the Dakota Participating Area was established prior to the August 23, 1960 Resurvey.

This proposed Fifteenth Expanded Participating Area of the Dakota Formation is predicated upon the determination by El Paso Natural Gas Company, as Unit Operator, that the San Juan 27-5 Unit #121 Well is capable of producing unitized substances in paying quantities from the Dakota Formation. This well is as follows:

The San Juan 27-5 Unit #121 Well is located 1460' from the South line and 1840' from the West line of Section 28, Township 27 North, Range 5 West, N.M.P.M. Said well was spudded on March 28, 1970, and completed on April 10, 1970, at a total depth of 7630'. The Dakota Formation in the intervals between 7400'-7410', 7504'-7514', 7552'-7572' and 7588'-7598' was treated with a sand-water fracturing process on April 9, 1970. The Dakota Formation was shut-in on April 11, 1970, and after being shut-in for twelve (12) days, the Dakota Formation was tested on April 23, 1970, and following a three (3) hour blow-down period gauged 3001 MCFGPD through a 3/4" choke and 3089 MCFGPD by the calculated absolute open-flow method, with an SIPC of 2607 psia and an SIPT of 1232 psia.

							O 22
SIXTEENTH	EXPANDED	PARTICIPATING	AREA -	_	Effective	June	1 22-1-970
D 1111 11111	2312 23112 222	TIME TOTT INT THE	13107711		TITCCCIAC	ounc	

Description	of Lan	ds		Adres CO
Township 27	North,	Range 5 West,	N.M.P.M.	æç N
Section 20:	E/2			320.00
Section 21:	S/2			320:00
Section 27:	N/2			320.00*
Section 28:	E/2			320.00*
			Total	1,280.00

*Per GLO Survey of February 18, 1884, since the Dakota Participating Area was established prior to the August 23, 1960 Resurvey.

This proposed Sixteenth Expanded Participating Area of the Dakota Formation is predicated upon the determination by El Paso Natural Gas Company, as Unit Operator, that the San Juan 27-5 Unit #118 Well is capable of producing unitized substances in paying quantities from the Dakota Formation. This well is as follows:

CECENTRAL CONTRACTOR

Regional Oil & Gas Supervisor Commissioner of Public Lands Oil Conservation Commission Page Three

The San Juan 27-5 Unit #118 Well is located 1600' from the South line and 1815' from the West line of Section 22, Township 27 North, Range 5 West, N.M.P.M. Said well was spudded on May 12, 1970, and completed on May 24, 1970, at a total depth of 7822'. The Dakota Formation in the intervals between 7533'-7545', 7568'-7580', 7641'-7647', 7662'-7674', 7721'-7727', and 7744'-7756' was treated with a sand-water fracturing process on May 24, 1970. The Dakota Formation was shut-in on May 25, 1970, and after being shut-in for thirty-two (32) days the Dakota Formation was tested on June 26, 1970, and following a three (3) hour blow-down period, gauged 3751 MCFGPD through a 3/4" choke and 3943 MCFGPD by the calculated absolute open-flow method, with an SIPC of 2587 psia and an SIPT of 2232 psia.

In support of this application, the following listed Exhibits are made a part hereof:

EXHIBIT "A"

Ownership map reflecting the boundaries of the Unit and the proposed Fifteenth and Sixteenth Expansions of the Participating Area for the Dakota Formation within the San Juan 27-5 Unit.

EXHIBIT "B"

Geological Report concerning the Fifteenth and Sixteenth Expansions of the Participating Area for the Dakota Formation within the San Juan 27-5 Unit.

EXHIBIT "C"

Plate No. 1: San Juan 27-5 Unit Dakota Structure Map Plate No. 2: San Juan 27-5 Unit Dakota Isopach Map

EXHIBIT "D"

Table 1: Schedule of San Juan 27-5 Unit Dakota production and deliverability

Attached hereto are Schedules XVI and XVII showing the proposed Fifteenth and Sixteenth Expanded Participating Areas for the Dakota Formation in the San Juan 27-5 Unit Area. These Schedules describe the Expanded Participating Areas, show the percentage of unitized substances allocated to each unitized tract and the percentage of ownership in each tract.

ARCE) YEG

December 31, 1970

If these Fifteenth and Sixteenth Expanded Participating Areas of the Dakota Formation meet with your approval, please indicate such approval in the space provided on the attached sheet and return an approved copy hereof for our files.

Copies of this letter are being sent to the working interest owners shown on the attached sheet.

Yours very truly,

Charles Higgins Supervising Landman

Land Department

CH:CTR:ec Enclosures SJ 27-5, 4.3

cc: Mrs. Pepita O. Jeffus
 Executive Director
 New Mexico Oil & Gas Accounting Commission
 P. O. Box 2308
 Santa Fe, New Mexico 87501

JAN 4 9 12 AM .

APPROVED:		DATE:
Uni Suk Con	gional Oil and Gas Supervisor ited States Geological Survey oject to like approval by the nmissioner of Public Lands and e Oil Conservation Commission	
Sut Un i	mmissioner of Public Lands oject to like approval by the ited States Geological Survey and of Oil Conservation Commission	DATE: January 4, 1971
Sub Uni	Conservation Commission oject to like approval by the ted States Geological Survey and c Commissioner of Public Lands	DATE: January 5, 197

The foregoing approvals are for the Fifteenth and Sixteenth Expanded Participating Areas of the Dakota Formation, San Juan 27-5 Unit, #14-08-001-950, Rio Arriba County, New Mexico.

SANTAFE LAND STATE LAND STATE LAND STATE LAND STATE LAND STATE OF THE SANTAFE WELLS

SAN JUAN 27-5 UNIT Working Interest Owners

Mr. J. R. Abercrombie

Dr. W. E. Alsup

Mrs. Lela L. Barkley

Mrs. Evelyn G. Brown

Mr. James A. Brown

Mr. Donald R. Candelaria

Mrs. Eulogia C. Candelaria

Mrs. Eulogia C. Candelaria, Guardian of Nickie G. Candelaria, a minor

Mrs. Eulogia C. Candelaria, Guardian of Paul M. Candelaria, a minor

Mr. J. Fidel Candelaria

Mr. Orlando Candelaria

Mr. Pablo Leopoldo Candelaria

Central National Bank & Trust Co. of Des Moines, Trustee under the Will of Gerald F. Harrington, Deceased

Colorado Oil & Gas Corporation

Mr. Sam Dazzo & Frances Joy Dazzo

General American Oil Company of Texas

Mr. Thomas H. Harrington

Lt. Col. Langdon Dewey Harrison

Mr. Ralph H. McCullough

Mrs. Catherine B. McElvain, Individually & as Executrix of the Estate of T. H. McElvain, Deceased

Mr. Forrest B. Miller

Mrs. Curzelia C. Montoya

Mrs. Ophelia C. Montoya

N. B. S. Corporation

Northwest Production Corporation

Pan American Petroleum Corporation (3)

Mr. H. O. Pool

Mr. Joe Quinn

Rincon Oil & Gas Corporation

Mr. M. A. Romero

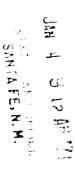
Mrs. Mercedes Candelaria Skidmore

Southern Petroleum Exploration, Inc.

Texas Commerce Bank N. A., Ancillary Guardian of the Estate of John L. Abercrombie

Mr. Robert P. Tinnin

Mrs. Evelyn Ellen Wallace & Mr. James A. Brown, Trustees under the Last Will & Testament of A. W. Brown



El Paso Natural Gas Company

El Paso, Texas 79999

December 31, 1970

Commissioner of Public Lands State of New Mexico P. O. Box 1148 Santa Fe, New Mexico 87501

> Re: San Juan 27-5 Unit, #14-08-001-950, Rio Arriba County, New Mexico RESUBMISSION OF APPLICATION FOR APPROVAL OF THE FIFTEENTH AND SIXTEENTH EXPANDED PARTICIPATING AREAS, Dakota Formation

Gentlemen:

We are enclosing for your approval eight (8) copies of an Application for Approval of the Fifteenth and Sixteenth Expanded Participating Areas of the Dakota Formation for the referenced Unit.

If this Application meets with your approval, please execute all copies and forward them to the Oil Conservation Commission for its approval and execution. After this Application has been signed by the Commissioner of Public Lands and the Oil Conservation Commission, the Commissioner of Public Lands should retain two (2) copies for his file and the Oil Conservation Commission should retain one (1) copy for its file, and five (5) copies should be forwarded to the United States Geological Survey in Roswell, New Mexico, for its approval and further handling. After this Application has been approved and signed by the United States Geological Survey, two (2) copies should be returned to El Paso.

Yours very truly,

Charles Higgins Supervising Landman

Land Department

CH: CTR: ec Enclosures SJ 27-5, 4.3

cc: Regional Oil & Gas Supervisor United States Geological Survey Drawer 1857 Roswell, New Mexico 88201 #11 Conservation Commission / tate of New Mexico P. O. Box 2088 Snta Fe. New Mexico 87501



UNITED STATES DEPARTMENT OF THE INTERIOR

GEOLOGICAL SURVEY

Drawer 1857 Roswell, New Mexico 88201 R 540

November 23, 1970

El Paso Natural Gas Company P.O. Box 1492 El Paso, Texas 79999

Attention: Mr. Charles Higgins

Gentlemen:

All copies of your composite application of September 25, 1970, received by this office on October 2, 1970, for approval of the 15th and 16th revisions of the Dakota participating area for the San Juan 27-5 unit, Rio Arriba County, New Mexico, are returned herewith unapproved.

Upon consideration of the geologic and production information provided by your application and supplemental letter of October 28, 1970, it is our opinion that the E½ sec. 20, T. 27 N., R. 5 W., is reasonably proven productive of unitized substances in paying quantities by the geologic information contributed by unit wells 118 and 121 in the SW½ sec. 22 and the SW½ sec. 28, T. 27 N., R. 5 W. Such opinion is also based on the location of the E½ sec. 20 with respect to unit well No. 40 in the SW½ sec. 16. Our position in this matter has been discussed with Messrs. R. F. Lemon and D. Adams of El Paso Natural Gas Company. Accordingly, we request that the attached participating area revision be modified to the extent necessary to include the E½ sec. 20 in the 15th revision of the Dakota participating area.

Sincerely yours,

(ORIG. SGD.) CARL C. TRAYWICK

CARL C. TRAYWICK Acting Oil and Gas Supervisor

cc:
Washington
NMOCC
Com. of Pub. Lands
Durango
Accounts

OIL CONSERVATION COMMISSION

P. O. BOX 2088

N: A FE, NEW MEXICO 87501

October 1, 1970

Sas Company

El Paso 9999 r. Pa' Charles Higgins

Att

Re: Fifteenth and Sixteenth

Expanded Participating Area, Dakota Formation San Juan 27-5 Unit, Rio Arriba County, New Mexico

advise that the New Mexico Oil Conservation Com-; this date approved the Fifteenth and Sixteenth articipating Area, Dakota Formation, for the San Unit, Rio Arriba County, New Mexico, subject to wal by the United States Geological Survey and the ner of Public Lands of the State of New Mexico.

roved copies of the application are being forwarded nited States Geological Survey, Roswell, New Mexico.

Very truly yours,

A. L. PORTER, Jr. Secretary-Director

_P/JEK/og

United States Geological Survey - Roswell Commissioner of Public Lands - Santa Fe

September 30, 1970

El Paso Natural Gas Company P. C. Box 1492 El Paso. Texas 79999

Re: San Juan 27-5 Unit
Rio Arriba County, New Mexico
PIFTEENTH & SIXTMENTH EXPANDED
PARTICIPATING AREAS,
Dakota Formation, Effective
April 1, 1970 and June 1, 1970,
Respectively

ATTENTION: Mr. Charles Higgins

Gentlemen:

The Commissioner of Public Lands has this date approved the Fifteenth and Sixteenth Expanded Participating Areas, Dakota Formation, for the captioned unit, subject to like approval by the United States Geological Survey and the Oil Conservation Commission.

We are retaining two copies and handing (6) copies to the Oil Conservation lommission for their approval and requesting that they forward five (5) copies to the United States Geological Survey at loswell for their consideration.

Very truly yours,

GORDON G. MARCUM, II, Director oil and Gas Department

GGM/s

CC: USGS-Roswell, New Mexico OCC- Santa Fe, by Mexico



El Paso Natural Gas Company

El Paso, Texas 79999

September 25, 1970

Regional Oil & Gas Supervisor United States Geological Survey Drawer 1857 Roswell, New Mexico 88201

Commissioner of Public Lands State of New Mexico P. O. Box 1148 Santa Fe, New Mexico 87501

Oil Conservation Commission State of New Mexico P. O. Box 2088 Santa Fe, New Mexico 87501

Re: San Juan 27-5 Unit, #14-08-001-950, Rio Arriba County, New Mexico, APPLICATION FOR APPROVAL OF THE FIFTEENTH AND SIXTEENTH EXPANDED PARTICIPATING AREAS, DAKOTA FORMATION, Effective April 1, 1970 and June 1, 1970, Respectively

Gentlemen:

Pursuant to the provisions of Section 11(b) of the San Juan 27-5 Unit Agreement, #14-08-001-950, approved August 31, 1953, El Paso Natural Gas Company, as Unit Operator, hereby respectfully requests approval of the Fifteenth and Sixteenth Expanded Participating Areas for the Dakota Formation, to wit:

FIFTEENTH EXPANDED PARTICIPATING AREA - Effective April 1, 1970

Description of Lands

Acres

Township 27 North, Range 5 West, N.M.P.M. Section 28: W/2

320,00*

*Per GLO Survey of February 18, 1884, since the Dakota Participating Area was established prior to the August 23, 1960 Resurvey. Regional Oil & Gas Supervisor Commissioner of Public Lands Oil Conservation Commission Page Two

This proposed Fifteenth Expanded Participating Area of the Dakota Formation is predicated upon the determination by El Paso Natural Gas Company, as Unit Operator, that the San Juan 27-5 Unit #121 Well is capable of producing unitized substances in paying quantities from the Dakota Formation. This well is as follows:

The San Juan 27-5 Unit #121 Well is located 1460' from the South line and 1840' from the West line of Section 28, Township 27 North, Range 5 West, N.M.P.M. Said well was spudded on March 28, 1970, and completed on April 10, 1970, at a total depth of 7630'. The Dakota Formation in the intervals between 7400'-7410', 7504'-7514', 7552'-7572' and 7588'-7598' was treated with a sand-water fracturing process on April 9, 1970. The Dakota Formation was shut-in on April 11, 1970, and after being shut-in for twelve (12) days, the Dakota Formation was tested on April 23, 1970, and following a three (3) hour blow-down period gauged 3001 MCFGPD through a 3/4" choke and 3089 MCFGPD by the calculated absolute open-flow method, with an SIPC of 2607 psia and an SIPT of 1232 psia.

SIXTEENTH EXPANDED PARTICIPATING AREA - Effective June 1, 1970

Description	of Lan	ls			Acres
Township 27	North,	Range	5 West,	N.M.P.M.	
Section 21:	S/2				320.00
Section 27:	N/2				320.00*
Section 28:	E/2				320.00*
				Total	960.00

*Per GLO Survey of February 18, 1884, since the Dakota Participating Area was established prior to the August 23, 1960 Resurvey.

This proposed Sixteenth Expanded Participating Area of the Dakota Formation is predicated upon the determination by El Paso Natural Gas Company, as Unit Operator, that the San Juan 27-5 Unit #118 Well is capable of producing unitized substances in paying quantities from the Dakota Formation. This well is as follows:

The San Juan 27-5 Unit #118 Well is located 1600' from the South line and 1815' from the West line of Section 22, Township 27 North, Range 5 West, N.M.P.M. Said well

Regional Oil & Gas Supervisor Commissioner of Public Lands Oil Conservation Commission Page Three

was spudded on May 12, 1970, and completed on May 24, 1970, at a total depth of 7822'. The Dakota Formation in the intervals between 7533'-7545', 7568'-7580', 7641'-7647', 7662'-7674', 7721'-7727' and 7744'-7756' was treated with a sand-water fracturing process on May 24, 1970. The Dakota Formation was shut-in on May 25, 1970, and after being shut-in for thirty-two (32) days the Dakota Formation was tested on June 26, 1970, and following a three (3) hour blow-down period, gauged 3751 MCFGPD through a 3/4" choke and 3943 MCFGPD by the calculated absolute open-flow method, with an SIPC of 2587 psia and an SIPT of 2232 psia.

In support of this application, the following-listed Exhibits are made a part hereof:

EXHIBIT "A"

Ownership map reflecting the boundaries of the Unit and the proposed Fifteenth and Sixteenth Expansions of the Participating Area for the Dakota Formation within the San Juan 27-5 Unit.

EXHIBIT "B"

Geological Report concerning the Fifteenth and Sixteenth Expansions of the Participating Area for the Dakota Formation within the San Juan 27-5 Unit.

EXHIBIT "C"

Plate No. 1: San Juan 27-5 Unit Dakota Structure Map. Plate No. 2: San Juan 27-5 Unit Dakota Isopach Map.

EXHIBIT "D"

Table 1: Schedule of San Juan 27-5 Unit Dakota production and deliverability.

Attached hereto are Schedules XVI and XVII showing the proposed Fifteenth and Sixteenth Expanded Participating Areas for the Dakota Formation in the San Juan 27-5 Unit Area. These Schedules describe the Expanded Participating Areas, show the percentage of unitized substances allocated to each unitized tract and the percentage of ownership in each tract.

Regional Oil & Gas Supervisor Commissioner of Public Lands Oil Conservation Commission Page Four

September 25, 1970

If these Fifteenth and Sixteenth Expanded Participating Areas of the Dakota Formation meet with your approval, please indicate such approval in the space provided on the attached sheet and return an approved copy hereof for our files.

Copies of this letter are being sent to the working interest owners shown on the attached sheet.

Yours very truly,

Charles Higgins Supervising Landman Land Department

CH:CTR:sf Enclosures San Juan 27-5, 4.3

cc: Mrs. Pepita O. Jeffus
 Executive Director
 New Mexico Oil & Gas Accounting Commission
 P. O. Box 2308
 Santa Fe, New Mexico 87501

APPROVED:	DATE:
Regional Oil & Gas Supervisor	
United States Geological Survey Subject to like approval by the	
appropriate State officials.	
ALA À	DATE: September 30, 1970
APPROVED: (Commissioner/of Public Lands)	DATE: Seplember 30, 1910
Subject to like approval by the	V
United States Geological Survey and	
the Oil Conservation Commission.	
(d. P)	Y 4 1 1 1 1 1 1 1 1 1 1 1 1 1 1 1 1 1 1
APPROVED: // The hile	DATE: Tetaker 1, 1970
Oil Conservation Commission /	
Subject to like approval by the	
United States Geological Survey and	
the Commissioner of Public Lands.	

The foregoing approvals are for the Fifteenth and Sixteenth Expanded Participating Areas of the Dakota Formation, San Juan 27-5 Unit, #14-08-001-950, Rio Arriba County, New Mexico.

SAN JUAN 27-5 UNIT Working Interest Owners

Mr. John L. Abercrombie

Mr. J. R. Abercrombie

Dr. W. E. Alsup

Mrs. Lela L. Barkley

Mrs. Evelyn G. Brown

Mr. James A. Brown

Mr. Donald R. Candelaria

Mrs. Eulogia C. Candelaria

Mrs. Eulogia C. Candelaria, Guardian of Nickie G. Candelaria, a minor

Mrs. Eulogia C. Candelaria, Guardian of Paul M. Candelaria, a minor

Mr. J. Fidel Candelaria

Mr. Orlando Candelaria

Mr. Pablo Leopoldo Candelaria

Central National Bank & Trust Co. of Des Moines, Trustee under the Will of Gerald F. Harrington, Deceased

Colorado Oil& Gas Corporation

Mr. Sam Dazzo and Frances Joy Dazzo

General American Oil Company of Texas

Mr. Thomas H. Harrington

Lt. Col. Langdon Dewey Harrison

Mr. Ralph H. McCullough

Mrs. Catherine B. McElvain, Individually and as Executrix of the Estate of T. H. McElvain, Deceased

Mr. Forrest B. Miller

Mrs. Curzelia C. Montoya

Mrs. Ophelia C. Montoya

N.B.S. Corporation

Northwest Production Corporation

Pan American Petroleum Corporation (3)

Mr. H. O. Pool

Mr. Joe Quinn

Rincon Oil & Gas Corporation

Mr. M. A. Romero

Mrs. Mercedes Candelaria Skidmore

Southern Petroleum Exploration, Inc.

Mr. Robert P. Tinnin

Mrs. Evelyn Ellen Wallace & Mr. James A. Brown, Trustees under the Last Will & Testament of A. W. Brown

El Paso Natural Gas Company

El Paso, Texas 79999

September 28, 1970

Commissioner of Public Lands State of New Mexico P. O. Box 1148 Santa Fe, New Mexico 87501

> Re: San Juan 27-5 Unit, #14-08-001-950, Rio Arriba County, New Mexico, APPLICATION FOR APPROVAL OF THE FIFTEENTE AND SIXTHENTH EXPANDED PARTICIPATING AREAS, DAMOTA FORMATION, Effective April 1, 1970 and June 1, 1970, Respectively

Gentlemen:

We are enclosing for your approval eight (8) copies of an Application for Approval of the Fifteenth and Sixteenth Expanded Participating Areas of the Dakota Formation for the referenced Unit.

If this Application meets with your approval, please execute all copies and forward them to the Oil Conservation Commission for their approval and execution. After this Application has been signed by the Commissioner of Public Lands and the Oil Conservation Commission. the Commissioner of Public Lands should retain two (2) copies for his file and the Oil Conservation Commission should retain one (1) copy for its file, and five (5) copies should be forwarded to the United States Geological Survey in Roswell, New Mexico, for their approval and further handling. After this Application has been approved and signed by the United States Geological Survey, two (2) copies should be returned to El Paso.

Yours very truly

Charles Higgins

Supervising Landman

Land Department

CH:CTR:sf Enclosures

cc: Regional Oil and Gas Supervisor /Oil Conservation Commission United States Geological Survey Drawer 1857 Roswell, New Mexico 88201

State of New Mexico P. O. Box 2088 Santa Fe, New Mexico 87501



El Paso Natural Gas Company El Paso, Texas 79999 September 25, 1979

Regional Oil & Gas Supervisor United States Geological Survey Drawer 1857 Roswell, New Mexico 88201

Commissioner of Public Lands State of New Mexico P. O. Box 1148 Santa Fe, New Mexico 87501

Oil Conservation Commission State of New Mexico P. O. Box 2088 Santa Fe, New Mexico 87501

> Re: San Juan 27-5 Unit #14-08-001-950, Rio Arriba County, New Mexico, NOTICE OF COMPLETION OF ADDITIONAL WELLS, Dakota Formation

Gentlemen:

Pursuant to Section 11(b) of the San Juan 27-5 Unit Agreement, #14-08-001-950, approved August 31, 1953, El Paso Natural Gos Company, Unit Operator, determined on the dates set out below that two (2) additional wells capable of producing unitized substances in commercial quantities from the Dakota Formation have been completed upon acreage committed to the Unit. These wells are as follows:

The San Juan 27-5 Unit #119 Well, located 1840' from the South line and 1650' from the West line of Section 24, Township 27 North, Range 5 West, N.M.P.M., Rio Arriba County, New Mexico, was spudded on April 11, 1970 and completed on April 24, 1970, in the Dakota Formation at a total depth of 7789'. The Dakota Formation in the intervals between 7559'-7565', 7575'-7581', 7686'-7698', 7758'-7780' was treated with a sand-water fracturing process on April 23, 1970. The well was shut-in on April 25, 1970, and after being shut-in for sixteen (16) days, the well was tested on May 11, 1970, and following a three (3) hour blow-down period, the Dakota Formation gauged 3538 MCFGPD through a 3/4" choke, and 3687 MCFGPD by the

Regional Oil & Gas Supervisor Commissioner of Public Lands Oil Conservation Commission Page Two

September 25, 1970

calculated absolute open-flow method, with an SIPC of 2533 psia and an SIPT of 2657 psia. The committed spacing unit upon which this well is located is described as the S/2 of Section 24, Township 27 North, Range 5 West, N.M.P.M., containing 320.00 acres.

The spacing unit for this well was included in the San Juan 27-5 Unit Thirteenth Expanded Dakota Participating Area effective December 1, 1968, and the completion of this well does not warrant any further expansion of the Dakota Participating Area.

The San Juan 27-5 Unit #120 Well, located 1840' from the South line and 800' from the West line of Section 23, Township 27 North, Range 5 West, N.M.P.M., Rio Arriba County, New Mexico, was spudded on April 25, 1070, and completed on May 11, 1970, in the Dakota Formation at a total depth of 7809'. The Dakota Formation in the intervals between 7478'-7494', 7598'-7614', 7662'-7670', 7680'-7688' was treated with a sand-water fracturing process on May 10, 1970. The well was shut-in on May 20, 1970, and after being shut-in for fourteen (14) days, the well was tested on June 3, 1970, and following a three (3) hour blowdown period, the Dakota Formation gauged 2820 MCFGPD through a 3/4" choke, and 2898 MCFGPD by the calculated absolute open-flow method, with an SIPC of 2650 psia and an SIPT of 2367 psia. The committed spacing unit upon which this well is located is described as the S/2 of Section 23, Township 27 North, Range 5 West, N.M.P.M., containing 320.00 acres.

The spacing unit was included in the San Juan 27-5 Unit Fourteenth Expanded Participating Area of the Dakota Formation, effective July 1, 1969, and the completion of this well does not warrant any further expansion of the Dakota Participating Area.

Copies of this letter are being sent to the working interest owners as shown on the attached sheet.

Yours very truly,

Charles Higgins Supervising Landman Land Department

CH:CTR:sf

cc: Mrs. Pepita O. Jeffus, Executive Director New Mexico Oil & Gas Accounting Commission P. O. Box 2308 Santa Fe, New Mexico 87501 SAN JUAN 27-5 UNIT Working Interest Owners

Mr John L. Abercrombie

Mi. J. R. Abercrombie

Dr. W. E. Alsup

Mrs. Lela L. Barkley

Mrs. Evelyn G. Brown

Mr. James A. Brown

Mr. Donald R. Candelaria

Mrs. Eulogia C. Candelaria

Mrs. Eulogia C. Candelaria, Guardian of Rickie G. Candelaria, a minor

Mrs. Eulogia C. Candelaria, Guardian of Paul M. Candelaria, a minor

Mr. J. Fidel Candelaria

Mr. Orlando Candelaria

Mr. Pablo Leopoldo Candelaria

Central National Bank & Trust Co. of Des Moines, Trustee under the Will of Gerald F. Harrington, Deceased

Colorado Oil & Gas Corporation

Mr. Sam Dazzo & Frances Joy Dazzo

General American Oil Company of Texas

Mr. Thomas H. Harrington

Lt. Col. Langdon Dewey Harrison

Mr. Ralph H. McCullough

Mrs. Catherine B. McElvain, Individually & as Executrix of the Estate of T. H. McElvain, Deceased

Mr. Forrest B. Miller

Mrs. Curzelia C. Montoya

Mrs. Ophelia C. Montoya

N. B. S. Corporation

Northwest Production Corporation

Pan American Petroleum Corporation (3)

Mr. H. O. Pool

Mr. Joe Quinn

Rincon Oil & Gas Corporation

Mr. M. A. Romero

Mrs. Mercedes Candelaria Skidmove

Southern Petroleum Exploration, inc.

Mr. Robert P. Tinnin

Mrs. Evelyn Ellen Wallace & Mr. James A. Brown, Trustees under the Last Will & Testament of A. W. Brown

El Paso Mahural Gas Company El Paso, Texas 79099 April 2, 1970

Regional Oil & Gas Supervisor United States Geological Survey Prawer 1857 Hoswell, New Mexico 88201

Commissioner of Public Lands State of New Mexico P. O. Box 1148 Santa Pe, New Mexico 87501

Oil Conservation Commission State of New Mexico P. G. Box 2088 Santa Fe, New Mexico 87501

> Re: 1970 DRILLING PROGRAM, San Juan 27-5 Unit, #14-08-001-950, Rio Arriba County, New Mexico

Gentlemen:

The 1970 Drilling Program for the referenced Unit was approved by the Regulatory Bodies on the dates indicated:

United States Geological Survey March 27, 1970 Commissioner of Public Lands March 2, 1970 Oil Conservation Commission March 5, 1970

Copies of this letter are being sent to the working interest owners of the above described Unit.

Yours very truly,

Charles Higgins Supervising Landman Land Department

CM:CTM:s1 s.J. 27-5, 3.0

78 MM 30 MM 8 18

Drawer 1857 Rospell, New Mexico 80201

March 27, 1970

El Paso Materal Cas Company

7. 0. Box 1492

El Paso, Texas 79999

Attention: Mr. T. W. Bittick

Tentlemen:

Your 1970 plan of development for the San Juan 27-5 unit area, Nio Arriba County, New Mexico, proposing the Crillian of four Dakosa wells has been approved on this date subject to like approval by the appropriate State officials.

Two approved copies of the plan are enclosed.

Sincerely yours.

COLLO SUDDICIONA I SHOULD

BILLY J. SHOWER Acting Oil and Gas Supervisor

cc:
Washington (w/cy plan)
Durango (w/cy plan)
MOCC, Santa Fe (ltr. only)
Com. Pub. Lands, Santa Fe (ltr. only)

ILLEGIBLE

CIL CONSERVATION COMMISSION

P. O. BOX 2088

SANTA FE, NEW MEXICO 87501

March 5, 1970

540

El Paso Natural 3as Company P. O. Bos 1492 El Paso, fexas 9999

Attention Mr. T. W. Bittick

Re: 1970 Drilling Proyam
San Juan 27-5 Unit
Rio Arriba County,
NSW Mexico

Gentleman:

This is to advise that the New Mexico Oil
Conservative Commission has this date approved the Drilling
Program fo the calendar year 1970 providing for the drilling
of four Data fells in the San Juan 27-5 Unit Area, Rio
Arriba Coty, New Mexico, subject to like approval by the
United Stes Gological Survey and the Commissioner of Public
Lands of New Mexico.

ne aproved copy of the program is returned herewith.

Very truly yours,

A. L. PORTER, Jr. Secretary-Director

ALP/JEK/og cc: Unitetates Geological Survey - Roswell, New Mexico Commitoner of Public Lands - Santa Fe, New Mexico

MAIN OFFICE OF

540

March 2, 1970

El Paso Natural Gas Company

P. O. Box 1492

El Paso, Texas 79999

Re: San Juan 27-5 Unit Rio Arriba County, New Mexico 1970 Drilling Program

ATTENTION: Mr. T. W. Bittick

Gentlemen:

The Commissioner of Public Lands has this date approved your 1970 Drilling Program for the San Juan 27-5 Unit, Rio Arriba County, New Maxico, this program proposes the drilling of four Dakota wells. Our approval is subject to like approval by the United States Geological Survey and the Oil Conservation Commission.

One approved copy of the plan is enclosed.

Very truly yours,

Ted Bilberry, Director Oil and Gas Department

TB/ML/s encl.

cc: USGS-Roswell, lew Mexico
OCC- Santa Fe, New Mexico

El Paso Natural Gas Company

El Paso, Texas 79999

February 25, 1970

Regional Oil & Gas Supervisor United States Geological Survey Drawer 1857 Roswell, New Mexico 88201

Commissioner of Public Lands State of New Mexico P. O. Box 1148 Santa Fe, New Mexico 87501

Oil Conservation Commission State of New Mexico P. O. Box 2088 Santa Fe, New Mexico 87501

> Re: San Juan 27-5 Unit #14-08-001-950 Rio Arriba County, New Mexico 1970 DRILLING PROGRAM

Gentlemen:

By letter dated February 20, 1969, El Paso Natural Gas Company, as Unit Operator of the San Juan 27-5 Unit, filed a Drilling Program covering said Unit for the calendar year 1969. This Program provided for the drilling of nine (9) Dakota wells by the Unit Operator during the year.

All these wells were drilled during 1969, and the San Juan 27-5 Unit #40, #115 and #117 Wells occasioned the Fourteenth Expansion of the Dakota Participating Area, which has been approved by the regulatory bodies. The remaining six (6) wells were completed in the existing Dakota Participating Area. In addition, the San Juan 27-4 Unit #50 Dakota Well in the SW/4 of Section 19, T-27-N, R-4-W, N.M.P.M., occasioned the Thirteenth Expansion of the Dakota Participating Area, which the regulatory bodies have approved.

With the completion of the above-described wells, the total number of wells in the San Juan 27-5 Unit is as follows:

Pictured Cliffs	13
Mesaverde	23
Dual, Pictured Cliffs-Mesaverde	39
Dual, Mesaverde-Dakota	3
Dakota	32
Noncommercial, Mesaverde	1
Noncommercial, Dakota	1
·	$\overline{112}$

Regional Oil & Gas Supervisor Commissioner of Public Lands Oil Conservation Commission Page 2

Pursuant to Section 10 of the San Juan 27-5 Unit Agreement, El Paso Natural Gas Company, as Unit Operator, is submitting this Drilling Program providing for the drilling of the following-described wells during the calendar year of 1970:

Location	Formation
San Juan 27-5 Unit #118 Well S/2 Sec. 22, T-27-N, R-5-W	Dakota
San Juan 27-5 Unit #119 Well S/2 Sec. 24, T-27-N, R-5-W	Dakota
San Juan 27-5 Unit #120 Well S/2 Sec. 23, T-27-N, R-5-W	Dakota
San Juan 27-5 Unit #121 Well W/2 Sec. 28, T-27-N, R-5-W	Dakota

El Paso Natural Gas Company intends to drill these wells to the base of the Dakota Formation using rotary tools. Surface casing will be set to the depth of approximately 200 feet and an intermediate string will be run through the Pictured Cliffs Formation to a depth of approximately 3,700 feet, and then a production casing string will be run to the base of the Dakota Formation. The casing in the Dakota Formation will then be perforated and the Dakota Formation subjected to a hydraulic fracturing process. Mud will be used in setting the intermediate string of casing when said casing is run and the hole below the intermediate string of casing will be drilled with gas. Due care will be taken to protect all horizons.

In addition to the above wells, El Paso Natural Gas Company, as Unit Operator, plans to drill any offset wells required to prevent drainage of unitized substances and any other wells later deemed necessary or desirable by the Unit Operator and the working interest owners.

All of the working interest owners have been contacted and this Drilling Program reflects, insofar as possible, their desires for additional drilling.

If this Drilling Program is acceptable, please signify your approval as required under Section 10 of the Unit Agreement in the space provided on the attached sheet, and return an approved copy to El Paso Natural Gas Company.

February 25, 1970

Regional Oil & Gas Supervisor Commissioner of Public Lands Oil Conservation Commission Page 3

Copies of this Drilling Program are being sent to the working interest owners shown on the attached sheet.

Yours very truly,

T. W. Bittick

Manager

Land Department

TWB:CTR:sf

San Juan 27-5 Unit, 3.0

APPROVED:	:	DATE:
	Regional Oil and Gas Supervisor United States Geological Survey Subject to like approval by the appropriate State officials.	
APPROVED	: Commissioner of Public Lands Subject to like approval by the United States	DATE:
	Geological Survey and the Oil Conservation Commission.	
APPROVED	U'.7. Carles	DATE: Mark 4, 1470

The foregoing approvals are for the proposed 1970 Drilling Program for the San Juan 27-5 Unit, #14-08-001-950, Rio Arriba County, New Mexico.

Oil Conservation Commission

Public Lands.

Subject to like approval by the United States Geological Survey and the Commissioner of

SAN JUAN 27-5 UNIT Working Interest Owners

Mr. John L. Abercrombie

Mr. J. R. Abercrombie

Dr. W. E. Alsup

Mrs. Lela L. Barkley

Mrs. Evelyn G. Brown

Mr. James A. Brown

Mr. Donald R. Candelaria

Mrs. Eulogia C. Candelaria

Mrs. Eulogia C. Candelaria, Guardian of Nickie G. Candelaria, a minor

Mrs. Eulogia C. Candelaria, Guardian of Paul M. Candelaria, a minor

Mr. J. Fidel Candelaria

Mr. Orlando Candelaria

Mr. Pablo Leopoldo Candelaria

Central National Bank & Trust Co. of Des Moines, Trustee under the Will of Gerald F. Harrington, Deceased

Colorado Oil & Gas Corporation

Mr. Sam Dazzo & Frances Joy Dazzo

General American Oil Company of Texas

Mr. Thomas H. Harrington

Lt. Col. Langdon Dewey Harrison

Mr. Ralph H. McCullough

Mrs. Catherine B. McElvain, Individually & as Executrix of the Estate of T. H. McElvain, Deceased

Mr. Forrest B. Miller

Mrs. Curzelia C. Montoya

Mrs. Ophelia C. Montoya

N. B. S. Corporation

Northwest Production Corporation

Pan American Petroleum Corporation (3)

Mr. H. O. Pool

Mr. Joe Quinn

Rincon Oil & Gas Corporation

Mr. M. A. Romero

Mrs. Mercedes Candelaria Skidmore

Southern Petroleum Exploration, Inc.

Mr. Robert P. Tinnin

Mrs. Evelyn Ellen Wallace & Mr. James A. Brown, Trustees under the Last Will & Testament of A. W. Brown

El Paso Natural Gas Company

El Paso, Texas 79999

October 22, 1969

Mr. John A. Anderson Regional Oil & Gas Supervisor United States Geological Survey Drawer 1857 Roswell, New Mexico 88201

Commissioner of Public Lands State of New Mexico P. O. Box 1148 Santa Fe, New Mexico 87501

Oil Conservation Commission State of New Mexico P. O. Box 2088 Santa Fe, New Mexico 87501

> Re: San Juan 27-5 Unit #14-08-001-950, Rio Arriba County, New Mexico, APPLICATION FOR APPROVAL OF THE FOURTEENTH EXPANDED PARTICIPATING AREA, Dakota Formation, Effective July 1, 1969

Gentlemen:

The Fourteenth Expanded Participating Area for the referenced Unit was approved by the Regulatory Bodies on the dates indicated:

United States Geological Survey Commissioner of Public Lands Oil Conservation Commission

October 15, 1969 September 29, 1969 October 7, 1969

Copies of this letter are being sent to the working interest owners of the above-described Unit.

Yours very truly

Charles Higgins/ Supervising Landman Land Department

CH:CTR:sf SJ 27-5, 4.3

cc: Mrs. Pepita O. Jeffus
New Mexico Oil & Gas Accounting Commission
P. O. Box 2308
Santa Fe, New Mexico 87501

The same of the same

Prawer 1857 Roswell, New Mexico 8820!

October 15, 1969

1) Paso Natural Gas Company

r. O. Box 1492

El Paso, Texas 79999

Attention: Mr. T. W. Birtick

Centlemen:

The fourteenth revision of the Dakota participating area for the San Juan 27-5 unit agreement, Dio Arriba County, New Mexico, No. 14-08-001-950 was approved on October 15, 1969, by the Degional Oil and Gas Supervisor, Geological Survey, effective as of July 1, 1969.

sy such revision the Dakots participating area is enlarged from 12,120.87 acres to 13,400.87 acres, based upon the completion of San Juan 27-5 unit wells Hos. 40, 115, and 117, located respectively in the NW/ST sec. 16, NEANDY sec. 23, and the NEADER sec. 22, T. 27 N., P. 5 N., N.H.P.M. Well No. 40 was completed on July 31, 1969, for an absolute open flow potential of 5,110 MCFCPD from the Dakota formation in the interval from 7,404 feet to 7,699 feet. Well No. 115 was completed on July 1, 1969, for an absolute open flow potential of 3,319 MCFCPD from the Dakota formation in the interval from 7,556 feet to 7,768 feet. Well No. 117 was completed on July 31, 1969, for an absolute open flow potential of 7,214 MCFCPD from the Dakota formation in the interval from 7,556 feet.

Copies of the approved application are being distributed to the appropriate Federal offices and two approved copies are returned herewith. You are requested to furnish all interested parties with appropriate evidence of this approval.

Sincerely yours,

CC:
Washington (w/cy. appln.)
Durango (w/cy. appln.)
NMOCC, Santa Fe (ltr only)
Comm. Pub. Lands,

(0M6. \$41) joya hay be a regard

JOHN A. ANDERSON
Begional Oil and Cas Supervisor

OIL CONSERVATION COMMISSION

P. O. BOX 2088

SANTA FE, NEW MEXICO 87501

October 7, 1969

El Paso Natural Gas Company

P. O. Box 1492

El Paso, Texas 79999

Attention: Mr. T. W. Bittick

Re: Fourteenth Expanded
Dakota Participating Area,
San Juan 27-5 Unit, Rio
Arriba County, New Mexico.

Gentlemen:

This is to advise that the New Mexico Oil Conservation Commission has this date approved the Fourteenth Expanded Participating Area, Dakota Formation, for the San Juan 27-5 Unit, Rio Arriba County, New Mexico, subject to like approval by the United States Geological Survey and the Commissioner of Public Lands of the State of New Mexico.

Five approved copies of the application are being forwarded to the United States Geological Survey, Roswell, New Mexico.

Very truly yours,

A. L. PORTER, Jr. Secretary-Director

ALP/JEK/og

cc: United States Geological Suvey - Roswell Commissioner of Public Land - Santa Fe

September 30, 1969

El Paso Natural Gas Company P. O. Box 1492 El Paso, Texas 79999

Re: San Juan 27-5 Unit
Rio Arriba County, New Mexico
FOURTEENTH EXPANDED PARTICIPATING
AREA, Dakota Formation

ATTENTION: Mr. Charles Higgins

Gentlemen:

The Commissioner of Public Lands has this date approved the Fourteenth Expanded Participating Area, Dakota Formation, for the captioned unit, subject to like approval by the United States Geological Survey and the Oil Conservation Commission.

We are retaining two copies and handing (6) copies to the Oil Conservation Commission for their approval and requesting that they forward five (5) copies to the United States Geological Survey at Roswell for their consideration.

Very truly yours,

Ted Bilberry, Director Oil and Gas Department

TB/ML/s

CC: USGS-Roswell, New Mexico OCC-Santa Fe, New Mexico

El Paso Natural Gas Company

El Paso, Texas 79999

September 29, 1969

Commissioner of Public Lands State of New Mexico P. O. Box 1148 Santa Pe, New Mexico 87501

> San Juan 27-5 Unit #14-08-001-050 Rio Arriba County, New Mexico APPLICATION FOR APPROVAL OF THE POWETERITE EXPANDED PARTICIPATING AREA, Dekota Formation, Effective July 1, 1969

Gentlemen:

We are enclosing for your approval eight (8) copies of an Application for Approval of the Fourteenth Expanded Participating Area of the Dakota Formation for the referenced Unit.

If this Application meets with your approval, please execute all copies and forward them to the Oil Conservation Commission for their approval and execution. After this Application has been signed by the Commissioner of Public Lands and the Oil Conservation Commission. the Commissioner of Public Lands should retain two (2) copies for his file and the Oil Conservation Commission should retain one (1) copy for its file, and five (5) copies should be forwarded to the United States Geological Survey in Rossell, New Mexico, for their approval and further handling. After this Application has been approved and signed by the United States Geological Survey, two (2) copies should be returned to El Paso.

Yours very truly.

Charles Higgins Supervising Landman Land Department

CH:CTR:sf Enclosures

cc: Mr. John A. Anderson Regional Oil and Gas Supervisor United States Geological Surwy Drawer 1857 Roswell, New Mexico 88201

-0il Conservation Commission State of New Mexico P. Q. Box 2088 Santa Fe, New Mexico 87501

El Paso Natural Gas Company

El Paso, Texas 79999

September 26, 1969

Mr. John A. Anderson Regional Oil & Gas Supervisor United States Geological Survey Drawer 1857 Roswell, New Mexico 88201

Commissioner of Public Lands State of New Mexico P. O. Box 1148 Santa Fe, New Mexico 87501

Oil Conservation Commission State of New Mexico P. O. Box 2088 Santa Fe, New Mexico 87501

Re: San Juan 27-5 Unit #14-08-001-950 Rio Arriba County, New Mexico APPLICATION FOR APPROVAL OF THE FOURTEENTH EXPANDED PARTICIPATING AREA, Dakota Formation, Effective July 1, 1969

Gentlemen:

Pursuant to the provisions of Section 11(b) of the San Juan 27-5 Unit Agreement, #14-08-001-950, approved August 31, 1953, El Paso Natural Gas Company, as Unit Operator, hereby respectfully requests approval of the Fourteenth Expanded Participating Area for the Dakota Formation, to wit:

FOURTEENTH EXPANDED PARTICIPATING AREA - Effective July 1, 1969

Description of Lands			Acres		
Township 2	7 North,	Range	5 West,	N.M.P.M.	
Section 17	: S/2				320.00
Section 21	: N/2				320,00
Section 22	: S/2				320,00
Section 23	: S/2				320.00
				TOTAL	1,280.00

The proposed Fourteenth Expanded Participating Area of the Dakota Formation is predicated upon the determination by El Paso Natural Gas Company,

Mr. John A. Anderson Commissioner of Public Lands Oil Conservation Commission Page 2

September 26, 1969

as Unit Operator, that the San Juan 27-5 Unit #40, #115 and #117 Wells are capable of producing unitized substances in paying quantities from the Dakota Formation. These wells are as follows:

The San Juan 27-5 Unit #40 Well is located 1840' from the South line and 800' from the West line of Section 16. Township 27 North, Range 5 West, N.M.P.M. Said well was spudded on June 29, 1969, and completed on July 14, 1969, at a total depth of 7741'. The Dakota Formation in the intervals between 7464' - 7474', 7490' - 7505', 7596' -7604', 7650' - 7660', 7679' - 7684', 7694' - 7699' was treated with a sand-water fracturing process on July 14, 1969. The Dakota Formation was shut-in on July 15, 1969, and after being shut-in for sixteen (16) days, the Dakota Formation was tested on July 31, 1969, and following a three (3) hour blow-down period gauged 4810 MCFGPD through a 3/4" choke and 5110 MCFGPD by the calculated absolute open-flow method, with an SIPC of 2599 psia and an SIPT of 2624 psia.

The San Juan 27-5 Unit #115 Well is located 1060' from the North line and 1175' from the East line of Section 23, Township 27 North, Range 5 West, N.M.P.M. Said well was spudded on June 3, 1969, and completed on June 16, 1969, at a total depth of 7801'. The Dakota Formation in the intervals between 7556' - 7560', 7570' - 7578', 7678' -7686', 7740' - 7748', 7760' - 7768' was treated with a sand-water fracturing process on June 15, 1969. The Dakota Formation was shut-in on June 17, 1969, and after being shut-in for eighteen (18) days, the Dakota Formation was tested on July 1, 1969, and following a three (3) hour blow-down period gauged 3181 MCFGPD through a 3/4" choke and 3319 MCFGPD by the calculated absolute open-flow method, with an SIPC of 2584 psia and an SIPT of 2639 psia.

of Section 22, Township 27 North, Range 5 West, and completed on June 29, 1969, at a total depth of 7895'. The Dakota Formation in the intervals

Mr. John A. Anderson Commissioner of Public Lands Oil Conservation Commission Page 3

September 26, 1969

between 7582' - 7598', 7700' - 7716', 7764' - 7772', 7784' - 7792', 7836' - 7852' was treated with a sand-water fracturing process on June 28, 1969. The Dakota Formation was shut-in on June 30, 1969, and after being shut-in for thirty-one (31) days, the Dakota Formation was tested on July 31, 1969, and following a three (3) hour blow-down period gauged 6659 MCFGPD through a 3/4" choke and 7214 MCFGPD by the calculated absolute open-flow method, with an SIPC of 2683 psia and an SIPT of 2667 psia.

In support of this application, the following listed Exhibits are made a part hereof:

EXHIBIT "A"

Ownership map reflecting the boundaries of the Unit and the Fourteenth Expanded Participating Area of the Dakota Formation within the San Juan 27-5 Unit.

EXHIBIT "B"

Geological Report on the Fourteenth Expanded Participating Area of the Dakota Formation within the San Juan 27-5 Unit.

EXHIBIT "C"

Plate No. 1: San Juan 27-5 Dakota Structure Map. Plate No. 2: San Juan 27-5 Dakota Isopach Map.

EXHIBIT "D"

Table 1: Dakota production and deliverability.

Attached hereto is Schedule XV that shows the proposed Fourteenth Expanded Participating Area for the Dakota Formation in the San Juan 27-5 Unit Area. This Schedule describes the Expanded Participating Area, shows the percentage of unitized substances allocated to each unitized tract, and the percentage of ownership in each tract.

If this Fourteenth Expanded Participating Area of the Dakota Formation meets with your approval, please indicate such approval in the space provided below and return an approved copy hereof for our files.

Mr. John A. Anderson Commissioner of Public Lands Oil Conservation Commission Page 4

September 26, 1969

Copies of this letter are being sent to the working interest owners shown on the attached sheet.

Yours very truly,

T. W. Bittick

Manager

Land Department

TWB:CTR:sf Enclosures S.J. 27-5, 4.3

> S FA LE LICHEL OFFICE SANTA FELN. M.

89, ha so 11 de 938

BECEIVED

APPROVED		DATE:
	Oil and Gas Supervisor	
	United States Geological Survey	
	Subject to like approval by the appropriate State officials.	
APPROVED	: Ald I luner	DATE: September 29, 196
	Commissioner of Public Lands	permana ziji
	Subject to like approval by the United States	y
	Geological Survey and the Oil Conservation Commiss	sion.
APPROVED	ad De	DATE: October 7 19/19

The foregoing approvals are for the Fourteenth Expanded Participating Area of the Dakota Formation, San Juan 27-5 Unit, #14-08-001-950, Rio Arriba County, New Mexico.

Public Lands.

63' ha so ii Oc 936

SAN JUAN 27-5 UNIT Working Interest Owners

Mr. John L. Abercrombie

Mr. J. R. Abercrombie

Dr. W. E. Alsup

Mrs. Lela L. Barkley

Mrs, Evelyn G. Brown

Mr. James A. Brown

Mr. Donald R. Candelaria

Mrs, Eulogia C. Candelaria

Mrs. Eulogia C. Candelaria, Guardian of Nickie G. Candelaria, a minor

Mrs, Eulogia C. Candelaria, Guardian of Paul M. Candelaria, a minor

Mr. J. Fidel Candelaria

Mr. Orlando Candelaria

Mr. Pablo Leopoldo Candelaria

Central National Bank & Trust Co. of Des Moines, Trustee under the Will of Gerald F. Harrington, Deceased

Colorado Oil & Gas Corporation

Mr. Sam Dazzo & Frances Joy Dazzo

General American Oil Company of Texas

Mr. Thomas H. Harrington

Lt. Col. Langdon Dewey Harrison

Mr. Ralph H. McCullough

Mrs. Catherine B. McElvain, Individually & as Executrix of the Estate of T. H. SANTA FE, N. M.CE McElvain, Deceased

Mr. Forrest B. Miller

Mrs. Curzelia C. Montoya

Mrs. Ophelia C. Montoya

N. B. S. Corporation

Northwest Production Corporation

Pan American Petroleum Corporation (3)

Mr. H. O. Pool

Mr. Joe Quinn

Rincon Oil & Gas Corporation

Mr. M. A. Romero

Mrs. Mercedes Candelaria Skidmore

Southern Petroleum Exploration, Inc.

Mr. Robert P. Tinnin

Mrs. Evelyn Ellen Wallace and Mr. James A. Brown, Trustees under the Last Will & Testament of A. W. Brown

83° Ha so II Us aus

MECENTER

El Paso Natural Gas Company

El Paso, Texas 79999

September 26, 1969

Mr. John A. Anderson Regional Oil and Gas Supervisor United States Geological Survey Drawer 1857 Roswell, New Mexico 88201

Commissioner of Public Lands State of New Mexico P. O. Box 1148 Santa Fe, New Mexico 87501

Oil Conservation Commission State of New Mexico P. O. Box 2088 Santa Fe, New Mexico 87501

> Re: San Juan 27-5 Unit #14-08-001-950 NOTICE OF COMPLETION OF ADDITIONAL WELLS, Dakota Formation

Gentlemen:

Pursuant to Section 11(b) of the San Juan 27-5 Unit Agreement, #14-08-001-950, approved August 31, 1953, El Paso Natural Gas Company, as Unit Operator, determined on the date set out below that two (2) additional wells capable of producing unitized substances in commercial quantities from the Dakota Formation have been completed upon acreage committed to the Unit. These wells are as follows:

The San Juan 27-5 Unit #114 Well, located 990' from the North line and 800' from the East line of Section 17, Township 27 North, Range 5 West, N.M.P.M., Rio Arriba County, New Mexico, was spudded on July 15, 1969, and completed on July 26, 1969, in the Dakota Formation at a total depth of 7768'. The Dakota Formation in the intervals between 7496'-7504', 7521'-7537', 7624'-7640', 7670'-7676', 7697'-7713', was treated with a sand-water fracturing process on July 25, 1969. The well was shut-in on July 26, 1969, and after being shut-in for eleven (11) days, the well was tested on August 6, 1969, and following a three (3) hour blow-down period, the Dakota Formation gauged 4121 MCFGPD through a 3/4" choke, and 6718 MCFGPD by the calculated absolute openflow method, with an SIPC of 2636 psia and an SIPT of

Mr. John A. Anderson Commissioner of Public Lands Oil Conservation Commission Page Two

September 26, 1969

1446 psia. The committed spacing unit upon which this well is located is described as the N/2 of Section 17, Township 27 North, Range 5 West, N.M.P.M., containing 320.00 acres.

The spacing unit for this well was included in the San Juan 27-5 Unit Third Expanded Dakota Participating Area effective December 1, 1962, and the completion of this well does not warrant any further expansion of the Dakota Participating Area.

The San Juan 27-5 Unit #112 Well, located 1840' from the South line and 960' from the West line of Section 8, Township 27 North, Range 5 West, N.M.P.M., Rio Arriba County, New Mexico, was spudded on July 27, 1969, and completed on August 8, 1969, in the Dakota Formation at a total depth of 7830'. The Dakota Formation in the intervals between 7572'-7584', 7595'-7607', 7698'-7710', 7747°-7759°, 7778'-7790°, was treated with a sand-water fracturing process on August 8, 1969. The well was shut-in on August 8, 1969, and after being shut-in for twelve (12) days, the well was tested on August 20, 1969, and following a three (3) hour blow-down period, the Dakota Formation gauged 4073 MCFGPD through a 3/4" choke, and 4299 MCFGPD by the calculated absolute openflow method, with an SIPC of 2649 psia and an SIPT of 2481 psia. The committed spacing unit upon which this well is located is described as the W/2 of Section 8, Township 27 North, Range 5 West, N.M.P.M., containing 320.00 acres.

The spacing unit was included in the San Juan 27-5 Unit Second Expanded Participating Area of the Dakota Formation, effective July 1, 1962, and the completion of this well does not warrant any further expansion of the Dakota Participating Area.

Copies of this letter are being sent to the working interest owners as shown on the attached sheet.

Yours very truly,

Charles Higgins Supervising Landman Land Department

CH: CTR:nja Attachment San Juan 27-5 Unit, 4.3.1

Cc: Mrs. Pepita O. Jeffus, Executive Director New Mexico Oil & Gas Accounting Commission P. O. Box 2308 Santa Fe, New Mexico 87501

SAN JUAN 27-5 UNIT Working Interest Owners

Mr. John L. Abercrombie

Mr. J. R. Abercrombie

Dr. W. E. Alsup

Mrs. Lela L. Barkley

Mrs. Evelyn G. Brown

Mr. James A. Brown

Mr. Donald R. Candelaria

Mrs. Eulogia C. Candelaria

Mrs. Eulogia C. Candelaria, Guardian of Nickie G. Candelaria, a minor

Mrs. Eulogia C. Candelaria, Guardian of Paul M. Candelaria, a minor

Mr. J. Fidel Candelaria

Mr. Orlando Candelaria

Mr. Pablo Leopoldo Candelaria

Central National Bank & Trust Co. of Des Moines, Trustee under the Will of Gerald F. Harrington, Deceased

Colorado Oil & Gas Corporation

Mr. Sam Dazzo & Frances Joy Dazzo

General American Oil Company of Texas

Mr. Thomas H. Harrington

Lt. Col. Langdon Dewey Harrison

Mr. Ralph H. McCullough

Mrs. Catherine B. McElvain, Individually & as Executrix of the Estate of T. H. McElvain, Deceased

Mr. Forrest B. Miller

Mrs. Curzelia C. Montoya

Mrs. Ophelia C. Montoya

N. B. S. Corporation

Northwest Production Corporation

Pan American Petroleum Corporation (3)

Mr. H. O. Pool

Mr. Joe Quinn

Rincon Oil & Gas Corporation

Mr. M. A. Romero

Mrs. Mercedes Candelaria Skidmore

Southern Petroleum Exploration, Inc.

Mr. Robert P. Tinnin

Mrs. Evelyn Ellen Wallace & Mr. James A. Brown, Trustees under the Last Will & Testament of A. W. Brown

August 14, 1969

540

Mr. John A. Anderson Regional Oil and Gas Supervisor United States Geological Survey Drawer 1857 Roswell, New Mexico 88201

Commissioner of Public Lands State of New Mexico P. O. Box 1148 Santa Fe, New Mexico 87501

Oil Conservation Commission State of New Mexico P. O. Box 2088 Santa Fe, New Mexico 87501

> Re: San Juan 27-5 Unit #14-08-001-950 NOTICE OF COMPLETION OF ADDITIONAL WELLS, Dakota Formation

Gentlemen:

Pursuant to Section 11(b) of the San Juan 27-5 Unit Agreement, #14-08-001-950, approved August 31, 1953, El Paso Natural Gas Company, as Unit Operator, determined on the date set out below that four (4) additional wells capable of producing unitized substances in commercial quantities from the Dakota Formation have been completed upon acreage committed to the Unit. These wells are as follows:

The San Juan 27-5 Unit #83 Well, located 790' from the North line and 1560' from the East line of Section 9, Township 27 North, Range 5 West, Rio Arriba County, New Mexico, was spudded on May 21, 1969, and completed on June 5, 1969, in the Dakota Formation at a total depth of 8042'. The Dakota Formation in the intervals between 7810'-7820', 7920'-7932', 7963'-7969', 7980'-7986', 8013'-8021', was treated with a sand-water fracturing process. The well was shut-in on June 8, 1969, and after being shut-in for twenty-three (23) days, the well was tested on July 1, 1969, and following a three (3) hour blow-down period, the Dakota Formation gauged 4056 MCFGPD through a 3/4" choke, and 4880 MCFGPD by the calculated absolute open-flow method, with an SIPC of 2437 psia and

Mr. John A. Anderson Commissioner of Public Lands Oil Conservation Commission Page Two

August 14, 1969

an SIPT of 1732 psia. The committed spacing unit upon which this well is located is described as the N/2 of Section 9, Township 27 North, Range 5 West, containing 320.00 acres.

The N/2 of the NE/4 of the spacing unit for this well was included in the San Juan 27-5 Unit Initial Dakota Participating Area effective August 31, 1953, and the balance of the spacing unit was included in the San Juan 27-5 Unit Second Expanded Participating Area for the Dakota Formation effective July 1, 1962, and the completion of this well does not warrant any further expansion of the Dakota Participating Area.

The San Juan 27-5 Unit #111 Well, located 1830' from the South line and 1090' from the West line of Section 2, Township 27 North, Range 5 West, Rio Arriba County, New Mexico, was spudded on June 8, 1969, and completed on June 20, 1969, in the Dakota Formation at a total depth of 7952'. The Dakota Formation in the intervals between 7730'-7740', 7836'-7846', 7890'-7900', 7916'-7926' was treated with a sand-water fracturing process. The well was shut-in on June 25, 1969, and after being shut-in for seven (7) days, the well was tested on July 2, 1969, and following a three (3) hour blow-down period, the Dakota Formation gauged 3574 MCFGPD through a 3/4" choke, and 4092 MCFGPD by the calculated absolute open-flow method, with an SIPC of 2601 psia and an SIPT of 2634 psia. The committed spacing unit upon which this well is located is described as the S/2 of Section 2, Township 27 North, Range 5 West, containing 320.00 acres.

This spacing unit was included in the San Juan 27-5 Unit Eighth Expanded Participating Area of the Dakota Formation, effective November 1, 1965, and the completion of this well does not warrant any further expansion of the Dakota Participating Area.

The San Juan 27-5 Unit #113 Well, located 1150' from the North line and 950' from the East line of Section 10, Township 27 North, Range 5 West, Rio Arriba County, New Mexico was spudded on May 12, 1969, and completed on May 31, 1969, in the Dakota Formation at a total depth of 8642'. The Dakota Formation in the intervals between 8368'-8380', 8435'-8441', 8482'-8492', 8536'-8544',

Mr. John A. Anderson Commissioner of Public Lands Oil Conservation Commission Page Three

August 14, 1969

8554'-8564', 8575'-8585' was treated with a sand-water fracturing process. The well was shut-in on June 3, 1969, and after being shut-in for twenty-eight (28) days, the well was tested on July 1, 1969, and following a three (3) hour blow-down period, the Dakota Formation gauged 2732 MCFGPD through a 3/4" choke, and 2793 MCFGPD by the calculated absolute open-flow method, with an SIPC of 2516 psia and an SIPT of 2519 psia. The committed spacing unit upon which this well is located is described as the N/2 of Section 10, Township 27 North, Range 5 West, containing 320.00 acres.

The NW/4 NW/4 of the spacing unit for this well was included in the San Juan 27-5 Unit Initial Dakota Participating Area effective August 31, 1953, and the balance of the spacing unit was included in the San Juan 27-5 Unit Ninth Expanded Participating Area for the Dakota Formation, effective November 1, 1966, and the completion of this well does not warrant any further expansion of the Dakota Participating Area.

The San Juan 27-5 Unit #116 Well, located 1170 from the North line and 1170' from the East line of Section 24, Township 27 North, Range 5 West, Rio Arriba County, New Mexico, was spudded on May 20, 1969, and completed on May 31, 1969, in the Dakota Formation at a total depth of 7945'. The Dakota Formation in the intervals between 7618'-7628', 7734'-7746', 7782'-7787', 7797'-7802', 7812'-7822' was treated with a sand-water fracturing process. The well was shut-in on June 3, 1969, and after being shut-in for twenty-eight (28) days, the well was tested on July 1, 1969, and following a three (3) hour blow-down period, the Dakota Formation gauged 3665 MCFGPD through a 3/4" choke, and 3794 MCFGPD by the calculated absolute open-flow method, with an SIPC of 2515 psia and an SIPT of 2334 psia. The committed spacing unit upon which this well is located is described as the N/2 of Section 24, Township 27 North, Range 5 West, containing 320.00 acres.

This spacing unit was included in the San Juan 27-5 Unit Tenth Expanded Participating Area of the Dakota Formation, effective June 1, 1967, and the completion of this well does not warrant any further expansion of the Dakota Participating Area.

Mr. John A. Anderson Commissioner of Public Lands Oil Conservation Commission Page Four

August 14, 1969

Copies of this letter are being sent to the working interest owners as

Very truly yours,

Ralls If Charles Higgins

Supervising Landman

Land Department

CH: JS: nja Attachment

San Juan 27-5 Unit 4.3.1

cc: Mrs. Pepita O. Jeffus Executive Director

New Mexico Oil & Gas Accounting Commission

Santa Fe, New Mexico 87501

SAN JUAN 27-5 UNIT Working Interest Owners

Mr. John L. Abercrombie

Mr. J. R. Abercrombie

Dr. W. E. Alsup

Mrs. Lela L. Barkley

Mrs. Evelyn G. Brown

Mr. James A. Brown

Mr. Donald R. Candelaria

Mrs. Eulogia C. Candelaria

Mrs. Eulogia C. Candelaria, Guardian of Nickie G. Candelaria, a minor

Mrs. Eulogia C. Candelaria, Guardian of Paul M. Candelaria, a minor

Mr. J. Fidel Candelaria

Mr. Orlando Candelaria

Mr. Pablo Leopoldo Candelaria

Central National Bank & Trust Co. of Des Moines, Trustee under the Will of Gerald F. Harrington, Deceased

Colorado Oil & Gas Corporation

Mr. Sam Dazzo & Frances Joy Dazzo

General American Oil Company of Texas

Mr. Thomas H. Harrington

Lt. Col. Langdon Dewey Harrison

Mr. Ralph H. McCullough

Mrs. Catherine B. McElvain, Individually & as Executrix of the Estate of T. H. McElvain, Deceased

Mr. Forrest B. Miller

Mrs. Curzelia C. Montoya

Mrs. Ophelia C. Montoya

N. B. S. Corporation

Northwest Production Corporation

Pan American Petroleum Corporation (3)

Mr. H. O. Pool

Mr. Joe Quinn

Rincon Oil & Gas Corporation

Mr. M. A. Romero

Mrs. Mercedes Candelaria Skidmore

Southern Petroleum Exploration, Inc.

Mr. Robert P. Tinnin

Mrs. Evelyn Ellen Wallace & Mr. James A. Brown, Trustees under the Last Will & Testament of A. W. Brown

El Paso Natural Gas Company El Paso, Texas 79999 May 7, 1969

Mr. John A. Anderson Regional Oil & Gas Supervisor United States Geological Survey Drawer 1857

Commissioner of Public Lands State of New Mexico P. O. Box 1148 Santa Fe, New Mexico 87501

Roswell, New Mexico 88201

Oil Conservation Commission State of New Mexico P. O. Box 2088 Santa Fe, New Mexico 87501

> Re: San Juan 27-5 Unit #14-08-001-950 Rio Arriba County, New Mexico APPLICATION FOR APPROVAL OF THE THIRTEENTH EXPANDED PARTICIPATING AREA, Dakota Formation, Effective December 1, 1968

Gentlemen:

The Thirteenth Expanded Participating Area for the referenced Unit was approved by the Regulatory Bodies on the dates indicated:

United States Geological Survey Commissioner of Public Lands Oil Conservation Commission

May 2, 1969 April 23, 1969 April 25, 1969

Copies of this letter are being sent to the working interest owners of the above described Unit.

Yours very truly,

Charles Higgins Supervising Landman Land Department

CH:JS:sf SJ 27-5, 4.3

cc: Mrs. Pepita O. Jeffus New Mexico Oil & Gas Accounting Commission P. O. Box 2308 Santa Fe, New Mexico 87501



UNITED STATES DEPARTMENT OF THE INTERIOR GEOLOGICAL SURVEY

Drawer 1857 Roswell, New Mexico 88201

٥

El Paso Natural Gas Company

P. O. Box 1492

El Paso, Texas 79999

Attention: Mr. Charles Higgins

Gentlemen:

The thirteenth revision of the Dakots participating area for the San Juan 27-5 unit agreement, Rio Arribe County, New Mexico, No. 14-08-001-950, was approved on May 2, 1969, by the Regional Oil and Gas Supervisor, Geological Survey, effective as of December 1, 1958.

By such revision the Dekots participating area is enlarged from 11.300.37 acres to 12,120.87 acres, based upon the completion of San Juan 27-4 unit well No. 50 in the missis sec. 19 T. 27 N. R. 4 W. M.M.P.M. This well was completed on December 17, 1968, for a calculated absolute open flow potential of 5.804 MCFCPD from the Dakots formation in the interval from 7,688 feet to 7,900 feet.

Copies of the approved application are being distributed to the appropriate Federal offices and one approved copy is returned herewith. You are requested to furnish all interested parties with appropriate evidence of this approval.

Sincerely yours,

(ORIG. SGD.) JOHN A. ANDERSON

JOHN A. ANDERSON Regional Oil and Gas Supervisor

cc:

Washington (w/cy. appln.) Durango (w/cy. appln.) NMOCC, Santa Fe (ltr. only) Com. Pub. Lands, Santa Fe (1tr. only)

OIL CONSERVATION COMMISSION

P. O. BOX 2088

SANTA FE, NEW MEXICO 87501

April 25, 1969

540

El Paso Natural Gas Company

P. O. Box 1492

El Paso, Texas 79999

Attention: Mr. Charles Higgins

Re: Thirteenth Expanded Dakota Participating Area - San Juan 27-5 Unit, Rio Arriba County, New Mexico

Gentlemen:

This is to advise that the New Mexico Oil Conservation Commission has this date approved the Thirteenth Expanded Participating Area, Daketa Formation, for the San Juan 27-5 Unit, Rio Arriba County, New Mexico, subject to like approval by the United States Geological Survey and the Commissioner of Public Lands of the State of New Mexico.

Five approved copies of the application are being forwarded to the United States Geological Survey, Roswell, New Mexico.

Very truly yours,

A. L. PORTER, Jr. Secretary-Director

ALP/JEK/og

cc: United States Geological Survey - Roswell Commissioner of Public Lands - Santa Fe

has Matural Gas Company

Re: San Juan 27-5 Rio Arriba County, New Mexico Thirteenth Expanded Participating Area, Dakota Formation

ATTENTION: Mr. Charles Higgins

Gentlemen:

The Commissioner of Public Lands has this date approved the Thirteenth Expanded Participating Area, Dakota Formation, for the captioned unit, subject to like approval by the United States Geological Survey and the Oil Conservation Commission.

We are retaining two copies and handing (6) copies to the Oil Conservation Commission for their approval and requesting that they forward five (5) copies to the United States Geological Survey at Roswell for their consideration.

Very truly yours,

ALEX J. ARMIJO COMMISSIONER OF PUBLIC LANDS

Ted Bilberry, Director Oil and Gas Department

AJA/TE/ML/s cc: USGS-Roswell, New Mexico OCC- Santa Fe, New Mexico El Paso Natural Gas Company

El Paso, Texas 79999

April 22, 1969

Commissioner of Public Lands State of New Mexico P. O. Box 1148 Santa Fe, New Mexico 87501

> SEN JUAN 27-5 Unit #14-08-001-950 Rio Arriba County, New Mexico APPLICATION FOR APPROVAL OF THE TRIFFERMIN EXPANDED PARTICIPATING AREA, Dakota Formation, Effective December 1, 1968

Gentlemen:

We are enclosing for your approval eight (8) copies of an Application for Approval of the Thirteenth Expanded Participating Area of the Dakota Formation for the referenced Unit.

If this Application meets with your approval, please execute all copies and forward them to the Oil Conservation Commission for their approval and execution. After this Application has been signed by the Commissioner of Public Lands and the Oil Conservation Commission, the Commissioner of Public Lands should retain two (2) copies for his file and the Oil Conservation Commission should retain one (1) copy for its file, and five (5) copies should be forwarded to the United States Geological Survey in Roswell, New Mexico, for their approval and further handling. After this Application has been approved and signed by the United States Geological Survey, two (2) copies should be returned to El Paso.

Yours very truly,

Charles Higgins Supervising Landman Land Department

CH:JS:sf Enclosure

cc: Mr. John A. Anderson Regional Oil and Gas Supervisor United States Geological Survey Drawer 1857 Roswell, New Mexico 88201 Oil Conservation Commission State of New Mexico P. O. Box 2088 Santa Fe, New Mexico 87501

El Paso Natural Gas Company RECEIVED El Paso, Texas 79999 APR 23 11 11 11 11 159 April 21, 1969 SANTA FE, N. M.

Mr. John A. Anderson Regional Oil & Gas Supervisor United States Geological Survey Drawer 1857 Roswell, New Mexico 88201

Commissioner of Public Lands State of New Mexico P. O. Box 1148 Santa Fe, New Mexico 87501

Oil Conservation Commission State of New Mexico P. O. Box 2088 Santa Fe, New Mexico 87501

169 APR 23 FH I WE

Re: San Juan 27-5 Unit #14-08-001-950
Rio Arriba County, New Mexico
APPLICATION FOR APPROVAL OF THE
THIRTEENTH EXPANDED PARTICIPATING
AREA, Dakota Formation, Effective
December 1, 1968

Gentlemen:

Pursuant to the provisions of Section 11(b) of the San Juan 27-5 Unit Agreement, #14-08-001-950, approved August 31, 1953, El Paso Natural Gas Company, as Unit Operator, hereby respectfully requests approval of the Thirteenth Expanded Participating Area for the Dakota Formation, to wit:

THIRTEENTH EXPANDED PARTICIPATING AREA - Effective December 1, 1968

Description of Lands		Acres
Township 27 North, Range 5 West, 1 Section 24: S/2	N.M.P.M.	320.00
	TOTAL	320,00

The proposed Thirteenth Expanded Participating Area of the Dakota Formation is predicated upon the determination by El Paso Natural Gas Company, as Unit Operator, that the San Juan 27-4 Unit #50 Well is capable of producing unitized substances in paying quantities from the Dakota Formation. This well is as follows:

The San Juan 27-4 Unit #50 Well is located 1,500' from the South line and 1,575' from the West line of Section 19, Township 27 North, Range 4 West, N.M.P.M. Said well was spudded on October 17, 1968, and completed on November 9, 1968, at a total depth of 7,910'. The Dakota Formation in the intervals between 7,688' - 7,694', 7,704' - 7,716', 7,816' - 7,826', 7,862' - 7,868', 7,890' - 7,900' was treated with a sand-water fracturing process on November 7, 1968. The Dakota Formation was shut-in on December 11, 1968, and after being shut-in for six (6) days, the Dakota Formation was tested on December 17, 1968, and following a three (3) hour blow-down period gauged 4,976 MCFGPD through a 3/4" choke and 5,804 MCFGPD by the calculated absolute open-flow method, with an SIPC of 2,457 psia and an SIPT of 2,439 psia.

In support of this application, the following listed Exhibits are made a part hereof:

EXHIBIT "A"

Ownership map reflecting the boundaries of the unit and the Thirteenth Expanded Participating Area of the Dakota Formation within the San Juan 27-5 Unit.

EXHIBIT "B"

Geological Report on the Thirteenth Expanded Participating Area of the Dakota Formation within the San Juan 27-5 Unit.

EXHIBIT "C"

Plate No. 1: San Juan 27-5 Dakota Structure Map. Plate No. 2: San Juan 27-5 Dakota Isopach Map.

EXHIBIT "D"

Table 1: Dakota production and deliverability.

Attached hereto is Schedule XIV that shows the proposed Thirteenth Expanded Participating Area for the Dakota Formation in the San Juan 27-5 Unit Area. This Schedule describes the Expanded Participating Area, shows the percentage of unitized substances allocated to each unitized tract, and the percentage of ownership in each tract.

If this Thirteenth Expanded Participating Area of the Dakota Formation meets with your approval, please indicate such approval in the space provided below and return an approved copy hereof for our files.

Copies of this letter are being sent to the working interest owners shown on the attached sheet.

Yours very truly,

Charles Higgins

Supervising Landman

Land Department

CH:JS:sf Enclosures

San Juan 27-5 Unit, 4.3

DATE:
,
DATE: 4-23-69
DATE: 4-25-69
<u></u>

The foregoing approvals are for the Thirteenth Expanded Participating Area of the Dakota Formation, San Juan 27-5 Unit #14-08-001-950, Rio Arriba County, New Mexico.

PR 23 II 11 SM

SAN JUAN 27-5 UNIT Working Interest Owners - Page 1

Mr. John L. Abercrombie Texas National Bank of Commerce c/o Trust Dept., #1450 P. O. Box 2558 Houston, Texas 77001

Mr. J. R. Abercrombie P. O. Box 224 Bellaire, Texas 77401

Mr. W. E. Alsup, M. D. Box 926
Taos, New Mexico 87571

Mrs. Lela L. Barkley 5322 Institute Lane Houston, Texas 77005

Mrs. Evelyn Ellen Wallace & Mr. James A; Brown, Trustees under the Last Will & Testament of A. W. Brown Park Drive South
Rye, New York 10580

Mrs. Evelyn G. Brown Park Drive South Rye, New York 10580

Mr. James A. Brown Park Drive South Rye, New York 10580

Colorado Oil & Gas Corporation P. O. Box 1819 Colorado Springs, Colorado 80901

Mr. Sam Dazzo & Frances Joy Dazzo 615 Simms Building Albuquerque, New Mexico 87101

General American Oil Company of Texas Attention: Mr. James W. Goss, Jr. Meadows Building Dallas, Texas 75206

Central National Bank & Trust Co. of Des Moines, Trustee under the Will of Gerald F. Harrington, Deceased 5th and Locust Streets Des Moines, Iowa 50309 Mr. Thomas H. Harrington P. O. Box 4026, Station "A" Albuquerque, New Mexico 87106

Mr. Ralph H. McCullough 2001 Gulf Building Houston, Texas 77002

Mrs. Catherine B. McElvain Individually and as Executrix of the Estate of T. H. McElvain, Deceased Box 2148 Santa Fe, New Mexico 87501

Mr. Forrest B. Miller 1224 Lois Street P. O. Box 1445 Kerrville, Texas 78028

N. B. S. Corporation c/o Mr. Robert E. Fox, Attorney at Law P. O. Box 1769 Santa Fe, New Mexico 87501

Northwest Production Corporation P. O. Box 1796 El Paso, Texas 79949

Pan American Petroleum Corporation (3)
Attention: Mr. T. M. Curtis
Security Life Building
Denver, Colorado 80202

Mr. H. O. Pool
P. O. Box 1585
Scottsdale, Arizona 85251

Mr. Joe Quinn 908 Longwood Loop Mesa, Arizona 85201

Lt. Col. Langdon Dewey Harrison Trustee for Omega E. Quinn Consolidated Mail Room Box 4075 Holloman AFB, New Mexico 87723

Rincon Oil & Gas Corporation 1126 Mercantile Securities Building Dallas, Texas 75201

SAN JUAN 27-5 UNIT Working Interest Owners - Page 2

Mr. M. A. Romero P. O. Box 11585, Station "E" Albuquerque, New Mexico 87112

Southern Petroleum Exploration, Inc. Attention: Mr. John C. Wright P. O. Box 192 Sistersville, West Virginia 26175

Mr. Robert P. Tinnin
P. O. Box 1854
Albuquerque, New Mexico 87108

Mrs. Ophelia C. Montoya 4306 Sunningdale N. E. Albuquerque, New Mexico 87110

Mr, Orlando Candelaria 229 Lily Avenue S. E. Albuquerque, New Mexico 87102

Mrs. Mercedes Candelaria Skidmore 564 Central Avenue, Apt. 312 Alameda, California 94501

Mr. Pablo Leopoldo Candelaria Blanco, New Mexico 87412

Mrs. Curzelia C. Montoya Blanco, New Mexico 87412

Mr. J. Fidel Candelaria Aztec, New Mexico 87410

Mr. Donald R. Candelaria Aztec, New Mexico 87410

Mrs. Eulogia C. Candelaria 517 East Zia Aztec, New Mexico 87410

Mrs. Eulogia C. Candelaria, Guardian of Paul M. Candelaria, a minor 517 East Zia Aztec, New Mexico 87410

Mrs. Eulogia C. Candelaria, Guardian of Nickie G. Candelaria, a minor 517 East Zia Aztec, New Mexico 87410



El Paso Natural Gas Company

El Paso, Texas 19999 \(\frac{3}{2}\)

March 24, 1969

Mr. John A. Anderson Regional Oil & Gas Supervisor United States Geological Survey Drawer 1857 Roswell, New Mexico

Commissioner of Public Lands State of New Mexico Post Office Box 1148 Santa Fe, New Mexico 87501

Oil Conservation Commission State of New Mexico Post Office Box 2088 Santa Fe, New Mexico 87501

San Juan 27-5 Unit #14-08-001-950

Rio Arriba County, New Mexico

1969 DRILLING PROGRAM

Gentlemen:

The 1969 Drilling Program dated February 20, 1969 for the referenced Unit was approved by the Regulatory Bodies on the dates indicated below:

United States Geological Survey Commissioner of Public Lands

March 18, 1969

February 25, 1969

Oil Conservation Commission

March 3, 1969

Copies of this letter are being sent to the working interest owners of the above-described Unit.

Yours very truly,

Charles Higgins

Supervising Landman Land Department

CH:JS:nja SJ 27-5, 3.0



DEPARTMENT OF THE INTERIOR

GEOLOGICAL SURVEY

Brawer 1857 Enswell, New Mexico #82012

540

March 18, 1969

El Peso Esteral Cas Company

P. O. Box 1492

El Paso, Texas 79999

Attention: Mr. T. W. Bittick

Gentlemen:

Your 1969 plan of development for the San Juan 27-5 unit area. Rio Arriba County, New Mexico, proposing the drilling of nine Dekota wells has been approved on this date subject to like approval by the appropriate State officials.

Two approved copies of the plan are enclosed.

Sincerely yours,

COMO STALL ACTIVA A CONTRACTOR

JOHN A. AMBERSON Regional Oil and Gas Supervisor

cc:

Washington (w/cy. of plan)
Durango (w/cy. of plan)
NMOCG, Santa Fe (ltr. only)
Com. of Pub. Lands, Santa Fe (ltr. only)

P. O. BOX 2

SANTA FE, NEW ME

March 3, 15

El Paso Natural Gas Company

P. O. Box 1492

سه به ه مستوید،

El Paso, Texas 79999

Attention: Mr. T. W. Bittick

Re: 1969 Drilling Program
San Juan 27-5 Unit,
Rio Arriba County,
New Mexico

Gentlemen

This is to advise that the New Mexico Oil Conservation Commission has this date approved the refiling program providing for the drilling of nine Dakota wells and the calendar year 1969 for the San Juan 27-5 this, tio Arriba County, New Mexico, subject to like approved by the United States Geological Survey and the Commissioner of Public Lands of the State of New Mexico.

One approved copy of the program is returned herewith.

Very truly yours,

A. L. PORTER, Jr. Secretary-Director

ALP/JEK/og

cc: United States Geological Survey - Reswell Commissioner of Public Lands - Santa Fe

2 and 3 and

February 25, 1969

El Paso Natural Gas Company

P. O. Box 1492

El Paso, Texas 79999

No: San Juan 27-5 Unit Rio Arriba County, New Mexico 1969 Drilling Program

ATTENTION: Mr. T. W. Bittick

Gentlemen:

The Commissioner of Public Lands has this date approved your 1969 Drilling Program for the San Juan 27-5 Unit, Rio Arribe County, New Mexico, this program proposes the drilling of nine dakota wells. Our approval is subject to like approval by the United States Geological Survey and the Oil Conservation Commission.

One approved copy of the plan is enclosed.

Very truly yours,

ALRY J. ARKIJO COMMISSIONER OF PUBLIC LANDS

BY: Ted Bilberry, Director Oil and Gas Department

AJA/TR/ML/s encl. 1. cc: USGS-Roswell, New Mexico occ - Santa Fe, New Mexico



El Paso Natural Gas Company El Paso, Texas 79999 February 20, 1969

Mr. John A. Anderson Regional Oil & Gas Supervisor United States Geological Survey Post Office Drawer 1857 Roswell, New Mexico 88201

Commissioner of Public Lands State of New Mexico Post Office Box 1148 Santa Fe, New Mexico 87501

Oil Conservation Commission State of New Mexico Post Office Box 2088 Santa Fe. New Mexico 87501

> Re: San Juan 27-5 Unit #14-08-001-950 Rio Arriba County, New Mexico 1969 DRILLING PROGRAM

Gentlemen:

By letter dated January 12, 1968, El Paso Natural Gas Company, as Unit Operator of the San Juan 27-5 Unit, filed a Drilling Program covering said Unit for the calendar year 1968. This Program provided for the drilling of two Dakota wells by the Unit Operator during the year. These wells were drilled with one being completed within the existing limits of the Dakota Participating Area and the other completed on acreage outside the limits of the Dakota Participating Area. The completion of Well #110 did not cause an expansion to the Dakota Participating Area; however, the completion of Well #109 necessitated the Twelfth Expansion to the Dakota Participating Area. The Twelfth Expansion of the Dakota Participating Area was filed for approval with the appropriate regulatory bodies on October 8, 1968, and has since received their necessary approval.

With the completion of the above described wells, the total number of wells in the San Juan 27-5 Unit is as follows:

Pictured Cliffs	13
Mesaverde	23
Dual, Pictured Cliffs-Mesaverde	39
Dual, Mesaverde-Dakota	3
Dakota	23
Noncommercial, Mesaverde	1
Noncommercial, Dakota	1
	103

Pursuant to Section 10 of the San Juan 27-5 Unit Agreement, El Paso Natural Gas Company, as Unit Operator, is submitting this Drilling Program providing for the drilling of the following described wells during the calendar year of 1969.

Location	Formation
San Juan 27-5 Unit #40 Well SW/4 Sec. 16, T-27-N, R-5-W	Dakota
San Juan 27-5 Unit #83 Well NE/4 Sec. 9, T-27-N, R-5-W	Dakota
San Juan 27-5 Unit #111 Well SW/4 Sec. 2, T-27-N, R-5-W	Dakota
San Juan 27-5 Unit #112 Well SW/4 Sec. 8, T-27-N, R-5-W	Dakota
San Juan 27-5 Unit #113 Well NE/4 Sec. 10, T-27-N, R-5-W	Dakota
San Juan 27-5 Unit #114 Well NE/4 Sec. 17, T-27-N, R-5-W	Dakota
San Juan 27-5 Unit #115 Well NE/4 Sec. 23, T-27-N, R-5-W	Dakota
San Juan 27-5 Unit #116 Well NE/4 Sec. 24, T-27-N, R-5-W	Dakota
San Juan 27-5 Unit #117 Well NE/4 Sec. 22, T-27-N, R-5-W	Dakota

El Paso Natural Gas Company intends to drill these wells to the base of the Dakota Formation using rotary tools. Surface casing will be set to the depth of approximately 200' and an intermediate string will be run through the Pictured Cliffs Formation to a depth of approximately 3,700', and then a production casing string will be run to the base of the Dakota Formation. The casing in the Dakota Formation will then be perforated and the Dakota Formation subjected to a hydraulic fracturing process. Mud will be used in setting the intermediate string of casing when said casing is run and the hole below the intermediate string of casing will be drilled with gas. Due care will be taken to protect all horizons.

In addition to the above wells, El Paso Natural Gas Company, as Unit Operator, plans to drill any offset wells required to prevent drainage of unitized substances and any other wells later deemed necessary or desirable by the Unit Operator and the working interest owners.

All of the working interest owners have been contacted and this Drilling Program reflects, insofar as possible, their desires for additional drilling.

If this Drilling Program is acceptable, please signify your approval as required under Section 10 of the Unit Agreement in the space provided on the attached sheet, and return an approved copy to El Paso Natural Gas Company.

Copies of this Drilling Program are being sent to the working interest owners shown on the attached sheet.

Yours very truly,

T. W. Bittick

Manager

Land Department

TWB:JS:sf

San Juan 27-5 Unit 3.0

APPROVED:		DATE:
	Oil & Gas Supervisor, United States Geological Survey Subject to like approval by the appropriate State Officials.	
APPROVED:		DATE:
	Commissioner of Public Lands Subject to like approval by the United States Geological Survey and the Oil Conservation Commission	
APPROVED:	Oil Conservation Commission Subject to like approval by the United States Geological Survey and the Commissioner of Public Lands	DATE: Merch 3, 1969

The foregoing approvals are for the proposed 1969 Drilling Program for the San Juan 27-5 Unit, #14-08-001-950, Rio Arriba County, New Mexico.

SAN JUAN 27-5 UNIT Working Interest Owners

Mr. John L. Abercrombie

Mr. J. R. Abercrombie

Dr. W. E. Alsup

Mrs. Lela L. Barkley

Mrs, Evelyn G. Brown

Mr. James A. Brown

Mr. Donald R. Candelaria

Mrs. Eulogia C. Candelaria

Mrs. Eulogia C. Candelaria, Guardian of Nickie G. Candelaria, a minor

Mrs. Eulogia C. Candelaria, Guardian of Paul M. Candelaria, a minor

Mr. J. Fidel Candelaria

Mr. Orlando Candelaria

Mr. Pablo Leopoldo Candelaria

Central National Bank & Trust Co. of Des Moines, Trustee under the Will of Gerald F. Harrington, Deceased

Colorado Oil & Gas Corporation

Mr. Sam Dazzo & Frances Joy Dazzo

General American Oil Company of Texas

Mr. Thomas H. Harrington

Lt. Col. Langdon Dewey Harrison

Mr. Ralph H. McCullough

Mrs. Catherine B. McElvain, Individually & as Executrix of the Estate of T. H. McElvain, Deceased

Mr. Forrest B. Miller

Mrs. Curzelia C. Montoya

Mrs. Ophelia C. Montoya

N. B. S. Corporation

Northwest Production Corporation

Pan American Petroleum Corporation (3)

Mr. H. O. Pool

Mr. Joe Quinn

Rincon Oil & Gas Corporation

Mr. M. A. Romero

Mrs. Mercedes Candelaria Skidmore

Southern Petroleum Exploration, Inc.

Mr. Robert P. Tinnin

Mrs. Evelyn Ellen Wallace & Mr. James A. Brown, Trustees under the Last Will & Testament of A. W. Brown

El Paso, Texas 79999

November 451968

Mr. John A. Anderson Regional Oil and Gas Supervisor United States Geological Survey Drawer 1857 Roswell, New Mexico 88201

Commissioner of Public Lands State of New Mexico P. O. Box 1148 Santa Fe, New Mexico 87501

Oil Conservation Commission State of New Mexico P. O. Box 2088 Santa Fe, New Mexico 87501

> Re: San Juan 27-5 Unit #14-08-001-950 Rio Arriba County, New Mexico Approval of the Twelfth Expanded Participating Area, Dakota Formation, Effective July 1, 1968.

114

Gentlemen:

The Twelfth Expanded Participating Area, Dakota Formation, San Juan 27-5 Unit, was approved by the regulatory bodies on the dates set out below:

1. United States Geological Survey: October 29, 1968

2. Commissioner of Public Lands: October 10, 1968

3. Oil Conservation Commission: October 11, 1968

Copies of this letter are being sent to all the working interest owners of the San Juan 27-5 Unit.

Yours very truly,

Charles Higgins
Supervising Landman
Land Department

CH: JS: mb San Juan 27-5, 4.3, 5.0

cc: Mrs. Pepita O. Jeffus, Executive Director New Mexico Oil & Gas Accounting Commission P. O. Box 2308 Santa Fe, New Mexico 87501



UNITED STATES DEPARTMENT OF THE INTERIOR GEOLOGICAL SURVEY

Drawer 1857 Roowell, New Mexico 88201 540

October 25, 1968

MAIN OFFICE U.

'M OET 31 AH 8 32

El Paso Naturel Ges Gompany

P. O. Box 1492

El Paso, Texas 70009

Attention: Mr. Charles Miggins

Centiemen:

The twelfth revision of the Dakota participating area for the San Jush 27-5 unit agreement, Rio Arriba County, New Mexico, No. 14-06-001-950, was approved on October 29, 1968, by the Regional Oil and Gas Supervisor, Geological Survey, effective as of July 1, 1968.

Dy such revision, the Dakota participating area is enlarged from 11,441.71 screek to 11,300.87 acres, based upon the completion of unit well 100 in the MWANEL sec. 3, T. 27 N., R. 5 V., N.M.P.M., as a paying well pursuant to the applicable terms of the unit agreement. This well was completed on July 3, 1968, for a calculated absolute open flow of 0.500 MCFGPD from the Dakota formation 7,660 - 7,860 feet.

Copies of the approved application are being distributed to the Federal offices involved and one copy is returned herewith. You are requested to furnish the State of New Mexico and all interested parties with appropriate evidence of this approval.

Sincerely yours,

(ORIG. SGD.) JOHN A. ANDERSON

JOHN A. ANDERSON Regional Oil and Gas Supervisor

cc:

Washington (w/cy appln.)
Farmington (w/cy appln.)
NMOCC, Santa Fe (ltr. only)
Com. Pub. Lands, Santa Fe (ltr. only)

OIL CONSERVATION COMMISSION
P. O. BOX 2088
SANTA FE, NEW MEXICO 87501

540

October 11, 1968

El Paso Natural Gas Company P. O. Box 1492 El Paso, Texas 79999

Attention: Mr. Charles Higgins

Re: Twelfth Expanded
Participating Area,
Dakota Formation
San Juan 27-5 Unit,
Rio Arriba County,
New Mexico

Gentlemen:

This is to advise that the New Mexico Oil Conservation Commission has this date approved the Twelfth Expanded Participating Area, Dakota Formation, for the San Juan 27-5 Unit, Rio Arriba County, New Mexico, subject to like approval by the United States Geological Survey and the Commissioner of Public Lands of the State of New Mexico.

Five approved copies of the application for approval of the expansion are being forwarded to the United States Geological Survey, Roswell, New Mexico.

Very truly yours,

A. L. PORTER, Jr. Secretary-Director

ALP/JEK/og

cc: Commissioner of Public Lands - Santa Fe United States Geological Survey - Roswell

El Paso, Texas 79999

October 8, 1968

Santa FE, N. H.

Mr. John A. Anderson Regional Oil & Gas Supervisor United States Geological Survey Drawer 1857 Roswell, New Mexico 88201

Commissioner of Public Lands State of New Mexico P. O. Box 1148 Santa Fe, New Mexico 87501

Oil Conservation Commission State of New Mexico P. O. Box 2088 Santa Fe, New Mexico 87501

> Re: San Juan 27-5 Unit #14-08-001-950 Rio Arriba County, New Mexico APPLICATION FOR APPROVAL OF THE TWELFTH EXPANDED PARTICIPATING AREA, Dakota Formation, Effective July 1, 1968

Gentlemen:

Pursuant to the provisions of Section 11(b) of the San Juan 27-5 Unit Agreement, #14-08-001-950, approved August 31, 1953, El Paso Natural Gas Company, as Unit Operator, hereby respectfully requests approval of the Twelfth Expanded Participating Area for the Dakota Formation, to wit:

TWELFTH EXPANDED PARTICIPATING AREA - Effective July 1, 1968

Description of Lands	$\frac{Acres}{}$
Township 27 North, Range 5 West, N.M.P.M. Section 3: E/2, NE/4 SW/4	359.16
TOTAL	359,16

The proposed Twelfth Expanded Participating Area of the Dakota Formation is predicated upon the determination by El Paso Natural Gas Company, as Unit Operator, that the San Juan 27-5 Unit #109 Well is capable of producing unitized substances in paying quantities from the Dakota Formation. This well is as follows:

October 8, 1968

The San Juan 27-5 Unit #109 Well is located 1190' from the North line and 1850' from the East line of Section 3, Township 27 North, Range 5 West, N.M.P.M. Said well was spudded on May 29, 1968, and completed on June 13, 1968, at a total depth of 7890'. The Dakota Formation in the intervals between 7660'-7672', 7720'-7726', 7762'-7774', 7820'-7832', 7848'-7860', was treated with a sand-water fracturing process on June 13, 1968. The Dakota Formation was shut-in on June 14, 1968, and after being shut-in for nineteen (19) days, the Dakota Formation was tested on July 3, 1968, and following a three (3) hour blow-down period gauged 3138 MCFGPD through a 3/4" choke and 3509 MCFGPD by the calculated absolute open-flow method, with an SIPC of 2691 psia and an SIPT of 2731 psia.

In support of this application, the following listed Exhibits are made a part hereof:

EXHIBIT "A"

Ownership map reflecting the boundaries of the unit and the Twelfth Expanded Participating Area of the Dakota Formation within the San Juan 27-5 Unit.

EXHIBIT "B"

Geological Report on the Twelfth Expanded Participating Area of the Dakota Formation within the San Juan 27-5 Unit.

EXHIBIT "C"

Plate No. 1: San Juan 27-5 Dakota Structure Map. Plate No. 2: San Juan 27-5 Dakota Isopach Map.

EXHIBIT "D"

Table 1: Dakota production and deliverability.

Attached hereto is Schedule XIII that shows the proposed Twelfth Expanded Participating Area for the Dakota Formation in the San Juan 27-5 Unit Area. This schedule describes the Expanded Participating Area, shows the percentage of unitized substances allocated to each unitized tract, and the percentage of ownership in each tract.

If this Twelfth Expanded Participating Area of the Dakota Formation meets with your approval, please indicate such approval in the space provided below and return an approved copy hereof for our files.

Mr. John A. Anderson Commissioner of Public Lands Oil Conservation Commission

-3-

October 8, 1968

Copies of this letter are being sent to the working interest owners shown on the attached sheet.

Very truly yours,

Charles Higgins
Supervising Landman
Land Department

CH: JS: vjh
Enclosures

San Juan 27-5 Unit, 4.3

APPROVED		DATE:
	Director, United States Geological Survey Subject to like approval by the appropriate State Officials.	
APPROVED		DATE: Cletaker 10, 1968
	Commissioner of Public Lands Subject to like approval by the United States Geological Survey and the Oil Conservation Commission.	
	1 1 1	

DATE: October 11, 1968

Oil Conservation Commission

Subject to like approval by the United States Geological Survey and the Commissioner of Public Lands

The foregoing approvals are for the Twelfth Expanded Participating Area of the Dakota Formation, San Juan 27-5 Unit #14-08-001-950, Rio Arriba County, New Mexico.

SAN JUAN 27-5 UNIT Working Interest Owners - Page 1

Mr. John L. Abercrombie Texas National Bank of Commerce c/o Trust Dept., #1450 P. O. Box 2558 Houston, Texas 77001

Mr. J. R. Abercrombie P. O. Box 224 Bellaire, Texas 77401

Mr. W. E. Alsup, M.D. Box 926 Taos, New Mexico 87571

Mrs. Lela L. Barkley 5322 Institute Lane Houston, Texas 77005

Mrs. Evelyn Ellen Wallace & Mr. James A. Brown, Trustees under the Last Will & Testament of A. W. Brown Park Drive South
Rye, New York 10580

Mrs. Evelyn G. Brown Park Drive South Rye, New York 10580

Mr. James A. Brown Park Drive South Rye, New York 10580

Colorado Oil & Gas Corporation P. O. Box 1819 Colorado Springs, Colorado 80901

Mr. Sam Dazzo & Frances Dazzo 615 Simms Building Albuquerque, New Mexico 87101

General American Oil Company of Texas Attention: Mr. James W. Goss, Jr. Meadows Building Dallas, Texas 75206

Central National Bank & Trust Co. of Des Moines, Trustee under the Will of Gerald F. Harrington, Deceased 5th and Locust Streets Des Moines, Iowa 50309 Mr. Thomas H. Harrington
P. O. Box 4026, Station "A"
Albuquerque, New Mexico 87106

Mr. Ralph H. McCullough 2001 Gulf Building Houston, Texas 77002

Mrs. Catherine B. McElvain Individually and as Executrix of the Estate of T. H. McElvain, Deceased Box 2148 Santa Fe, New Mexico 87501

Mr. Forrest B. Miller 1224 Lois Street P. O. Box 1445 Kerrville, Texas 78028

N. B. S. Corporation c/o Mr. Robert E. Fox, Attorney at Law P. O. Box 1769 Santa Fe, New Mexico 87501

Northwest Production Corporation P. O. Box 1796 El Paso, Texas 79949

Pan American Petroleum Corporation (3) Attention: Mr. T. M. Curtis Security Life Building Denver, Colorado 80202

Mr. H. O. Pool P. O. Box 1585 Scottsdale, Arizona 85251

Mr. Joe Quinn 908 Longwood Loop Mesa, Arizona 85201

Lt. Col. Langdon Dewey Harrison Trustee for Omega E. Quinn Consolidated Mail Room Box 4075 Holloman AFB, New Mexico 87723 San Juan 27-5 Unit Working Interest Owners - Page 2

Rincon Oil & Gas Corporation 1126 Mercantile Securities Building Dallas, Texas 75201

Mr. M. A. Romero P. O. Box 11585, Station "E" Albuquerque, New Mexico 87112

Southern Petroleum Exploration, Inc. Attention: Mr. John C. Wright P. O. Box 192
Sistersville, West Virginia 26175

Mr. Robert P. Tinnin
P. O. Box 1854
Albuquerque, New Mexico 87108

Mrs. Ophelia C. Montoya 4306 Sunningdale N. E. Albuquerque, New Mexico 87110

Mr. Orlando Candelaria 229 Lily Avenue S. E. Albuquerque, New Mexico 87102

Mrs. Mercedes Candelaria Skidmore 564 Central Avenue, Apt. 312 Alameda, California 94501

Mr. Pablo Leopoldo Candelaria Blanco, New Mexico 87412

Mrs. Curzelia C. Montoya Blanco, New Mexico 87412

Mr. J. Fidel Candelaria Aztec, New Mexico 87410

Mr. Donald R. Candelaria Aztec, New Mexico 87410

Mrs. Eulogia C. Candelaria 517 East Zia Aztec, New Mexico 87410 Mrs. Eulogia C. Candelaria, Guardian of Paul M. Candelaria, a minor 517 East Zia Aztec, New Mexico 87410

Mrs. Eulogia C. Candelaria, Guardian of Nickie G. Candelaria, a minor 517 East Zia Aztec, New Mexico 87410

OCT 9 9 07 RE THE SANTAFE, N. W. L.

El Paso, Texas 79999

October 8, 1968

540 min 15 %

Commissioner of Public Lands State of New Mexico P. O. Box 1148 Santa Fe, New Mexico 87501

Re: San Juan 27-5 Unit #14-08-001-950
Rio Arriba County, New Mexico
APPLICATION FOR APPROVAL OF THE
TWELFTH EXPANDED PARTICIPATING AREA,
Dakota Formation, Effective July 1, 1968

Gentlemen:

We are enclosing for your approval eight (8) copies of an Application for Approval of the Twelfth Expanded Participating Area of the Dakota Formation for the referenced unit.

If this Application meets with your approval, please execute all copies and forward them to the Oil Conservation Commission for their approval and execution. After this Application has been signed by the Commissioner of Public Lands and the Oil Conservation Commission, the Commissioner of Public Lands should retain two (2) copies for his file and the Oil Conservation Commission should retain one (1) copy for its file, and five (5) copies should be forwarded to the United States Geological Survey in Roswell, New Mexico, for their approval and further handling. After this Application has been approved and signed by the United States Geological Survey, two (2) copies should be returned to El Paso.

Yours very truly,

Charles Higgins Supervising Landman

Land Department

CH: JS: vjh

cc: Mr. John A. Anderson
Regional Oil and Gas Supervisor
United States Geological Survey
Drawer 1857
Roswell, New Mexico 88201

Colf Conservation Commission State of New Mexico P. O. Box 2088 Santa Fe, New Mexico 87501

El Paso, Texas 79999

August 29, 1968

540

Mr. John A. Anderson Regional Oil and Gas Supervisor United States Geological Survey Drawer 1857 Roswell, New Mexico 88201

Commissioner of Public Lands State of New Mexico P. O. Box 1148 Santa Fe, New Mexico 87501

Oil Conservation Commission State of New Mexico P. O. Box 2088 Santa Fe, New Mexico 87501

> e: San Juan 27-5 Unit #14-08-001-950 NOTICE OF COMPLETION OF ADDITIONAL WELL, Dakota Formation

Gentlemen:

Pursuant to Section 11(b) of the San Juan 27-5 Unit Agreement, #14-08-001-950, approved August 31, 1953, El Paso Natural Gas Company, as Unit Operator, determined on the date set out below that one additional well capable of producing unitized substances in commercial quantities from the Dakota Formation has been completed upon acreage committed to the unit. This well is as follows:

The San Juan 27-5 Unit #110 Well, located 655' from the North line and 2105' from the East line of Section 2, Township 27 North, Range 5 West, Rio Arriba County, New Mexico, was spudded on June 4, 1968, and completed on June 28, 1968, in the Dakota Formation at a total depth of 8004'. The Dakota Formation in the intervals between 7784'-7796', 7844'-7850', 7884'-7896', 7938'-7950', 7960'-7984', was treated with a sand-water fracturing process. The well was shut-in on June 29, 1968, and after being shut-in for forty-six (46) days, the well was tested on August 14, 1968, and following a three (3) hour blow-down period the Dakota Formation gauged 3763 MCFGPD through a 3/4" choke, and 4386 MCFGPD by the calculated absolute open-flow method, with an SIPC of 2685 psia and an SIPT of 2672 psia. The committed spacing unit upon which this well is located is described as the N/2 of Section 2, Township 27 North, Range 5 West, containing 319.44 acres.

This spacing unit was included in the San Juan 27-5 Unit Tenth Expanded Participating Area of the Dakota Formation, effective June 1, 1967, and the completion of this well does not warrant any further expansion of the Dakota Participating Area.

Copies of this letter are being sent to the working interest owners as shown on the attached sheet.

Very truly yours,

Charles Higgins

Supervising Landman

Land Department

CH: JS: vjh

Attachment

San Juan 27-5 Unit 4.3.1

cc: Mrs. Pepita O. Jeffus
 Executive Director
 New Mexico Oil & Gas Accounting Commission
 P. O. Box 2308
 Santa Fe, New Mexico 87501

SAN JUAN 27-5 UNIT Working Interest Owners - Page 1

Mr. John L. Abercrombie Texas National Bank of Commerce c/o Trust Dept., #1450 P. O. Box 2558 Houston, Texas 77001

Mr. J. R. Abercrombie P. O. Box 224 Bellaire, Texas 77401

Mr. W. E. Alsup, M.D. Box 926 Taos, New Mexico 87571

Mrs. Lela L. Barkley 5322 Institute Lane Houston, Texas 77005

Mrs. Evelyn Ellen Wallace & Mr. James A. Brown, Trustees under the Last Will & Testament of A. W. Brown Park Drive South
Rye, New York 10580

Mrs. Evelyn G. Brown Park Drive South Rye, New York 10580

Mr. James A. Brown Park Drive South Rve, New York 10580

Colorado Oil & Gas Corporation P. O. Box 1819 Colorado Springs, Colorado 80901

Mr. Sam Dazzo & Frances Joy Dazzo 615 Simms Building Albuquerque, New Mexico 87101

General American Oil Company of Texas Attention: Mr. James W. Goss, Jr. Meadows Building Dallas, Texas 75206

Central National Bank & Trust Co. of Des Moines, Trustee under the Will of Gerald F. Harrington, Deceased 5th and Locust Streets Des Moines, Iowa 50309 Mr. Thomas H. Harrington
P. O. Box 4026, Station "A"
Albuquerque, New Mexico 87106

Mr. Ralph H. McCullough 2001 Gulf Building Houston, Texas 77002

Mrs. Catherine B. McElvain Individually and as Executrix of the Estate of T. H. McElvain, Deceased Box 2148 Santa Fe, New Mexico 87501

Mr. Forrest B. Miller 1224 Lois Street P. O. Box 1445 Kerrville, Texas 78028

N. B. S. Corporation c/o Mr. Robert E. Fox, Attorney at Law P. O. Box 1769 Santa Fe, New Mexico 87501

Northwest Production Corporation P. O. Box 1796 El Paso, Texas 79949

Pan American Petroleum Corporation (3) Attention: Mr. T. M. Curtis Security Life Building Denver, Colorado 80202

Mr. H. O. Pool P. O. Box 1585 Scottsdale, Arizona 85251

Mr. Joe Quinn 908 Longwood Loop Mesa, Arizona 85201 San Juan 27-5 Working Interest Owners - Page 2

Lt. Col. Langdon Dewey Harrison Trustee for Omega E. Quinn Consolidated Mail Room Box 4075 Holloman AFB, New Mexico 87723

Rincon Oil & Gas Corporation 1126 Mercantile Securities Building Dallas, Texas 75201

Mr. M. A. Romero
P. O. Box 11585, Station "E"
Albuquerque, New Mexico 87112

Southern Petroleum Exploration, Inc. Attention: Mr. John C. Wright P. O. Box 192 Sistersville, West Virginia 26175

Mr. Robert P. Tinnin
P. O. Box 1854
Albuquerque, New Mexico 87108

Mrs. Ophelia C. Montoya 4306 Sunningdale N. E. Albuquerque, New Mexico 87110

Mr. Orlando Candelaria 229 Lily Avenue S. E. Albuquerque, New Mexico 87102

Mrs. Mercedes Candelaria Skidmore 564 Central Avenue, Apt. 312 Alameda, California 94501

Mr. Pablo Leopoldo Candelaria Blanco, New Mexico 87412

Mrs. Curzelia C. Montoya Blanco, New Mexico 87412

Mr. J. Fidel Candelaria Aztec, New Mexico 87410

Mr. Donald R. Candelaria Aztec, New Mexico 87410

Mrs. Eulogia C. Candelaria 517 East Zia Aztec, New Mexico 87410 Mrs. Eulogia C. Candelaria, Guardian of Paul M. Candelaria, a minor 517 East Zia Aztec, New Mexico 87410

Mrs. Eulogia C. Candelaria, Guardian of Nickie G. Candelaria, a minor 517 East Zia Aztec, New Mexico 87410

El Paso, Fexas 79999

March 6, 1968

Mr. John A. Anderson Regional Oil and Gas Supervisor United States Geological Survey Drawer 1857 Roswell, New Mexico 88201

Commissioner of Public Lands State of New Mexico P. O. Box 1148

Oil Conservation Commission State of New Mexico P. O. Box 2088 Santa Fe, New Mexico 87501

Re: San Juan 27-5 Unit #14-08-001-950 Rio Arriba County, New Mexico Approval of the Tenth and Eleventh Expanded Participating Areas, Dakota Formation, Effective June 1, 1967, and August 1, 1967.

Gentlemen:

The Tenth and Eleventh Expanded Participating Areas, Dakota Formation, San Juan 27-5 Unit, were approved by the regulatory bodies on the dates set out below:

- United States Geological Survey February 27, 1968
- 2. Commissioner of Public Lands - December 5, 1967
- Oil Conservation Commission - December 7, 1967

Copies of this letter are being sent to all the working interest owners of the San Juan 27-5 Unit.

Yours very truly,

Charles Higgins Supervising Landman Land Department

CH:JS:jlv San Juan 27-5 - 4.3, 5.0

Mrs. Pepita O. Jeffus Executive Director New Mexico Oil & Gas Accounting Commission P. O. Box 2308 Santa Fe, New Mexico 87501

El Paso, Texas 79999 March 1, 1968



Mr. John A. Anderson Regional Oil and Gas Supervisor United States Geological Survey Drawer 1857 Roswell, New Mexico 88201

Oil Conservation Commission State of New Mexico Post Office Box 2088 Santa Fe, New Mexico 87501

Commissioner of Public Lands State of New Mexico P. O. Box 1148 Santa Fe, New Mexico

Re: 1968 DRILLING PROGRAM

San Juan 27-5 Unit #14-08-001-950 Rio Arriba County, New Mexico

Gentlemen:

The 1968 Drilling Program for the referenced Unit was approved by the regulatory bodies on the dates indicated:

United States Geological Survey Oil Conservation Commission Commissioner of Public Lands February 26, 1968 January 19, 1968 January 22, 1968

Copies of this letter are being sent to the working interest owners of the above described Unit.

Yours very truly,

Charles Higgins

Supervising Landman

Land Department

William Commence

CH: JS: vb

*68 MAR 4 AH 8 OS

San Juan 27-5 Unit - 3.0



UNITED STATES DEPARTMENT OF THE INTERIOR



GEOLOGICAL SURVEY
Prawer 1837
Roswell, New Maxico 88201

February 26, 1968

El Paso Natural Cas Company P. O. Box 1492 El Paso, Texas 79999

Attention: Mr. T. W. Bittick

Centlemen:

Your 1968 plan of development for the San Juan 27-5 unit area, Rio Arriba County, New Mexico, proposing the drilling of two Dakota wells, has been approved on this date subject to like approval by the appropriate State officials.

Two approved copies of the plan are enclosed.

Sincerely yours,

(ORIG. SGD.) CARL C. TRAYWICK

CARL C. TRAYWICK Acting Oil and Gas Supervisor

cc:
Washington (w/cy. of plan)
Farmington (w/cy. of plan)
NMOCC - Santa Fe (ltr. only)
Com. of Pub. Lands - Santa Fe (ltr. only)

MAIN OFFICE

*60 FEB 28 AM 8 37

State of New Mexico



Commissioner of Public Lands

GUYTON B. HAYS COMMISSIONER

P. O. BOX 1148 SANTA FE, NEW MEXICO

El Paso Natural Gas Company Post Office Box 1492 El Paso, Texas 79999

> Re: San Juan 27-5 Unit Rio Arriba County, Hew Mexico 1968 DRILLING PROGRAM

ATTENTION: Mr. T. W. Bittick

Gentlemen:

The Commissioner of Public Lands has this date approved your 1968 Drilling Program for the San Juan 27-5 Unit, Rio Arriba County, New Mexico, proposing the drilling of two (2) Dakota Wells.

This approval is subject to like approval by the United States Geological Survey and Oil Conservation Commission.

We are retaining two copies of the plan and returning one copy surplus to our need.

Very truly yours,

CONSISSIONER OF PUBLIC LANDS GUYTON B. HAYS

*60 JAN 23 AM 8 43 Eddie Lopez, Supervisor Unit Division

GBH/TB/EL/s encl. cc: USGS-Roswell, New Mexico OCC- Santa Pe, New Mexico

OIL CONSERVATION COMMISSION P. O. BOX 2088

540

SANTA FE, NEW MEXICO 87501

January 19, 1968

El Paso Natural Gas Company P. O. Box 1492 El Paso, Texas 79999

Attention: Mr. T. W. Bittick

1968 Drilling Program Re: San Juan 27-5 Unit, Rio Arriba County, New Mexico

Gentlemen:

This is to advise that the New Mexico Oil Conservation Commission has this date approved the Drilling Program for the calendar year 1968 providing for the drilling of two Dakota wells for the San Juan 27-5 Unit, Rio Arriba County, New Mexico, subject to like approval by the United States Geological Survey and the Commissioner of Public Lands of the State of New Mexico.

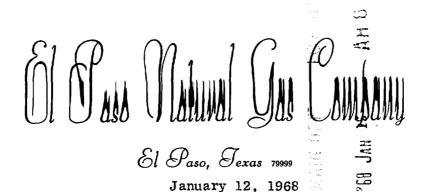
One approved copy of the program is returned herewith.

Very truly yours,

A. L. PORTER, Jr. Secretary-Director

ALFUEK/og

United States Geological Survey - Roswell Commissioner of Public Lands - Santa Fe



Mr. John A. Anderson Regional Oil and Gas Supervisor United States Geological Survey Post Office Drawer 1857 Roswell. New Mexico 88201

Commissioner of Public Lands State of New Mexico Post Office Box 1148 Santa Fe, New Mexico 87501

Oil Conservation Commission State of New Mexico Post Office Box 2088 Santa Fe, New Mexico 87501

> Re: San Juan 27-5 Unit #14-08-001-950 Rio Arriba County, New Mexico 1968 DRILLING PROGRAM

Gentlemen:

By letter dated April 12, 1967, El Paso Natural Gas Company, as Unit Operator of the San Juan 27-5 Unit, filed a Drilling Program covering said Unit for the calendar year 1967. This Program provided for the drilling of seven Dakota wells by the Unit Operator during the year. These wells were drilled with six being completed within the present limits of the Dakota Participating Area and the seventh completed on acreage outside the present limits of the Dakota Participating Area. The completion of Wells No. 102, 103, 104 and 105 did not cause an expansion to the Dakota Participating Area, however the completion of Wells No. 106 and 107 will necessitate the Tenth Expansion to the Dakota Participating Area, and the completion of Well No. 108 will necessitate the Eleventh Expansion to the Dakota Participating Area. The proposed expansions of the Dakota Participating Area were filed for approval with the appropriate regulatory bodies on November 28, 1967.

With the completion of the above described wells, the total number of wells in the San Juan 27-5 Unit is as follows:

Pictured Cliffs Mesaverde	13 23			
	23			
Dual, Pictured Cliffs-				
Mesaverde	39			
Dual, Mesaverde-Dakota	3			
Dakota	21			
Noncommercial, Mesaverde	1			
Noncommercial, Dakota	1			
	101			

Pursuant to Section 10 of the San Juan 27-5 Unit Agreement, El Paso Natural Gas Company, as Unit Operator, is submitting this Drilling Program providing for the drilling of the following described wells during the calendar year of 1968.

Location	Formation
San Juan 27-5 Unit #109 Well NE/4 Sec. 3, T-27-N, R-5-W	Dakota
San Juan 27-5 Unit #110 Well NE/4 Sec. 2, T-27-N, R-5-W	Dakota

El Paso Natural Gas Company intends to drill these wells to the base of the Dakota Formation using rotary tools. Surface casing will be set to the depth of approximately 200' and an intermediate string will be run through the Pictured Cliffs Formation to a depth of approximately 3,700', and then a production casing string will be run to the base of the Dakota Formation. The casing in the Dakota Formation will then be perforated and the Dakota Formation subjected to a hydraulic fracturing process. Mud will be used in setting the intermediate string of casing when said casing is run and the hole below the intermediate string of casing will be drilled with gas. Due care will be taken to protect all horizons.

In addition to the above wells, El Paso Natural Gas Company, as Unit Operator, plans to drill any offset wells required to prevent drainage of unitized substances and any other wells later deemed necessary or desirable by the Unit Operator and the working interest owners.

All of the working interest owners have been contacted and this Drilling Program reflects, insofar as possible, their desires for additional drilling.

If this Drilling Program is acceptable, please signify your approval as required under Section 10 of the Unit Agreement in the space provided on the attached sheet, and return an approved copy to El Paso Natural Gas Company.

Copies of this Drilling Program are being sent to the working interest owners shown on the attached sheet.

Very truly yours,

T. W. Bittick

Manager

Land Department

TWB:JS:cjt
Attachments

San Juan 27-5, 3.0

APPROVED:		DATE:	
	United States Geological Survey		
	Subject to like approval by the appropriate		
	State Officials.		
APPROVED:		DATE:	
	Commissioner of Public Lands		
	Subject to like approval by the		
	United States Geological Survey and the		
	Oil Conservation Commission.		
APPROVED:	1. J. Teter 1	DATE: Jan 19, 1968	
	Oil Conservation Commission		
	Subject to like approval by the	V	
	Umited States Geological Survey and the		

The foregoing approvals are for the proposed 1968 Drilling Program for the San Juan 27-5 Unit, #14-08-001-950, Rio Arriba County, New Mexico.

Commissioner of Public Lands.

SAN JUAN 27-5 UNIT Working Interest Owners

Mr. John L. Abercrombie Texas National Bank of Commerce c/o Trust Dept., #1450 P. O. Box 2558 Houston, Texas 77001

Mr. J. R. Abercrombie P. O. Box 224
Bellaire, Texas 77401

Mr. W. E. Alsup, M.D. P. O. Box 1394 Las Vegas, Nevada 89101

Mrs. Lela L. Barkley 5322 Institute Lane Houston, Texas 77005

Mrs. Evelyn Ellen Wallace & Mr. James A. Brown, Trustees under the Last Will & Testament of A. W. Brown Park Drive South Rye, New York 10580

Mrs. Evelyn G. Brown Park Drive South Rye, New York 10580

Mr. James A. Brown Park Drive South Rye, New York 10580

Colorado Oil & Gas Corporation P. O. Box 1819 Colorado Springs, Colorado 80901

Mr. Sam Dazzo & Frances Joy Dazzo 615 Simms Building Albuquerque, New Mexico 87101

General American Oil Company of Texas Attention: Mr. James W. Goss, Jr. Meadows Building Dallas, Texas 75206

Estate of G. F. Harrington Central National Bank & Trust Co. Trustee and Executor 5th and Locust Streets Des Moines, Iowa 50309 Bank of New Mexico for the Account of Thomas H. Harrington & Nancy Lee Harrington P. O. Box 1830 Albuquerque, New Mexico 87103

Mr. T. H. Harrington P. O. Box 4026, Station "A" Albuquerque, New Mexico 87106

Mr. Ralph H. McCullough 2001 Gulf Building Houston, Texas 77002

Mrs. Catherine B. McElvain Individually and as Executrix of the Estate of T. H. McElvain, Deceased Box 2148 Santa Fe, New Mexico 87501

Mr. Forrest B. Miller 1224 Lois Street P. O. Box 1445 Kerrville, Texas 78028

N.B.S. Corporation c/o Mr. Robert E. Fox, Attorney at Law P. O. Box 1769 Santa Fe, New Mexico 87501

Northwest Production Corporation P. O. Box 1796 El Paso, Texas 79949

Pan American Petroleum Corporation (3) Attention: Mr. T. M. Curtis Security Life Building Denver, Colorado 80202

Mr. H. O. Pool P. O. Box 1585 Scottsdale, Arizona 85251

Mr. Joe Quinn 908 Longwood Loop Mesa, Arizona 85201

(Cont'd...

SAN JUAN 27-5 UNIT Working Interest Owners - Page 2

Lt. Col. Langdon Dewey Harrison Trustee for Omega E. Quinn Consolidated Mail Room Box 4075 Holloman AFB, New Mexico 87723

Rincon Oil & Gas Corporation 1126 Mercantile Securities Building Dallas, Texas 75201

Mr. M. A. Romero P. O. Box 1906 Santa Fe. New Mexico 87501

Southern Petroleum Exploration, Inc. Attention: Mr. John C. Wright P. O. Box 192 Sistersville, West Virginia 26175

Mr. Robert P. Tinnin P. O. Box 1854 Albuquerque, New Mexico 87108

Mrs. Ophelia C. Montoya 4306 Sunningdale N.E. Albuquerque, New Mexico 87110

Mr. Orlando Candelaria 229 Lily Avenue S.E. Albuquerque, New Mexico 87102

Mrs. Mercedes Candelaria Skidmore 564 Central Ave., Apt. 312 Alameda, California 94501

Mr. Pablo Leopoldo Candelaria Blanco, New Mexico 87412

Mrs. Cruzelia C. Montoya Blanco, New Mexico 87412

Mr. J. Fidel Candelaria Aztec, New Mexico 87410

Mr. Donald R. Candelaria Aztec, New Mexico 87410

Mrs. Eulogia C. Candelaria 517 East Zia Aztec, New Mexico 87410 Mrs. Eulogia C. Candelaria, Guardian of Paul M. Candelaria, a minor 517 East Zia Aztec, New Mexico 87410

Mrs. Eulogia C. Candelaria, Guardian of Nickie G. Candelaria, a minor 517 East Zia Aztec, New Mexico 87410

Riasan Company Thomas H. Harrington, Title Agent P. O. Box 4026, Station "A" Albuquerque, New Mexico 87106

OIL (JERVATION COMMISSION

P. O. BOX 2088

SANTA FE, NEW MEXICO 87501

540

December 7, 1967

El Paso Natural Gas Company

P. O. Box 1492

El Paso, Texas 79999

Attention: Mr. Charles Higgins

Re: Tenth and Mleventh Expanded Participating Areas, Dakota Pormation, San Juan 27-5 Unit, Rio Arriba County, New Mexico

Gentlemen:

This is to advise that the New Mexico Oil Conservation Commission has this date approved the Tenth and Eleventh Expanded Participating Areas for the San Juan 27-5 Unit, Rio Arriba County, New Mexico, subject to like approval by the United States declarical Survey and the Coumissioner of Public Lands of the State of New Mexico.

Pive approved copies of the application are being forwarded to the United States Geological Survey, Roswell, New Mexico.

Very truly yours,

A. L. PORTER, Jr. Secretary-Director

ALP/JEK/esr

cc: Commissioner of Public Lands Santa Fe, New Mexico

> United States Geological Survey Drawer 1857 Roswell, New Mexico 88201

50

State of New Mexico



Commissioner of Public Lands

GUYTON B. HAYS COMMISSIONER



P. C. BOX 1148 SANTA FE, NEW MEXICO

MAIN OFFICE D

*67 DEC 5 PH 2 50

El Paso Natural Gas Company P. O. Box 1492 El Paso, Texas, 79999

Re: Sen Juan 27-5 Unit
Rio Arriba County, New Mexico
Tenth and Eleventh Expanded
Participating Areas, Dakota
Formation.

ATTENTION: Mr. Charles Higgins

Gentlemen:

The Commissioner of Public Lands has this date approved the Tenth and Eleventh Expanded Participating Areas, Dakota Formation, for the captioned unit, subject to like approval by the United States Geological Survey and the Oil Conservation Commission.

We are retaining two copies and handing sis (6) copies to the Oil Conservation Commission for their approval and requesting that they forward five (5) copies to the United States Geological Survey at Roswell for their consideration.

Very truly yours,

GUYTOM B. HAYS
COMMISSIONER OF PUBLIC LANDS
BY:
Ted Bilberry, Director
Oil and Gas Department

GBH/TB/EL/s cc: USGS-Roswell, New Mexico OCC-Santa Fe, New Mexico

El Paso, Texas 79999

November 29, 1967

Commissioner of Public Lands State of New Mexico P. O. Box 1148 Santa Fe, New Mexico 87501

Re: San Juan 27-5 Unit #14-08-001-950
Rio Arriba County, New Mexico
APPLICATION FOR APPROVAL OF THE
TENTH AND ELEVENTH EXPANDED PARTICIPATING AREAS, Dakota Formation,
Effective June 1, 1967 and August 1,
1967

Gentlemen:

We are enclosing for your approval eight (8) copies of an Application for Approval of the Tenth and Eleventh Expanded Participating Area of the Dakota Formation for the referenced unit.

If this Application meets with your approval, please execute all copies and forward them to the Oil Conservation Commission for their approval and execution. After this Application has been signed by the Commissioner of Public Lands and the Oil Conservation Commission, the Commissioner of Public Lands should retain two (2) copies for his file and the Oil Conservation Commission should retain one (1) copy for its file, and five (5) copies should be forwarded to the United States Geological Survey in Roswell, New Mexico, for their approval and further handling. After this Application has been approved and signed by the United States Geological Survey, two (2) copies should be returned to El Paso.

'67 Nov 30 Am 8 5

Yours very truly,

Charles Higgins

Assistant Supervising Landman

Land Department

CH:JS:psr

cc: Mr. John A. Anderson
Regional Oil and Gas Supervisor
United States Geological Survey

Drawer 1857 Rowwell, New Mexico 88201 Cil Conservation CommissionState of New MexicoP. O. Box 2088Santa Fe, New Mexico 87501


El Paso, Texas 79999

November 28, 1967

Director United States Geological Survey Department of the Interior Washington 25, D. C.

Commissioner of Public Lands State of New Mexico Post Office Box 1148 Santa Fe, New Mexico 87501

Oil Conservation Commission State of New Mexico Post Office Box 2088 Santa Fe, New Mexico 87501



Re: San Juan 27-5 Unit #14-08-001-950
Rio Arriba County, New Mexico
APPLICATION FOR APPROVAL OF THE
TENTH AND ELEVENTH EXPANDED PARTICIPATING AREAS, Dakota Formation,
Effective June 1, 1967 and August
1, 1967

Gentlemen:

Pursuant to the provisions of Section 11(b) of the San Juan 27-5 Unit Agreement, #14-08-001-950, approved August 31, 1953, El Paso Natural Gas Company, as Unit Operator, hereby respectfully requests approval of the Tenth and Eleventh Expanded Participating Areas for the Dakota Formation, to wit:

TENTH EXPANDED PARTICIPATING AREA - Effective June 1, 1967

Description of Lands					Acres	
Township 27	North,	Range	5	West,	N.M.P.M.	
Section 1:	N/2					320.36
Section 2:	N/2					319.44
Section 23:	N/2					320.00
Section 24:	N/2					320.00
					TOTAL	$1\overline{279.80}$

The proposed Tenth Expanded Participating Area of the Dakota Formation is predicated upon the determination by El Paso Natural Gas Company, as Unit Operator, that the San Juan 27-5 Unit #106 Well and the San Juan 27-5 Unit

#107 Well are capable of producing unitized substances in paying quantities from the Dakota Formation. These wells are as follows:

The San Juan 27-5 Unit #106 Well is located 1650' from the North line and 1550' from the East line of Section 1, Township 27 North, Range 5 West, N.M.P.M. Said well was spudded on May 7, 1967, and completed on May 28, 1967, at a total depth of 8700'. The Dakota Formation in the intervals between 8430'-8434', 8448'-8452', 8514'-8518', 8536'-8544', 8598'-8606', 8620'-8628' was treated with a sandwater fracturing process on May 27, 1967. The Dakota Formation was shut-in on May 29, 1967, and after being shut-in for seven (7) days, the Dakota Formation was tested on June 5, 1967, and following a three (3) hour blow-down period gauged 3904 MCFGPD through a 3/4" choke and 4714 MCFGPD by the calculated absolute open-flow method, with an SIPC of 2448 psia and an SIPT of 2448 psia.

The San Juan 27-5 Unit #107 Well is located 1500' from the South line and 890' from the West line of Section 13, Township 27 North, Range 5 West, N.M.P.M. Said well was spudded on May 7, 1967, and completed on June 6, 1967, at a total depth of 7876'. The Dakota Formation in the intervals between 7630'-7638', 7650'-7658', 7754'-7762', 7806'-7824', was treated with a sand-water fracturing process on June 5, 1967. The Dakota Formation was shut-in on June 7, 1967, and after being shut-in for twenty (20) days, the Dakota Formation was tested on June 27, 1967, and following a three (3) hour blow-down period gauged 2922 MCFGPD through a 3/4" choke and 3183 MCFGPD by the calculated absolute openflow method, with an SIPC of 2618 psia and an SIPT of 2607 psia.

ELEVENTH EXPANDED PARTICIPATING AREA - Effective August 1, 1967

Description of La	Acres	
•	, Range 5 West, N.M.P.M.	
Section 22: N/2	ТОТАТ	$\frac{320.00}{320.00}$

The proposed Eleventh Expanded Participating Area of the Dakota Formation is predicated upon the determination by El Paso Natural Gas Company, as Unit Operator, that the San Juan 27-5 Unit #108 Well is capable of producing unitized substances in paying quantities from the Dakota Formation. This well is as follows:

The San Juan 27-5 Unit #108 Well is located 1460' from the South line and 1160' from the East line of Section 15, Township 27 North, Range 5 West, N.M.P.M. Said well was spudded on July 1, 1967, and completed on July 26, 1967, at a total depth of 7880'. The Dakota Formation in the intervals between 7612'-7632', 7730'-7750', 7784'-7794', 7808'-7828' was treated with a sand-water fracturing process on July 26, 1967. The Dakota Formation was shut-in on July 27, 1967, and after being shut-in for twenty (20) days, the Dakota Formation was tested on August 16, 1967, and following a three (3) hour blow-down period gauged 5199 MCFGPD through a 3/4" choke and 6457 MCFGPD by the calculated absolute open-flow method, with an SIPC of 2099 psia and an SIPT of 2504 psia.

In support of this application, the following listed Exhibits are made a part hereof:

EXHIBIT "A"

Ownership map reflecting the boundaries of the unit and the Tenth and Eleventh Expanded Participating Areas of the Dakota Formation within the San Juan 27-5 Unit.

EXHIBIT "B"

Geological Report on the Tenth and Eleventh Expanded Participating Areas of the Dakota Formation within the San Juan 27-5 Unit.

EXHIBIT "C"

Plate No. 1: San Juan 27-5 Dakota Structure Map. Plate No. 2: San Juan 27-5 Dakota Isopach Map.

EXHIBIT "D"

Table 1: Dakota production and deliverability.

Attached hereto are Schedules XI and XII that show the proposed Tenth and Eleventh Expanded Participating Areas for the Dakota Formation in the San Juan 27-5 Unit Area. These schedules describe the Expanded Participating Areas, show the percentage of unitized substances allocated to each unitized tract, and the percentage of ownership in each tract.

If these Tenth and Eleventh Expanded Participating Areas of the Dakota Formation meet with your approval, please indicate such approval in the space provided below and return an approved copy hereof for our files.

Copies of this letter are being sent to the working interest owners shown on the attached sheet.

Very truly yours,

EL PASO NATURAL GAS COMPANY

Charles Higgins

Assistant Supervising Landman

Land Department

CH:JS:psr

Enclosures

APPROVED:	DATE:
	

Director, United States Geological Survey Subject to like approval by the appropriate State Officials.

APPROVED:

Commissioner of Public Lands

Subject to like approval by the United States Geological Survey and the Oil Conservation

Commission.

APPROVED:

Oil Conservation Commission

Subject to like approval by the United States Geological Survey and the Commissioner of Public Lands.

The foregoing approvals are for the Tenth and Eleventh Expanded Participating Areas of the Dakota Formation, San Juan 27-5 Unit #14-08-001-950, Rio Arriba County, New Mexico.

El Paso, Texas 79999

November 27, 1967

Mr. John A. Anderson Regional Oil and Gas Supervisor United States Geological Survey Drawer 1857 Roswell, New Mexico 88201

Commissioner of Public Lands State of New Mexico P. O. Box 1148 Santa Fe, New Mexico 87501

Oil Conservation Commission State of New Mexico P. O. Box 2088 Santa Fe, New Mexico 87501 MAIN OFFICE IN .

67 Nov 29 AM 8 58

Re: San Juan 27-5 Unit #14-08-001-950

Rio Arriba County, New Mexico Approval of the Ninth Expanded Participating Area, Dakota

Formation, Effective November 1, 1966

Gentlemen:

The Ninth Expanded Participating Area, Dakota Formation, San Juan 27-5 Unit, was approved by the regulatory bodies on the dates set out below:

- 1. United States Geological Survey November 17, 1967
- 2. Commissioner of Public Lands March 24, 1967
- 3. Oil Conservation Commission March 27, 1967

Copies of this letter are being sent to all the working interest owners of the San Juan 27-5 Unit.

Very truly yours,

Charles Horas

Charles Higgins

Assistant Supervising Landman

Land Department

CH:JS:vjh

San Juan 27-5, 4.3, 5.0



UNITED STATES DEPARTMENT OF THE INTERIOR

GEOLOGICAL SURVE



Drawer 1857 Roswell, New Mercico 88201

Hovember 22, 1967

El Paso Matural Ges Company

P. O. Box 1492

El Paso, Texas 79999

Attention: Mr. Herry Geverts

Gentlemen:

The minth revision of the Dekots participating area for the Sen Juan 27-5 wait agreement, Rio Arribe County, New Hexico was approved by the Acting Director, Casingical Survey, on November 17, 1967, effective as of Mayanher 1, 1966.

Two copies of the approved application are enclosed. You are requested to farmish the State of New Mexico and any other interested party with appropriate evidence of this approval.

Sincerely yours.

(ORIG. SGD.) CARL C. TRAYWICK

CARL C. TRATEVICK Acting Oil & Ges Supervisor

cc:

Washington (ltr. only) Farmington (w/cy application) Comm. of Pub. Lands, Santa Fe (ltr. only) NMOCC, Sents Fe (ltr. only)

ILLEGIBLE



UNITED STATES DEPARTMENT OF THE INTERIOR

GEOLOGICAL SURVEY
Drawer 1857
Roowell, New Mexico 88201

240

October 23, 1967

El Paso Natural Gas Company P. O. Box 1492 El Paso, Temas 79999

Attention: Mr. Charles Higgins

Gentlemen:

Your notice of October 6 advises that El Paso Natural Gas Company as unit operator of the San Juan 27-5 unit agreement, Rio Arriba County, New Mexico, has determined unit well No. 84 in the SWk sec. 3, T. 27 N., R. 5 W., Federal lease Santa Fe 079393, to be incapable of producing unitized substances in paying quantities from the Dekota formation. The well was completed on November 15, 1962, for an absolute open flow potential of 1,394 MCF of gas per day from the Dekota. The well's cumulative production as ef September 1, 1967, was 218,199 MCF of gas.

We concur with your determination that unit well No. 84 is incapable of producing unitized substances in paying quantities under existing conditions.

Sincerely yours,

(ORIG. SGD.) CARL C. TRAYWICK

CARL C. TRAYWICK
Acting Oil and Gas Supervisor

cc:
Washington
Farmington
Comm. of Pub. Lands Santa Fe
NMOCC - Santa Fe

OCT 25 ARE EL

141

El Paso Natural Gas Company

El Paso, Texas 79999

October 6, 1967

197 Cor 10 mm 12

Mr. John A. Anderson Regional Oil and Gas Supervisor United States Geological Survey P. O. Drawer 1857 Roswell, New Mexico 88201

Re: San Juan 27-5 Unit #14-08-001-950
Rio Arriba County, New Mexico
NOTICE OF COMPLETION OF A NONCOMMERCIAL WELL, Dakota Formation

Gentlemen:

Pursuant to Section 11(b) of the San Juan 27-5 Unit Agreement Number 14-08-001-950, approved August 31, 1953, El Paso Natural Gas Company, as Unit Operator, has determined that the following described well, completed on lands committed to the San Juan 27-5 Unit, is not capable of producing unitized substances in paying quantities from the Dakota Formation. This well is as follows:

The San Juan 27-5 Unit #84 Well, located 790' from the South line and 1825' from the West line of Section 3, Township 27 North, Range 5 West, Rio Arriba County, New Mexico, was spudded on September 6, 1962, and completed on October 7, 1962, in the Dakota Formation at a total depth of 7919'. The Dakota Formation in the intervals between 7644'-7650', 7700'-7706', 7746'-7752', 7830'-7836', was treated with a sand-water fracturing process on October 1, 1962. The well was shut-in for gauge on November 6, 1962, and after being shut-in for nine (9) days the well was tested on November 15, 1962, and following a three (3) hour blow-down period, gauged 1334 MCFGPD through a 3/4" choke and 1394 MCFGPD by the calculated absolute openflow method, with an SIPC of 1743 psia and an SIPT of 2029 psia. The committed drilling block upon which this well is located is described as the W/2 of Section 3, Township 27 North, Range 5 West, N.M.P.M., containing 319.36 acres.

Therefore, based on the initial potential of this well, related geological data, and by observing the well's producing capabilities, the Unit Operator has determined that the well is noncommercial.

If this determination meets with your approval, please indicate such approval in the space provided and return one approved copy hereof for our files.

Copies of this letter are being sent to the Commissioner of Public Lands and the Oil Conservation Commission of the State of New Mexico, as well as the

working interest owners shown on the attached sheet.

Yours very truly,

EL PASO NATURAL GAS COMPANY

Charles Higgins

Assistant Supervising Landman

Land Department

DATE:

CH:JS:psr

San Juan 27-5 Unit, 4.3, 5.0

APPROVED:						
	 	_	 	 	 	

United States Geological Survey

cc: Oil Conservation Commission State of New Mexico Pest Office Box 2088 Santa Fe, New Mexico 87501

> Commissioner of Public Lands State of New Mexico Post.Office Box 1148 Santa Fe, New Mexico 87501

SAN JUAN 27-5 UNIT Working Interest Owners

Mr. John L. Abercrombie Texas National Bank of Commerce c/o Trust Dept., #1450 P. O. Box 2558 Houston, Texas 77001

Mr. J. R. Abercrombie P. O. Box 224
Bellaire, Texas 77401

Mr. W. E. Alsup, M. D. Box 820 Espanola, New Mexico 87532

Mrs. Lela L. Barkley 5322 Institute Lane Houston, Texas 77005

Mrs. Evelyn Ellen Wallace & Mr. James A. Brown, Trustees under the Last Will & Testament of A. W. Brown Park Drive South Rye, New York 10580

Mrs. Evelyn G. Brown Park Drive South Rye, New York 10580

Mr. James A. Brown Park Drive South Rye, New York 10580

Colorado Oil & Gas Corporation Denver Club Building Denver, Colorado 80201

Mr. Sam Dazzo & Frances Joy Dazzo 615 Simms Building Albuquerque, New Mexico 87101

General American Oil Company of Texas Attention: Mr. James W. Goss, Jr. Meadows Building Dallas, Texas 75206

Estate of G. F. Harrington Central National Bank & Trust Co. Trustee and Executor 5th and Locust Streets Des Moines, Iowa 50309 Mr. Thomas F. Harrington c/o T. H. Harrington P. O. Box 4026, Station "A" Albuquerque, New Mexico 87106

Mr. T. H. Harrington
P. O. Box 4026, Station "A"
Albuquerque, New Mexico 87106

Mr. Ralph H. McCullough 2001 Gulf Building Houston, Texas 77002

Mrs. Catherine B. McElvain Individually and as Executrix of the Estate of T. H. McElvain, Deceased Box 2148 Santa Fe, New Mexico 87501

Mr. Forrest B. Miller 1224 Lois Street P. O. Box 1445 Kerrville, Texas 78028

N.B.S. Corporation c/o Mr. Robert E. Fox, Attorney at Law P. O. Box 1769 Santa Fe, New Mexico 87501

Northwest Production Corporation P. O. Box 1796 El Paso, Texas 79949

Pan American Petroleum Corporation (3) Attention: Mr. T. M. Curtis Security Life Building Denver, Colorado 80202

Mr. H. O. Pool P. O. Box 1585 Scottsdale, Arizona 85251

Mr. Joe Quinn 908 Longwood Loop Mesa, Arizona 85201

Lt. Col. Langdon Dewey Harrison Trustee for Omega E. Quinn Consolidated Mail Room Box 4075 Holloman AFB, New Mexico 87723 Rincon Oil & Gas Corporation 1126 Mercantile Securities Building Dallas, Texas 75201

Mr. M. A. Romero
P. O. Box 1906
Santa Fe, New Mexico 87501

Southern Petroleum Exploration, Inc. Attention: Mr. John C. Wright P. O. Box 192
Sistersville, West Virginia 26175

Mr. Robert P. Tinnin P. O. Box 1854 Albuquerque, New Mexico 87108

Mrs. Ophelia C. Montoya 4306 Sunningdale N. E. Albuquerque, New Mexico 87110

Mr. Orlando Candelaría 229 Lily Ave. S. E. Albuquerque, New Mexico 87102

Mrs. Mercedes Candelaria Skidmore 564 Central Ave., Apt. 312 Alameda, California 94501

Mr. Pablo Leopoldo Candelaría Blanco, New Mexico 87412

Mrs. Cruzelia C. Montoya Blanco, New Mexico 87412

Mr. J. Fidel Candelaria Aztec, New Mexico 87410

Mr. Donald R. Candelaría Aztec, New Mexico 87410

Mrs. Eulogía C. Candelaría 517 East Zia Aztec, New Mexico 87410

Mrs. Eulogía C. Candelaría, Guardian of Paul M. Candelaría, a minor 517 East Zía Aztec, New Mexico 87410

Mrs. Eulogia C. Candelaria, Guardian of Nickie G. Candelaria, a minor 517 East Zia Aztec, New Mexico 87410

Riasan Company Thomas H. Harrington, Title Agent P. O. Box 4026, Station "A" Albuquerque, New Mexico 87106 El Paso Natural Gas Company

El Paso, Texas 79999

September 13, 1967

16/2

Mr. John A. Anderson Regional Oil and Gas Supervisor United States Geological Survey Drawer 1857 Roswell, New Mexico 88201

Commissioner of Public Lands State of New Mexico P. O. Box 1148 Santa Fe, New Mexico 87501

Oil Conservation Commission State of New Mexico P. O. Box 2088 Santa Fe, New Mexico 87501 37 Sep 15 1 1 3 40

Re: San Juan 27-5 Unit #14-08-001-950 NOTICE OF COMPLETION OF ADDITIONAL WELL Dakota Formation

Gentlemen:

Pursuant to Section 11(b) of the San Juan 27-5 Unit Agreement, #14-08-001-950, approved August 31, 1953, El Paso Natural Gas Company, as Unit Operator, determined on the date set out below that one additional well capable of producing unitized substances in commercial quantities from the Dakota Formation has been completed upon acreage committed to the unit. This well is as follows:

The San Juan 27-5 Unit #102 Well, located 1145' from the South line and 1715' from the West line of Section 12, Township 27 North, Range 5 West, Rio Arriba County, New Mexico, was spudded on August 2, 1967, and completed on August 17, 1967, in the Dakota Formation at a total depth of 8264'. The Dakota Formation in the intervals between 8010'-8020', 8124'-8134', 8174'-8184', 8210'-8220', was treated with a sand-water fracturing process. The well was shut-in on August 20, 1967, and after being shut-in for eight (8) days, the well was tested on August 28, 1967, and following a three (3) hour blow-down period the Dakota Formation gauged 4105 MCFGPD through a 3/4" choke, and 4849 MCFGPD by the calculated absolute open-flow method, with an SIPC of 2482 psia and an SIPT of 2540 psia. The committed spacing unit upon which this well is located is described as the S/2 of Section 12, Township 27 North, Range 5 West, containing 320.00 acres.

This spacing unit was included in the San Juan 27-5 Unit Sixth Expanded Participating Area of the Dakota Formation, effective July 1, 1965, and the completion of this well does not warrant any further expansion of the Dakota Participating Area.

Copies of this letter are being sent to the working interest owners as shown on the attached sheet.

Very truly yours,

EL PASO NATURAL GAS COMPANY

Charles Higgins

Assistant Supervising Landman

Land Department

CH:JS:psr

Attachment

San Juan 27-5 Unit 4.3.1

SAN JUAN 27-5 UNIT Working Interest Owners

Mr. John L. Abercrombie
Texas National Bank of Commerce
c/o Trust Dept., #1450
P. O. Box 2558
Houston, Texas 77001

Mr. J. R. Abercrombie P. O. Box 224
Bellaire, Texas 77401

Mr. W. E. Alsup, M. D. Box 820 Espanola, New Mexico 87532

Mrs. Lela L. Barkley 5322 Institute Lane Houston, Texas 77005

Mrs. Evelyn Ellen Wallace & Mr. James A. Brown, Trustees under the Last Will & Testament of A. W. Brown Park Drive South
Rye, New York 10580

Mrs. Evelyn G. Brown Park Drive South Rye, New York 10580

Mr. James A. Brown Park Drive South Rye, New York 10580

Colorado Oil & Gas Corporation Denver Club Building Denver, Colorado 80201

Mr. Sam Dazzo & Frances Joy Dazzo 615 Simms Building Albuquerque, New Mexico 87101

General American Oil Company of Texas Attention: Mr. James W. Goss, Jr. Meadows Building Dallas, Texas 75206

Estate of G. F. Harrington Central National Bank & Trust Co. Trustee and Executor 5th and Locust Streets Des Moines, Iowa 50309

Mr. Thomas F. Harrington c/o T. H. Harrington P. O. Box 4026, Station "A" Albuquerque, New Mexico 87106 Mr. T. H. Harrington
P. O. Box 4026, Station "A"
Albuquerque, New Mexico 87106

Mr. Ralph H. McCullough 2001 Gulf Building Houston, Texas 77002

Mrs. Catherine B. McElvain Individually and as Executrix of the Estate of T. H. McElvain, Deceased Box 2148 Santa Fe, New Mexico 87501

Mr. Forrest B. Miller 1224 Lois Street P. O. Box 1445 Kerrville, Texas 78028

N.B.S. Corporation c/o Mr. Robert E. Fox, Attorney at Law P. O. Box 1769 Santa Fe, New Mexico 87501

Northwest Production Corporation P. O. Box 1796 El Paso, Texas 79949

Pan American Petroleum Corporation (3) Attention: Mr. T. M. Curtis Security Life Building Denver, Colorado 80202

Mr. H. O. Pool
P. O. Box 1585
Scottsdale, Arizona 85251

Mr. Joe Quinn 908 Longwood Loop Mesa, Arizona 85201

Lt. Col. Langdon Dewey Harrison Trustee for Omega E. Quinn Consolidated Mail Room Box 4075 Holloman AFB, New Mexico 87723

Rincon Oil & Gas Corporation 1126 Mercantile Securities Building Dallas, Texas 75201

Mr. M. A. Romero
P. O. Box 1906
Santa Fe, New Mexico 87501

Southern Petroleum Exploration, Inc. Attention: Mr. John C. Wright P. O. Box 192
Sistersville, West Virginia 26175

Mr. Robert P. Tinnin
P. O. Box 1854
Albuquerque, New Mexico 87108

Mrs. Ophelia C. Montoya 4306 Sunningdale N. E. Albuquerque, New Mexico 87110

Mr. Orlando Candelaría 229 Lily Ave. S. E. Albuquerque, New Mexico 87102

Mrs. Mercedes Candelaria Skidmore 564 Central Ave., Apt. 312 Alameda, California 94501

Mr. Pablo Leopoldo Candelaria Blanco, New Mexico 87412

Mrs. Cruzelia C. Montoya Blanco, New Mexico 87412

Mr. J. Fidel Candelaría Aztec, New Mexico 87410

Mr. Donald R. Candelaria Aztec, New Mexico 87410

Mrs. Eulogia C. Candelaria 517 East Zia Aztec, New Mexico 87410

Mrs. Eulogia C. Candelaria, Guardian of Paul M. Candelaria, a minor 517 East Zia Aztec, New Mexico 87410

Mrs. Eulogia C. Candelaria, Guardian of Nickie G. Candelaria, a minor 517 East Zia Aztec, New Mexico 87410

Riasan Company Thomas H. Harrington, Title Agent P. O. Box 4026, Station "A" Albuquerque, New Mexico 87106

El Paso Natural Gas Company

El Paso, Texas 79999

September 1, 1967

Mr. John A. Anderson Regional Oil and Gas Supervisor United States Geological Survey Drawer 1857 Roswell, New Mexico 88201

Commissioner of Public Lands State of New Mexico P. O. Box 791 Santa Fe, New Mexico 87501

Oil Conservation Commission State of New Mexico P. O. Box 871 Santa Fe, New Mexico 87501

> Re: San Juan 27-5 Unit #14-08-001-950 NOTICE OF COMPLETION OF ADDITIONAL WELL

Gentlemen:

Pursuant to Section 11(b) of the San Juan 27-5 Unit Agreement, #14-08-001-950, approved August 31, 1953, El Paso Natural Gas Company, as Unit Operator, determined on the date set out below that one additional well capable of producing unitized substances in commercial quantities from the Dakota Formation has been completed upon acreage committed to the unit. This well is as follows:

Dakota Formation

The San Juan 27-5 Unit #104 Well, located 996' from the North line and 1160' from the East line of Section 12, Township 27 North, Range 5 West, Rio Arriba County, New Mexico, was spudded on July 14, 1967, and completed on July 28, 1967, in the Dakota Formation at a total depth of 8130'. The Dakota Formation in the intervals between 7890'-7910', 8002'-8012', 8054'-8064', 8084'-8094', was treated with a sand-water fracturing process. The well was shut-in on August 2, 1967, and after being shut-in for fourteen (14) days, the well was tested on August 16, 1967, and following a three (3) hour blow-down period the Dakota Formation gauged 4173 MCFGPD through a 3/4" choke, and 4991 MCFGPD by the calculated absolute open-flow method, with an SIPC of 2,577 psia and an SIPT of 2,601 psia. The committed spacing unit upon which this well is located is described as the N/2 of Section 12, Township 27 North, Range 5 West, containing 320.00 acres.

11 52 5 pm 2 20

This spacing unit was included in the San Juan 27-5 Unit Eighth Expanded Participating Area of the Dakota Formation, effective November 1, 1965, and the completion of this well does not warrant any further expansion of the Dakota Participating Area.

Copies of this letter are being sent to the working interest owners as shown on the attached sheet.

Very truly yours,

EL PASO NATURAL GAS COMPANY

Charles Higgins

Assistant Supervising Landman

Land Department

CH:JS:sb

Attachment

San Juan 27-5 Unit 4.3.1

SAN JUAN 27-5 UNIT Working Interest Owners

Mr. John L. Abercrombie Texas National Bank of Commerce c/o Trust Dept., #1450 P. O. Box 2558 Houston, Texas 77001

Mr. J. R. Abercrombie P. O. Box 224 Bellaire, Texas 77401

Mr. W. E. Alsup, M. D. Box 820
Espanola, New Mexico 87532

Mrs. Lela L. Barkley 5322 Institute Lane Houston, Texas 77005

Mrs. Evelyn Ellen Wallace & Mr. James A. Brown, Trustees under the Last Will and Testament of A. W. Brown Park Drive South
Rye, New York 10580

Mrs. Evelyn G. Brown Park Drive South Rye, New York 10580

Mr. James A. Brown
Park Drive South
Rye, New York 10580

Colorado Oil & Gas Corporation Denver Club Building Denver, Colorado 80201

Mr. Sam Dazzo & Frances Joy Dazzo 615 Simms Building Albuquerque, New Mexico 87101

General American Oil Company of Texas Attention: Mr. James W. Goss, Jr. Meadows Building Dallas, Texas 75206

Estate of G. F. Harrington Central National Bank & Trust Co. Trustee and Executor 5th and Locust Streets Des Moines, Iowa 50309 Mr. Thomas F. Harrington c/o T. H. Harrington P. O. Box 4026, Station "A" Albuquerque, New Mexico 87106

Mr. T. H. Harrington P. O. Box 4026, Station "A" Albuquerque, New Mexico 87106

Mr. Ralph H. McCullough 2001 Gulf Building Houston, Texas 77002

Mrs. Catherine B. McElvain Individually and as Executrix of the Estate of T. H. McElvain, Deceased Box 2148 Santa Fe, New Mexico 87501

Mr. Forrest B. Miller 1224 Lois Street P. O. Box 1445 Kerrville, Texas 78028

N.B.S. Corporation c/o Mr. Robert E. Fox, Attorney at Law P. O. Box 1769 Santa Fe, New Mexico 87501

Northwest Production Corporation P. O. Box 1796 El Paso, Texas 79949

Pan American Petroleum Corporation (3) Attention: Mr. T. M. Curtis Security Life Building Denver, Colorado 80202

Mr. H. O. Pool P. O. Box 1585 Scottsdale, Arizona 85251

Mr. Joe Quinn 908 Longwood Loop Mesa, Arizona 85201 SAN JUAN 27-5 UNIT Working Interest Owners - Page 2

Lt. Col. Langdon Dewey Harrison Trustee for Omega E. Quinn Consolidated Mail Room Box 4075 Holloman AFB, New Mexico 87723

Rincon Oil & Gas Corporation 1126 Mercantile Securities Building Dallas, Texas 75201

Mr. M. A. Romero
P. O. Box 1906
Santa Fe, New Mexico 87501

Southern Petroleum Exploration, Inc. Attention: Mr. John C. Wright P. O. Box 192
Sistersville, West Virginia 26175

Mr. Robert P. Tinnin
P. O. Box 1854
Albuquerque, New Mexico 87108

Mrs. Ophelia C. Montoya 4306 Sunningdale N. E. Albuquerque, New Mexico 87110

Mr. Orlando Candelaria 229 Lily Ave. S. E. Albuquerque, New Mexico 87102

Mrs. Mercedes Candelaria Skidmore 564 Central Avenue, Apt. 312 Alameda, California 94501

Mr. Pablo Leopoldo Candelaria Blanco, New Mexico 87412

Mrs. Cruzelia C. Montoya Blanco, New Mexico 87412

Mr. J. Fidel Candelaria Aztec, New Mexico 87410

Mr. Donald R. Candelaria Aztec, New Mexico 87410

Mrs. Eulogia C. Candelaria 517 East Zia Aztec, New Mexico 87410 Mrs. Eulogia C. Candelaria, Guardian of Paul M. Candelaria, a minor 517 East Zia Aztec, New Mexico 87410

Mrs. Eulogia C. Candelaria, Guardian of Nickie G. Candelaria, a minor 517 East Zia Aztec, New Mexico 87410

Riasan Company
Thomas H. Harrington, Title Agent
P. O. Box 4026, Station "A"
Albuquerque, New Mexico 87106

El Paso Natural Gas Company

El Paso, Texas 79999

August 21, 1967

Mr. John A. Anderson Regional Oil and Gas Supervisor United States Geological Survey Drawer 1857 Roswell, New Mexico 88201

Commissioner of Public Lands State of New Mexico P. O. Box 791 Santa Fe, New Mexico 87501

Oil Conservation Commission State of New Mexico P. O. Box 871 Santa Fe, New Mexico 87501

> Re: San Juan 27-5 Unit #14-08-001-950 NOTICE OF COMPLETION OF ADDITIONAL WELL, Dakota Formation

Gentlemen:

Pursuant to Section 11(b) of the San Juan 27-5 Unit Agreement, #14-08-001-950, approved August 31, 1953, El Paso Natural Gas Company, as Unit Operator, determined on the date set out below that one additional well capable of producing unitized substances in commercial quantities from the Dakota Formation has been completed upon acreage committed to the unit. This well is as follows:

The San Juan 27-5 Unit #103 Well, located 1850' from the North line and 1190' from the East line of Section 14, Township 27 North, Range 5 West, Rio Arriba County, New Mexico, was spudded on June 10, 1967, and completed on June 30, 1967, in the Dakota Formation at a total depth of 7970'. The Dakota Formation in the intervals between 7698'-7704', 7714'-7720', 7816'-7828', 7874'-7880', 7896'-7908' was treated with a sand-water fracturing process. The well was shut-in on July 1, 1967, and after being shut-in for nineteen (19) days, the well was tested on July 20, 1967, and following a three (3) hour blow-down period the Dakota Formation gauged 4187 MCFGPD through a 3/4" choke, and 4775 MCFGPD by the calculated absolute open-flow method, with an SIPC of 2,479 psia and an SIPT of 2,569 psia. The committed spacing unit upon which this well is located is described as the E/2 of Section 14. Township 27 North, Range 5 West, containing 320.00 acres.

This spacing unit was included in the San Juan 27-5 Unit Fifth Expanded Participating Area of the Dakota Formation, effective June 1, 1965, and the completion of this well does not warrant any further expansion of the Dakota Participating Area.

Copies of this letter are being sent to the working interest owners as shown on the attached sheet.

Very truly yours,

EL PASO NATURAL GAS COMPANY

Charles Higgins

Assistant Supervising Landman

Land Department

CH:JS:sb

Attachment

San Juan 27-5 Unit 4.3.1 NM-6835

SAN JUAN 27-5 UNIT Working Interest Owners

Mr. John L. Abercrombie Texas National Bank of Commerce c/o Trust Dept., #1450 P. O. Box 2558 Houston, Texas 77001

Mr. J. R. Abercrombie P. O. Box 224 Bellaire, Texas 77401

Mr. W. E. Alsup, M. D. Box 820
Espanola, New Mexico 87532

Mrs. Lela L. Barkley 5322 Institute Lane Houston, Texas 77005

Mrs. Evelyn Ellen Wallace & Mr. James A. Brown, Trustees under the Last Will & Testament of A. W. Brown Park Drive South Rye, New York 10580

Mrs. Evelyn G. Brown Park Drive South Rye, New York 10580

Mr. James A. Brown Park Drive South Rye, New York 10580

Colorado Oil & Gas Corporation Denver Club Building Denver, Colorado 80201

Mr. Sam Dazzo & Frances Joy Dazzo 615 Simms Building Albuquerque, New Mexico 87101

General American Oil Company of Texas Attention: Mr. James W. Goss, Jr. Meadows Building Dallas, Texas 75206

Estate of G. F. Harrington Central National Bank & Trust Co. Trustee and Executor 5th and Locust Streets Des Moines, Iowa 50309 Mr. Thomas F. Harrington c/o T. H. Harrington P. O. Box 4026, Station "A" Albuquerque, New Mexico 87106

Mr. T. H. Harrington
P. O. Box 4026, Station "A"
Albuquerque, New Mexico 87106

Mr. Ralph H. McCullough 2001 Gulf Building Houston, Texas 77002

Mrs. Catherine B. McElvain Individually and as Executrix of the Estate of T. H. McElvain, Deceased Box 2148 Santa Fe, New Mexico 87501

Mr. Forrest B. Miller 1224 Lois Street P. O. Box 1445 Kerrville, Texas 78028

N.B.S. Corporation c/o Mr. Robert E. Fox, Attorney at Law P. O. Box 1769 Santa Fe, New Mexico 87501

Northwest Production Corporation P. O. Box 1796 El Paso, Texas 79949

Pan American Petroleum Corporation (3) Attention: Mr. T. M. Curtis Security Life Building Denver, Colorado 80202

Mr. H. O. Pool P. O. Box 1585 Scottsdale, Arizona 85251

Mr. Joe Quinn 908 Longwood Loop Mesa, Arizona 85201

Lt. Col. Langdon Dewey Harrison Trustee for Omega E. Quinn Consolidated Mail Room Box 4075 Holloman AFB, New Mexico 87723 SAN JUAN 27-5 Working Interest Owners - Page 2

Rincon Oil & Gas Corporation 1126 Mercantile Securities Building Dallas, Texas 75201

Mr. M. A. Romero
P. O. Box 1906
Santa Fe, New Mexico 87501

Southern Petroleum Exploration, Inc. Attention: Mr. John C. Wright P. O. Box 192
Sistersville, West Virginia 26175

Mr. Robert P. Tinnin
P. O. Box 1854
Albuquerque, New Mexico 87108

Mrs. Ophelia C. Montoya 4306 Sunningdale N. E. Albuquerque, New Mexico 87110

Mr. Orlando Candelaria 229 Lily Ave. S. E. Albuquerque, New Mexico 87102

Mrs. Mercedes Candelaria Skidmore 564 Central Ave., Apt. 312 Alameda, California 94501

Mr. Pablo Leopoldo Candelaria Blanco, New Mexico 87412

Mrs. Cruzelia C. Montoya Blanco, New Mexico 87412

Mr. J. Fidel Candelaria Aztec, New Mexico 87410

Mr. Donald R. Candelaria Aztec, New Mexico 87410

Mrs. Eulogia C. Candelaria 517 East Zia Aztec, New Mexico 87410

Mrs. Eulogia C. Candelaria, Guardian of Paul M. Candelaria, a minor 517 East Zia Aztec, New Mexico 87410 Mrs. Eulogia C. Candelaria, Guardían of Nickie G. Candelaria, a minor 517 East Zia Aztec, New Mexico 87410

Riasan Company Thomas H. Harrington, Title Agent P. O. Box 4026, Station "A" Albuquerque, New Mexico 87106

El Paso Natural Gas Company

El Paso, Texas 79999

August 1, 1967

Director United States Geological Survey Department of the Interior Washington 25, D. C.

Commissioner of Public Lands State of New Mexico P. O. Box 1148 Santa Fe. New Mexico 87501

Oil Conservation Commission of the State of New Mexico P. O. Box 2088 Santa Fe, New Mexico 87501 137 Aug 3 An 7 50

Re: San Juan 27-5 Unit, #14-08-001-950 Rio Arriba County, New Mexico NOTICE OF COMPLETION OF ADDITIONAL WELL

Gentlemen:

Pursuant to Section 11(b) of the San Juan 27-5 Unit Agreement, #14-08-001-950, approved August 31, 1953, El Paso Natural Gas Company, as Unit Operator, determined on the date set out below that one (1) additional well capable of producing unitized substances in paying quantities from the Dakota Formation has been completed upon acreage committed to this Unit. This well is as follows:

The San Juan 27-5 Unit #105 Well, located 820' from the South line and 1500' from the West line of Section 11, Township 27 North, Range 5 West, N.M.P.M. Said well was spudded on May 29, 1967, and completed on June 18, 1967, at a total depth of 8741'. The Dakota Formation in the intervals between 8484'-8500', 8600'-8614', 8656'-8666', 8680'-8686' and 8698'-8706' was treated with a sand-water fracturing process. This well was shut-in on June 19, 1967, and after being shut-in for eight (8) days, the Dakota Formation was tested on June 27, 1967, and following a three (3) hour blow-down period gauged 3,844 MCFGPD through a 3/4" choke and 4,443 MCFGPD by the calculated absolute open-flow method, with an SIPT of 2,366 psia and an SIPC of 2,357 psia. The committed spacing unit upon which this well is located is described as the S/2 of Section 11, Township 27 North, Range 5 West, N.M.P.M., containing 320.00 acres.

The spacing unit for the #105 Well was included within the area of the Fifth Dakota Expansion effective June 1, 1965, and the completion of this well does not warrant any further expansion of the Dakota Participating Area.

Copies of this letter are being sent to the Working Interest Owners shown on the attached sheet.

Yours very truly,

EL PASO NATURAL GAS COMPANY

Charles Higgins

Assistant Supervising Landman

Land Department

CH:JS:sb

San Juan 27-5 Unit 4.3.1 NM-6834

SAN JUAN 27-5 UNIT Working Interest Owners

Mr. John L. Abercrombie Texas National Bank of Commerce c/o Trust Dept., #1450 P. O. Box 2558 Houston, Texas 77001

Mr. J. R. Abercrombie P. O. Box 224 Bellaire, Texas 77401

Mr. W. E. Alsup, M. D. Box 820 Espanola, New Mexico 87532

Mrs. Lela L. Barkley 5322 Institute Lane Houston, Texas 77005

Mrs. Evelyn Ellen Wallace & Mr. James A. Brown, Trustees under the Last Will & Testament of A. W. Brown Park Drive South
Rye, New York 10580

Mrs. Evelyn G. Brown Park Drive South Rye, New York 10580

Mr. James A. Brown Park Drive South Rye, New York 10580

Colorado Oil & Gas Corporation Denver Club Building Denver, Colorado 80201

Mr. Sam Dazzo & Frances Joy Dazzo 615 Simms Building Albuquerque, New Mexico 87101

General American Oil Company of Texas Attention: Mr. James W. Goss, Jr. Meadows Building Dallas, Texas 75206

Estate of G. F. Harrington Central National Bank & Trust Co. Trustee and Executor 5th and Locust Streets Des Moines, Iowa 50309 Mr. Thomas F. Harringtonc/o T. H. HarringtonP. O. Box 4026, Station "A"Albuquerque, New Mexico 87106

Mr. T. H. Harrington P. O. Box 4026, Station "A" Albuquerque, New Mexico 87106

Mr. Ralph H. McCullough 2001 Gulf Building Houston, Texas 77002

Mrs. Catherine B. McElvain Individually and as Executrix of the Estate of T. H. McElvain, Deceased Box 2148 Santa Fe, New Mexico 87501

Mr. Forrest B. Miller 1224 Lois Street P. O. Box 1445 Kerrville, Texas 78028

N.B.S. Corporation c/o Mr. Robert E. Fox, Attorney at Law P. O. Box 1769 Santa Fe, New Mexico 87501

Northwest Production Corporation P. O. Box 1796 El Paso, Texas 79949

Pan American Petroleum Corporation (3) Attention: Mr. T. M. Curtis Security Life Building Denver, Colorado 80202

Mr. H. O. Pool P. O. Box 1585 Scottsdale, Arizona 85251

Mr. Joe Quinn 908 Longwood Loop Mesa, Arizona 85201

Rincon Oil & Gas Corporation 1126 Mercantile Securities Building Dallas, Texas 75201

SAN JUAN 27-5 UNIT Working Interest Owners - Page 2

Lt. Col. Langdon Dewey Harrison Trustee for Omega E. Quinn Consolidated Mail Room Box 4075 Holloman AFB, New Mexico 87723

Mr. M. A. Romero
P. O. Box 1906
Santa Fe, New Mexico 87501

Southern Petroleum Exploration, Inc. Attention: Mr. John C. Wright P. O. Box 192 Sistersville, West Virginia 26175

Mr. Robert P. Tinnin
P. O. Box 1854
Albuquerque, New Mexico 87108

Mrs. Ophelia C. Montoya 4306 Sunningdale N. E. Albuquerque, New Mexico 87110

Mr. Orlando Candelaria 229 Lily Ave. S. E. Albuquerque, New Mexico 87102

Mrs. Mercedes C. Skidmore 564 Central Ave., Apt. 312 Alameda, California 94501

Mr. Pablo Leopoldo Candelaria Blanco, New Mexico 87412

Mrs. Cruzelia C. Montoya Blanco, New Mexico 87412

Mr. J. Fidel Candelaria Aztec, New Mexico 87410

Mr. Donald R. Candelaria Aztec, New Mexico 87410

Mrs. Eulogia C. Candelaria 517 East Zia Aztec, New Mexico 87410

Mrs. Eulogia C. Candelaria, Guardian of Paul M. Candelaria, a Minor 517 East Zia Aztec, New Mexico 87410 Mrs. Eulogia C. Candelaria, Guardian of Nickie G. Candelaria, a Minor 517 East Zia Aztec, New Mexico 87410

Riasan Company
Thomas H. Harrington, Title Agent
P. O. Box 4026, Station "A"
Albuquerque, New Mexico 87106

El Paso Natural Gas Company

El Paso, Texas 79999

May 24, 1967

Mr. John A. Anderson Regional Oil and Gas Supervisor Drawer 1857 Roswell, New Mexico 88201

Commissioner of Public Lands State of New Mexico Post Office Box 1148 Santa Fe, New Mexico 87501

Oil Conservation Commission State of New Mexico Post Office Box 2088 Santa Fe, New Mexico 87501

Re: 1967 DRILLING PROGRAMS

Rio Arriba County, New Mexico

Gentlemen:

The 1967 Drilling Programs for the following Units were approved by the regulatory bodies on the dates indicated:

1.	San Juan 27-5 Unit, #14-08-001-950: United States Geological Survey Commissioner of Public Lands Oil Conservation Commission	May 17, 1967 April 28, 1967 April 27, 1967
2.	San Juan 28-5 Unit, #14-08-001-949: United States Geological Survey Commissioner of Public Lands Oil Conservation Commission	May 18, 1967 April 26, 1967 April 17, 1967
3,	San Juan 28-7 Unit, #14-08-001-459: United States Geological Survey Commissioner of Public Lands Oil Conservation Commission	April 19, 1967 April 20, 1967 April 26, 1967
4.	San Juan 29-6 Unit, #14-08-001-439: United States Geological Survey Commissioner of Public Lands Oil Conservation Commission	March 30, 1967 March 31, 1967 April 11, 1967

5. San Juan 29-7 Unit, #14-08-001-1650:
United States Geological Survey
Commissioner of Public Lands
Oil Conservation Commission

January 30, 1967 February 3, 1967 April 26, 1967

6. San Juan 31-6 Unit, #14-08-001-464:
United States Geological Survey
Commissioner of Public Lands
Oil Conservation Commission

January 26, 1967 February 3, 1967 April 27, 1967

Copies of this letter are being sent to the working interest owners of the above described Units.

Yours very truly,

Charles Higgins

Assistant Supervising Landman

Land Department

CH:CTR:sb

San Juan 27-5, 28-5, 28-7, 29-6, 29-7, and 31-6 Units - 3.0



UNITED STATES EDEPARTMENT OF THE INTERIOR

Drawer 1857 E Roswell, New Mexico 88201 54)

May 17, 1967

El Paso Natural Gas Company

P. O. Box 1492

El Paso, Texas 79999

Attention: Mr. T. W. Bittick

Gentlemen:

Your 1967 plan of development for the San Juan 27-5 unit area, Rio Arriba County, New Mexico, proposing the drilling of seven Dakota wells, has been approved on this date subject to like approval by the appropriate State officials.

Two approved copies of the plan are enclosed.

Sincerely yours,

(ORIG. SGD.) JOHN A. ANDERSON

JOHN A. ANDERSON
Regional Oil and Gas Supervisor

cc:

Washington (w/cy of plan)
Farmington (w/cy of plan)
NMOCC - Santa Fe (ltr. only)
Com. of Pub. Lands - Santa Fe (ltr. only)



GUYTON B. HAYS COMMISSIONER



P. O. BOX 1148 SANTA FE, NEW MEXICO

El Paso Natural Gas Company Post Office Box 1492 El Paso, Texas, 39999

> Re: San Juan 27-5 Unit Rio Arriba County, New Mexico 1967 Drilling Program

ATTENTION: Mr. T. W. Bittick

Gentlemen:

The Commissioner of Public Lands Has this date approved your 1967 Drilling Program for the San Juan 27-5 Unit, Rio Arriba County, New Mexico, proposing the drilling of Seven (7) Dakota Wells.

This approval is subject to like approval by the United States Geological Survey and the Oil Conservation Commission.

We are retaining two copies of the plan and returning one copy surplus to our need.

Very truly yours, GUYTON B. HAYS COMMISSIONER OF PUBLIC LANDS

BY:

(Mr.) Eddie Lopez, Supervisor Unit Division

GBH/TB/EL/s encl. 1.

cc: USGS-Roswell, New Mexico OCC-Santa Fe, New Mexico

OIL CONSERVATION COMMISSION

P. O. BOX 2088

SANTA FE, NEW MEXICO

441

April 27, 1967



El Paso Natural Gas Company Post Office Box 1492 El Paso, Texas 79999

Attention: Mr. T. W. Bittick

Re:

1967 Drilling Program

San Juan 27-5 Unit

Rio Arriba County, New Mexico



Gentlemen:



This is to advise that the New Mexico Oil Conservation Commission has this date approved the 1967 Drilling Program dated April 12, 1967, for the San Juan 27-5 Unit, Rio Arriba County, New Mexico, subject to like approval by the United States Geological Survey and the Commissioner of Public Lands of the State of New Mexico.

One approved copy of the program is returned herewith.

Very truly yours,

A. L. PORTER, Jr. Secretary-Director

ALP/JEK/ir Enclosures

cc: Commissioner of Public Lands - Santa Fe, New Mexico U. S. Geological Survey - Roswell, New Mexico

El Paso Natural Gas Company El Paso, Texas 79999 April 12, 1967

Mr. John A. Anderson Regional Oil and Gas Supervisor United States Geological Survey Post Office Drawer 1857 Roswell, New Mexico 88201

Commissioner of Public Lands State of New Mexico Post Office Box 1148 Santa Fe, New Mexico

Oil Conservation Commission State of New Mexico Post Office Box 2088 Santa Fe, New Mexico

> Re: San Juan 27-5 Unit #14-08-001-950 Rio Arriba County, New Mexico

1967 DRILLING PROGRAM

Gentlemen:

By letter dated July 19, 1966, El Paso Natural Gas Company, as Unit Operator of the San Juan 27-5 Unit, filed a Drilling Program covering said Unit for the calendar year 1966. This Program provided for the drilling of two Dakota Wells by the Unit Operator during the year. These wells were drilled and both were completed within the present limits of the Dakota Participating Area. The completion of Well No. 100 did not cause an expansion to the Dakota Participating Area, however, the completion of Well No. 101 will necessitate the Ninth Expansion to the Dakota Participating Area, and the approval of the expanded area is presently being obtained from the working interest owners.

With the completion of the above-described wells, the total number of wells in the San Juan 27-5 Unit is as follows:

Pictured Cliffs	13
Mesaverde	23
Dual, Pictured Cliffs-	
Mesaverde	39
Dual, Mesaverde-Dakota	3
Dakota	14
Non-commercial, Mesaverd	e l
Non-commercial, Dakota	1
	94

Pursuant to Section 10 of the San Juan 27-5 Unit Agreement, El Paso Natural Gas Company, as Unit Operator, is submitting this Drilling Program providing for the drilling of the following described wells during the calendar year of 1967.

Location	Formation
San Juan 27-5 Unit #102 Well SW/4 Sec. 12, T-27-N, R-5-W	Dakota
San Juan 27-5 Unit #103 Well NE/4 Sec. 14, T-27-N, R-5-W	Dakota
San Juan 27-5 Unit #104 Well NE/4 Sec. 12, T-27-N, R-5-W	Dakota
San Juan 27-5, Unit #105 Well SW/4 Sec. 11, T-27-N, R-5-W	Dakota
San Juan 27-5 Unit #106 Well NE/4 Sec. 1, T-27-N, R-5-W	Dakota
San Juan 27-5 Unit #107 Well SW/4 Sec. 13, T-27-N, R-5-W	Dakota
San Juan 27-5 Unit #108 Well SE/4 Sec. 15, T-27-N, R-5-W	Dakota

El Paso Natural Gas Company intends to drill these wells to the base of the Dakota Formation using rotary tools. Surface casing will be set to the depth of approximately 300' and an intermediate string will be run through the Pictured Cliffs Formation to a depth of approximately 3,700', and then a production casing string will be run to the top of the Dakota Formation. A production liner will be hung in the production casing and set through the Dakota. The production liner in the Dakota Formation will then be perforated and the Dakota Formation subjected to a hydraulic fracturing process. Mud will be used in setting the intermediate string of casing when said casing is run and the hole below the intermediate string of casing will be drilled with either mud or gas. Due care will be taken to protect all horizons.

In addition to the above wells, El Paso Natural Gas Company, as Unit Operator, plans to drill any offset wells required to prevent drainage of unitized substances and any other wells later deemed necessary or desirable by the Unit Operator and the working interest owners.

All of the working interest owners have been contacted and this Drilling Program reflects, insofar as possible, their desires for additional drilling.

If this Drilling Program is acceptable, please signify your approval as required under Section 10 of the Unit Agreement in the space provided on the attached sheet, and return an approved copy to El Paso Natural Gas Company.

Copies of this Drilling Program are being sent to the working interest owners shown on the attached sheet.

Yours very truly,

EL PASO NATURAL GAS COMPANY

By:

T. W. Bittick, Manager

Land Department

TWB:JS:ct Attachments

APPROVED:	DATE:					
United States Geological Survey Subject to like approval by the appropriate State Officials.						
APPROVED: Commissioner of Public Lands Subject to like approval by the United States Geological Survey and the Oil Conservation Commission.	DATE:					
APPROVED: Oil Conservation Commission Subject to like approval by the United States Geological Survey and	DATE: Copie 27, 1967					

the Commissioner of Public Lands.

The foregoing approvals are for the proposed 1967 Drilling Program for the San Juan 27-5 Unit, #14-08-001-950, Rio Arriba County, New Mexico.

SAN JUAN 27-5 UNIT Working Interest Owners

Mr. John L. Abercrombie c/o Trust Dept. 1450 P. O. Box 2558 Houston, Texas

Mr. J. R. Abercrombie P. O. Box 224 Bellaire, Texas

Mr. W. E. Alsup Box 820 Espanola. New Mexico

Mrs. Lela L. Barkley 5322 Institute Lane Houston, Texas

Mrs. Evelyn Ellen Wallace & Mr. James A. Brown, Trustees under the Last Will & Testament of A. W. Brown Park Drive South Rye. New York

Mrs. Evelyn C. Brown Park Drive South Rye. New York

Mr. James A. Brown Park Drive South Rye. New York

Colorado Oil & Gas Corporation Denver Club Building Denver, Colorado

Mr. Sam Dazzo & Frances Joy Dazzo 615 Simme Building Albuquerque, New Mexico

General American Oil Company of Texas Attention: Mr. James W. Goss, Jr. Meadows Building Dallas, Texas 75206

Estate of G. F. Harrington Central National Bank & Trust Co. Trustee and Executor 5th and Locust Streets Des Moines, Towa

Mr. Thomas F. Harrington c/o T. H. Harrington P. O. Box 4026, Station "A" Albuquerque, New Mexico 87106 Mr. T. H. Harrington P. O. Box 4026, Station "A" Albuquerque, New Mexico 87106

Mr. Ralph H. McCullough 2001 Gulf Building Houston, Texas

Mrs. Catherine B. McElvain Individually and as Executrix of the Estate of T.H. McElvain, Deceased Box 2148 Santa Fe, New Mexico

Mr. Forrest B. Miller 220 Shelby Street Santa Fe, New Mexico

N.B.S. Corporation c/o Mr. Robert E. Fox, Attorney at Law P. O. Box 1769 Santa Fe, New Mexico 87501

Northwest Production Corporation P. O. Box 1796 El Paso, Texas 79949

Pan American Petroleum Corporation Attention: Mr. T. M. Curtis Security Life Building Denver, Colorado 80202

Mr. H. O. Pool P. O. Box 1585 Scottsdale, Arizona

Mr. Joe Quinn 908 Longwood Loop Mesa, Arizona 85201

Lt. Col. Langdon Dewey Harrison Trustee for Omega F. Quinn Consolidated Mail Room Box 4075 Holloman AFB, New Mexico

Rincon Oil & Gas Corporation 1126 Mercantile Securities Building Dallas, Texas 75201

Mr. M. A. Romero P. O. Box 1906 Santa Fe, New Mexico

SAN JUAN 27-5 UNIT Working Interest Owners

Southern Petroleum Exploration, Inc. Attention: Mr. John C. Wright P. O. Box 192 Sistersville, West Virginia

Mr. Robert P. Tinnin P. O. Box 1854 Albuquerque, New Mexico

Mrs. Ophelia C. Montoya 4306 Sunningdale N.E. Albuquerque, New Mexico

Mr. Orlando Candelaria 229 Lily Avenue S.E. Albuquerque, New Mexico

Mrs. Mercedes Candelaria Skidmore 1018 Ponder Corpus Christi, Texas

Mr. Pablo Leopoldo Candelaria Blanco, New Mexico

Mrs. Cruzelia C. Montoya Blanco, New Mexico

Mr. J. Fidel Candelaria Aztec, New Mexico

Mr. Donald R. Candelaria Aztec. New Mexico

Mrs. Eulogia C. Candelaria 517 East Zia Aztec. New Mexico

Mrs. Fulogia C. Candelaria, Guardian of Paul M. Candelaria, a minor 517 East Zia Aztec, New Mexico

Mrs. Eulogia C. Candelaria, Guardian of Nickie G. Candelaria, a minor 517 East Zia Aztec, New Mexico

Riasan Company Thomas H. Harrington, Title Agent P. O. Box 4026, Station "A" Albuquerque, New Mexico 87106

OIL CONSERVATION COMMISSION

P. O. BOX 2088

SANTA FE, NEW MEXICO

March 27, 1967

El Paso Natural Gas Company P. O. Box 1492 El Paso, Texas 79999

Attention: Mr. Harry Gevertz

Re: Ninth Expanded Dakota
Participating Area, San
Juan 27-5 Unit, Rio Arriba
County, New Mexico

Gentlemen:

This is to advise that the New Mexico Oil Conservation Commission has this date approved the Ninth Expanded Participating Area, Dakota Formation for the San Juan 27-5 Unit, Rio Arriba County, New Mexico, subject to like approval by the United States Geological Survey and the Commissioner of Public Lands of the State of New Mexico.

Five approved copies of the application are being forwarded to the United States Geological Survey, Roswell, New Mexico.

Very truly yours,

A. L. PORTER, Jr. Secretary-Director

ALP/JEK/og

cc: Commissioner of Public Lands - Santa Fe United States Geological Survey = Roswell



State of New Mexico



540

S HA OE AAM TO

GUYTON B. HAYS
COMMISSIONER

Commissioner of Public Lands



P. O. BOX 1148 SANTA FE, NEW MEXICO

March 24, 1967



MAIN OF THE PARTY

El Paso Natural Gas Company

9. 0. Box 1492

El Paso, Texas, 79999

% % MAR 23 PM 9 52

Re: San Juan 27-5 Unit
Rio Arriba County, New Mexico
Application for Approval of the
Ninth Expanded Participating Area,
Dakota Formation.

ATTENTION: Mr. Harry Gevertz

Gentlemen:

The Commissioner of Public Lands has this date approved the Minth Expanded Participating Area, Dakota Formation, for the captioned unit, subject to like approval by the United States Geological Survey and the Oil Conservation Commission.

We are retaining two copies and handing six (6) copies to the Oil Conservation Commission for their approval and requesting that they forward fife (5) copies to the United States Geological Survey at Roswell for their consideration.

Very truly yours,

GUYTON B. HAYS COMMISSIONER OF PUBLIC LANDS

BY: Ted Bilberry, Director Oil and Gas Department

GENH/RG/s

cc: USGS-Roswell, New Mexico OCC- Santa Fe, New Mexico



El Paso Natural Gas Company El Paso, Texas 79999 TEB 21

FEB 211

STATELODOTTE February 27, 1967 SANTA FE, N. M.

Director United States Geological Survey Department of the Interior Washington 25, D. C.

Commissioner of Public Lands State of New Mexico Post Office Box 1148 Santa Fe, New Mexico 87501

Oil Conservation Commission State of New Mexico Post Office Box 2088 Santa Fe, New Mexico 87501



000

.. PH 23 PH 9 St

San Juan 27-5 Unit #14-08-001-950 Re: Rio Arriba County, New Mexico APPLICATION FOR APPROVAL OF THE NINTH EXPANDED PARTICIPATING AREA, Dakota Formation, Effective November 1, 1966

Gentlemen:

Pursuant to the provisions of Section 11(b) of the San Juan 27-5 Unit Agreement, #14-08-001-950, approved August 31, 1953, El Paso Natural Gas Company, as Unit Operator, hereby respectfully requests approval of the Ninth Expanded Participating Area for the Dakota Formation, to wit:

NINTH EXPANDED PARTICIPATING AREA - Effective November 1, 1966

Description of Lands

Acres

Township 27 North, Range 5 West, N.M.P.M. Section 10: S/2 N/2, NE/4 NW/4, N/2 NE/4

280.00

The proposed Ninth Expanded Participating Area of the Dakota Formation is predicated upon the determination by El Paso Natural Gas Company, as Unit Operator, that the San Juan 27-5 Unit #101 Well is capable of producing unitized substances in paying quantities from the Dakota Formation. This well is as follows:

The San Juan 27-5 Unit #101 Well is located 1550' from the South line and 990' from the West line of Section 10, Township 27 North, Range 5 West, N.M.P.M. Said well was spudded on October 2, 1966, and completed on October 28, 1966, at a total depth of 8670'. The Dakota Formation in the intervals between 8340'-8348', 8353'-8361', 8508'-8516' 8544'-8552', was treated with a sand-water fracturing process on October 26, 1966. The Dakota Formation was shut-in on October 28, 1966, and after being shut-in for seven (7) days, the Dakota Formation was tested on November 4, 1966, and following a three (3) hour blow-down period gauged 3332 MCFGPD through a 3/4" choke and 3617 MCFGPD by the calculated absolute open-flow method, with a SIPC of 2315 psia and a SIPT of 2379 psia.

In support of this application, the following listed Exhibits are made a part hereof:

EXHIBIT "A"

Ownership map reflecting the boundaries of the unit and the Ninth Expanded Participating Area of the Dakota Formation within the San Juan 27-5 Unit.

EXHIBIT "B"

Geological Report on the Ninth Expanded Participating Area of the Dakota Formation within the San Juan 27-5 Unit.

EXHIBIT "C"

Plate No. 1: San Juan 27-5 Dakota Structure Map. Plate No. 2: San Juan 27-5 Dakota Isopach Map.

EXHIBIT "D"

Table 1: Dakota production and deliverability.

Attached hereto is Schedule X that shows the proposed Ninth Expanded Participating Area for the Dakota Formation in the San Juan 27-5 Unit Area. This schedule describes the Expanded Participating Area, shows the percentage of unitized substances allocated to each unitized tract, and the percentage of ownership in each tract.

If this Ninth Expanded Participating Area of the Dakota Formation meets with your approval, please indicate such approval in the space provided below and return an approved copy hereof for our files.

Copies of this letter are being sent to the working interest owners shown on the attached sheet.

Very truly yours,

Harry Gevertz

Supervising Landman

Land Department

HG:JS:cjt Attachments Enclosures

APPROVED:		DATE:
•	Director, United States Geological Survey Subject to like approval by the appropriate State Officials.	
APPROVED:	Commissioner of Public Lands Subject to like approval by the United State	DATE: 3-24-67
	Geological Survey and the Oil Conservation Commission.	5
APPROVED:	A Leuter 1.	DATE: March 27, 1967

Oil Conservation Commission

Public Lands.

Subject to like approval by the United States Geological Survey and the Commissioner of

The foregoing approvals are for the Ninth Expanded Participating Area of the Dakota Formation, San Juan 27-5 Unit #14-08-001-950, Rio Arriba County, New Mexico. SAN JUAN 27-5 UNIT Dakota Formation Working Interest Owners

Mr. Pablo L. Candelaria, Executor of the Estate of Pablo Candelaria, Deceased Aztec, New Mexico

Colorado Oil & Gas Corporation Denver Club Building Denver, Colorado 80202

General American Oil Company of Texas Attention: Mr. James W. Goss, Jr. Meadows Building Dallas, Texas 75206

Estate of G. F. Harrington Central National Bank & Trust Co. Trustee and Executor 5th and Locust Streets Des Moines, Iowa

Mr. Thomas F. Harrington c/o T. H. Harrington P. O. Box 4026, Station A Albuquerque, New Mexico 87106

Mr. T. H. Harrington P. O. Box 4026, Station A Albuquerque, New Mexico 87106

Northwest Production Corporation P. O. Box 1796 El Paso, Texas 79949

Pan American Petroleum Corporation (7) Attention: Mr. T. M. Curtis Security Life Building Denver, Colorado 80202

Riasan Company - Thomas H. Harrington, Title Agent P. O. Box 4026, Station A Albuquerque, New Mexico 87106

Rincon Oil & Gas Corporation 1126 Mercantile Securities Building Dallas, Texas 75201

Southern Petroleum Exploration, Inc. Attention: Mr. John C. Wright P. O. Box 192 Sistersville, West Virginia

340

El Paso Natural Gas Company

El Paso, Texas 79999

January 13, 1967

Mr. John A. Anderson Regional Oil and Gas Supervisor United States Geological Survey Drawer 1857 Roswell, New Mexico

Commissioner of Public Lands State of New Mexico Post Office Box 1148 Santa Fe, New Mexico

Oil Conservation Commission State of New Mexico Post Office Box 2088 Santa Fe, New Mexico

Re: NOTICE OF COMPLETION OF
ADDITIONAL WELL
San Juan 27-5 Unit Drilling Program
Rio Arriba County, New Mexico

Gentlemen:

El Paso Natural Gas Company, as operator of the San Juan 27-5 Unit, has recently completed the following well on the date indicated:

San Juan 27-5 Unit #100 (Dakota) SW/4 Section 1, T-27-N, R-5-W Rio Arriba County, New Mexico

The Dakota Formation of this well was tested on December 8, 1966, and gauged 3,369 MCF/D on a 3/4" choke, with a calculated absolute open flow of 3,753 MCF/D with a SIPC of 2514 PSIA and SIPT of 2537 PSIA.

This well was completed within the area of the Eighth Dakota Expansion, and the completion of this well does not warrant a further expansion of the Dakota Participating Area because of its location.

Copies of this letter are being sent to all working interest owners.

Very truly yours,

Harry Gevertz by A Supervising Landman Land Department

HG:JS:md

San Juan 27-5 - 5.0 San Juan 27-5 - 4.3

El Paso, Texas 79999 August 25, 1966

K40

Mr. John A. Anderson Regional Oil and Gas Supervisor United States Geological Survey Drawer 1857 Roswell, New Mexico

Commissioner of Public Lands State of New Mexico Post Office Box 1148 Santa Fe, New Mexico

Oil Conservation Commission State of New Mexico Post Office Box 2088 Santa Fe, New Mexico

166 Aug 30 PH 1 211

Re: San Juan 27.5 Unit, #14.08-001-950

Rio Arriba County, New Mexico

1966 DRILLING PROGRAM

Gentlemen:

The 1966 Drilling Program for the San Juan 27.5 Unit was approved by the regulatory bodies on the following dates:

- United States Geological Survey August 23, 1966.
- 2. Commissioner of Public Lands - July 22, 1966. State of New Mexico
- Oil Conservation Commission July 29, 1966. State of New Mexico

Copies of this letter are being sent to all working interest owners of the San Juan 27-5 Unit.

Harry Levertz

Supe Wising Landman

Land Department

HG:JS:je

San Juan 27-5, 3.0



UNITED STATES DEPARTMENT OF THE INTERIOR GEOLOGICAL SURVEY

240

Drawe: 1857 Roswell, New Mexico 88201

August 23, 1966

El Paso Natural Gas Company

P. O. Box 1492

El Paso, Texas 79500

Attention: Mr. T. W. Bittick

Centlemen:

Your 1966 plan of development dated July 9, 1966, for the San Juan 27-5 unit area, Rio Arriba County, New Mexico, proposing the drilling of two Dakota wells, has been approved on this date subject to like approval by the appropriate State officials.

Two approved copies of the plan are enclosed.

Sincerely yours,

(ORIG. SED.) JOHN ANDERSON

JOHN A. ANDERSON
Regional Oil and Gas Supervisor

*66 Aug 25 AH 7 117

WAN OFFICE CO.

cc:

Washington (w/cy of plan)
Farmington (w/cy of plan)
NMOCC - Santa Fe (ltr. only)
Com. of Pub. Lands - Santa Fe (ltr. only)

OIL CONSERVATION COMMISSION P. O. BOX 871

SANTA FE, NEW MEXICO

340

July 29, 1966

El Paso Natural Gas Company

P. O. Box 1492

El Paso, Texas 79999

Attention: Mr. T. W. Bittick

Re: 1966 Drilling Program
San Juan 27-5 Unit, Rio
Arriba County, New Mexico

Gentlemen:

This is to advise that the New Mexico Oil Conservation Commission has this date approved the 1966 Drilling Program for the San Juan 27-5 Unit, Rio Arriba County, New Mexico, subject to like approval by the United States Geological Survey and the Commissioner of Public Lands of the State of New Mexico.

Two approved copies of the program are returned herewith.

Very truly yours,

A. L. PORTER, Jr., Secretary-Director

ALP/JEK/og

cc: Commissioner of Public Lands - Santa Fe United States Geological Survey - Roswell

July 22, 1966

El Paso Natural Gas Company Post Office Box 1492 El Paso, Texas 79999

> In Re: San Juan 27-5 Unit Rio Arriba County, New Mexico

1966 Drilling Program

Attention: T. W. Bittick

Gentlemen:

The Commissioner of Public Lands approves as of the date the 1966 Drilling for the San Juan 27-5 Unit Area, Rio Arriba County, New Mexico, subject to like approval by the United States Geological Survey and the Oil Conservation Commission.

The Plan provides for the drilling of two (2) additional Dakota wells during the remainder of 1966 Calendar Year.

We are returning one approved copy of this Plan.

Very truly yours,

COMMISSIONER OF PUBLIC LANDS

BY:

Ted Bilberry, Director Oil & Gas Department

GBH/MMR/e

Post Office Drawer 1857 Roswell, New Mexico

> Oil Conservation Commission Post Office Box 2088 Santa Fe, New Mexico

El Paso, Texas 79999

July 19, 1966

Mr. John A. Anderson Regional Oil and Gas Supervisor United States Geological Survey Post Office Drawer 1857 Roswell, New Mexico HALL GARDEN C. C.

"66 JUL 21 AN 7 CO

Commissioner of Public Lands State of New Mexico Post Office Box 1148 Santa Fe, New Mexcio

Oil Conservation Commission State of New Mexcio Post Office Box 2088 Santa Fe, New Mexico

Re: San Juan 27-5 Unit #14-08-001-950

Rio Arriba County, New Mexico

1966 DRILLING PROGRAM

Gentlemen:

By letter dated May 10, 1965, El Paso Natural Gas Company, as Unit Operator of the San Juan 27-5 Unit, filed a Drilling Program covering said Unit for the calendar year 1965. This Program provided for the drilling of three Dakota Wells, one by the Unit Operator, and two by Pan American, as Sub-Operator, during the year. These wells were drilled and have occasioned the Fifth, Sixth, and Seventh Expansions of the Dakota Participating Area. In addition to the two wells drilled by Pan American that were described in the 1965 Drilling Program, Pan American also drilled the San Juan 27-5 Unit #99 Well, located in the NE/4 of Section 11, T-27-N, R-5-W, N.M.P.M. This Dakota Wells has occasioned the Eighth Expansion of the Dakota Participating Area.

With the completion of the above-described wells, the total number of wells in the San Juan 27-5 Unit is as follows:

Pictured Cliffs	-13
Mesaverde	23
Dual, Pictured Cliffs-Mesaverde	39
Dual, Mesaverde-Dakota	3
Dakota	12
Non-commercial, Mesaverde	1
Non-commercial, Dakota	1
·	92

Pursuant to Section 10 of the San Juan 27-5 Unit Agreement, El Paso Natural Gas Company, as Unit Operator, is submitting this Drilling Program providing for the drilling of the following described wells during the calendar year of 1966.

Location

Formation

San Juan 27-5 Unit #100 Well S/2 Sec. 1, T-27-N, R-5-W, N.M.P.M. Dakota

San Juan 27-5 Unit #101 Well S/2 Sec. 10, T-27-N, R-5-W, N.M.P.M. Dakota

El Paso Natural Gas Company intends to drill these wells to the base of the Dakota Formation using rotary tools. Surface casing will be set to the depth of approximately 300' and an intermediate string will be run, if necessary, through the Pictured Cliffs Formation to a depth of approximately 3,700', and then a production casing string will be run to the base of the Dakota Formation. The casing in the Dakota Formation will then be perforated and the Dakota Formation subjected to a hydraulic fracturing process. Mud will be used in setting the intermediate string of casing when said casing is run and the hole below the intermediate string of casing will be drilled with either mud or gas. Due care will be taken to protect all horizons.

In addition to the above wells, El Paso Natural Gas Company, as Unit Operator, plans to drill any offset wells required to prevent drainage of unitized substances and any other wells later deemed necessary or desirable by the Unit Operator and the working interest owners.

All of the working interest owners have been contacted and this Drilling Program reflects, insofar as possible, their desires for additional drilling.

If this Drilling Program is acceptable, please signify your approval as required under Section 10 of the Unit Agreement in the space provided on the attached sheet, and return an approved copy to El Paso Natural Gas Company.

Copies of this Drilling Program are being sent to the working interest owners shown on the attached sheet.

Yours very truly,

EL PASO NATURAL GAS COMPANY

T. W. Bittick, Manager

Land Department

TWB: GWO: kw

APPROVED:		DATE:	
	United States Geological Survey Subject to like approval by the appropriate State Officials.		
APPROVED:	Commissioner of Public Lands Subject to like approval by the United States Geological Survey and the Oil Conservation Commission.	DATE:	
APPROVED:	Oil Conservation Commission Subject to like approval by the United States Geological Survey and the Commissioner of Public Lands	_ DATE:	<u> </u>

The foregoing approvals are for the proposed 1966 Drilling Program for the San Juan 27-5 Unit, #14-08-001-950, Rio Arriba County, New Mexico.

SAN JUAN 27-5 UNIT Working Interest Owners

Mr. John L. Abercrombie The Spur Building 1947 West Gray Avenue

Mr. J. R. Abercrombie P. O. Box 224 Bellaire, Texas

Mr. W. E. Alsup Box 820 Espanola, New Mexico

Mrs. Lela L. Barkley 5322 Institute Lane Houston, Texas

Mrs. Evelyn Ellen Wallace & Mr. James A. Brown, Trustees under the Last Will & Testament of A. W. Brown Park Drive South Rye, New York

Mrs. Evelyn G. Brown Park Drive South Rye, New York

Mr. James A. Brown Park Drive South Rye, New York

Colorado Oil & Gas Corporation Denver Club Building Denver, Colorado

Mr. Sam Dazzo & Frances Joy Dazzo 615 Simms Building Albuquerque, New Mexico

General American Oil Company of Texas Attention: Mr. James W. Goss, Jr. Meadows Building Dallas, Texas 75206

Estate of G. F. Harrington Central National Bank & Trust Co. Trustee and Executor 5th and Locust Streets Des Moines, Iowa

Mr. Thomas F. Harrington c/o T. H. Harrington P. O. Box 4026, Station Albuquerque, New Mexico

Mr. T. H. Harrington P. O. Box 4026, Station "A" Albuquerque, New Mexico

Mr. Ralph H. McCullough 2001 Gulf Building Houston, Texas

Mrs. Catherine B. McElvain Individually and as Executrix of the Estate of T. H. McElvain, Deceased Box 2148 Santa Fe, New Mexico

Mr. Forrest B. Miller 220 Shelby Street Santa Fe, New Mexico

N.B.S. Corporation c/o Mr. Robert E. Fox, Attorney at Law P. O. Box 1769 Santa Fe, New Mexico

Northwest Production Corporation P. O. Box 1796 El Paso, Texas 79949

Pan American Petroleum Corporation Attention: Mr. T. M. Curtis Security Life Building Denver, Colorado 80202

Mr. H. O. Pool P. O. Box 1585 Scottsdale, Arizona

Mr. Joe Quinn 908 Longwood Loop Mesa, Arizona

Mrs. Omega E. Quinn c/o Langdon Dewey Harrison Trustee for Omega E. Quinn Consolidated Mail Room Box 4075 Holloman AFB, New Mexico

Rincon Oil & Gas Corporation 1126 Mercantile Securities Building Dallas 1, Texas

Mr. M. A. Romero P. O. Box 1906 Santa Fe, New Mexico SAN JUAN 27-5 UNIT Working Interest Owners

Southern Petroleum Exploration, Inc. Attention: Mr. John C. Wright P. O. Box 192
Sistersville, West Virginia

Mr. Robert P. Tinnin P. O. Box 896 Albuquerque, New Mexico

Mrs. Ophelia C. Montoya 4306 Sunningdale N. E. Albuquerque, New Mexico

Mr. Orlando Candelaria 229 Lily Ave. S. E. Albuquerque, New Mexico

Mrs. Mercedes Candelaria Skidmore 1018 Ponder Corpus Christi, Texas

Mr. Pablo Leopoldo Candelaría Blanco, New Mexico

Mrs. Cruzelia C. Montoya Blanco, New Mexico

Mr. J. Fidel Candelaria Aztec, New Mexico

Mr. Donald R. Candelaria Aztec, New Mexico

Mrs. Eulogia C. Candelaria 517 Rast Zia Aztec, New Mexico

Mrs. Eulogia C. Candelaria, Guardian of Paul M. Candelaria, a minor 517 East Zia Aztec, New Mexico

Mrs. Eulogia C. Candelaria, Guardian of Nickie G. Candelaria, a minor 517 East Zia Aztec, New Mexico

El Paso, Texas 79999

June 24, 1966

Mr. John A. Anderson Regional Oil and Gas Supervisor United States Geological Survey Drawer 1857 Roswell, New Mexico

Commissioner of Public Lands State of New Mexico P. O. Box 1148 Santa Fe, New Mexico

Oil Conservation Commission State of New Mexico P. O. Box 2088 Santa Fe, New Mexico

Re: San Juan 27-5 Unit #14-08-001-950
Rio Arriba County, New Mexico
Approval of the FIFTH, SIXTH, SEVENTH,
AND EIGHTH EXPANDED PARTICIPATING
AREAS, DAKOTA FORMATION, Effective
June 1, 1965, July 1, 1965, August 1,
1965, and November 1, 1965

Gentlemen:

The Fifth, Sixth, Seventh, and Eighth Expanded Participating Areas, Dakota Formation, San Juan 27-5 Unit, were approved by the regulatory bodies on the dates set out below:

- 1. United States Geological Survey June 13, 1966
- 2. Commissioner of Public Lands April 18, 1966
- 3. Oil Conservation Commission April 25, 1966

Copies of this letter are being sent to all the working interest owners of the San Juan 27-5 Unit.

Very truly yours,

EL PASO NATURAL GAS COMPANY

HG:GWO:sb

San Juan 27-5, 4.3, 5.0

Harry/Gevertz

Land Department

Supervising Landman



UNITED STATES DEPARTMENT OF THE INTERIOR GEOLOGICAL SURVEY

Drawer 1857 Roswell, New Mexico 88201 540

June 20, 1966

El Paso Natural Gas Company P. O. Box 1492 El Paso, Texas 7999

Attention: Mr. T. W. Bittick

Gentlemen:

The fifth, sixth, seventh, and eighth revisions of the Dakota participating area for the San Juan 27-5 unit agreement, Rio Arriba County, New Mexico, were approved by the Acting Director, Geological Survey, on June 13, 1966, effective as of June 1, July 1, August 1, and November 1, 1965, respectively.

Four approved copies of the application are enclosed. You are requested to furnish the State of New Mexico and any other interested party with appropriate evidence of this approval.

Sincerely yours,

jorg.sga.) CARL C. TRAYWICK

CARL C. TRAYWICK
Acting Oil and Gas Supervisor

cc:
Washington (ltr. only)
Farmington (w/copy appl.)
NMOCC - Santa Fe (ltr. only)
Comr. of Pub. Lands - Santa Fe (ltr. only)

OIL CONSERVATION COMMISSION

P. O. BOX 2088

SANTA FE, NEW MEXICO

540

April 25, 1966

El Paso Natural Gas Company

P. O. Box 1492

El Paso, Texas 79999

Attention: Mr. Harry Gevertz

Re: Fifth, Sixth, Seventh and Eighth

Expansions, Baketa Participating Area, San Juan 27-5 Unit, Rio Arriba County, New Mexico

Gentlemen:

This is to advise that the New Mexico Oil Conservation Commission has this date approved the Fifth, Sixth, Seventh and Eighth Expanded Participating Areas for the Dakota Formation for the San Juan 27-5 Unit, Rio Arriba County, New Mexico, subject to like approval by the United States Geological Survey and the Commissioner of Public Lands of the State of New Mexico.

Seven approved copies of the application are being forwarded to the United States Geological Survey, Roswell, New Mexico.

Very truly yours,

A. L. PORTER, Jr., Secretary-Director

ALP/JEK/og

cc: U. S. G. S. - Roswell

Commissioner of Public Lands Santa Fe, New Mexico

State of New Mexico



Commissioner of Public Lands APR 2 4 17 18 19 19

GUYTON B. HAYS COMMTSSIONER



April 18, 1966

P. O. BOX 1148 SANTA FE, NEW MEXICO

El Paso Natural Gas Company

P. O. Box 1492

El Paso, Texas

Re: San Juan 27-5 Unit Rio Arriba County, New Mexico

ATTENTION: Mr. Harry Geverts

Gentlemen:

The Commissioner of Public Lands approved as of this date the Fifth, Sixth, Seventh and Highth Expanded Participating Areas for the Dakota Formation, San Juan 27-5 Unit, Rio Arriba County, New Mexico, subject to like approval by the United States Geological Survey, and the Oil Conservation Commission

We are handing eight approved copies to the Oil Conservation Commission requesting them to forward to the United States Geological Survey for Consideration.

Very truly yours,

GUYTON B. HAYS CONGUSSIONER OF PUBLIC LANDS

BY: Ted Bilberry, Director Oil and Gas Department

GRH/MMR/s

CC: United States Geological Survey
Roswell, New Mexico
New Mexico Oil Conservation Commission
Santa Fe, New Mexico



El Paso, Texas 79999

APR 14 AN - 13

April 12, 1966

Commissioner of Public Lands State of New Mexico Post Office Box 1148 Santa Fe, New Mexico

Re: San Juan 27-5 Unit, #14-08-001-950
Rio Arriba County, New Mexico
APPLICATION FOR APPROVAL OF THE
FIFTH, SENTH, SEVENTH AND EIGHTH
EXPANEED PARTICIPATING AREAS,
Dakota Formation, Effective
June 1, 1965, July 1, 1965,
August 1, 1965, and November 1, 1965

Gentlemen:

You will find enclosed ten copies of the Fifth, Sixth, Seventh and Eighth Expanded Participating Areas for the Dakots Formation, San Juan 27-5 Unit, together with appropriate exhibits and geological information. If these Fifth, Sixth, Seventh and Eighth Expansions meet with your approval, please execute all copies in the space provided.

Upon such approval we request that you retain two copies for your files and forward the remaining copies to the Oil Conservation Commission for approval. It is then requested that the Oil Conservation Commission forward five copies to the United States Geological Survey for approval.

Very truly yours,

EL PASO NATURAL GAS COMPANY

Original Signage D. NARRY GEVERTZ

Harry Goverts Supervising Landman Land Department

HG:GWO:sb Enclosures

cc: Mr. John A. Anderson
Regional Oil & Gas Supervisor
United States Geological Survey
Drawer 1857
Roswell, New Mexico

cc: Oil Conservation Commission State of New Mexico Post Office Box 2088 Santa Fe, New Mexico

El Paso, Texas 79999

March 31, 1966

Director United States Geological Survey Department of the Interior Washington 25, D. C.

Commissioner of Public Lands State of New Mexico Post Office Box 1148 Santa Fe, New Mexico

Oil Conservation Commission State of New Mexico Post Office Box 2088 Santa Fe, New Mexico

Re: San Juan 27-5 Unit #14-08-001-950
Rio Arriba County, New Mexico
APPLICATION FOR APPROVAL OF THE
FIFTH, SIXTH, SEVENTH AND EIGHTH
EXPANDED PARTICIPATING AREAS,
Dakota Formation, Effective
June 1, 1965, July 1, 1965,
August 1, 1965 and November 1, 1965

Gentlemen:

Pursuant to the provisions of Section 11(b) of the San Juan 27-5 Unit Agreement, #14-08-001-950, approved August 31, 1953, El Paso Natural Gas Company, as Unit Operator, hereby respectfully requests approval of the Fifth, Sixth, Seventh and Eighth Expanded Participating Areas for the Dakota Formation, to wit:

FIFTH EXPANDED PARTICIPATING AREA - Effective June 1, 1965

Description	of Lan	ds				Acres
Township 27	North,	Range	5	West,	N.M.P.M.	
Section 11:	S/2					320.00
Section 14:	A11					640.00
						960.00

The proposed Fifth Expanded Participating Area of the Dakota Formation is predicated upon the determination by El Paso Natural Gas Company, as Unit Operator, that the San Juan 27-5 Unit #98 Well is capable of producing unitized substances in paying quantities from the Dakota Formation. This well is as follows:

The San Juan 27-5 Unit #98 Well is located 1850° from the North line and 1070° from the West line of Section 14, Township 27 North, Range 5 West, N.M.P.M. Said well was spudded on May 25, 1965, and completed on June 20, 1965, at a total depth of 7970°. The Dakota Formation in the intervals between 7692'-7710°, 7811'-7819', 7863° - 7869°, 7884'-7890', 7908'-7914° was treated with a sand-water fracturing process on June 6, 1965. The Dakota Formation was shut-in on June 20, 1965, and after being shut-in for eight (8) days, the Dakota Formation was tested on June 28, 1965, and following a three (3) hour blow-down period gauged 3489 MCFGPD through a 3/4" choke and 4011 MCFGPD by the calculated absolute open-flow method, with a SIPC of 2268 psia and a SIPT of 2406 psia.

SIXTH EXPANDED PARTICIPATING AREA - Effective July 1, 1965

Description of Lands Acres			Acres		
Township 27	North,	Range	5 West,	N.M.P.M.	
Section 12:	S/2				320.00
Section 13:	All				640.00
					960.00

The proposed Sixth Expanded Participating Area of the Dakota Formation is predicated upon the determination by El Paso Natural Gas Company, as Unit Operator, that the San Juan 27-5 Unit #57 Well is capable of producing unitized substances in paying quantities from the Dakota Formation. This well is as follows:

The San Juan 27-5 Unit #57 Well is located 1450° from the North line and 2510° from the West line of Section 13, Township 27 North, Range 5 West, N.M.P.M. Said well was spudded on June 14, 1965, and completed on July 12, 1965, at a total depth of 8152°. The Dakota Formation in the intervals between 7873'-7899°, 7997°-8007', 8051'-8061°, 8073'-8093' was treated with a sand-water fracturing process on June 29 and June 30, 1965. The Dakota Formation was shut-in on July 12, 1965, and after being shut-in for seven (7) days, the Dakota Formation was tested on July 19, 1965, and following a three (3) hour blow-down period gauged 4147 MCFGPD through a 3/4" choke and 5092 MCFGPD by the calculated absolute open-flow method, with a SIPC of 2324 psia and a SIPT of 2409 psia.

SEVENTH EXPANDED PARTICIPATING AREA - Effective August 1, 1965

Description of La	Acres	
Township 27 North	, Range 5 West, N.M.P.M.	
Section 31: W/2		319.08
		319.08

Maria Sa

The proposed Seventh Expanded Participating Area of the Dakota Formation is predicated upon the determination by El Paso Natural Gas Company, as Unit Operator, that the San Juan 27-5 Unit #97 Well is capable of producing unitized substances in paying quantities from the Dakota Formation. This well is as follows:

The San Juan 27-5 Unit #97 Well is located 1000° from the South line and 1000° from the West line of Section 31, Township 27 North, Range 5 West, N.M.P.M. Said well was spudded on July 9, 1965, and completed on July 31, 1965, at a total depth of 7628°. The Dakota Formation in the intervals between 7316°-7320°, 7438°-7446°, 7498°-7502°, 7533°-7537' was treated with a sand-water fracturing process on July 30, 1965. The Dakota Formation was shut-in on August 1, 1965, and after being shut-in for ten (10) days, the Dakota Formation was tested on August 11, 1965, and following a three (3) hour blow-down period gauged 2546 MCFGPD through a 3/4" choke and 2753 MCFGPD by the calculated absolute open-flow method, with a SIPC of 2503 psia and a SIPT of 1117 psia.

EIGHTH EXPANDED PARTICIPATING AREA - Effective November 1, 1965

Description	Acres	
Township 27	North, Range 5 West, N.M.P.M.	
Section 1:	S/2	320.00
Section 2:	S/2	320.00
Section 11:	N/2	320.00
Section 12:	N/2	320.00
		1,280.00

The proposed Eighth Expanded Participating Area of the Dakota Formation is predicated upon the determination by El Paso Natural Gas Company, as Unit Operator, that the San Juan 27-5 Unit #99 Well is capable of producing unitized substances in paying quantities from the Dakota Formation. This well is as follows:

The San Juan 27-5 Unit #99 Well is located 1150° from the North line and 790° from the East line of Section 11, Township 27 North, Range 5 West, N.M.P.M. This well was spudded on October 17, 1965, and completed on November 5, 1965, at a total depth of 8838°. The Dakota Formation in the intervals between 8553'-8585', 8664'-8678', 8716°-8724°, 8737'-8754' was treated with a sand-water fracturing process on November 4, 1965. The Dakota Formation was shutin on November 15, 1965, and after being shut-in for fifteen (15) days, the Dakota Formation was tested on November 30, 1965, and following a three (3) hour blow-down period gauged 3589 MCFGPD through a 3/4" choke and 4174 MCFGPD by the calculated absolute open-flow method, with a SIPC of 2511 psia and a SIPT of 2505 psia.

In support of this application, the following listed Exhibits are made a part hereof:

EXHIBIT "A"

Ownership map reflecting the boundaries of the unit and the Fifth, Sixth, Seventh and Eighth Expanded Participating Areas of the Dakota Formation within the San Juan 27-5 Unit.

EXHIBIT "B"

Geological Report on the Fifth, Sixth, Seventh and Eighth Expanded Participating Areas of the Dakota Formation within the San Juan 27-5 Unit.

EXHIBIT "C"

Plate No. 1: San Juan 27-5 Dakota Structure Map. Plate No. 2: San Juan 27-5 Dakota Isopach Map.

EXHIBIT "D"

Table 1: Dakota production and deliverability.

Attached hereto are Schedules VI, VII, VIII and IX that show the proposed Fifth, Sixth, Seventh and Eighth Expanded Participating Areas for the Dakota Formation in the San Juan 27-5 Unit Area. These schedules describe the Expanded Participating Areas, show the percentage of unitized substances allocated to each unitized tract, and the percentage of ownership in each tract.

If these Fifth, Sixth, Seventh and Eighth Expanded Participating Areas of the Dakota Formation meet with your approval, please indicate such approval in the space provided below and return an approved copy hereof for our files.

Copies of this letter are being sent to the working interest owners shown on the attached sheet.

Very truly yours,

EL PASO NATURAL GAS COMPANY

T W D4

Manager

Land Department

TWB:GWO:sb

Enclosures

APPROVED:		DATE:
	Director, United States Geological Survey Subject to like approval by the appropriate State Officials.	
APPROVED:	Commissioner of Public Lands	DATE:
	Subject to like approval by the Unites States Geological Survey and the Oil Conservation Commission.	
APPROVED:	Oil Conservation Commission Subject to like approval by the United States	DATE: Gril 25,1460

The foregoing approvals are for the Fifth, Sixth, Seventh and Eighth Expanded Participating Areas of the Dakota Formation, San Juan 27-5 Unit #14-08-001-950, Rio Arriba County, New Mexico.

Geological Survey and the Commissioner of

Public Lands.

540

October 13, 1965

Pan American Petroleum Corporation Security Life Building Denver, Câlorado

> Re: San Juan 27-5 Unit Rio Arriba County, New Mexico

Attention: Mr. T. M. Curtis

Gentlemen:

Reference is made to your letter of October 1, 1965, which transmitted one copy of a Designation of Sub-Operator.

El Paso Natural Gas Company as Unit Operator of the San Juan 27-5 Unit, designates Pan American Petroleum Corporation as Sub-Operator for the N/2 of Section 11, Township 27 North, Range 5 West.

This designation is limited to a period of three months (3) from September 14, 1965 and is for the sole purpose of drilling a Dakota well designated as Well No. 99.

This designation and acceptance of Agent from El Paso Natural Gas Company in no way relieves El Paso Natural Gas Company of its respondibility as Unit Operator of the San Juan 27-5 Unit, Rio Arriba County, New Mexico. Pan American Petroleum Corporation Security Life Building Denver, Colorado October 13, 1965

Very truly yours,

GUYTON B. HAYS CONTISSIONER OF PUBLIC LANDS

BY:

Ted Bilberry, Director Odl and Gas Department

MMR/e

United States Geological Survey Post Office Drawer 1857 Roswell, New Mexico

New Mexico Oil Conservation Commission Post Office Box 2088 Santa Fe, New Mexico FORM 1357 6-65

PRODUCING DEPARTMENT H. T. HUNTER

DIVISION PRODUCTION
MANAGER

PAN AMERICAN PETROLEUM CORPORATION

SECURITY LIFE BUILDING

DENVER, COLORADO 80202

% A Oct 6

DISTRICT SUPERINTENDENTS
W. M. JONES
A. E. PIPER
T. M. CURTIS

October 1, 1965

File: SGB-1328-416

Re: Designation of Sub-Operator San Juan 27-5 Unit Well No. 99

1 4 1

United States Geological Survey (3) P. O. Drawer 1857 Roswell, New Mexico

New Mexico Oil Conservation Commission P. O. Box 2088 Santa Fe, New Mexico

Commissioner of Public Lands State of New Mexico Land Office Building Santa Fe, New Mexico

El Paso Natural Gas Company P. O. Box 1492 El Paso, Texas

Gentlemen:

Attached are the indicated number of copies of a fully executed instrument entitled "Designation of Sub-Operator" by which El Paso Natural Gas Company designates Pan American Petroleum Corporation as sub-operator to drill a Dakota well in the NE/4 of Section 11 -T27N - R5W, Rio Arriba County, New Mexico. This well is located on land committed to the San Juan 27-5 Unit agreement under which El Paso Natural Gas Company is operator.

Yours very truly,

PAN AMERICAN PETROLEUM CORP.

T. M. Curtis

District Production Superintendent

DESIGNATION OF SUB-OPERATOR

WHEREAS, Operator is Unit Operator for the San Juan 27-5 Unit, No. 14-08-001-950, Rio Arriba County, New Mexico; and

WHEREAS, Sub-Operator desires to drill a Dakota well on the following-described land pursuant to the provisions of Section thirteen (13) of the San Juan 27-5 Unit Agreement:

San Juan 27-5 Unit No. 99 Dakota Well N/2 Sec. 11, T-27-N, R-5-W, N.M.P.M.

WHEREAS, the above-described land is committed to the terms and conditions of the San Juan 27-5 Unit Agreement and San Juan 27-5 Unit Operating Agreement; and

WHEREAS, Sub-Operator has been furnished Notice of Operator's election not to drill the said Dakota well as Unit Operator under the terms of the San Juan 27-5 Unit Agreement; and

WHEREAS, Sub-Operator has requested the Operator execute this Designation in order that said Dakota well may be drilled by Sub-Operator.

NOW, THEREFORE, in order to permit Pan American Petroleum Corporation to drill the above-described Dakota well, El Paso Natural Gas Company, as Unit Operator of the San Juan 27-5 Unit, hereby designates Pan American Petroleum Corporation as Sub-Operator for the sole and only purpose of drilling the said Dakota well on the above-described land pursuant to Section thirteen (13) of the San Juan 27-5 Unit Agreement.

Sub-Operator indicates its acceptance of this Designation by placing its signature in the space provided below and agrees to drill, complete and/or plug and abandon said Dakota well as a reasonable and prudent operator in accordance with the terms and conditions of the San Juan 27-5 Unit Agreement and the San Juan 27-5 Unit Operating Agreement and also agrees to the following conditions:

- 1. Unit Operator's representative shall approve all casing programs and equipment specifications prior to the drilling of any well.
- 2. Notify Operator when drilling operations are commenced.
- 3. Furnish Operator with complete daily driller's tour report, Sub-Operator's expense.
- 4. Furnish Operator with daily reports by telephone call or telegram at Sub-Operator's expense, as to the formation or formations penetrated during the previous day's drilling, the depth at which each formation is encountered, and the depth at which the report is made.
- 5. Allow representatives of Operator access to the derrick floor at all times.
- 6. Notify Operator of intentions to core, drill stem test or run well surveys in sufficient time to enable Operator's representatives to be present.
- 7. Adequately test and/or core all possible productive formations to the satisfaction of Operator upon request.
- 8. Have any core having shows of oil or gas analyzed by a competent core analysis laboratory, and have such laboratory send three preliminary copies and three final copies of the analysis report to Operator.
- 9. Furnish Operator three field prints and five final prints of all well surveys made during drilling or upon completion of the well.
- 10. Furnish Operator a representative and adequate cut of all cores and ditch samples taken during the drilling of a well.
- 11. Provide Operator with copies of drilling time records, hole deviation tests and all records required by the governmental agencies having jurisdiction of the well.
- 12. Notify Operator of any intention to plug and abandon the well and allow Operator forty-eight (48) hours in which to concur.
- 13. Sub-Operator shall carry and pay for and file with Operator for its approval proper and acceptable evidence of the following insurance:
 - a. Workmen's Compensation and/or Employer's Liability Insurance which shall comply with the laws of the State in which this agreement is to be performed and shall cover all of its employees engaged in the activities to be performed under this agreement.
 - b. Automobile Public Liability Insurance with not less than \$100/300,000.00 limits covering bodily injury and death, and property damage with a limit of not less than \$50,000.00 to cover all automotive equipment used in connection with performance of this agreement.
 - c. Public Liability Insurance covering activities performed under this agreement with bodily injury and death limits of \$100,000.00 as to any one person and \$300,000.00 as to any one accident. Property Damage Insurance with limits of \$50,000.00

- 14. Furnish the United States Geological Survey and the Oil Conservation Commission of the State of New Mexico all proper and necessary reports and well data in the required numbers and time period as specified by the United States Geological Survey and the Oil Conservation Commission of the State of New Mexico, with a copy to Operator at the addresses hereinafter provided.
- 15. Provide the Commissioner of Public Lands of the State of New Mexico with copies of all reports and other well data submitted in accordance with the preceding paragraph.

All notices, samples, or other information required to be furnished shall be sent to:

El Paso Natural Gas Company Post Office Box 1492 El Paso, Texas Attention: Land Department

With copies to: El Paso Natural Gas Company Post Office Box 990 Farmington, New Mexico Attention: Area Exploration Manager

Sub-Operator shall comply with all applicable laws, rules and regulations of any governmental authority having jurisdiction over operations performed under this Designation, and shall indemnify, protect and hold Operator harmless from and against any and all claims, demands or causes of action for injuries or death to persons or damage to property occurring in connection with or in any manner incident to operations conducted by the Sub-Operator hereunder.

Sub-Operator and Operator agree that Sub-Operator shall drill and complete or plug and abandon the subject Dakota well pursuant to the provisions of the San Juan 27-5 Unit Operating Agreement.

The drilling of the said Dakota well is subject to approval by the Oil Conservation Commission of the State of New Mexico as to privately owned lands, the Commissioner of Public Lands of the State of New Mexico as to State lands, and the Supervisor of the United States Geological Survey, Roswell, New Mexico, as to Federal and/or Indian lands.

THIS DESIGNATION shall be effective for a period of time not to exceed three (3) months from the date hereof, or until said Dakota test is completed and/or plugged and abandoned, whichever is the sooner.

THIS DESIGNATION is personal and cannot be assigned in whole or in part by Sub-Operator without the written consent of Operator having first been obtained.

IN WITNESS WHEREOF, this Designation is executed as of the day and year first hereinabove written.

OPERA	TOR
--------------	-----

EL PASO NATURAL GAS COMPANY

	SUB-OPERATOR
ATTEST:~	PAN AMERICAN PETROLEUM CORPORATION
	By Charles 131
Assistant Secretary	Attorney in Fact
STATE OF TEXAS)	
COUNTY OF EL PASO)	
The foregoing instrument was a of <u>leglembe</u> , 1965, by SAM SMI GAS COMPANY, a Delaware corporation, on	cknowledged before me this Aday TH, Attorney in Fact for EL PASO NATURAL behalf of said corporation.
ELOISE BUSSE Notary Public is and for El Paso County, Texas My Commission Expires June 1, 1967	Clase Julic
My commission expires June 1, 1967.	
STATE OF TEXAS	
COUNTY OF COUNTY OF COUNTY	
The foregoing instrument was a of, 1965, by	Attorney in Fact for PAN
	Notary Public
My commission expires	

El Paso, Texas

August 17, 1965

540

Mr. John A. Anderson Regional Oil and Gas Supervisor United States Geological Survey Drawer 1857 Roswell, New Mexico

Commissioner of Public Lands State of New Mexico P. O. Box 1148 Santa Fe, New Mexico

Oil Conservation Commission State of New Mexico P. O. Box 2088 Santa Fe, New Mexico

> Re: San Juan 27-5 Unit, #14-08-001-950 Rio Arriba County, New Mexico 1965 DRILLING PROGRAM

Gentlemen:

The 1965 Drilling Program for the San Juan 27-5 Unit was approved by the regulatory bodies on the following dates:

- 1. United States Geological Survey June 15, 1965
- Commissioner of Public Lands,State of New Mexico May 24, 1965
- 3. Oil Conservation Commission, State of New Mexico - August 11, 1965

Copies of this letter are being sent to all working interest owners of the San Juan 27-5 Unit.

Very truly yours,

Harry Gevertz Regional Landman Land Department

HG:GWO:rr

OIL CONSERVATION COMMISSIA

P. O. BOX 2088

SANTA FE, NEW MEXICO

から

August 11, 1965

El Paso Matural Gas Company

P. O. Box 1492

Bl Paso, Texas

Attention: Mr. Sam Smith

Re: 1965 Drilling Program
San Juan 27-5 Unit,
Rio Arriba County, New Mexico

Gentlemen:

This is to advise that the New Mexico Oil Conservation Commission has this date approved the 1965 Drilling Program for the San Juan 27-5 Unit, Rio Arriba County, New Mexico, subject to like approval by the United States Geological Survey and the Commissioner of Public Lands of the State of New Mexico.

One approved copy of the program is returned herewith.

Very truly yours,

A. L. PORTER, Jr., Secretary-Director

ALP/IRT/og

oc: United States Geological Survey Drawer 1857 Roswell, New Mexico 8891

> Commissioner of Public Ands Santa Fe, New Mexico

ILLEGIBLE

El Paso, Texas 79999

August 3, 1965

Oil Conservation Commission State of New Mexico Post Office Box 2088 Santa Fe, New Mexico

> Re: San Juan 27-5 Unit #14-08-001-950 Rio Arriba County, New Mexico

> > 1965 DRILLING PROGRAM

Gentlemen:

It does not appear that we have received your approval of the 1965 Drilling Program for the San Juan 27-5 Unit. If this Program meets with your approval, we would appreciate your returning an approved copy of this Drilling Program for our files.

Very truly yours

Harry Gevertz Regional Landman

Land Department

HG:GWO:rr

SJ 27-5, 5.0 & 3.0

El Paso Natural Gas Company El Paso, Texas

July 30, 1965

Mr. John A. Anderson Regional Oil and Gas Supervisor United States Geological Survey Drawer 1857 Roswell, New Mexico

Commissioner of Public Lands State of New Mexico P. O. Box 1148 Santa Fe, New Mexico

Oil Conservation Commission State of New Mexico P, O. Box 2088 Santa Fe, New Mexico

Re: San Juan 27-5 Unit #14-08-001-950
Rio Arriba County, New Mexico
Approval of the FOURTH EXPANDED
PARTICIPATING AREA, DAKOTA FORMATION
Effective January 1, 1965

Gentlemen:

The Fourth Expanded Participating Area, Dakota Formation, San Juan 27-5 Unit was approved by the regulatory bodies on the dates set out below:

- 1. United States Geological Survey July 21, 1965
- 2. Commissioner of Public Lands May 24, 1965
- 3. Oil Conservation Commission May 25, 1965

Copies of this letter are being sent to all the working interest owners of the San Juan 27-5 Unit.

Very truly yours,

Harry Gevertz
Regional Landman
Land Department

HG:GWO:kf



UNITED STATES DEPARTMENT OF THE INTERIOR

GEOLOGICAL SURVEY

Drawer 1857 Roswell, New Mexico 88201 82 11 53 17 53 1765

El Paso Natural Cas Company

P. G. Box 1492

El Paso, Texas

Astension: Mr. T. W. Bittick

Jantlemen:

The Sourth revision of the Dakota participating area for the San Juan 27-5 unit agreement, Rio Arriba County, New Mexico, was approved on July 21, 1965, by the Acting Director, Geological Survey, effective as of Jenuary 1, 1965.

One approved copy of the application is enclosed. You are requested to furnish the State of New Mexico and any other interested party with appropriate evidence of this approval.

Sincerely yours.

(Orig.Sgd.) CARL C. TRAYWICK

CARL C. TRAYMICK Acting Oil and Gas Supervisor

cc:

Washington (ltr. only)
BLM-Santa Fe (w/cy appln.)
Farmington (w/cy appln.)
MMOCC-Santa Fe (ltr. only)
Com. of Pub. Lands-Santa Fe (ltr. only)



UNITED STATES DEPARTMENT OF THE INTERIOR GEOLOGICAL SURVEY

Brown 1857 Newell, Mar Harico 88201

June 22, 1965

540

Pan American Patrolom Corpotation P. C. Son 480 Farmington, How Marica

Attention: Mr. L. C. Speer, Jr.

Gentlement

Your latter of June 9 transmits thron copies of an instrument entitled, "Designation of Sub-Openator" by which El Reso Retural Gos Company, as unit operator of the Son June 27-5 unit, Rio Arribe County, Nor Hesion, designates for Assertant Petroleum Corporation on sub-operator for the sole purpose of drilling unit well No. 57 or a Dekote test in the Ng son, 13, 2, 27 No. 2, 5 No. X-M.F.M.

The "Designation of Sub-Operator" is eccepted as a "Designation of Agent" from El Sume Noteral Gas Company. Buth ecceptance does not relieve El Sume of its responsibility as unit operator to assume operation of may well on the show-described land that is determined to be qualified for inclusion in a participating area.

Sincerely years,

(SRIG. SGD) BILLY J SHOGER

MILLY J. HHOGER Acting Oil and One Supervisor

ac:

El Pase Natural dus Company P. O. Box 1492

El Peso, Temas

Washington (w/cy desig.)
REM, Sents Fe (w/cy desig.)
Fermington (w/cy desig.)
Com. of Pub. Lands (ltr. only)
HMOCC, Sents Fe (ltr. only)

ILLEGIBLE

Drawer 1857 Roswell, New Mexico 88201

June 15, 1965

El Paso Natural Gas Company P. O. Box 1492 El Paso, Texas

Attention: Mr. Sam Smith

Gontlemen:

Your 1965 plan of development dated May 10, 1965, for the San Juan 27-5 unit area, Rio Arriba County, New Mexico. proposing the drilling of three Dakota fermation wells, has been approved on this date subject to like approval by the appropriate State officials.

Two approved copies of the plan are enclosed.

Sincerely yours,

(ORIG. SEP.) JOHN A. ANDERSON

JOHN A. ANDERSON Regional Oil & Gas Supervisor

ec:

Washington (w/cy of plan) Farmington (w/cy of plan) NMOCC - Santa Fe (ltr. only) / Com. of Pub. Lands - Santa Fe (ltr. only) 6HU = =

June 10, 1965

El Paso Matural Gas Company

P. O. Box 1492

El Paso, Texas

No: Sam Juan 27-5 Unit Rio Azziba County, New Mexico Designation of Sub-Operator

Gentlemen:

This will acknowledge receipt of designation of Pan American Petroleum Corporation as Sub-Operator for the San Juan 27-5 Unit, as applies to the No. 57 well, Masin Dakotz Pool, located in the North Half of Section 13, Township 27 North, Range 5 West, Rio Arriba County, New Mexico. This instrument has been appropriately filed. Wader the terms of the Unit Agreement, this designation does not relieve the Unit Operator of any of the obligations provided for in the Unit Agreement.

Very truly yours,

GUYTON B. HAYS COMMISSIONER OF PUBLIC LANDS

(Mr.) Ted Bilberry, Director Oil and Gas Department

GEE/1907/d

661

Pen American Petroloum Corporation P. O. Box 460, Parmington, New Muxico Attention: Mr. L. O. Spear, Jr.

United States Geological Survey

New Mexico Cil Conservation Commissir | LLEGIBLE
P. O. Box 2008, Santa Pe, New Marriso | LLEGIBLE

FORM 470 2-57

PAN AMERICAN PETROLEUM CORPORATION

P. O. Box 480, Farmington, New Mexico June 9, 1965

File:

H-385-400.1

Subject: Besignation of Sub-Operator

Sam Jame 27-5 Unit No. 57 Well

Basin Bakets Pool

Rio Arriba Sounty, New Mexico

United States Geological Survey (3) P. Q. Prawer 1857 Moswell, New Mexico

State Land Commissioner (2) State of New Mexico Land Office Building Seate Pe, New Mexico

New Maxico Oil Conservation Commission (1) P. O. Box 2068 Sents Fe, New Mexico

El Paco Hatural Gas Company (1) P. O. Box 1492

El Peso. Texas

Gentlemen:

Please find etteched the indicated number of copies of an instrument entitled Designation of Sub-Operator which designates Fan American Petroleum Corporation the Sub-Operator for the purpose of drilling San Juan 27-5 Unit No. 57 well, Basin Dakota Pool, in the M/2 of Section 13, T-27-H, R-5-W, Rio Arribe County, Now Mexico. This instrument has been fully executed by both El Paso Matural Gas Company as Unit Operator and by Pan American Petroloum Corporation as the designated Sub-Operator.

Yours very truly.

PAN AMERICAN PRINCIPUM CORPORATION

L. Q. Speer, Jr. Ares Superintendent

GHE: en Attach.

ILLEGIBLE

DESIGNATION OF SUB-OPERATOR

THIS DESIGNATION is made and entered into this 3 day of _______,

1965, by and between EL PASO NATURAL GAS COMPANY, a Delaware corporation, whose

address is Post Office Box 1492, El Paso, Texas 79999, hereinafter sometimes referred

to as "Operator" and PAN AMERICAN PETROLEUM CORPORATION, a Delaware corporation,

whose address is Oil and Gas Building, Post Office Box 1410, Fort Worth, Texas,

hereinafter sometimes referred to as "Sub-Operator";

WHEREAS, Operator is Unit Operator for the San Juan 27-5 Unit, No. 14-08-001-950, Rio Arriba County, New Mexico; and

WHEREAS, Sub-Operator desires to drill a Dakota well on the following-described land pursuant to the provisions of Section thirteen (13) of the San Juan 27-5 Unit Agreement:

San Juan 27-5 Unit No. 57 Dakota Well N/2 Sec. 13, T-27-N, R-5-W, N.M.P.M.

WHEREAS, the above-described land is committed to the terms and conditions of the San Juan 27-5 Unit Agreement and San Juan 27-5 Unit Operating Agreement;

WHEREAS, Sub-Operator has been furnished Notice of Operator's election not to drill the said Dakota well as Unit Operator under the terms of the San Juan 27-5 Unit Agreement; and

WHEREAS, Sub-Operator has requested the Operator execute this Designation in order that said Dakota well may be drilled by Sub-Operator.

NOW, THEREFORE, in order to permit Pan American Petroleum Corporation to drill the above-described Dakota well, El Paso Natural Gas Company, as Unit Operator of the San Juan 27-5 Unit, hereby designates Pan American Petroleum Corporation as Sub-Operator for the sole and only purpose of drilling the said Dakota well on the above-described land pursuant to Section thirteen (13) of the San Juan 27-5 Unit Agreement.

Sub-Operator indicates its acceptance of this Designation by placing its signature in the space provided below and agrees to drill, complete and/or plug and abandon said Dakota well as a reasonable and prudent operator in accordance with the terms and conditions of the San Juan 27-5 Unit Agreement and the San Juan 27-5 Unit Operating Agreement and also agrees to the following conditions:

- Unit Operator's representative shall approve all casing programs and equipment specifications prior to the drilling of any well.
 Notify Operator when drilling operations are commenced.
 - 2. Roully operator when diffiling operations are commenced.
 - 3. Furnish Operator with complete daily driller's tour report, at Sub-Operator's expense.
 - 4. Furnish Operator with daily reports by telephone call or telegram at Sub-Operator's expense, as to the formation or formations penetrated during the previous day's drilling, the depth at which each formation is encountered, and the depth at which the report is made.
 - 5. Allow representatives of Operator access to the derrick floor at all times.
 - 6. Notify Operator of intentions to core, drill stem test or run well surveys in sufficient time to enable Operator's representatives to be present.
 - 7. Adequately test and/or core all possible productive formations to the satisfaction of Operator upon request.
 - 8. Have any core having shows of oil or gas analyzed by a competent core analysis laboratory, and have such laboratory send three preliminary copies and three final copies of the analysis report to Operator.
 - 9. Furnish Operator three field prints and five final prints of all well surveys made during drilling or upon completion of the well.
- 10. Permit Operator, at its cost and for its sole use, including full rig time, to make any additional surveys, including a geophysical velocity survey as it may desire.
- 11. Furnish Operator a representative and adequate cut of all cores and ditch samples taken during the drilling of a well.
- 12. Provide Operator with copies of drilling time records, hole deviation tests and all records required by the governmental agencies having jurisdiction of the well.
- 13. Notify Operator of any intention to plug and abandon the well and allow Operator forty-eight (48) hours in which to concur.
- 14. Sub-Operator shall carry and pay for and file with Operator for its approval proper and acceptable evidence of the following insurance:
 - a. Workmen's Compensation and/or Employer's Liability Insurance which shall comply with the laws of the State in which this agreement is to be performed and shall cover all of its employees engaged in the activities to be performed under this agreement.
 - b. Automobile Public Liability Insurance with not less than \$100/300,000.00 limits covering bodily injury and death, and property damage with a limit of not less than \$50,000.00 to cover all automotive equipment used in connection with performance of this agreement.
 - c. Public Liability Insurance covering activities performed under this agreement with bodily injury and death limits of \$100,000.00 as to any one person and \$300,000.00 as to any one accident. Property Damage Insurance with limits of \$50,000.00.

- 15. Furnish the United States Geological Survey and the Oil Conservation Commission of the State of New Mexico all proper and necessary reports and well data in the required numbers and time period as specified by the United States Geological Survey and the Oil Conservation Commission of the State of New Mexico, with a copy to Operator at the addresses hereinafter provided.
- 16. Provide the Commissioner of Public Lands of the State of New Mexico with copies of all reports and other well data submitted in accordance with the preceding paragraph.

All notices, samples, or other information required to be furnished shall be sent to:

El Paso Natural Gas Company Post Office Box 1492 El Paso, Texas Attention: Land Department

With copies to: El Paso Natural Gas Company Post Office Box 990 Farmington, New Mexico Attention: Area Exploration Manager

Sub-Operator shall comply with all applicable laws, rules and regulations of any governmental authority having jurisdiction over operations performed under this Designation, and shall indemnify, protect and hold Operator harmless from and against any and all claims, demands or causes of action for injuries or death to persons or damage to property occurring in connection with or in any manner incident to operations conducted by the Sub-Operator hereunder.

Sub-Operator and Operator agree that Sub-Operator shall drill and complete or plug and abandon the subject Dakota well pursuant to the provisions of the San Juan 27-5 Unit Operating Agreement.

The drilling of the said Dakota well is subject to approval by the Oil Conservation Commission of the State of New Mexico as to privately owned lands, the Commissioner of Public Lands of the State of New Mexico as to State lands, and the Supervisor of the United States Geological Survey, Roswell, New Mexico, as to Federal and/or Indian lands.

THIS DESIGNATION shall be effective for a period of time not to exceed three (3) months from the date hereof, or until said Dakota test is completed and/or plugged and abandoned, whichever is the sooner.

THIS DESIGNATION is personal and cannot be assigned in whole or in part by Sub-Operator without the written consent of Operator having first been obtained.

IN WITNESS WHEREOF, this Designation is executed as of the day and year first hereinabove written.

	OPERATOR
	EL PASO NATURAL GAS COMPANY
	By Mill Attorney in Fact
ASSISTANT Secretary	PAN AMERICAN PETROLEUM CORPORATION By Attorney in Fast
STATE OF TEXAS)) COUNTY OF EL PASO)	
The foregoing instrument was a of, 1965, by SAM SMITH, A GAS COMPANY, a Delaware corporation, on	ttorney in Fact for EL PASO NATURAL
My commission expires June 1, 1965.	Notary Public ELOISE BUSSE Notary Public in and for El Paso County, Texas My Commission Expires June 1, 1965
STATE OF TEXAS) COUNTY OF XXX)	
The foregoing instrument was a of, 1965, by, 1965, by	, Attorney in Fact for PAN re corporation, on behalf of said

OIL CONSERVATION COMMISSION

P. O. BOX 2088

SANTA FE, NEW MEXICO

540

May 28, 1965

El Paso Natural Gas Company

P. O. Box 1492

El Paso, Texas

Attention: Mr. T. W. Bittick

Re: Fourth Expanded Participating Area, Dakota Formation, San Juan 27-5 Unit, Rio Arriba County, New Mexico

Gentlemen:

This is to advise that the New Mexico Oil Conservation Commission has this date approved the Fourth Expansion of the Dakota Participating Area for the San Juan 27-5 Unit, Rio Arriba County, New Mexico, subject to like approval by the United States Geological Survey and the Commissioner of Public Lands of the State of New Mexico.

Five approved copies of the application are being forwarded to the United States Geological Survey, Roswell, New Mexico.

Very truly yours,

A. L. PORTER, Jr., Secretary-Director

ALP/JEK/og

cc: Commissioner of Public Lands - Santa Fe United States Geological Survey - Roswell

540

May 24, 1965

El Paso Matural Gas Company

P. O. Box 1492

El Paso, Texas

Attention: Mr. T. W. Bittick

No: San Juan 27-5 Unit Rio Arriba County, New Mexico Well No. 84 SE/4 SW/4 Sec. 3-T27H-RSW

Gentlemen:

Your letter of April 29, 1963, commercing San Juan 27-5 Unit Well No. 84 states that you believed the potential of this well was inconclusive for the purpose of making a commercial or non-commercial determination at that time and that you planned to wait for sufficient production data before making your determination.

Perhaps we have failed to receive your determination on this well as it would seem there has been sufficient time in which to come to a determination. Please advise us as to the present status of Well No. 84.

Very truly yours,

GUYYON B. MAYS CONGUSSIONER OF PUBLIC LANDS

BY:

(Mr.) Ted Bilberry, Director Oil and Gas Department

GBH/MIR/d

ec:

United States Geological Survey
P. O. Drawer 1857
Reswell, New Mexico
Attention: Nr. John A. Anderson

Oil Conservation Commission P. O. Box 2088, Santa Fe, New Mexico ILLEGIBLE

May 24, 1965

1. 1 har 25 milio

El Paso Matural Gas Company

P. O. Box 1492

El Paso, Texas

Attention: Mr. T. W. Bittick

Re: San Juan 27-5 Unit
Rio Arriba County, New Mexico
Fourth Expanded Participating Area
Dakota Formation

Gentlemen:

The Commissioner of Public Lands approves as of May 24, 1965, your Application for the Fourth Expanded Participating Area, Dakota Formation, effective January 1, 1965. This proposed Fourth Expanded Participating Area is predicated upon the determination that San Juan 27-5 Unit Well Ho. 96 is capable of producing unitized Substances in paying quantities from the Dakota Formation.

We are handing these applications along with a copy of this letter to the Oil Conservation Commission for their approval with the request that they forward them to the United States Geological Survey for their approval and return to you.

Very truly yours,

GUYTON B. HAYS CONGISSIONER OF PUBLIC LANDS

BY:

(Mr.) Ted Bilberry, Director
Oil and Gas Department

ical Survey
oswell, New Mexico
John A. Anderson
mission
a Fe, New "

GBH/MMR/d

CC:

United States Geological Survey
P. O. Drawer 1857, Roswell, New Mexico
Attention: Mr. John A. Anderson
Oil Conservation Commission
P. O. Box 2008, Santa Fe, New Mexico
(w/Enclosures)

May 24, 1965

El Pase Estural Gas Company

P. O. Box 1492

El Paso, Texas

Attention: Mr. T. W. Bittick

Re: Sen Juan 27-5 Unit Rio Arriba County, New Mexico 1965 Drilling Program

Gentlemen:

The Commissioner of Public Lands approves as of May 24, 1965, your 1965 Drilling Program for San Juan 27-5 Unit area, Rio Arriba County, New Mexico. This program provides for the drilling of a Dakota well in the West Half of Section 31, Township 27 North, Range 5 West, by the Operator.

In addition to this well, Operator has designated Pen American Petroleum Corporation as Sub-operator for a Dakota well to be located in the West Half of Section 14, Township 27 North, Range 5 West. We have not received a designation of Sub-operator for Pan American Petroleum Corporation for the San Juan 27-5 Unit No. 57 Well, which is to be located in the Morth Half of Section 13, Township 27 North, Range 5 West.

We are returning one approved copy of this drilling program.

Very truly yours,

GUYTON B. HAYS COMMISSIONER OF PUBLIC LANDS

BY:

(Mr.) Ted Bilberry, Director Oil and Gas Department

GBH/MMR/d Enclosures

ce i

United States Geological Survey Oil Conservation Commission





UNITED STATES DEPARTMENT OF THE INTERIOR GEOLOGICAL SURVEY

Danmer 1857 Romanil, New Herico 88201 540

May 21, 1965

Par American Petroleum Componetion P. O. Bos 480 Parsington, New Mexico

Attention: Mr. T. H. Ourtle

Contlemen:

Your letter of May 18 transmits three copies of an instrument entitled, "Designation of Sub-Garator" by which El Paso Motoral Cao Corporay, as unit operator of the San Juan 27-5 unit, Rio Arriba County, New Mexico, designates Fan American Patroleum Corporation as sub-operator for the sole surpose of drilling unit well So. 98 as a Delagas test well in the We sec. 14, T. 27 N., S. 5 V.,

The "Designation of Sub-Operator" is accepted as a "Designation of Agent" from El Pour Natural Cos Coopeny. Such acceptance does not relieve El Pour Natural Cos Coopeny of its responsibility as unit operator to assume operation of any well on the above-described land that is determined to be qualified for inclusion in a participating error.

Sincerely yours.

(ORIG. SGD.) JOHN A. ANDERSON

JOHN A. ANDERSON
Regional Oil and Gas Reportager

001

El Paso Saturni Osa Corpour

P. G. Box 1492

Cl Peso, Teams

Washington (w/cy deaig.)
BLM, Sants Fe (w/cy deaig.)
Farmington (w/cy deaign.)
Com. of Pub. Lands (ltr. only)
MMOCC, Santa Fe (ltr. only)



540

May 20, 1965

Pan American Petroleus Corporation P. O. Box 480 Farmington, New Mexico

Attention: Mr. T. M. Curtis

Re: San Jean 27-5 Unit Rio Arriba County, New Mexico

Gentlemen:

This will acknowledge receipt of designation of Pan American Petroleum Corporation as Sub-operator for the San Juan 27-5 Unit, as applies to the Dakota Well located in the West Half of Section 14, Township 27 Morth, Range 5 West, Rio Arriba County, New Mexico. This instrument has been appropriately filed.

Very truly yours,

GUYTON B. HAYS COMMISSIONER OF PUBLIC LANDS

BY:

(Mr.) Ted Bilberry, Director Oil and Gas Department

GBH/MMR/d

ee ı

El Paso Matural Gas Company P. O. Box 1492, El Paso, Texas

United States Geological Survey
P. O. Drawer 1857, Roswell, New Mexico
Attention: Mr. John A. Anderson

Oil Conservation Commission P. O. Box 2008, Santa Fe, New Mexico

ILLEGIBLE

FORM 470 2-57

PAN AMERICAN PETROLEUM CORPORATION

P. O. Box 480, Farmington, New Mexico May 18, 1965

File:

H-334-400.1

Subject: Designation of Sub-Operator Son Juan 27-5 Unit Well No. 98

Basin Baketa Field

Rio Arriba County, New Mexico

U. S. Geological Survey (3) P. G. Drawer 1857 Bossell, New Mexico

Countsaioner of Public Lands State of Now Mexico Lond Office Building Santa Po. Nov Muxico

How Mexico Oil Conservation Commission P. C. Box 2088 Santa Pe. How Mexico

El Page Maturel Gas Company

P. G. Now 1492 El Paso, Tomas

Gentlemen:

Attached are the indicated number of copies of a fully executed instrument entitled "Besignation of Sub-Operator" by which Il Paso Matural Gas Company designates Pen American Petroleum Corperation as Sub-Operator to drill a Baketa well in the W/2 of Section 14, T-25-H, R-5-W, Mie Arriba County, Now Mexico. This well is located on land committed to the San Juan 27-5 Wait Agreement under which R1 Page Matural Cas Company is operator.

Yours very truly,

PAR AMERICAN PRINCIPLE CORPORATION

District Production Superintendent

GWE: en Attach.

ILLEGIBLE

DESIGNATION OF SUB-OPERATOR

WHEREAS, Operator is Unit Operator for the San Juan 27-5 Unit, No. 14-08-001-950, Rio Arriba County, New Mexico; and

WHEREAS, Sub-Operator desires to drill a Dakota well on the following-described land pursuant to the provisions of Section thirteen (13) of the San Juan 27-5 Unit Agreement:

San Juan 27-5 Unit No. 98 Dakota Well W/2 Sec. 14, T-27-N, R-5-W, H.H.P.H.

WHEREAS, the above-described land is committed to the terms and conditions of the San Juan 27-5 Unit Agreement and San Juan 27-5 Unit Operating Agreement; and

WHEREAS, Sub-Operator has been furnished Notice of Operator's election not to drill the said Dakota well as Unit Operator under the terms of the San Juan 27-5 Unit Agreement; and

WHEREAS, Sub-Operator has requested the Operator execute this Designation in order that said Dakota well may be drilled by Sub-Operator.

NOW, THEREFORE, in order to permit Pan American Petroleum Corporation to drill the above-described Dakota well, El Paso Natural Gas Company, as Unit Operator of the San Juan 27-5 Unit, hereby designates Pan American Petroleum Corporation as Sub-Operator for the sole and only purpose of drilling the said Dakota well on the above-described land pursuant to Section thirteen (13) of the San Juan 27-5 Unit Agreement.

Sub-Operator indicates its acceptance of this Designation by placing its signature in the space provided below and agrees to drill, complete and/or plug and abandon said Dakota well as a reasonable and prudent operator in accordance with the terms and conditions of the San Juan 27-5 Unit Agreement and the San Juan 27-5 Unit Operating Agreement and also agrees to the following conditions:

- 1. Unit Operator's representative shall approve all casing programs and equipment specifications prior to the drilling of any well.
 - 2. Notify Operator when drilling operations are commenced.
 - 3. Furnish Operator with complete daily driller's tour report, at Sub-Operator's expense.
- 4. Furnish Operator with daily reports by telephone call or telegram at Sub-Operator's expense, as to the formation or formations penetrated during the previous day's drilling, the depth at which each formation is encountered, and the depth at which the report is made.
- 5. Allow representatives of Operator access to the derrick floor at all times.
- 6. Notify Operator of intentions to core, drill stem test or run well surveys in sufficient time to enable Operator's representatives to be present.
- 7. Adequately test and/or core all possible productive formations to the satisfaction of Operator upon request.
- 8. Have any core having shows of oil or gas analyzed by a competent core analysis laboratory, and have such laboratory send three preliminary copies and three final copies of the analysis report to Operator.
- 9. Furnish Operator three field prints and five final prints of all well surveys made during drilling or upon completion of the well.
- 10. Permit Operator, at its cost and for its sole use, including full rig time, to make any additional surveys, including a geophysical velocity survey as it may desire.
- 11. Furnish Operator a representative and adequate cut of all cores and ditch samples taken during the drilling of a well.
- 12. Provide Operator with copies of drilling time records, hole deviation tests and all records required by the governmental agencies having jurisdiction of the well.
- 13. Notify Operator of any intention to plug and abandon the well and allow Operator forty-eight (48) hours in which to concur.
- 14. Sub-Operator shall carry and pay for and file with Operator for its approval proper and acceptable evidence of the following insurance:
 - a. Workmen's Compensation and/or Employer's Liability Insurance which shall comply with the laws of the State in which this agreement is to be performed and shall cover all of its employees engaged in the activities to be performed under this agreement.
 - b. Automobile Public Liability Insurance with not less than \$100/300,000.00 limits covering bodily injury and death, and property damage with a limit of not less than \$50,000.00 to cover all automotive equipment used in connection with performance of this agreement.
 - c. Public Liability Insurance covering activities performed under this agreement with bodily injury and death limits of \$100,000.00 as to any one person and \$300,000.00 as to any one accident. Property Damage Insurance with limits of \$50,000.00.

- 15. Furnish the United States Geological Survey and the Oil Conservation Commission of the State of New Mexico all proper and necessary reports and well data in the required numbers and time period as specified by the United States Geological Survey and the Oil Conservation Commission of the State of New Mexico, with a copy to Operator at the addresses hereinafter provided.
- 16. Provide the Commissioner of Public Lands of the State of New Mexico with copies of all reports and other well data submitted in accordance with the preceding paragraph.

All notices, samples, or other information required to be furnished shall be sent to:

El Paso Natural Gas Company Post Office Box 1492 El Paso, Texas Attention: Land Department

With copies to: El Paso Natural Gas Company Post Office Box 990 Farmington, New Mexico Attention: Area Exploration Manager

Sub-Operator shall comply with all applicable laws, rules and regulations of any governmental authority having jurisdiction over operations performed under this Designation, and shall indemnify, protect and hold Operator harmless from and against any and all claims, demands or causes of action for injuries or death to persons or damage to property occurring in connection with or in any manner incident to operations conducted by the Sub-Operator hereunder.

Sub-Operator and Operator agree that Sub-Operator shall drill and complete or plug and abandon the subject Dakota well pursuant to the provisions of the San Juan 27-5 Unit Operating Agreement.

The drilling of the said Dakota well is subject to approval by the Oil Conservation Commission of the State of New Mexico as to privately owned lands, the Commissioner of Public Lands of the State of New Mexico as to State lands, and the Supervisor of the United States Geological Survey, Roswell, New Mexico, as to Federal and/or Indian lands.

THIS DESIGNATION shall be effective for a period of time not to exceed three (3) months from the date hereof, or until said Dakota test is completed and/or plugged and abandoned, whichever is the sooner.

THIS DESIGNATION is personal and cannot be assigned in whole or in part by Sub-Operator without the written consent of Operator having first been obtained.

IN WITNESS WHEREOF, this Designation is executed as of the day and year first hereinabove written.

OPERATOR

	EL PASO NATURAL GAS COMPANY
	Attorney in Fact
	SUB-OPERATOR PAN AMERICAN PETROLEUM CORPORATION
ATTEST:	By I Hay
Assistant Secretary	Attorney in Fact
STATE OF TEXAS)	
COUNTY OF EL PASO)	
The foregoing instrument was of, 1965, by SAM SMITH, GAS COMPANY, a Delaware corporation, or	Attorney in Fact for EL PASO NATURAL
	Notary Public
My commission expires June 1, 1965.	ELOISE BUSSE Notary Public in and for El Paso County, Texas My Commission Expires June 1, 1965
STATE OF TEXAS)	
COUNTY OF Tarrant	. 1
The foregoing instrument was of /// , 1965, by //c./ AMERICAN PETROLEUM CORPORATION, a Delay corporation.	acknowledged before me this 3 - day, Attorney in Fact for PAN ware corporation, on behalf of said
	Sodies M. Cares Notary Public
My commission expires June 1, 1965	•

El Paso Natural Gas Company

El Paso, Texas

May 18, 1965

Director United States Geological Survey Department of the Interior Washington 25, D. C.

Commissioner of Public Lands State of New Mexico Post Office Box 1148 Santa Fe, New Mexico

Oil Conservation Commission State of New Mexico Post Office Box 2088 Santa Fe, New Mexico STATE AND A STATE OF

Re: San Juan 27-5 Unit #14-08-001-950 Rio Arriba County, New Mexico APPLICATION FOR APPROVAL OF THE FOURTH EXPANDED PARTICIPATING AREA,

Dakota Formation, Effective

January 1, 1965

Gentlemen:

Pursuant to the provisions of Section 11(b) of the San Juan 27-5 Unit Agreement, #14-08-001-950, approved August 31, 1953, El Paso Natural Gas Company, as Unit Operator, hereby respectfully requests approval of the Fourth Expanded Participating Area for the Dakota Formation, to wit:

FOURTH EXPANDED PARTICIPATING AREA - Effective January 1, 1965

Description of Lands	Acres
Township 27 North, Range 5 West, N	.M.P.M.
Section 10: S/2	320.00
Section 15: All	640.00
	960.00

The proposed Fourth Expanded Participating Area of the Dakota Formation is predicated upon the determination by El Paso Natural Gas Company, as Unit Operator, that the San Juan 27-5 Unit #96 Well is capable of producing unitized substances in paying quantities from the Dakota Formation. This well is as follows:

The San Juan 27-5 Unit #96 Well is located 1750' from the North line and 1480' from the West line of Section 15, Township 27 North, Range 5 West, N.M.P.M. Said well was spudded on December 9, 1964, and completed on January 10, 1965, at a total depth of 7955'. The Dakota Formation in the intervals between 7701' - 7705', 7710' - 7720', 7821' - 7829', 7860' - 7864', 7878' - 7884', 7900' - 7906' was treated with a sandwater fracturing process on December 29, 1964. The Dakota Formation was shut-in on January 10, 1965, and after being shut-in for ten (10) days, the Dakota Formation was tested on January 20, 1965, and following a three (3) hour blow-down period gauged 4662 MCFGPD through a 3/4" choke and 5507 MCFGPD by the calculated absolute open-flow method, with a SIPC of 2523 psia and a SIPT of 2508 psia.

In support of this application, the following-listed Exhibits are made a part hereof:

EXHIBIT "A"

Ownership map reflecting the boundaries of the unit and the Fourth Expanded Participating Area of the Dakota Formation within the San Juan 27-5 Unit.

EXHIBIT "B"

Geological Report on the Fourth Expanded Participating Area of the Dakota Formation within the San Juan 27-5 Unit.

EXHIBIT "C"

Plate No. 1: San Juan 27-5 Dakota Structure Map. Plate No. 2: San Juan 27-5 Dakota Isopach Map.

EXHIBIT "D"

Table 1: Dakota production and deliverability.

Attached hereto is schedule V which shows the proposed Fourth Expanded Participating Area for the Dakota Formation in the San Juan 27-5 Unit Area. This Schedule describes the Expanded Participating Area, shows the percentage of unitized substances allocated to each unitized tract, and the percentages of ownership in each tract.

If this Fourth Expanded Participating Area of the Dakota Formation meets with your approval, please indicate such approval in the space provided below and return an approved copy hereof for our files.

Copies of this letter are being sent to the working interest owners shown on the attached sheet.

Very truly yours,

EL PASO NATURAL GAS COMPANY

Bv

T. W. Bittick Assistant Manager Land Department

TWB: GWO: jm

APPROVED:		DATE:
	Director, United States Geological Survey Subject to like approval by the appropriate State Officials.	
APPROVED:	Commissioner of Public Lands Subject to like approval by the United States Geological Survey and the Oil Conservation Commission.	DATE: May 24, 1965
APPROVED:	Oil Conservation Commission Subject to like approval by the United States Geological survey and the Commissioner of	DATE: 5-28-61

The foregoing approvals are for the Fourth Expanded Participating Area of the Dakota Formation, San Juan 27-5 Unit #14-08-001-950, Rio Arriba County, New Mexico.

Public Lands.

El Paso Natural Gas Company

El Paso, Texas

May 18, 1868

Registered Hall

Commissioner of Public Lands State of New Mexico Post Office Box 781//48 Santa Po, New Mexico

> Ro: Non Juan 27-5 Unit #14-00-001-950 Rio Arriba Gounty, Now Muzico APPLICATION PUR ARRESTATING ARRA, POURE REPARED PARTICIPATING ARRA, Delects Formation, Effective January 1, 1965

Contlemen:

Attached are eight (8) copies of the subject Fourth Expanded Participating Area for the Baketa Founction for the San Juan 27-5 Unit, together with the appropriate exhibits and geological information.

If this Fourth Expansion mosts with your approval, please execute all copies in the space provided and sound the approval of the Oil Conservation Commission on all copies thereof. Upon approval of the Oil Conservation Commission and your office, will you please retain two copies for your files and have the Oil Conservation Conmission retain one copy for their files, and forward the remaining five copies to the United States Goological Survey for approval.

Yery truly years,

Original Signed by
HARRY GEVERTZ
HARRY GEVERTS

MG:CTR:jm Attachments

cc: United States Goological Survey. Cil Conservation Commission, State of Nov Musico

ILLEGIBLE

El Paso Natural Gas Company

El Paso, Texas

May 10, 1965

Mr. John A. Anderson Regional Oil and Gas Supervisor United States Geological Survey Post Office Drawer 1857 Roswell, New Mexico

Commissioner of Public Lands State of New Mexico Post Office Box 1148 Santa Fe, New Mexico

Oil Conservation Commission State of New Mexico Post Office Box 2088 Santa Fe, New Mexico

> Re: San Juan 27-5 Unit #14-08-001-950 Rio Arriba County, New Mexico 1965 DRILLING PROGRAM

Gentlemen:

By letter dated May 4, 1964, El Paso Natural Gas Company, as Unit Operator of subject Unit, filed a Drilling Program covering captioned Unit for the calendar year of 1964. This program provided for the drilling of two Pictured Cliffs Wells by Unit Operator during the year. These wells were drilled and occasioned the Twenty-first Expansion of the Pictured Cliffs Participating Area which has been submitted to the regulatory bodies. After this program was approved, Pan American Petroleum Corporation, under a Designation of Sub-Operator, drilled the San Juan 27-5 Unit No. 96 Dakota Well in the SW/4 of Section 15, Township 27 North, Range 5 West, N.M.P.M., and completed said well in the first part of 1965. This Dakota Well has been determined commercial for Unit purposes, and the Fourth Expansion of the Dakota Participating Area, which it will occasion, is presently being prepared for submission to the regulatory bodies for approval.

With the completion of the above-described wells, the total number of wells in the San Juan 27-5 Unit is as follows:

Pictured Cliffs	13
Mesaverde	23
Dual, Pictured Cliffs-Mesaverde	39
Dual, Mesaverde-Dakota	3
Dakota	9
Non-commercial, Mesaverde	1
	88

Pursuant to Section 10 of the San Juan 27-5 Unit Agreement, El Paso Natural Gas Company, as Unit Operator, is submitting this Drilling Program providing for the drilling of the following described well during the calendar year of 1965:

Location

Formation

San Juan 27-5 Unit No. 97 Well W/2 Sec. 31, T-27-N, R-5-W, N.M.P.M.

Dakota

This well will be drilled by El Paso Natural Gas Company, as Unit Operator, and the basis for drilling same is to offset the Dakota portions of the Occidental No. 1-6 Mesaverde-Dakota dual Well in the NE/4 of Section 6, Township 26 North, Range 5 West, which had an initial potential of 1.5 M²CF, and a deliverability of 616 MCF/D in the Dakota Formation; the Occidental No. 4-6 Mesaverde-Dakota dual Well in the SW/4 of Section 6, Township 26 North, Range 5 West, which had an initial potential of 2.4 M²CF and a deliverability of 894 MCF/D in the Dakota; and the Caulkins Breech No. 64 Mesaverde-Dakota dual Well in the NE/4 of Section 1, Township 26 North, Range 6 West, which had an initial potential of 5.0 M²CF and a deliverability of 1,205 MCF/D in the Dakota.

In addition to the above well, El Paso Natural Gas Company, as Unit Operator, plans to designate Pan American Petroleum Corporation as Sub-Operator in order that Dakota development wells may be drilled during 1965 at the following locations pursuant to the terms of Section 13 of the Unit Agreement:

Location

Formation

San Juan 27-5 Unit No. 98 Well W/2 Sec. 14, T-27-N, R-5-W, N.M.P.M.

Dakota

San Juan 27-5 Unit No. 57 Well N/2 Sec. 13, T-27-N, R-5-W, N.M.P.M. Dakota

El Paso Natural Gas Company intends to drill its well to the base of the Dakota Formation using rotary tools. Surface casing will be set to the depth of approximately 300' and an intermediate string will be run, if necessary, through the Pictured Cliffs Formation to a depth of approximately 3,200', and then a production casing string will be run to the base of the Dakota Formation. The casing in the Dakota Formation will then be perforated and the Dakota Formation subjected to a hydraulic fracturing process. Mud will be used in setting the intermediate string of casing when said casing is run and the hole below the intermediate string of casing will be drilled with either mud or gas. Due care will be taken to protect all horizons.

In addition to the above well, El Paso Natural Gas Company, as Unit Operator, plans to drill any offset wells required to prevent drainage of unitized substances and any other wells later deemed necessary or desirable by the Unit Operator and the working interest owners.

All of the working interest owners have been contacted and this Drilling Program reflects, insofar as possible, their desires for additional drilling.

If this Drilling Program is acceptable, please signify your approval as required under Section 10 of the Unit Agreement in the space provided on the attached sheet, and return an approved copy to El Paso Natural Gas Company.

Copies of this Drilling Program are being sent to the working interest owners shown on the attached sheet.

Very truly yours,

EL PASO NATURAL GAS COMPANY

Sam Smith, Manager

Land Department

SS:CTR:jm

APPROVED:		DATE:
	United States Geological Survey	
	Subject to like approval by the appropriate	
	State Officials.	
APPROVED:		DATE:
	Commissioner of Public Lands	(1) - 10 - 10 - 10 - 10 - 10 - 10 - 10 -
	Subject to like approval by the	
	United States Geological Survey and the	
	Oil Conservation Commission.	
	1.0012	Ç
AFPROVED:	11 & tailer >	DATE:
	Oil Conservation Commission	

APPROVED:

The foregoing approvals are for the proposed 1965 Drilling Program for the San Juan 27-5 Unit, #14-08-001-950, Rio Arriba County, New Mexico.

Subject to like approval by the

Commissioner of Public Lands.

United States Geological Survey and the

SAN JUAN 27-5 UNIT Working Interest Owners

Mr. John L. Abercrombie The Spur Building 1947 West Gray Avenue Houston 19, Texas

Mr. J. R. Abercrombie Post Office Box 224 Bellaire, Texas

Mr. W. E. Alsup Box 820 Espanola, New Mexico

Mrs. Lela L. Barkley 5322 Institute Lane Houston, Texas

Mrs. Evelyn Ellen Wallace & Mr. James A. Brown, Trustees under the Last Will & Testament of A. W. Brown Park Drive South Rye, New York

Mrs. Evelyn G. Brown Park Drive South Rye. New York

Mr. James A. Brown Park Drive South Rye, New York

Mr. Pablo L. Candelaria, Executor of the Estate of Pablo Candelaria, Deceased Aztec, New Mexico

Colorado Oil & Gas Corporation Denver Club Building Denver, Colorado

Mr. Sam Dazzo & Frances Joy Dazzo 615 Simms Building Albuquerque, New Mexico

General American Oil Company of Texas Attention: Mr. James W. Goss, Jr. Meadows Building Dallas, Texas 75206 Estate of G. F. Harrington Central National Bank & Trust Co. Trustee and Executor 5th and Locust Streets Des Moines, Iowa

Mr. Thomas F. Harrington c/o T. H. Harrington P. O. Box 4026, Station "A" Albuquerque, New Mexico 87106

Mr. T. H. Harrington
P. O. Box 4026, Station "A"
Albuquerque, New Mexico 87106

Mr. Ralph H. McCullough 2001 Gulf Building Houston, Texas

Mrs. Catherine B. McElvain Individually and as Executrix of the Estate of T. H. McElvain, Deceased Post Office Box 2148 Santa Fe, New Mexico

Mr. Forrest B. Miller 220 Shelby Street Santa Fe, New Mexico

N. B. S. Corporation c/o Mr. Robert E. Fox, Attorney at Law Post Office Box 1713 Santa Fe, New Mexico

Northwest Production Corporation Post Office Box 1796 El Paso, Texas 79949

Pan American Petroleum Corporation (7) Attention: Mr. T. M. Curtis Post Office Box 480 Farmington, New Mexico

Mr. H. O. Pool Post Office Box 1585 Scottsdale, Arizona

SAN JUAN 27-5 UNIT Working Interest Owners (Page 2)

Mr. Joe Quinn 737 Power Road Mesa, Arizona

Mrs. Omega E. Quinn c/o Langdon Dewey Harrison Trustee for Omega E. Quinn 5212 Carswell Drive Biggs A. F. B., Texas

Mr. Thomas Harrington, Title Agent Post Office Box 4026, Station "A" Albuquerque, New Mexico 87106

Rincon Oil & Gas Corporation 1126 Mercantile Securities Building Dallas, Texas 75201

Mr. M. A. Romero Post Office Box 1906 Santa Fe, New Mexico

Southern Petroleum Exploration, Inc. Attention: Mr. John C. Wright Post Office Box 192 Sistersville, West Virginia

Mr. Robert P. Tinnin Post Office Box 896 Albuquerque, New Mexico El Paso Natural Gas Company
El Paso, Texas

May 5, 1965

Pan American Petroleum Corporation P. O. Box 480 Farmington, New Mexico

Attention: Mr. T. M. Curtis

Re: Your File N-269-409. San Juan 27-5 Unit

Rio Arriba County, New Mexico

*13 1. 19 6 4. .

Gentlemen:

Enclosed in accordance with the request contained in your letter of April 23, 1965, are eight executed copies of a Designation of Sub-Operator for the drilling of the fellowing Dakota well:

> San Juan 27-5 Unit No. 57 Well N/2 Section 13, T-27-N, A-5-W, N.M.P.M.

After this instrument has been executed by your Company, you must file three copies thereof with the United States Geological Survey, one copy with the Oil Conservation Commission and two copies with the Commissioner of Public Lands. We request that one fully executed copy be returned to this office and that you retain one copy for your files.

Additionally, the well to be drilled under this Designation must be completed in a manner satisfactory to the Oil Conservation Commission and the United States Geological Survey before El Paso can take over the operation thereof, if applicable, as Unit Operator.

We are furnishing copies of this transmittal letter to the proper regulatory bodies in order that they may be advised of this matter.

> Very truly yours, Original Signed by HARRY GEVERTZ

Regional Landman

HG: CTR: kf Enclosures

> Land Department United States Geological Survey Commissioner of Public Lands Oil Conservation Commission

SJ 27-5, 4.3, 5.0 1965 D/P

El Paso Matural Gas Company El Paso, Texas April 18, 1968

Pan American Petroleum Corporation Post Office Box 480 Farmington, New Mexico

Attention: Mr. T. M. Curtis

No: Your File H-224-409 X 416, 1965 DRILLING PROGRAM Son Juan 27-5 Unit, Besin Baketa Field, Rie Arribe County, New Mexico

Gentlemen:

Reference is made to your letter of April 7, 1965, pertaining to the Bakota wells your company desires to drill in the San Juan 27-5 Unit during 1965, under Designations of Sub-Operator.

In secondance with your letter, we are emaloging eight executed copies of a Designation of Sub-Operator for the drilling of the following Dakota well:

San Juan 27-5 Vait No. 96 Vell, V/2 Sec. 14, 7-27-N, 2-5-V, N.M.P.M.

The granting of this Designation of Sub-Operator, however, is conditioned upon your furnishing the usual Well Cost Batinate for approval by El Paso. The language contained in the last paragraph of your above-referenced letter will not suffice as a substitute for an Authority for Expenditure. Additionally, we request that Authorities for Expenditure be furnished as soon as possible for the three remaining wells on your 1965 Drilling Program.

After the enclosed instrument has been executed by your company, you must file three copies thereof with the United States Geological Survey, one copy with the Oil Conservation Commission, and two copies with the Commissioner of Public Lands. We request that one fully executed copy be returned to this office, and that you retain one copy for your files.



Also, we wish to point out that the well to be drilled under the attached Designation must be completed in a manner satisfactory to the Cil Conservation Commission and the United States Geological Survey before Kl Paso can take over the operation of the well as Unit Operator.

With regard to Designations of Sub-Operator covering your remaining three Dakota locations, we emant furnish these Designations at present since your first well may occasion an expension of the Dakota Participating Area that will include the spacing unit dedicated to one of your remaining wells. If this occurs, then the Smit Agreements require the Unit Operator to drill wells within the Participating Area. This problem will have to be considered prior to granting of each additional Designation of Sub-Operator.

You will note that we are furnishing copies of this letter to the regulatory bedies concerned in accordance with our usual policy, in order that these agencies will be fully advised as to this matter.

Very truly yours,

KL PASO KATURAL GAS COMPANY

Original Signed by
HARRY GEVERTZ
Harry Goverts
Bogional Landman
Land Department

86:CTR: jm Enclosures

cc: United States Geological Buyyay

cc: Commissioner of Public Lands, State of New Mexico

8J 27-8, 8.0 8J 27-8, 4.3 1968 B/F

El Paso Natural Gas Company

El Paso, Texas

April 14, 1965

TO ALL WORKING INTEREST OWNERS

Re: San Juan 27-5 Unit

Rio Arriba County, New Mexico

1965 DRILLING PROGRAM

Gentlemen:

El Paso Natural Gas Company, as Unit Operator, submits for your approval with the proposed 1965 Drilling Program that we recommend for filing with the proper governmental authorities. This Program will be filed just as soon as the necessary majority of Unit Working Interest Owners have approved the Program.

El Paso Natural Gas Company proposes that the following well be drilled during the calendar year of 1965 by El Paso Natural Gas Company, as Unit Operator:

Spacing Unit			Formation
W/2 Sec. 31,	T-27-N.	R-5-W, N.M.P.M.	Dakota

The basis for drilling this well is to prevent Unit drainage of the Dakota Formation by the offsetting Occidental # 1-6 (M-D) Well, NE/4 Sec. 6; Occidental #4-6 (M-D) Well, SW/4 Sec. 6; and Caulkins Breech # 64 (M-D) Well, NE/4 Sec. 1, all in T-26-N, R-6-W, N.M.P.M.

In addition to the foregoing well, Pan American Petroleum Corporation has advised that they propose, as Sub-Operator, to drill during 1965, at their sole cost, risk and expense on their solely owned acreage the following Dakota development wells:

Spacing U	nit				Formation	
W/2 Sec.	14,	T-27-N,	R-5-W,	N.M.P.M.	Dakota	
N/2 Sec.	13,	T-27-N,	R-5-W,	N.M.P.M.	Dakota	
E/2 Sec.	11,	T-27-N,	R-5-W,	N.M.P.M.	Dakota	
E/2 Sec.	12,	T-27-N,	R-5-W,	N.M.P.M.	Dakota	

Should any of these proposed Dakota wells be drilled and then be determined to be commercial and occasion an Expansion of the Dakota Participating Area, the cost for drilling such wells will subsequently be adjusted in accordance with the San Juan 27-5 Unit and Unit Operating Agreements when said acreage is admitted to the Dakota Participating Area.

If you are the owner of a working interest in any drilling block and/ or spacing unit to be drilled under this Program, your approval will constitute any consent necessary under Section 8 of the Unit Operating Agreement and will be a commitment on your part to bear your proportionate part of the cost of drilling the well, your share of the cost being based on your percentage of ownership within either the drilling block or spacing unit.

All working interest owners have been contacted, and this proposed program incorporates all requests for drilling and all offset obligations.

All of the proposed wells to be drilled in accordance with the operating regulations as set out by the United States Geological Survey and due care will be taken to protect the unit from drainage.

If you approve of this proposed drilling program, please sign and return one copy of this letter to us as soon as possible in order that we may file the proposed 1965 Drilling Program with the proper regulatory bodies at an early date.

Very truly yours,

Harry Gevertz
Regional Landman
Land Department

HG: CTR: jm

		LLING UNIT		
 	 • • • • •	· · · · · · · · · · · · · · · · · · ·	 	

El Faso Natural Gas Company

El Paso, Texas

February 23, 1965

Mr. John A. Anderson Regional Oil and Gas Supervisor United States Geological Survey Drawer 1857 Roswell, New Mexico

Commissioner of Public Lands State of New Mexico P.O. Box 1148 Santa Fe, New Mexico

Oil Conservation Commission State of New Mexico P.O. Box 2088 Santa Fe, New Mexico

> Re: San Juan 27-5 Unit No. 14-08-001-950 Rio Arriba County, New Mexico TWENTY-FIRST EXPANDED PARTICIPATING AREA, Pictured Cliffs Formation, Effective August 1, 1964

Gentlemen:

Pursuant to Section 11(a) of the San Juan 27-5 Unit Agreement, No. 14-08-001-950, approved August 31, 1953, El Paso Natural Gas Company, as Unit Operator, determined on the dates set out below that two (2) additional wells capable of producing unitized substances in paying quantities from the. Pictured Cliffs Formation have been completed upon acreage committed to the said San Juan 27-5 Unit. These wells are as follows:

The San Juan 27-5 Unit No. 94 (PC) Well, located 850' from the South line and 1600' from the East line of Section 15, Township 27 North, Range 5 West, Rio Arriba County, New Mexico. was spudded on June 9, 1964, and completed on June 26, 1964, as a tubingless completion in the Pictured Cliffs Formation at a total depth of 3545'. The Pictured Cliffs Formation in the intervals between 3414' - 3420', 3444'-3466', 3468'- 3474' was treated with a sand-water fracturing process on June 23, 1964. The well was shut-in for gauge on June 26, 1964, and after being shut-in for twelve (12) days, the Pictured Cliffs Formation was tested on July 8, 1964, and following a three (3) hour blow-down period gauged 1271 MCFGPD through a 3/4" choke and 1289 MCFGPD by the calculated absolute open flow method, with a SIPC of 1073 psia. The committed drilling block upon which this well is located is described as the E/2 of Section 15, Township 27 North, Range 5 West, N.M.P.M., containing 320.00 acres, more or less.

El Paso Natural Gas Company, as Unit Operator of the San Juan 27-5 Unit, previously determined that the said San Juan 27-5 Unit No. 94 Well was not capable of producing unitized substances in paying quantities from the Pictured Cliffs Formation. The regulatory bodies and the applicable Unit working interest owners were furnished with a Notice of Completion of a Non-Commercial Well letter dated August 24, 1964, covering such non-commercial determination.

The San Juan 27-5 Unit No. 94 Well is now determined to be capable of producing unitized substances in paying quantities. Accordingly, Unit Operator requests that the above referenced Notice of Completion of Non-Commercial Well letter of August 24, 1964, be disregarded.

The San Juan 27-5 Unit No. 95 (PC) Well, located 500' from the South line and 100' from the West line of Section 15, Township 27 North, Range 5 West, Rio Arriba County, New Mexico, was spudded on June 15, 1964, and completed as a tubingless completion on June 26, 1964, in the Pictured Cliffs Formation at a total depth of 3536'. The Pictured Cliffs Formation in the intervals between 3408' - 3416'; 3428' - 3436' was treated with a sand-water fracturing process on June 23, 1964. The well was shut-in for gauge on June 26, 1964, and after being shut-in for twelve (12) days, the Pictured Cliffs Formation was tested on July 8. 1964, and following a three (3) hour blow-down period gauged 4132 MCFGPD through a 3/4" choke, and 4951 MCFGPD by the calculated absolute open-flow method with a SIPC of 1000 psia. The committed drilling block upon which this well is located is described as the W/2 of Section 15, Township 27 North, Range 5 West, N.M.P.M., containing 320.00 acres, more or less.

Therefore, the foregoing described drilling blocks covering the E/2 and the W/2 of Section 15, Township 27 North, Range 5 West, Rio Arriba County, New Mexico, are included in the Twenty-First Expanded Participating Area for the Pictured Cliffs Formation, effective August 1, 1964.

Attached hereto is Schedule XXII showing the Twenty-First Expanded Participating Area for the Pictured Cliffs Formation in the San Juan 27-5 Unit Area. This Schedule describes the Expanded Participating Area, shows the percentage of unitized substances allocated to each unitized tract, and the exact breakdown of percentages allocated to each tract according to the ownership in said tract. Inasmuch as this needs no official approval, no provision is made therefor, and in the absence of disapproval, this Expanded Participating Area will become effective as of August 1, 1964.

Copies of this letter and schedule are being sent to the working interest owners as shown on the attached sheet.

Very truly yours,

EL PASO NATURAL GAS COMPANY

Assistant Manager Land Department

TWB:GWO:kf



UNITED STATES DEPARTMENT OF THE INTERIOR GEOLOGICAL SURVEY



Drawer 1857 Boswell, New Mexico 88201

January 12, 1965

Pan American Petroleum Corporation 7. O. Box 480 Fermington, New Maxico

Attention: Mr. T. M. Curtis

Gentlemen:

Your letter of December 30, 1964, transmits three copies of an instrument entitled, "Designation of Sub-Sperator," by which El Paso Natural Gas Company, as unit operator of the San Juan 27-5 unit, Rio Arribe County, New Maxico, designates Jun American Petrolaum Corporation as sub-operator for the sole purpose of drilling a Dakota test well in the Mg sec. 15, T. 27 M., R. 5 W., N.M.P.M.

The "Designation of Sub-Operator" is beanly accepted as a "Designation of Agent" from El Peso Maturel Gas Company. Such acceptance does not relieve El Peso Maturel Gas Company of his responsibility as unit operator to assume operations for any wall on the above described land that is determined to qualify for inclusion in a participating area.

Simostely yours,

(Orig.Sgd.) CARL C. TRAYWICK

CARL C. TRATEICE Acting Oil and Gas Supervisor

Weshington (w/cy Desig. of Sub.-Opr.)
NIM, Santa We (w/cy Design. of Sub.-Opr.)
Farmington (w/cy Desig. of Sub.-Opr.)
Com. of Pub. Lands, Santa We (ltr. only)
HMCCC, Santa We (ltr. only)

El Paso Retural Gas Company

P. O. Box 1492

El Paso, Texas

ILLEGIBLE

470 2-57

PAN AMERICAN PETROLEUM CORPORATION

P. O. Box 480, Farmington, New Mexico Becember 30, 1964

File:

M-846-400.1

Subject: Designation of Sub-Operator M/2 Section 15, T-27M, R-5W

San Juan 27+5 Unit

Rio Arribs County, New Mexico

United States Geological Survey 3 P. O. Box 1857 Roswell, New Mexico

Oil Conservation Commission of 1 / The State of New Mexico P. O. Box 2088 Santa Fe, New Mexico

Commissioner of Public Lands 2 State of New Mexico State Land Office Building Santa Fe. New Mexico

El Pane Hatural Gas Company i

P. O. Box 1492 El Paso, Texas

Gentlemen:

Attached please find the indicated number of copies of an instrument entitled "Designation of Sub-Operator." The purpose of this instrument is to designate Pan American Petroleum Corporation sub-operator for the purpose of drilling a Dakota well in the M/2 Section 15, T-27-M, R-5-W, Sen Juan 27-5 Unit area, Rie Arriba County, New Maxico. The instrument has been fully executed and is being distributed to you in accordance with El Paso Matural Gas Company's instructions contained in their letter dated November 19, 1964, a copy of which you were furnished.

Yours very truly,

PAN AMERICAN PETROLEUM CORPORATION

T. M. Gurtis

District Superintendent

GME : en Attach.

ILLEGIBLE

DESIGNATION OF SUB-OPERATOR

THIS DESIGNATION is made and entered into this day of the control of the control

WHEREAS, Operator is Unit Operator for the San Juan 27-5 Unit, No. 14-08-001-950, Rio Arriba County, New Mexico; and

WHEREAS, Sub-Operator desires to drill a Dakota well on the following described land pursuant to the provisions of Section thirteen (13) of the San Juan 27-5 Unit Agreement:

Township 27 North, Range 5 West, N.M.P.M.
Section 15: N/2
Rio Arriba County, New Mexico; and

WHEREAS, the above described land is committed to the terms and conditions of the San Juan 27-5 Unit Agreement and San Juan 27-5 Unit Operating Agreement; and

WHEREAS, Sub-Operator has been furnished Notice of Operator's election not to drill the said Dakota well as Unit Operator under the terms of the San Juan 27-5 Unit Agreement; and

WHEREAS, Sub-Operator has requested that Operator execute this Designation in order that said Dakota well may be drilled by Sub-Operator.

NOW, THEREFORE, in order to permit Pan American Petroleum Corporation to drill the above described Dakota well, El Paso Natural Gas Company, as Unit Operator of the San Juan 27-5 Unit, hereby designates Pan American Petroleum Corporation as Sub-Operator for the sole and only purpose of drilling the said Dakota well on the above described land pursuant to Section thirteen (13) of the San Juan 27-5 Unit Agreement.

Sub-Operator indicates its acceptance of this Designation by placing its signature in the space provided below and agrees to drill, complete and/or plug and abandon said Dakota well as a reasonable and prudent operator in accordance with the terms and conditions of the San Juan 27-5 Unit Agreement and the San Juan 27-5 Unit Operating Agreement and also agrees to the following conditions:

- 1. Unit Operator's representative shall approve all casing programs and equipment specifications prior to the drilling of any well.
- 2. Notify Operator when drilling operations are commenced.
- 3. Furnish Operator with complete daily driller's tour report, at Sub-Operator's expense.
- 4. Furnish Operator with daily reports by telephone call or telegram at Sub-Operator's expense, as to the formation or formations penetrated during the previous day's drilling, the depth at which each formation is encountered, and the depth at which the report is made.
- 5. Allow representatives of Operator access to the derrick floor at all times.
- 6. Notify Operator of intentions to core, drill stem test or run well surveys in sufficient time to enable Operator's representatives to be present.
- 7. Adequately test and/or core all possible productive formations to the satisfaction of Operator upon request.
- 8. Have any core having shows of oil or gas analyzed by a competent core analysis laboratory, and have such laboratory send three preliminary copies and three final copies of the analysis report to Operator.
- 9. Furnish Operator three field prints and five final prints of all well surveys made during drilling or upon completion of the well.
- 10. Permit Operator, at its cost and for its sole use, including full rig time, to make any additional surveys, including a geophysical velocity survey as it may desire.
- 11. Furnish Operator a representative and adequate cut of all cores and ditch samples taken during the drilling of a well.
- 12. Provide Operator with copies of drilling time records, hole deviation tests and all records required by the governmental agencies having jurisdiction of the well.
- 13. Notify Operator of any intention to plug and abandon the well and allow Operator forty-eight (48) hours in which to concur.
- 14. Sub-Operator shall carry and pay for and file with Operator for its approval proper and acceptable evidence of the following insurance:
 - a. Workmen's Compensation and/or Employer's Liability Insurance which shall comply with the laws of the State in which this agreement is to be performed and shall cover all of its employees engaged in the activities to be performed under this agreement.
 - b. Automobile Public Liability Insurance with not less than \$100/300,000.00 limits covering bodily injury and death, and property damage with a limit of not less than \$50,000.00 to cover all automotive equipment used in connection with performance of this agreement.
 - c. Public Liability Insurance covering activities performed under this agreement with bodily injury and death limits of \$100,000.00 as to any one person and \$300,000.00 as to any one accident. Property Damage Insurance with limits of \$50,000.00.

- 15. Furnish the United States Geological Survey and the Oil Conservation Commission of the State of New Mexico all proper and necessary reports and well data in the required numbers and time periods as specified by the United States Geological Survey and the Oil Conservation Commission of the State of New Mexico, with a copy to Operator at the addresses hereinafter provided.
- 16. Provide the Commissioner of Public Lands of the State of New Mexico with copies of all reports and other well data submitted in accordance with the preceding paragraph.

All notices, samples, or other information required to be furnished shall be sent to:

El Paso Natural Gas Company Post Office Box 1492 El Paso, Texas Attention: Land Department

With copies to: El Paso Natural Gas Company Post Office Box 990 Farmington, New Mexico Attention: Area Exploration Manager

Sub-Operator shall comply with all applicable laws, rules and regulations of any governmental authority having jurisdiction over operations performed under this Designation, and shall indemnify, protect and hold Operator harmless from and against any and all claims, demands or causes of action for injuries or death to persons or damage to property occurring in connection with or in any manner incident to operations conducted by the Sub-Operator hereunder.

Sub-Operator and Operator agree that Sub-Operator shall drill and complete or plug and abandon the subject Dakota well pursuant to the provisions of the San Juan 27-5 Unit Operating Agreement

The drilling of the said Dakota well is subject to approval by the Oil Conservation Commission of the State of New Mexico as to privately owned lands, the Commissioner of Public Lands of the State of New Mexico as to State lands, and the Supervisor of the United States Geological Survey, Roswell, New Mexico, as to Federal and/or Indian lands.

THIS DESIGNATION shall be effective for a period of time not to exceed three (3) months from the date hereof, or until said Dakota test is completed and/or plugged and abandoned, whichever is the sooner.

THIS DESIGNATION is personal and cannot be assigned in whole or in part by Sub-Operator without the written consent of Operator having first been ob-

IN WITNESS WHEREOF, this De	signation is executed as of the day and	i
year first hereinabove written.		
	OPERATOR	
	EL PASO NATURAL GAS COMPANY	2
	2 2:4	,
	Attorney in Fact	- ONE
	SUB-OPERATOR	
menticular de la Companya de la Comp	PAN AMERICAN PETROLEUM CORPORATION	:- : : :- :
TTEST:	By Attorney in Fact	
STATE OF TEXAS) COUNTY OF EL PASO)		
The foregoing instrument was of, 1964, by SAM SMIT GAS COMPANY, a Delaware corporation,	s acknowledged before me this o day H, Attorney in Fact for EL PASO NATURAL on behalf of said corporation.	<i>y</i>
	Notary Public	-
My commission expires June 1, 1965.		
STATE OF TEXAS)		
COUNTY OF Carrant)	$m{4}^{ar{l}}$	
	s acknowledged before me this day YT, JR. Attorney in Fact for PAN aware corporation, on behalf of said	7

Notary Public

My commission expires June 1, 1965 .

corporation.

November 19, 1964

Pan American Petroleum Corporation Post Office Box 480 Farmington, New Mexico

Attention: Mr. T. M. Curtis

Your File N-740-400.1 - Designation of Sub-Operator for Proposed San Juan 27-5 Unit No. 96 (Kd) Well, N/2 Section 15, Township 27 North, Range 5 West, N.M.P.M., Rio Arriba County, New Mexico

Gentlemen:

Enclosed in accordance with your letter of November 13, 1964, and our previous conversation, are eight executed copies of a Designation of Sub-Operator covering the drilling of the following Dakota well in the spacing unit indicated within the San Juan 27-5 Unit, Rio Arriba County, New Mexico:

N/2 Section 15, Township 27 North, Range 5 West, N.M.P.M.

Your attention is directed to the fact that though your above referenced letter called for subject well to be located in the NW/4 of said Section 15, thereby making either a W/2 or N/2 dedication applicable, we have specifically provided that the N/2 of said Section 15 will be dedicated to this well in accordance with our conversation of November 16, 1964.

After these instruments have been executed by Pan American, it will be necessary that three copies be filed with the United States Geological Survey, one copy with the Oil Conservation Commission of the State of New Mexico and two copies with the Commissioner of Public Lands of the State of New Mexico. We request that one fully executed copy be returned to this office and that you retain one such copy for your files.

We wish to point out that the wells to be drilled under this Designation of Sub-Operator must be completed in a manner satisfactory to the Oil Conservation Commission of the State of New Mexico and the United States Geological Survey before El Paso Natural Gas Company can

Pan American Petroleum Corporation November 19, 1964 Page 2.

take over operations of said well as Unit Operator. Therefore, we require that you secure approval of the drilling procedure for this well from Mr. W. G. Cutler, El Paso Natural Gas Company, Post Office Box 990, Farmington, New Mexico, prior to commencing drilling operations.

Very truly yours,

Harry Gevertz
Regional Landman
Land Department

HG:CTR:js Enclosures

cc: United States Geological Survey

Commissioner of Public Lands

Oil Conservation Commission

Working Interest Owners of the San Juan 27-5 Unit Dakota Participating Area

NM 6835 PLA-11 1964 D/P

El Paso Natural Gas Company

El Paso, Texas 1000 1103 1 11 1

August 24, 1964

Mr. John A. Anderson Regional Oil and Gas Supervisor United States Geological Survey Post Office Box 6721 Roswell, New Mexico

Commissioner of Public Lands Of the State of New Mexico Capitol Annex Building Santa Fe, New Mexico

Oil Conservation Commission Of the State of New Mexico Capitol Annex Building Santa Fe, New Mexico

Re: San Juan 27-5 Unit #14-08-001-950 NOTICE OF COMPLETION OF A NON-COMMERCIAL WELL, Pictured Cliffs Formation

Gentlemen:

Pursuant to Section 11(a) of the San Juan 27-5 Unit Agreement Number 14-08-001-950, approved August 31, 1953, El Paso Natural Gas Company, as Unit Operator, determined on the date set out below that the following described well, completed on lands committed to the San Juan 27-5 Unit, is not capable of producing unitized substances in paying quantities from the Pictured Cliffs Formation:

This well is as follows:

The San Juan 27-5 Unit #94 Well, located 850' from the South line and 1600' from the East line of Section 15. Township 27 North, Range 5 West, Rio Arriba County, New Mexico, was spudded on June 9, 1964, and completed on June 26, 1964, as a tubingless completion in the Pictured Cliffs Formation at a total depth of 3545'. The Pictured Cliffs Formation in the intervals between 3414' - 3420° , 3444° - 3456° , 3468° - 3474° was treated with a sand-water fracturing process on June 23, 1964. The well was shut-in for gauge on June 26, 1964 and after being shut-in for twelve (12) days the well was tested on July 8, 1964 and following a three (3) hour blow-down period gauged 1271 MCFGPD through a 3/4" choke and 1289 MCFGPD by the calculated absolute open-flow

method, with an SIPC of 1073 psia. The committed drilling block upon which this well is located is described as the E/2 of Section 15, Township 27 North, Range 5 West, N.M.P.M., containing 320.00 acres.

The determination that the foregoing well is non-commercial was made on July 8, 1964.

Copies of this letter are being sent to the Working Interest Owners shown on the attached sheet.

Very truly yours,

EL PASO NATURAL GAS COMPANY

T. W. Bittick

Assistant Manager Land Department

TWB: GWO: kp

cc: Attached List

SAN JUAN 27-5 UNIT Working Interest Owners

Mr. John L. Abercombie The Spur Building 1947 West Gray Avenue Houston 19, Texas

Mr. J. R. Abercombie P. O. Box 224 Bellaire, Texas

Mr. W. E. Alsup Box 820 Espanola, New Mexico

Mrs. Lela L. Barkley 5322 Institute Lane Houston, Texas

Mrs. Evelyn Ellen Wallace & Mr. James A. Brown, Trustees under the Last Will & Testament of A. W. Brown Park Drive South Rye, New York

Mrs. Evelyn G. Brown Park Drive South Rye, New York

Mr. James A. Brown Park Drive South Rye, New York

Mr. Pablo L. Candelaria, Executor of the Estate of Pablo Candelaria, Deceases Aztec, New Mexico

Colorado Oil & Gas Corporation Denver Club Building Denver, Colorado

Mr. Sam Dazzo & Frances Joy Dazzo 615 Simms Building Albuquerque, New Mexico

General American Oil Company of Texas Attention: Mr. James W. Goss, Jr Meadows Building Dallas 6, Texas

Estate of G. F. Harrington Central National Bank & Trust Co. Trustee and Executor 5th and Locust Streets Des Moines, Iowa Mr. Thomas F. Harrington c/o T. H. Harrington P. O. Box 4026, Station "A" Albuquerque, New Mexico

Mr. T. H. Harrington P. O. Box 4026, Station "A" Albuquerque, New Mexico

Mr. Ralph H. McCullough 2001 Gulf Building Houston, Texas

Mrs. Catherine B. McElvain Individually and as Executrix of the Estate of T. H. McElvain, Deceased Box 2148 Santa Fe, New Mexico

Mr. Forrest B. Miller 220 Shelby Street Santa Fe, New Mexico

N.B.S. Corporation c/o Mr. Robert E. Fox, Attorney at Law P. O. Box 1713 Santa Fe, New Mexico

Northwest Production Corporation P. O. Box 1796 El Paso, Texas

Pan American Petroleum Corporation Attention: Mr. T. M. Curtis P. O. Box 480 Farmington, New Mexico

Mr. H. O. Pool P. O. Box 1585 Scottsdale, Arizona

Mr. Joe Quinn Route 4, Box 4196 Mesa, Arizona

Mr. Langdon Dewey Harrison, Trustee 5212 Carswell Drive Biggs A.F.B., Texas

Riasan Company
P. O. Box 4026, Station "A"
Albuquerque, New Mexico

SAN JUAN 27-5 UNIT Working Interest Owners

Rincon Oil & Gas Corporation 1126 Mercantile Securities Bldg. Dallas 1, Texas

Mr. M. A. Romero P. O. Box 2011 Santa Fe, New Mexico

Southern Petroleum Exploration, Inc. Attention: Mr. John C. Wright P. O. Box 192 Sistersville, West Virginia

Mr. Robert P. Tinnin P. O. Box 896 Albuquerque, New Mexico

El Paso Natural Gas CompanyOffice Occ

El Paso, Texas

1964 JUN 12 PM 1:28

June 8, 1964

540

Mr. John A. Anderson Regional Oil and Gas Supervisor United States Geological Survey Drawer 1857 Roswell, New Mexico

Commissioner of Public Lands State of New Mexico P. O. Box 1148 Santa Fe, New Mexico

Oil Conservation Commission State of New Mexico P. O. Box 2088 Santa Fe, New Mexico

> Re: San Juan 27-5 Unit, #14-08-001-950 Rio Arriba County, New Mexico

1964 DRILLING PROGRAM

Gentlemen:

The 1964 Drilling Program for the San Juan 27-5 Unit was approved by the regulatory bodies on the following dates:

- 1. United States Geological Survey May 26, 1964
- Commissioner of Public Lands,
 State of New Mexico May 12, 1964
- 3. Oil Conservation Commission, State of New Mexico - June 2, 1964

Copies of this letter are being sent to all the working interest owners of the San Juan 27-5 Unit.

Very truly yours,

Charles T. Richardson

Area Coordinator

Land Department

CTR:GWO:kp

OIL CONSERVATION COMMISSION P. O. BOX 871 SANTA FE, NEW MEXICO

540

June 2, 1964

El Paso Matural Gas Company

P. O. Box 1492

El Paso, Texas

Attention: Mr. Sam Smith

Re: 1964 Drilling Program
San Juan 27-5 Unit, Rio
Arriba County, New Mexico

Gentlemen:

This is to advise that the New Mexico Oil Conservation Commission has this date approved the 1964 Drilling Program for the San Juan 27-5 Unit, Rio Arriba County, New Mexico, subject to like approval by the United States Geological Survey and the Commissiner of Public Lands of the State of New Mexico.

One approved copy of the program is returned herewith.

Very truly yours,

A. L. PORTER, Jr., Secretary-Director

ALP/JEK/og

cc: Commissioner of Public Lands - Santa Fe U. S. Geological Survey - Roswell 1964 INV 887 PM 1 00

Drawer 1857 Roswell, New Maxieo 88201

May 26, 1964

El Pase Natural Gas Company

P. O. Box 1492

El Paso, Texas

Attention: Mr. Sam Smith

Gentlemen:

Your 1964 plan of development dated May 4, 1964, for the San Juan 27-5 unit area, Rie Arriba County, New Mexico, proposing the drilling of two Pictured Cliffs wells, has been approved on this date subject to like approval by the appropriate State officials.

Two approved copies of the plan are enclosed.

Sincerely years,

MOTHER & A MALLY (COR. DIPO)

JOHN A. AMHERSON Regional Oil & Gas Supervisor

cc:

Washington (w/cy of plan)
Farmington (w/cy of plan)
NMOCC - Santa Fe (ltr. only)
Com. of Pub. Lands - Santa Fe (ltr. only)

1934 MAY 121 PK 3 55

2, 12, 1.60

11 1... located dus Lumps; 1. C. I., less 11 1..., lesse

act, the character continued and carabe country, by somino land orilling Frogram

fuller as a main Sam Limitia

Centidonia

say is, about soither or folding askes approves an of say is, about your 1964 brilling frogram for the can dean of a bounty, can send on the subject to lake approval by the buitted frace. On impreal tyrey and the bilted frace.

he are returning one as could copy of this program.

addy tooly yours,

d. 3. John Addine: Kinyasalogista Addine ing t

in:
(tos.) Munico A. Ahas, bapesvisor
to a division

Endings of the translation of th

Cal Conservation Corrieated Sarth Fe, New Mexico

ILLEGIBLE



Mr. John A. Anderson Regional Oil and Gas Supervisor United States Geological Survey Drawer 1857 Roswell, New Mexico

Commissioner of Public Lands State of New Mexico P. O. Box 1148 Santa Fe, New Mexico

Oil Conservation Commission State of New Mexico P. O. Box 2088 Santa Fe. New Mexico

> Re: San Juan 27-5 Unit #14-08-001-950 Rio Arriba County, New Mexico

1964 DRILLING PROGRAM

Gentlemen:

By letter dated February 7, 1963, as revised April 25, 1963, El Paso Natural Gas Company, as Unit Operator of subject Unit, filed a Drilling Program covering captioned Unit for the calendar year of 1963. This program provided for the drilling of one well during 1963. The San Juan 27-5 Unit #93 Pictured Cliffs Well located in the SE/4 of Section 31, Township 27 North, Range 5 West, N.M.P.M., was drilled and completed during the year on lands already admitted to the Pictured Cliffs Participating Area, and occasioned no expansion of said Participating Area.

With the completion of the above described well, the total number of wells in the San Juan 27-5 Unit is as follows:

Pictured Cliffs	11
Mesaverde	23
Dual, Pictured Cliffs-Mesaverde	39
Dual, Mesaverde-Dakota	3
Dakota	8
Non-commercial, Mesaverde	1
Total	85

Pursuant to Section 10 of the San Juan 27-5 Unit Agreement, El Paso Natural Gas Company, as Unit Operator, hereby respectfully submits a proposed Drilling Program providing for the drilling of the following wells during the calendar year of 1964. These wells are as follows:

DRILLING BLOCK

FORMATION

1. San Juan 27-5 Unit No. 94 E/2 Sec. 15, T-27-N, R-5-W, N.M.P.M. Pictured Cliffs

2. San Juan 27-5 Unit No. 95 W/2 Sec. 15, T-27-N, R-5-W, N.M.P.M. Pictured Cliffs

El Paso Natural Gas Company intends to drill the Pictured Cliffs wells to the base of the Pictured Cliffs Formation using rotary and cable tools. Surface casing will be set to approximately 100' from the surface and then a production string of casing will be set through the Pictured Cliffs Formation. Mud will be used in drilling through the Pictured Cliffs Formation and cable tools will be used for completion work. The entire Pictured Cliffs Formation will be subjected to a hydraulic fracturing process. Due care will be taken to protect all horizons.

In addition to the above wells El Paso Natural Gas Company, as Unit Operator, will drill any offset wells required to prevent drainage of unitized substances and any other wells requested by the working interest owners.

All of the working interest owners have been contacted and this proposed Drilling Program reflects, insofar as possible, their requests for additional drilling.

If this proposed Drilling Program is acceptable, please signify your approval, as required under Section 10 of the Unit Agreement, in the space provided on the attached sheet and return an approved copy to El Paso Natural Gas Company.

Copies of this proposed Drilling Program are being sent to the working interest owners shown on the attached sheet.

Very truly yours,

EL PASO NATURAL GAS COMPANY

Sam Smith, Manager Land Department

SS:GWO:js

SAN JUAN 27-5 UNIT Working Interest Owners

Mr. John L. Abercrombie The Spur Building 1947 West Gray Avenue Houston 19, Texas

Mr. J. R. Abercrombie P. O. Box 224 Bellaire, Texas

Mr. W. E. Alsup Box 820 Espanola, New Mexico

Mrs. Lela L. Barkley 5322 Institute Lane Houston, Texas

Mrs. Evelyn Ellen Wallace & Mr. James A. Brown, Trustees under the Last Will & Testament of A. W. Brown Park Drive South Rye, New York

Mrs. Evelyn G. Brown Park Drive South Rye, New York

Mr. James A. Brown Park Drive South Rye, New York

Mr. Pablo L. Candelaria, Executor of the Estate of Pablo Candelaria, Deceased Aztec, New Mexico

Colorado Oil & Gas Corporation Denver Club Building Denver, Colorado

Mr. Sam Dazzo & Frances Joy Dazzo 615 Simms Building Albuquerque, New Mexico

General American Oil Company of Texas Attention: Mr. James W. Goss, Jr. Meadows Building Dallas 6, Texas

Estate of G. F. Harrington Central National Bank & Trust Co. Trustee and Executor 5th and Locust Streets Des Moines, Iowa

Mr. Thomas F. Harrington c/o T. H. Harrington P. O. Box 4026, Station "A" Albuquerque, New Mexico Mr. T. H. Harrington P. O. Box 4026, Station "A" Albuquerque, New Mexico

Mr. Ralph H. McCullough 2001 Gulf Building Houston, Texas

Mrs. Catherine B. McElvain Individually and as Executrix of the Estate of T. H. McElvain, Deceased Box 2148 Santa Fe, New Mexico

Mr. Forrest B. Miller 220 Shelby Street Santa Fe, New Mexico

N.B.S. Corporation c/o Mr. Robert E. Fox, Attorney at Law P. O. Box 1713 Santa Fe, New Mexico

Northwest Production Corporation P. O. Box 1796 El Paso, Texas

Pan American Petroleum Corporation Attention: Mr. T. M. Curtis P. O. Box 480 Farmington, New Mexico

Mr. H. O. Pool P. O. Box 1585 Scottsdale, Arizona

Mr. Joe Quinn Route 4, Box 4196 Mesa, Arizona

Mrs. Omega E. Quinn c/o Mildred Ellis P. O. Box 625 Taos, New Mexico

Riasan Company
P. O. Box 4026, Station "A"
Albuquerque, New Mexico

Rincon Oil & Gas Corporation 1126 Mercantile Securities Bldg. Dallas 1, Texas

Mr. M. A. Romero
P. O. Box 2011
Santa Fe, New Mexico

SAN JUAN 27-5 UNIT Working Interest Owners

Southern Petroleum Exploration, Inc. Attention: Mr. John C. Wright P. O. Box 192 Sistersville, West Virginia

Mr. Robert P. Tinnin P. O. Box 896 Albuquerque, New Mexico

APPROVED:		DATE:
•	United States Geological Survey	
	Subject to like approval by the appropriate	
	State Officials.	
APPROVED:		DATE:
•	Commissioner of Public Lands	
	Subject to like approval by the	
	United States Geological Survey and the	

APPROVED:

Oil Conservation Commission
Subject to like approval by the
United States Geological Survey and the
Commissioner of Public Lands.

Oil Conservation Commission.

DATE: June 2, 1964

The foregoing approvals are for the proposed 1964 Drilling Program for the San Juan 27-5 Unit, #14-08-001-950, Rio Arriba County, New Mexico.