LANE MIT		Radioactivity
O MANT		Log
COMPANY	CONT DO:	W. L.
-21. Dil. -35 ID. - 4. Cont.		
		<u>**-36 NO. 10</u>
TID TRUE A STATE OF A	<u></u>	-1
	1960 F	51 & 19601 TWL OF SEC. S. R-37-3
	101 430	STATE: N.MSX.
LOG ZERO DALE IN DALG. ZERO DALG. ZERO PERM. DATUM	101 J.Y. 732 J.I	976 8. R. T. ELEY, 250 8-0 714 - 3 ELEY, 350 ELEY, 352
Vetas 27	N'NY	(+872)
	8	· · · · · · · · · · · · · · · · · · ·
- 2	2	
	2800	
.2	-	
	4	
	2500	
	-	
Seven Riv	ers.	2970-(-531)
-5	-	
	30 8	
]	
	-1	
	7	
	- 3100 -	
	-	
	-	
-2	-	
	-	
	3200	
	÷	
~~~~~~~~~~~~~~~~~~~~~~~~~~~~~~~~~~~~~~~	-	
	4	
	1	
	3300	
	4	
- ~	-	
~~~~~		<u>2</u>
	3400	
	•	
- 5	-	
-	 -	
	33	
	17-1	
- <u>_</u>	4	
	4	
	.]	
	18 S	
Penrose -36	8 26 (-125)
	Г	
	1	
	370	
	.o _	
	-	
	₹ : •	
	<u>ģ 37</u>	76 (-275)
	300 5	
	30 5 1	
	1/2	
	۳, i	<u> </u>

CONTINENTAL OIL COMPANY

· • · ·

State A-36 No. 10

1980' FS&WL, Sec. 36, T20S, R37E

Type log for proposed EUMONT HARDY UNIT, EUMONT POOL, LEA COUNTY, NEW MEXICO

Run on May 7, 1957

.

•

.

SUMMARY DATA SHEET

- *

EUMONT-HARDY WATERFLOOD

Ger	Deral
l.	Area of Proposed Unit, Acres 1930
2.	Number of Producing Oil Wells in Proposed Unit, 4-1-66 33
3.	Cumulative Oil Production, Proposed Unit, 4-1-66, Barrels 2,870,473
4.	Average Oil Production, Proposed Unit, March, '66, BPD/Well 2.1
5.	Average Water Production, Proposed Unit, March, 166 BPD/Well 0.5
6.	Average GOR, Proposed Unit, March, '66, CF/B 18,550
7.	Estimated BHP in Proposed Unit, psi 300
Geo	ological Data
l.	Producing FormationQueen ~
2.	Average Depth, Feet3600
3.	Type StructureLocal Synclinal Depression on Flank of Anticline.
4.	Estimated Gas-Oil Contact, Feet
5.	Primary Pore Volume, Acre-Feet 21,499 (Hardy Area) 21,499 (Unit) 18,826
Res	ervoir Properties
1.	Estimated Original Reservoir Pressure, psi 1400
2.	Average Rock Properties Porosity, Percent 16.7 Permeability, Millidarcies 22.6
3.	Estimated Water Saturation, Percent 36
4.	Reservoir Cil Properties Estimated Eubble-Point Pressure, psi 1400 Initial Volume Factor 1.215 Volume Factor, Start of Flood 1.104 Initial Solution GOR, CF/B 465 Initial Oil Viscosity, cp98 API Gravity, Degrees 35
5.	Estimated Original Oil in Place, Bbls./AF 581
6.	Estimated Original Oil in Place, Bbls. (Hardy Area) 14,650,000 (Unit) 12,840,000
7.	Oil Saturation Start of Flood, Percent 45
8.	Residual Oil Saturation, After Flood, Percent 30.0
9.	Producing MechanismCombination Gas Cap Expansion and Solution Gas

Summary Data Sheet Page 2

_

Reserve Estimates

1.	Ultimate Primary Recovery, Bbls. (Hardy Area) 3,382,000 (Unit) 2,885,000
2.	Primary Recovery, Percent of Oil in Place 23
3.	Areal Sweep Efficiency, Estimated, Percent 80
4.	Vertical Sweep Efficiency, Estimated, Percent 75
5.	Total Volumetric Sweep Efficiency, Percent 60
6.	Secondary Oil in Place, Bbls./AF 176
7.	Secondary Oil in Place, Bbls. (Hardy Area) 3,784,000 (Unit) 3,314,000
8.	Estimated Remaining Primary Oil from 4-1-86, Bbls. (Hardy Area, 17,000 (Unit) 15,000
9.	Recoverable Secondary Oil (Hardy Area) 2,100,000 (Unit) 1,988,000
10.	Secondary Recovery, Percent of Oil in Place (Unit) 15.5
11.	Pore Volumes of Water to be Injected45

.

--- *

Pan American Hill "A" No. 2 Hill "A" No. 4 Hill "A" No. 6 Hill "C" No. 3 Hill "C" No. 4	<u>Anadarko</u> Mae Currie No. 1	Meyer B-31 No. 3	State F-1 No. 3 State F-1 No. 4 State KK-36 No. 1 State KK-36 No. 2 State KM-36 No. 1 Meyer B-31 No. 1	ate A-36 No. ate A-36 No. ate F-1 No.	ate A-36 No. ate A-36 No.	Continental Oil Company State 25 No. 2 3 State 4-25 ⁴ No. 1 3 State A-36 No. 1 3	ompany, Lease a ell No.
3785 3770 3750 3755 3780	3773'	3800'/3793'	3780 3780 3715 3683 3790	830'/381 835' 800' 807' 807'	80 80	any 3800' 3800' 3845'/3790'	Total Depth and/or PBD
13" 13" 13" 13"	10 3/4"	8 5/8"	" 118 5/8" 5/8" 5/8" 3/4"	8 5/8" 8 5/8" 8 5/8" 10 3/4"	5/8"	8 5/8 8 5/8" 10 3/4"	Surface Size
298 293 271 311 268	180	323	っちきしるよう	2 2 2 2 2 2 1 2 2 4 2 4 -	てらり	311 349 224'	Casing Depth
200 20 180 200 200	100	225	225 225 225 225 225	225 225 225	NN	250 225 225	Cement
9 9 5/8 5/8 8 5/8 8 5/8 8 5/8 8 7 8 7 8	8 5/8"		7 5/8"	7 5/8"		N 7 5/8"	Int. Size
1385 1373 1386 1386 1336	1328'	None	None None None None 1369	None None 1355'	None None None	None None 1378	Casing Depth
5000 5000 5000	100		425	425		425	Cement
7" 7" 5 1/2" 7"	7"	4" peri 5 1/2"	1/2" 1/2" 1/2" 1/2"	5 1/2" 5 1/2"	1/1 1/s	1/2	Produc Size
3515 3510 3528 3465 3522	3492'	1ner 99'	684900	1887 19932	d line 515' 799' 798'	.79	tion Cas Depth
300 300 225 300 300	100	3502-5790 1360	900 400 200 200		H004	500	ing Cement
(OH) 35 15 - 3785 ' (OH) 35 10 - 3770 ' (OH) 35 28 - 3750 ' (OH) 3465 - 3755 ' (OH) 35 22 - 3780 '	(OH) 3492-3773'	(P)3654-3788'	(OH) 35 / 0 - 3 / 4 (OH) 35 10 - 378 (P) 3645 - 3769 (P) 3630 - 3700 (OH) 3598 - 368 (OH) 3596 - 379)3600-373)3600-373)3610-374 H)3496-38	790 (OH) 3515-37 (P) 3662-379 (P) 3602-379		Producing Int. (P) Perf. (OH) Open Hole

EUMONT-HARDY POOL UNIT - INJECTION WELL DATA

EXHIBIT No. 5

<u>Two States</u> Hill No. 2	<u>Gulf Oil Company</u> Bell Ramsay No. 1	<u>Skelly Oil Company</u> Hill No. 1 Hill No. 3 Hill No. 5	Page 2 Company, Lease Well No.
3785 1	<u>1</u> 1 3820'/3816'	oany 3870 3730 3741	and Total Depth and/or PBD
7 ç		10 16" 16"	
	8 5/8" 409'	10 3/4" 186' 16" 158 16" 134'	Surface Casing
175	325	150 150 150	ng h Cement
			Int. C Size
None	None	None None None	Casing Depth Cement
5 1/2" 3528'	5 1/2"	7" 7"	SI
	3820'	3530 3520 3510	Production Casing ze Depth Cem
250	375	500 250 250	asing Cement
(OH) 3528-3785 '	(P)3660-3762'	(OH) 3530-3870' (OH) 3520-3730' (OH) 3510-3741'	Producing. Int (P)Perf. (OH)Open Hole

EXHIBIT No. 5

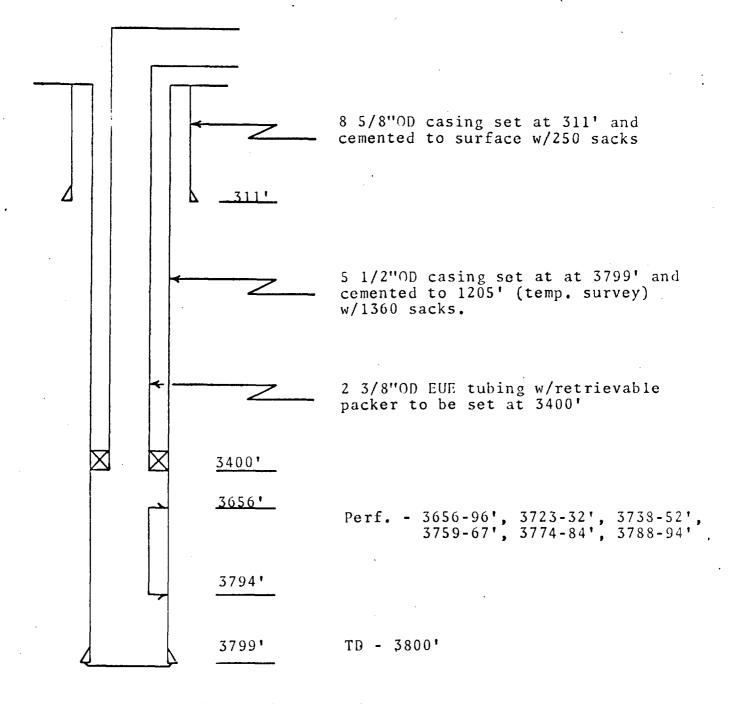
•

Eumont-Hardy Injection Well Data

WATER	INJECTION	WELL	DATA
and the second division of the second divisio			

Continental - State 25 No. 2

Elev. - BHF-3500' DF-3510'

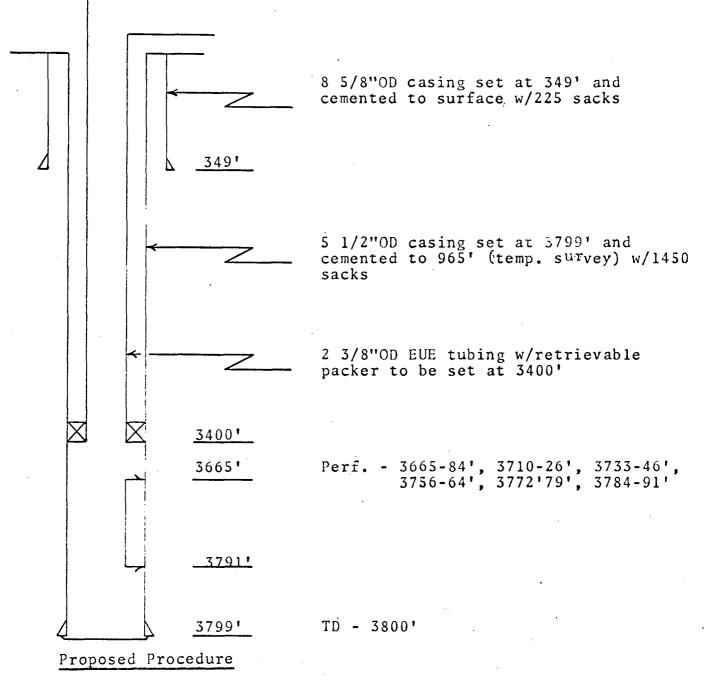


Proposed Procedure

Tag bottom & tally out. Clean out to 3796'. Run tubing w/packer to be set at 3400' Connect up well for injection down tubing. 1.

- 2.
- 3.

WATER WELL INJECTION	I DATA
Continental - State	25"9" A-25 No. 1
Elev BHF-3502' DF-3512'	

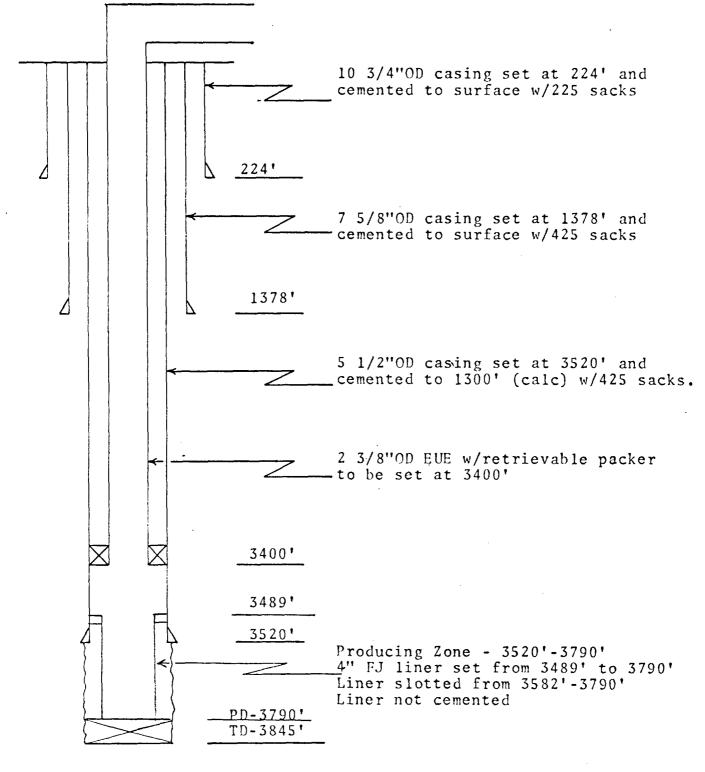


Tag bottom & tally out. Clean out to 3795' Run tubing w/packer to be set at 3400' Connect up well for injection down tubing. 1.

2. 3.

Continental - State A-36 No.1

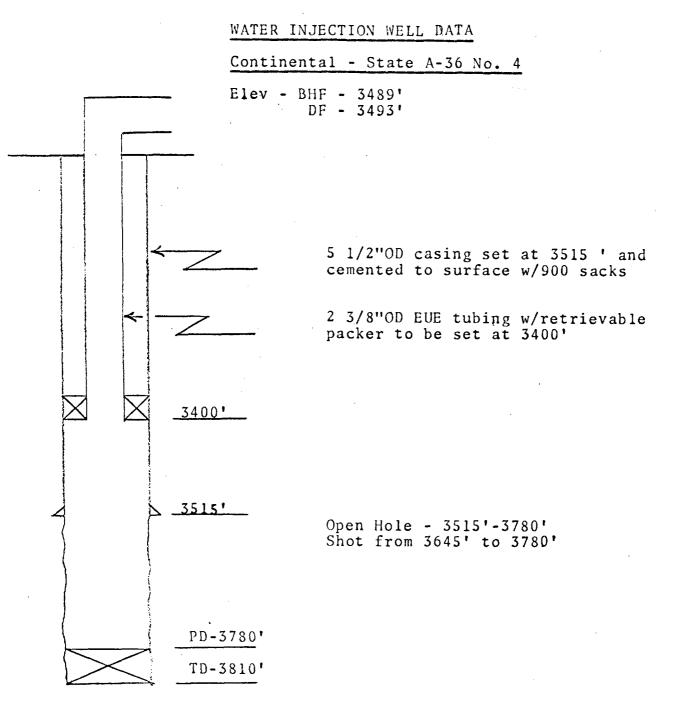
Elev. - BHF-3496'



Proposed Procedure

Tag bottom & tally out. Clean out to 3790'
 Run tubing with packer to be set at 3400'

3. Connect up well for injection down tubing.

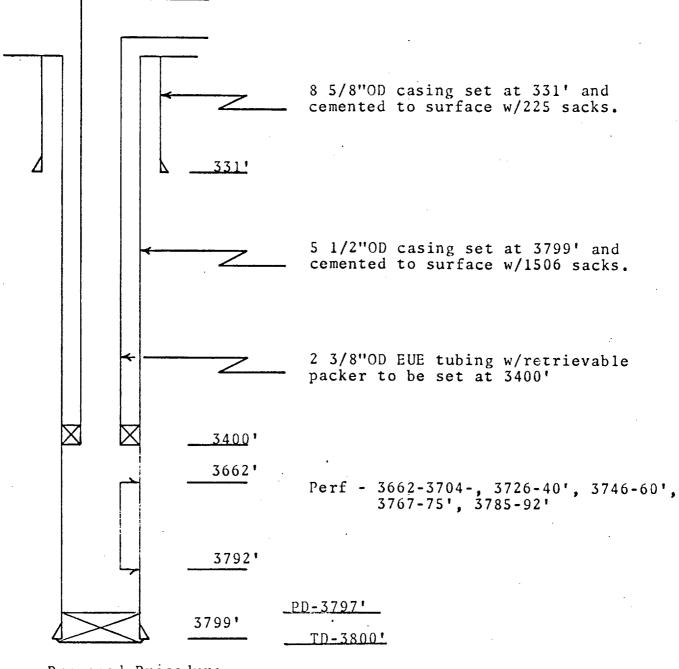


Proposed Procedure

Tag bottom - tally out. Clean out to PD of 3780' Run tubing w/packer to be set at 3400' Connect up well for injection down tubing. 1. 2.

Continental - State A-36 No. 5

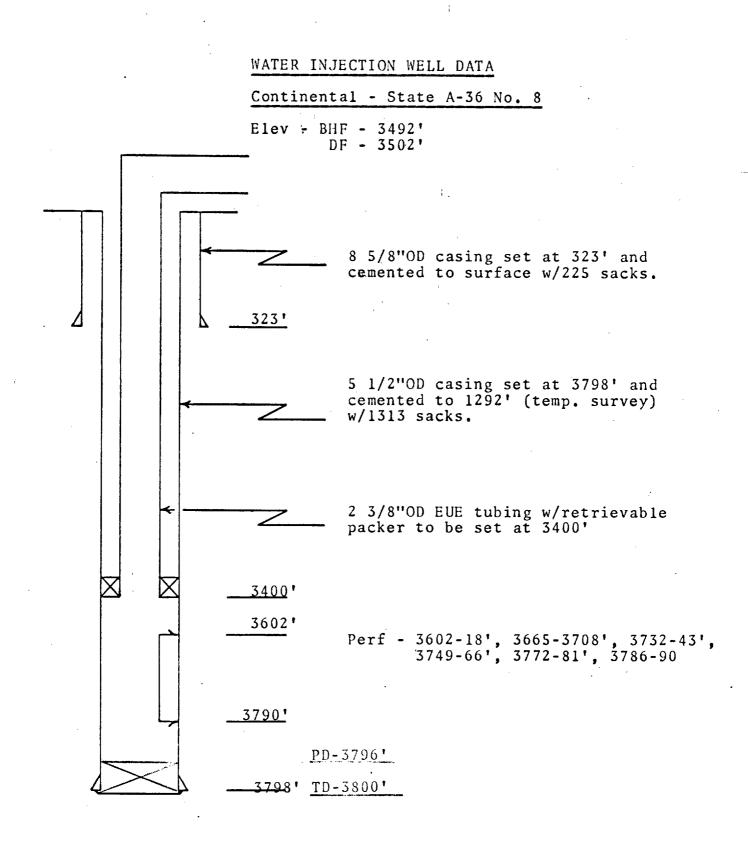
Elev. - DF-3507'



Proposed Procedure

Tag bottom & tally out. Clean out to 3795' Run tubing w/packer to be set at 3400' Connect up well for injection down tubing. 1.

- 2.3.



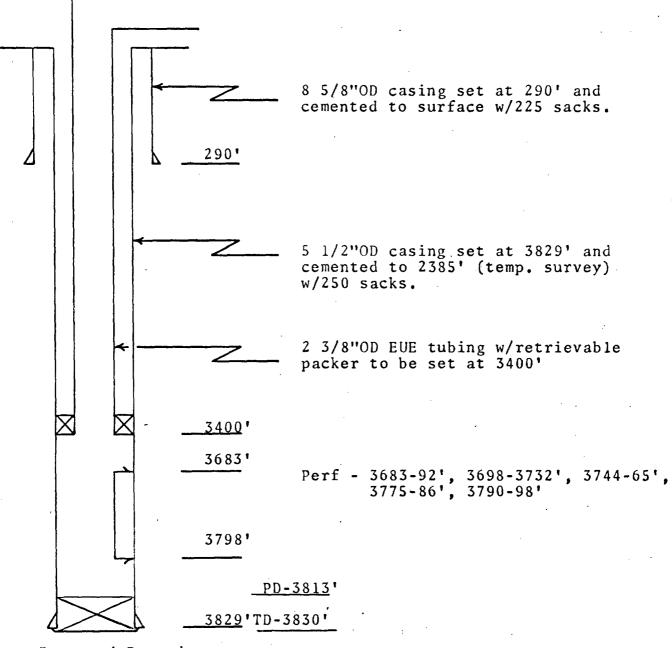
Proposed Procedure

Tag bottom & tally out. Clean out to 3792'. Run tubing w/packer to be set at 3400'. 1. 2.

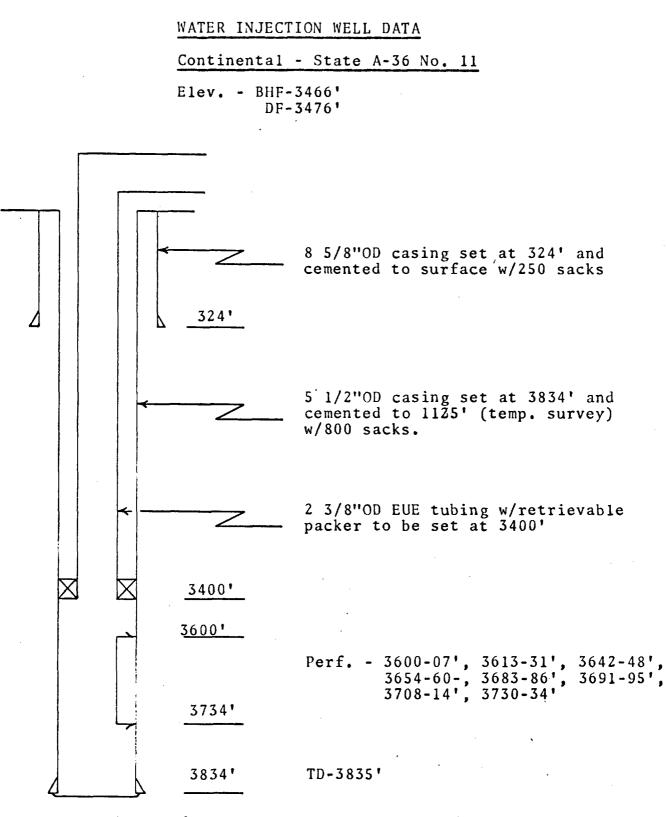
Connect up well for injection down tubing. 3.

Continental - State A-36 No. 9

Elev. - BHF-3502* DF-3512'



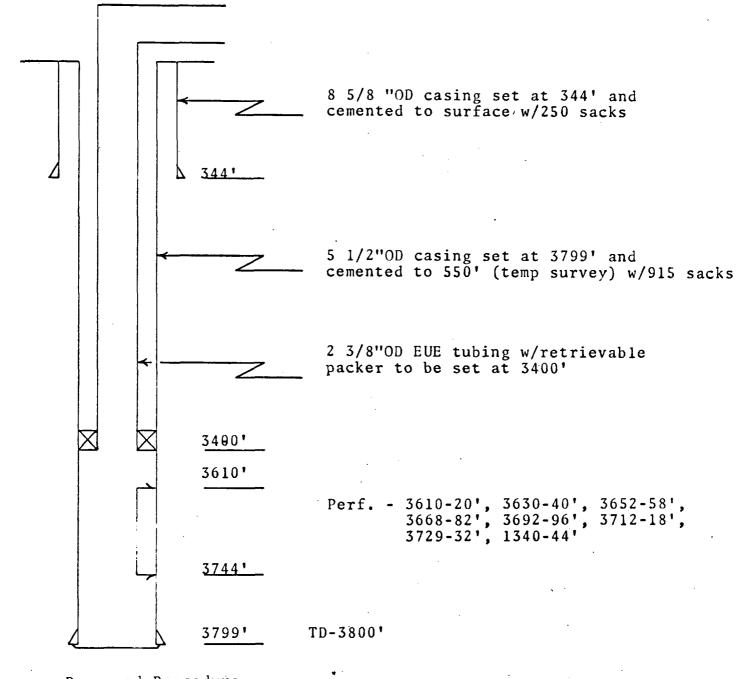
- Tag bottom tally out. Clean out to 3800' Run tubing w/packer to be set at 3400' Connect up Well for injection down tubing. 1.
- 2.
- 3.



- 1.
- 2.
- Tag bottom tally out. Clean out to 3737' Run tubing w/packer to be set at 3400' Connect up well for injection down tubing. 3.

Continental - State A-36 No. 12

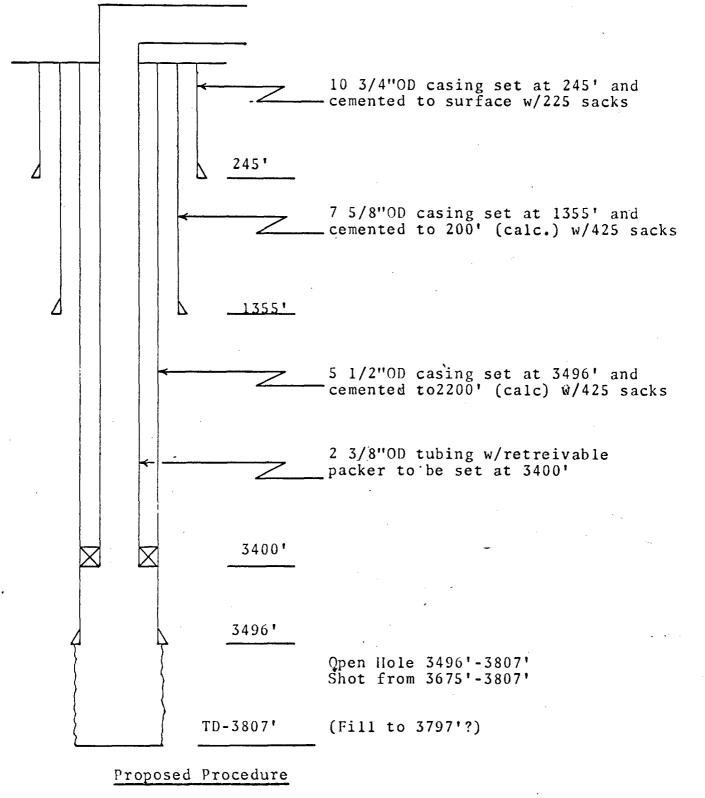
Elev. BHF - 3480' DF - 3490'



- 1.
- 2.
- Tag bottom tally out. Clean out to 3747' Run tubing w/packer to be set at 3400' Connect up well for injection down tubing. 3.

Continental - State F-1 No. 2

Elev. - BHF-3501'

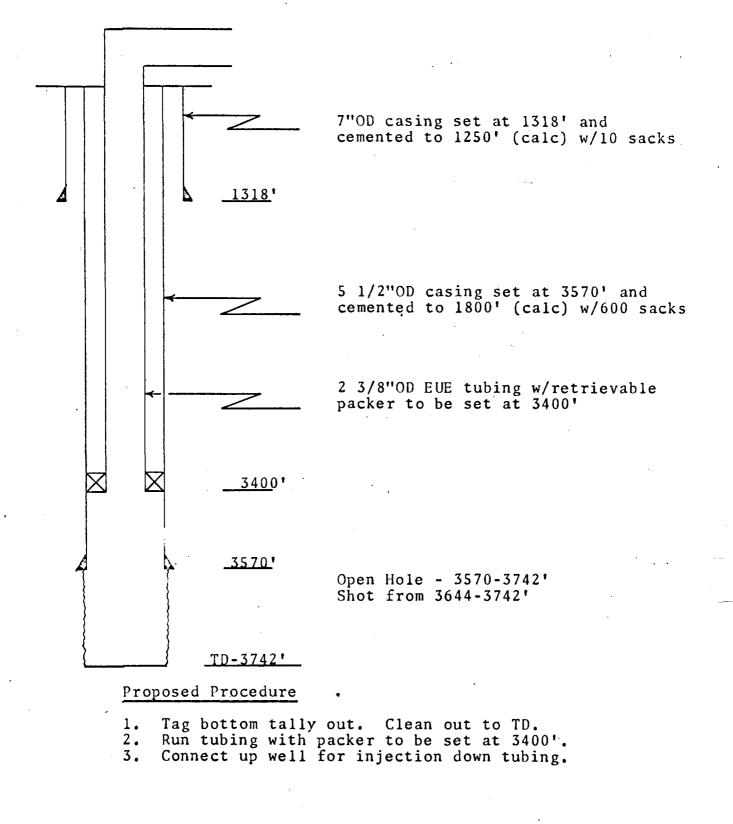


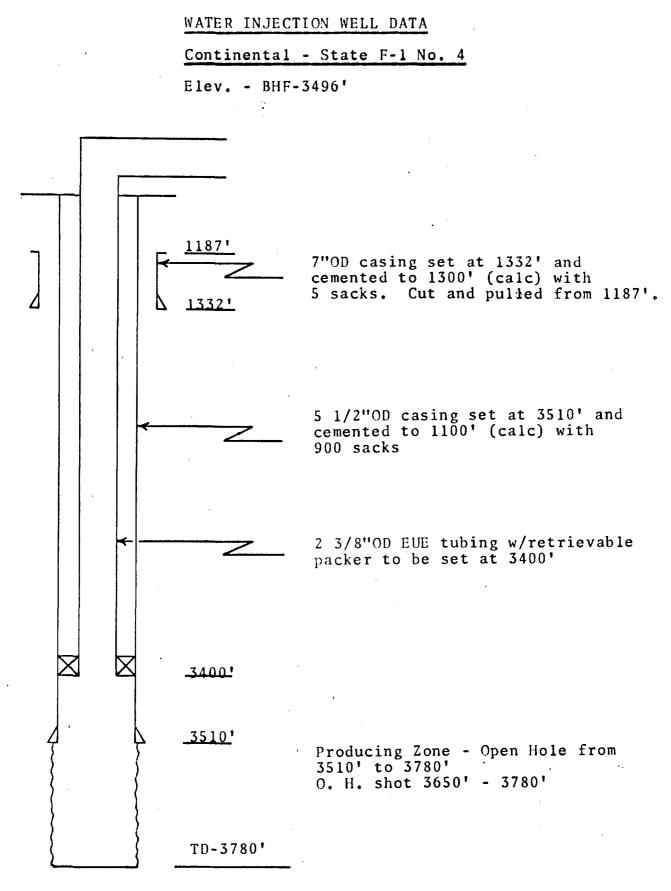
Tag bottom tally out. Clean out to 3807' Run tubing w/packer to be set at 3400' Connect up well for injection down tubing. 1.

2.

Continental - State F-1 No. 3

Elev. - BHF-3496'





Proposed Procedure

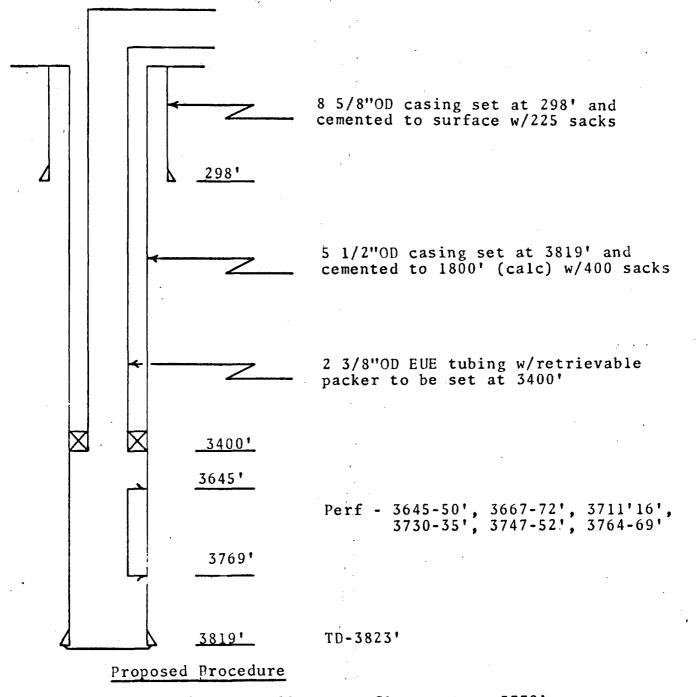
:--

Tag bottom - tally out. Clean out to TD. Run tubing w/packer to set at 3400'. Connect up well for injection down the tubing. 1.

2. 3.

Continental - State KK 36 No. 1

Elev. - ØF-3503'

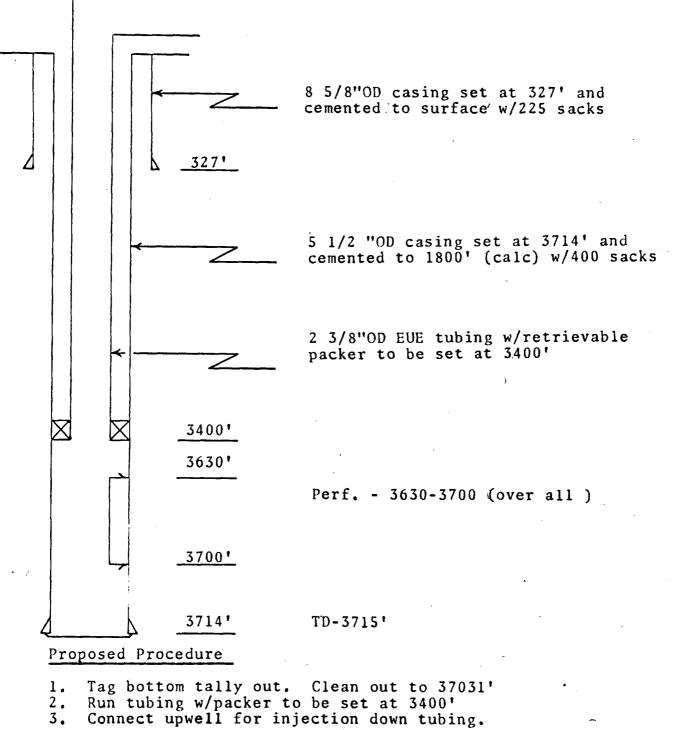


Tag bottom tally out. Clean out to 3772'
 Run tubing w/packer to be set at 3400'.
 Connect up well for injection down tubing.

Exhibit No. 5-13

Continental - State KK-36 No. 2

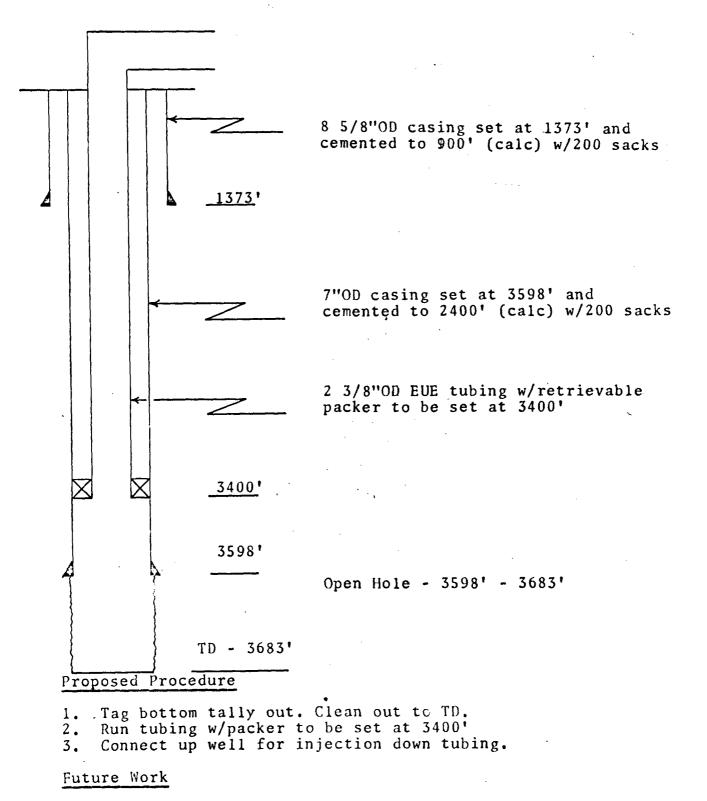
Elev. - BHF - 3505'



- 3.

Continental - State KM-36 No. 1

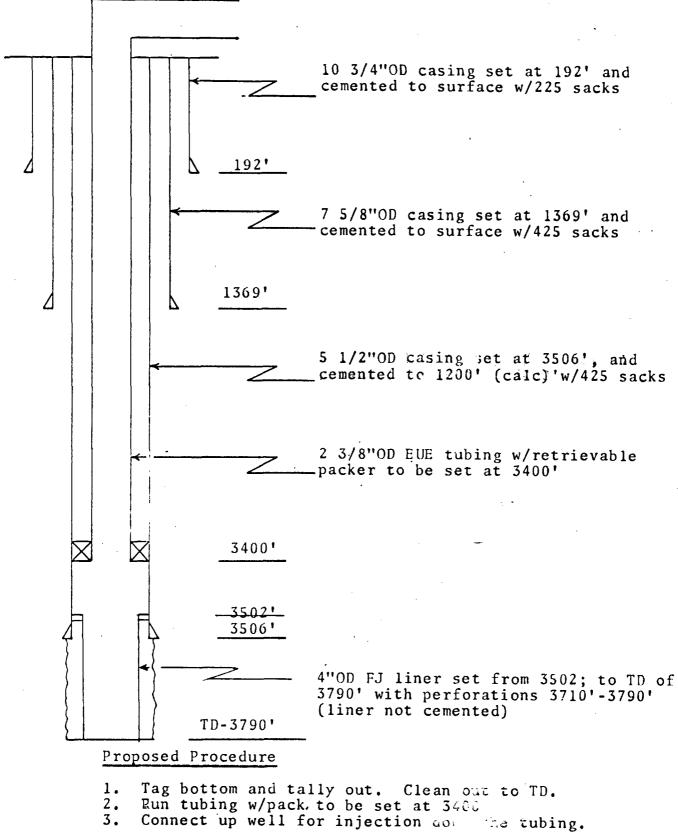
Elev. BHF - 3506'



1. Deepen to 3773'

Continental - Meyer B-31 No. 1

Elev. DF-3500'



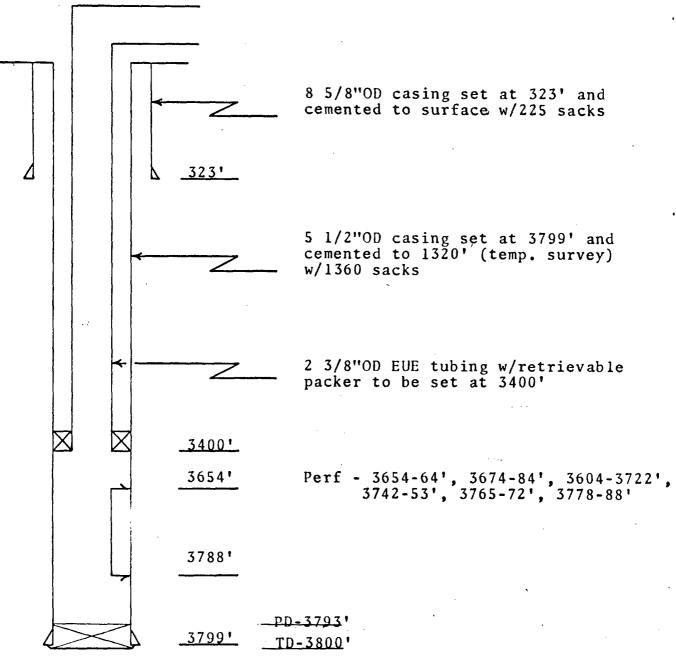
2.

3.

Exhibit No. 5-16

Continental - Meyer B-31 No. 3

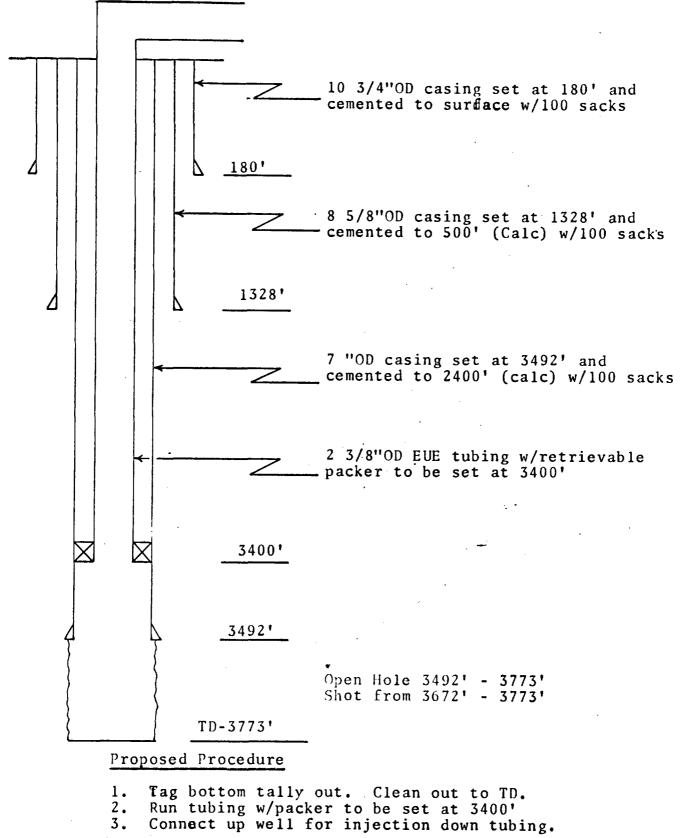
Elev. - BHF-3502' DF-3512'



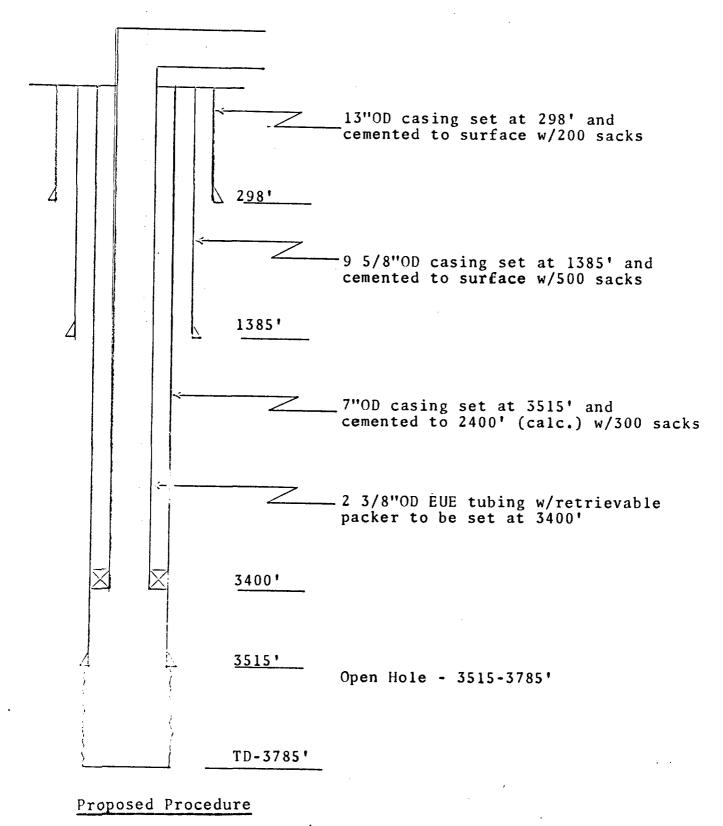
- Tag bottom & tally out. Clean out to 3790' Run tubing w/packer to be set at 3400' Connect up well for injection down tubing. 1.
- 2.
- 3.

Anadarko - Mae Currie No. 1

Elev. - BHF-3504'



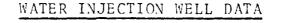
WA	TER	INJECT	TION	WELL	DATA
Pan	Am -	<u>Hill</u>	''A''	No.	2
E 1	ev.	- BHF	- 34	1 92'	



1.

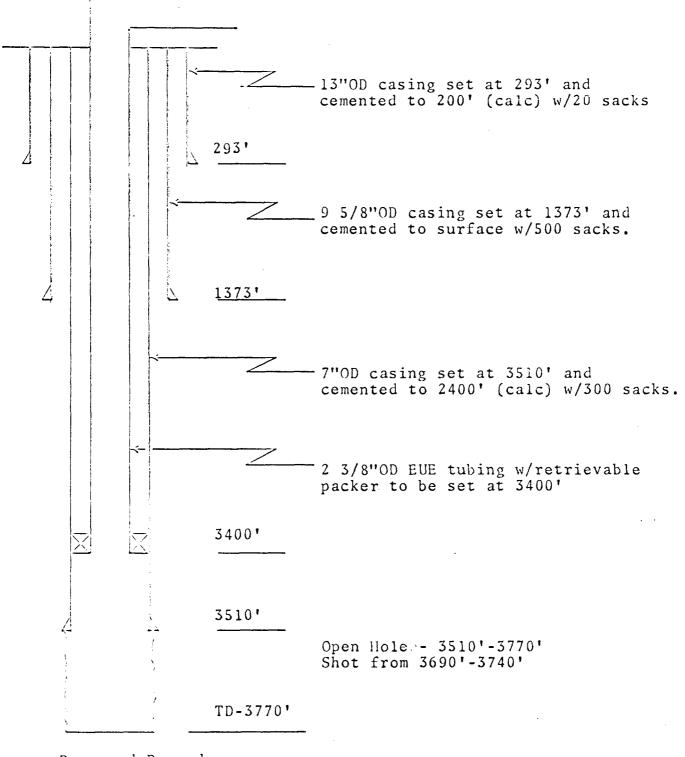
2.

Tag bottom - tally out. Clean out to TD. Run tubing w/packer to be set at 3400' Connect up well for injection down tubing. 3.



Pan Am - Hill "A" No. 4

Elev. - BHF-3489'

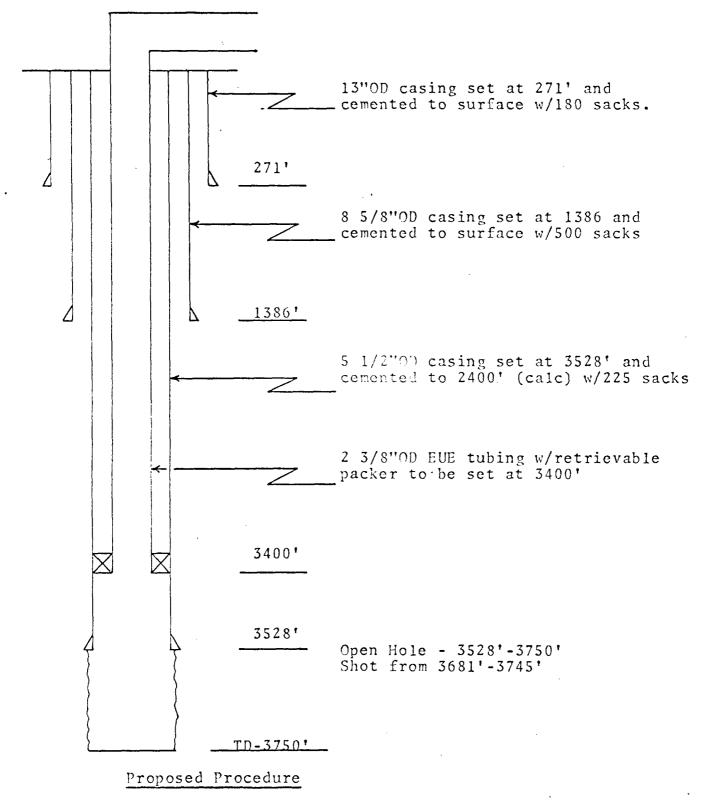


Proposed Procedure

Tag bottom - tally out. Clean out to 3745'. Run tubing w/packer to be set at 3400' Connect up well for injection down tubing. 1.

2.

Pan	Am	-	Hil	. 1	<u>''</u> \!''	No.	6
Elev	7.	-		-	88' 01'		

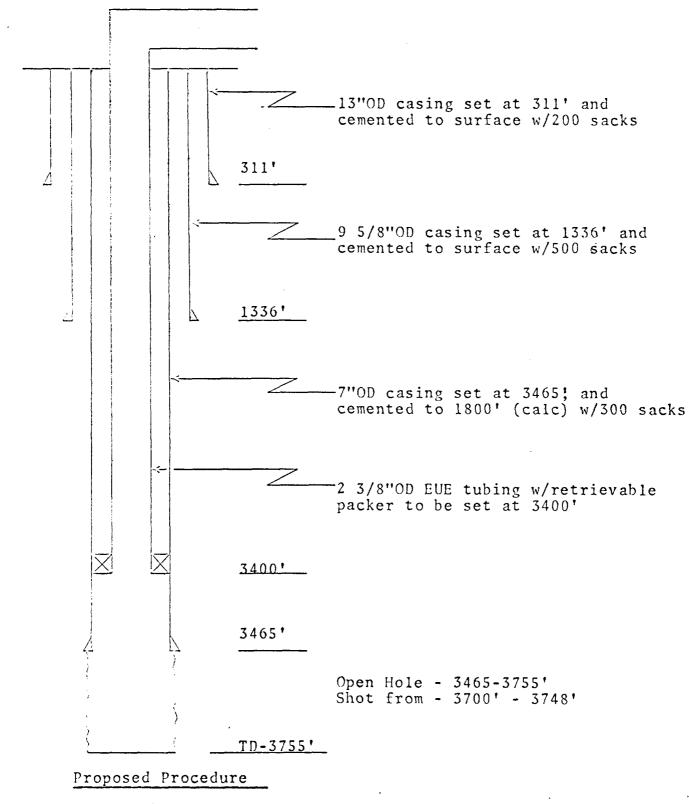


Tag bottom - tally out. Clean out to TD. Run tubing w/packer to be set at 3400'. Connect up well for injection down tubing. 1.

2. 3.

Pan	Am	-	Hill	"C"	No.	3

Elev. - BHF-3457' DF-3472'



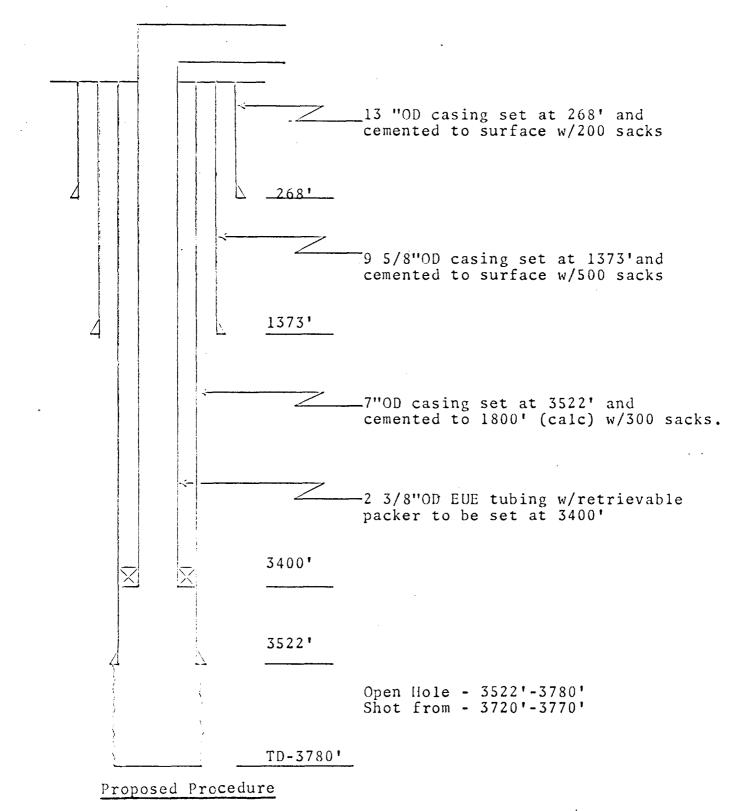
Tag bottom - tally out. Clean out to 3750'.
 Run tubing w/packer to be set at 3400'
 Connect up well for injection down tubing.

Exhibit No. 5-22

WATER	INJECTION	WELL	DATA

Pan Am - Hill "C" No. 4

Elev. - BHF-3479'



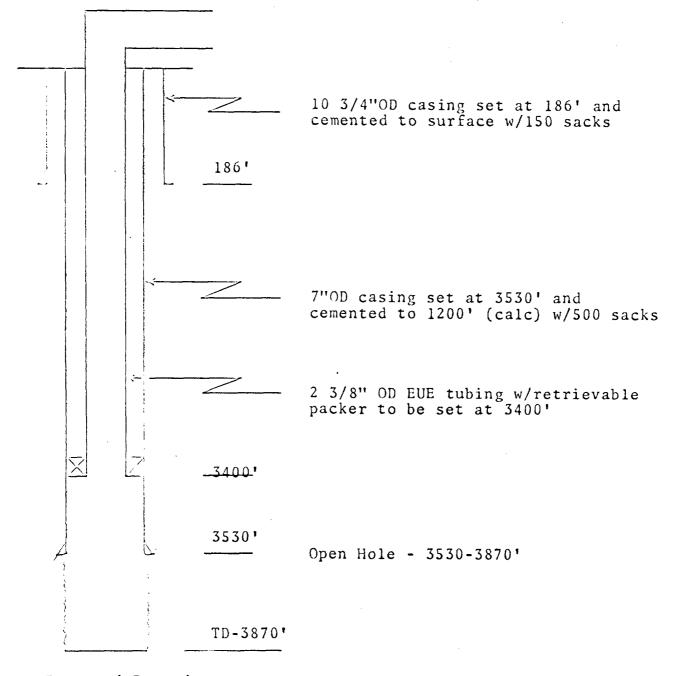
Tag bottom - tally out. Clean out to 3775'. Run tubing w/packer to be set at 3400' Connect up well for injection down tubing. 1.

2.3.

WATER	INJECTION	WELL	DATA		
المربي بين الانتراك التي بين بين الي بين الي المربي الكراف التي الك ^ر اف التي التكري الكرافي الكرافي المراكر					

Skelly Oil - Hill No. 1

Elev. - BHF-3493'

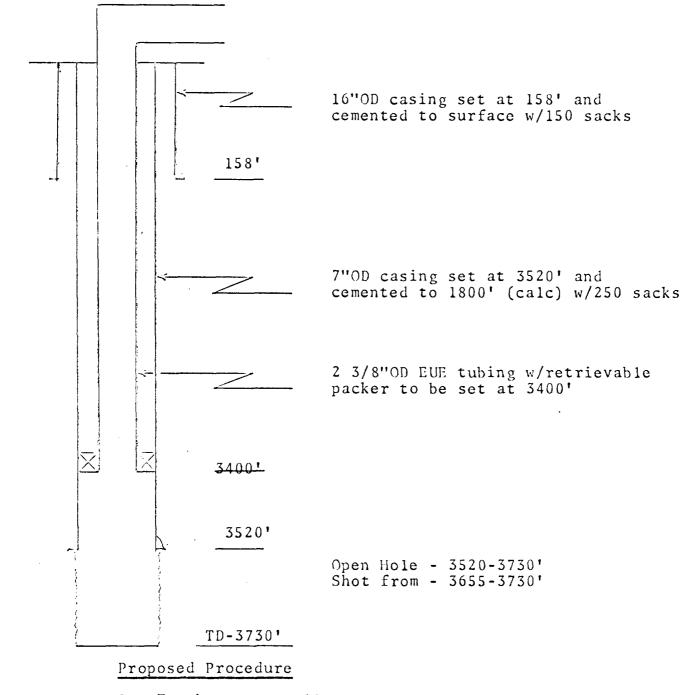


- Tag bottom tally out. Clean out to TD. Run tubing w/packer to be set at 3400' Connect up well for injection down tubing. 1. 2.
- 3.

WATER	INJECTION	WELL	DATA

Skelly Oil - Hill No. 3

BHF-3495' Elev.



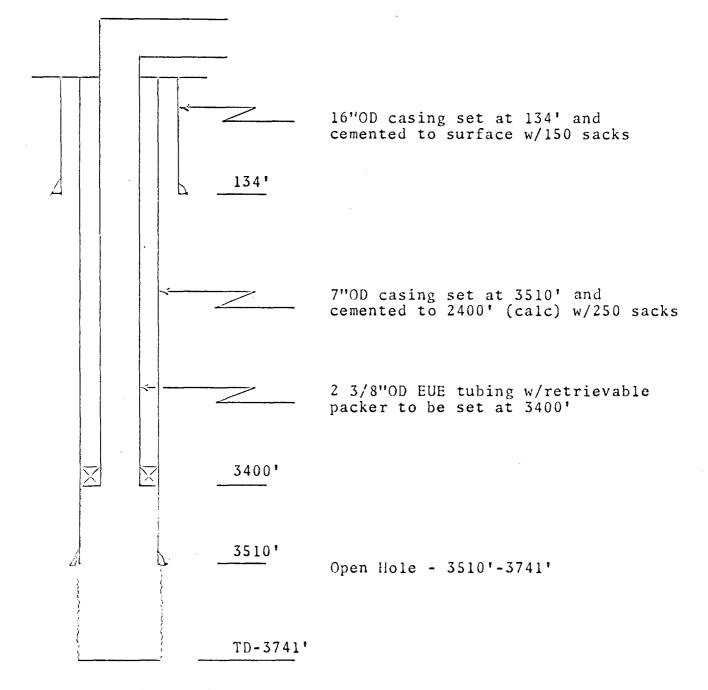
1.

Tag bottom - tally out. Clean out to TD. Run tubing w/packer to be set at 3400'. Connect up well for injection down tubing. 2. 3.

Skelly Oil - Hill No. 5

.

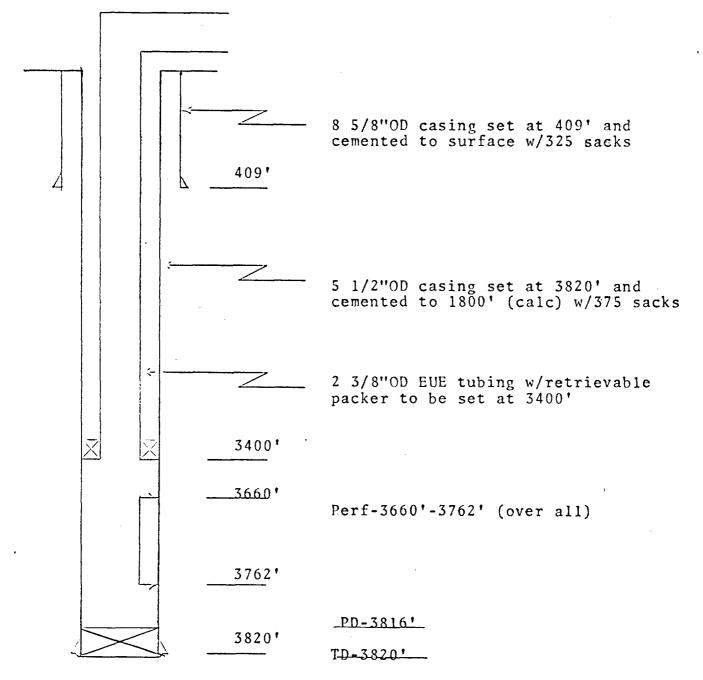
Elev. - BHF-3471'



- 1.
- Tag bottom tally out. Clean out to TD. Run tubing w/packer to be set at 3400'. Connect up well for injection down tubing. 2.3.

Gulf_Oil - Bell Ramsay No. 1

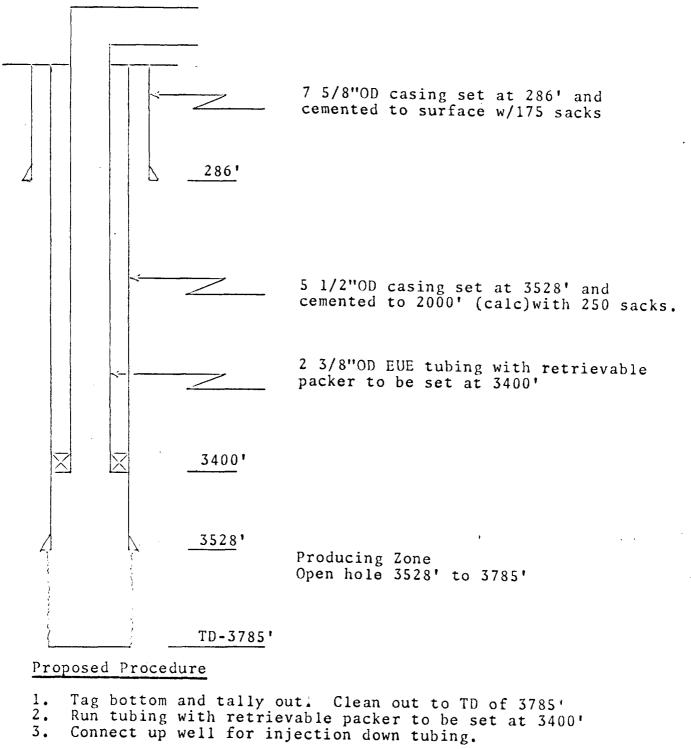
Elev. - BHF-3513'

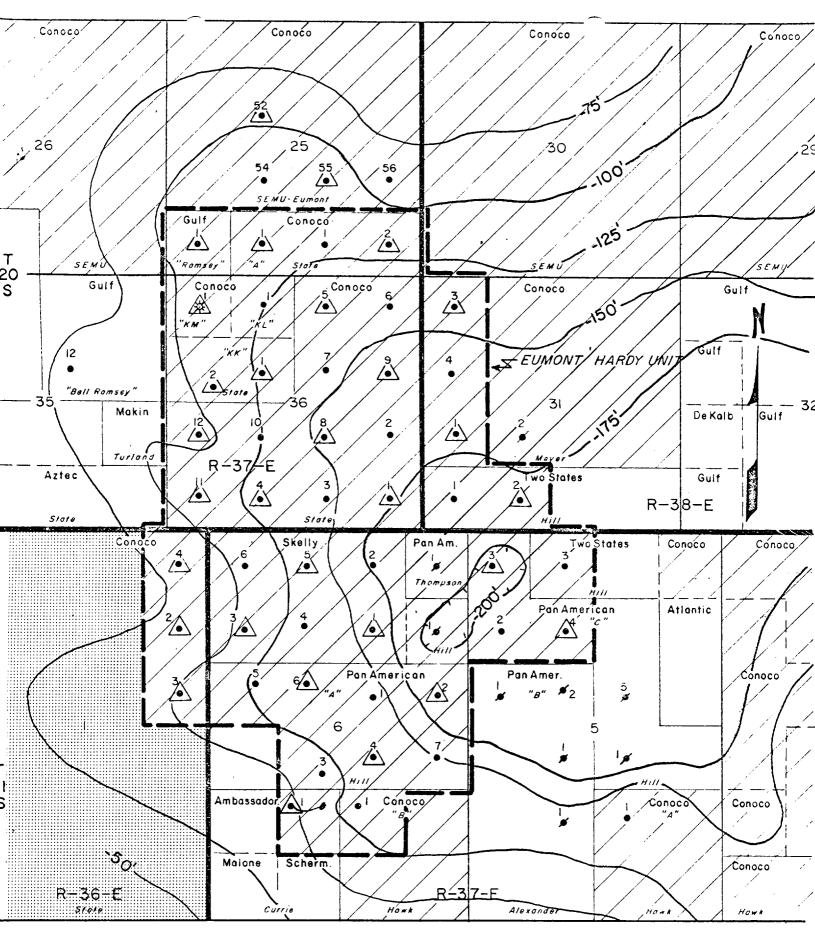



- Tag bottom tally out. Clean out to 3765'. Run tubing w/packer to be set at 3400'. Connect up well for injection down tubing. 1.
- 2.
- 3.

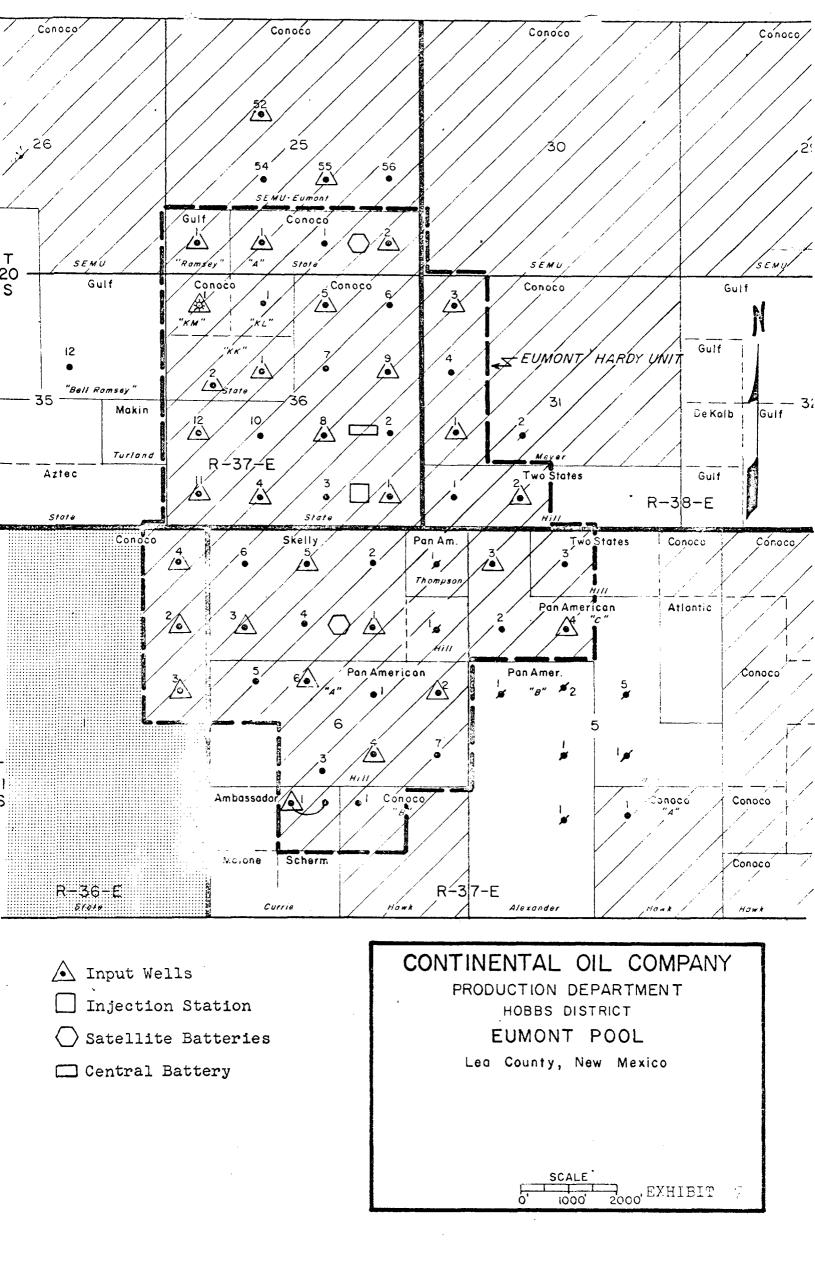
Two State - Hill No. 2

Elev. - DF-3495'



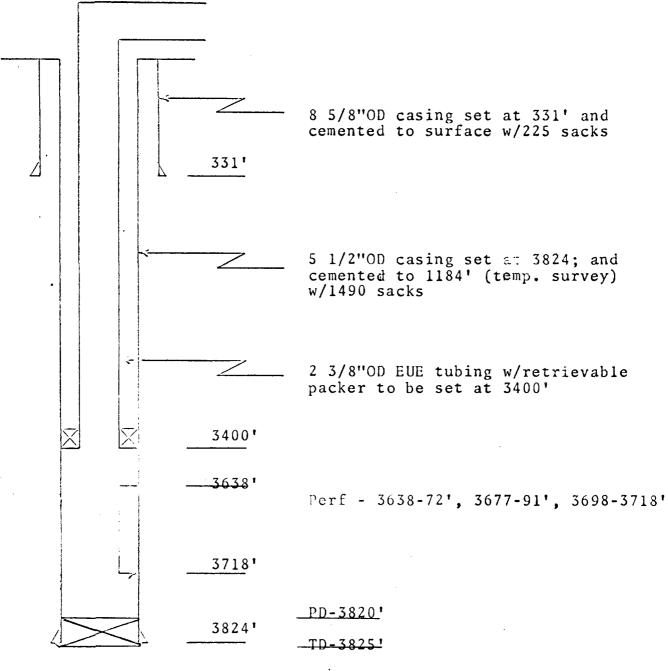






	Continental Oil Co. SEMU No. 52 SEMU No. 55	Company, Lease and Well No.
	<u>et al</u> 3825'/3820' 3900'/3898'	Total Depth and/or PBD
· .	8 5/8" 331 8 5/8" 329"	SEMU-EUMONT Surface Casing Size Depth Ce
	225 225	LE ASE
·	None None	- INJECTION WELL Int. Casing Size Depth
	იაი	
	1/2" 3824" 1/2" 3899"	E Production Casing Size Depth Ceme
	1490 1500	EXHIBIT No. Prosing (P
	(P)3638-3718' (P)3660-3778'	No. 8 Producing Int. (P) Perf. (OH) Open Hole

WATER	INJECT	TION	WEI	LL D/	ATA
<u>Contin</u>	ental	- S	SEMU	No.	52
Elev.			518 528		



Proposed Procedure

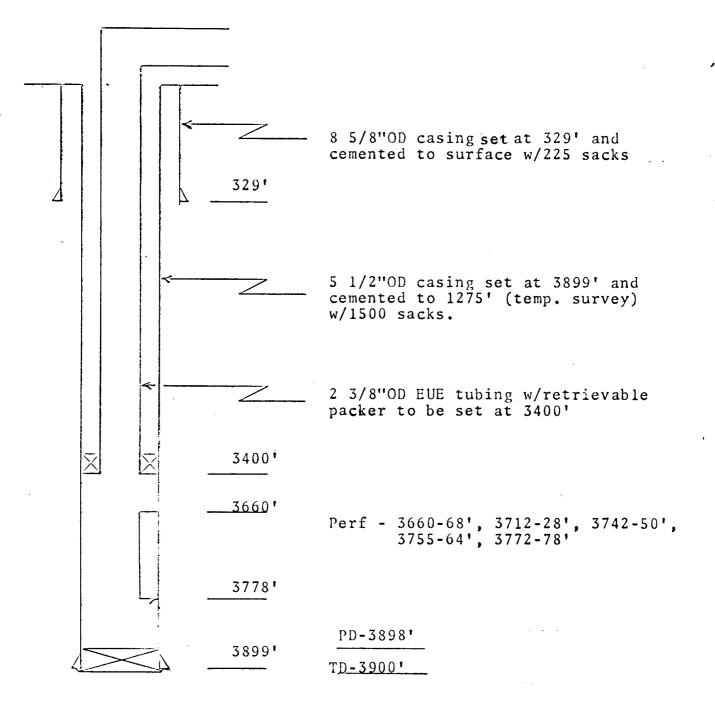
Tag bottom - tally out. Clean out to 3722'. Run tubing w/packer to be set at 3400' Connect up well for injection down tubing. 1.

- 2.
- 3.

WATER INJECTION WELL DATA

Continental - SEMU No. 55

Elev. - BHF-3513' DF-3523'



Proposed Procedure

Tag bottom tally out. Clean out to 3781'. Run tubing w/packer to be set at 3400'. Connect up well for injection down tubing. 1.

2.

3.



CONTINENTAL OIL COMPANY

Р. О. ВОХ 460

Hobbs, New Mexico 88240

August 9, 1967

1001 NORTH TURNER TELEPHONE: 393-4141

PRODUCTION DEPARTMENT HOBES DISTRICT L. P. THOMPSON District Manager G. C. JAMIESON Assistant District Manager

> Oil and Gas Supervisor(6) U. S. Geological Survey P. O. Box 1878 Roswell, New Mexico

Commissioner of Public Lands (2) P. O. Box 1148 Santa Fe, New Mexico

Secretary Director New Mexico Oil Conservation Commission P. O. Box 2088 Santa Fe, New Mexico

> Re: Eumont Hardy Unit Lea County, New Mexico

Gentlemen:

Forwarded herewith are copies of revised Exhibits "A" and "B" to the Unit Agreement for the subject unit. Also attached is a revised copy of the tabulation of unitization parameters showing the basis for participation of each tract.

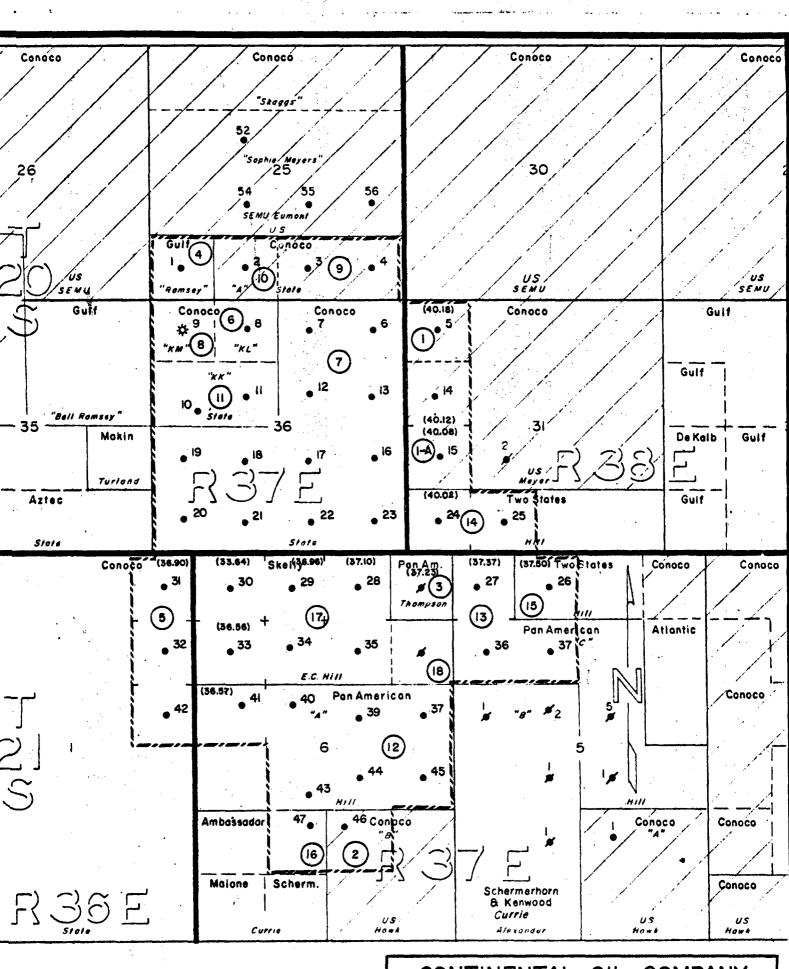
You will note that Tract No. 1 has been subdivided due to a difference in royalty rate. Also, Tracts 14 and 15 have been assigned to the remaining working interest owners by Two States Oil Company et al who have retained an overriding royalty.

Yours very truly,

Mampoor

LPT-JS Attach PIONEERING IN PETROLEUM PROGRESS SINCE 1875

67 AUS 14 1.7 8 05



EUMONT HARDY UNIT BOUNDARY

(2) TRACT NUMBERS

(36.90) ACRES IN NON-STANDARD LOTS

CONTINENTAL OIL COMPANY PRODUCTION DEPARTMENT HOBBS DISTRICT EUMONT POOL Leg County, New Mexico

SCALE

1000

ሞ

EXHIBIT A

2000'

	ס	ហ	4		ω	N	ц ц	يسغ	No.
	NE/4 NW/4 Sec. 36, T20S, R37E	Lots 1, 8, 9 Sec. 1, T21S, R36E	SW/4 SW/4 Sec. 25 T20S, R37E		Lot 1, Sec. 6 T2LS, R37E	NW/4 SE/4 Sec. 6, T21S, R37E	Lots 2 & 3, Sec. 31 T2OS, R38E	Lot 1, Sec. 31, T2OS, R38E	Description of Land
1) C:: b : o o t	40.00	116.90	40.00	Four Federal	37.23	40.00	80.20	40.18	No. of Acres
20+ +2 00d x2+	в-2366 Нвр	B-1535 HBP	в 230-1 2-28-38 НВР	tracts	LC 034749 1-1-69	LC 031741(b) HBP	LC 031696(b) HBP	LC 031696(b) HBP	Serial No. & Expiration Date
55051+ J 5+0500+	State of N. Mex. 12.5%	State of N. Mex. 12.5%	State of N. Mex. 12.5%	contining 197.61 a	USA-12.5% to 25%	USA-12.5% SS to 33.33%	USA Sched. "D"	USA-12.5%	Basic Royalty
)	Conti- nental 011 Co.	Conti- nental Oil Co.	Gypsy Oil Co.	acres or 10	Pan American Petr. Corp.	Est. of Wilbur C. Hawk	Sophia Meyer	Sophia Meyer	Record Lessee
Detroloum Iand & Dovalty Syndleate	Continental Oil Co.	Continental Oil Co.	Gulf Oil Corp. (See Note 1, below)	10.24% of Unit Area.	Pan American Petr. Corp.	Continental Oil Co. Atlantic Richfield Co. Pan Am. Petr. Corp. Chevron Oil Co.	Continental Oil Co. Atlantic Richfield Co. Pan Am. Pet. Corp. Chevron Oil Co.	Continental Oil Co. Atlantic Richfield Co. Pan Am. Petr. Corp. Chevron Oil Co.	Working Int. Owner and Percentage
d f no t n	100%	100%	100%		100%	~~~~~~~~~~~~~~~~~~~~~~~~~~~~~~~~~~~~~~	~~~~~~~~~~~~~~~~~~~~~~~~~~~~~~~~~~~~~~	\$\$\$\$ \$ \$ \$ \$ \$ \$ \$ \$ \$ \$ \$ \$ \$ \$ \$ \$ \$	
	None	None	None		None	None	None	None	Overriding Royalty Ownership
	1.03698%	3.59273%	0.81514%		2.02859%	0.89907%	5.35276%	0.58714%	Tract Partici- pation

EXHIBIT "B" EUMONT HARDY UNIT AGREEMENT

(1) Subject to 20% net profit interest of Petroleum Land & Royalty Syndicate.

8-1-67 eff. 6-1-67

13	12		11	10	9	œ	7	Tr.
Lots 4, 5, 6, Sec. 5, T21S, R37E	Lots 9, 10, 11, 12, 14, 15, 16, Sec.6 T21S, R37E	Π	S/2 NW/4 Sec. 36, T20S, R37E	SE/4 SW/4 Sec. 25 T20S, R37E	S/2 SE/4 Sec. 25 T2OS, R37E	NW/4 NW/4 Sec. 36 T20S, R37E	E/2, SW/4 Sec. 36, T20S, R37E	Description of Land
117.37	276.57	Eight State	80,00	40.00	80.00	40.00	00,084	No. cf Acres
8-22-39 HBP	HBP	tracts	E-5376 HBP	Е-1402 НВР	В-11349 НВР	B-11300 HBP	B-2656 HBP	Serial No. & Expiration Date
E.C.Hill 10.71429% First Natl. Bank, Tr., U/W Allie M. Lee 1.78571%	(See appen- dix, Note 2)	containing 916.90 a	State of N. Mex. 12.5%	State of N. Mex. 12.5%	State of N. Mex. 12.5%	State of N. Mex. 12.5%	State of N. Mex. 12.5%	Basic Royalty
The Mid- west Refining Co.	Pan American	acres, or 4	Conti- nental Oil Co.	Conti- nental Oil Co.	Conti- nental Oil Co.	Tide- water Oil Co.	Conti- nental Oil Co.	Record Lessee
Pan American Petr. Corp.	Pan American Petr. Corp.	or 47.50% of Unit Area.	Continental Oil Co.	Continental Oil Co. Atlantic Richfield Pan American Petr. Chevron Oil Co.	Continental Oil Co. Atlantic Richfield Pan American Petr. Chevron Oil Co.	Continental Oil Co.	Continental Oil Co.	Working Int. Owner and Percentage
100%	100%		100%	N N N N U U U U X X X X	N N N N U U U U X X X X	100%	100%	
None	None		None	None	None	Tidewater Oil Co. 5.46875% to 10.9375% as to oil, 12.5% as to gas	None	Overriding Royalty Ownership
8.75245%	19.49753%		1.66619%	1.23579%	2.91118%	0.21508%	23.76508%	Tract Fartici- pation

,

Exhibit "B" (Continued)

8-1-67 eff. 6-1-67

Exhibit
"B"
(Continued)

18	17	16	15	t T	Tr. No.
Lot 8, Sec. 6 T218, R37E	Lots 2, 3, 4, 5, 6, 7, Sec. 6, T21S, R37E	NE/4 SW/4 Sec. 6 T21S, R37E	Lot 3, Sec. 5 T21S, R37E	Lot ⁴ , SE/4 SW/4, Sec. 31 T2OS, R38E	Description of land
40.00	224,26	40.00	37.50	80.02	No. of Acres
7-14-69 etc.	HBP	7-9-38 HBP	5-8-46 HBP	5-8-46 HBP	Serial No. Expiration Date
(Appen- dix, Note 9)	(Appen- dix, Note 8)	(Appen- díx, Note 7)	(Appen- díx, Note 6)	(Appen- dix, Note 3)	Pasic Royalty
Roy E. Kímsey, Jr.	Skelly Oil Co.	S. B. Crabtree	Gypsy 011 Co.	Gypsy Oil Co.	Record Lessee
(Appendix, Note 10)	Skelly Oil Company	Anadarko Prod. Co. Texas Pacific Oil	(Appendix, Note 4)	(Appendix, Note 4)	Working Int. Owner and Percentage
	100% None	500 XX			
L. H. Tyson 12.5%	None	Gulf Oil Corp. 6.125%	(Appendix, Note 5)	(Appendix, Note 5)	Overriding Royalty Ownership
1.07751%	16,58149%	1.69165%	1.81188%	6.48176%	Tract Partici- pation

Seven fee tracts contining 815.72 acres, or 42.26% of Unit Area. Total of 18 tracts contining 1,930.23 acres

8-1-67 eff. 6-1-67

EUMONT HARDY UNIT APPENDIX TO EXHIBIT "B"

Note 2 - Basic Royalty Owners Under Tract 12	
E. C. Hill and Cora Hill S. P. Johnson, Sr. Estate First National Bank of Roswell, Tr.U/W of Allie M. Lee Ward R. Vickery Lloyd W. Vickery Herbert L. Spencer, Veronica D. Spencer and Robert D. Spencer, Tr. The Spencer Trust	0.52083 0.52083 1.04166
Vickery Oil Company Elizabeth Hannifin	0.34722 0.34722
	12.50000%
Note 3 - Basic Royalty Owners Under Tract No. 14	
J. V. Fritts Mrs. Elizabeth Hannifin L. G. Hill and Ellen Hill Virginia Sears Sally Ann Sears Seeber Mary Jo S. Vandiver Southland Royalty Company	0.39063 1.95312 6.25000 0.39063 0.19531 0.19531 3.12500 12.50000%
Note 4 - Working Interest Owners Under Tracts Nos. 14 a	nd 15
Anadarko Production Company Atlantic Richfield Company Chevron Oil Company Continental Oil Company Gulf Oil Corporation Skelly Oil Company Texas Pacific Oil Company	0.93328 3.03049 3.03049 72.87701 0.89942 18.29603 0.93328 100.00000%
Note 5 - Overriding Royalty Owners Under Tracts Nos. 14	and 15
Gulf Oil Corporation Herman R. Crile Key States Oil Company Two States Oil Company	6.12500 4.52154 13.56461 18.08615 42.29730%
Note 6 - Basic Royalty Owners Under Tract No. 15	
Felmont Oil Corporation J. V. Fritts Julian W. Glass, Jr., Tr. U/W of J. W. Glass, dec. Warren Bank and Trust Co., Executor and Trustee of	2.24609 0.41390 0.29297
Estate of A. W. Goal, deceased Mrs. Elizabeth Hannifin Jack Hazeltine & Audrey Hazeltine L. G. Hill and Ellen Hill Phillips Investment Corporation Virginia Sears Sally Ann Sears Seeber	0.29297 2.06954 3.12500 2.93874 0.29297 0.41391 0.20696

0.20696 0.20695 12.50000%

Sally Ann Sears Seeber Mary Jo S. Vandiver

.

Eumont Hardy Unit Appendix to Exhibit "B" Page 2

Note 7 - Basic Royalty Owners Under Tract No. 16

Joyce C. Brown Joyce Ann Brown	0.20227 0.08090
B. A. Christmas, Jr., Tr. U/W B. A. Christmas, Sr.	0.32362 0.20227
B. A. Christmas, Jr. Marjorie C. Kastman, Gdn. of the Estate of S. E. Cone	0.19531
J. R. Cone	0.10113
R. L. McLean, Guardian of the Estate of Mae F. Currie	5.09962
Margaret W. Faught	0.06068
Republic National Bank of Dallas, Trustee for acct.of	
B. T. Gale	0.19531
Republic National Bank of Dallas, Trustee for acct of Grace D. Gale	0.19531
Eunice Cone Gibson	0.03906
Mrs. Elizabeth Hannifin	0.14159
Clarence E. Hinkle	0.20227
First National Bank of Roswell, Tr. of Allie M. Lee Tr.	0.60680
Jack Markham	0.10113
Midwest Oil Corporation	1.61812
Shriner's Hospitals for Crippled Children	0.20226
Southland Royalty Company June D. Speight	1.01133 1.56250
J. M. Welborn & John J. Christmann	0.20227
Hattie C. Williams	0.15625
	12.50000%

Note 8 - Basic Royalty Owners Under Tract No. 17

First National Bank of Roswell, Tr. of Allie M. Lee Trust 0.64212 Elizabeth Hannifin 0.34722 Elmer C. Hill and Wife, Cora 8.51884 S. P. Johnson, Jr., Ex. of Estate of S. P. Johnson, Sr. 0.34722 Shriners Hospital for Crippled Children 0.21404 The Spencer Trust 0.34722 Lloyd W. Vickery 0.34722 Lloyd W. Vickery 0.52083 Ward R. Vickery 0.52084 12.50000%

Note 9 - Basic Royalty Owners Under Tract 18

First National Bank of Roswell, Tr. of Allie M. Lee Trust 0.64212Elizabeth Hannifin0.34723E. C. Hill and Wife, Cora8.51883S. P. Johnson, Sr., Estate0.34723Shriners Hospital for Crippled Children0.21404The Spencer Trust1.04166Vickery Oil Company0.34723Ward R. Vickery, et ux0.52083Lloyd W. Vickery0.5208312.50000%

Note 10 - Working Interest Owners Under Tract 18

Anadarko Production Company	0.93328
Atlantic Richfield Company	3.03049
Chevron Oil Company	3.03049
Continental Oil Company	36.43712
Gulf Oil Corporation	0.89942
Pan American Petroleum Corporation	36.43989
Skelly Oil Company	18.29603
Texas Pacific Oil Company	0.93328
	100.00000%

Total Unit Participation	1.69165	0.89907 0.58714 5.35276 2.91118 1.23579 10.98594	23.76508 3.59273 1.66619 1.03698 0.21508 30.27606	0.81514	19.49753 8.75245 2.02859 30.27857	16.58149	6.48176 1.81188 8.29364	1.07751 100.00000
& Total Floodable Acre-Feet	0.11830	0.11830 0.24197 1.51096 1.90079 0.80656 4.57858	13.63355 0.59686 0.89528 0.80656 0.21508 16.14733	0.30649	5.97392 2.77188 0.80118 <u>9.54698</u>	6.38258	2.01102 0.54846 2.55948	0.36026 40.00000
Floodable Acre-Feet	ተተ	44 90 707 1,703	5,071 333 300 80 6,006	114	2,222 1,031 3,551	2,374	748 204 952	134 14,878
& Total Unit Cum. Prod.	1.57335	0.78077 0.34517 3.84180 1.01039 0.42923 6.40736	10.13153 2.99587 0.77091 0.23042 14.12873	0.50865	13.52361 5.98057 <u>1.22741</u> 20.73159	10.19891	4.47074 1.26342 5.73416	0.71725 60.00000
Cum. Prod. to 9-1-63	, 73,615	1 36,531 16,150 179,753 47,275 20,083 299,792	<pre> 474,041 140,173 36,070 10,781 661,065</pre>	23,799	632,752 279,823 57,429 <u>970,004</u>	477,194	209,180 59,114 268,294	33,559 2,807,322
erator & Lease	ADARKO PRODUCTION COMPANY Currie	NTINENTAL OIL COMPANY-NMFU Hawk "B" Meyer B-31 Tract 1 Meyer B-31 Tract 1 State 25 State 25 "A" TOTAL NMFU	NTINENTAL OIL COMPANY-100% State A-36 State F-1 State KK-36 State KK-36 State KM-36 State KM-36 TOTAL CONTINENTAL 100%	JLF OIL CORPORATION Bell Ramsey "J"	NN AMERICAN PETROLEUM CORP. H111 "A" H111 "C" Thompson TOTAL PAN AMERICAN	ELLY OIL COMPANY Hill	O STATES OIL COMPANY Hill "A" Hill "B" TOTAL TWO STATES	HIT-OWNED HIII "B" TOTAL UNIT

•

EUMONT-HARDY UNIT SCHEDULE OF PARTICIPATION PARAMETERS

UNIT AGREEMENT

.

EUMONT-HARDY UNIT

LEA COUNTY, NEW MEXICO

· ·

BEFORE EXAMINER UTZ
OL CONSERVATION COMMISSION
CASE NO. 3428 - 3434
CASE NO.

UNIT AGREEMENT FOR THE DEVELOPMENT AND OPERATION OF THE EUMONT-HARDY UNIT LEA COUNTY, NEW MEXICO

NO ._____

THIS AGREEMENT, entered into as of the <u>fat</u> day of <u>June</u>, 1966, by and between the parties subscribing, ratifying or consenting hereto, and herein referred to as "parties hereto";

WITNESSETH: That,

WHEREAS, the parties hereto are the owners of working, royalty or other oil or gas interests in the Unit Area subject to this Agreement; and

WHEREAS, the Commissioner of Public Lands of the State of New Mexico is authorized by an Act of the Legislature (Sec. 1, Chap. 88, Laws 1943 as amended by Sec. 1 of Chap. 176, Laws of 1961, Chap. 7 Art. 11, Section 39, N.M.S. 1953 anno) to consent to or approve this Agreement on behalf of the State of New Mexico, insofar as it covers and includes lands and mineral interests of the State of New Mexico; and

WHEREAS, the Commissioner of Public Lands of the State of New Mexico is authorized by an Act of the Legislature (Sec. 3, Chap. 88, Laws of 1943, as amended by Sec. 1, Chap. 162, Laws of 1951, Chap. 7, Art. 11, Sec. 41, N.M.S. 1953 anno) to amend with the approval of the lessee, any oil and gas lease embracing State lands so that the length of the term of said lease may coincide with the term of such unitized development and operation of State lands; and

WHEREAS, the Oil Conservation Commission of the State of New Mexico is authorized by law (Chap. 72, Laws of 1935, as amended by Chap. 193, Laws of 1937, Chap. 166, Laws of 1941, and Chap. 168, Laws of 1949, Chapter 65, Art. 3, Sec. 14, N.M.S., 1953 anno) to approve this Agreement, and the conservation provisions hereof; and

WHEREAS, the Mineral Leasing Act of February 25, 1920, 41 Stat. 437, as amended, 30 U.S.C. Sections 181 et seq., authorizes Federal lessees and their representatives to unite with each other, or jointly or separately with others, in collectively adopting and operating a cooperative or unit plan of development or operation of any cil or gas pool, field or like area, or any part thereof for the purpose of more properly conserving the natural resources thereof whenever determined and certified by the Secretary of the Interior to be necessary or advisable in the public interest; and

WHEREAS, the parties hereto hold sufficient interests in the Eumont-Hardy Unit Area covering the land hereinafter described to give reasonably effective control of operation therein; and

WHEREAS, it is the purpose of the parties hereto, to enable institution and consummation of secondary recovery operations, conserve natural resources, prevent waste and secure the other benefits obtainable through development and operation of the area subject to this Agreement under the terms, conditions, and limitations herein set forth;

NOW, THEREFORE, in consideration of the premises and the promises herein contained, the parties hereto commit to this Agreement their entire respective interests in the below-defined Unit Area, and agree severally among themselves as follows:

SECTION 1. <u>ENABLING ACT AND REGULATIONS</u>. The Mineral Leasing Act of February 25, 1920, as amended, supra, and all valid pertinent regulations, including operating and unit plan regulations, theretofore issued thereunder and valid pertinent and reasonable regulations hereafter issued thereunder are accepted and made a part of this Agreement as to Federal lands, provided such regulations are not inconsistent with the terms of this Agreement; and as to non-Federal lands, the oil and gas operating regulations in effect as of the effective date hereof governing drilling and producing operations, not inconsistent with the terms hereof or the laws of the State in which the non-Federal land is located, are hereby accepted and made a part of this Agreement.

SECTION 2. UNIT AREA AND DEFINITIONS. The area described by tracts in Exhibit "B" and depicted on Exhibit "A" attached hereto is hereby designated and recognized as constituting the Unit Area containing 1930.23 acres, more or less, in Lea County, New Mexico. Said land is described as follows:

T20S-R37E		
Section 25:	S/2 S/2	160.00
Section 36:	All	640.00
T205-R385		
	Lots 1, 2, 3 and 4, SE/4 SW/4	200.40
T21S-R36E		
Section 1:	Lots 1, 8 and 9	116.90
T21S-R37E		
Section 5:	Lots 3, 4, 5 and 6	154.87
Section 6:	Lots 1 through 12, 14, 15 and 16, NW/4	
	SE/4, NE/4 SW/4	658.06

For the purpose of this Agreement, the following terms and expressions as used herein shall mean:

(a) "Commissioner" is defined as the Commissioner of Public lands of the State of New Mexico.

(b) "Commission" is defined as the Oil Conservation Commission of the State of New Mexico.

(c) "Director" is defined as the Director of the United States Geological Survey.

(d) "Secretary" is defined as the Secretary of the Interior of the United States of America.

(e) "Department" is defined as the Department of the Interior of the United States of America.

(f) "Supervisor" is defined as the Oil and Gas Supervisor of the United States Geological Survey.

(g) "Unitized Formation" is defined as the Yates, Seven Rivers and Queen formations, found between the subsurface depths of 2,700 feet and 3,776 feet, as shown on the Lane Wells Radioactivity Log run May 7, 1957, in the Continental Oil Company State "A" 36 No. 10 Well located 1,980 feet from the South line and 1,980 feet from the West line of Section 36, Township 20 South, Range 37 East, NMPM.

(h) "Unitized Substances" means all oil, gas, gaseous substances, sulphur contained in gas, condensate, distillate and all associated and constituent liquid or liquefiable hydrocarbons within or produced from the Unitized Formation.

(i) "Tract" is defined as each parcel of land described as such and given a Tract number in Exhibit "B"

(j) "Tract Participation" is defined as that percentage of Unitized Substances produced from the Unitized Formation which is allocated to a Tract under this Agreement.

(k) "Unit Participation," of each Working Interest Owner, is defined as the sum of the percentages obtained by multiplying such Working Interest Owner's fractional Working Interest in each Tract by the Tract Participation of such Tract.

(1) "Working Interest" is defined as the right to search for, produce and acquire Unitized Substances whether held as an incident of ownership of mineral fee simple title, under an oil and gas lease, or otherwise held.

(m) "Working Interest Owner" is defined as and shall mean any party hereto owning a Working Interest, including a carried working interest owner, whether by virtue of a lease, operating agreement, fee title or otherwise, whose interest is chargeable with and obligated to pay or bear, either in cash or out of production, or otherwise, all or a portion of the cost of drilling, developing and producing the Unitized Substances from the Unitized Formation and operating therefor hereunder.

(n) "Royalty Interest" or "Royalty" is defined as an interest other than a Working Interest in or right to receive a portion of the Unitized Substances or the proceeds thereof and includes the royalty interest reserved by the lessor by an oil and gas lease and any overriding royalty interest, oil payment interest, or any other payment or burden which does not carry with it the right to search for and produce Unitized Substances.

(o) "Royalty Owner" is defined as and shall mean the owner of a Royalty Interest.

(p) "Unit Operating Agreement" is defined as and shall mean any agreement or agreements (whether one or more) entered into (separately or collectively) by and between the Unit Operator and the Working Interest Owners as provided in Section 9, infra, and shall be styled "Unit Operating Agreement, Eumont-Hardy Unit, Lea County, New Mexico."

(q) "Paying Quantities" is defined as production of Unitized Substances in quantities sufficient to pay for the cost of producing same from wells on the unitized land.

(r) "Tract Cumulative Production to September 1, 1963" is defined as the barrels of oil produced from a Tract from the date of first production until September 1, 1963, as shown on the Schedule of Participation Parameters Revised November 4, 1965.

(s) "Unit Area Cumulative Production to September 1, 1963" is defined as the sum of Tract cumulative production to September 1, 1963, for all Tracts committed to this Unit Agreement.

(t) "Tract Floodable Acre-Feet" is defined as the volume of Unitized Formation contained within a Tract which will contribute recoverable oil by waterflooding as determined by the Eumont-Hardy Unit Engineering Subcommittee and as shown on the Schedule of Participation Parameters Revised November 4, 1965.

(u) "Unit Area Floodable Acre-Feet" is defined as the sum of Tract floodable acre-feet for all Tracts committed to this Unit Agreement.

SECTION 3. <u>EXHIBITS</u>. Exhibit "A" attached hereto is a map showing the Unit Area and, to the extent known to the Unit Operator, the boundaries and identity of Tracts and Leases in said Unit Area. Exhibit "B" attached hereto is a schedule showing, to the extent known to the Unit Operator, the acreage comprising each Tract, percentage ownership of each Working Interest Owner in each Tract, and the percentage of participation each Tract has in the Unit Area, together with the Royalty Interests in each Tract and the ownership thereof. Nothing herein or in said schedule or map shall be construed as a representation by any party hereto as to the ownership of any interest other than such interest or interests

- 5 --

as are shown in said map or schedule as owned by such party.

Exhibits "A" and "B" shall be revised by the Unit Operator whenever changes render such revision necessary, or when requested by the Supervisor or Commissioner; and at least two copies of such revision shall be filed with the Commissioner, and not less than six copies thereof shall be filed with the Supervisor.

SECTION 4. <u>EXPANSION</u>. The above-described Unit Area may when practicable be expanded to include therein any additional Tract or Tracts regarded as reasonably necessary or advisable for the purposes of this Agreement. Such expansion shall be effected in the following manner:

(a) The Working Interest Owner or Owners of a Tract or Tracts desiring to commit such Tract or Tracts hereto shall file an application therefor with Unit Operator requesting such admission.

(b) Unit Operator shall circulate a notice to each Working Interest Owner of the proposed expansion, setting out the basis for admission, the proposed participation to be assigned to each such Tract, and other pertinent data. After negotiation (at Working Interest Owners' meeting or otherwise), if 90 per cent of the Working Interest Owners (on the basis of unit participation) have agreed to such commitment of such Tract or Tracts, then Unit Operator shall, after preliminary concurrence by the Director and the Commissioner:

- (1) Prepare a notice of proposed expansion describing the contemplated changes in the boundaries of the Unit Area, the reason therefor, the basis for admission of the additional Tract or Tracts, the unit participation to be assigned each such Tract and the proposed effective date thereof, preferably 7:00 a.m. of the first day of the month following final approval thereof as herein provided; and
- (2) Furnish copies of said notice to the Commissioner, the Supervisor, each Working Interest Owner, lessee, and lessor whose interests are affected (mailing copy of such notice to the last known address of each such Working Interest Owner), advising such parties that thirty (30) days will be allowed for submission to the Unit Operator of any objection to such proposed expansion; and

- 6 -

(3) File, upon the expiration of said thirty (30) day period as set out in (2) immediately above, provided that objections of not more than 10 per cent of the voting interests of the Working Interest Owners have been filed thereto, with the Commissioner, Director and the Commission, the following:

> Provided, however, if a dissenting Working Interest Owner owns more than a 10 per cent voting interest, it must be joined in such dissent by at least one other Working Interest Owner:

(i) Evidence of mailing said notice of expansion; (ii) An application for such expansion in sufficient numbers for appropriate approval and distribution; and (iii) An instrument containing the appropriate joinders in compliance with the participation requirements of Section 14 (TRACTS QUALIFIED FOR UNIT PARTICIPATION) and Section 32 (NON-JOINDER AND SUBSEQUENT JOINDER), infra; and (iv) A copy of any objections received.

The expansion shall, after due consideration of all pertinent information and upon approval by the Commissioner, the Director and the Commission, become effective as of the date prescribed in the notice thereof or on such other appropriate date as set by the Commissioner, the Director and the Commission in the order or instrument approving such expansion. The revised Tract Participations of the respective Tracts included within the Unit Area prior to such enlargement shall remain in the same ratio one to another.

SECTION 5. UNITIZED LAND AND UNITIZED SUBSTANCES. All oil and gas in and under the land effectively committed to this Agreement within and producible from the Unitized Formation are herein called "Unitized Substances." All land committed to this Agreement as to the Unitized Formation shall constitute land referred to herein as Unitized Land or "Land subject to this Agreement."

- 7 -

SECTION 6. UNIT OPERATOR. Continental Oil Company,

a Delaware corporation, is hereby designated as Unit Operator, and, by signing this instrument as Unit Operator, it agrees and consents to accept the duties and obligations of Unit Operator for the operation, development and production of Unitized Substances as herein provided. Whenever reference is made herein to the Unit Operator, such reference means the Unit Operator acting in that capacity and not as an owner of interests in Unitized Substances, and the term "Working Interest Owner" when used herein shall include or refer to Unit Operator as the owner of a Working Interest when such an interest is owned by it.

Unit Operator shall have a lien upon the interests of Working Interests Owners in the Unit Area to the extent provided in the Unit Operating Agreement.

SECTION 7. <u>RESIGNATION OR REMOVAL OF UNIT OPERATOR</u>. Unit Operator shall have the right to resign at any time, but such resignation shall not become effective so as to release Unit Operator from the duties and obligations of Unit Operator and terminate Unit Operator's rights as such for a period of six (6) months after written notice of intention to resign has been given by Unit Operator to all Working Interest Owners, the Commissioner and the Director, and until all unit wells are placed in a condition satisfactory to the Supervisor and the Commission for suspension, abandonment, or operations, whichever is intended by the Unit Operator, unless a new Unit Operator shall have taken over and assumed the duties and obligations of Unit Operator prior to the expiration of said period.

The Unit Operator may, upon default or failure in the performance of its duties or obligations hereunder, be subject to removal by 75 per cent of the committed Working Interest Owners (on the basis of unit participation) exclusive

- 8 -

of the Working Interest Owner who is the Unit Operator. Such removal shall be effective upon notice thereof to the Commissioner and the Director.

In all such instances of effective resignation or removal, until a successor to Unit Operator is selected and approved as hereinafter provided, the Working Interest Owners shall be jointly responsible for the performance of the duties of the Unit Operator and shall, not later than thirty (30) days before such resignation or removal becomes effective, appoint a Unit Manager to represent them in any action to be taken hereunder.

The resignation or removal of Unit Operator under this Agreement shall not terminate its right, title or interest as the owner of a Working Interest or other interest in Unitized Substances; but, upon the resignation or removal of Unit Operator becoming effective, such Unit Operator shall deliver possession of all equipment, books, and records, materials, appurtenances and any other assets, used in conducting the Unit operations and owned by the Working Interest Owners (including any and all data and information which it might have gained or assembled by reason of its operation of the Unitized Land) to the new duly qualified successor Unit Operator or to the Unit Manager if no such new Unit Operator is elected, to be used for the purpose of conducting Unit operations hereunder. Nothing herein shall be construed as authorizing removal of any material, equipment and appurtenances needed for the preservation of any wells. Nothing herein contained shall be construed to relieve or discharge any Unit Operator who resigns or is removed hereunder for

- 9 -

any liability or duties accruing or performable by it prior to the effective date of such resignation or removal.

SECTION 8. SUCCESSOR UNIT OPERATOR. Whenever the Unit Operator shall tender its resignation as Unit Operator or shall be removed as hereinabove provided, the Working Interest Owners shall select a successor Unit Operator by a majority vote of the Working Interest Owners (on the basis of Unit Participation); provided no Working Interest Owner who has been removed as Unit Operator may vote for selfsuccession. Such selection shall not become effective until a Unit Operator so selected shall accept in writing the (a) duties and responsibilities of Unit Operator; and (b) the selection shall have been approved by the Commissioner and filed with the Supervisor. If no successor Unit Operator or Unit Manager is selected and qualified as herein provided, the Commissioner and the Director, at their election, may declare this Agreement terminated.

SECTION 9. ACCOUNTING PROVISIONS AND UNIT OPERATING AGREEMENT. Costs and expenses incurred by Unit Operator in conducting Unit operations hereunder shall be paid, apportioned among, and borne by the Working Interest Owners in accordance with the Unit Operating Agreement; however, no such Unit Operating Agreement shall be deemed either to modify any of the terms and conditions of this Unit Agreement or to relieve the Unit Operator of any right or obligation established under this Agreement, and in case of any inconsistency or conflict between this Agreement and the Unit Operating Agreement, this Agreement shall prevail. Required copies of any Unit Operating Agreement executed pursuant to this Section

- 10 -

shall be filed with the Commissioner and the Supervisor prior to approval of this Agreement.

SECTION 10. RIGHTS AND OBLIGATIONS OF UNIT OPERATOR. Except as otherwise specifically provided herein, the exclusive right, privilege and duty of exercising any and all rights of the parties hereto which are necessary or convenient for prospecting for, producing, storing, allocating and distributing the Unitized Substances are hereby delegated to and shall be exercised by the Unit Operator as herein provided. The parties hereto, to the extent they have the right to do so, grant to Unit Operator the use of brine or water, or both, from any formation in and under the Unit Area for injection into the Unitized Formation. Upon request, acceptable evidence of title to said rights shall be deposited with said Unit Operator and, together with this Agreement, shall constitute and define the rights, privileges, and obligations of Unit Operator. Nothing herein, however, shall be construed to transfer title to any land or to any lease or operating agreement, it being understood that under this Agreement the Unit Operator, in its capacity as Unit Operator, shall exercise the rights of possession and use vested in the parties hereto only for the purposes herein specified.

SECTION 11. EASEMENTS OR USE OF SURFACE.

(a) The parties hereto, to the extent of their rights and interests, hereby grant to Working Interest Owners the right to use as much of the surface of the land within the Unit Area as may reasonably be necessary for Unit Operations; provided that nothing herein shall be construed as leasing or otherwise conveying to Working Interest Owners a site for a

- 11 -

.

water, gas injection, processing or other plant, or camp site.

(b) Working Interest Owners shall have free use of water from the Unit Area for Unit Operations, except water from any well, lake, pond, or irrigation ditch of a Royalty Owner.

(c) Working Interest Owners shall pay the owner for damages to growing crops, timber, fences, improvements, and structures on the Unit Area that result from Unit Operations.

SECTION 12. PLAN OF OPERATIONS. It is recognized and agreed by the parties hereto that all of the land subject to this Agreement is reasonably proved to be productive of Unitized Substances in paying quantities and that the object and purpose of this Agreement is to formulate and to put into effect a secondary recovery project in order to effect the greatest recovery of Unitized Substances, prevent waste and conserve natural resources consistent with good engineering practices expected of a prudent operator. The parties hereto agree that the Unit Operator may, subject to the consent and approval of a plan of operation by the Working Interest Owners, the Supervisor, and the Commissioner, inject into the Unitized Formation, through any well or wells completed therein, brine, water, air, gas, oil and any one or more other substances whether produced from the Unitized Land or not, and that the location of input wells and the rates of injection therein shall be governed by standards of good geologic and petroleum engineering practices and conservation methods. After commencement of secondary operations, Unit Operator shall furnish the Commissioner and the Supervisor monthly injection and production reports for each well in the Unit. The Working Interest Owners, the Supervisor, and the Commissioner shall be furnished periodical

- 12 -

reports on the progress of the plan of operation and any revisions or changes thereto; provided, however, that any major revisions of the plan of operation involving a basic deviation from the initial plan of operation shall be subject to the consent and approval of the Working Interest Owners, the Supervisor, and the Commissioner.

The initial plan of operation shall be filed with the Supervisor and the Commissioner concurrently with the filing of this Unit Agreement for final approval. Said initial plan of operation and all revisions thereof shall be as complete and adequate as the Supervisor and the Commissioner may determine to be necessary for timely operation consistent herewith. Thereafter, from time to time before the expiration of any existing plan, the Unit Operator shall submit for like approval a plan for an additional specified period of operation. Reasonable diligence shall be exercised in complying with the obligations of the approved plan of operation.

Notwithstanding anything to the contrary herein contained, the Unit Operator shall commence operations for the secondary recovery of Unitized Substances from the Unit Area within six (6) months after the effective date of this Agreement, or any extension thereof approved by the Commissioner and the Supervisor. After such operations are commenced, Unit Operator shall carry on such operations as would a reasonably prudent operator under the same or similar circumstances.

SECTION 13. <u>TRACT PARTICIPATION</u>. In Exhibit "B" attached hereto, there are listed and numbered the various tracts within the Unit Area and set forth opposite each Tract is the Tract Participation of each Tract in the Unit Area calculated on the basis of 100 per cent commitment. The Tract Participation

- 13 -

of each Tract was determined by the following formula:

Percentage of Tract Participation = 60% X

Tract Cumulative Production to September 1, 1963 Unit Area Cumulative Production to September 1, 1963

40% X Tract Floodable Acre-Feet Unit Area Floodable Acre-Feet

In the event less than all of the Tracts within the Unit Area are committed to this Agreement as of the effective date hereof, Unit Operator shall, as soon as practicable after said effective date, prepare a revised Exhibit "B" setting forth the committed Tracts and showing the revised Tract Participation of each committed Tract, which Tract Participation shall be calculated and determined by using the factors and formulas set forth above, but applying the same only to the committed Tracts. Unit Operator shall promptly file copies of such revised Exhibit "B" with the Commissioner and the Supervisor; and, unless such revised Exhibit "B" is disapproved by the Commissioner or the Supervisor within thirty (30) days after such filing, the revised Exhibit "B" shall be effective as of the effective date of this Agreement and shall thereafter govern the allocation of all Unitized Substances, subject, however, to any further revision or revisions of Exhibit "B" in accordance with the provisions hereof.

Any Tract within the Unit Area not committed on the effective date hereof may thereafter be committed hereto in the following manner: The owner or owners of the Working Interest in such Tract shall initiate a request directed to Unit Operator for the commitment thereof hereto and such owner or owners, committed Working Interest Owners, and Unit Operator shall thereupon seek to determine the basis therefor, including

- 14 -

a Tract Participation for such Tract and any appropriate adjustments of investments. When such matters have been agreed upon by the required vote of Working Interest Owners, as provided for in the Unit Operating Agreement, and upon compliance with the applicable provisions of Sections 14 (TRACTS QUALIFIED FOR UNIT PARTICIPATION) and 32 (NON-JOINDER AND SUBSEQUENT JOINDER), then Unit Operator shall file with the Commissioner and the Supervisor the required copies of the instruments of joinder and a revised Exhibit "B," showing the revised Tract Participation, and upon approval by both the Commissioner and the Director or the Supervisor, such commitment shall be effective at 7 a.m., on the first day of the month following such approval. In any such event, the revised Tract Participations of the respective Tracts entitled to participation prior to such subsequent commitment shall remain in the same ratio one to another.

SECTION 14. TRACTS QUALIFIED FOR UNIT PARTICIPATION.

Qualification of Tracts. On and after the effective date hereof, the tracts within the Unit Area that shall be entitled to participate in the production of Unitized Substances therefrom shall be the tracts that are qualified as follows:

(a) Each Tract as to which Working Interest Owners owning one hundred per cent (100%) of the Working Interest have become parties to this Agreement and as to which Royalty Owners owning seventy-five per cent (75%) or more of the Royalty Interest have become parties to this Agreement.

(b) Each Tract as to which Working Interest Owners owning one hundred per cent (100%) of the Working Interest have become parties to this Agreement, and as to

- 15 -

which Royalty Owners owning less than seventy-five per cent (75%) of the Royalty Interest have become parties to this Agreement, and as to which:

- (i) all Working Interest Owners in such Tract have joined in a request for the inclusion of such Tract in the Unit Area, and as to which
- (ii) eighty per cent (80%) of the combined voting interests of Working Interest Owners in all Tracts that meet the requirements of Section 14 (1) (a) have voted in favor of the inclusion of such Tract.

For the purpose of this Section 14 (1) (b), the voting interest of a Working Interest Owner shall be equal to the ratio that its Unit Participation attributable to Tracts that qualify under Section 14 (1) (a) bears to the total Unit Participation of all Working Interest Owners attributable to all Tracts that qualify under Section 14 (1) (a).

(c) Each Tract as to which Working Interest Owners owning less than one hundred per cent (100%) of the Working Interest have become parties to this Agreement, regardless of the percentage of Royalty Interest therein that is committed hereto; and as to which:

> (i) the Working Interest Owner who operates the Tract and all of the other Working Interest Owners in such Tract who have become parties to this Agreement have joined in a request for commitment of such Tract

> > - 16 -

in the Unit Area, and have executed and delivered an indemnity agreement indemnifying and agreeing to hold harmless the other Working Interest Owners in the Unit Area, their successors and assigns, against all claims and demands that may be made by the owners of Working Interests in such Tract who are not parties to this Agreement, and which arise out of the commitment of the Tract to this Unit Agreement; and as to which

(ii) eighty per cent (80%) of the combined voting interest of Working Interest Owners in all Tracts that meet the requirements of Section 14 (1) (a) and 14 (1) (b) have voted in favor of the commitment of such Tract and to accept the indemnity agreement.

For the purpose of this Section 14(1)(c), the voting interest of each Working Interest Owner shall be equal to the ratio that its Unit Participation attributable to Tracts that qualify under Sections 14(1)(a) and 14(1)(b) bears to the total Unit Participation of all Working Interest Owners attributable to all Tracts that qualify under Sections 14(1)(a) and 14(1)(b). Upon the commitment of such a Tract to this Unit Agreement, the Unit Participation that would have been attributed to the non-subscribing owners of the Working Interest in such Tract, had they become parties to this Agreement and the Unit

- 17 -

Operating Agreement, shall be attributed to the Working Interest Owners in such Tract who have become parties to such agreements, in proportion to their respective Working Interests in the Tract.

SECTION 15. ALLOCATION OF UNITIZED SUBSTANCES. A11 Unitized Substances produced and saved (less, save and except any part of such Unitized Substances used in conformity with good operating practices on Unitized Land for drilling, operating, camp, and other production or development purposes and for pressure maintenance or unavoidable loss) shall be apportioned among and allocated to the committed Tracts within the Unitized Land in accordance with the respective Tract Participation effective hereunder during the respective periods such Unitized Substances were produced, as set forth in the then effective schedule of participation in Exhibit "B." The amount of Unitized Substances so allocated to each Tract, and only that amount (regardless of whether it be more or less than the amount of the actual production of Unitized Substances from the well or wells, if any, on such Tract), shall, for all intents, uses and purposes, be deemed to have been produced from such Tract.

The Unitized Substances allocated to each Tract shall be distributed among, or accounted for to, the parties executing, consenting to, or ratifying this Agreement entitled to share in the production from such Tract in the same manner, in the same proportions, and upon the same conditions as they would have participated and shared in the production from such Tracts, or in the proceeds thereof, had this Agreement not been entered into, and with the same legal force and effect.

- 18 -

No Tract committed to this Agreement and qualified for participation as above provided shall be subsequently excluded from participation hereunder on account of depletion of Unitized Substances; and nothing herein contained shall be construed as requiring any retroactive adjustment for production obtained prior to the effective date of the joinder of any Tract.

If the Working Interest and the Royalty Interest in any Tract are or become divided with respect to separate parcels or portions of such Tract and owned severally by different persons, the Tract Participation assigned to such Tract shall, in the absence of a recordable instrument executed by all owners and furnished to Unit Operator fixing the divisions of ownership, be divided among such parcels or portions in proportion to the number of surface acres in each.

The Unitized Substances allocated to each Tract shall be delivered in kind to the respective Working Interest Owners and parties entitled thereto by virtue of the ownership of oil and gas rights therein. Each Working Interest Owner and the parties entitled thereto shall have the continuing right to receive such production in kind at a common point within the Unit Area and to sell or dispose of the same as it sees fit. Each such party shall have the right to construct, maintain and operate all necessary facilities for that purpose on Unitized Land, provided the same are so constructed, maintained and operated as not to interfere with operations carried on pursuant hereto. Subject to Section 16 (ROYALTY SETTLEMENT, hereof, any extra expenditure incurred by Unit Operator by reason of the delivery in kind of any portion of

- 19 -

the Unitized Substances shall be borne by the party receiving the same in kind.

In the event any party hereto shall fail to take or otherwise adequately dispose of its proportionate share of the Unitized Substances as and when produced, then so long as such conditions continue, Unit Operator, for the account and at the expense of such party, and in order to avoid curtailing the operation of the Unit Area, may sell or otherwise dispose of such production to itself or others on a day-to-day basis at not less than the prevailing market price in the area for like production; and the account of such party shall be charged therewith as having received such production. The net proceeds, if any, of the Unitized Substances so disposed of by Unit Operator shall be paid to the party entitled thereto; provided, however, Unit Operator shall not make a sale into interstate commerce of any Working Interest Owner's share of gas production without first giving such Working Interest Owner sixty (60) days notice of such intended sale.

The Working Interest Owners of each Tract shall be responsible for the payment of all Royalty on or affecting such Tract; and each such party shall hold each other party hereto harmless against all claims, demands and causes of action for such Royalty.

If, after the effective date of this Agreement, there is any Tract or Tracts that are subsequently committed hereto, as provided in Section 4 (EXPANSION) and Section 13 (TRACT PARTICIPATION) hereof, or if any Tract is excluded from the Unit Area as provided for in Section 31 (LOSS OF TITLE), the schedule of participation as shown in the current Exhibit "B" shall be revised by the Unit Operator and distributed to the

- 20 -

Working Interest Owners, the Commissioner, the Supervisor, and the Director to show the new percentage participation of all the then effectively committed tracts; and the revised schedule, upon approval by the Commissioner, the Supervisor, with respect to such revision under Section 31 (LOSS OF TITLE) or the Director, with respect to such revision under Section 4 (EXPANSION), shall govern all the allocation of production from and after the effective date thereof until the effective date of a new schedule so approved. The Tract Participations of all Tracts participating prior to any such revision shall remain in the same ratio one to the other.

SECTION 16. ROYALTY SETTLEMENT. The State of New Mexico and the United States of America and all Royalty Owners who, under an existing contract, are entitled to take in kind a share of the Unitized Substances produced from any Tract unitized hereunder, shall continue to be entitled to such right to take in kind their share of the Unitized Substances allocated to such Tract; and Unit Operator shall make deliveries of such Royalty share taken in kind in conformity with the applicable contracts, laws and regulations. Settlement for Royalty Interest not taken in kind shall be made by Working Interest Owners responsible therefor under existing contracts, laws and regulations, on or before the last day of each month for Unitized Substances produced during the preceding calendar month; provided, however, that nothing herein contained shall operate to relieve the lessees of any land from their respective lease obligations for the payment of any Royalty due under their leases, except that such Royalty shall be computed in accordance with the terms of this Unit Agreement.

- 21 -

If gas obtained from lands not subject to this Agreement is introduced into the Unitized Formation, for use in repressuring, stimulation or production or increasing ultimate recovery in conformity with a plan approved pursuant to Section 12 (PLAN OF OPERATIONS), a like amount of gas, less appropriate deductions for loss from any cause, may be withdrawn from the Unitized Formation, Royalty free as to dry gas but not as to the products extracted therefrom; provided such withdrawal shall be pursuant to such conditions and formulas as may be prescribed or approved by the Supervisor and the Commissioner; and provided, further, that such right of withdrawal shall terminate as of the effective date of termination of the Unit Agreement.

All Royalty due the State of New Mexico and the United States of America and the other Royalty Owners hereunder shall be computed and paid on the basis of all Unitized Substances allocated to the respective Tract or Tracts committed hereto, in lieu of actual production from such Tract or Tracts.

Royalty due the United States shall be computed as provided in the operating regulations and paid in value or delivered in kind as to all Unitized Substances on the basis of the amounts thereof allocated to Unitized Federal Land as provided herein at the rates specified in the respective Federal leases, or at such lower rate or rates as may be authorized by law or regulation; provided that for leases on which the royalty rate depends on the daily average production per well, said average production shall be determined in accordance with the operating regulations as though the Unitized Land were a single consolidated lease.

- 22 -

Royalty due the State of New Mexico shall be computed and paid on the basis of the amounts allocated to Unitized State Land as provided herein at the rate specified in the State Oil and Gas Lease.

۰,

Each Royalty Owner (other than the State of New Mexico and the United States of America) that executes this Agreement represents and warrants that it is the owner of a Royalty Interest in a Tract or Tracts within the Unit Area as its interest appears in Exhibit "B" attached hereto. If any Royalty Interest in a Tract or Tracts should be lost by title failure or otherwise in whole or in part, during the term of this Agreement, then the Royalty Interest of the party representing himself to be the owner thereof shall be reduced proportionately and the interest of all parties in the affected Tract or Tracts shall be adjusted accordingly.

SECTION 17. <u>RENTAL SETTLEMENT</u>. Rentals or minimum royalties due on leases committed hereto shall be paid by Working Interest Owners responsible therefor under existing contracts, laws and regulations, provided that nothing herein contained shall operate to relieve the lessees of any land from their respective lease obligations for the payment of any rental or minimum royalty in lieu thereof, due under their leases. Rental for lands of the State of New Mexico subject to this Agreement shall be paid at the rate specified in the respective leases from the State of New Mexico. Rental or minimum royalty for lands of the United States of America subject to this Agreement shall be paid at the rate specified in the respective leases from the States of America, unless rental or minimum royalty is waived, suspended, or reduced by law or by approval of the Secretary or his duly authorized representative.

- 23 -

مرجود و در مرور مرورهای مرووقی از مراجع در مرور مرور و کرد در از این مرور و در از این از مرور مراجع این از این مراجع و در مرور مرور مرور مرور و این مرور مرور مرور مرور و کرد در از این مرور و در از این مرور مراجع این این ای SECTION 18. <u>CONSERVATION</u>. Operations hereunder and production of Unitized Substances shall be conducted to provide for the most economical and efficient recovery of said substances without waste, as defined by or pursuant to Federal and State laws and regulations.

SECTION 19. <u>DRAINAGE</u>. The Unit Operator shall take appropriate and adequate measures to prevent drainage of Unitized Substances from Unitized Land by wells on land not subject to this Agreement.

SECTION 20. LEASES AND CONTRACTS CONFORMED AND EXTENDED. The terms, conditions and provisions of all leases, subleases and other contracts relating to exploration, drilling, development or operation for oil or gas on lands committed to this Agreement are hereby expressly modified and amended to the extent necessary to make the same conform to the provisions hereof, but otherwise to remain in full force and effect; and the parties hereto hereby consent that the Secretary and the Commissioner, respectively, shall, and by their approval hereof, or by the approval hereof by their duly authorized representatives, do hereby establish, alter, change or revoke the drilling, producing, rental, minimum royalty and royalty requirements of Federal and State leases committed hereto and the regulations in respect thereto to conform said requirements to the provisions of this Agreement.

Without limiting the generality of the foregoing, all leases, subleases and contracts are particularly modified in accordance with the following:

(a) The development and operation of lands subject to this Agreement under the terms hereof shall be deemed full

- 24 -

performance of all obligations for development and operation with respect to each and every part or separately owned tract subject to this Agreement, regardless of whether there is any development of any particular part or Tract of the Unit Area, notwithstanding anything to the contrary in any lease, operating agreement or other contract by and between the parties hereto, or their respective predecessors in interest, or any of them.

(b) Drilling, producing or secondary recovery operations performed hereunder upon any Tract of Unitized Lands shall be accepted and deemed to be performed upon and for the benefit of each and every Tract of Unitized Land; and no lease shall be deemed to expire by reason of failure to drill or produce wells situated on land therein embraced.

(c) Suspension of drilling or producing operations on all Unitized Land pursuant to direction or consent of the Commissioner and the Supervisor or their duly authorized representatives shall be deemed to constitute such suspension pursuant to such direction or consent as to each and every Tract of Unitized Land.

(d) Each lease, sublease, or contract relating to the exploration, drilling, development or operation for oil and gas, which by its terms might expire prior to the termination of this Agreement, is hereby extended beyond any such term so provided therein, so that it shall be continued in full force and effect for and during the term of this Agreement.

(e) Termination of this Agreement shall not affect any lease which, pursuant to the terms thereof or any applicable laws, shall continue in force and effect thereafter.

(f) Any Federal lease for a fixed term of twenty (20) years or any renewal thereof, or any part of such lease which is made subject to this Agreement, shall continue in force beyond the term provided therein until the termination hereof. Any other Federal lease committed hereto shall continue in force beyond the term so provided therein or by law as to the land committed so long as such lease remains subject hereto, provided that production is had in paying quantities under this Unit Agreement prior to the expiration date of the term of such lease; or, in the event actual drilling operations are commenced on Unitized Land in accordance with the provisions of this Agreement, prior to the end of the primary term of such lease, and are being diligently prosecuted at that time, such lease shall be extended for two years and so long thereafter as oil or gas is produced in paying quantities in accordance with the provisions of the Mineral Leasing Act Revision of 1960.

(g) Any lease embracing lands of the State of New Mexico which is made subject to this Agreement shall continue in force beyond the term provided therein as to the lands committed hereto until the termination hereof.

Any lease embracing lands of the State of New (h) Mexico having only a portion of its land committed hereto shall be segregated as to that portion committed and that not committed, and the terms of such lease shall apply separately to such segregated portions commencing as of the effective date hereof. Provided, however, that notwithstanding any of the provisions of this Agreement to the contrary, such lease shall continue in full force and effect beyond the terms provided therein as to all lands embraced in such lease if oil or gas is, or has heretofore been, discovered in paying quantities on some part of the lands embraced in such lease committed to this Agreement or, so long as a portion of the Unitized Substances produced from the Unit Area is, under the terms of this Agreement, allocated to the portion of the lands covered by such lease committed to this Agreement, or, at any time during the term hereof, as to any lease that is then valid and subsisting and upon which the lessee or the Unit Operator is then engaged in bona fide drilling, reworking, or secondary recovery operations on any part of the lands embraced in such lease, then the same as to all lands embraced therein shall remain in full force and effect so long as such operations are diligently prosecuted, and, if they result in the production of oil or gas, said lease shall continue in full force and effect as to all of the lands embraced therein, so long thereafter as oil or gas in paying guantities is being produced from any portion of said lands.

The segregation of any Federal lease committed (i) to this Agreement is governed by the following provisions in the fourth paragraph of Sec. 17(j) of the Mineral Leasing Act, as amended by the Act of September 2, 1960 (74 Stat. "Any (Federal) lease heretofore or hereafter 781-784): committed to any such (unit) plan embracing lands that are in part within and in part outside of the area covered by any such plan shall be segregated into separate leases as to the lands committed and the lands not committed as of the effective date of unitization: <u>Provided</u>, however, That any such lease as to the non-unitized portion shall continue in force and effect for the term thereof but for not less than two years from the date of such segregation and so long thereafter as oil or gas is produced in paying guantities."

SECTION 21. <u>MATHEMATICAL ERRORS</u>. It is hereby agreed by all parties to this Agreement that Unit Operator is empowered to correct any mathematical or clerical errors which might exist in the pertinent exhibits to this Agreement and file such changes with the Commissioner and Supervisor.

SECTION 22. <u>COVENANTS RUN WITH LAND</u>. The covenants herein shall be construed to be covenants running with the land with respect to the interest of the parties hereto and their successors in interest until this Agreement terminates, and any grant, transfer or conveyance of interest in land or leases subject hereto shall be and hereby is conditioned upon the assumption of all privileges and obligations hereunder by the grantee, transferee, or other successor in interest. No assignment or transfer of any Working Interest subject hereto shall be binding upon Unit Operator until the first day of the calendar month after Unit Operator is furnished with the original, or acceptable photostatic or certified copy, of the recorded instrument of transfer; and no assignment or transfer of any Royalty Interest subject hereto shall be binding upon the Working Interest Owner responsible therefor until the first day of the calendar month after said Working Interest Owner is furnished with the original, or acceptable photostatic or certified copy, of the recorded instrument of transfer.

٩,

SECTION 23. <u>EFFECTIVE DATE AND TERM</u>. This Agreement shall become binding upon each party who executed or ratified it as of the date of execution or ratification by such party and shall become effective as of 7 a.m. on the first day of the month next following:

(a) The execution or ratification of this Agreement and the Unit Operating Agreement by Working Interest Owners sufficiently to effectively commit under Section 14 (TRACTS QUALIFIED FOR UNIT PARTICIPATION) hereof 85% (measured by surface area) of the lands comprising the Unit Area; and

(b) The approval of this Agreement by the Commissioner, the Director, and the Commission; and

(c) The filing of at least one counterpart of this Agreement for record in the office of the county clerk of Lea County, New Mexico, by the Unit Operator; and provided, further, that if (a), (b), and (c) above are not accomplished on or before July 1, 1967, this Agreement shall ipso facto expire on said date (hereinafter called "expiration date") and thereafter be of no further force or effect, unless prior thereto Working Interest Owners owning a

- 27 -

combined Unit Participation of at least 75% have become parties to this Agreement and have decided to extend the expiration date for a period not to exceed six (6) months. If the expiration date is so extended and requirements of Section 23(a) are not accomplished on or before the extended expiration date, this Agreement snall ipso facto terminate on the extended expiration date and thereafter be of no further effect.

(d) Unit Operator shall, within thirty (30) days after the effective date of this Agreement, file for record with the Supervisor and the Commissioner in the offices where a counterpart of this Agreement is recorded, a certificate to the effect that this Agreement has become effective according to its terms and stating further the effective date.

The term of this Agreement shall be for and during the time that Unitized Substances are, or can be, produced in paying quantities from the Unitized Land and as long thereafter as drilling, reworking or other operations (including secondary recovery operations) are prosecuted thereon without cessation of more than ninety (90) consecutive days, and so long thereafter as Unitized Substances can be produced as aforesaid, unless sooner terminated by Working Interest Owners in the manner hereinafter provided.

This Agreement may be terminated at any time with the approval of the Commissioner, the Director, and the Commission by Working Interest Owners owning ninety (90%) per cent Unit Participation whenever such Working Interest Owners determine that Unit operations are no longer profitable, feasible, or in the interest of conservation. Notice of any such termination shall be given by Unit Operator to all parties hereto.

Upon termination of this Agreement, the further development and operation of the Unit Area as a Unit shall be abandoned, Unit operations shall cease, and thereafter the

- 28 -

parties hereto shall be governed by the terms and provisions of the leases and contracts affecting the separate tracts.

If not otherwise covered by the leases unitized under this Agreement, Royalty Owners hereby grant Working Interest Owners a period of six (6) months after termination of this Agreement in which to salvage, sell, distribute or otherwise dispose of the personal property and facilities used in connection with Unit operations.

SECTION 24. RATE OF PROSPECTING, DEVELOPMENT AND PRODUCTION. All production and the disposal thereof shall be in conformity with allocations and quotas made or fixed by any duly authorized person or regulatory body under any Federal or State statute. The Director is hereby vested with authority to alter or modify from time to time, in his discretion, the rate of prospecting and development and within the limits made or fixed by the Commission to alter or modify the quantity and rate of production under this Agreement, such authority being hereby limited to alteration or modification in the public interest, the purpose thereof and the public interest to be served thereby to be stated in the order of alteration or modification; provided, further, that no such alteration or modification shall be effective as to any land of the State of New Mexico as to the rate of prospecting and development in the absence of the specific written approval thereof by the Commissioner and as to any lands of the State of New Mexico or privately owned lands subject to this Agreement as to the quantity and rate of production in the absence of specific written approval thereof by the Commission.

Powers in this Section vested in the Director and Commissioner shall only be exercised after notice to Unit Operator and opportunity for hearing to be held not less

- 29 -

than fifteen (15) days from notice.

SECTION 25. <u>NON-DISCRIMINATION</u>. In connection with the performance of work under this Agreement, the operator agrees to comply with all of the provisions of Section 202 (1) to (7) inclusive, of Executive Order 11246, as amended (30 F.R. 12319), which are hereby incorporated by reference in this Agreement.

SECTION 26. <u>APPEARANCES</u>. Unit Operator shall have the right to appear for or on behalf of any and all interests affected hereby before the Commissioner, the Department, and the Commission, and to appeal from any order issued under the rules and regulations of the Commissioner, the Department, or the Commission, or to apply for relief from any of said rules and regulations or in any proceedings relative to operations before the Commissioner, the Department, or the Commission, or any other legally constituted authority; provided, however, that any other interested party shall also have the right at his or its own expense to be heard in any such proceeding.

SECTION 27. <u>NOTICES</u>. All notices, demands, objections or statements required hereunder to be given or rendered to the parties hereto shall be deemed fully given if made in writing and personally delivered to the party or parties or sent by postpaid certified mail, addressed to such party or parties at their respective addresses set forth in connection with the signatures hereto or to the ratification or consent hereof or to such other address as any such party or parties may have furnished in writing to the party sending the notice, demand or statement.

- 30 -

SECTION 28. <u>NO WAIVER OF CERTAIN RIGHTS</u>. Nothing in this Agreement contained shall be construed as a waiver by any party hereto of the right to assert any legal or constitutional right or defense as to the validity or invalidity of any law of the State wherein said Unitized Lands are located, or rules or regulations issued thereunder in any way affecting such party, or as a waiver by any such party of any right beyond his or its authority to waive,

Each party hereto covenants that, during the existance of this Agreement, it will not resort to any action to partition the Unit Area or the Unit Equipment and to that extent waives the benefits of all laws authorizing such partition.

SECTION 29. EQUIPMENT AND FACILITIES - FIXTURES ATTACHED TO REALTY. Each Working Interest Owner has hereto placed and used on its Tract or Tracts committed to this Agreement various well and lease equipment and other property, equipment and facilities. It is also recognized that additional equipment and facilities may hereafter be placed and used upon the Unit Area as now or hereafter constituted. Therefore, for all purposes of this Agreement, any and all such equipment shall be considered to be personal property and not fixtures attached to realty. Accordingly, said well and lease equipment and personal property is hereby severed from the mineral estates affected by this Agreement, and it is agreed that any and all such equipment and personal property shall be and remain personal property for all purposes.

SECTION 30. UNAVOIDABLE DELAY. All obligations under this Agreement requiring the Unit Operator to commence or continue secondary recovery operations or to operate on or produce Unitized Substances from any of the lands covered by this Agreement shall be suspended while, but only so long as, the Unit Operator, despite the exercise of due care and diligence, is prevented from complying with such obligations,

-31-

Rev. 6-22-66

in whole or in part, by strikes, acts of God, Federal, State or municipal law or agency, unavoidable accident, uncontrollable delays in transportation, inability to obtain necessary materials in open market, or other matters beyond the reasonable control of the Unit Operator, whether similar to matters herein enumerated or not.

SECTION 31. LOSS OF TITLE. In the event title to the Working Interest in any Tract of Unitized Land shall fail so as to render the Tract inoperable under this Agreement and the true owner cannot be induced to join this Unit Agreement, such Tract shall be automatically regarded as not committed hereto effective as of 7:00 a.m., on the first day after such title failure is determined; and there shall be such readjustment of future costs and benefits as may be required on account of the loss of such title. In the event of a dispute as to title as to any Royalty, Working Interest or other interest subject thereto, payment or delivery on account thereof may be withheld without liability or interest until the dispute is finally settled; provided that, as to State or Federal land or leases, no payments of funds due the State of New Mexico or the United States of America shall be withheld, but such funds shall be deposited as directed by the Commissioner or the Supervisor (as the case may be), to be held as unearned money pending final settlement of the title dispute, and then applied as earned or returned in accordance with such final settlement.

Unit Operator as such is relieved from any responsibility for any defect or failure of any title hereunder.

SECTION 32. <u>NON-JOINDER AND SUBSEQUENT JOINDER</u>. Joinder by any Royalty Owner, at any time, must be accompanied

- 32 -

by appropriate joinder of the corresponding Working Interest Owner in order for the interest of such Royalty Owner to be regarded as effectively committed. Joinder to the Unit Agreement by a Working Interest Owner, at any time, must be accompanied by appropriate joinder to the Unit Operating Agreement in order for such interest to be regarded as effectively committed to this Unit Agreement.

Any oil or gas interest in the Unitized Formation underlying the Unit Area not committed hereto prior to submission of this Agreement to the Commissioner and the Director for final approval may thereafter be committed hereto upon compliance with the applicable provisions of this Section and of Section 14 (TRACTS QUALIFIED FOR UNIT PARTICIPATION) hereof, at any time up to the effective date hereof on the same basis of participation as provided in said Section 14, by the owner or owners thereof subscribing, ratifying, or consenting in writing to this Agreement and, if the interest is a Working Interest, by the owner of such interest subscribing also to the Unit Operating Agreement.

It is understood and agreed, however, that, from and after the effective date hereof, the right of subsequent joinder by a Working Interest Owner as provided in this Section shall be governed by the provisions of Section 4 (EXPANSION) and of Section 13 (TRACT PARTICIPATION). Except as may be otherwise herein provided, subsequent joinders, as to Tracts within the Unit Area, shall be effective as of 7:00 a.m. of the first day of the month following the filing with the Commissioner and the Supervisor of duly executed counterparts

- 33 -

of any and all documents necessary to establish effective commitment of his interest to this Agreement.

SECTION 33. <u>OIL IN LEASE TANKAGE ON EFFECTIVE DATE</u>. Unit Operator shall make a proper and timely gauge of all lease and other tanks on Unitized Land in order to ascertain the amount of merchantable oil above the pipeline connection in such tanks as of 7:00 a.m. on the effective date hereof. All such oil which has then been produced legally shall be and remain the property of the Working Interest Owner entitled thereto the same as if the Unit had not been formed; and such Working Interest Owner shall promptly remove said oil from the Unitized Land. Any such oil not so removed shall be sold by Unit Operator for the account of such Working Interest Owner, subject to the payment of all Royalty to Royalty Owners under the terms and provisions of the Unit Agreement and any applicable lease or leases and other contracts.

SECTION 34. <u>COUNTERPARTS</u>. This Agreement may be executed in any number of counterparts, no one of which needs to be executed by all parties and may be ratified or consented to by separate instrument in writing specifically referring hereto, and shall be binding upon all those parties who have executed such a counterpart, ratification or consent hereto with the same force and effect as if all parties had signed the same document, and regardless of whether or not it is executed by all other parties owning or claiming an interest in the lands within the above-described Unit Area.

SECTION 35. <u>TAXES</u>. Each party hereto shall, for its own account, render and pay its share of any taxes levied

- 34 -

against or measured by the amount or value of the Unitized Substances produced from the Unitized Land; provided, however, that, if it is required or if it be determined that the Unit Operator or the several Working Interest Owners must pay or advance said taxes for the account of the parties hereto, it is hereby expressly agreed that the parties so paying or advancing said taxes shall be reimbursed therefor by the parties hereto, including Royalty Owners, who may be responsible for the taxes on their respective allocated share of said Unitized Substances. No such taxes shall be charged to the United States or to the State of New Mexico, nor to any lessor who has a contract with a lessee which requires his lessee to pay such taxes.

SECTION 36. CONFLICT OF SUPERVISION. Neither the Unit Operator nor the Working Interest Owners, nor any of them, shall be subject to any forfeiture, termination or expiration of any rights hereunder or under any leases or contracts subject hereto, or to any penalty or liability on account of delay or failure in whole or in part to comply with any applicable provisions thereof to the extent that the said Unit Operator or the Working Interest Owners, or any of them, are hindered, delayed or prevented from complying therewith by reason of failure of the Unit Operator to obtain, in the exercise of due diligence, the concurrence of proper representatives of the United States and proper representatives of the State of New Mexico in and about any matters or things concerning which it is required herein that such concurrence be obtained. The parties hereto, including the Commission, agree that all powers and authority

- 35 -

vested in the Commission in and by any provisions of this Agreement are vested in the Commission and shall be exercised by it pursuant to the provisions of the laws of the State of New Mexico and subject in any case to appeal or judicial review as may now or hereafter be provided by the laws of the State of New Mexico.

SECTION 37. <u>NO PARTNERSHIP</u>. It is expressly agreed that the relation of the parties hereto is that of independent contractors and nothing in this Agreement contained, express or implied, or any operations conducted hereunder, shall create or be deemed to have created a partnership or association between the parties hereto or any of them.

SECTION 38. <u>BORDER AGREEMENTS</u>. Subject to the approval of the Commissioner and the Supervisor, the Unit Operator, with concurrence of 75% of the voting interest of the Working Interest Owners, may enter into a borderprotection agreement or agreements with the Working Interest Owners of adjacent lands along the exterior boundary of the Unit Area with respect to the operations in the border area for the maximum ultimate recovery, conservation purposes and proper protection of the parties and interests.

SECTION 39. LIMITATION OF APPROVALS. Notwithstanding anything herein contained to the contrary, if no Federal lands are committed to this Agreement, then no consents or approvals provided herein shall be required of the Department, the Secretary, the Director, or the Supervisor; and it shall not be necessary to file any instrument hereunder with said officers or agencies unless and until Federal Lands are so committed

- 36 -

to this Agreement; likewise, if no State lands are committed to this Agreement, then no consents or approvals provided herein shall be required of the Commissioner, and it shall not be necessary to file any instrument hereunder with said officer unless and until State lands are so committed to this Agreement; likewise, if no fee lands are committed to this Agreement, then no consents or approvals provided herein shall be required of the Commission; and it shall not be necessary to file any instrument hereunder with said office unless and until fee lands are so committed to this Agreement.

IN WITNESS WHEREOF, the parties hereto have caused this Agreement to be executed and have set opposite their respective names the date of execution.

ATTEST:

CONTINENTAL OIL COMPANY

	Secretary	-	By Its		
Date:		-			
				T OPERATC KING INTE	
ATTEST:			PAN	AMERICAN	PETR
			Ву		
Date:			Its		
ATTEST:			THE	ATLANTIC	REFI
				•	<u></u>
Date:		•	Its		

ST OWNER

ETROLEUM CORPORATION

EFINING COMPANY

ATTEST:	CHEVRON OIL COMPANY
	Ву
Date:	By Its Attorneys in Fact
	GULF OIL CORPORATION
ATTEST :	Ву
Date:	Its
ATTEST:	TWO STATES OIL COMPANY
	By Its
Date:	
ATTEST :	SKELLY OIL COMPANY
Date:	By Its
ATTEST :	AMBASSADOR OIL CORPORATION
	By
Date:	Its
ATTEST:	KEY STATES OIL COMPANY
Date:	By Its
ATTEST:	TEXAS PACIFIC OIL COMPANY
	By Its
Date:	
	HERMAN R. CRILE

- 38 -

STATE OF X	
COUNTY OF X	
chis day of	ument was acknowledged before me , 1966, by CONTINENTAL OIL COMPANY, a Delaware d corporation.
	Notary Public County,
Ay Commission Expires:	
STATE OF X X COUNTY OF X	
this day of of PAN	ument was acknowledged before me , 1966, by AMERICAN PETROLEUM CORPORATION, a ion, on behalf of said corporation.
	Notary Public County,
My Commission Expires:	
STATE OF X X COUNTY OF X	
chis day of of	ument was acknowledged before me , 1966, by THE ATLANTIC REFINING COMPANY, a ion, on behalf of said corporation.
	Notary Public County,

My Commission Expires:

X	
COUNTY OF X	
The foregoing instrumenthis day of	and
Attorneys in Fact for CHEVRON corporation, on behalf of said co	OIL COMPANY, a
	Notary Public County,
My Commission Expires:	
STATE OF X	
COUNTY OF X	
this day of	nt was acknowledged before me , 1966, by IL CORPORATION, a
corporation, on behalf of said co	
	Notary Public
My Commission Expires:	Notary Public County,
STATE OF X	-
STATE OF X COUNTY OF X The foregoing instrumenthis day of	County, ht was acknowledged before me , 1966, by
COUNTY OF X The foregoing instrumenthis day of	County, nt was acknowledged before me , 1966, by TES OIL COMPANY, a

My Commission Expires:

·

- 40 -

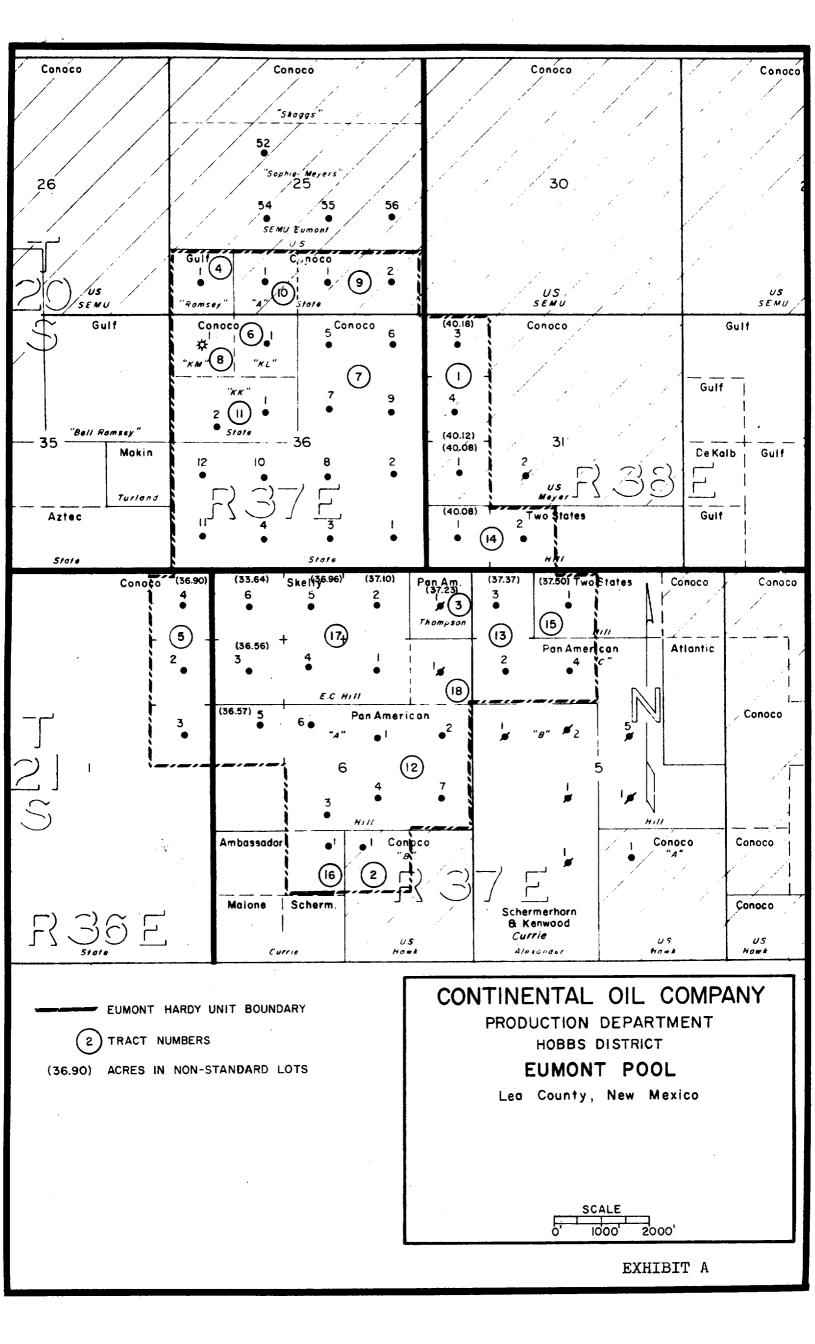
STATE OF X	
COUNTY OF X	
The foregoing instrument this day of of SKE corporation, on behalf of said cor	was acknowledged before me , 1966, by, CLLY OIL COMPANY, a, Sporation.
	Notary Public County,
My Commission Expires:	Councy,
STATE OF X X COUNTY OF X	
this day of of A	was acknowledged before me , 1966, by, MBASSADOR OIL CORPORATION, a on behalf of said corporation.
	Notary Public County,
My Commission Expires:	
STATE OF X X COUNTY OF X	
The foregoing instrument this day of of KEY STATE corporation, on behalf of said cor	was acknowledged before me , 1966, by, S OIL COMPANY, a poration.
My Commission Expires:	Notary Public County,
IT COMMODICIL TUDITCO!	

- 41 -

	X
COUNTY OF	X
	g instrument was acknowledged before me , 1966, by HERMAN R.
	Notary Public County,
Y Commission Expires:	_
STATE OF	X X
	X X X
COUNTY OF The foregoing	X X instrument was acknowledged before me this , 1966, by,
day of	X X instrument was acknowledged before me this , 1966, by, of TEXAS PACIFIC OIL COMPANY, a
COUNTY OF The foregoing day of	X X instrument was acknowledged before me this , 1966, by,

My Commission Expires:

_



н л	თ	ហ	4		ω	N	ii	Tr. No.
6	NE/4 3W/4 Sec. 36, T20S, R37E	Lots 1, 8, 9 Sec. 1, T21S, R36E	SW/4 SW/4 Sec. 25 T2OS, R37E	Three	Lot 1, Sec. 6 T21S, R37E	NW/4 SE/4 Sec. 6, T215, R37E	Lots 1, 2 & 3, Sec. 31, T2OS, R38E	Description of Land
(1) Subject	40.00	116.90	40.00	Federal t	37.23	40.00	120.38	No. of Acres
to 20% net	B-2366 HBP	B-1535 HBP	B-230-1 2-28-38 HBP	tracts containing	1 <i>.</i> 034749 1-1-69	<i>LC</i> 031741(b) НВР	<i>LC</i> 031696(b) HBP	Serial No. & Expiration Date
profit interest	State of N. Mex. 12.5%	State of N. Mex. 12.5%	State of N. Mex. 12.5%	g 197.61 acres	USA-12.5% to 25%	USA-12.5% SS to 33.33%	USA-12.5% SS to 33.33%	Basic Royalty
of Petroleum	Conti- nental 011 Co.	Conti- nental Oil Co.	Gypsy O11 Co.	or 10.24% of	Pan American Petro. Corp.	Est. of Wilbur C. Hawk	Sophia Meyer	Record Lessee
Petroleum Land & Royalty Syndicate.	Continental Oil Co. 100%	Continental Oil Co. J	Gulf Oil Corp.] (See Note 1, below)	f Unit Area.	Pan American Petro. Corp.	Continental Oil Atlantic Refining Pan Am. Petro. Corp. Chevron Oil	Continental Oil Atlantic Refining Pan Am. Petro. Corp. Chevron Oil	Working Int.Owner and Percentage
ate.	200	100%	100%		100%	8888 20000 20000	\$\$\$\$\$ \$\$ \$ \$ \$ \$ \$ \$ \$ \$ \$ \$ \$ \$ \$ \$ \$	
	None	None	None		None	None	None	Overriding Royalty Ownership
	1.03698%	3.59273%	0.81514%		2.02859%	0 .89907%	%066566%	Tract Partici- pation

EXHIBIT "B" EUMONT-HARDY UNIT AGREEMENT

4-5-66

`

13 21	12		لــر ار	10	Q	œ	-7	Tr
Lots 4, 5, 6, Sec. 5, T218, R37E	Lots 9, 10, 11, 12, 14, 15, 16, Sec. 6 T21S, R36E	Eight	S/2 NW/4 Sec. 36, T20S, R37E	SE/4 SW/4 Sec. 25 T205, R37E	S/2 SE/4 Sec. 25 T20S, R37E	NW/4 NW/4 Sec. 36 T205, R37E	E/2, SW/4 Sec. 36, T20S, R37E	Description of Land
117.37	276.57	State	80.00	40.00	80.00	40.00	480.00	No. of Acres
8-22-39 HBP	HBP(See Appendix,	tracts containing	E5376 HBP	E-1402 HBP	B-11349 HBP	B-11300 HBP	B-2656 HBP	Serial No. & Expiration Date
E.C. Hill 10.71429% First Natl Bank U/W Allie M. Lee 1.78571%	dix, Note 2)	ng 916.90 acres	State of N. Mex. 12.5%	State cf N. Mex. 12.5%	State of N. Mex. 12.5%	State of N. Mex. 12.5%	State of N. Mex. 12.5%	Basic Royalty
The Mid- west Refg. nk Tr, Lee	Pan Ame ric an	, or 47.50%	Conti- nental Oil Co.	Conti- nental Oil Co.	Conti- nental 011 Co.	Tide- water Oil Co.	Conti- nental 011 Co.	Record Lessee
Pan American Petr. Co.	Pan American Petro.	of Unit Area.	Continental Oil Co.	Continental Oil Co. Atlantic Refining Pan American Petr. Chevron Oil Co.	Continental Oil Co. Atlantic Refining C Pan American Petr. Chevron Oil Co.	Continental Oil Co.	Continental Oil Co.	Working Int.Owner and Percentage
100%	100%		100%	8888 1010101 1010101 1010101	Co.25% tr.25% 25%	• 100%	• 100%	
None	None		None	None	None	Tidewater Oil Co. 5.46875% to 10.9375%	None	Overriding Royal iy Ownership
8.752 ⁴ 5%	19.49753%		1.66619%	1.23579%	2.91118%	0.21508%	23.76508%	Tract Partici- pation

Exhibit "B" (Continued)

18	17	16	15	It 14	
Lot 8, Sec. 6 T21S, R37E	Lots 2, 3, 4, 5, 6, 7, Sec. 6, T21S, R37E	NE/4 SW/4 Sec. 6 T21S, R37E	T2OS, K37E Lot 3, Sec. 5 T21S, R37E	Description of Land Lot 4, SE/4 SW/4, Sec. 31	
40.00	224.26	40.00	37.50	Acres 80.02	
7-19-65	HBP	7-9-38 HBP	5-8-46 HBP	Date 5-8-46 (HBP	Serial No.
7-19-65 (Appendix, Note 6)	(Appendix, Note 5)	Mae F. Currie & Barney Currie 100%	(Appendix, Note 4)	Appen	
Roy E. Kimsey,Jr.	Elmer C. & Cora H111	S. B. Crabtree	Gypsy Oil Co.	Lessee Gypsy Oil Co.	Record
Continental Oil Co.100% as Agent for Eumont- Hardy W.I. Owners	Skelly 011 Company 100%	Anadarko Prod.Co. 50.0% Texas Pacific 011 50.00%	Two States 011 Co. 62.5% Herman R. Crile 12.5% Key States 011 Co. 25.0%	and Percentage Two States Oil Co. 50.0% Herman R. Crile Key States Oil Co. 37.5%	Working Int.Owner
nuy 2. httmscy, 54. 12.5%		Gulf 011 Corp. 6.125% 16.667%	Gulf 011 Corp. 6.125%	Gulf Oil Corp. 6.125%	Overriding Royalty
	16.58149%	1,69165%	1.81188%	6.48176%	Tract Partici-

Seven fee tracts containing 815.72 acres, or 42.26% of Unit Area. Total of 18 tracts containing 1.930.23 acres.

Exhibit "B" (Continued)

-

EUMONT HARDY UNIT

.

APPENDIX TO EXHIBIT "B"

an a start a baile and a start	
Note 2 - Basic Royalty Cwners Under Tract 12	
E. C. Hill and Cora Hill S. P. Johnson, Sr. Estate First National Bank of Nevada, Tr U/W of	08.51885 00.34722
Allie M, Lee, Dec'd Ward R. Vickery Lloyd W. Vickery Herbert L. Spencer, Veronica D. Spencer and	00.85617 00.52083 00.52083
Robert D. Spencer, Tr, The Spencer Trust Vickery Oil Company Elizabeth Hannirin	01.04166 00.34722 00.34722
	12.50000%
Note 3 - Basic Royalty Owners Under Tract No. 14	
L. G. Hill Southland Royalty Company M. S. Hamilton Margaret W. Faught Lura Flanagan	06.25000 03.12500 01.56250 00.78125 00.78125
	12.50000%
Note 4 - Basic Royalty Owners Under Tract No. 15	
L. G. Hill and Ellen Hill M. S. Hamilton and Virginia Hamilton Jack Hazeltine and Audrey Hazeltine W. G. Phillips A. W. Goal J. W. Glass Essex Royalty Company Lura Flanagan Margaret W. Faught	02.93874 01.65563 03.12500 00.29297 00.29297 00.29297 00.29297 02.24610 00.82781 00.82781
	12.50000%
Note 5 - Basic Royalty Owners Under Tract No. 17	
First National Bank of Nevada, Trustee U/W of Allie M. Lee. Dec'd. Elizabeth Hannifin Elmer C. Hill S. P. Johnson, Jr., Exec. Est. of	00.85616 00.34722 08.51884
S. P. Johnson, Sr. The Spencer Trust Vickery Gil Company Lloyd W. Vickery Ward R. Vickery	00.34722 01.04167 00.34722 00.52083 00.52084
	12.50000%
Note 6 - Basic Royalty Gwners Under Tract No. 18	
E. C. Hill and wife, Cora The Spencer Trust A. M. Lee Estate S. P. Johnson Sr. Estate Elizabeth Hannifin Ward R. Vickery and W. Dean Vickery	08.51883 1.04166 0.85616 0.34723 0.34723
dba Vickery Oil Company Ward R. Vickery, et ux and Lloyd W. Vickery	0.34723 1.04166
	12.50000%

SEMU-EUMONT LEASE - INJECTION WELL LOCATIONS

Company, Lease and Well No.

Location

Continental Oil Company	
SEMU No. 52	1980' FN & WL Sec. 25-20-37
SEMU No. 55	1980' FS & EL Sec. 25-20-37

.

BEFORE EXAMINER UTZ BIL CONSERVATION COMMISSION EXHIBIT NO. 10 CASE NC. 24 ۳. . . .

,