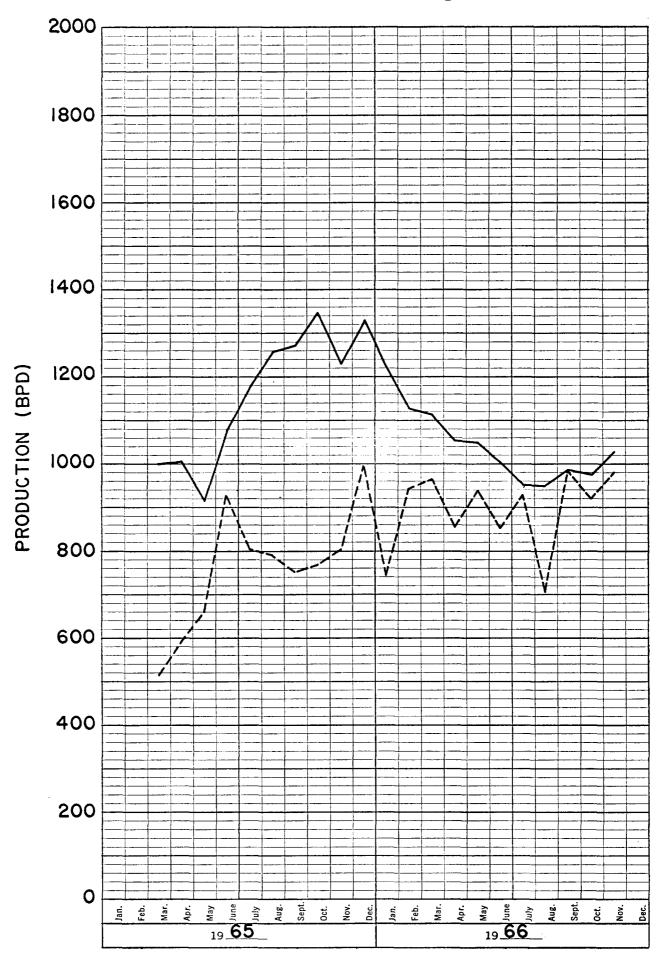


Les 3506

.

Care 3506



STANDARD OIL CO. OF TEXAS

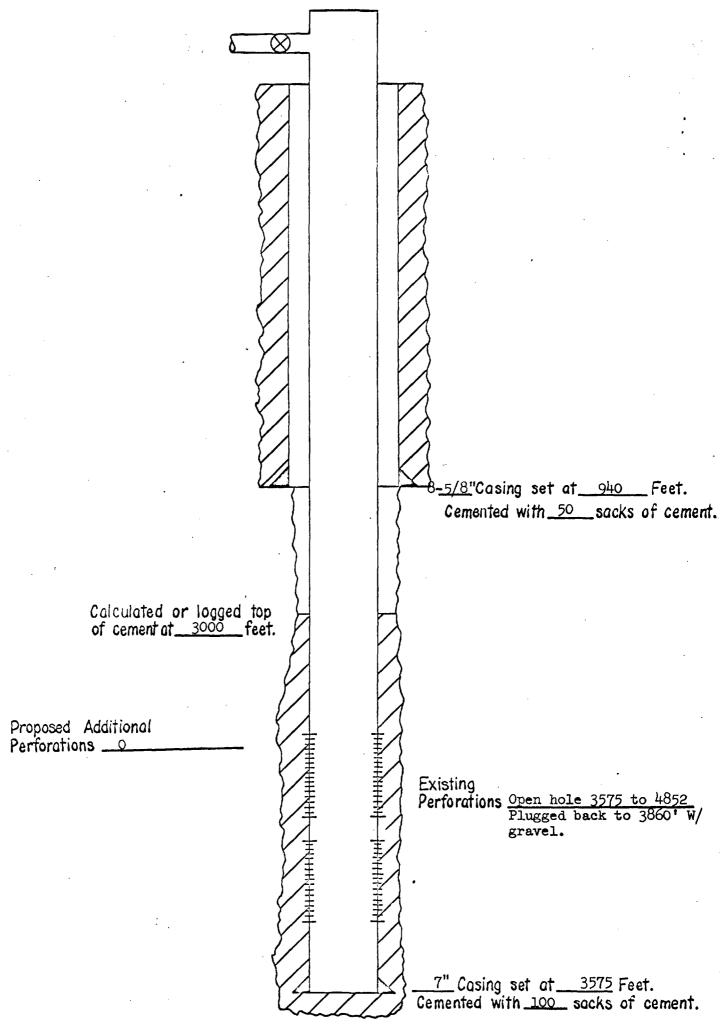
MALJAMAR UNIT AREA

Production Experience Since
Sotex Acquisition

BOPD \_\_\_\_\_\_
BWPD \_\_\_\_\_

Cumulative production to 12-1-66 Oil 2,167,310 bbls Water 790,881 bbls

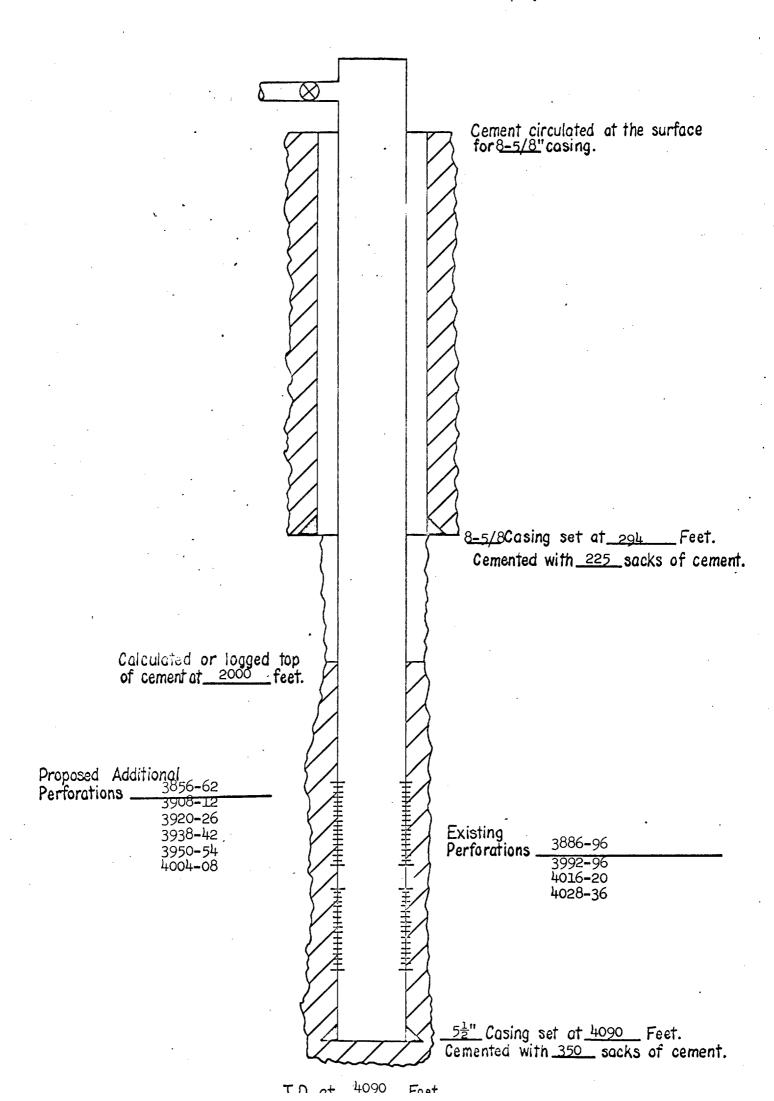
WELL NAME AND NUMBER <u>Sotex - Mitchell Federal No. 1</u>
LOCATION <u>Unit P 8-17-S, 32E</u>



TN at 4152 Feet

WELL NAME AND NUMBER Sotex - Iles Federal No. 29

LOCATION Unit P 10-17S-32E



WELL NAME AND NUMBER Sotex - Iles Federal No. 37

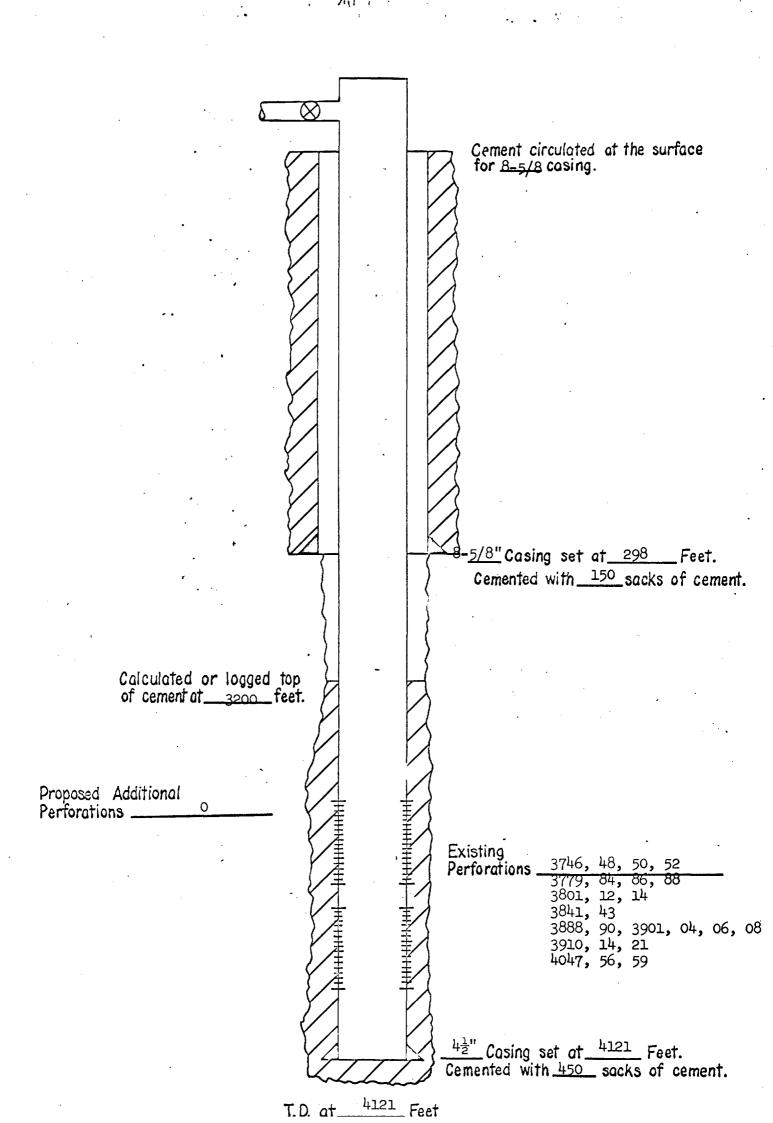
LOCATION Unit F 9-17S-32E

Cement circulated at the surface for 8-5/8" casing. 8<u>-5/8</u>Casing set at <u>299</u> Feet. Cemented with 150 sacks of cement. Calculated or logged top of cement at 2500 feet. Proposed Additional Perforations \_\_\_ Existing 3785, 87, 89, 91 Perforations \_ 3813, 15 20, 22, 24 3835, 37, 47, 49, 51, 53 3864, 66, 75, 77 3897, 99 3911, 13, 15, 22, 24, 36, 38, 40, 42 3944, 46, 50 4071, 78, 81, 83  $\frac{4\frac{1}{2}"}{\text{Casing set at}}$  Casing set at  $\frac{4150}{\text{Sacks}}$  Feet. Cemented with  $\frac{535}{\text{Sacks}}$  sacks of cement.

TD at 4150 Foot

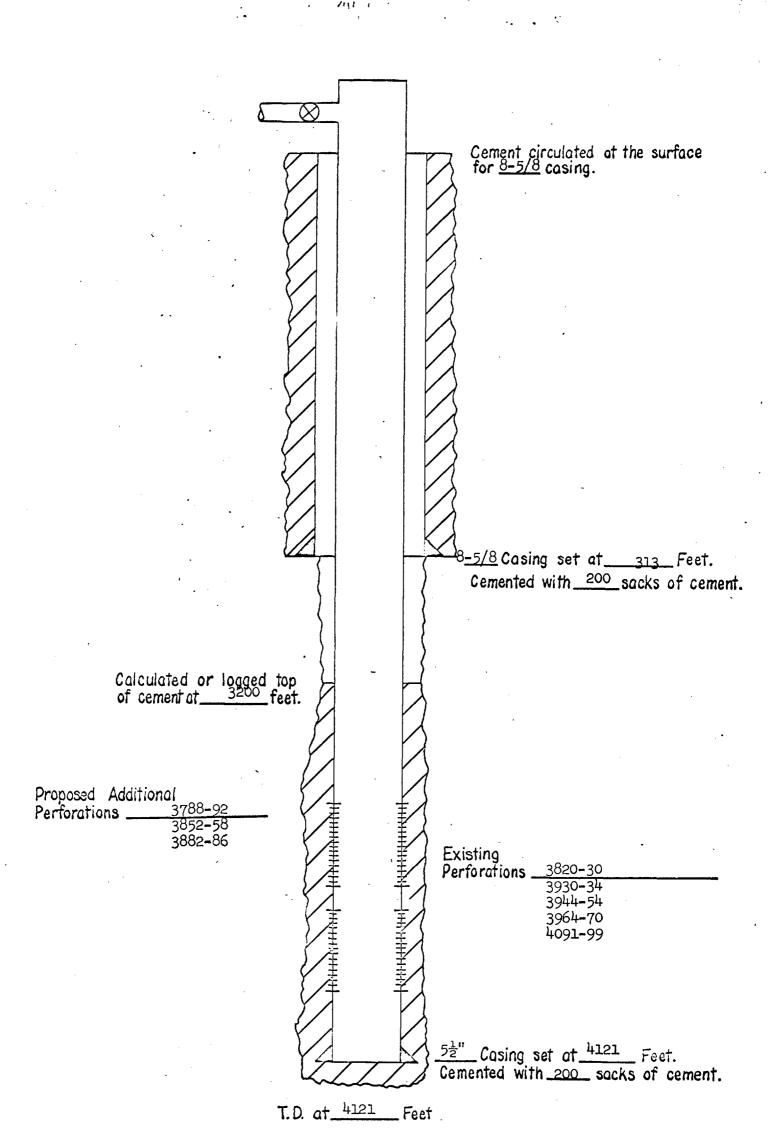
WELL NAME AND NUMBER Sotex - Iles Federal No. 39

LOCATION Unit L 9-175-32E



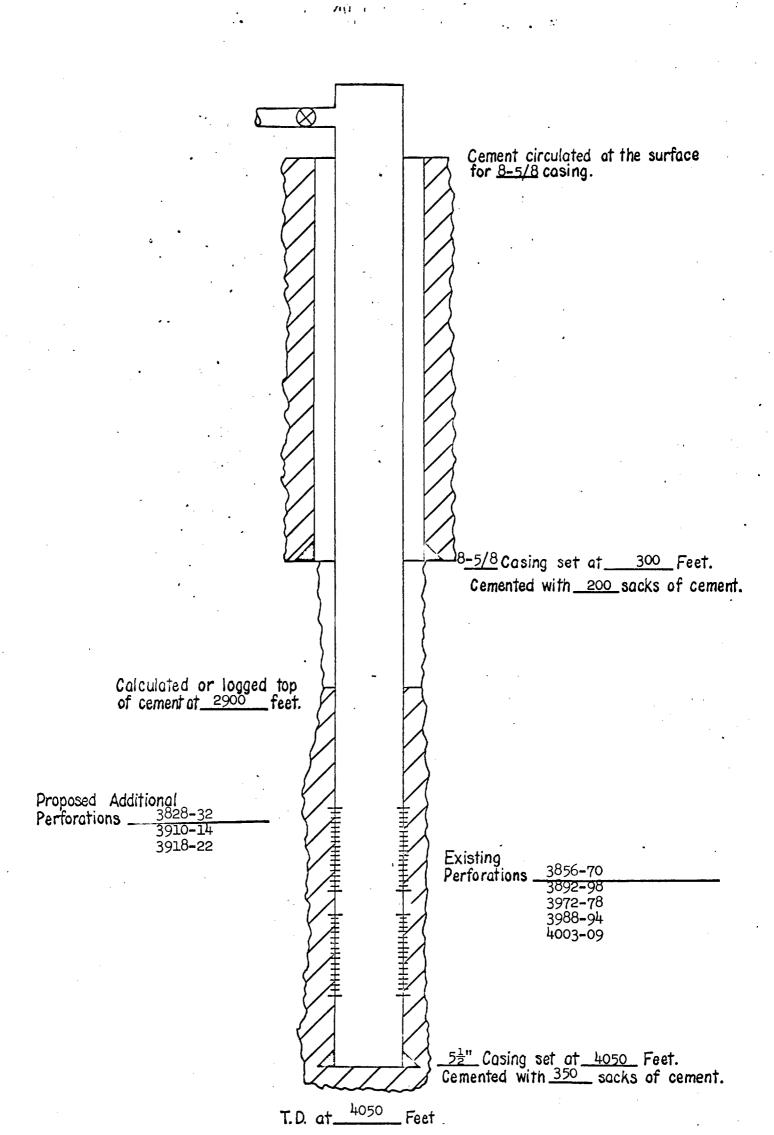
WELL NAME AND NUMBER Sotex - A. C. Taylor et al No. 1

LOCATION Unit J - 9-17-5-32-E

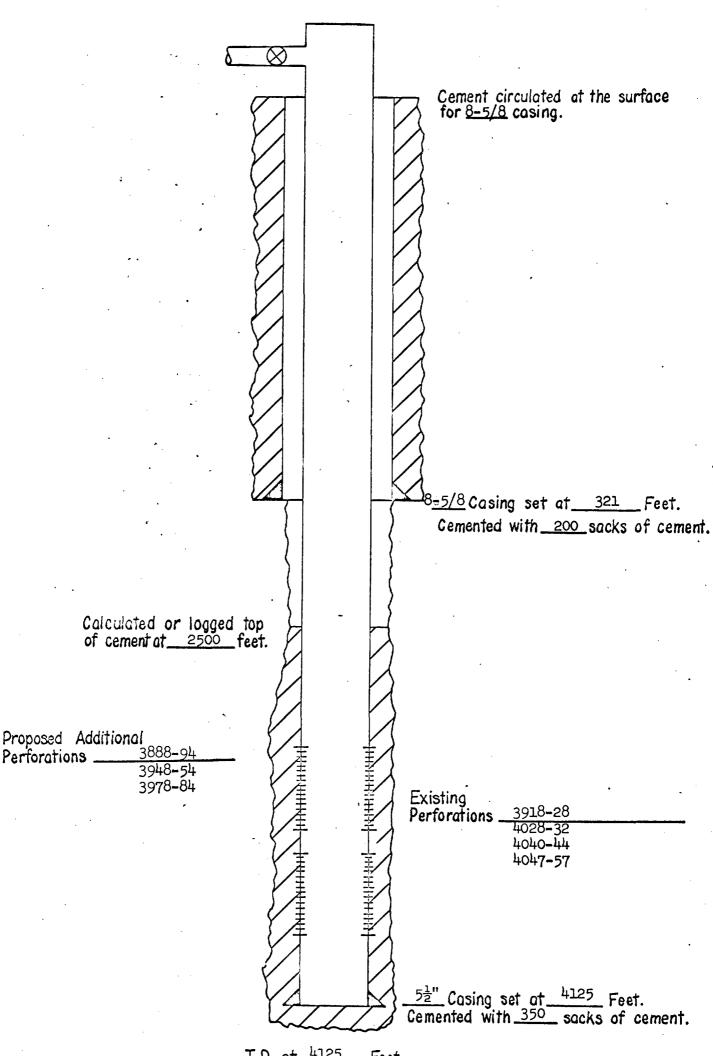


WELL NAME AND NUMBER Sotex - A. C. Taylor "C" No. 2

LOCATION Unit D 14-17S-32E



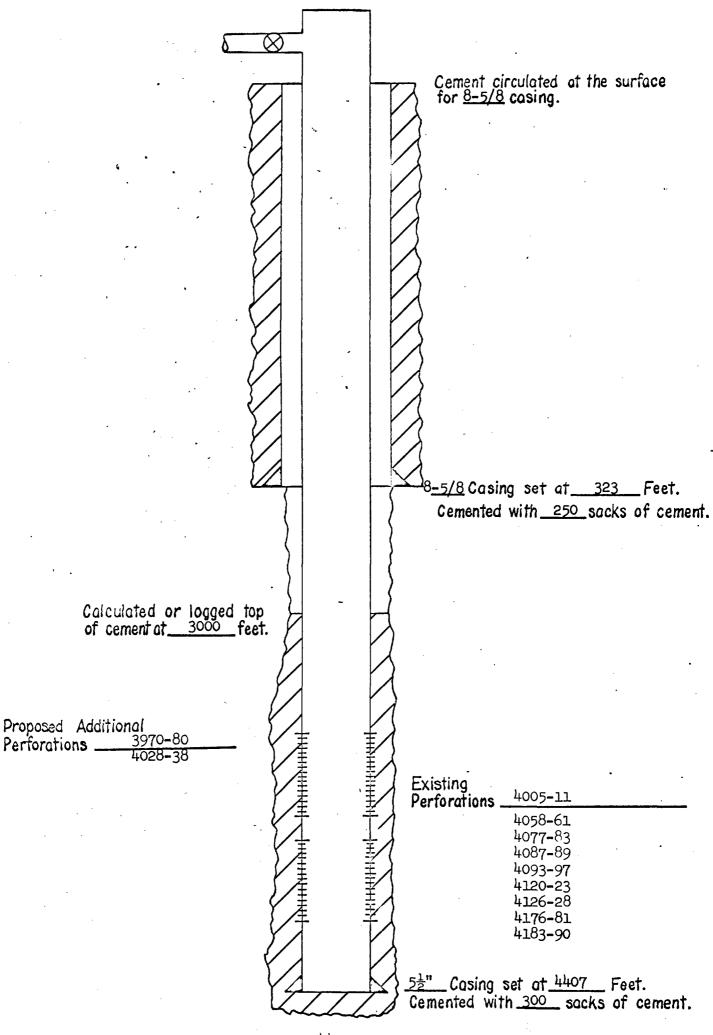
WELL NAME AND NUMBER Sotex - A. C. Taylor "E" No. 2 Unit L 11-17S-32E LOCATION\_



T.D. at 4125 Feet

WELL NAME AND NUMBER Sotex - Atlantic Federal No. 2

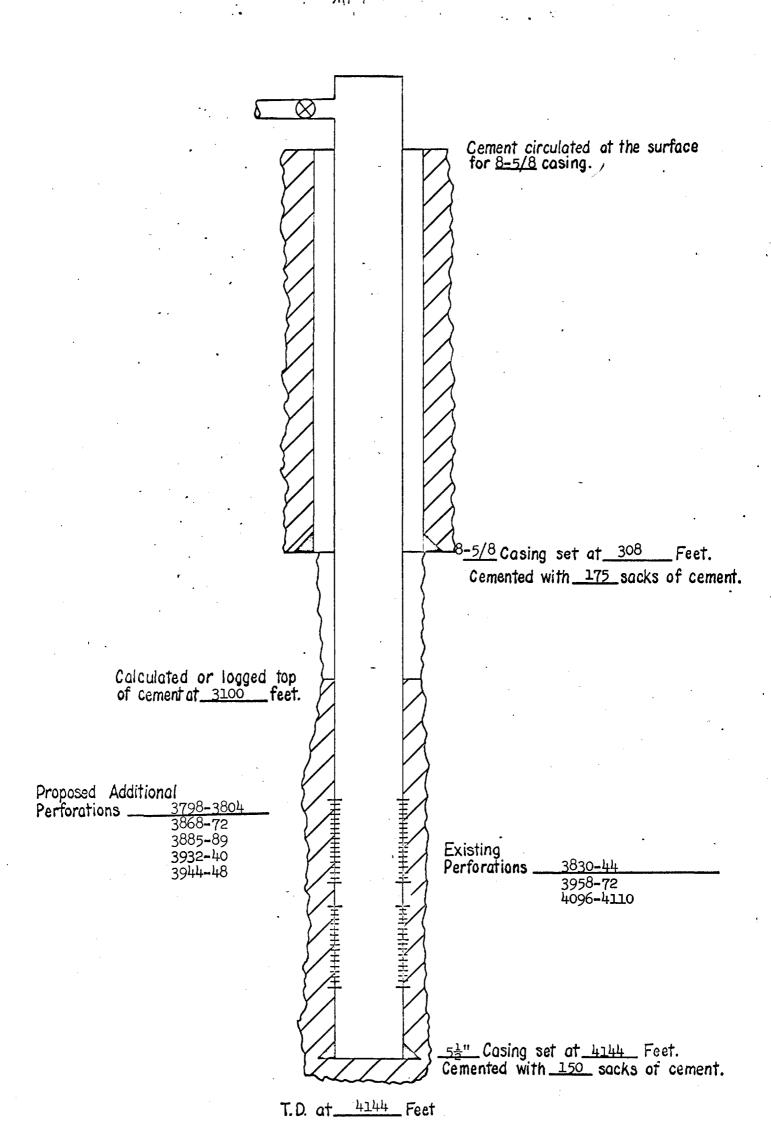
LOCATION Unit H 4-175-32E



TD at 4410 Fast

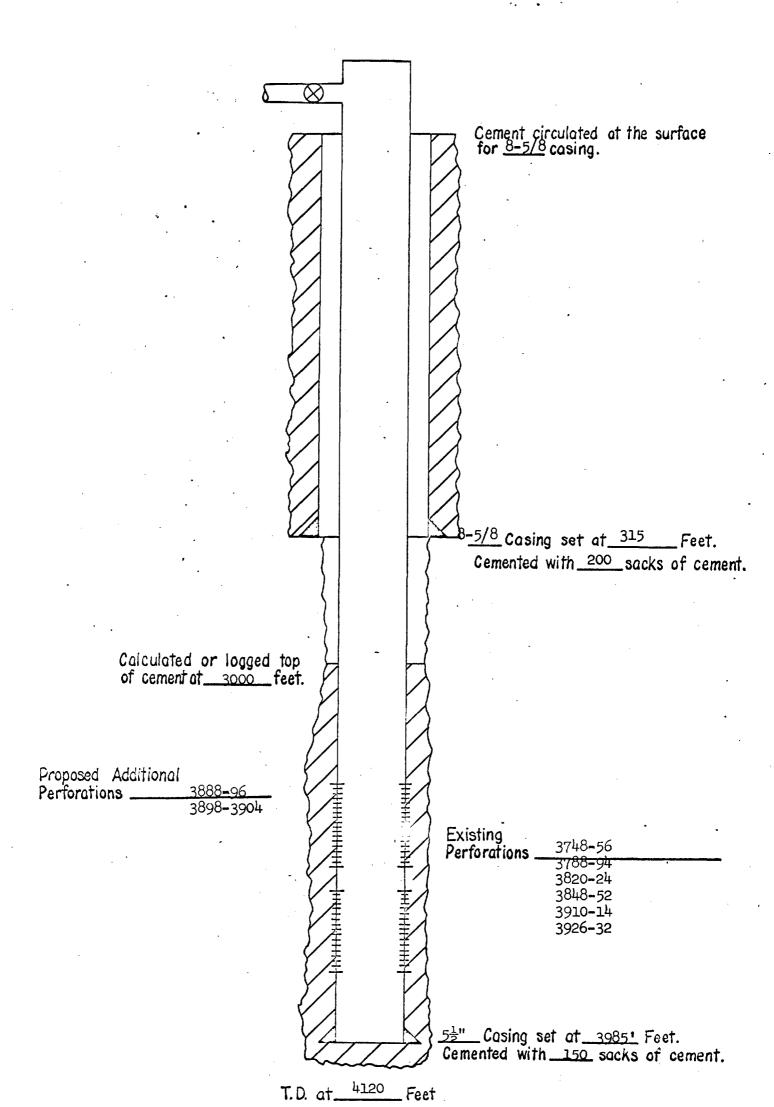
WELL NAME AND NUMBER Sotex - Iles "X" Federal No. 5

LOCATION Unit P 9-17S-32E



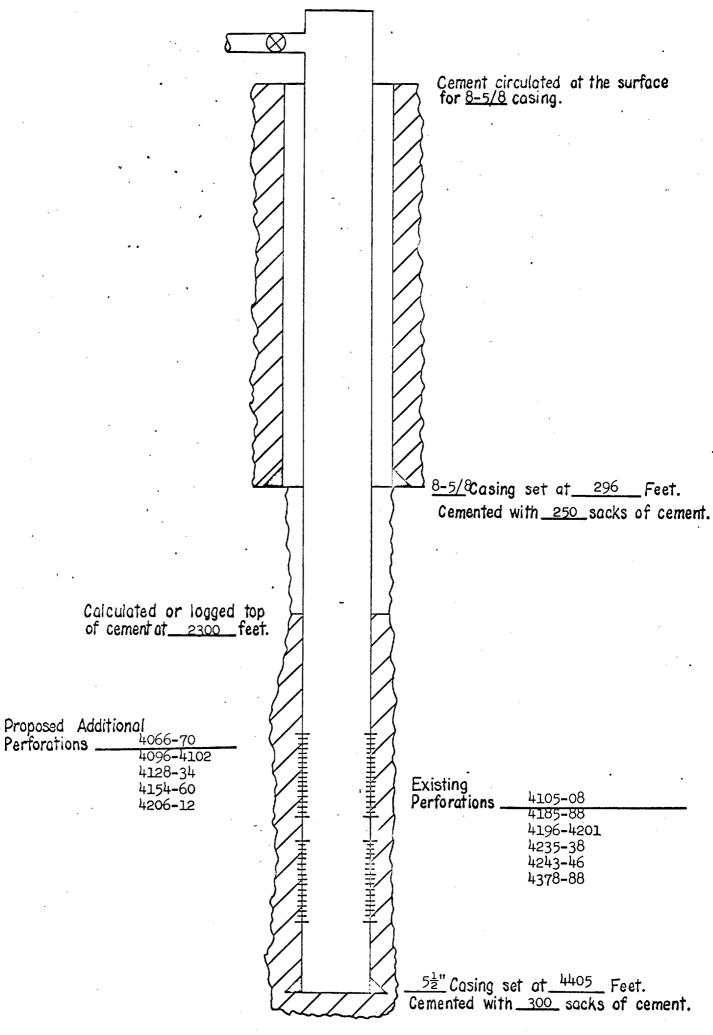
WELL NAME AND NUMBER Sotex - Iles Federal No. 11

LOCATION unit N 9-178-32E



WELL NAME AND NUMBER Sotex - Jackson Federal No. 1

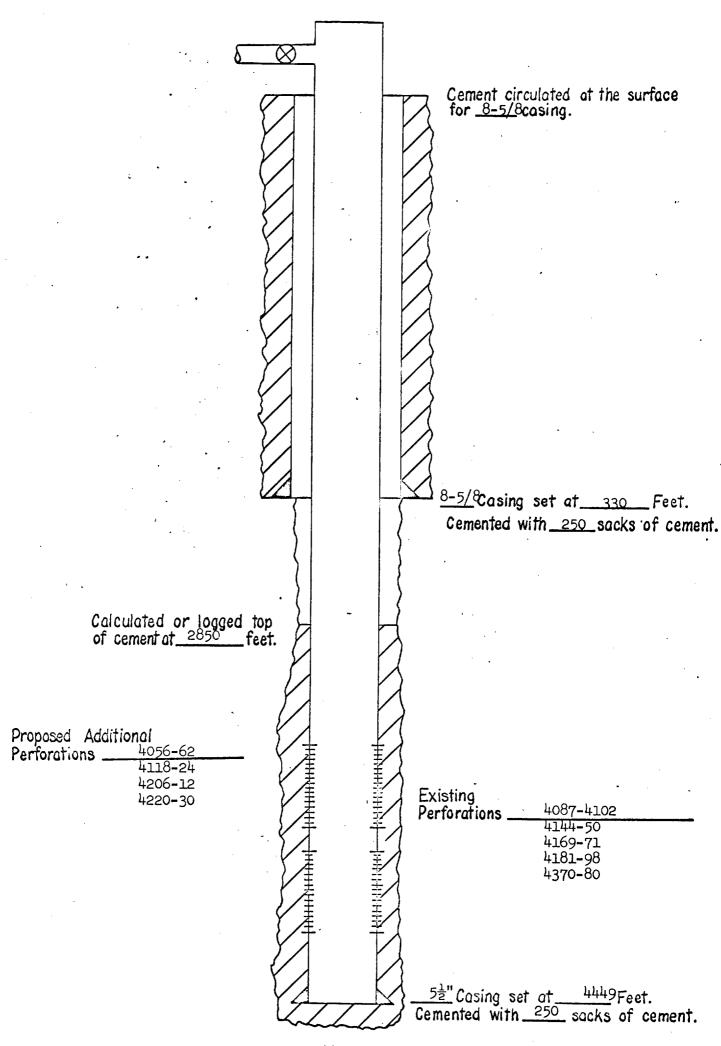
LOCATION Unit A 3-17S-32E



T.D. at 4405 Feet

WELL NAME AND NUMBER Phillips Mexco State "A" No. 1

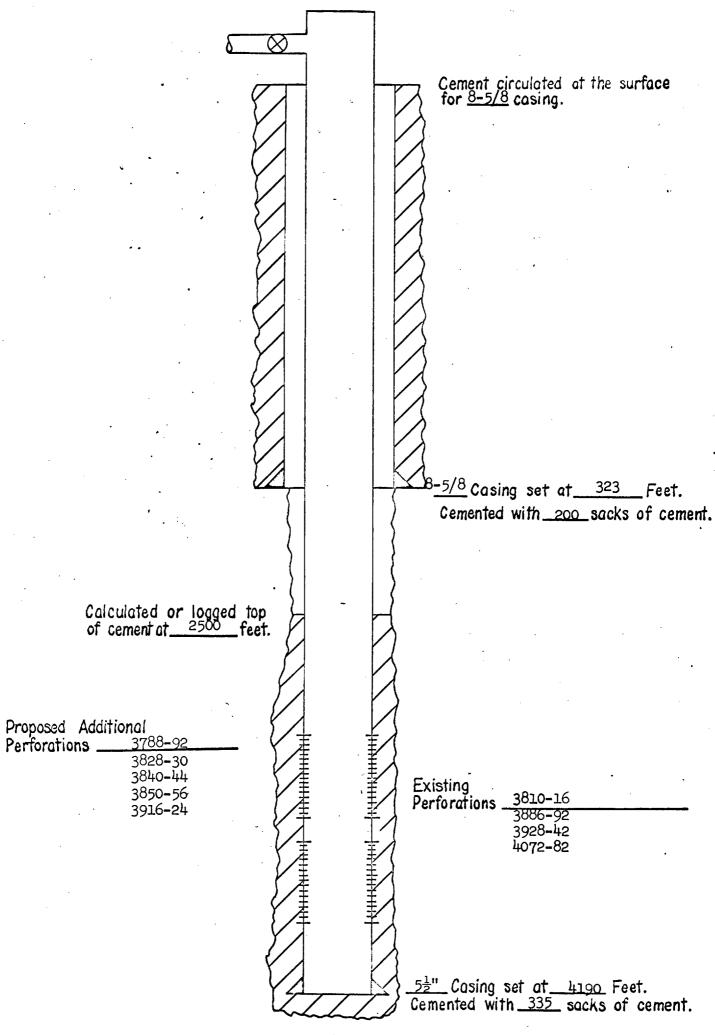
LOCATION Unit E 2-17S-32E



T.D. at 4450 Foot

WELL NAME AND NUMSER Sotex - Iles Federal No. 18

LOCATION Unit H 15-17S-32E



T.D. at 4190 Feet