6880

Mobil Exploration & Producing U.S. Inc.

January 12, 1988

P.O. BOX 633 MIDLAND, TEXAS 79702

MIDLAND DIVISION

Bureau of Land Management Roswell District Office P. O. Box 1397 Roswell, New Mexico 88201

Attention: F. R. Cherry, Jr. District Manager

> 1988 PLAN OF OPERATIONS WEST LYNCH DEEP UNIT C-3950; SONM-1438 LEA COUNTY, NEW MEXICO

Gentlemen:

Mobil Producing Texas & New Mexico Inc. "Mobil", as Unit Operator of the West Lynch Deep Unit, submits this 1988 Plan of Operations on behalf of the Working Interest Owners and in compliance with Bureau of Land Management requirements.

No new wells were drilled in 1987. The West Lynch Deep Unit Well No. 1 continues to be the only producer in the unit.

There are no plans at this time to drill any additional wells or to rework or recomplete the West Lynch Deep Unit Well No. 1 in 1988. Only normal maintenance activities are projected for 1988.

All Working Interest Owners under the West Lynch Deep Unit have been provided with a copy of this Plan of Operation. Mobil, as Unit Operator, and the Working Interest Owners believe that all current unit obligations and requirements have been met.

Mobil

Bureau of Land Management January 12, 1988 Page 2

If this Plan of Operation meets with your approval, then signify your approval in the space provided below and return one (1) copy of this plan to Mobil in the enclosed self-addressed envelope.

Very truly yours,

MOBIL EXPLORATION & PRODUCING U.S. INC., as agent for MOBIL PRODUCING TEXAS & NEW MEXICO INC.

Kent M. Johnston

Landman

APPROVED THIS DA	Y OF, 1988.
BUREAU OF LAND MANAGEMEN	Т
By:	
Title:	
KMJ/kac	

			\$
(GYG)		OTHE MIL-M	\$\phi \phi \phi \phi \phi \phi \phi \phi
LEP UNI) 	
			\$\\\\$\\\\$\\\\$\\\\$\\\\$\\\\$\\\\\$\\\\\\\\
BO CYNCH BO MEST	LEANE INJECTION	3 500 500	\$\phi \phi \phi \phi \phi \phi \phi \phi
36924	,,	WATER (BBL.) MO.	\$ #\$
2 5	IATA		10 4
IAJECTION HISTORY	AVERAGE I	FORE T	Na 21- C- L- L- L- L- L- L- C-
	DAILY A	OMY C	
1	MATHLY-IN		2940300000000000000000000000000000000000
FRODUCTION	Kubuc Tiba	A P	
(201) (201)	7		<u>></u>
CING ARE PREPERSO	E Z	A NO.	
	H.CEAN		Lubancharden 2000 - 200 - 40 - 40 - 40 - 40 - 40 - 4
FROJECT NO.		MONTH YEAR	CA-Section-on-station-on-section-on station-on-section-one analy-

		742°	ರಾಯಾರು ಅಭಾರಾ	<e#< th=""></e#<>
M. WEST (GAS) DEEP UNIT	ing.	WIR-DIAP WATER WATER (BBL) (BBL)	చచాచాచాచాచాచా	=
EH-/MOHAU	NY 1918		****************	.©≯
4900300 LYN 3692600 UES	₹1 1	INJECTION DATA GAS (ASF) (BBI	<u>ಎಲ</u> ಎಎಎಎಎ	•
INK			000000	=
IMECTION HIS	AMMUAL DATA	ATR CUI	CHC CK-C4	99
LTION -			0.000.00 0.000.00000 0.000.00000 0.000.000000	16285
PRODE		MTA CER	2545 2545 2545 255 255 255 255 255 255 2	060691
JING AREA PREPARED BY	.K. 1987	FRODICTION WATER (BBL)	24-78-50-5 24-78-50-5 540-78-50-5 540-78-50-5	00 10 10 10 10 10 10 10 10 10 10 10 10 1
PRODUCT OF THE PROPUL	MELLAM		~~~~~~~~~~~~~~~~~~~~~~~~~~~~~~~~~~~~~~	16383
FRIJET MI.	SFE. MATE	SINT CHI LL I S	5-50-50-50-50-50-50-50-50-50-50-50-50-50	CUM.



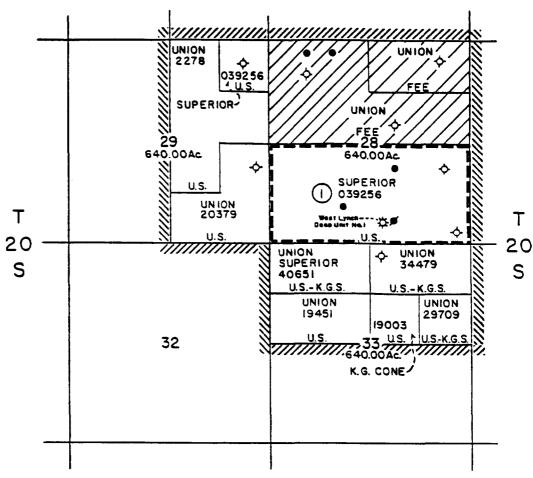


EXHIBIT "A" WEST LYNCH DEEP UNIT

LEA COUNTY, NEW MEXICO
(AS CONTRACTED EFFECTIVE SEPTEMBER 12, 1985)



(TRACT NUMBER - EXHIBIT "B"

	REVISED UNIT	BOUNDARY &	PARTICIPATING	AREA
	FEDERAL	320.00 Ac.	10000000%	
\overline{Z}	FEE			
	ORIGINAL UN	IT BOUNDARY		

ENERGY AND MINERALS DEPARTMENT

OIL CONSERVATION DIVISION



#6880

March 4, 1987

POST OFFICE BOX 2088 STATE LAND OFFICE BUILDING SANTA FEINEW MEXICO 87501 (505) 827-5800

Unocal P. O. Box 671 Midland, Texas 79702

Attention: Linda H. Hicks

Re: 1987 Plan of Development

West Lynch Deep Unit Lea County, New Mexico W/Lynch Prospect (1873)

Gentlemen:

The above-referenced submittal has been approved by the New Mexico Oil Conservation Division effective this date. Such approval is contingent upon like approval by the New Mexico Commissioner of Public Lands and the Bureau of Land Management.

Sincerely,

ROY E. JOHNSON,

Senior Petroleum Geologist

tilles

REJ/dr

cc: Commissioner of Public Lands - Santa Fe Bureau of Land Management - Albuquerque

Unocal Oil & Gas Division Unocal Corporation 500 North Marienfeld, P.O. Box 671 Midland, Texas 79702 Telephone (915) 682-9731

UNOCAL®

February 23, 1987

Midland District



Oil Conservation Division Energy and Minerals Division P.O. Box 2088 Sant Fe, New Mexico 87501

ATTN: William J. LeMay

1987 Plan of Development West Lynch Deep Unit Lea County, New Mexico W/Lynch Prospect (1873)

Gentlemen:

Please find enclosed two (2) copies of Union's 1987 Plan of Development and Operation for the West Lynch Deep Unit. We respectfully request your approval of same.

Yours truly,

UNION OIL COMPANY OF CALIFORNIA

Ludu H. Hechin

Linda H. Hicks

Landman

LHH:gb

Encls.

for

WEST LYNCH DEEP UNIT AREA Lea County, New Mexico

TO: Oil Conservation Division Energy and Minerals Division P.O. Box 2088 Santa Fe, New Mexico 87501

ATTN: William J. LeMay

Union Oil Company of California, as Unit Operator for the West Lynch Deep Unit Area, pursuant to the provisions of Section 10 of the Unit Agreement for Development and Operation of the West Lynch Deep Unit Area, dated May 14, 1980, (No. 14-08-0001-18432), respectfully submits for approval this 1987 Plan of Development and Operations for the West Lynch Deep Unit Area. This plan is for the period ending December 31, 1987.

SUMMARY OF 1986 OPERATIONS:

No new Unit wells were drilled in 1986. The West Lynch Deep Unit Well No. 1 produced 11,033 MCF and 688 BC during 1986.

PLAN OF DEVELOPMENT AND OPERATIONS FOR 1987:

No development drilling is planned for 1987.

This plan may be modified or supplemented from time to time with the approval needed, when necessary to meet changed conditions or to protect the interest of all parties to the Unit Agreement.

Submitted this 23 day of February, 1987.

Sincerely yours,

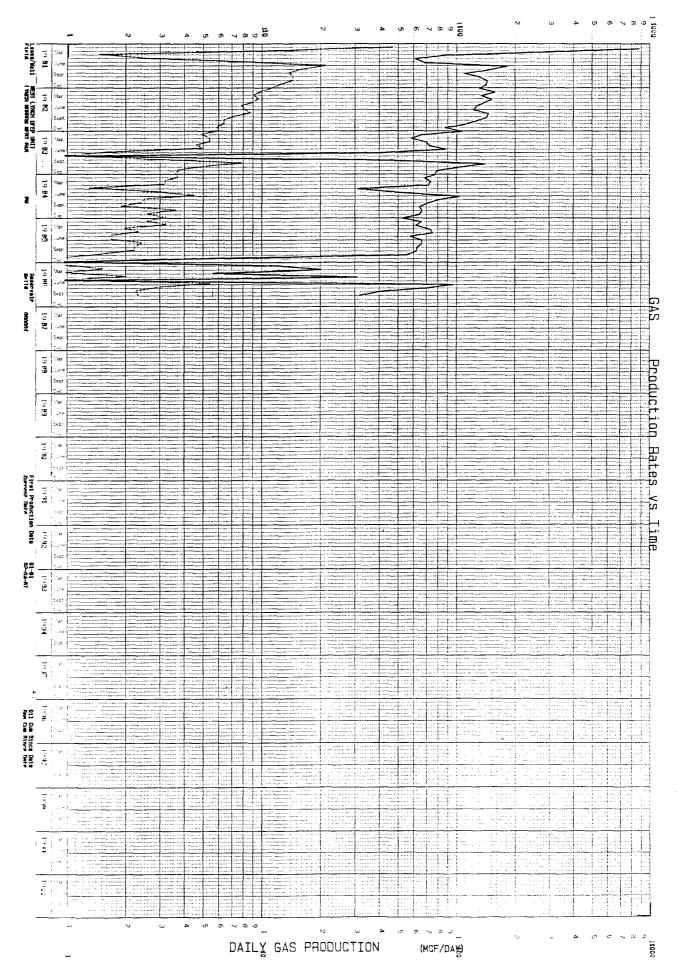
UNION OIL COMPANY OF CALIFORNIA

Wayne W. Strong

District Land Manager

DAILY OIL FRODUCTION

(EBL/DAY)



R 34 E

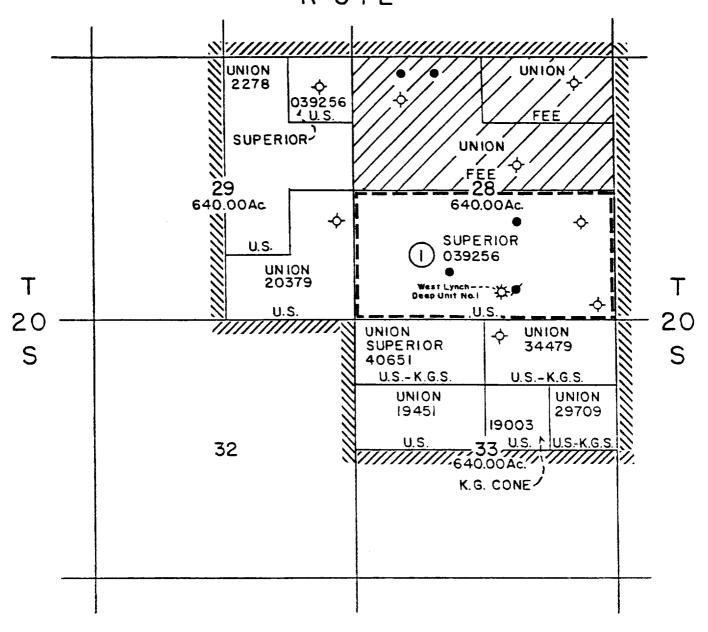


EXHIBIT "A" WEST LYNCH DEEP UNIT

LEA COUNTY, NEW MEXICO
(AS CONTRACTED EFFECTIVE SEPTEMBER 12, 1985)



(I) TRACT NUMBER - EXHIBIT "B"

REVISED UNIT	BOUNDARY &	PARTICIPATING	AREA
FEDERAL	320.00 Ac.	100.00000%	
FEE			
ORIGINAL UNI	T BOUNDARY		

Union Oil and Gas Division: Central Region
Union Oil Company of California
500 North Marienfeld, Midland, Texas 79701
P.O. Box 671, Midland, Texas 79702
Telephone (915) 682-9731

Company of California
Company of Californ

Wayne W. Strong
District Land Manager
Midland District

Oil Conservation Division Energy & Minerals Division P.O. Box 2088 Santa Fe, New Mexico 87501

ATTN: R. L. Stamets

West Lynch Deep Unit Case No. 6880 Lea County, New Mexico Automatic Contraction

Dear Mr. Stamets:

Pursuant to Subsection 2(c) of the West Lynch Deep Unit Agreement, Union Oil Company of California as Unit Operator submits for your approval, the following description of lands eliminated from said Agreement as a result of the automatic contraction of the Unit, effective as of September 12, 1985:

Township 20 South, Range 34 East	Acres
Section 28: N/2 Section 29: E/2 Section 33: N/2	320.00 Fee 320.00 Federal 320.00 Federal 960.00

Attached and also submitted for your approval are revised Exhibits "A" and "B" for the West Lynch Deep Unit, as contracted. As you know, the Unit has contracted to the existing Initial Morrow Participating Area (S/2 Sec. 28-20S-34E) which was effective September 12, 1980.

Upon receipt of approval, we shall send appropriate notification of the foregoing to all other parties in interest as required by Subsection 2(c) of the Unit Agreement.

Sincerely yours,

UNION OIL COMPANY OF CALIFORNIA

Linda H. Hicks

Landman

LHH:ss

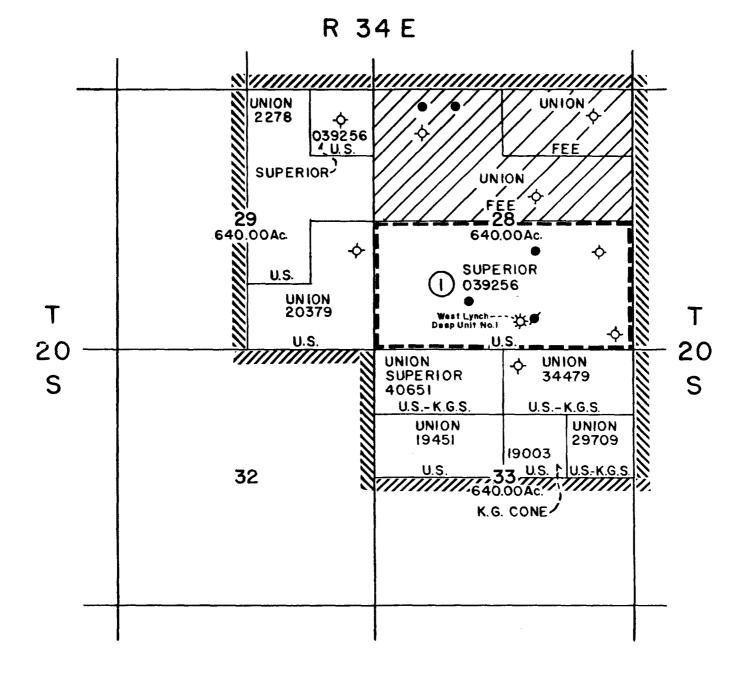


EXHIBIT "A" WEST LYNCH DEEP UNIT

LEA COUNTY, NEW MEXICO
(AS CONTRACTED EFFECTIVE SEPTEMBER 12, 1985)



1 TRACT NUMBER - EXHIBIT "B"

REVISED UNIT	F BOUNDARY &	PARTICIPATING	AREA
FEDERAL	320.00 Ac.	100.00000%	
FEE			
ORIGINAL UN	IT BOUNDARY		

Exhibit B - West Lynch Deep Unit Area, Lea County, New Mexico, T-20-S, R-34-E As Contracted Effective 9/12/85

TRACT NO.

1 Federal Tract - 320.00 Acres, or 100.00% of Unit Area

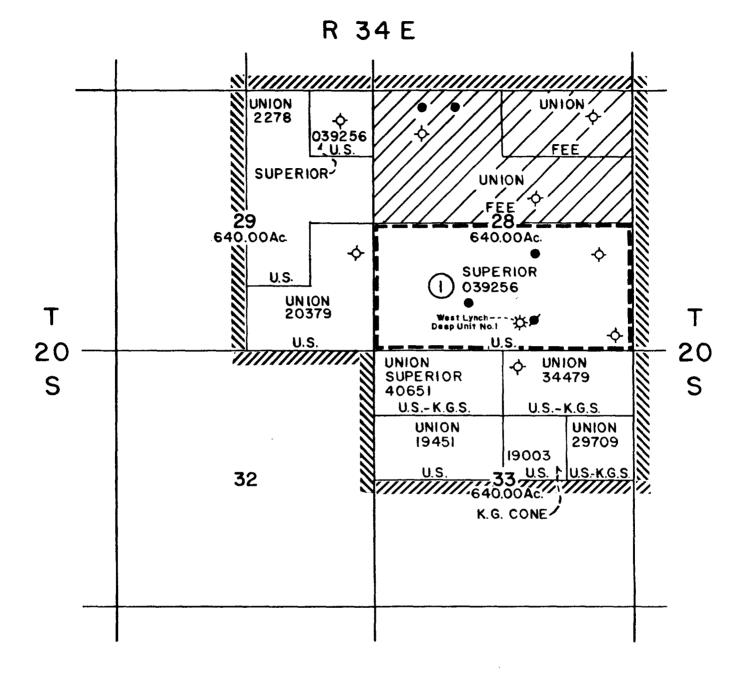


EXHIBIT "A" WEST LYNCH DEEP UNIT

LEA COUNTY, NEW MEXICO
(AS CONTRACTED EFFECTIVE SEPTEMBER 12, 1985)



1 TRACT NUMBER-EXHIBIT "B"

REVISED UNIT	BOUNDARY &	PARTICIPATING	AREA
FEDERAL	320.00 Ac.	100.00000%	
FEE			
ORIGINAL UN	IT BOUNDARY		

Exhibit B - West Lynch Deep Unit Area, Lea County, New Mexico, T-20-S, R-34-E As Contracted Effective 9/12/85

TRACT NO.	DESCRIPTION OF LAND	NUMBER OF ACRES	SER. NO. & EXP. DATE OF LEASE	BASIC ROYALTY AND OWNERSHIP ROYALTY	LESSEE OF OVER	OVERRIDING ROYALTY AND PERCENTAGE	WORKING INTEREST AND PERCENTAGE
	Federal Land						
1	Sec. 28: S/2	320	NM-039256 HBP	U.S.A. All (12.5%)	S/2 Sec. 28 From The Superior 0il Company	S/2 Sec. 28 From Surface to 3,820 Feet: The Superior Oil Caswell Silver & wife T. Company Elizabeth B. Silver wi 5-3/4% if production is Si over 15 B/D or 500 MCF/D or; 4-1/2% if production is 15 B/D or 500 duction is 15 B/D or W.	T.J. Sivley & wife, Mary Ray Sivley: 75%
						Albuquerque National Bank, Trustee under the F.L. Nohl & Margaret H. Nohl Trust 1/2 of 1%	
					S/2 Sec. 28 Belo The Superior Oil Company	S/2 Sec. 28 Below 3,820 Feet: The Superior Oil Caswell Silver and wife, Company Elizabeth B. Silver 4-1/2%	e, The Superior Company: All
						F.L. Nohl & Wife, Margaret H. Nohl 1/2 of 1%	
	1 Federal Tract - 320	- 320.00 Acres, or	or 100.00% of Unit Area				



United States Department of the Interior

P. 0. Box 1397
Roswell, New Mexico 88201

#6880

IN REPLY REFER TO: 14-08-0001-18432 (060)

March 15, 1985

Union Oil Company of California Attention: Robert V. Lockhart 500 North Marienfeld Midland, Texas 79702

RE: 1985 Plan of Development
West Lynch Deep Unit
Lea County, New Mexico

Gentlemen:

We are in receipt of your letter dated March 1, 1985 which describes your 1985 Plan of Development for the West Lynch Deep Unit, Lea County, New Mexico. Such plan proposing no new drilling and possible recompletion of the West Lynch Deep Unit No. 1 well is approved effective as of January 1, 1985.

In subsequent Plans of Development please provide statistical data and/or decline curves on production together with an updated unit map showing the previous year's activity.

Sincerely yours,

s/I. Kreager

District Manager

cc:

Commissioner of Public Lands, Santa Fe NMOCD, Santa Fe NMSO, Micrographics (943B)

STATE OF NEW MEXICO

ENERGY AND MINERALS DEPARTMENT **OIL CONSERVATION DIVISION**

TONEY ANAYA GOVERNOR

POST OFFICE BOX 2088 STATE LAND OFFICE BUILDING SANTA FE, NEW MEXICO 87501 (505) 827-5800

March 4, 1985

Union Oil Company of California P.O. Box 671 Midland, Texas 79702

Attention: Linda Hicks

1985 Plan of Development Re:

West Lynch Deep Unit No. 14-08-0001-18432 W/Lynch Prospect (1873) Lea County, New Mexico

Dear Ms. Hicks:

The above referenced submittal has been approved by the New Mexico Oil Conservation Division effective this date. Such approval is contingent upon like approval by the New Mexico Commissioner of Public Lands and the Bureau of Land Management.

ROY E. JOHNSON

Senior Petroleum Geologist

REJ/dp

Commissioner of Public Lands - Santa Fe cc: Bureau of Land Management - Albuquerque

OCD District Office - Hobbs

Union Oil and Gas Division: Central Region

Union Oil Company of California 500 North Marienfeld, Midland, Texas 79701 P.O. Box 671, Midland, Texas 79702 Telephone (915) 682-9731



Robert V. Lockhart District Land Manager

Midland District

March 1, 1985

Oil Conservation Division Energy & Minerals Department P.O. Box 2088 Santa Fe, NM 87501

Attn: R. L. Stamets Director

Gentlemen:

1985 Plan of Development and Operation West Lynch Deep Unit No. 14-08-0001-18432 W/Lynch Prospect (1873 Lea County, New Mexico

Please find enclosed for your review two (2) copies of Union's 1985 Plan of Development and Operation for the captioned Unit Area. We respectfully request your consideration and approval of this Plan.

Sincerely,

UNION OIL COMPANY OF CALIFORNIA Linda H. Hicks

Linda H. Hicks

Landman

LHH:dah

Enclosures

FOR

West Lynch Deep Unit Area Lea County, New Mexico

T0: Oil Conservation Division
Energy and Minerals Department
Attn: R. L. Stamets, Director
P. O. Box 2088
Santa Fe. NM 87501

UNION OIL COMPANY OF CALIFORNIA, as Unit Operator for the West Lynch Deep Unit Area, pursuant to the provisions of Section 10 of the Unit Agreement for Development and Operation of the West Lynch Deep Unit Area, dated May 14, 1980, (No. 14-08-0001-18432), respectfully submits for approval this 1985 Plan of Development and Operation for the West Lynch Deep Unit Area. This plan is for the period ending December 31, 1985.

SUMMARY OF 1984 OPERATIONS:

No new wells were drilled within the Unit in 1984. West Lynch Deep Unit Well # 1 currently produces Morrow gas at a rate of 65 MCFPD plus 3 BCPD. The well produced 24,516 MCF and 1,049 BC in 1984. Cumulative production is 134,734 MCF and 8,862 BC.

PLAN OF DEVELOPMENT AND OPERATION FOR 1985:

At this time, Union has no plans to drill any new wells in the Unit in 1985. Additional stimulation or recompletion of the West Lynch Deep Unit Well # 1 will be evaluated and acted upon accordingly. This Unit will contract to the S/2 Sec. 28-20S-34E Participating Area on 9/1/85.

This 1985 Plan of Development and Operation shall constitute the further obligations required under the West Lynch Deep Unit Agreement for the period ending December 31, 1985, and may be modified or supplemented from time to time with the necessary approval, when necessary to meet changed conditions or to protect the interest of all parties to the Unit Agreement.

SUBMITTED this 1st day of March, 1985.

UNION OIL COMPANY OF CALIFORNIA

H. Reney Moulines
District Land Manager (Acting)

FOR

West Lynch Deep Unit Area Lea County, New Mexico

T0: Oil Conservation Division
Energy and Minerals Department
Attn: R. L. Stamets, Director
P. O. Box 2088
Santa Fe, NM 87501

UNION OIL COMPANY OF CALIFORNIA, as Unit Operator for the West Lynch Deep Unit Area, pursuant to the provisions of Section 10 of the Unit Agreement for Development and Operation of the West Lynch Deep Unit Area, dated May 14, 1980, (No. 14-08-0001-18432), respectfully submits for approval this 1985 Plan of Development and Operation for the West Lynch Deep Unit Area. This plan is for the period ending December 31, 1985.

SUMMARY OF 1984 OPERATIONS:

No new wells were drilled within the Unit in 1984. West Lynch Deep Unit Well # 1 currently produces Morrow gas at a rate of 65 MCFPD plus 3 BCPD. The well produced 24,516 MCF and 1,049 BC in 1984. Cumulative production is 134,734 MCF and 8,862 BC.

PLAN OF DEVELOPMENT AND OPERATION FOR 1985:

At this time, Union has no plans to drill any new wells in the Unit in 1985. Additional stimulation or recompletion of the West Lynch Deep Unit Well # 1 will be evaluated and acted upon accordingly. This Unit will contract to the S/2 Sec. 28-20S-34E Participating Area on 9/1/85.

This 1985 Plan of Development and Operation shall constitute the further obligations required under the West Lynch Deep Unit Agreement for the period ending December 31, 1985, and may be modified or supplemented from time to time with the necessary approval, when necessary to meet changed conditions or to protect the interest of all parties to the Unit Agreement.

SUBMITTED this 1st day of March, 1985.

UNION OIL COMPANY OF CALIFORNIA

H. Rene Moulinet
District Land Manager (Acting)



STATE OF NEW M

ENERGY AND MINERAL PA OIL CONSERVATION SION

EPARTMENT

#6880

TONEY ANAYA

POST OFFICE BOX 20BB STATE LAND OFFICE BUILDING SANTA FE, NEW MEXICO B7501 (505) 827-5800

March 26, 1984

Union Oil Company of California P.O. Box 671 Midland, Texas 79702

Attention: Robert V. Lockhart

Re: West Lynch Deep Unit

Case No. 6880 Lea County, NM

Union's Lynch/W Prospect

(1873)

Dear Mr. Lockhart:

The above referenced submittal has been approved by the New Mexico Oil Conservation Division effective this date. Such approval is contingent upon like approval by the New Mexico Commissioner of Public Lands and the Bureau of Land Management.

Sincerely,

ROY E. JOHNSON

Petroleum Geologist

REJ/dp

cc: Commissioner of Public Lands - Santa Fe Bureau of Land Management - Albuquerque OCD District Office - Hobbs

Union Oil and Gas Division: Central Region

Union Oil Company of California 500 North Marienfeld, Midland, Texas 79701 P.O. Box 671, Midland, Texas 79702 Telephone (915) 682-9731



MAR 84 1984

OIL CONSERVATION DIVISION

SANTA FE

March 16, 1984

Robert V. Lockhart
District Land Manager
Midland District

Oil Conservation Division Energy and Minerals Department P. O. Box 2088 Santa Fe, New Mexico 87501

Attn: Mr. Joe Ramey

Gentlemen:

West Lynch Deep Unit
Case No. 6880
Lea County, New Mexico
Union's Lynch/W Prospect (1873)

Enclosed please find your review two (2) copies of Union Oil Company of California's 1984 Plan of Development and Operation for the captioned Unit Area.

Union, as Operator, respectfully requests your consideration and approval of this plan. Should you have any questions, please advise.

Yours very truly,

UNION OIL COMPANY OF CALIFORNIA

Kelly i harbiset

Robert V. Lockhart District Land Manager

RVL:RCG:11j

Enclosure

Certified No. P 220 602 944

CASE NO. 6880

FOR

Oil Conservation Division Energy & Minerals Department P. O. Box 2088 Santa Fe, New Mexico 87501 WEST LYNCH DEEP UNIT AREA LEA COUNTY, NEW MEXICO

Attn: Mr. Joe Ramey

UNION OIL COMPANY OF CALIFORNIA, as Unit Operator for the West Lynch Deep Unit Area, pursuant to the provisions of Section 10 of the Unit Agreement for Development and Operation of the West Lynch Deep Unit Area, dated May 14, 1980, (No. 14-08-0001-18432), respectfully submits for approval this 1984 Plan of Development and Operation for the West Lynch Deep Unit Area. This plan is for the period ending December 31, 1984.

SUMMARY OF 1983 OPERATIONS

No new wells were drilled within the Unit in 1983. West Lynch Deep Unit Well # 1 currently produces Morrow gas at a rate of 40 MCFPD plus 3 BCPD.

PLAN OF DEVELOPMENT AND OPERATION FOR 1984

At this time, Union has no plans to drill any new wells in the Unit in 1984. Additional stimulation or recompletion of the West Lynch Deep Unit Well # 1 will be evaluated and acted upon accordingly.

This 1984 Plan of Development and Operation shall constitute the further obligations required under the West Lynch Deep Unit Agreement for the period ending December 31, 1984, and may be modified or supplemented from time to time with the necessary approval, when necessary to meet changed conditions or to protect the interest of all parties to the Unit Agreement.

Submitted this 16 day of March, 1984.

UNION OIL COMPANY OF CALIFORNIA

By: What I the there

Robert V. Lockhart
District Land Manager

CASE NO. 6880

FOR

Oil Conservation Division Energy & Minerals Department P. O. Box 2088 Santa Fe, New Mexico 87501 WEST LYNCH DEEP UNIT AREA LEA COUNTY, NEW MEXICO

Attn: Mr. Joe Ramey

UNION OIL COMPANY OF CALIFORNIA, as Unit Operator for the West Lynch Deep Unit Area, pursuant to the provisions of Section 10 of the Unit Agreement for Development and Operation of the West Lynch Deep Unit Area, dated May 14, 1980, (No. 14-08-0001-18432), respectfully submits for approval this 1984 Plan of Development and Operation for the West Lynch Deep Unit Area. This plan is for the period ending December 31, 1984.

SUMMARY OF 1983 OPERATIONS

No new wells were drilled within the Unit in 1983. West Lynch Deep Unit Well # 1 currently produces Morrow gas at a rate of 40 MCFPD plus 3 BCPD.

PLAN OF DEVELOPMENT AND OPERATION FOR 1984

At this time, Union has no plans to drill any new wells in the Unit in 1984. Additional stimulation or recompletion of the West Lynch Deep Unit Well # 1 will be evaluated and acted upon accordingly.

This 1984 Plan of Development and Operation shall constitute the further obligations required under the West Lynch Deep Unit Agreement for the period ending December 31, 1984, and may be modified or supplemented from time to time with the necessary approval, when necessary to meet changed conditions or to protect the interest of all parties to the Unit Agreement.

Submitted this /6 day of March, 1984.

UNION OIL COMPANY OF CALIFORNIA

By: telent & Keephant


Robert V. Lockhart
District Land Manager



United States Department of the Interior

MINERALS MANAGEMENT SERVICE SOUTH CENTRAL REGION 505 MARQUETTE AVENUE, N.W., SUITE 815

ALBUQUERQUE, NEW MEXICO 87102



APR 27 1983

Union Oil Company of California Attention: Robert V. Lockhart P. O. Box 671 Midland, Texas 79702

Gentlemen:

An approved copy of your 1983 plan of development for the West Lynch Deep unit area, Lea County, New Mexico, is enclosed. Such plan, proposing to monitor production in an effort to evaluate the feasibility of drilling a second well was approved on this date subject to like approval by the appropriate officials of the State of New Mexico.

Sincerely yours,

(ORIG. SGD.) JAMES W. SHELTON

Assistant District Manager for Minerals

Enclosure

>NMOCD, Santa Fe



STATE OF NEW MEXICO

ENERGY AND MINERALS DEPARTMENT

OIL CONSERVATION DIVISION

March 31, 1983

TONEY ANAYA

POST OFFICE BOX 2088 STATE LAND OFFICE BUILDING SANTA FE, NEW MEXICO 87501 (505) 827-5800

Union Oil Co. of California P.O Box 671 Midland, Texas 79702

Attention: Robert V. Lockhart:

Re: West Lynch Deep Unit

1983 Plan of Development Lea County, New Mexico

6880

Dear Mr. Lockhart:

The above referenced submittal has been approved by the New Mexico Oil Conservation Division effective this date. Such approval is contingent upon like approval by the New Mexico Commissioner of Public Lands and the United States Minerals Management Service.

Sincerely,

ROY E. JOHNSON

Petroleum Geologist

REJ/dp

cc: Commissioner of Public Lands - Santa Fe Minerals Management Service - Albuquerque

OCD District Office -Hobbs



Union Oil and Gas Division: Central Region

Union Oil Company of California 500 North Marienfeld, Midland, Texas 79701 P.O. Box 671, Midland, Texas 79702 Telephone (915) 682-9731



Certified

March 22, 1983

Robert V. Lockhart
District Land Manager

District Land Manager Midland District

> Oil Conservation Division Energy & Minerals Department P.O. Box 2088 Santa Fe, New Mexico 87501

Attn: Mr. Joe Ramey, Director

Gentlemen:

West Lynch Deep Unit Case No. 6880 Lea County, New Mexico

Please find enclosed two copies of Union's 1983 Plan of Development for the above referenced Unit.

Should you have any questions regarding the above, please let me know.

Sincerely,

UNION OIL COMPANY OF CALIFORNIA

Róbert V. Lockhart

District Land Manager

RVL:dh

Enclosure

FOR YNCH DEEP UNIT

WEST LYNCH DEEP UNIT AREA LEA COUNTY, NEW MEXICO

TO: Oil Conservation Division Energy & Minerals Department P.O. Box 2088

Case No. 6880

Santa Fe, New Mexico 87501

Attn: Mr. Joe Ramey, Director

UNION OIL COMPANY OF CALIFORNIA, as Unit Operator for the West Lynch Deep Unit Area, pursuant to the provisions of Section 10 of the Unit Agreement for Development and Operation of the West Lynch Deep Unit Area, dated May 14, 1980, (No. 14-08-0001-18432), respectfully submits for approval this 1983 Plan of Development and Operation for the West Lynch Deep Unit Area. This plan is for the period ending December 31, 1983.

The total 1982 production for the West Lynch Deep Unit Well #1 located 2,310 FEL and 660' FSL, Section 28, T-20-S, R-34-E, Lea County, New Mexico, was 47,685 MCF and 2,831 barrels of condensate. The well is currently averaging 120 MCF per day and 6 barrels condensate per day through Morrow perforations from 13,724 - 740 feet.

The Initial Morrow Participating Area for the West Lynch Deep Unit covering S/2 Section 28-20S-34E was approved by the Minerals Management Service on January 5, 1983, and the Oil Conservation Division on October 20, 1982.

No new wells were drilled within the Unit in 1982. Union plans to monitor production from the West Lynch Deep Unit Well #1 and Superior's Gulf State No. 1 (NE/4 Section 32-20S-34E, outside the Unit) which was completed late in 1982 in an effort to evaluate the feasibility of drilling a second Unit Well.

This 1983 Plan of Development and Operation shall constitute the further obligations required under the West Lynch Deep Unit Agreement for the period ending December 31, 1983, and may be modified or supplemented from time to time with the necessary approval, when necessary to meet changed conditions or to protect the interest of all parties to the Unit Agreement.

Submitted this 22 day of March, 1983.

UNION OIL COMPANY OF CALIFORNIA

Robert V. Lockhart District Land Manager

WEST LYNCH DEEP UNIT AREA LEA COUNTY, NEW MEXICO

Case No. 6880

TO: Oil Conservation Division Energy & Minerals Department

P.O. Box 2088

Santa Fe, New Mexico 87501

Attn: Mr. Joe Ramey, Director

UNION OIL COMPANY OF CALIFORNIA, as Unit Operator for the West Lynch Deep Unit Area, pursuant to the provisions of Section 10 of the Unit Agreement for Development and Operation of the West Lynch Deep Unit Area, dated May 14, 1980, (No. 14-08-0001-18432), respectfully submits for approval this 1983 Plan of Development and Operation for the West Lynch Deep Unit Area. This plan is for the period ending December 31, 1983.

The total 1982 production for the West Lynch Deep Unit Well #1 located 2,310 FEL and 660' FSL, Section 28, T-20-S, R-34-E, Lea County, New Mexico, was 47,685 MCF and 2,831 barrels of condensate. The well is currently averaging 120 MCF per day and 6 barrels condensate per day through Morrow perforations from 13,724 - 740 feet.

The Initial Morrow Participating Area for the West Lynch Deep Unit covering S/2 Section 28-20S-34E was approved by the Minerals Management Service on January 5, 1983, and the Oil Conservation Division on October 20, 1982.

No new wells were drilled within the Unit in 1982. Union plans to monitor production from the West Lynch Deep Unit Well #1 and Superior's Gulf State No. 1 (NE/4 Section 32-20S-34E, outside the Unit) which was completed late in 1982 in an effort to evaluate the feasibility of drilling a second Unit Well.

This 1983 Plan of Development and Operation shall constitute the further obligations required under the West Lynch Deep Unit Agreement for the period ending December 31, 1983, and may be modified or supplemented from time to time with the necessary approval, when necessary to meet changed conditions or to protect the interest of all parties to the Unit Agreement.

Submitted this 22 day of March, 1983.

UNION OIL COMPANY OF CALIFORNIA


Robert V. Lockhart

District Land Manager



United States Department of the Interior

BUREAU OF LAND MANAGEMENT SOUTH CENTRAL REGION 505 MARQUETTE AVENUE, N.W., SUITE 815 ALBUQUERQUE, NEW MEXICO 87102



. 19 4

IN REPLY REFER TO:

JAN 0 5 1983

Union Oil Company of California Attention: Robert V. Lockhart P. O. Box 671 Midland, Texas 79702

Gentlemen:

An approved copy of your 1982 plan of development for the West Lynch Deep unit area, Lea County, New Mexico, is enclosed. Such plan, proposing to monitor the production from the initial well to evaluate the feasibility of drilling a second well in the N_2^1 of section 33, was approved on this date subject to like approval by the appropriate officials of the State of New Mexico.

Sincerely yours,

(ORIG. SGD.) JAMES W. SHELTON

FOR Gene F. Daniel Deputy Minerals Manager Oil and Gas

Enclosure

CC: NMOCD




United States Department of the Interior

MINERALS MANAGEMENT SERVICE SOUTH CENTRAL REGION 505 MARQUETTE AVENUE, N.W., SUITE 815 ALBUQUERQUE, NEW MEXICO 87102

OCT 2: 35.

IN REPLY REFER TO:

Union Oil Company of California Attention: Robert V. Lockhart P. O. Box 671 Midland, Texas 79702



Gentlemen:

Your application of September 23, 1982, requesting approval of the initial Morrow Participating Area for the West Lynch Deep Unit Agreement, Lea County, New Mexico, No. 14-08-0001-18432, was approved on this date. Under the terms in Section 11 of the unit agreement the initial participating area is effective as of September 12, 1980.

The initial participating area is 320.00 acres described as the S_{2}^{1} section 28, T. 20 S., R. 34 E., N.M.P.M., and is based on the completion of the West Lynch Deep Unit Well No. 1. The well was completed in the interval of 13,335 to 13,430 feet.

Copies of the approved application are being distributed to the appropriate Federal offices and an approved copy is returned herewith. are requested to furnish all interested parties with appropriate evidence of this approval.

Sincerely yours,

THE POST OF THE BEST

FOF Gene F. Daniel Deputy Minerals Manager Oil and Gas

Enclosure

BLM, Santa Fe NMOCD



BRUCE KING

STATE OF NEW MEXICO

ENERGY AND MINERALS DEPARTMENT

OIL CONSERVATION DIVISION

October 20, 1982

POST OFFICE BOX 2088 STATE LAND OFFICE BUILDING SANTA FE, NEW MEXICO 87501 (505) 827-2434

Union Oil Company of California P. O. Box 671 Midland, Texas 79702

Attention: Robert V. Lockhart

Re: West Lynch Deep Unit

Case No. 6880

Lea County, New Mexico 1982 Plan of Development and

Revised Application for Approval of the Initial Participating Area for the

Morrow Formation

Gentlemen:

The above referenced submittal has been approved by the New Mexico Oil Conservation Division effective this date. Such approval is contingent upon like approval by the New Mexico Commissioner of Public Lands and the United States Minerals Management Service.

Sincerely,

W. PERRY PEARCE General Counsel

WPP/dr

Commissioner of Public Lands - Santa Fe Minerals Management Service - Albuquerque OCD District Office

Union Oil and Gas Division: Central Region

Union Oil Company of California 500 North Marienfeld, Midland, Texas 79701 P.O. Box 671, Midland, Texas 79702 Telephone (915) 682-9731



Robert V. Lockhart

District Land Manager Midland District

SEP 27 1982

September 23, 1982

Oil Conservation Division Energy & Minerals Department P.O. Box 2088 Santa Fe, New Mexico 87501

Attn: Mr. Joe Ramey, Director

6880

Gentlemen:

West Lynch Deep Unit Case No. 6880 Lea County, New Mexico

Please find enclosed two copies of Union's 1982 Plan of Development for the above referenced Unit.

Also, enclosed are two copies of Union's Revised Application for Approval of the Initial Participating Area for the Morrow Formation. By letter dated July 6, 1981, we submitted for your approval our initial application for a 960 acre participating area. On August 26, 1981, you approved said application subject to like approval from the Minerals Management Service.

A year has passed and our application still has not received approval from the Minerals Management Service. Apparently they are not going to approve our application for 960 acres. Thus, we have resubmitted to them and to you an application for a 320 acre participating area. We have revised the Exhibit A and B attached to our application. However, we ask that you refer to the maps that were submitted with our initial application if at all possible.

Should you have any questions regarding the above, please let me know.

Sincerely yours,

UNION OIL COMPANY OF CALIFORNIA

Robert V. Lockhart District Land Manager

RVL:1h

FOR

WEST LYNCH DEEP UNIT AREA

LEA COUNTY, NEW MEXICO

Case No. 6880

To: Oil Conservation Division
Energy & Minerals Department
P.O. Box 2088
Santa Fe, New Mexico 87501

Attn: Mr. Joe Ramey, Director

UNION OIL COMPANY OF CALIFORNIA, as Unit Operator for the West Lynch Deep Unit Area, pursuant to the provisions of Section 10 of the Unit Agreement for Development and Operation of the West Lynch Deep Unit Area, dated May 14, 1980, (No. 14-08-0001-18432), respectfully submits for approval this 1982 Plan of Development and Operation for the West Lynch Deep Unit Area. This plan is for the period ending December 31, 1982.

The total 1981 production for the West Lynch Unit Well #1 located 2,310 FEL and 660' FSL, Section 28, T-20-S, R-34-E, Lea County, New Mexico, was 70,573 MCF and 5,245 barrels of condensate. The well is currently producing approximately 120 MCF per day and 8 barrels condensate per day from the middle Morrow through perforations at 13,335-343' and 13,424-430'. We plan to monitor production from the well in an effort to evaluate the feasibility of drilling a well in the N/2 Section 33, T-20-S, R-34-E.

Union submitted an application for approval of the Initial Participating Area for the Morrow formation on July 6, 1981. Pursuant to the request of the Minerals Management Service, we plan to revise our application, reducing the acreage included therein to 320 acres.

This 1982 Plan of Development and Operation shall constitute the further obligations required under the West Lynch Deep Unit Agreement for the period ending December 31, 1982, and may be modified or supplemented from time to time with the necessary approval, when necessary to meet changed conditions or to protect the interest of all parties to the Unit Agreement.

Submitted this 23 day of August, 1982.

UNION OIL COMPANY OF CALIFORNIA

Robert V. Lockhart
District Land Manager

FOR

WEST LYNCH DEEP UNIT AREA LEA COUNTY, NEW MEXICO



Case No. 6880

To: Oil Conservation Division
Energy & Minerals Department
P.O. Box 2088
Santa Fe, New Mexico 87501

Attn: Mr. Joe Ramey, Director

UNION OIL COMPANY OF CALIFORNIA, as Unit Operator for the West Lynch Deep Unit Area, pursuant to the provisions of Section 10 of the Unit Agreement for Development and Operation of the West Lynch Deep Unit Area, dated May 14, 1980, (No. 14-08-0001-18432), respectfully submits for approval this 1982 Plan of Development and Operation for the West Lynch Deep Unit Area. This plan is for the period ending December 31, 1982.

The total 1981 production for the West Lynch Unit Well #1 located 2,310 FEL and 660' FSL, Section 28, T-20-S, R-34-E, Lea County, New Mexico, was 70,573 MCF and 5,245 barrels of condensate. The well is currently producing approximately 120 MCF per day and 8 barrels condensate per day from the middle Morrow through perforations at 13,335-343' and 13,424-430'. We plan to monitor production from the well in an effort to evaluate the feasibility of drilling a well in the N/2 Section 33, T-20-S, R-34-E.

Union submitted an application for approval of the Initial Participating Area for the Morrow formation on July 6, 1981. Pursuant to the request of the Minerals Management Service, we plan to revise our application, reducing the acreage included therein to 320 acres.

This 1982 Plan of Development and Operation shall constitute the further obligations required under the West Lynch Deep Unit Agreement for the period ending December 31, 1982, and may be modified or supplemented from time to time with the necessary approval, when necessary to meet changed conditions or to protect the interest of all parties to the Unit Agreement.

Submitted this 23 day of August, 1982.

UNION OIL COMPANY OF CALIFORNIA

Robert V. Lockhart

West Lynch Deep Unit Area Lea County, New Mexico

Oil Conservation Division
Energy & Minerals Department
P.O. Box 2088
Santa Fe, New Mexico 87501
Attn: Mr. Joe Ramey, Director

kevised Application for approval of the initial participating area of the Morrow formation.

Case No. 6880

Union Oil Company of California as Unit Operator of the West Lynch Deep Unit Agreement, approved by the Regional Conservation Manager of the U.S. Geological Survey effective June 11, 1980 and by the Oil Conservation Division on May 22, 1980, pursuant to the provisions of section 11 thereof, respectfully submits for your approval the selection of the following described land to constitute the initial participating area for the Morrow formation, to wit:

Township 20 South, Range 34 East, N.M.P.M. Section 28: S/2
Containing 320.00 acres, more or less

In support of this application, the following numbered items are attached hereto and made a part hereof:

- (1) An ownership map marked Exhibit "A" showing the boundary of the unit area, and the boundary of the initial participating area proposed herein.
- (2) A schedule showing the lands entitled to participation in the unitized substances produced from the Morrow formation, with the percentages of participation of each lease or tract indicated thereon.

Applicant has previously submitted in triplicate a geological report with accompanying maps supporting and justifying the proposed selection of the initial participating area.

This proposed application of the initial participating area is predicted upon the knowledge and information first obtained upon completion in paying quantities under the terms of the unit agreement on September 9, 1980, of the West Lynch Deep Unit Well No. 1 located 2310' FEL and 660' FSL, Sec. 28, T-20-S, R-34-E, with a CAOF 3.5 MMCFGPD plus 263 barrels of condensate from the lower Morrow perforated at 13,724-13,740'. The well went on stream December 23, 1980, and produced a total of 88,682 MCFG plus 6,470 barrels of condensate through December, 1981. Due to the lower Morrow watering out, the well was shut in May 1, 1981. On May 20, 1981, the well was plugged back to the middle Morrow and perforated at 13,424-430' and 13,335-13,343'. Current production in 8 barrels of condensate per day plus 120 MCFGPD. The effective date of this initial participating area shall be September 1, 1980, pursuant to Section 11 of the Unit Agreement.

The Oil Conservation Division approved the validation of the West Lynch Deep Unit Area on February 17, 1981, with the United States Geological Survey determining that the West Lynch Deep Unit Well No. 1 qualified as a Unit well on April 10, 1981.

Applicant respectfully requests your approval of the above selected lands to constitute the initial participating area to be effective September 1, 1980.

Dated this ______ day of September , 1982.

UNION OIL COMPANY OF CALIFORNIA

Robert V. Lockhart

District Land Manager

SEP 27 1982

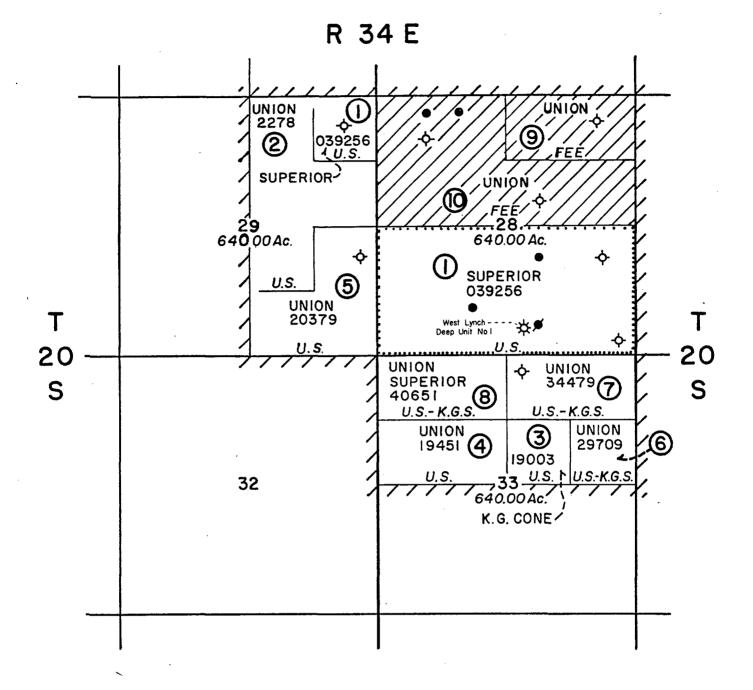


EXHIBIT "A" WEST LYNCH DEEP UNIT

LEA COUNTY, NEW MEXICO



TRACT NUMBER-EXHIBIT "B"

	PROPOSED	PARTICIPATING AF	REA - WEST LYNCH	DEEP UNIT No
	FEDERAL	960.00 Ac.	75.00000%	
	FEE	320.00 Ac.	25.00000%	
L <u>ZZ</u> A		1280.00 Ac.	100.00000%	

Exhibit "B" Initial Morrow Formation Participating Area West Lynch Deep Unit Agreement Lea County, New Mexico

	Federal	TYPE LAND			⊢		Tract No.
TOTAL:					NM-039256		Lease No. or Type of Land
320.00	320.00	COMMITTED ACRES		TOTAL:	Sec. 28: S/2	All lands are in T-20-S, R-34-E, N.M.P.M.	Description
		SUPERAKI	CTIMALATO	320.00	320.00		Participating Acres
100.00000%	100.00000%	PERCENT		100.00000%	100.00000%		Percent of Participation
					*The Superior Oil Company		Working Interest Owner

*Below 3,820 Feet

Lea County, New Mexico

Oil Conservation Division Energy & Minerals Department P.O. Box 2088 Santa Fe, New Mexico 87501 Attn: Mr. Joe Ramey, Director approval of the initial participating area of the Morrow formation.

Case No. 6880

Union Oil Company of California as Unit Operator of the West Lynch Deep Unit Agreement, approved by the Regional Conservation Manager of the U.S. Geological Survey effective June 11, 1980 and by the Oil Conservation Division on May 22, 1980, pursuant to the provisions of section 11 thereof, respectfully submits for your approval the selection of the following described land to constitute the initial participating area for the Morrow formation, to wit:

> Township 20 South, Range 34 East, N.M.P.M. Section 28: S/2 Containing 320.00 acres, more or less

In support of this application, the following numbered items are attached hereto and made a part hereof:

- (1) An ownership map marked Exhibit "A" showing the boundary of the unit area, and the boundary of the initial participating area proposed hereim.
- (2) A schedule showing the lands entitled to participation in the unitized substances produced from the Morrow formation, with the percentages of participation of each lease or tract indicated thereon.

Applicant has previously submitted in triplicate a geological report with accompanying maps supporting and justifying the proposed selection of the initial participating area.

This proposed application of the initial participating area is predicted upon the knowledge and information first obtained upon completion in paying quantities under the terms of the unit agreement on September 9, 1980, of the West Lynch Deep Unit Well No. 1 located 2310' FEL and 660' FSL, Sec. 28, T-20-S, R-34-E, with a CAOF 3.5 MMCFGPD plus 263 barrels of condensate from the lower Morrow perforated at 13,724-13,740'. The well went on stream December 23, 1980, and produced a total of 88,682 MCFG plus 6,470 barrels of condensate through December, 1981. Due to the lower Morrow watering out, the well was shut in May 1, 1981. On May 20, 1981, the well was plugged back to the middle Morrow and perforated at 13,424-430' and 13,335-13,343'. Current production in 8 barrels of condensate per day plus 120 MCFGPD. The effective date of this initial participating area shall be September 1, 1980, pursuant to Section 11 of the Unit Agreement.

The Oil Conservation Division approved the validation of the West Lynch Deep Unit Area on February 17, 1981, with the United States Geological Survey determining that the West Lynch Deep Unit Well No. 1 qualified as a Unit well on April 10, 1981.

Applicant respectfully requests your approval of the above selected lands to constitute the initial participating area to be effective September 1, 1980.

Dated this 23 day of September, 1982.

UNION OIL COMPANY OF CALIFORNIA

Robert V. Lockhart

District Land Manager

SEP 27 1982

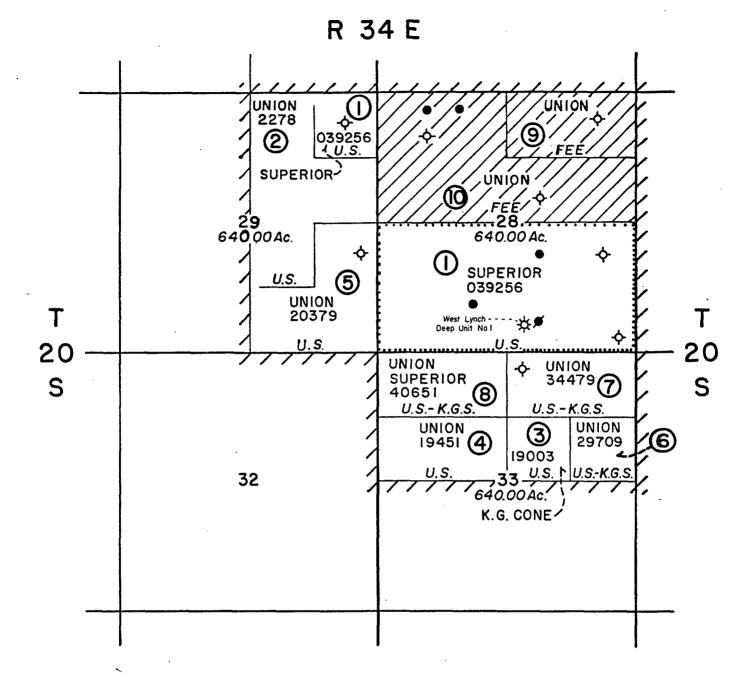


EXHIBIT "A" WEST LYNCH DEEP UNIT

LEA COUNTY, NEW MEXICO



TRACT NUMBER - EXHIBIT "B"

PROPOSED	PARTICIPATING AF	REA - WEST LYNCH	DEEP UNIT No I
FEDERAL	960.00 Ac.	75.00000%	
FEE	320.00 Ac.	25.00000%	
	1280.00 Ac.	100.00000%	

Exhibit "B" Initial Morrow Formation Participating Area West Lynch Deep Unit Agreement Lea County, New Mexico

Federal	TYPE LAND		۳		Tract No.
			NM-039256		Lease No. or Type of Land
320.00	COMMITTED ACRES	TOTAL:	Sec. 28: S/2	All lands are in T-20-S, R-34-E, N.M.P.M.	Description
	SUMMARY	320.00	320.00		Participating Acres
100.00000%	PERCENT	100.00000%	100.00000%		Percent of Participation
			*The Superior Oil Company		Working Interest Owner

*Below 3,820 Feet

TOTAL:

320.00

100.00000%

Union Oil and Gas Division: Central Region

Union Oil Company of California 500 North Marienfeld, Midland, Texas 79701 P.O. Box 671, Midland, Texas 79702 Telephone (915) 682-9731



Robert V. Lockhart

District Land Manager Midland District

September 18, 1980

Oil Conservation Division Energy and Minerals Division P. O. Box 2088 Santa Fe, New Mexico 87501

Attn: Mr. Joe Ramey, Director

Gentlemen:

Case No. <u>6880</u> Order No. R-6349 West Lynch Deep Unit Lea County, New Mexico

In connection with the captioned unit, we are enclosing for your approval and file an original and three (3) copies of the following "Royalty and Overriding Royalty Interest Owner" Ratification and Joinder:

> Margaret H. Nohl, individually and as sole survivor of the Estate of F. L. Nohl, deceased - Tract No. 1

A copy of Mr. F. L. Nohl's death certificate and an original plus three (3) copies of Superior Oil Company's consent to joinder is also enclosed.

Should you need further information, please advise. According to our records, this completes the ratifications of overriding royalty owners not otherwise committed by virtue of their lease terms.

Sincerely yours,

UNION OIL COMPANY OF CALIFORNIA Zinda H. Hickor

Linda H. Hicks

Landman

LHH:cs Encl. 8

Certif./Return Receipt

OIL CONSERVATION DIVISION

SANTA FE

WEST LYNCH DEEP UNIT AGREEMENT LEA COUNTY, NEW MEXICO

(Royalty and Overriding Royalty Interest Owner)

KNOW ALL MEN BY THESE PRESENTS, THAT:

WHEREAS, a certain instrument entitled UNIT AGREEMENT FOR THE DEVELOPMENT AND OPERATION OF THE WEST LYNCH DEEP UNIT AREA, LEA COUNTY, NEW MEXICO, has been executed as of the 21st day of April, 1980, by various persons conducting operations with respect to the WEST LYNCH DEEP UNIT AREA, located in Lea County, New Mexico, as more particularly described in said Agreement; and

WHEREAS, the Unit Agreement, by Exhibit "A", shows on a map the boundary lines of the Unit Area and the Tracts therein and, by Exhibit "B", describes each Tract within the Unit Area; and

WHEREAS, the Unit Agreement provides that a person may become a party thereto by signing an instrument agreeing to be bound by the provisions thereof; and

WHEREAS, the undersigned (whether one or more) is, or claims to be, the owner of a royalty and/or overriding royalty interest in one or more of the Tracts described in Exhibit "B" of the Unit Agreement.

NOW, THEREFORE, the undersigned (whether one or more), for and in consideration of the premises and the benefits anticipated to accrue under said Agreement, does hereby agree to become a party to and to be bound by the provisions of the said Unit Agreement, and the undersigned does hereby agree that the parties to said Agreement are those persons signing the originals of said instruments, counterparts thereof, or other instruments agreeing to be bound by the provisions thereof. The undersigned does also hereby acknowledge receipt of a true copy of the said Unit Agreement.

IN WITNESS WHEREOF, the undersigned has executed this instrument on the date set forth opposite the undersigned's signature.

Date: July 28, 1980		margaret H. mohl
Address: 8911 Northeastern Blvd	., N.E.	MARGARET (M. NOHL, Individually and as sole survivor of the Estate of F. L. Nohl, Deceased
#H105, Albuquerque, NM 87112		(Royalty or Overriding Royalty OWNER)
STATE OF NEW MEXICO . COUNTY OF BERNALILLO .	X	(Individual)
		ged before me this 28th day of
July , 1	9 <u>80</u> , by 1	Margaret H. Nohl, Individually and as
sole survivor of the Estate of	F. L. Nohl,	Deceased .
My Commission Expires: July 19, 1983		Notary (Public
STATE OF,	ĭ	SEP 2 3 1980
COUNTY OF	ĭ	(Corporate) OIL CONSTRVATION DIVISION SANTA FE
	19, by	ged before me this day of
	f	
a c	orporation,	on behalf of said corporation.
My Commission Expires:		Notary Public
		noull imple

CONSENT TO RATIFICATION AND JOINDER TO THE WEST LYNCH DEEP UNIT AGREEMENT DATED APRIL 21, 1980 DESIGNATED NO. 14-08-0001-18432 LEA COUNTY, NEW MEXICO

THE UNDERSIGNED WORKING INTEREST OWNER IN THE WEST LYNCH DEEP UNIT AGREEMENT
AND THE UNIT OPERATING AGREEMENT, HEREBY CONSENTS TO THE JOINDER OF THE OVERRIDING ROYALTY INTEREST OF MARGARET H. NOHL, INDIVIDUALLY AND AS SOLE SURVIVOR
OF THE ESTATE OF F. H. NOHL, DECEASED in Tract No. 1 described as follows:

THE SUPERIOR OIL COMPANY

Township 20 South, Range 34 East Section 28: S/2 Section 29: NE/4 NE/4

to said UNIT AGREEMENT.

JUDY HARSH
Notary Public for the State of Texas
My Commission Expires

My Commission Expires:

Assistant Secretary	Address: P. O. Box 1521 Houston, Texas 77001
	WORKING INTEREST OWNER
STATE OF TEXAS,	
COUNTY OF LANCES. I ss. The foregoing instrument was ack	mowledged before me this $\mathcal{J}^{\mathcal{H}\mathcal{J}}$
of September, 1980, by Mr.	,
Vice President of THE SUPERIOR OIL COMP	ANY, a corporation, on behalf of said
corporation.	
IN WITNESS WHEREOF, I have hereu	nto set my hand and affixed my official
seal the day and year above written.	

WEST LYNCH DEEF UNI. AGREEMENT LEA COUNTY, NEW MEXICO

(Royalty and Overriding Royalty Interest Owner)

KNOW ALL MEN BY THESE PRESENTS, THAT:

WHEREAS, a certain instrument entitled UNIT AGREEMENT FOR THE DEVELOPMENT AND OPERATION OF THE WEST LYNCH DEEP UNIT AREA, LEA COUNTY, NEW MEXICO, has been executed as of the 21st day of April, 1980, by various persons conducting operations with respect to the WEST LYNCH DEEP UNIT AREA, located in Lea County, New Mexico, as more particularly described in said Agreement; and

WHEREAS, the Unit Agreement, by Exhibit "A", shows on a map the boundary lines of the Unit Area and the Tracts therein and, by Exhibit "B", describes each Tract within the Unit Area; and

WHEREAS, the Unit Agreement provides that a person may become a party thereto by signing an instrument agreeing to be bound by the provisions thereof; and

WHEREAS, the undersigned (whether one or more) is, or claims to be, the owner of a royalty and/or overriding royalty interest in one or more of the Tracts described in Exhibit "B" of the Unit Agreement.

NOW, THEREFORE, the undersigned (whether one or more), for and in consideration of the premises and the benefits anticipated to accrue under said Agreement, does hereby agree to become a party to and to be bound by the provisions of the said Unit Agreement, and the undersigned does hereby agree that the parties to said Agreement are those persons signing the originals of said instruments, counterparts thereof, or other instruments agreeing to be bound by the provisions thereof. The undersigned does also hereby acknowledge receipt of a true copy of the said Unit Agreement.

IN WITNESS WHEREOF, the undersigned has executed this instrument on the date set forth opposite the undersigned's signature.

Date: July 28, 1980		+ ynargant H. Mahl
Address: 8911 Northeastern Blvc	1., N.E.	MARGARET M. NOHL, Individually and as sole survivor of the Estate of F. L. Nohl, Deceased
#H105, Albuquerque, NM 87112		(Royalty or Overriding Royalty OWNER)
STATE OF NEW MEXICO , COUNTY OF BERNALILLO .	X x	(Individual)
July,	19 <u>80</u> , by _	aged before me this 28th day of Margaret H. Nohl, Individually and as
my Commission Expires: July 19, 1983	f F. L. Nohl,	Notary Public
111 Superior		ECEIVED 1
STATE OF	ĭ	(Corporate) SEP 2 3 1980 OIL CONS RVATION DIVISION SANTA FE
/	was acknowled 19, by of	dged before me this SANTA FE day of
		on behalf of said corporation.
My Commission Expires:		Notary Public

CONSENT TO RATIFICATION AND JOINDER TO THE WEST LYNCH DEEP UNIT AGREEMENT DATED APRIL 21, 1980 DESIGNATED NO. 14-08-0001-18432 LEA COUNTY, NEW MEXICO

THE UNDERSIGNED WORKING INTEREST OWNER IN THE WEST LYNCH DEEP UNIT AGREEMENT AND THE UNIT OPERATING AGREEMENT, HEREBY CONSENTS TO THE JOINDER OF THE OVER-RIDING ROYALTY INTEREST OF MARGARET H. NOHL, INDIVIDUALLY AND AS SOLE SURVIVOR OF THE ESTATE OF F. H. NOHL, DECEASED in Tract No. 1 described as follows:

Township 20 South, Range 34 East Section 28: S/2 Section 29: NE/4 NE/4

to said UNIT AGREEMENT.

E_{ℓ}	378
Date: Sep	tem ker) 9 1980
ATTEST:	Palitie
	sistant Secretary
	My Commence of the Commence of

THE SUPERIOR OIL COMPANY

Vice President

Address: P. O. Box 1521 Houston, Texas 77001

WORKING INTEREST OWNER

COUNTY OF Laries. I
The foregoing instrument was acknowledged before me this day
of September), 1980, by M. Duggan,
Vice President of THE SUPERIOR OIL COMPANY, a corporation, on behalf of said
corporation.

IN WITNESS WHEREOF, I have hereunto set my hand and affixed my official, seal the day and year above written.

JUDY HARSH
Notary Public for the State of Texas
My Commission Expires 8-12-34

STATE OF TEXAS,

Notary Public

My Commission Expires:

WEST LYNCH DEEP UNIT AGRLEMENT LEA COUNTY, NEW MEXICO

(Royalty and Overriding Royalty Interest Owner)

KNOW ALL MEN BY THESE PRESENTS, THAT:

WHEREAS, a certain instrument entitled UNIT AGREEMENT FOR THE DEVELOPMENT AND OPERATION OF THE WEST LYNCH DEEP UNIT AREA, LEA COUNTY, NEW MEXICO, has been executed as of the 21st day of April, 1980, by various persons conducting operations with respect to the WEST LYNCH DEEP UNIT AREA, located in Lea County, New Mexico, as more particularly described in said Agreement; and

WHEREAS, the Unit Agreement, by Exhibit "A", shows on a map the boundary lines of the Unit Area and the Tracts therein and, by Exhibit "B", describes each Tract within the Unit Area; and

WHEREAS, the Unit Agreement provides that a person may become a party thereto by signing an instrument agreeing to be bound by the provisions thereof; and

WHEREAS, the undersigned (whether one or more) is, or claims to be, the owner of a royalty and/or overriding royalty interest in one or more of the Tracts described in Exhibit "B" of the Unit Agreement.

NOW, THEREFORE, the undersigned (whether one or more), for and in consideration of the premises and the benefits anticipated to accrue under said Agreement, does hereby agree to become a party to and to be bound by the provisions of the said Unit Agreement, and the undersigned does hereby agree that the parties to said Agreement are those persons signing the originals of said instruments, counterparts thereof, or other instruments agreeing to be bound by the provisions thereof. The undersigned does also hereby acknowledge receipt of a true copy of the said Unit Agreement.

IN WITNESS WHEREOF, the undersigned has executed this instrument on the date set forth opposite the undersigned's signature.

Date: July 28, 1980		+ ynargaret H. Mahl
Address: 8911 Northeastern E	Blvd., N.E.	MARGARET #. NOHL, Individually and as sole survivor of the Estate of F. L. Nohl, Decease
#H105, Albuquerque, NM 871	112	(Royalty or Overriding Royalty OWNER)
STATE OF NEW MEXICO COUNTY OF BERNALILLO	X	(Individual)
	^ nt was acknowle	edged before me this 28th day of
July	, 19 <u>80</u> , by	Margaret H. Nohl, Individually and as
sole survivor of the Estat	e of F. L. Noh	1, Deceased /
My Commission Expires: July 19, 1983		Notary Public
. 111 1 1 1 1 1 1 1 1 1		SEP 2 3 1980
STATE OF		(Corporate) OIL CONS PRATION PRAISION
The foregoing instrume	nt was acknowle	edged before me this @ay of,
	of	
	corporation	, on behalf of said corporation.
My Commission Expires:		
		Notary Public

CONSENT TO RATIFICATION AND JOINDER TO THE WEST LYNCH DEEP UNIT AGREEMENT DATED APRIL 21, 1980 DESIGNATED NO. 14-08-0001-18432 LEA COUNTY, NEW MEXICO

THE UNDERSIGNED WORKING INTEREST OWNER IN THE WEST LYNCH DEEP UNIT AGREEMENT AND THE UNIT OPERATING AGREEMENT, HEREBY CONSENTS TO THE JOINDER OF THE OVER-RIDING ROYALTY INTEREST OF MARGARET H. NOHL, INDIVIDUALLY AND AS SOLE SURVIVOR OF THE ESTATE OF F. H. NOHL, DECEASED in Tract No. 1 described as follows:

Township 20 South, Range 34 East Section 28: S/2 Section 29: NE/4 NE/4

to said UNIT AGREEMENT.

117	1378
Date: Sep	tember) 9, 1980
ATTEST:	Ribalis
As	sistant Secretary
	77.19

THE SUPERIOR OIL COMPANY

Vice President

Address: P. O. Box 1521 Houston, Texas 77001

WORKING INTEREST OWNER

STATE OF TEXAS,	Ĭ	
. (Ĭ	ss.
COUNTY OF Larses	. 1	

The foregoing instrument was acknowledged before me this the day of September, 1980, by M. M. Muggan,

Vice President of THE SUPERIOR OIL COMPANY, a corporation, on behalf of said corporation.

IN WITNESS WHEREOF, I have hereunto set my hand and affixed my official, seal the day and year above written.

JUDY HARSH
Notary Public for the State of Texas
My Commission Expires 3-12-84

Notary Public

My Commission Expires:

WEST LYNCH DEEF UNIT AGREEMENT LEA COUNTY, NEW MEXICO

(Royalty and Overriding Royalty Interest Owner)

KNOW ALL MEN BY THESE PRESENTS, THAT:

WHEREAS, a certain instrument entitled UNIT AGREEMENT FOR THE DEVELOPMENT AND OPERATION OF THE WEST LYNCH DEEP UNIT AREA, LEA COUNTY, NEW MEXICO, has been executed as of the 21st day of April, 1980, by various persons conducting operations with respect to the WEST LYNCH DEEP UNIT AREA, located in Lea County, New Mexico, as more particularly described in said Agreement; and

WHEREAS, the Unit Agreement, by Exhibit "A", shows on a map the boundary lines of the Unit Area and the Tracts therein and, by Exhibit "B", describes each Tract within the Unit Area; and

WHEREAS, the Unit Agreement provides that a person may become a party thereto by signing an instrument agreeing to be bound by the provisions thereof; and

WHEREAS, the undersigned (whether one or more) is, or claims to be, the owner of a royalty and/or overriding royalty interest in one or more of the Tracts described in Exhibit "B" of the Unit Agreement.

NOW, THEREFORE, the undersigned (whether one or more), for and in consideration of the premises and the benefits anticipated to accrue under said Agreement, does hereby agree to become a party to and to be bound by the provisions of the said Unit Agreement, and the undersigned does hereby agree that the parties to said Agreement are those persons signing the originals of said instruments, counterparts thereof, or other instruments agreeing to be bound by the provisions thereof. The undersigned does also hereby acknowledge receipt of a true copy of the said Unit Agreement.

IN WITNESS WHEREOF, the undersigned has executed this instrument on the date set forth opposite the undersigned's signature.

Date: July 28, 1980		+ margaret Jt. Mahl
Address: 8911 Northeastern Blvd		MARGARET M. NOHL, Individually and as sole survivor of the Estate of F. L. Nohl, Deceased
#H105, Albuquerque, NM 87112		(Royalty or Overriding Royalty OWNER)
STATE OF NEW MEXICO COUNTY OF BERNALILLO	X X	(Individual)
		ged before me this 28th day of
July , : sole survivor of the Estate o		Margaret H. Nohl, Individually and as
My Commission Expires: July 19, 1983		Notary Public Town DIVISION (Corporate)OIL Gged before me this day of
COUNTY OF	î	(Corporate)Oll
	of	on behalf of said corporation.
My Commission Expires:	- ,	Notary Public

CONSENT TO RATIFICATION AND JOINDER TO THE WEST LYNCH DEEP UNIT AGREEMENT DATED APRIL 21, 1980 DESIGNATED NO. 14-08-0001-18432 LEA COUNTY, NEW MEXICO

THE UNDERSIGNED WORKING INTEREST OWNER IN THE WEST LYNCH DEEP UNIT AGREEMENT AND THE UNIT OPERATING AGREEMENT, HEREBY CONSENTS TO THE JOINDER OF THE OVER-RIDING ROYALTY INTEREST OF MARGARET H. NOHL, INDIVIDUALLY AND AS SOLE SURVIVOR OF THE ESTATE OF F. H. NOHL, DECEASED in Tract No. 1 described as follows:

Township 20 South, Range 34 East Section 28: S/2 Section 29: NE/4 NE/4

to said UNIT AGREEMENT.

Date: Sep	tember 9, 1980
ATTEST:	Krah &
As	sistant Secretary
1. 41	1119

THE SUPERIOR OIL COMPANY

Vice President

Address: P. O. Box 1521 Houston, Texas 77001

WORKING INTEREST OWNER

	of texas	•	Ĭ	ss.					
COUNTY	OF ZJA	rres	_· I						
	The for	egoing	inst	rument	was	acknowledged	before	me	this

of September, 1980, by M. Muggan,

Vice President of THE SUPERIOR OIL COMPANY, a corporation, on behalf of said corporation.

IN WITNESS WHEREOF, I have hereunto set my hand and affixed my official seal the day and year above written.

JUDY HARSH
Notary Public for the State of Texas
My Commission Expires 3-12-84

Notary Public

My Commission Expires:

		indea 5 SERTIF					Certified by		n other	than Med	ıçal investi	ualui			
	•		acar i	ter to accept			efection of a							1buquerg	jue_
••	Ī	SESET	PENT - NA		First		Morrie	-	Lasi		5	X DA	TE OF DEATH	(mp, øay, yr)	•
		DATE	ÖF AÜRTÄ	(mo, day, yr)	Frede:		Ludy			RACE - Specify V	Vivile, Black Nation			MERICAN, Specil	
		400	t 3	1,1908	5a 7	l yrs	Mos Day	s Hours	Mins	American, etc. 6a. Calic	asian		Affiliation (e.g	j. Zia, Jicarilla, Na	vajo, etc
	1	⁄		ANIC. Specify [HOSPITAL OR O	THERINSTITU	ION-Nam	e (If neither, give s	frent and number)	Ϋ́,	Ġ.	IF HOSP OR INST DOA OP/Emer, Am	. Specify
		Ø 6c	D Cuban		Other	.;	7. Prest	yteri	an H	Ospital	wife nive muiden	namel		Emer.	
		[]	. ^्ः	, `	COUNTRY	是校选	WIDOWED DIVO	RCED - Specify	'	PARTY.	k _{na}			U.S ARMED FOR	RCES?
				Mexico	18 () S				ork done d	rgaret	ing life, even if re	(ped)	KIND OF BUS	12. X Yes (TRY
			25	34 9	345	11-4-		orney	, S	WILLIAM .		- <u> </u>	140	Law	
1	.	1	ENCE-S	* * !	County		CITY, TOWN OR			STREET AND NU	graft, Y	; 	الرائز العلم NTC - المحادث	INSIDE C	
$= f^{\gamma}$	+		W MO		1 (a) FR	Middle	l ¹⁵ Albuqı	ierque		150.8911	NOT LITE	aste	TN NE	15e DV	'es 🗆 N
	A	2 16		Fred	erick	A1t	ert 🗥	Noh1		ா ்பes		_ `(N	MN)	Keeton	
<u>F</u>	_	1.	á .	AME (Type or pr			MAILING ADDRE		محمد المام من	A State of the sta) year	State	Zip	•
	Ser Service	BURIA	LECHEM	TION REMOVA	LUODERAS	predy 2	CEMETERY/CRE	MATORY-Nem	ية والمصدرة	LOCATION C	Albuq	Jerq	ue / NM	1, 8711 State	2
		N 19m	£	Cremat	* 6.7 E. 5 F.	11:50	Suns	الراسان المجارة المهافران	- 5 5 A	452 E & BEE & V W	- 49 V 83 8	uaue	roue	New M	exi
		FUNER	AL SERV	ICE LICENSEE			FACILITY-NAME			FACILITY-ADDF	LESS V. V.	itti. Na	i ira		
		Ō 20a →	- 114	u forso		424	200 Frer death occurred at	ich	1, 2, 17	20c P . O .	Box 2		, Albu		871
		Z CERIII	į V	time,	date and place	and due	to cause(s) stated.	D		6	9/80)		9:20	0
		CERTIF		E AND ADDRE	SS-Type or r	M IL!	FURTH	(S. 552)		NAME OF ATTEN	NDING PHYSICIA	N IF OTH	ER THAN CER		<u>r m</u>
	*-{	<u> </u>	- ₹		~ * f :	_	NM	17/0		21e	Marie Loberton	F f		j.	
			13.0	bugu	راه وي	1.				REGISTRAR SIG	NATURE	1	1-2-	DATE REC	CEIVED 1/_S7
Conditions, if any, which	- 1	21b)	RT I-IMI	できる MEDIATE CAUS	E (Enter only	one cause	per line for a, b, a	nd c)	200	223.	reen	<u>i</u>		220. Interval between	onset ar
gave rise to immediate; Cause, static	100	1	À	Card	io- re	s pe	atans	an	est			/ /	1	.40 m	
underlying Cause last		1 1	1	DUE TO, OR	S A CONSEC	DUENCE OF		6 -		* 7	- /	1		Interval between death	
L	-	=	<u>b</u>	QUE TO. OR	SA CONSEC		Cu dia	7 20	$\frac{\sim /a}{\sim}$	icho		(Interval between	
		돌 (Nation	redi-	262	Effen	1-19	lë sice	خُدُنُ	garagar garaga	<u> </u>		Many	year
		ا ان ان	PARTA	-OTHER SIGN	FICANT CON	DITIONS-	Contributing so de to cause given in	ath but not reli	ated	and the second	15	AUTOPS	SY S	Il yes, were tyndings in determining cause	consider of death
		V) WAS F	RECENT S	SURGICAL	TIF YES, SI	PECIFY TY	PE OF PROCEDUR	IE		DATE OF PROC	EDURE CALL	WAS DE	CEDENT PREC	24b. Yes	
		WAS F PROCE	EDURE P	ERFORMED?	250		and Microsoft		~	25c	Ţ,	WITHIN 26a	LAST 6 WEEK! ☐ Yes ☐ N		pregnan
		ACCID			E DESCRIBE	HOW INJ	URY OCCURAED	-16			45	HOUR		DATE OF INJUR (mo. day, yr)	ΙΥ
	{	27a INJUR	☐ Yes		27b.	INJURY-	Specify home, tarm	street, etc.		LOCATION	Street/RFD 1	27c.	M City/Town	27d. State	
VSB 904 Issued 1/79		27e	[] Yes	□√ eo	271					270			·		
ſ				HOUSE TRANSPORT		S. A. S.									
1	. •	O, FI	;			1	CERTIFI	ED COP	Y OF	VITAL	RECORD)		ي .	
1	ະ ທ	五 64 6		STATE	OF NE	W ME	XICO		•		COUNT	O Y	F BERN	ALILLO	7
ļ	ES	K J	4				Michael	J. Bu	ırkha	rt, Di	rector				•
		E A								s Divi					
	ם		Σ			H	ealth a	nd Env	riron	ment D	epartme	nt			1
1	ΩI,	> E >	8 (8				and exa	_					-		
	/AI	FET AIS	; [_	_	stered New Mex	-							
1	ر 1	K K A	2-4 2-4				new mex exico,						_		1
i	NO	F1 E					tal Sta) i.				I
1	, ,	OH	o u	D. m	001122						See S		18m		
1	OP	田为日	7 T	DATE I	SSUED	: J1	me 11, 1	780		M	ichael				
1	_		e E								tate Re			, 1]
1	HIS	田区	TAT t S							V.	ital St	ati	stics	1	
1	7.		a s												•]
t	-				-			200.00	747	-	STATE OF THE PERSON.	9 7 Kin 18			



STATE OF NEW MEXICO

ENERGY AND MINERALS DEPARTMENT

OIL CONSERVATION DIVISION

August 26, 1981

POST OFFICE BOX 2088 STATE LAND OFFICE BLIILDING SANTA FE, NEW MEXICO B7501 (505) 827-2434

Union Oil Company of California P. O. Box 671 Midland, Texas 79702

Attention: Robert V. Lockhart

Re: Case No. 6880

West Lynch Deep Unit

Initial Plan of Development

and Operation

Gentlemen:

We hereby approve the Initial Plan of Development and Operation for the West Lynch Deep Unit, Lea County, New Mexico, subject to like approval by the United States Geological Survey and the Commissioner of Public Lands.

One approved copy of the Initial Plan of Development is returned herewith.

Yours very truly,

JOE D. RAMEY Director

JDR/EP/fd enc.

cc: U.S.G.S. - Albuquerque

Commissioner of Public Lands

Union Oil and Gas Division: Central Region

Union Oil Company of California 500 North Marien 1475 Midland, Texas 79701 P.O. Box 671, Midland Tlexas 79702 Telephone (915) 682-9731

Robert V. Lockhart

District Land Manager Midland District

July 1, 1981

Oil Conservation Division Energy & Minerals Department P.O. Box 2088 Santa Fe, New Mexico 87501

Attention: Mr. Joe D. Ramey,

Director

West Lynch Deep Unit Case NO. 6880

Lea County, New Mexico

Gentlemen:

Please find enclosed a copy of a letter from the U.S.G.S. in which they agree with our determination that the West Lynch Deep Unit #1 well qualifies as a Unit well, thereby validating the Unit.

Also enclosed please find the Initial Plan of Development and Operation for the West Lynch Deep Unit.

Should you have any questions or require further information, please advise.

Sincerely yours,

Robert V. Lockhart District Land Manager

LHH/dcl

INITIAL PLAN OF DEVELOPMENT AND OPERATION

FOR

WEST LYNCH DEEP UNIT AREA LEA COUNTY, NEW MEXICO

TO: Oil Conservation Division
Energy & Minerals Department
P.O. Box 2088
Santa Fe, New Mexico 87501

UNION OIL COMPANY OF CALIFORNIA, as Unit Operator for the West Lynch

Deep Unit Area, pursuant to the provisions of Section 10 of the Unit Agreement for Development and Operation of the West Lynch Deep Unit Area, dated

May 14, 1980 (No. 14-08-0001-18432), respectfully submits for approval this

Initial Plan of Development and Operation for the West Lynch Deep Unit Area.

This plan is for the period ending December 31, 1981.

The West Lynch Unit Well #1 was spudded on June 16, 1980 at 2,310' FEL and 660' FSL, Section 28, T-20-S, R-34-E, Lea County, New Mexico. The well reached a total depth of 13,876' on August 18, 1980. By respective letters dated September 16, 1980 and September 24, 1980, the Acting Deputy Conservation Manager, Oil & Gas, U.S.G.S. and the Director of the Energy and Minerals Department, Oil Conservation Division, approved our ceasing drilling in the Morrow rather than continue to the Silurian formation. On August 22, 1980, Union decided not to attempt a completion in this well. The Superior Oil Company elected to assume operations on that date pursuant to Designation of Agent by Union. Superior set casing to total depth on August 25, 1980. On September 9, 1980, the lower Morrow as perforated at 13,724-13,740'. On Spetember 12, 1980, a 4-point test was run with CAOF 3.5 MMCFGPD plus 263 barrels of condensate, SITP 4474# and then the well was shut-in until it went on stream December 23, 1980.

By letter dated April 10, 1981, the Deputy Conservation Manager, Oil and Gas, U.S.G.S., determined that the West Lynch Deep Unit Well #1 qualified as a

Unit well. We are now in the process of preparing our application for the initial Morrow participating area.

Due to the lower Morrow watering out, the well was shut-in May 1. On May 20, 1981, the well was plugged back to the middle Morrow and perforated at 13,424-430' and 13,335-13,343'. Current production is 20-30 barrels of condensate per day plus 250 MCFPD.

In accordance with the Unit Agreement, Union plans to assume operations of the West Lynch Deep Unit Well #1 on July 1, 1981 or as soon thereafter as possible.

We plan to monitor the production of the well and the drilling activity in the area outside the Unit, in particular Superior's well currently drilling in the NE/4 Section 32, T-20-S, R-34-E, before we consider proposing any additional wells. This Initial Plan of Development and Operations shall constitute the further obligations required under the West Lynch Deep Unit Agreement for the period ending December 31, 1981, and may be modified or supplemented from time to time with the necessary approval, when necessary to meet changed conditions or to protect the interest of all parties to the Unit Agreement.

Submitted this 30 day of _______, 1981.

UNION OIL COMPANY OF CALIFORNIA

THIS APPROVAL CRANTED CHRUECT TO LIKE APPROVAL BRING GRANCED LY THE ULLIER SYATEL GEOLOGICAL SURVEY AND DITHE COMMISSIONER OF PUBLIC LANDS OF THE STATE OF NEW MEXICO.

Approved

61/

Oil Conservation Division

Energy and Minerals Department

Robert V. Lockhart

District Land Manager

Men Lieuxlepment



United States Department of the Interior

GEOLOGICAL SURVEY

South Central Region
P. O. Box 26124
Albuquerque, New Mexico 87125

RECEIVED

APR 1 3 1981

1 G APR 1981

MELAND DISTRICT LAND

Union Oil Company of California Attention: Robert V. Lockhart P. O. Box 671 Midland, Texas 79702 W/Lynch Pros (1873)

Gentlemen:

Your letter of December 23, 1980, indicates that as unit operator of the West Lynch Deep Unit Agreement, Lea County, New Mexico, you have determined that unit well No. 1 in the SW¹₄ SE¹₄ section 28, T. 20 S., R. 34 E., N.M.P.M., is capable of producing unitized substances in paying quantities.

Unit well No. 1 was tested September 12, 1980 for a calculated absolute open flow of 3,500 MCFGPD from the Morrow interval 13,724 to 13,740 feet.

This office concurs with your determination that such well is capable of producing unitized substances in paying quantities from the Morrow formation pursuant to Section 9 of the unit agreement. You are also requested, pursuant to Section 11 of the unit agreement, to submit an application for the initial Morrow participating area embracing those lands reasonably proven capable of producing from the Morrow in paying quantities at your earliest convenience.

Sincerely yours,

Gene F. Daniel

Deputy Conservation Manager

Oil and Gas

4/13/51 Copy: John Hansen Superior



STATE OF NEW MEXICO

ENERGY AND MINERALS DEPARTMENT

OIL CONSERVATION DIVISION

August 26, 1981

POST OFFICE BOX 2088 STATE LAND OFFICE BUILDING SANTA FE, NEW MEXICO 87501 (505) 827-2434

Union Oil Company of California P. O. Box 671 Midland, Texas 79702

Attention: Robert V. Lockhart

Re: Case No. 6880

West Lynch Deep Unit Initial Participating Area for the Morrow Formation

Gentlemen:

We hereby approve the Initial Participating Area for the Morrow Formation for the West Lynch Deep Unit, Lea County, New Mexico, subject to like approval by the United States Geological Survey and the Commissioner of Public Lands.

One approved copy of the Initial Participating Area is returned herewith.

Yours very truly,

JOE D. RAMEY Director

JDR/EP/fd
enc.

cc: U.S.G.S. - Albuquerque Commissioner of Public Lands Union Oil and Gas Division: Central Region

Union Oil Company of California 500 North Marienfeld, Midland, Texas 79701 P.O. Box 671, Midland, Texas 79702 Telephone (915) 682-9731



Robert V. Lockhart

July 6, 1981

District Land Manager Midland District



Oil Conservation Division Energy & Minerals Department P.O. Box 2088 Santa Fe, New Mexico 87501

Attention: Mr. Joe D. Ramey,

Director

Gentlemen:

West Lynch Deep Unit Case No. 6880 Lea County, New Mexico Re:

Please find enclosed Union Oil Company of California's Application for Approval of the Initial Participating Area for the Morrow Formation, original plus one copy.

An application is also being submitted to the U.S.G.S. for their approval.

Should you have any questions, please advise.

Sincerely yours,

UNION OIL COMPANY OF CALIFORNIA

District Land Manager

RVL/1h

Geological Report

WEST LYNCH UNIT - PARTICIPATING AREA

Lea County, New Mexico June 23, 1981

The Union Oil Company of California #1 West Lynch Deep Unit well was spudded June 14, 1980 as a 14,800-foot Silurian test. When the well was found to be more than 400 feet lower than anticipated, drilling was discontinued at a depth of 13,875 feet in the Chester Mississippian. Union Oil elected to go non-consent on the completion of the well, and The Superior Oil Company took over operations at the casing point. However, Union Oil retained its status as unit operator.

Casing was run and a lower Morrow sand was perforated 13,724-13,740', and the well was completed for a CAOF of 3,500 MCFGPD with 263 BC. This zone produced from December, 1980 to April, 1981, 57,119 MCFG, 3101 BC, and 2965 BW. The well was shut in May 1, 1981, and plugged back to test sands higher in the Morrow. New perforations 13,424-430' and 13,335-343' flowed 400 MCF gas and 40 barrels of condensate per day against 520# line pressure. The well at last report was shut in for a pressure buildup test.

Our structural interpretation at this time shows the well on the south flank of a nose plunging southwestward from the Lea Field anticline. This interpretation is partially supported by the Superior #1 Gulf State well in Section 32, which is reported to be about 75 feet low to the subject well on upper Pennsylvanian strata. We have programmed additional shooting which may modify this interpretation.

The increasing water cut from the lower Morrow sand, perforations 13,724-74', indicates these perforations are very near a gas-water contact. If the sand is continuous across the unit, that portion of the unit which is structurally higher than the Union #1 West Lynch Deep Unit well should be productive from the Morrow. Therefore, the requested participating area includes the E/2 of Section 29 and all of Section 28, T-20-S, R-34-E.

logh E Singletory

Coyle E. Singletary

Geologist

Union Oil Company of California


-West Lynch Deep Unit Area Lea County, New Mexico

Oil Conservation Division Energy & Minerals Department P.O. Box 2088 Santa Fe, New Mexico 87501

Attention: Mr. Joe D. Ramey, Director

Case No. 6880

Application for approval of the initial participating area of the Morrow formation.



Union Oil Company of California as Unit Operator of the West Lynch Deep Unit Agreement, approved by the Regional Conservation Manager of the U.S. Geological Survey effective June 11, 1980 and by the Oil Conservation Division on May 22, 1980, pursuant to the provisions of section 11 thereof, respectfully submits for your approval the selection of the following described land to constitute the initial participating area for the Morrow formation, to wit:

Township 20 South, Range 34 East, N.M.P.M.

Section 28: all Section 29: E/2

Containing 960.00 acres, more or less

In support of this application, the following numbered items are attached hereto and made a part hereof:

- (1) An ownership map marked Exhibit "A" showing the boundary of the unit area, and the boundary of the initial participating area proposed herein.
- (2) A schedule showing the lands entitled to participation in the unitized substances produced from the Morrow formation, with the percentages of participation of each lease or tract indicated thereon.

Applicant is submitting separately in triplicate a geological report with accompanying maps supporting and justifying the proposed selection of the initial participating area.

This proposed application of the initial participating area is predicated upon the knowledge and information first obtained upon completion in paying quantities under the terms of the unit agreement on September 9, 1980, of the West Lynch Deep Unit Well No. 1 located 2310' FEL and 660' FSL, Sec. 28, T-20-S, R-34-E, with a CAOF 3.5 MMCFGPD plus 263 barrels of condensate from the lower Morrow perforated at 13,724-13,740'. The well went on stream December 23, 1980 and produced a total of 57,119 MCFG plus 3,101 barrels of condensate through April, 1981. Due to the lower Morrow watering out, the well was shut in May 1,1981. On May 20, 1981, the well was plugged back to the middle Morrow and perforated at 13,424-430' and 13,335-13,343'. Current production in 20-30 barrels of condensate per day plus 250 MCFGPD. The effective date of this initial participating area shall be September 1, 1980, pursuant to Section 11 of the unit agreement.

The Oil Conservation Division approved the validation of the West Lynch Deep Unit Area on February 17, 1981 with the United States Geological Survey determining that the West Lynch Deep Unit Well No. 1 qualified as a Unit well on April 10, 1981.

Applicant respectfully requests your approval of the above selected lands to constitute the initial participating area to be effective September 1, 1980.

Dated this day of

THIS APPROVAL GRANTED SUBJECT TO LIKE APPROVAL SURVEY AND BY THE UNITED STATES GROLOGICAL SURVEY AND BY THE COMMISSIONER OF PUBLIC LANDS

OF THE STATE OF NEW MEXICO.

Director

Oil Conservation Division

*/*Аўрғочер

Energy and Minerals Department

UNION OIL COMPANY OF CALIFORNIA

Robert V. Lockhart District Land Manager

R 34 E

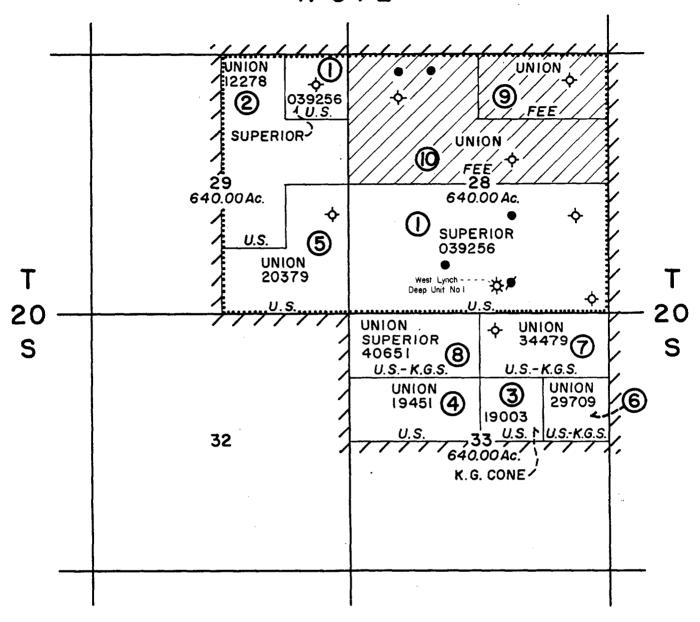


EXHIBIT "A" WEST LYNCH DEEP UNIT

LEA COUNTY, NEW MEXICO



TRACT NUMBER - EXHIBIT "B"

 PROPOSED	PARTICIPATING AF	RÉA - WEST LYNCH	DEEP UNIT No I
FEDERAL	960.00 Ac.	75.00000%	
FEE	320.00 Ac.	25.00000%	
	1280 00 40	100 00000%	

Exhibit "B"
Initial Morrow Formation
Participating Area
West Lynch Deep Unit Agreement
Lea County, New Mexico

Tract No.	Lease No. or type of land	Description	ion	Participating Acres	Percent of Participation	Working Interest Owner
		All lands are in T-20-S, R-34-E, N.M.P.M.	s are in ?-34-E,			
1	NM-039256	Sec. 28; Sec. 29;	S/2 NE/4 NE/4	360.00	37.50000%	*The Superior Oil Company
7	NM-12278	Sec. 29:	NW/4 NE/4, S/2 NE/4, NW/4 SE/4	160.00	16.66667%	Union Oil Compamy of California
Ŋ	NM-20379	Sec. 29:	SW/4 SE/4, E/2 SE/4	120.00	12.5000%	Union Oil Company of California
6	Patented Land	Sec. 28:	N/2 NE/4	80.00	8.33333%	Union Oil Company of California
10	Patented Land	Sec. 28:	NW/4,	240.00	25.00000%	**Union Oil Company of California
		TOTAL:	5/2 NE/4	960.00	100.00000%	
				SUMMARY		
TYPE LAND		COMMITTED ACRES	CRES			PERCENT
Federal Patented		640.00 320.00			3 6	66.66667% 33.33333%
	TOTAL:	960.00			10	100.0000%
*Below 3.820 Feet	Foot					


*Below 3,820 Feet **Below 3,713' in N/2 NW/4 and all depths in S/2 NW/4, and S/2 NE/4 $\rm \star\star$

Union Oil and Gas Division: Central Region

Union Oil Company of California 500 North Marienfeld, Midland, Texas 79701 P.O. Box 671, Midland, Texas 79702 Telephone (915) 682-9731



Robert V. Lockhart
District Land Manager
Midland District



August 4, 1981

Oil Conservation Division Energy & Minerals Department P.O. Box 2088 Santa Fe, New Mexico 87501

Attention: Mr. Joe D. Ramey, Director

Gentlemen:

Re: West Lynch Deep Unit Case No. 6880 Lea County, New Mexico

Please find enclosed a copy of an approved Plan of Development for the above referenced Unit which was approved on July 30, 1981.

A copy of Union's Initial Plan of Development was forwarded to your office for approval on July 1, 1981.

Should you have any questions, please advise.

Sincerely yours,

UNION OIL COMPANY OF CALIFORNIA

Landman

LHH/s Enclosure West Lynch Deep Unit Area Lea County, New Mexico

Oil Conservation Division Energy & Minerals Department P.O. Box 2088 Santa Fe, New Mexico 87501

Attention: Mr. Joe D. Ramey, Director

Case No. 6880

Application for approval of the initial participating area of the Morrow formation.



Union Oil Company of California as Unit Operator of the West Lynch Deep Unit Agreement, approved by the Regional Conservation Manager of the U.S. Geological Survey effective June 11, 1980 and by the Oil Conservation Division on May 22, 1980, pursuant to the provisions of section 11 thereof, respectfully submits for your approval the selection of the following described land to constitute the initial participating area for the Morrow formation, to wit:

Township 20 South, Range 34 East, N.M.P.M.

Section 28: all Section 29: E/2

Containing 960.00 acres, more or less

In support of this application, the following numbered items are attached hereto and made a part hereof:

- (1) An ownership map marked Exhibit "A" showing the boundary of the unit area, and the boundary of the initial participating area proposed herein.
- (2) A schedule showing the lands entitled to participation in the unitized substances produced from the Morrow formation, with the percentages of participation of each lease or tract indicated thereon.

Applicant is submitting separately in triplicate a geological report with accompanying maps supporting and justifying the proposed selection of the initial participating area.

This proposed application of the initial participating area is predicated upon the knowledge and information first obtained upon completion in paying quantities under the terms of the unit agreement on September 9, 1980, of the West Lynch Deep Unit Well No. 1 located 2310' FEL and 660' FSL, Sec. 28, T-20-S, R-34-E, with a CAOF 3.5 MMCFGPD plus 263 barrels of condensate from the lower Morrow perforated at 13,724-13,740'. The well went on stream December 23, 1980 and produced a total of 57,119 MCFG plus 3,101 barrels of condensate through April, 1981. Due to the lower Morrow watering out, the well was shut in May 1,1981. On May 20, 1981, the well was plugged back to the middle Morrow and perforated at 13,424-430' and 13,335-13,343'. Current production in 20-30 barrels of condensate per day plus 250 MCFGPD. The effective date of this initial participating area shall be September 1, 1980, pursuant to Section 11 of the unit agreement.

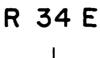
The Oil Conservation Division approved the validation of the West Lynch Deep Unit Area on February 17, 1981 with the United States Geological Survey determining that the West Lynch Deep Unit Well No. 1 qualified as a Unit well on April 10, 1981.

Applicant respectfully requests your approval of the above selected lands to constitute the initial participating area to be effective September 1, 1980.

Dated this 6 day of July, 1981.

UNION OIL COMPANY OF CALIFORNIA

Robert V. Lockhart District Land Manager



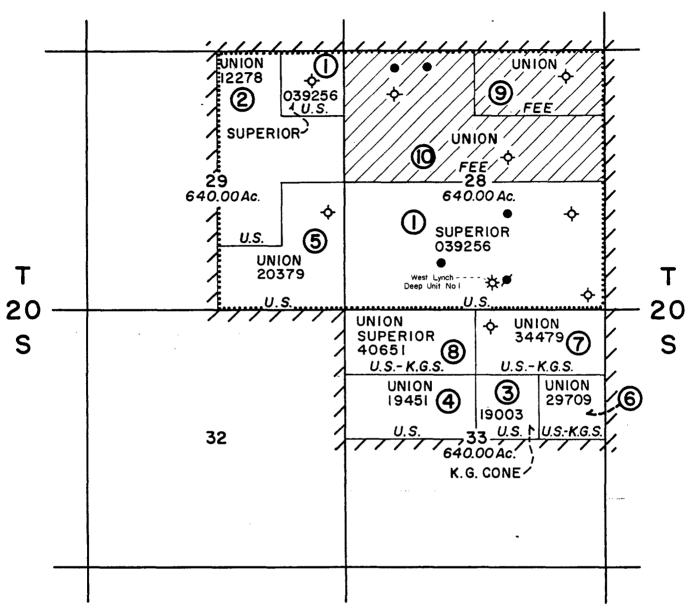


EXHIBIT "A" WEST LYNCH DEEP UNIT

LEA COUNTY, NEW MEXICO



TRACT NUMBER-EXHIBIT "B"

	PROPOSED	PARTICIPATING AF	REA - WEST LYNCH	DEEP UNIT I	No I
	FEDERAL	960.00 Ac.	75.00000%		
	FEE	320.00 Ac.	25.00000%		
<u> </u>		1280.00 Ac.	100.00000%		

Exhibit "B" Initial Morrow Formation Participating Area

West Lynch Deep Unit Agreement Lea County, New Mexico

Federal Patented	TYPE LAND			10	9	Сī	2	ı		Tract No.
TOTAL:				Patented Land	Patented Land	NM-20379	NM-12278	NM-039256		Lease No. or type of land
960.00	COMMITTED ACRES		TOTAL:	Sec. 28: NW/4,	Sec. 28: N/2 NE/4	Sec. 29: SW/4 SE/4, E/2 SE/4	Sec. 29: NW/4 NE/4, S/2 NE/4, NW/4 SE/4	Sec. 28: S/2 Sec. 29: NE/4 NE/4	All lands are in T-20-S, R-34-E, N.M.P.M.	Description
		SUMMARY	960.00	240.00	80.00	120.00	160.00	360.00		Participating Acres
El va			100.00000%	25.00000%	8.33333%	12.50000%	16.66667%	37.50000%		Percent of Participation
33.33333%	PERCENT			**Union Oil Company of California	Union 0il Company of California	Union Oil Company of California	Union Oil Compamy of California	*The Superior Oil Company		Working Interest Owner

^{*}Below 3,820 Feet **Below 3,713' in N/2 NW/4 and all depths in S/2 NW/4, and S/2 NE/4 $\star\star$

Geological Report

WEST LYNCH UNIT - PARTICIPATING AREA

Lea County, New Mexico June 23, 1981

The Union Oil Company of California #1 West Lynch Deep Unit well was spudded June 14, 1980 as a 14,800-foot Silurian test. When the well was found to be more than 400 feet lower than anticipated, drilling was discontinued at a depth of 13,875 feet in the Chester Mississippian. Union Oil elected to go non-consent on the completion of the well, and The Superior Oil Company took over operations at the casing point. However, Union Oil retained its status as unit operator.

Casing was run and a lower Morrow sand was perforated 13,724-13,740', and the well was completed for a CAOF of 3,500 MCFGPD with 263 BC. This zone produced from December, 1980 to April, 1981, 57,119 MCFG, 3101 BC, and 2965 BW. The well was shut in May 1, 1981, and plugged back to test sands higher in the Morrow. New perforations 13,424-430' and 13,335-343' flowed 400 MCF gas and 40 barrels of condensate per day against 520# line pressure. The well at last report was shut in for a pressure buildup test.

Our structural interpretation at this time shows the well on the south flank of a nose plunging southwestward from the Lea Field anticline. This interpretation is partially supported by the Superior #1 Gulf State well in Section 32, which is reported to be about 75 feet low to the subject well on upper Pennsylvanian strata. We have programmed additional shooting which may modify this interpretation.

The increasing water cut from the lower Morrow sand, perforations 13,724-74', indicates these perforations are very near a gas-water contact. If the sand is continuous across the unit, that portion of the unit which is structurally higher than the Union #1 West Lynch Deep Unit well should be productive from the Morrow. Therefore, the requested participating area includes the E/2 of Section 29 and all of Section 28, T-20-S, R-34-E.

Coyle E. Singletary

Geologist

Union Oil Company of California