State of New Mexico





Commissioner of Public Lands

#9518

P.O. BOX 1148 SANTA FE, NEW MEXICO 87504-1148

December 14, 1989

Yates Petroleum Corporation 105 South Fourth Street Artesia, New Mexico 88210

ATTN: Mr. Cy Cowan

RE: Termination of Winter Queen State Unit

Chaves County, New Mexico

Gentlemen:

According to our records, you requested a six month extension within which to commence drilling the second well in the Winter Queen State Unit. The Commissioner of Public Lands granted you the six month extension until November 30, 1989 to commence drilling the second well. We were advised by Mr. Cy Cowan of your office on December 7, 1989 that the second well was not drilled and that Yates Peteoleum Corporation considers the Unit terminated. As such, the Commissioner of Public Lands concurs with Yates Petroleum Corporation and the Winter Queen State Unit is terminated effective November 30, 1989.

Please advise all other interested parties.

If you have any questions, please do not hesitate to call Susan Howarth at (505) 827-5791.

Very truly yours,

W.R. HUMPHRIES COMMISSIONER OF PUBLIC LANDS

7 Coyle Maur

BY:

FLOYD O. PRANDO, Director Oil and Gas Division (505) 827-5749

cc: OCD - Santa Fe, New Mexico
Oil and Gas Accounting Division
Royalty Management

Unit Name WINTER QUEEN STATE UNIT - EXPLORATORY

Operator YATES PETROLEUM CORPORATION

County LEA



APPROVED	DATE
OCC ORDER NO. R-8788	OCC CASE NO. (9518)
DATE	EFFECTIVE
ACREAGE	TOTAL
STATE	
FEDERAL INDIAN-I	
EE	
CLAUSE	<u>0</u>
TERM	

UNIT AREA

TOWNSHIP 12 SOUTH, RANGE 32 EAST

Section 4; Lots 1,2,S\s\E\s\,SE\s\ Section 3; Lots 1,2,3,4,8½N½,8½

Section 9; E½,E½W½

Section 10; All

OCD: 11/22/88 CPL: 11/23/88

11/23/88

2,0855.55

2085.55

-0-

-0-

-0-

STRICT 5 yra & so long

as

(1,845.55 committed)

Unit Name	WINTER OUEEN STATE UNIT - EXPLORATORY
Operator	EUM CO
	LEA

TERMINATED
EFFECTIVE DATE 4/35/89
APPROVAL DATE 12/14/89

LG-6126 C. S. 3 12S 32E Lots LG-6405 C. S. 10 12S 32E N½ LG-6406 C. S. 10 12S 32E S½ V-1086 C. S. 4 12S 32E Lots V-1087 C. S. 9 12S 32E NW½ V-2768 C. S. 9 12S 32E NW½ E-6927-3 C. S. 9 12S 32E NE½	STATE TRACT NO.	LEASE NO.	INSTI-	SEC.	TWP.	RGE.	SUBSECTION	ы	RATIFI DATE	RATIFIED ATE ACRES
C. S. 3 12S 32E Lots C. S. 10 12S 32E N½ C. S. 10 12S 32E S½ C. S. 4 12S 32E Lots C. S. 9 12S 32E NW½ 3 C. S. 9 12S 32E S½ NE½ NE½	IXACI NO.	NO.	TOTION	050.	1	NGE.	SOBSECTION	DELE		ACNEO
C. S. 10 12S 32E N ¹ / ₂ C. S. 10 12S 32E S ¹ / ₂ C. S. 4 12S 32E Lots C. S. 9 12S 32E NW ¹ / ₂ C. S. 9 12S 32E SE ¹ / ₂ S. SE ¹ /	I	LG-6126	C. S.	ω	128	32E		10/31/88		643.72
C. S. 10 12S 32E S½ C. S. 4 12S 32E Lots C. S. 9 12S 32E NW½N C. S. 9 12S 32E SE½S C. S. 9 12S 32E NE½N	2. 1	LG-6405	c.s.	10	12S	32E		11/4/88		
C. S. 4 12S 32E Lots C. S. 9 12S 32E NW\(\frac{1}{2}\)NO SE SE\(\frac{1}{2}\)S. 9 12S 32E NE\(\frac{1}{2}\)NO SE\(\frac{1}{2}\)S. 9 12S 32E NE\(\frac{1}{2}\)NO NE	•	LG-6406		10	12S	32E	%. S-	11/9/88 10/3/88	ο ο ο ο ο ο ο ο ο ο ο ο ο ο ο ο ο ο ο	370 00
C. S. 9 12S 32E NW-2N C. S. 9 12S 32E SE-2S C. S. 9 12S 32E NE-2N	•	V-1086		4	128	32E	Lots 1.2.S%NE%.SE%	11/16/88	ά	×
C. S. 9 12S 32E SE\(\frac{1}{2}\)S. 9 12S 32E NE\(\frac{1}{2}\)S.	٠ •	V-1087		9	12S	32E	NWZNEZ, EZWZ, NWZSEZ	10/31/88))	/88 2/n nn
C. S. 9 12S 32E NEWN		V-2768		9	12S	32E	SEZSEZ	(ION)	(NOT (
		E-6927-3	c. s.	. 9	128	32E	netnet, stnet, netset, swasea		ION)	(NOT COMMITTED)

State of New Mexico





Commissioner of Public Lands

P.O. BOX 1148 SANTA FE, NEW MEXICO 87504-1148

May 22, 1989

Yates Petroleum Corporation 105 South Fourth Street Artesia, New Mexico 88210 #9518

ATTN: Kathy H. Colbert

RE: Request for Six (6) Month Drilling Extension

Winter Queen State Unit Chaves County, New Mexico

Gentlemen:

We received your letter of May 10, 1989 wherein you request a six (6) month extension within which to commence drilling the second well in the Winter Queen State Unit under the Drilling to Discovery section of the Unit Agreement. You are hereby granted a one-time-only six (6) month extension which will expire November 30, 1989. Please be advised that further extensions to the Drilling to Discovery section will not be granted.

If we can be of further help, please do not hesitate to call on us.

Very truly yours,

W.R. HUMPHRIES COMMISSIONER OF PUBLIC LANDS

BY: Coyde Man FLOYD O. PRANDO, Director

Oil and Gas Division (505) 827-5749

(000) 021 0130

cc: Unit file
OCD - Santa Fe, New Mexico

enclosure WHR/FOP/SMH MARTIN YATES, III 1912 - 1985 FRANK W. YATES 1936 - 1986



105 SOUTH FOURTH STREET ARTESIA, NEW MEXICO 88210

TELEPHONE (505) 748-1471

December 16, 1988

New Mexico Oil Conservation Division 310 Old Santa Fe Trail Santa Fe, New Mexico 87503

Attention: Mr. William LeMay

Re: Winter Queen State Unit

Township 12 South, Range 32 East, NMPM

S. P. YATES CHAIRMAN OF THE BOARD

JOHN A. YATES

PRESIDENT

PEYTON YATES

EXECUTIVE VICE PRESIDENT RANDY G. PATTERSON

DENNIS G. KINSEY
TREASURER

Lea County, New Mexico

Gentlemen:

Enclosed for your files is a completely executed copy of the Unit Agreement covering the captioned unit.

Thank you.

Very truly yours,

YATES PETROLEUM CORPORATION

Kathy H. Colbert

Landman

KHC:blf

Enclosures



MISC BOOK 505 PAGE 65



038029 NEW MEXICO STATE LAND OFFICE

CERTIFICATE OF APPROVAL

COMMISSIONER OF PUBLIC LANDS, STATE OF NEW MEXICO WINTER QUEEN STATE UNIT

LEA COUNTY, NEW MEXICO

There having been presented to the undersigned Commissioner of Public Lands of the State of New Mexico for examination, the attached Agreement for the development and operation of acreage which is described within the attached Agreement, dated OCTOBER 17, 1988, which said Agreement has been executed by parties owning and holding oil and gas leases and royalty interests in and under the property described, and upon examination of said Agreement, the Commissioner finds:

- (a) That such agreement will tend to promote the conservation of oil and gas and the better utilization of reservoir energy in said area.
- (b) That under the proposed agreement, the State of New Mexico will receive its fair share of the recoverable oil or gas in place under its lands in the area.
- (c) That each beneficiary Institution of the State of New Mexico will receive its fair and equitable share of the recoverable oil and gas under its lands within the area.
- (d) That such agreement is in other respects for the best interests of the state, with respect to state lands.

NOW, THEREFORE, by virtue of the authority conferred upon me under Sections 19-10-45, 19-10-46, 19-10-47, New Mexico Statutes Annotated, 1978 Compilation, I, the undersigned Commissioner of Public Lands of the State of New Mexico, do hereby consent to and approve the said Agreement, however, such consent and approval being limited and restricted to such lands within the Unit Area, which are effectively committed to the Unit Agreement as of this date, and, further, that leases insofar as the lands covered thereby committed to this Unit Agreement shall be and the same are hereby amended to conform with the terms of such Unit Agreement, and said leases shall remain in full force and effect in accordance with the terms and conditions of said Agreement. This approval is subject to all of the provisions and requirements of the aforesaid statutes.

IN WITNESS WHEREOF, this Certificate of Approval is executed, with seal affixed, this _______ day of _______ NOVEMBER _______, 19_88

COMMISSIONER OF PUBLIC LAND of the State of New Mexico

OG-26

UNIT AGREEMENT

FOR THE DEVELOPMENT AND OPERATION

OF THE

WINTER QUEEN STATE UNIT AREA

LEA COUNTY, NEW MEXICO

NO.	

THIS AGREEMENT, entered into as of the 17th day of October, 1988, by and between the parties subscribing, ratifying or consenting hereto, and herein referred to as the "parties hereto";

WITNESSETH:

WHEREAS, the parties hereto are the owners of working, royalty, or other oil or gas interests in the unit area subject to this agreement; and

WHEREAS, the Commissioner of Public Lands of the State of New Mexico is authorized by an Act of the Legislature (Sec 3, Chap. 88, Laws 1943) as amended by Dec. 1 of Chapter 162, Laws of 1951, (Chap. 19, Art. 10, Sec. 45, N. M. Statutes 1978 Annot.), to consent to and approve the development of operation of State Lands under agreements made by lessees of State Land jointly or severally with other lessees where such agreements provide for the unit operation or development or part of or all of any oil or gas pool, field, or area; and

WHEREAS, the Commissioner of Public Lands of the State of New Mexico is authorized by an Act of the Legislature (Sec. 1, Chap. 162), (Laws of 1951, Chap. 19, Art. 10, Sec. 47, N. M. Statutes 1978 Annotated) to amend with the approval of lessee, evidenced by the lessee's execution of such agreement or otherwise, any oil and gas lease embracing State Lands so that the length of the term of said lease may coincide with the term of such agreements for the unit operation and development of part or all of any oil or gas pool, field, or area; and

WHEREAS, the Oil Conservation Division of the Energy and Minerals Department of the State of New Mexico (hereinafter referred to as the "Division"), is authorized by an Act of the Legislature (Chap. 72, Laws 1935, as amended, being Section 70-2-1 et seq. New Mexico Statutes Annotated, 1978 Compilation) to approve this agreement and the conservation provisions hereof; and

WHEREAS, the parties hereto hold sufficient interests in the Winter Queen Unit Area covering the land hereinafter described to give reasonably effective control of operations therein; and

whereas, it is the purpose of the parties hereto to conserve natural resources, prevent waste and secure other benefits obtainable through development and operation of the area subject to this agreement under the terms, conditions and limitations herein set forth;

NOW, THEREFORE, in consideration of the premises and the promises herein contained, the parties hereto commit to this agreement their respective interests in the below defined unit area, and agree severally among themselves as follows:

1. UNIT AREA: The following described land is hereby designated and recognized as constituting the unit area:

Township 12 South, Range 32 East, N.M.P.M. Sections 3: All 4: $E_2^{\frac{1}{2}}$ 9: $E_2^{\frac{1}{2}}$, $E_2^{\frac{1}{2}}$ W $_2^{\frac{1}{2}}$ 10: All Containing 2085.55 acres, more or less

Lea County, New Mexico

Exhibit "A" attached hereto is a map showing the unit area and the boundaries and indentity of tracts and leases in said area to the extent known to the unit operator. Exhibit "B" attached hereto is a schedule showing to the extent known to the unit operator the acreage, percentage and kind of ownership of oil and gas interests in all lands in the unit area. However, nothing herein or in said schedule or map shall be construed as a representation by any party hereto as to the ownership of any interest other than such interest or interests as are shown on said map or schedule as owned by such party. Exhibits "A" and "B" shall be revised by the unit operator whenever changes in ownership in the unit area render such revisions necessary or when requested by the Commissioner of Public Lands, hereinafter referred to as "Commissioner" or the Oil Conservation Division, hereinafter referred to as the "Division".

All land committed to this agreement shall constitute land referred to herein as "unitized land" or "land subject to this agreement".

- 2. <u>UNITIZED SUBSTANCES:</u> All oil, gas, natural gasoline, and associated fluid hydrocarbons in any and all formations of the unitized land are unitized under the terms of this agreement and herein are called "unitized substances".
- 3. UNIT OPERATOR: Yates Petroleum Corporation, whose address is 105 South Fourth Street, Artesia, New Mexico 88210 is hereby designated as unit operator and by signature hereto commits to this agreement all interest in unitized substances vested in it as set forth in Exhibit "B", and agrees and consents to accept the duties and obligations of unit operator for the discovery, development and production of unitized substances as herein provided. Whenever reference is made herein to the unit operator, such reference means the

BCCK 505 FAGE 68

unit operator acting in that capacity and not as an owner of interests in unitized substances, and the term "working interest owner" when used herein shall include or refer to unit operator as the owner of a working interest when such an interest is owned by it.

4. RESIGNATION OR REMOVAL OF UNIT OPERATOR: Unit operator shall have the right to resign at any time but such resignation shall not become effective until a successor unit operator has been selected and approved in the manner provided for in Section 5 of this agreement. The resignation of the unit operator shall not release the unit operator from any liability or any default by it hereunder occurring prior to the effective date of its resignation.

Unit operator may, upon default or failure in the performance of its duties or obligations hereunder, be subject to removal by the same percentage vote of the owners of working interests determined in like manner as herein provided for the selection of a new unit operator. Such removal shall be effective upon notice thereof to the Commissioner and the Division.

The resignation or removal of the unit operator under this agreement shall not terminate his right, title or interest as the owner of a working interest or other interest in unitized substances, but upon the resignation or removal of unit operator becoming effective, such unit operator shall deliver possession of all equipment, materials, and appurtenances used in conducting the unit operations and owned by the working interest owners to the newly duly qualified successor unit operator, or to the owners thereof if no such new unit operation is elected, to be used for the purpose of conducting unit operations hereunder. Nothing herein shall be construed as authorizing removal of any material, equipment and appurtenances needed for the preservation of wells.

5. SUCCESSOR UNIT OPERATOR: Whenever the unit operator shall resign as unit operator or shall be removed as hereinabove provided, the owners of the working interests according to their respective acreage interests in all unitized land shall by a majority vote select a successor unit operator; provided that, if a majority but less than seventy five percent (75%) of the working interests qualified to vote is owned by one party to this agreement, a concurring vote of sufficient additional parties, so as to constitute in the aggregate not less than seventy-five percent (75%) of the total working interests, shall be required to select a new operator. Such selection shall not become effective until (a) a unit operator so selected shall accept in writing the duties and responsibilities of unit operator, and (b) the selection shall have been approved by the Commissioner. If no successor unit operator is selected and qualified as herein provided, the Commissioner at his election,

with notice to the Division, may declare this unit agreement terminated.

- 6. ACCOUNTING PROVISIONS: The unit operator shall pay in the first instance all costs and expenses incurred in conducting unit operations hereunder, and such costs and expenses and the working interest benefits accruing hereunder shall be apportioned, among the owners of the unitized working interests in accordance with an operating agreement entered into by and between the unit operator and the owners of such interests, whether one or more, separately or collectively. Any agreement or agreements entered into between the working interest owners and the unit operator as provided in this section, whether one or more, are herein referred to as the "Operating Agreement". No such agreement shall be deemed either to modify any of the terms and conditions of this unit agreement or to relieve the unit operator of any right or obligation established under this unit agreement and in case of any inconsistencies or conflict between this unit agreement and the operating agreement, this unit agreement shall prevail.
- 7. RIGHTS AND OBLIGATIONS OF UNIT OPERATOR: Except as otherwise specifically provided herein, the exclusive right, privilege and duty of exercising any and all rights of the parties hereto which are necessary or convenient for prospecting for, producing, storing, allocating and distributing the unitized substances are hereby delegated to and shall be exercised by the unit operator as herein provided. Acceptable evidence of title to said rights shall be deposited with said unit operator and, together with this agreement, shall constitute and define the rights, privileges and obligations of unit operator. Nothing herein, however, shall be construed to transfer title to any land or to any lease or operating agreement, it being understood that under this agreement the unit operator, in its capacity as unit operator, shall exercise the rights of possession and use vested in the parties hereto only for the purposes herein specified.
- 8. DRILLING TO DISCOVERY: The unit operator shall, within sixty (60) days after the effective date of this agreement, commence operations upon an adequate test well for oil and gas upon some part of the lands embraced within the unit area and shall drill said well with due diligence to a depth sufficient to attain the top of the Queen formation or to such a depth as unitized substances shall be discovered in paying quantities at a lesser depth or until it shall, in the opinion of unit operator, be determined that the further drilling of said well shall be unwarranted or impracticable; provided, however, that unit operator shall not, in any event, be required to drill said well to a depth in excess of 3200 feet. Until a discovery of a

BCOK 505 FAGE 70

deposit of unitized substances capable of being produced in paying quantities (to wit: quantities sufficient to repay the cost of drilling and producing operations with a resonable profit) unit operator shall continue drilling diligently, one well at a time, allowing not more than six months between the completion of one well and the beginning of the next well, until a well capable of producing unitized substances in paying quantities is completed to the satisfaction of the Commissioner or until it is reasonably proven to the satisfaction of the unit operator that the unitized land is incapable of producing unitized substances in paying quantities in the formation drilled hereunder.

Any well commenced prior to the effective date of this agreement upon the unit area and drilled to the depth provided herein for the drilling of an initial test well shall be considered as complying with the drilling requirements hereof with respect to the initial well. The Commissioner may modify the drilling requirements of this section by granting reasonable extensions of time when in his opinion such action is warranted. Upon failure to comply with the drilling provisions of this article the Commissioner may, after reasonable notice to the unit operator and each working interest owner, lessee and lessor at their last known addresses, declare this unit agreement terminated, and all rights, privileges and obligations granted and assumed by this unit agreement shall cease and terminate as of such date.

9. OBLIGATIONS OF UNIT OPERATOR AFTER DISCOVERY OF UNITIZED SUBSTANCES:

Should unitized substances in paying quantities be discovered upon the unit area, the unit operator shall on or before six months from the time of the completion of the initial discovery well and within thirty days after the expiration of each twelve months period thereafter, file a report with the Commissioner and Division of the status of the development of the unit area and the development contemplated for the following twelve months period.

It is understood that one of the main considerations for the approval of this agreement by the Commissioner of Public Lands is to secure the orderly development of the unitized lands in accordance with good conservation practices so as to obtain the greatest ultimate recovery of unitized substances.

After discovery of unitized substances in paying quantities, unit operator shall proceed with diligence to reasonably develop the unitized area as a reasonably prudent operator would develop such area under the same or similar circumstances.

If the unit operator should fail to comply with the above covenant for reasonable development this agreement may be terminated by the Commissioner as

to all lands of the State of New Mexico embracing undeveloped regular well spacing or proration units, but in such event, the basis of participation by the working interest owenrs shall remain the same as if this agreement had not been terminated as to such lands; provided however, the Commissioner shall give notice to the unit operator and the lessees of record in the manner prescribed by (Sec. 19-10-20 N.M. Statutes 1978 Annotated,) of intention to cancel on account of any alleged breach of said covenant for reasonable development and decision entered thereunder shall be subject to appeal in the manner prescribed by (Sec. 19-10-23 N.M. Statutes 1978 Annotated), and, provided further, in any event the unit operator shall be given a reasonable opportunity after a final determination within which to remedy any default, failing in which this agreement shall be terminated as to all lands of the State of New Mexico embracing undeveloped regular well spacing or proration units.

Notwithstanding any of the provisions of this Agreement to the contrary, all undeveloped regular well spacing or proration unit tracts within the unit boundaries embracing lands of the State of New Mexico shall be automatically eliminated from this Agreement and shall no longer be a part of the unit or be further subject to the terms of this Agreement unless at the expiration of five years (5) after the first day of the month following the effective date of this Agreement diligent drilling operations are in progress on said tracts.

10. PARTICIPATION AFTER DISCOVERY: Upon completion of a well capable of producing unitized substances in paying quantities, the owners of working interests shall participate in the production therefrom and in all other producing wells which may be drilled pursuant hereto in the proportions that their respective leasehold interests covered hereby on an acreage basis bears to the total number of acres committed to this unit agreement, and such unitized substances shall be deemed to have been produced from the respective leasehold interests participating therein. For the purpose of determining any benefits accuring under this agreement and the distribution of the royalties payable to the State of New Mexico and other lessors, each separate lease shall have allocated to it such percentage of said production as the number of acres in each lease respectively committed to this agreement bears to the total number of acres committed hereto.

Notwithstanding any provisions contained herein to the contrary, each working interest owner shall have the right to take such owner's proportionate share of the unitized substances in kind or to personally sell or dispose of the same, and nothing herein contained shall be construed as giving or granting to the unit operator the right to sell or otherwise dispose of the proportionate

SCCK 505 PAGE 72 share of any working interest owner without specific authorization from time to time so to do.

- 11. ALLOCATION OF PRODUCTION: All unitized substances produced from each tract in the unitized area established under this agreement, except any part thereof used for production or development purposes hereunder, or unavoidably lost, shall be deemed to be produced equally on an acreage basis from the several tracts of the unitized land, and for the purpose of determining any benefits that accrue on an acreage basis, each such tract shall have allocated to it such percentage of said production as its area bears to the entire unitized area. It is hereby agreed that production of unitized substances from the unitized area shall be allocated as provided herein, regardless of whether any wells are drilled on any particular tracts of said unitized area.
- 12. PAYMENT OF RENTALS, ROYALTIES AND OVERRIDING ROYALTIES: All rentals due the State of New Mexico shall be paid by the respective lease owners in accordance with the terms of their leases.

All royalties due to the State of New Mexico under the terms of the leases committed to this agreement shall be computed and paid on the basis of all unitized substances allocated to the respective leases committed hereto; provided, however, the State shall be entitled to take in kind its share of the unitized substances allocated to the respective leases, and in such case the unit operator shall make deliveries of such royalty oil in accordance with the terms of the respective leases.

All rentals, if any, due under any leases embracing lands other than the State of New Mexico, shall be paid by the respective lease owners in accordance with the terms of their leases and all royalties due under the terms of any such leases shall be paid on the basis of all unitized substances allocated to the respective leases committed hereto.

If the unit operator introduces gas obtained from sources other than the unitized substances into any producing formation for the purpose of repressuring, stimulating or increasing the ultimate recovery of unitized substances therefrom, a like amount of gas, if available, with due allowance for loss or depletion from any cause may be withdrawn from the formation into which the gas was introduced royalty free as to dry gas but not as to the products extracted therefrom; provided, that such withdrawal shall be at such time as may be provided in a plan of operation consented to by the Commissioner and approved by the Division as conforming to good petroleum engineering practice; and provided further, that such right of withdrawal shall terminate on the termination of this unit agreement.

If any lease committed hereto is burdened with an overriding royalty, payment out of production or other charge in addition to the usual royalty, the owner of such lease shall bear and assume the same out of the unitized substances allocated to the lands embraced in each such lease as provided herein.

13. LEASES AND CONTRACTS CONFORMED AND EXTENDED INSOFAR AS THEY APPLY TO LANDS WITHIN THE UNITIZED AREA:

The terms, conditions and provisions of all leases, subleases, operating agreements and other contracts relating to the exploration, drilling development or operation for oil or gas of the lands committed to this agreement, shall as of the effective date hereof, be and the same are hereby expressly modified and amended insofar as they apply to lands within the unitized area to the extent necessary to make the same conform to the provisions hereof and so that the respective terms of said leases and agreements will be extended insofar as necessary to coincide with the terms of this agreement and the approval of this agreement by the Commissioner and the respective lessors and lessees shall be effective to confrom the provisions and extend the terms of each such lease as to lands within the unitized area to the provisions and terms of this agreement; but otherwise to remain in full force and effect. Each lease committed to this agreement, insofar as it applies to lands within the unitized area, shall continue in force beyond the term provided therein as long as this agreement remains in effect, provided, drilling operations upon the initial test well provided for herein shall have been commenced or said well is in the process of being drilled by the unit operator prior to the expiration of the shortest term lease committed to this agreement. Termination of this agreement shall not affect any lease which pursuant to the terms thereof or any applicable laws would continue in full force and effect thereafter. The commencement, completion, continued operation or production on each of the leasehold interests committed to this agreement and operations or production pursuant to this agreement shall be deemed to be operations upon and production from each leasehold interest committed hereto and there shall be no obligation on the part of the unit operator or any of the owners of the respective leasehold interests committed hereto to drill offset to wells as between the leasehold interests committed to this agreement, except as provided in Section 9 hereof.

Any lease embracing lands of the State of New Mexico of which only a portion is committed hereto shall be segregated as to the portion committed and as to the portion not committed and the terms of such leases shall apply separately as two separate leases as to such segregated portions, commencing as

of the effective date hereof. Notwithstanding any of the provisions of this agreement to the contrary, any lease embracing lands of the State of New Mexico having only a portion of its lands committed hereto shall continue in full force and effect beyond the term provided therein as to all lands embraced within the unitized area and committed to this agreement, in accordance with the terms of this agreement. If oil and gas, or either of them, are discovered and are being produced in paying quantities from some part of the lands embraced in such lease which part is committed to this agreement at the expiration of the secondary term of such lease, such production shall not be considered as production from lands embraced in such lease which are not within the unitized area, and which are not committed thereto, and drilling or reworking operations upon some part of the lands embraced within the unitized area and committed to this agreement shall be considered as drilling and reworking operations only as to lands embraced within the unit agreement and not as to lands embraced within the lease and not committed to this unit agreement; provided, however, as to any lease embracing lands of the State of New Mexico having only a portion of its lands committed hereto upon which oil and gas, or either of them, has been discovered is discovered upon that portion of such lands not committed to this agreement, and are being produced in paying quantities prior to the expiration of the primary term of such lease, such production in paying quantities shall serve to continue such lease in full force and effect in accordance with its terms as to all of the lands embraced in said lease.

- 14. <u>CONSERVATION:</u> Operations hereunder and production of unitized substances shall be conducted to provide for the most economical and efficient recovery of said substances without waste, as defined by or pursuant to State laws or regulations.
- 15. <u>DRAINAGE</u>: In the event a well or wells producing oil or gas in paying quantities should be brought in on land adjacent to the unit area draining unitized substances from the lands embraced therein, unit operator shall drill such offset well or wells as a reasonably prudent operator would drill under the same or similar circumstances.
- 16. COVENANTS RUN WITH LAND: The covenants herein shall be construed to be convenants running with the land with respect to the interests of the parties hereto and their successors in interest until this agreement terminates, and any grant, transfer or conveyance of interest in land or leases subject hereto shall be and hereby is conditioned upon the assumption of all privileges and obligations hereunder to the grantee, transferee or other successor in interest. No assignment or transfer or any working, royalty, or other interest subject

hereto shall be binding upon unit operator until the first day of the calendar month after the unit operator is furnished with the original, photostatic, or certified copy of the instrument of transfer.

- 18. RATE OF PRODUCTION: All production and the disposal thereof shall be in conformity with allocations, allotments, and quotas made or fixed by the Commission, and in conformity with applicable laws and lawful regulations.
- 19. APPEARANCES: Unit operator shall, after notice to other parties affected, have the right to appear for and on behalf of any and all interest affected hereby, before the Commissioner of Public Lands and the Division, and to appeal from orders issued under the regulations of the Commissioner or Division, or to apply for relief from any of said regulations or in any proceedings on its own behalf relative to operations pending before the Commissioner or Division; provided, however, that any other interest party shall also have the rights at his own expense to appear and to participate in any such proceeding.
- 20. NOTICES: All notices, demands or statements required hereunder to be given or rendered to the parties hereto, shall be deemed fully given, if given in writing and sent by postpaid registered mail, addressed to such party or parties at their respective addresses, set forth in connection with the signatures hereto or to the ratification or consent hereof, or to such other address as any such party may have furnished in writing to party sending the notice, demand, or statement.

BCCK 505 PAGE 76

- 21. UNAVOIDABLE DELAY: All obligations under this agreement requiring the unit operator to commence or continue drilling or to operate on or produce unitized substances from any of the lands covered by this agreement, shall be suspended while, but only so long as, the unit operator, despite the exercise of due care and diligence, is prevented from complying with such obligations, in whole or part, by strikes, war, act of God, Federal, State, or municipal law or agencies, unavoidable accidents, uncontrollable delays in transportation, inability to obtain necessary material in open market, or other matters beyond the reasonable control of the unit operator, whether similar to matters herein enumerated or not.
- 22. LOSS OF TITLE: In the event title to any tract of unitized land or substantial interest therein shall fail, and the true owner cannot be induced to join the unit agreement so that such tract is not committed to this agreement, or the operation thereof hereunder becomes impracticable as a result thereof, such tract may be eliminated from the unitized area, and the interest of the parties readjusted as a result of such tract being eliminated from the unitized area. In the event of a dispute as to the title to any royalty, working, or other interest subject hereto, the unit operator may withhold payment or delivery of the allocated portion of the unitized substances involved on account thereof, without liability for interest until the dispute in finally settled, provided that no payments of funds due the State of New Mexico shall be withheld. Unit operator, as such, is relieved from any responsibility for any defect or failure of any title hereunder.
- 23. SUBSEQUENT JOINDER: Any oil or gas interest in lands within the unit area not committed hereto, prior to the submission of the agreement for final approval by the Commissioner and the Division, may be committed hereto by the owner or owners of such rights, subscribing or consenting to this agreement, or executing a ratification thereof, and if such owner is also a working interest owner, by subscribing to the operating agreement providing for the allocation of costs of exploration, development and operation. A subsequent joinder shall be effective as of the first day of the month following the approval by the Commissioner and the filing with the Division of duly executed counterparts of the instrument or instruments committing the interest of such owner to this agreement, but such joining party or parties, before participating in any benefits hereunder, shall be required to assume and pay to unit operator, their proportionate share of the unit expenses incurred prior to such party's or parties joinder in the unit agreement, and the unit operator shall make appropriate adjustments caused by such joinder, without any retroactive

24. COUNTERPARTS: This agreement may be executed in any number of counterparts, no one of which needs to be executed by all parties, or may be ratified or consented to by separate instrument in writing specifically referring hereto, and shall be binding upon all those parties who have executed such a counterpart, ratification, or consent hereto with the same force and effect as if all such parties had signed the same document, and regardless of whether or not it is executed by all other parties owning or claiming an interest in the lands within the above described unit area.

IN WITNESS WHEREOF, the undersigned parties hereto have caused this agreement to be executed as of the respective dates set forth opposite their signatures.

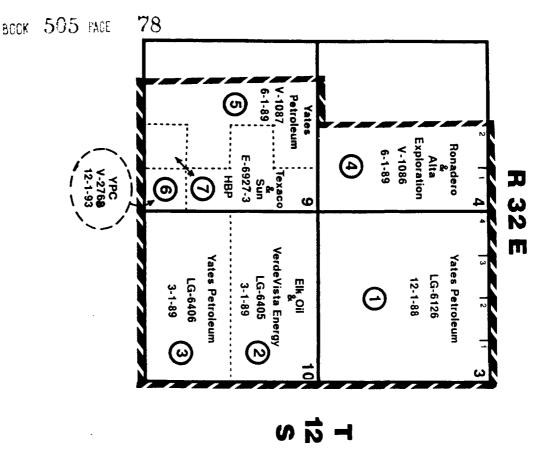
UNIT OPERATOR AND WORKING INTEREST OWNER

Date October 31, 1988

ATTEST:

Assistant Secretary

OTHER WORKING INTEREST OWNERS



WINTER QUEEN STATE UNIT

LEA COUNTY, NEW MEXICO

EXHIBIT A

TRACT NUMBER

UNIT OUTLINE

STATE LANDS = 2085.55 AC

100% OF UNIT

YATES PETROLEUM CORPORATION

105 S. 4TH

ARTESIA, NEW MEXICO

EXHIBIT B
TO Unit Agreement
WINTER QUEEN STATE UNIT
Lea County, New Mexico

Tract # Land Description	No of Acres	Serial No. & Exp. Date	Basic Royalty Ownership %	Lessee of Record	Overriding Royalty	Working Interest Owner
12s-R32E	643.72	LG-6126	State of NM	Yates Petroleum	None	Yates Petroleum
c . 3:		12-1-88	12.5%	Corporation		Corporation - 25% Yates Drilling Company - 25% Abo Petroleum Corporation - 25% Myco Industries, Inc 25%
2. <u>T12S-R32E</u> <u>Sec. 10:</u> N}	320	LG-6405 3-1-89	State of NM 12.5%	Elk Oil Company Verde Vista Energy Company	None	Elk Oil Company - 50% Verde Vista Energy Company - 50%
3. <u>T12S-R32E</u> Sec. 10: S}	320	LG-6406 3-1-89	State of NM 12.5%	Yates Petroleum Corporation	None	Yates Petroleum Corporation - 25% Yates Drilling Company - 25% Abo Petroleum Corporation - 25% Myco Industries,

...

2085.55 acres = 100% of Unit

Lea County, New Mexico	WINTER QUEEN STATE UNIT	To Unit Agreement	

240 V-1087 State of NM Yates Petroleum None Yates 6-1-89 16.67% Corporation Yates Corp Yates Corp Abo p Yates Corp Nyco Inc. 12-1-93 16.67% Corporation Yates Corp Yates Corp Yates Corp Inc. Inc. Inc. Inc. Inc. Inc. Inc. Inc.	Tract # Land Description 4. T12S-R32E Sec. 4: Lots 162,	No of Acres 321.83	Serial No. & Exp. Date V-1086 6-1-89	Basic Royalty Ownership & State of NM 16.67%	Lessee of Record Ronadero Company	Overriding Royalty Inc. None	Working Interest Owner Ronadero Company, I Tierra Oil Company
Name	T125-	240	V-1087	tate of	ates Petrole	None	rt D S
NWSE NWSE A0 V-2768 Sec. 9: SESE 40 V-2768 State of NM Vates Petroleum None Vates Sec. 9: SESE 7. T12S-R32E NENE, Shue, NESE, NESE Shue, NESE, NESE, Nese Nest Shue, Nese Nest Sec. 9: Nest Sec.	9:		6-1-89	6.67	Corporation		٥đ
Abo p Corp Sec. 9: SESE 40 V-2768 State of NM Yates Petroleum None Yates Corp Nyco Inc. Fig. 9: NENE, NESE, A0 V-2768 State of NM Yates Petroleum None Yates Corp Nyco Inc. State of NM Texaco, Inc. Sun Exploration	E½W½, NWSE						Yates Dri Company
6. T12S-R32E SESE 40 V-2768 State of NM Yates Petroleum None Yates Sec. 9: SESE 12-1-93 16.67% Corporation Yates Corporation Yates Sec. 9: NENE, NESE,							Abo Petroleum
6. T12S-R32E SESE 40 V-2768 State of NM Yates Petroleum None Vates Sec. 9: SESE 12-1-93 16.67% Corporation Vates Corporation 7. T12S-R32E NENE, SiNE, SiNE, NESE, NESE, NESE, NESE, NESE, NESE, NESE Sin Exploration Company and Production Company and Paragraphic State of NM Texaco, Inc. None Texaco and Production Company and Paragraphic Sun Exploration Sun Exploration Company and Paragraphic Sun Explorati							orporat
6. TllS-R32E SESE 40 V-2768 State of NM Yates Petroleum None Yates Sec. 9: SESE 12-1-93 16.67% Corporation Yates Corporation 7. TllS-R32E Sec. 9: NENE, SiNE, NESE, NESE, Sine Exploration Company and Production Company and P							Myco Indust
6. T12S-R32E SEC. 9: SESE 40 V-2768 12-1-93 16.67% Corporation Vates Petroleum None Corp Yates Corp Yates Corporation Yates Corp Yates Corp None Corp None Corp None None None Sine Sine Sun Exploration Sun E Sun Exploration Sun Exploratio							•
Sec. 9: SESE 12-1-93 16.67% Corporation Yates Comp Abo P Corp Abo P Corp Sec. 9: NENE, SINE, NESE, 12-1-93 16.67% Corporation Yates Corp Yates Corp Abo P Corp Myco Inc. State of NM Texaco, Inc. Sun Exploration Sun Exploration Sun Exploration Company and Production Company And Page Sun Exploration	T125-R3	40	V-2768	tate of	ates P	None	tes
7. T12S-R32E 200 E-6927-3 State of NM Texaco, Inc. None Texaco Sine Sine Sine Sun Exploration Company and Production Company and P	9:		12-1-93	6.67	0		orpora
T12S-R32E Sec. 9: NENE, 200 E-6927-3 State of NM Texaco, Inc. None Texaco Sine Sine Sine Sun Exploration Company and Production Company and Production Company							tes
T12S-R32E 200 E-6927-3 State of NM Texaco, Inc. None Texaco Sine, HBP 12.5% Sun Exploration Company and Production Company and P							3
T12S-R32E Sec. 9: NENE, HBP 12.5% Sun Exploration Sun Exploration Sun Exploration And Production Company Sun Exploration							Petr
T12S-R32E Sec. 9: NENE, HBP 12.5% Sun Exploration Sun E Sun E Sun Exploration Sun E Sun Exploration Sun E Sun Exploration Sun E				-			7 2 H H
T12S-R32E Sec. 9: NENE, HBP 12.5% Sun Exploration Sun Exploration And Production Company and P							•
. 9: NENE, HBP 12.5% & SINE, SINE, Sun Exploration Sun Exploration Company and Production Company	7. T12S-R3	200	E-6927-3	tate of	xaco, Inc	None	ехасо
Sin Exploration Sun Exploration and Production Company and P	Sec. 9: NE			12.5%	ድን		
, and Production Company and P							Sun Explorat
	NESE,				Production	mpany	

In consideration of the execution of the Unit Agreement for the Development and Operation of the WINTER QUEEN UNIT, County of Lea, State of New Mexico, dated October 17, 1988, in form approved on behalf of the Secretary of the Interior and the Commissioner of Public Lands, and in consideration of the execution or ratification by other working interest owners of the contemporary Unit Operating Agreement which relates to said Unit Agreement as fully as though the undersigned had executed the original agreement.

This Ratification and Joinder shall be effective as to the undersigned's interests in any lands and leases, or interests therein, and royalties presently held or which may arise under existing option agreements or other interests in unitized substances, covering the lands within the Unit Area in which the undersigned may be found to have an oil and gas interest.

This Ratification and Joinder of Unit Agreement shall be binding upon the undersigned, his, her or its heirs, devisees, executors, assigns or successors in interest.

EXECUTED this 3/st day of October, 1988.

	ABO PETROLEUM COMPORATION
	Title attorner in Jack
	Address: 105 South Fourth Street
	Artesia, New Mexico 88210
STATE OF NEW MEXICO)
	: SS
COUNTY OF EDDY)
	trument was acknowledged before me this 3/al
	O PETROLEUM CORPORATION, a New Mexico corporation, on
behalf of said corporat	ion.
My, commission expires:	Driviam & Storlow
Parch 1, 1990	Notary Public
PUDIC	

RATIFICATION AND JOINDER OF UNIT AGREEMENT AND

UNIT OPERATING AGREEMENT

In consideration of the execution of the Unit Agreement for the Development and Operation of the WINTER QUEEN UNIT, County of Lea, State of New Mexico, dated October 17, 1988, in form approved on behalf of the Secretary of the Interior and the Commissioner of Public Lands, and in consideration of the execution or ratification by other working interest owners of the contemporary Unit Operating Agreement which relates to said Unit Agreement as fully as though the undersigned had executed the original agreement.

This Ratification and Joinder shall be effective as to the undersigned's interests in any lands and leases, or interests therein, and royalties presently held or which may arise under existing option agreements or other interests in unitized substances, covering the lands within the Unit Area in which the undersigned may be found to have an oil and gas interest.

This Ratification and Joinder of Unit Agreement shall be binding upon the undersigned, his, her or its heirs, devisees, executors, assigns or successors in interest.

EXECUTED this 24th day of October , 1988.

	YATES DRILLING COMPANY
	Title Attorney-in-Fact
Address:	105 South Fourth Street Artesia, New Mexico 88210
STATE OF NEW MEXICO) : ss	
COUNTY OF EDDY)	•
day of October , 1988,	by Peyton Yates , on COMPANY, a New Mexico corporation, on
My Commossion expires: March 1, 1990	Misiam & Norlow Notary Public
"USLICE	

In consideration of the execution of the Unit Agreement for the Development and Operation of the WINTER QUEEN UNIT, County of Lea, State of New Mexico, dated October 17, 1988, in form approved on behalf of the Secretary of the Interior and the Commissioner of Public Lands, and in consideration of the execution or ratification by other working interest owners of the contemporary Unit Operating Agreement which relates to said Unit Agreement as fully as though the undersigned had executed the original agreement.

This Ratification and Joinder shall be effective as to the undersigned's interests in any lands and leases, or interests therein, and royalties presently held or which may arise under existing option agreements or other interests in unitized substances, covering the lands within the Unit Area in which the undersigned may be found to have an oil and gas interest.

This Ratification and Joinder of Unit Agreement shall be binding upon the undersigned, his, her or its heirs, devisees, executors, assigns or successors in interest.

EXECUTED this 25th day of	October, 1988.
	MYCO INDUSTRIES, INC. By frank W. Gall Title attorney - m - Fact

Address: 105 South Fourth Street Artesia, New Mexico 88210

STATE OF NEW MEXICO)		
	: ss		
COUNTY OF EDDY)		
The foregoing in the foregoing in the foregoing in the fact for said corporate the foregoing in the fact for	, 1988, MYCO INDUSTRII	acknowledged before me by <u>Annk H</u> ES, INC., a New Mexico	this 25-70 corporation, on
My commission expires		Miriam	& Storlow
5 Thank! 1990	_ _	Notary Public	

In consideration of the execution of the Unit Agreement for the Development and Operation of the WINTER QUEEN UNIT, County of Lea, State of New Mexico, dated October 17, 1988, in form approved on behalf of the Secretary of the Interior and the Commissioner of Public Lands, and in consideration of the execution or ratification by other working interest owners of the contemporary Unit Operating Agreement which relates to said Unit Agreement as fully as though the undersigned had executed the original agreement.

This Ratification and Joinder shall be effective as to the undersigned's interests in any lands and leases, or interests therein, and royalties presently held or which may arise under existing option agreements or other interests in unitized substances, covering the lands within the Unit Area in which the undersigned may be found to have an oil and gas interest.

This Ratification and Joinder of Unit Agreement shall be binding upon the undersigned, his, her or its heirs, devisees, executors, assigns or successors in interest.

, 1988.

EXECUTED this 14th day of November

	TIERRA OIL COMPANY
	By MAR Franch
	Title President
Address:	P.O. Box 1354 Roswell, New Mexico 88201
STATE OF New Mexico : ss	
The foregoing instrument was day of November , 1988,	acknowledged before me this 14th by William B Barnhill
President for TIERRA	A OIL COMPANY, a New Mexico
company, on behalf of said company Ny remmission expires: April 13, 1991	
401ARL	notary rabite

In consideration of the execution of the Unit Agreement for the Development and Operation of the WINTER QUEEN UNIT, County of Lea, State of New Mexico, dated October 17, 1988, in form approved on behalf of the Secretary of the Interior and the Commissioner of Public Lands, and in consideration of the execution or ratification by other working interest owners of the contemporary Unit Operating Agreement which relates to said Unit Agreement as fully as though the undersigned had executed the original agreement.

This Ratification and Joinder shall be effective as to the undersigned's interests in any lands and leases, or interests therein, and royalties presently held or which may arise under existing option agreements or other interests in unitized substances, covering the lands within the Unit Area in which the undersigned may be found to have an oil and gas interest.

This Ratification and Joinder of Unit Agreement shall be binding upon the undersigned, his, her or its heirs, devisees, executors, assigns or successors in interest.

EXECUTED this 4th day of November , 1988.

	ELK OIL COMPANY
	Ву
	Title President
Address:	P.O. Box 310 Roswell, New Mexico 88201
MASY S	
STATE OF New Mexico	
: SS	
COUNTY, OF C Chaves	
The foregoing instrument was	acknowledged before me this4th
day of November , 1988,	by Joseph J. Kelly
President for ELK	OIL COMPANY, a New Mexico
company, on behalf of said company	•
My commission expires: May 3, 1990	Otary Public Masterson

In consideration of the execution of the Unit Agreement for the Development and Operation of the WINTER QUEEN UNIT, County of Lea, State of New Mexico, dated October 17, 1988, in form approved on behalf of the Secretary of the Interior and the Commissioner of Public Lands, and in consideration of the execution or ratification by other working interest owners of the contemporary Unit Operating Agreement which relates to said Unit Agreement as fully as though the undersigned had executed the original agreement.

This Ratification and Joinder shall be effective as to the undersigned's interests in any lands and leases, or interests therein, and royalties presently held or which may arise under existing option agreements or other interests in unitized substances, covering the lands within the Unit Area in which the undersigned may be found to have an oil and gas interest.

This Ratification and Joinder of Unit Agreement shall be binding upon the undersigned, his, her or its heirs, devisees, executors, assigns or successors in interest.

VERDE VISTA ENERGY COMPANY

EXECUTED this 9th day of November , 1988.

	Title Vice President
Addre	ss: P.O. Box 310 Roswell, New Mexico 88201
STATE OF New Mexico. COUNTY OF Chaves	
	was acknowledged before me this 9th 988, by Joseph J. Kelly
	DE VISTA ENERGY COMPANY, a New Mexico
company, on behalf of said comp	
My commission expires: May 3, 1990	Octa a. Masterson Notary Public

In consideration of the execution of the Unit Agreement for the Development and Operation of the WINTER QUEEN UNIT, County of Lea, State of New Mexico, dated October 17, 1988, in form approved on behalf of the Secretary of the Interior and the Commissioner of Public Lands, and in consideration of the execution or ratification by other working interest owners of the contemporary Unit Operating Agreement which relates to said Unit Agreement as fully as though the undersigned had executed the original agreement.

This Ratification and Joinder shall be effective as to the undersigned's interests in any lands and leases, or interests therein, and royalties presently held or which may arise under existing option agreements or other interests in unitized substances, covering the lands within the Unit Area in which the undersigned may be found to have an oil and gas interest.

This Ratification and Joinder of Unit Agreement shall be binding upon the undersigned, his, her or its heirs, devisees, executors, assigns or successors in interest.

EXECUTED	this _	16_	day of _	November	, 1988.	
				RONADERO COMPAN By Rahufluffar Title V. P.	A .	
		P	Address:	ll4 East Fourth	Street	

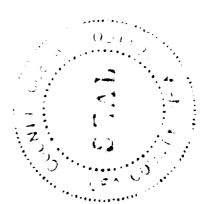
Roswell, New Mexico 88201

)
h

STATE OF NEW MEXICO COUNTY OF LEA FILED

NOV 30 1988

at //: 3 9 o'clock // Mand recorded in Book // S O S
Page Shirley Hooper, Lea County Clerk
By Mulley Man Deputy



038029

State of New Mexico

SLO REF NO OG-959





W.R. HUMPHRIES COMMISSIONER

Commissioner of Public Lands

P.O. BOX 1148 SANTA FE, NEW MEXICO 87504-1148

December 14, 1988

Randolph M. Richardson P. O. Box 2423 Roswell, New Mexico 88201

Gentlemen:

This office has reviewed the unexecuted copy of unit agreement which you have submitted on behalf of Read & Stevens, Inc., for the proposed Bunker Hill Unit Area, Eddy County, New Mexico. This agreement meets the general requirements of the Commissioner of Public Lands and has this date granted you preliminary approval as to form and content.

Preliminary approval shall not be construed to mean final approval of this agreement in any way and will not extend any short term leases, until final approval and an effective date have been given.

When submitting your agreement for final approval, please submit the following:

- 1. Application for formal approval by the Commissioner setting forth the tracts that have been committed and the tracts that have not been committed.
- 2. All ratifications from the Lessees of Record and Working Interest Owners. All signatures should be acknowledged by a notary and one set must contain original signatures.
- 3. Order of the New Mexico Oil Conservation Division. Our approval will be conditioned upon subsequent favorable approval by the New Mexico Oil Conservation Division.

Randolph M. Richardson December 14, 1988 Page 2

- 4. Initial Plan of Operation, as per section 11 of the unit agreement.
- 5. Re-designation of well names and numbers and description.

Your filing fee in the amount of (\$120.00) Dollars has been received. If we may be of further help please do not hesitate to call on us.

Very truly yours,

W. R. HUMPHRIES COMMISSIONER OF PUBLIC LANDS

BY: Touck Q Ynautor FLOYD O. PRANDO, Director Oil and Gas Division (505) 827-5744

WRH/FOP/pm encls. cc: OCD BLM

Unit Name WINTER QUEEN STATE UNIT - EXPLORATORY
Operator YATES PETROLEUM CORPORATION
County LEA

OCD: 11/22/88 CPL: 11/23/88	DATE APPROVED
	OCC CASE NO. 9518 OCC ORDER NO. R-8788
11/23/88	EFFECTIVE DATE
2,0855.55	TOTAL ACREAGE
2085.55	STATE
-0-	FEDERAL
-0-	INDIAN-FEE
STRICT 5 yra as	SEGREGATION CLAUSE
& so long	TERM

(1,845.55 committed)

UNIT AREA

TOWNSHIP 12 SOUTH, RANGE 32 EAST

Section 3; Lots 1,2,3,4,85N5,85

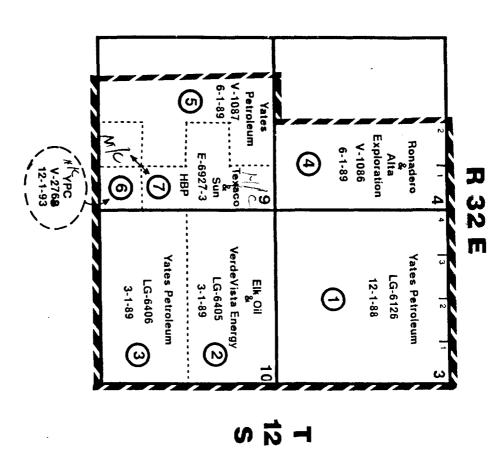
Section 4; Lots 1,2,S½NE½,SE½

Section 9; E½,E½W½

Section 10; All

County.	Operator	Unit Name
LEA	YATES PETROLEUM CORPORATION	WINTER QUEEN STATE UNIT - EXPLORATORY

7.	Ģ.	5.	4.	ω	2.	1	STATE TRACT NO
E-6927-3	V-2768	V-1087	V1086	LG-6406	LG-6405	LG-6126	LEASE
c. s.	c. s.	c.s.	C.S.		C. S.	C. S.	INSTI- TUTION
9	9	9	4	10	10	ω	SEC.
128	12S	12S	128	128	12S	128	TWP.
32E	32E	32E	32E	32E	32E	32E	RGE.
neżneż, sżneż, neżseż, swżseż	SEXSEX	NW%NE%.E%W%.NW%SF%	I.ots 1.2.SkNFb SFb	\$2 \$2	N'S	Lots 1,2,3,4,8½N½,8½	SUBSECTION
(N	TON) (10 (10)	10/31/88	11/16/88	11/9/88 10/3/88	11/4/88	10/31/88	RATIFIED DATE
(NOT COMMITTED)	OT COMMITTED)	240.00	321 83	329_99	320.00	643.72	ACRES
	40.00						ACREAGE NOT RATIFIED
Texaco, Inc. & Sun Expl & Production Co.	Yates Petroleum Corp.	Vates Petroleum Corp.	Vator Potrolone Corp.	Energy Company	Elk Oil Co & Verde Vista	Yates Petroleum Corp.	LESSEE



WINTER QUEEN STATE UNIT

LEA COUNTY, NEW MEXICO

EXHIBIT A

TRACT NUMBER

UNIT OUTLINE

STATE LANDS = 2085.55 AC

100% OF UNIT

YATES PETROLEUM CORPORATION

105 S. 4TH

ARTESIA, NEW MEXICO

State of New Mexico

SLO REF NO OG-945





W.R. HUMPHRIES COMMISSIONER

Commissioner of Public Lands

P.O. BOX 1148 SANTA FE, NEW MEXICO 87504-1148

November 23, 1988

Dickerson, Fisk & Vandiver Attn: Mr. Chad Dickerson Seventh & Mahone, Suite E Artesia, New Mexico 88210

Re:

Approval of Winter Queen State Unit, Lea County, New

Mexico

Dear Mr. Richardson:

Please be advised that the Commissioner of Public Lands has this date granted final approval to the Winter Queen State Unit Agreement, Lea County, New Mexico, which you have submitted on behalf of Yates Petroleum Corporation. The effective date of this agreement is November 23, 1988. It is our understanding that Tract Nos. 6 and 7 are not committed at this time. Our approval is subject to like approval by the New Mexico Oil Conservation Division.

Enclosed are Five (5) Certificates of Approval.

Your filing fee in the amount of \$120.00 Dollars has been received.

If we may be of further help please do not hesitate to call on us.

Very truly yours,

W. R. HUMPHRIES COMMISSIONER OF PUBLIC LANDS

LONGO YACLU FLOYD O. FRANDO, Director Oil and Gas Division (505) 827-5744

WRH/FOP/pm encls.

CC: OCD-Santa Fe, New Mexico State of New Mexico

SLO REF NO OG-936





W.R. HUMPHRIES COMMISSIONER

Commissioner of Public Lands

P.O. BOX 1148 SANTA FE, NEW MEXICO 87504-1148

November 10, 1988

Dickerson, Fisk & Vandiver Attn: Mr. Chad Dickerson Seventh & Mahone, Suite E Artesia, New Mexico 88210

> Re: Winter Queen State Unit Lea County, New Mexico

Gentlemen:

This office has reviewed the unexecuted copy of a unit agreement which you have submitted on behalf of Yates Petroleum Corporation, for the proposed Winter Queen State Unit Area, Chaves County, New Mexico. This agreement meets the general requirements of the Commissioner of Public Lands and has this date granted you preliminary approval as to form and content.

Preliminary approval shall not be construed to mean final approval of this agreement in any way and will not extend any short term leases, until final approval and an effective date have been given. Also, any well commenced prior to the effective date of this agreement which penetrates its objective horizon prior to said effective date shall not be construed as the initial test well.

When submitting your agreement for final approval, please submit the following:

- 1. Application for formal approval by the Commissioner setting forth the tracts that have been committed and the tracts that have not been committed.
- 2. All ratifications from the Lessees of Record and Working Interest Owners. All signatures should be acknowledged by a notary and one set must contain original signatures.
- Order of the New Mexico Oil Conservation Division. Our approval will be conditioned upon subsequent favorable approval by the New Mexico Oil Conservation Division.

- 4. On page 10 of the Unit Agreement, Under Effective Date and Term please fill in the time period.
- 5. On Exhibit "B" under Tract No. 2, the Lessees of Record for LG-6405 are Elk Oil Company and Verde Vista Energy Company.
- 6. On Tract No. 4, the Correct Lessee of Record for Lease No. V-1086 should be Ronadero Company, Inc., Tierra Oil Company is not a Lessee of Record.
- 7. Tract No. 6 is open acreage at this time. This tract can be brought in as a subsequent joinder.
- 8. On Tract No. 7, the Correct lease No. is E-6927-3 and the correct Lessees of Record should be Texaco, Inc. and Sun Exploration and Production Company.
- 4. Your filing fee in the amount of (\$120.00) has been received.

If we may be of further help please do not hesitate to call on us.

Very truly yours,

W. R. HUMPHRIES COMMISSIONER OF PUBLIC LANDS

WRH/FOP/pm encls.

cc: OCD-Santa Fe, New Mexico

STATE OF NEW MEXICO

ENERGY AND MINERALS DEPARTMENT

OIL CONSERVATION DIVISION



GARREY CARRUTHERS
GOVERNOR

November 22, 1933

POST OFFICE BOX 2088 STATE LAND OFFICE BUILDING SANTA FEINEW MEXICO 197501 (505) 827-3800

		SANTA FE NEW MEX (505) 827-5(
Mr. Chad Dickerson Dickerson, Fisk & Vandiver Attorneys at Law Seventh and Mahone, Suite E Artesia, New Mexico 88210	Re:	CASE NO. 9518 ORDER NO. R-S788 Applicant:
ALLESIA, New Menses		Yates Petroleum Corporation
Dear Sir:		
Enclosed herewith are two cop Division order recently enter	ies o ed in	f the above-referenced the subject case.
Sincerely,		
FLORENE DAVIDSON OC Staff Specialist		
Copy of order also sent to:		
Hobbs OCD x Artesia OCD x Aztec OCD		
Other		