I also wish to receive the Service. following services (for an extra Schuber:
Complete items 1 and/or 2 for additional services.
Complete items 3, and 4a & b.
Scient wave none and address on the reverse of this 1. | | Addressee's Address Complete items 3, and 4a & b.
Frint your name and address on the reverse of this form so that we can setum this card to you (ce): Return Receipt SENDER: return this card to you • Attach this form to the front of the mailpiece, or on the back if space does not commit reverse side? 2. | | Restricted Delivery does not permit. • Write "Return Receipt Begrested" on the mailpiece below the article number • The Return Receipt will show to whom the article was delivered and the dare • The Return Receipt will show to whom the article. Consult postmaster for fee - runc year name and return this card to you 142.82 Alficle Number 15 1 ant no beservation the 30.31 Groups hape 1) mened 3. Article Addressed to: delivered. 16 Budietorad | | Bennu Becaint to LI COD Margaret B. Nichols Amiliant in the second se 1 } LIE THORS MAN 6900 Baltimore 3 Dallas, TX 75205 7. Date of Dell with Addingson & Addings (Only if requested YUE'. 71 and tog is paid! 8 ی۔ ۱۲۱ 5. Signature (Addressee) DOMESTIC RETURN RECEIPT NETURN . у. 113 6. Signature (Agem) ☆U.S. GPO: 1993-352-714 TS Form 3811, December 1991 1001.51 N MEWBOURNE RETURN 12 500 WEST TEXAS. SUITE 1020 MIDLAND. TEXAS 79701 Q.  $\Omega^{1}$ 10 10 tt m in POSTAGE GUARANTEED ۲-3 >-1 11 OIL COMPANY Imor: łđ Nicholi 75205 'n Teview Ţ#

500 W, TEXAS, SUITE 1020 MIDLAND, TEXAS 79701

> (915) 682-3715 FAX (915) 685-4170

March 30, 1994

CERTIFIED MAIL RETURN RECEIPT REQUESTED - P175 142 827

Margaret B. Nichols 6900 Baltimore Dallas, Texas 75205

Re: Illinois Camp "20" State #2 Application for Unorthodox Location Drilling Permit S/2 of Section 20, T18S, R28E Eddy County, New Mexico

Ladies and Gentlemen:

Mewbourne Oil Company (Mewbourne), as operator, proposes to drill the captioned well at a point located 1650 feet from the South line and 990 feet from the East line of the above described Section 20 to test all formations from the base of the San Andres formation through the Morrow formation. The proposed test well will be drilled to approximately 10,700 feet beneath the surface with the S/2 of the captioned Section 20 being dedicated to the well.

Mewbourne is seeking an exception to the well location requirements of Division Rule 104 B.(1)(a) and has applied with the Division for approval of an unorthodox gas well location as described above for all formations spaced on 320 acres.

Mewbourne wishes to drill its well at the proposed location as we feel it is necessary if we are to recover oil and gas reserves underlying our lease. We are also convinced that the distance from the proposed well location to other producers in the area is sufficient to insure no harmful effect on other producers.

Sincerely, MEWBOURNE OIL COMPANY

b. Paul Haden Landman

:encl

DPH:jls

#### P 175 142 827



> Certified Mail No Insurance Coverage Provided Bosial states (See Reviewed)

Margaret B. Nichols 6900 Baltimore Dallas, TX 75205

	L'
Certified Fee	
Special Delivery Fee	
Restricted Delivery Lee	
Return Receipt Showing to Whom & Date Delivered	
Return Receipt Showing to Whom, Date, and Addressee's Address	
S	\$
Postmark or Date	

500 W, TEXAS, SUITE 1020 MIDLAND, TEXAS 79701

> (915) 682-3715 FAX (915) 685-4170

March 30, 1994

CERTIFIED MAIL RETURN RECEIPT REQUESTED - P175 142 806

Louis Dreyfus Natural Gas Corp. 14000 Quail Springs Parkway Suite 600 Oklahoma City, Oklahoma 73134-2600

Attn: Mr. Rusty Waters

Re: Illinois Camp "20" State #2 Application for Unorthodox Location Drilling Permit S/2 of Section 20, T18S, R28E Eddy County, New Mexico

Ladies and Gentlemen:

Mewbourne Oil Company (Mewbourne), as operator, proposes to drill the captioned well at a point located 1650 feet from the South line and 990 feet from the East line of the above described Section 20 to test all formations from the base of the San Andres formation through the Morrow formation. The proposed test well will be drilled to approximately 10,700 feet beneath the surface with the S/2 of the captioned Section 20 being dedicated to the well.

Mewbourne is seeking an exception to the well location requirements of Division Rule 104 B.(1)(a) and has applied with the Division for approval of an unorthodox gas well location as described above for all formations spaced on 320 acres.

Mewbourne wishes to drill its well at the proposed location as we feel it is necessary if we are to recover oil and gas reserves underlying our lease. We are also convinced that the distance from the proposed well location to other producers in the area is sufficient to insure no harmful effect on other producers.

Sincerely, MEWBOURNE OIL COMPANY 6 A

D. Paul Haden Landman

:encl

<ul> <li>SENDER:</li> <li>Complete items 1 and/or 2 for additional services.</li> <li>Complete items 3, and 4a'</li> <li>Print your name and addre. , the reverse of this form so t return this card to you.</li> <li>Attach this form to the front of the mailpiece, or on the back decrement exercises.</li> </ul>	ree):
<ul> <li>does not permit.</li> <li>Write "Return Receipt Requested" on the mailpiece below the a</li> <li>The Return Receipt will show to whom the article was delivered delivered.</li> </ul>	
	4a. Article Number
3. Article Addressed to: Louis Dreytus 14000 Quail Springs Pkwy Suite 600	P175 142 806
• 14000 Quail Springs Pkwy	4b. Service Type
Suite 600	Registered Insured
	Decertified
Oklahoma City, Ok 73134-2600 Mr. Rusty Waters	Express Mats Return Readipt for
Mr. Rusty Waters	7. Date of Detery
5. Signature (Addressee)	8. Addressee Tribuss (Ont, forequested and fee is paid) USPS
5. Signature (Aderessee) 6. Signature (Agent)	

500 W, TEXAS, SUITE 1020 MIDLAND, TEXAS 79701

> (915) 682-3715 FAX (915) 685-4170

March 30, 1994

CERTIFIED MAIL RETURN RECEIPT REQUESTED - P175 142 809

Devon Energy Corporation 20 North Broadway, Suite 1500 Oklahoma City, Oklahoma 73102-8260

Attn: Mr. Ken Gray

Re: Illinois Camp "20" State #2 Application for Unorthodox Location Drilling Permit S/2 of Section 20, T18S, R28E Eddy County, New Mexico

Ladies and Gentlemen:

Mewbourne Oil Company (Mewbourne), as operator, proposes to drill the captioned well at a point located 1650 feet from the South line and 990 feet from the East line of the above described Section 20 to test all formations from the base of the San Andres formation through the Morrow formation. The proposed test well will be drilled to approximately 10,700 feet beneath the surface with the S/2 of the captioned Section 20 being dedicated to the well.

Mewbourne is seeking an exception to the well location requirements of Division Rule 104 B.(1)(a) and has applied with the Division for approval of an unorthodox gas well location as described above for all formations spaced on 320 acres.

Mewbourne wishes to drill its well at the proposed location as we feel it is necessary if we are to recover oil and gas reserves underlying our lease. We are also convinced that the distance from the proposed well location to other producers in the area is sufficient to insure no harmful effect on other producers.

Sincerely MEWBOURNE OIL COMPANY A

D. Paul Haden Landman

:encl

ENDER: Complete items 1 and/or 2 for additional services. Complete items 3, and 4a & b. Print your name and address on the reverse of this form so tha turn this card to you. Attach this form to the front of the mailpiece, or on the back it bes not permit. Write "Return Receipt Requested" on the mailpiece below the arti The Return Receipt will show to whom the article was delivered an alivered.	f space 1. Addressee's Address 3
3. Article Addressed to: Devon Energy Corporation 20 North Broadway, Suite 1500 Oklahoma City, OK 73102-8260 Attn: Mr. Ken Gray	4a. Article Number       4         4b. Service Type       142 809         4b. Service Type       Insured         Certified       COD         Express Mail       Return Receipt for Merchandise         7. Date of Delivery       4         44.       74
5. Signature (Addressee)	8. Addressee's Address (Only if requested and fee is paid)

500 W, TEXAS, SUITE 1020 MIDLAND, TEXAS 79701

> (915) 682-3715 FAX (915) 685-4170

March 30, 1994

CERTIFIED MAIL RETURN RECEIPT REQUESTED - P175 142 811

Elk Oil Company P.O. Box 310 Roswell, New Mexico 88202

Re: Illinois Camp "20" State #2 Application for Unorthodox Location Drilling Permit S/2 of Section 20, T18S, R28E Eddy County, New Mexico

Ladies and Gentlemen:

Mewbourne Oil Company (Mewbourne), as operator, proposes to drill the captioned well at a point located 1650 feet from the South line and 990 feet from the East line of the above described Section 20 to test all formations from the base of the San Andres formation through the Morrow formation. The proposed test well will be drilled to approximately 10,700 feet beneath the surface with the S/2 of the captioned Section 20 being dedicated to the well.

Mewbourne is seeking an exception to the well location requirements of Division Rule 104 B.(1)(a) and has applied with the Division for approval of an unorthodox gas well location as described above for all formations spaced on 320 acres.

Mewbourne wishes to drill its well at the proposed location as we feel it is necessary if we are to recover oil and gas reserves underlying our lease. We are also convinced that the distance from the proposed well location to other producers in the area is sufficient to insure no harmful effect on other producers.

Sincerely, MEWBOURNE OIL COMPANY

D. Paul Haden Landman

:encl

<ul> <li>SENDER:</li> <li>Complete items 1 and/or 2 for additional services.</li> <li>Complete items 3, an &amp; b.</li> <li>Print your name and a so on the reverse of this form so return this card to you.</li> <li>Attach this form to the front of the mailpiece, or on the badoes not permit.</li> <li>White 'form Boariet Boariet Boariet Market 'form so the mailpiece balance to the the mailpiece of the service of t</li></ul>	ck if space 1. Addressee's Address
<ul> <li>Write "Return Receipt Requested" on the mailpiece below the</li> <li>The Return Receipt will show to whom the article was delivered.</li> </ul>	
	4a. Article Number P175 142 812
3. Article Addressed to: Elk Oil Company P.O. Box 310 Roswell, NM 88202	4b. Service Type         Registered       Insured         Xcertified       COD         Express Mail       Return Receipt for Merchandise
Doad & Charroon Ton	7. Date of Delivery $4 - 4 - 94$
5. Signature (Addressee) 6. Signature (Agent) PS Form <b>3811</b> December 1991 wills GPC 1993	8. Addressee's Address (Only if reques and fee is paid)

500 W, TEXAS, SUITE 1020 MIDLAND, TEXAS 79701

> (915) 682-3715 FAX (915) 685-4170

March 30, 1994

CERTIFIED MAIL RETURN RECEIPT REQUESTED - P175 142 811

Harvard Petroleum Corporation P.O. Box 936 . Roswell, New Mexico 88202

Attn: Mr. Jim Ball

Re: Illinois Camp "20" State #2 Application for Unorthodox Location Drilling Permit S/2 of Section 20, T18S, R28E Eddy County, New Mexico

Ladies and Gentlemen:

Mewbourne Oil Company (Mewbourne), as operator, proposes to drill the captioned well at a point located 1650 feet from the South line and 990 feet from the East line of the above described Section 20 to test all formations from the base of the San Andres formation through the Morrow formation. The proposed test well will be drilled to approximately 10,700 feet beneath the surface with the S/2 of the captioned Section 20 being dedicated to the well.

Mewbourne is seeking an exception to the well location requirements of Division Rule 104 B.(1)(a) and has applied with the Division for approval of an unorthodox gas well location as described above for all formations spaced on 320 acres.

Mewbourne wishes to drill its well at the proposed location as we feel it is necessary if we are to recover oil and gas reserves underlying our lease. We are also convinced that the distance from the proposed well location to other producers in the area is sufficient to insure no harmful effect on other producers.

Sincerely,

MEWBOURNE OIL COMPANY

D. Paul Haden Landman

:encl

<ul> <li>SENDER:</li> <li>Complete items 1 and/or 2 for additional services.</li> <li>Complete items 3, an &amp; b.</li> <li>Print your name and 6 ss on the reverse of this form so the return this card to you.</li> </ul>	at we can if space 1. □ Addressee's Address
<ul> <li>Attach this form to the front of the mailpiece, or on the back does not permit.</li> </ul>	
<ul> <li>Write "Return Receipt Requested" on the mailpiece below the art</li> <li>The Return Receipt will show to whom the article was delivered a delivered.</li> </ul>	
3. Article Addressed to:	4a. Article Number
Harvard Petroleum Corp. P.O. Box 936 Roswell, NM 88202 Attn: Mr. Jim Ball	P17514Z811       How Provide Type         4b. Service Type       Insured         Registered       Insured         Certified       COD         Express Mail       Return Receipt for Merchandise         7. Date of Delivery       4,4,4,4,4,4,4,4,4,4,4,4,4,4,4,4,4,4,4,
5. Signature (Addressee) 6. (Signature (Agent)	8. Addressee's Address (Only if requested and fee is paid)

....

500 W, TEXAS, SUITE 1020 MIDLAND, TEXAS 79701

> (915) 682-3715 FAX (915) 685-4170

March 30, 1994

CERTIFIED MAIL RETURN RECEIPT REQUESTED - P175 142 819

Charles F. Malone Baynard W. Malone and Jean A. Eaton c/o P.O. Drawer 700 Roswell, New Mexico 88202-0700

Re: Illinois Camp "20" State #2 Application for Unorthodox Location Drilling Permit S/2 of Section 20, T18S, R28E Eddy County, New Mexico

Ladies and Gentlemen:

Mewbourne Oil Company (Mewbourne), as operator, proposes to drill the captioned well at a point located 1650 feet from the South line and 990 feet from the East line of the above described Section 20 to test all formations from the base of the San Andres formation through the Morrow formation. The proposed test well will be drilled to approximately 10,700 feet beneath the surface with the S/2 of the captioned Section 20 being dedicated to the well.

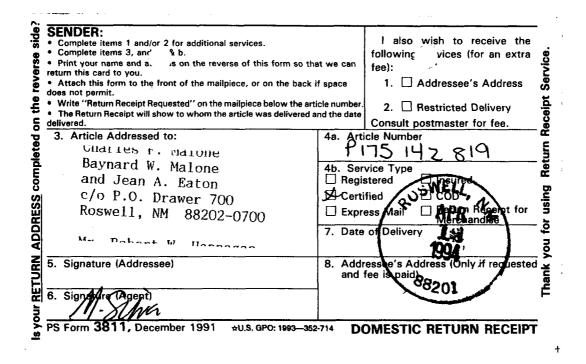
Mewbourne is seeking an exception to the well location requirements of Division Rule 104 B.(1)(a) and has applied with the Division for approval of an unorthodox gas well location as described above for all formations spaced on 320 acres.

Mewbourne wishes to drill its well at the proposed location as we feel it is necessary if we are to recover oil and gas reserves underlying our lease. We are also convinced that the distance from the proposed well location to other producers in the area is sufficient to insure no harmful effect on other producers.

Sincerely, MEWBOURNE OIL COMPANY

D. Paul Haden Landman

:encl



500 W, TEXAS, SUITE 1020 MIDLAND, TEXAS 79701

> (915) 682-3715 FAX (915) 685-4170

March 30, 1994

CERTIFIED MAIL RETURN RECEIPT REQUESTED - P175 142 820

Edna M. Swarz; Baynard W. Malone Trustee c/o P. O. Drawer 700 Roswell, New Mexico 88202-0700

Re: Illinois Camp "20" State #2 Application for Unorthodox Location Drilling Permit S/2 of Section 20, T18S, R28E Eddy County, New Mexico

Ladies and Gentlemen:

Mewbourne Oil Company (Mewbourne), as operator, proposes to drill the captioned well at a point located 1650 feet from the South line and 990 feet from the East line of the above described Section 20 to test all formations from the base of the San Andres formation through the Morrow formation. The proposed test well will be drilled to approximately 10,700 feet beneath the surface with the S/2 of the captioned Section 20 being dedicated to the well.

Mewbourne is seeking an exception to the well location requirements of Division Rule 104 B.(1)(a) and has applied with the Division for approval of an unorthodox gas well location as described above for all formations spaced on 320 acres.

Mewbourne wishes to drill its well at the proposed location as we feel it is necessary if we are to recover oil and gas reserves underlying our lease. We are also convinced that the distance from the proposed well location to other producers in the area is sufficient to insure no harmful effect on other producers.

Sincerely, OIL COMPANY MEWBOURNE Au

D. Paul Haden Landman

:encl

.

<ul> <li>Complete items 1 and/or 2 for additional services.</li> </ul>	I also wish to receive the
<ul> <li>Complete items 3, and % b.</li> <li>Print your name and a so on the reverse of this form so the sevence of this form so the sevence of the</li></ul>	following vices (for an extra g
eturn this card to you.	1661.
<ul> <li>Attach this form to the front of the mailpiece, or on the back does not permit.</li> </ul>	,
<ul> <li>Write "Return Receipt Requested" on the mailpiece below the ar</li> </ul>	ticle number. 2. C Restricted Delivery
<ul> <li>The Return Receipt will show to whom the article was delivered delivered.</li> </ul>	ticle number. 2. Restricted Delivery
3. Article Addressed to: Luila P. Swatz;	4a. Article (NUprote) //2-820
Baynard W. Malone Trustee	4b. Service Type
c/o P. O. Drawer 700	□ Registered □ Insured
Roswell, NM 88202-0700	Certified COD
,	Express Mail Return Receipt for
T Dhalos White TTT and	7. Date of Odi WELL, W
5. Signature (Addressee)	8. Addressee's Address (Only inrequested and fee is paid)
6. Signature (Agent)	1994 €

500 W, TEXAS, SUITE 1020 MIDLAND, TEXAS 79701

> (915) 682-3715 FAX (915) 685-4170

March 30, 1994

CERTIFIED MAIL RETURN RECEIPT REQUESTED - P175 142 822

Mr. Robert W. Hannagan P.O. Box 2205 Roswell, New Mexico 88201

Re: Illinois Camp "20" State #2 Application for Unorthodox Location Drilling Permit S/2 of Section 20, T18S, R28E Eddy County, New Mexico

Ladies and Gentlemen:

Mewbourne Oil Company (Mewbourne), as operator, proposes to drill the captioned well at a point located 1650 feet from the South line and 990 feet from the East line of the above described Section 20 to test all formations from the base of the San Andres formation through the Morrow formation. The proposed test well will be drilled to approximately 10,700 feet beneath the surface with the S/2 of the captioned Section 20 being dedicated to the well.

Mewbourne is seeking an exception to the well location requirements of Division Rule 104 B.(1)(a) and has applied with the Division for approval of an unorthodox gas well location as described above for all formations spaced on 320 acres.

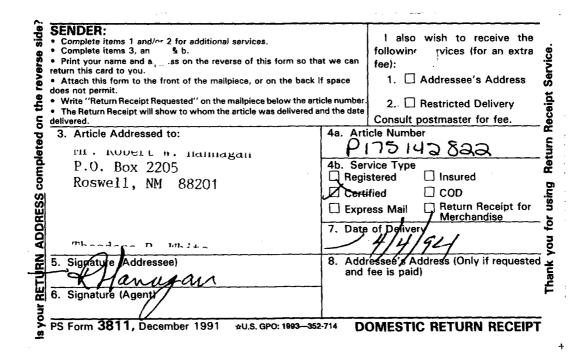
Mewbourne wishes to drill its well at the proposed location as we feel it is necessary if we are to recover oil and gas reserves underlying our lease. We are also convinced that the distance from the proposed well location to other producers in the area is sufficient to insure no harmful effect on other producers.

Sincerely,

MEWBOURNE OLL COMPANY L 7

D. Paul Haden Landman

:encl



500 W, TEXAS, SUITE 1020 MIDLAND, TEXAS 79701

> (915) 682-3715 FAX (915) 685-4170

March 30, 1994

CERTIFIED MAIL RETURN RECEIPT REQUESTED - P175 142 805

ARCO Permian P.O. Box 1610 Midland, Texas 79702

Attn: Mr. John E. Lodge

Re: Illinois Camp "20" State #2 Application for Unorthodox Location Drilling Permit S/2 of Section 20, T18S, R28E Eddy County, New Mexico

Ladies and Gentlemen:

Mewbourne Oil Company (Mewbourne), as operator, proposes to drill the captioned well at a point located 1650 feet from the South line and 990 feet from the East line of the above described Section 20 to test all formations from the base of the San Andres formation through the Morrow formation. The proposed test well will be drilled to approximately 10,700 feet beneath the surface with the S/2 of the captioned Section 20 being dedicated to the well.

Mewbourne is seeking an exception to the well location requirements of Division Rule 104 B.(1)(a) and has applied with the Division for approval of an unorthodox gas well location as described above for all formations spaced on 320 acres.

Mewbourne wishes to drill its well at the proposed location as we feel it is necessary if we are to recover oil and gas reserves underlying our lease. We are also convinced that the distance from the proposed well location to other producers in the area is sufficient to insure no harmful effect on other producers.

Sincerely, MEWBOURNE OIL COMPANY 'Ær

Ø. Paul Haden Landman

:encl

<ul> <li>SENDER:</li> <li>Complete items 1 and/or 2 for additional services.</li> <li>Complete items 3 4a &amp; b.</li> <li>Print your_name al. dress on the reverse of this form so the return this card to you.</li> </ul>	Tee):
• Attach this form to the front of the mailpiece, or on the back does not permit.	
Write "Return Receipt Requested" on the mailpiece below the an	
<ul> <li>The Return Receipt will show to whom the article was delivered a delivered.</li> </ul>	Consult postmaster for fee.
3. Article Addressed to:	
	P175 142 805
ARCO Permian	4b. Service Type
P.O. Box 1610	) 🗀 Registered 🛛 🗀 Insured
Midland, TX 79702	Certified COD
	Merchandise
Mr. John E. Lodge	7. Date of Delivery APR 4 1994
5. Signature (Addressee)	8. «Addressee's Address (Only if requested and fee is paid)
6. Signature (Agent)	F

(

500 W, TEXAS, SUITE 1020 MIDLAND, TEXAS 79701

> (915) 682-3715 FAX (915) 685-4170

March 30, 1994

CERTIFIED MAIL RETURN RECEIPT REQUESTED - P175 142 807

Marathon Oil Company P.O. Box 552 Midland, Texas 79702-0552

Attn: Mr. Randal P. Wilson

Re: Illinois Camp "20" State #2 Application for Unorthodox Location Drilling Permit S/2 of Section 20, T18S, R28E Eddy County, New Mexico

Ladies and Gentlemen:

Mewbourne Oil Company (Mewbourne), as operator, proposes to drill the captioned well at a point located 1650 feet from the South line and 990 feet from the East line of the above described Section 20 to test all formations from the base of the San Andres formation through the Morrow formation. The proposed test well will be drilled to approximately 10,700 feet beneath the surface with the S/2 of the captioned Section 20 being dedicated to the well.

Mewbourne is seeking an exception to the well location requirements of Division Rule 104 B.(1)(a) and has applied with the Division for approval of an unorthodox gas well location as described above for all formations spaced on 320 acres.

Mewbourne wishes to drill its well at the proposed location as we feel it is necessary if we are to recover oil and gas reserves underlying our lease. We are also convinced that the distance from the proposed well location to other producers in the area is sufficient to insure no harmful effect on other producers.

Sincerely, MEWBOURNE OIL COMPANY

D. Paul Haden Landman

:encl

<ul> <li>Complete items 1 and/or 2 for additional services.</li> <li>Complete items 3 4a &amp; b.</li> <li>Print your name a dress on the reverse of this form so return this card to you.</li> <li>Attach this form to the front of the mailpiece, or on the bac does not permit.</li> <li>Write 'Return Receipt Requested' on the mailpiece below the additional services.</li> </ul>	k if space 1. Addressee's Address
<ul> <li>The Return Receipt will show to whom the article was delivered delivered.</li> </ul>	
3. Article Addressed to: Matathon 011 Company P.O. Box 552 Midland, TX 79702-0552 Mr. Randal P. Wilson	4a. Article Number P 175 -14 2 807 4b. Service Type Registered Insured Certified COD Express Mail Return Receipt for Merchandise 7. Date of Delivery MPR
5. Signature (Addressee) 6. Signature (Agent)	8.**Addressee's Address (Only if request and fee is paid)

500 W, TEXAS, SUITE 1020 MIDLAND, TEXAS 79701

> (915) 682-3715 FAX (915) 685-4170

March 30, 1994

CERTIFIED MAIL RETURN RECEIPT REQUESTED - P175 142 808

Yates Petroleum Corporation 105 South Fourth Street Artesia, New Mexico 88210

Attn: Mr. Robert Bullock

Re: Illinois Camp "20" State #2 Application for Unorthodox Location Drilling Permit S/2 of Section 20, T18S, R28E Eddy County, New Mexico

Ladies and Gentlemen:

Mewbourne Oil Company (Mewbourne), as operator, proposes to drill the captioned well at a point located 1650 feet from the South line and 990 feet from the East line of the above described Section 20 to test all formations from the base of the San Andres formation through the Morrow formation. The proposed test well will be drilled to approximately 10,700 feet beneath the surface with the S/2 of the captioned Section 20 being dedicated to the well.

Mewbourne is seeking an exception to the well location requirements of Division Rule 104 B.(1)(a) and has applied with the Division for approval of an unorthodox gas well location as described above for all formations spaced on 320 acres.

Mewbourne wishes to drill its well at the proposed location as we feel it is necessary if we are to recover oil and gas reserves underlying our lease. We are also convinced that the distance from the proposed well location to other producers in the area is sufficient to insure no harmful effect on other producers.

Sincerely,

MEWBOURNE ØIL COMPANY a

<sup>1</sup>D. Paul Haden Landman

:encl

SENDER: Complete items 1 and/or 2 for additional services. Complete items 3, and 't b. Print your name and ac. s on the reverse of this form so sturn this card to you. Attach this form to the front of the mailpiece, or on the bac oes not permit. Write "Return Receipt Requested" on the mailpiece below the a The Return Receipt will show to whom the article was delivered elivered.	k if space 1. Addressee's Address 5
<ul> <li>3. Article Addressed to:</li> <li>Yates Petroleum Corp.</li> <li>105 South Fourth Street</li> <li>Artesia, NM 88210</li> </ul>	4a. Article Number P 175 142808 4b. Service Type □ Registered □ Insured D Certified □ COD □ Express Mail □ Return Receipt for
Attn: Mr. Robert Bullock	7. Date of Delivery 8. Addressee's Address (Only if requested
i. Signature (Agent)	and fee is paid)

+

500 W, TEXAS, SUITE 1020 MIDLAND, TEXAS 79701

> (915) 682-3715 FAX (915) 685-4170

March 30, 1994

CERTIFIED MAIL RETURN RECEIPT REQUESTED - P175 142 828

Conoco, Inc. 10 Desta Drive, Suite 100W Midland, Texas 79705-4500

Attn: Mr. David A. Scott

Re: Illinois Camp "20" State #2 Application for Unorthodox Location Drilling Permit S/2 of Section 20, T18S, R28E Eddy County, New Mexico

Ladies and Gentlemen:

Mewbourne Oil Company (Mewbourne), as operator, proposes to drill the captioned well at a point located 1650 feet from the South line and 990 feet from the East line of the above described Section 20 to test all formations from the base of the San Andres formation through the Morrow formation. The proposed test well will be drilled to approximately 10,700 feet beneath the surface with the S/2 of the captioned Section 20 being dedicated to the well.

Mewbourne is seeking an exception to the well location requirements of Division Rule 104 B.(1)(a) and has applied with the Division for approval of an unorthodox gas well location as described above for all formations spaced on 320 acres.

Mewbourne wishes to drill its well at the proposed location as we feel it is necessary if we are to recover oil and gas reserves underlying our lease. We are also convinced that the distance from the proposed well location to other producers in the area is sufficient to insure no harmful effect on other producers.

4.1

Sincerely,

MEWBOURNE OIL COMPANY

b. Paul Haden Landman

:encl

• Complete items 1 and/or 2 for additional services.		also wish to receive the
<ul> <li>Complete items 3, and 4e</li> </ul>		lowing se is (for an extra
<ul> <li>Print your name and addrs in the reverse of this form so return this card to you.</li> </ul>	that we can fee	):
<ul> <li>Attach this form to the front of the mailpiece, or on the ba does not permit.</li> </ul>	k if space	1. 🛛 Addressee's Address
Write "Return Receipt Requested" on the mailpiece below the		2. 🗌 Restricted Delivery
<ul> <li>The Return Receipt will show to whom the article was delivered delivered.</li> </ul>		nsult postmaster for fee.
3. Article Addressed to:	4a. (Article)	
UUHULU, LHC.	P	S TYL XLA
10 Desta Drive, Suite 100W	4b. Service	
Midland, TX 79705-4500	Begistere	d Dinsured
	Certified	
Attn: Mr. David A. Scott		Mail
	7. Date of I	
5. Signature (Addressee)	8. Addresse and fee i	ee's Address (Only if requeste s paid)
6. Signature (Agent)	-1	
Jackin		
PS Form <b>3811</b> , December 1991 <b>*</b> U.S. GPO: 1993-	352-714 DOM	

--

500 W, TEXAS, SUITE 1020 MIDLAND, TEXAS 79701

> (915) 682-3715 FAX (915) 685-4170

March 30, 1994

CERTIFIED MAIL RETURN RECEIPT REQUESTED - P175 142 810

Westway Petro, a Texas Joint Venture Lock Box 70 500 North Akard St. Dallas, Texas 75201-3394

Re: Illinois Camp "20" State #2 Application for Unorthodox Location Drilling Permit S/2 of Section 20, T18S, R28E Eddy County, New Mexico

Ladies and Gentlemen:

Mewbourne Oil Company (Mewbourne), as operator, proposes to drill the captioned well at a point located 1650 feet from the South line and 990 feet from the East line of the above described Section 20 to test all formations from the base of the San Andres formation through the Morrow formation. The proposed test well will be drilled to approximately 10,700 feet beneath the surface with the S/2 of the captioned Section 20 being dedicated to the well.

Mewbourne is seeking an exception to the well location requirements of Division Rule 104 B.(1)(a) and has applied with the Division for approval of an unorthodox gas well location as described above for all formations spaced on 320 acres.

Mewbourne wishes to drill its well at the proposed location as we feel it is necessary if we are to recover oil and gas reserves underlying our lease. We are also convinced that the distance from the proposed well location to other producers in the area is sufficient to insure no harmful effect on other producers.

Sincerely, MEWBOURNE OIL COMPANY  $\leq$ -e dus

D. Paul Haden Landman

:encl

. .

SENDER: • Complete items 1 and/or 2 for additional services.		I also wish to receive the
<ul> <li>Complete items 3, and 4a</li> </ul>		following se is (for an extra
<ul> <li>Print your name and addre</li> <li>the reverse of this form s</li> <li>return this card to you.</li> </ul>	o that we can	fee):
<ul> <li>Attach this form to the front of the mailpiece, or on the b does not permit.</li> </ul>	ack if space	1. 🗌 Addressee's Address
• Write "Return Receipt Requested" on the mailpiece below th		2. C Restricted Delivery
<ul> <li>The Return Receipt will show to whom the article was delive delivered.</li> </ul>	red and the date	Consult postmaster for fee.
3. Article Addressed to:	4a. Arti	icle Number
	P	175 142 810
Westway Petro, a TX Joint Venture		vice Type
Lock Box 70	DB Certi	
500 North Akard St. Dallas, TX 75201-3394		Merchandise
Dallas, TX 75201-3394	7. Date	of Delivery
		2 - 4 1994
5 Signature (Addressee)		essee's Address (Only if requested tee is paid)
LORMAKE Res		
	1	
PS Form <b>3811</b> , December 1991 +U.S. GPO: 1993-		DMESTIC RETURN RECEIPT

.....

. ....

500 W, TEXAS, SUITE 1020 MIDLAND, TEXAS 79701

> (915) 682-3715 FAX (915) 685-4170

March 30, 1994

CERTIFIED MAIL RETURN RECEIPT REQUESTED - P175 142 812

Roy G. Barton, Jr. 406 Arriba Dr. Hobbs, New Mexico 88240

Re: Illinois Camp "20" State #2 Application for Unorthodox Location Drilling Permit S/2 of Section 20, T18S, R28E Eddy County, New Mexico

Ladies and Gentlemen:

Mewbourne Oil Company (Mewbourne), as operator, proposes to drill the captioned well at a point located 1650 feet from the South line and 990 feet from the East line of the above described Section 20 to test all formations from the base of the San Andres formation through the Morrow formation. The proposed test well will be drilled to approximately 10,700 feet beneath the surface with the S/2 of the captioned Section 20 being dedicated to the well.

Mewbourne is seeking an exception to the well location requirements of Division Rule 104 B.(1)(a) and has applied with the Division for approval of an unorthodox gas well location as described above for all formations spaced on 320 acres.

Mewbourne wishes to drill its well at the proposed location as we feel it is necessary if we are to recover oil and gas reserves underlying our lease. We are also convinced that the distance from the proposed well location to other producers in the area is sufficient to insure no harmful effect on other producers.

Sincerely, MEWBOURNE OIL COMPANY au

D. Paul Haden Landman

:encl

<ul> <li>SENDER:</li> <li>Complete items 1 and/or 2 for additional services.</li> <li>Complete items 3, and 4#</li> </ul>	I also wish to receive the
• Print your name and addre in the reverse of this form so the return this card to you.	Teel: 2
• Attach this form to the front of the mailpiece, or on the back does not permit.	
<ul> <li>Write "Return Receipt Requested" on the mailpiece below the ar</li> <li>The Return Receipt will show to whom the article was delivered</li> </ul>	and the date
delivered.	Consult postmaster for fee.
3. Article Addressed to:	4a. Article Number P175 142 831 4b. Service Type
3. Article Addressed to: Roy G. Barton, Jr. 406 Arriba Dr.	Registered <b>A</b> La Insured
Hobbs, NM 88240	Certified COD Express Mail Return Receipt for Merchandise
Hobbs, NM 88240	7. Date of Delivery
5. Signature (Addressee) 6. Signature (Agent)	8. Addressee's Address (Only if requested and fee is paid)
6. Signature (Agent) <u>45.94</u> PS Form <b>3811</b> , December 1991, #US GPD: 1993-35	F

--- -

500 W, TEXAS, SUITE 1020 MIDLAND, TEXAS 79701

> (915) 682-3715 FAX (915) 685-4170

March 30, 1994

CERTIFIED MAIL RETURN RECEIPT REQUESTED - P175 142 813

Enron Oil & Gas Company P.O. Box 2267 Midland, Texas 797702

Attn: Mr. Steven D. Wentworth

Re: Illinois Camp "20" State #2 Application for Unorthodox Location Drilling Permit S/2 of Section 20, T18S, R28E Eddy County, New Mexico

Ladies and Gentlemen:

Mewbourne Oil Company (Mewbourne), as operator, proposes to drill the captioned well at a point located 1650 feet from the South line and 990 feet from the East line of the above described Section 20 to test all formations from the base of the San Andres formation through the Morrow formation. The proposed test well will be drilled to approximately 10,700 feet beneath the surface with the S/2 of the captioned Section 20 being dedicated to the well.

Mewbourne is seeking an exception to the well location requirements of Division Rule 104 B.(1)(a) and has applied with the Division for approval of an unorthodox gas well location as described above for all formations spaced on 320 acres.

Mewbourne wishes to drill its well at the proposed location as we feel it is necessary if we are to recover oil and gas reserves underlying our lease. We are also convinced that the distance from the proposed well location to other producers in the area is sufficient to insure no harmful effect on other producers.

Sincerely,

MEWBOURNE ØIL COMPANY

D. Paul Haden Landman

:encl

<ul> <li>Complete items 1 ann/or 2 for additional services.</li> <li>Complete items 3, 4a &amp; b.</li> <li>Print your name al. dress on the reverse of this form so t return this card to you.</li> <li>Attach this form to the front of the mailpiece, or on the back does not permit.</li> <li>Write "Return Receipt Requested" on the mailpiece below the a The Return Receipt will show to whom the article was delivered delivered.</li> </ul>	rticle number: 2. C Restricted Delivery
3. Article Addressed to: Enron U11 & Gas Company P.O. Box 2267 Midland, TX 79702 Mr. Steven D. Wentworth 5. Signature (Addressee) 6. Signature (Agent)	4a. Article Number       P175 142 813         4b. Service Type       Insured         Registered       Insured         Certified       COD         Express Mail       Return Receipt for Merchandise         7. Date of Delivery       APR • 4 1004         B. Addressee's Address (Only if requested and fee is paid)       Apr • 4 1004

÷.

500 W, TEXAS, SUITE 1020 MIDLAND, TEXAS 79701

> (915) 682-3715 FAX (915) 685-4170

March 30, 1994

CERTIFIED MAIL RETURN RECEIPT REQUESTED - P175 142 821

Mr. Hugh E. Hannagan P.O. Box 329 Roswell, New Mexico 88201

Re: Illinois Camp "20" State #2 Application for Unorthodox Location Drilling Permit S/2 of Section 20, T18S, R28E Eddy County, New Mexico

Ladies and Gentlemen:

Mewbourne Oil Company (Mewbourne), as operator, proposes to drill the captioned well at a point located 1650 feet from the South line and 990 feet from the East line of the above described Section 20 to test all formations from the base of the San Andres formation through the Morrow formation. The proposed test well will be drilled to approximately 10,700 feet beneath the surface with the S/2 of the captioned Section 20 being dedicated to the well.

Mewbourne is seeking an exception to the well location requirements of Division Rule 104 B.(1)(a) and has applied with the Division for approval of an unorthodox gas well location as described above for all formations spaced on 320 acres.

Mewbourne wishes to drill its well at the proposed location as we feel it is necessary if we are to recover oil and gas reserves underlying our lease. We are also convinced that the distance from the proposed well location to other producers in the area is sufficient to insure no harmful effect on other producers.

Sincerely, MEWBOURNE OIL COMPANY au

D. Paul Haden Landman

:encl

<ul> <li>Complete items 1 and/or 2 for additional services.</li> <li>Complete items 3, an &amp; b.</li> <li>Print your name and bss on the reverse of this form so the return this card to you.</li> <li>Attach this form to the front of the mailpiece, or on the back does not permit.</li> <li>Write "Return Receipt Requested" on the mailpiece below the aris</li> <li>The Return Receipt will show to whom the article was delivered a delivered.</li> </ul>	if space 1. Addressee's Address
3. Article Addressed to: Mr. Hugh E. Hannagan P.O. Box 329 Roswell, NM 88201	4a. Article Number         4b. Service Type         Registered         Insured         Certified         COD         Express Mail         Return Receipt for Merchandise         7. Date of Delivery         4. 4. 94
5. Signature (Addressee) 6. Signature (Agent) Kank Baben	8. Addressee's Address (Only if requested and fee is paid)

500 W, TEXAS, SUITE 1020 MIDLAND, TEXAS 79701

> (915) 682-3715 FAX (915) 685-4170

March 30, 1994

CERTIFIED MAIL RETURN RECEIPT REQUESTED - P175 142 746

Baynard W. Malone, Trustee for Edna M. Swarz; U/W/O Ross L. Malone and Elizabeth A. Malone, and as Trustee for Jean A. Eaton U/W/O Ross L. Malone c/o P. O. Drawer 700 Roswell, New Mexico 88202-0700

Re: Illinois Camp "20" State #2 Application for Unorthodox Location Drilling Permit S/2 of Section 20, T18S, R28E Eddy County, New Mexico

Ladies and Gentlemen:

Mewbourne Oil Company (Mewbourne), as operator, proposes to drill the captioned well at a point located 1650 feet from the South line and 990 feet from the East line of the above described Section 20 to test all formations from the base of the San Andres formation through the Morrow formation. The proposed test well will be drilled to approximately 10,700 feet beneath the surface with the S/2 of the captioned Section 20 being dedicated to the well.

Mewbourne is seeking an exception to the well location requirements of Division Rule 104 B.(1)(a) and has applied with the Division for approval of an unorthodox gas well location as described above for all formations spaced on 320 acres.

Mewbourne wishes to drill its well at the proposed location as we feel it is necessary if we are to recover oil and gas reserves underlying our lease. We are also convinced that the distance from the proposed well location to other producers in the area is sufficient to insure no harmful effect on other producers.

Sincerely,

MEWBOURNE OIL COMPANY

D. Paul Haden Landman

:encl

side? SENDER: I also wish to receive the Complete items 1 and/or 2 for additional services. · Complete items 3, and § b. following vices (for an extra Return Receipt Service. the reverse · Print your name and au is on the reverse of this form so that we can fee): return this card to you. 1. Addressee's Address · Attach this form to the front of the mailpiece, or on the back if space does not permit. . Write "Return Receipt Requested" on the mailplece below the article number 2. C Restricted Delivery . The Return Receipt will show to whom the article was delivered and the date completed on Consult postmaster for fee. delivered. 3. Article Addressed to: 4a. Article Number D -5 746 1 Baynard W. Malone, Trustee 142 4b. Service Type for Edna M. Swarz; ujulo Ross using L. Halone ..... Certified Is your RETURN ADDRESS Express Meie C/0. P.O. BOX 700 Receip for Thank you for Roswell, NM BBaDa- 0700 7. Date of Lelivery 3 5. Signature (Addressee) 8. Addressed's Addres if. equ sted and fee is aid) 8820 6. Signature (Agent) PS Form 3811, December 1991 DOMESTIC RETURN RECEIPT +U.S. GPO: 1993-352-714 +

500 W, TEXAS, SUITE 1020 MIDLAND, TEXAS 79701

> (915) 682-3715 FAX (915) 685-4170

March 30, 1994

CERTIFIED MAIL RETURN RECEIPT REQUESTED - P175 142 829

Yates Drilling Company, Myco Industries, Inc. and Abo Petroleum Corporation 105 South Fourth Street Artesia, New Mexico 88210

Attn: Mr. Robert H. Bullock

Re: Illinois Camp "20" State #2 Application for Unorthodox Location Drilling Permit S/2 of Section 20, T18S, R28E Eddy County, New Mexico

Ladies and Gentlemen:

Mewbourne Oil Company (Mewbourne), as operator, proposes to drill the captioned well at a point located 1650 feet from the South line and 990 feet from the East line of the above described Section 20 to test all formations from the base of the San Andres formation through the Morrow formation. The proposed test well will be drilled to approximately 10,700 feet beneath the surface with the S/2 of the captioned Section 20 being dedicated to the well.

Mewbourne is seeking an exception to the well location requirements of Division Rule 104 B.(1)(a) and has applied with the Division for approval of an unorthodox gas well location as described above for all formations spaced on 320 acres.

Mewbourne wishes to drill its well at the proposed location as we feel it is necessary if we are to recover oil and gas reserves underlying our lease. We are also convinced that the distance from the proposed well location to other producers in the area is sufficient to insure no harmful effect on other producers.

Sincerely, MEWBOURNE OTL COMPANY

D. Paul Haden Landman

:encl

SENDER: • Complete items 1 and/or 2 for additional services. • Complete items 3, and 3 b. • Print your name and aus on the reverse of this form so t	ן also wish to rece following vices (for a	
<ul> <li>Attach this form to the front of the mailpiece, or on the back does not permit.</li> </ul>	1667.	fee): 1.
<ul> <li>Write "Return Receipt Requested" on the mailpiece below the a</li> <li>The Return Receipt will show to whom the article was delivered delivered.</li> </ul>	and the date	•
	Consult postmaster for f	ee.
Industries, Inc. and	P175 142 80	29
3. Article Addressed to Firme Co., 1900 Industries, Inc. and Abo Petro. Corp. Mr. Robert H. Bullock	b. Service Type Registered Insured Certified COD	
105 South Fourth Street Artesia, NM 88210	Express Mail Return Recu Merchandis	
105 South Fourth Street Artesia, NM 88210	1. Date of Delivery	
5. Signature (Addressee) 6. Signature (Agent)	8. Addressee's Address (Only if r and fee is paid)	equeste
6. Signature (Agent)		

.

---

500 W, TEXAS, SUITE 1020 MIDLAND, TEXAS 79701

> (915) 682-3715 FAX (915) 685-4170

March 30, 1994

CERTIFIED MAIL RETURN RECEIPT REQUESTED - P175 142 816

Robert K. Leonard Dan M. Leonard James S. Leonard Lisa L. Durbin P.O. Box 3422 Midland, Texas 79702

Re: Illinois Camp "20" State #2 Application for Unorthodox Location Drilling Permit S/2 of Section 20, T18S, R28E Eddy County, New Mexico

Ladies and Gentlemen:

Mewbourne Oil Company (Mewbourne), as operator, proposes to drill the captioned well at a point located 1650 feet from the South line and 990 feet from the East line of the above described Section 20 to test all formations from the base of the San Andres formation through the Morrow formation. The proposed test well will be drilled to approximately 10,700 feet beneath the surface with the S/2 of the captioned Section 20 being dedicated to the well.

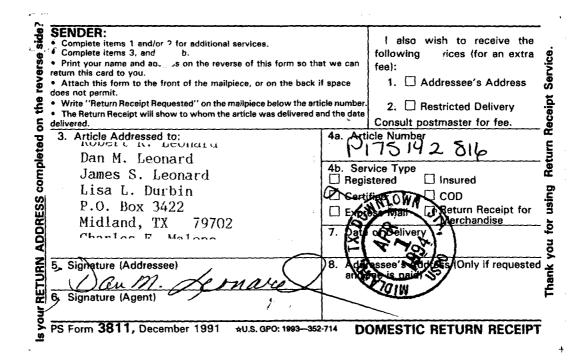
Mewbourne is seeking an exception to the well location requirements of Division Rule 104 B.(1)(a) and has applied with the Division for approval of an unorthodox gas well location as described above for all formations spaced on 320 acres.

Mewbourne wishes to drill its well at the proposed location as we feel it is necessary if we are to recover oil and gas reserves underlying our lease. We are also convinced that the distance from the proposed well location to other producers in the area is sufficient to insure no harmful effect on other producers.

Sincerely, MEWBOURNE QIL COMPANY AL

D. Paul Haden Landman

:encl



500 W, TEXAS, SUITE 1020 MIDLAND, TEXAS 79701

> (915) 682-3715 FAX (915) 685-4170

March 30, 1994

CERTIFIED MAIL RETURN RECEIPT REQUESTED - P175 142 826

Paul Slayton P.O. Box 2035 Roswell, New Mexico 88202

Re: Illinois Camp "20" State #2 Application for Unorthodox Location Drilling Permit S/2 of Section 20, T18S, R28E Eddy County, New Mexico

Ladies and Gentlemen:

Mewbourne Oil Company (Mewbourne), as operator, proposes to drill the captioned well at a point located 1650 feet from the South line and 990 feet from the East line of the above described Section 20 to test all formations from the base of the San Andres formation through the Morrow formation. The proposed test well will be drilled to approximately 10,700 feet beneath the surface with the S/2 of the captioned Section 20 being dedicated to the well.

Mewbourne is seeking an exception to the well location requirements of Division Rule 104 B.(1)(a) and has applied with the Division for approval of an unorthodox gas well location as described above for all formations spaced on 320 acres.

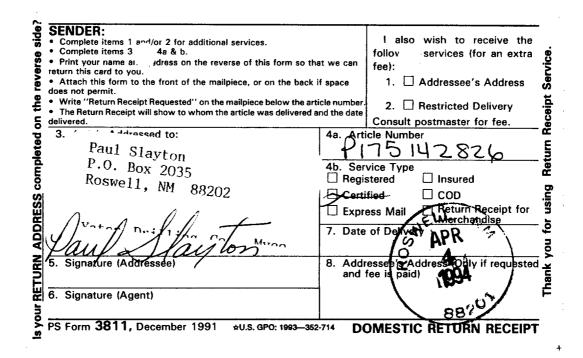
Mewbourne wishes to drill its well at the proposed location as we feel it is necessary if we are to recover oil and gas reserves underlying our lease. We are also convinced that the distance from the proposed well location to other producers in the area is sufficient to insure no harmful effect on other producers.

Sincerely,

MEWBOURNE\_OIL COMPANY

D. Paul Haden Landman

:encl



500 W, TEXAS, SUITE 1020 MIDLAND, TEXAS 79701

> (915) 682-3715 FAX (915) 685-4170

March 30, 1994

CERTIFIED MAIL RETURN RECEIPT REQUESTED - P175 142 825

Theodore P. White, Cheryl W. Derrick and Gretchen White P.O. Box 533 Roswell, New Mexico 88201

Re: Illinois Camp "20" State #2 Application for Unorthodox Location Drilling Permit S/2 of Section 20, T18S, R28E Eddy County, New Mexico

Ladies and Gentlemen:

Mewbourne Oil Company (Mewbourne), as operator, proposes to drill the captioned well at a point located 1650 feet from the South line and 990 feet from the East line of the above described Section 20 to test all formations from the base of the San Andres formation through the Morrow formation. The proposed test well will be drilled to approximately 10,700 feet beneath the surface with the S/2 of the captioned Section 20 being dedicated to the well.

Mewbourne is seeking an exception to the well location requirements of Division Rule 104 B.(1)(a) and has applied with the Division for approval of an unorthodox gas well location as described above for all formations spaced on 320 acres.

Mewbourne wishes to drill its well at the proposed location as we feel it is necessary if we are to recover oil and gas reserves underlying our lease. We are also convinced that the distance from the proposed well location to other producers in the area is sufficient to insure no harmful effect on other producers.

Sincerely, MEWBOURNE OIL COMPANY

D. Paul Haden Landman

:encl

<ul> <li>SENDER:</li> <li>Complete items 1 and/or 2 for additional services.</li> <li>Complete items 3, and 3 to.</li> <li>Print your name and a so the reverse of this form so the return this card to you.</li> <li>Attach this form to the front of the mailplace, or on the back does not permit.</li> <li>Write "Return Receipt Requested" on the mailplace below the art a The Return Receipt will show to whom the article was delivered.</li> </ul>	If space 1. Addressee's Address
3. Article Addressed to: Incourse F. WHILE, Cheryl W. Derrick and Gretchen White P.O. Box 533 Roswell, NM 88201	4a. Article Number         175       175         4b. Service Type         Registered       Insured         Certified       COD         Express Mail       Return Receipt for         7. Date of Delivery       APR         4       1
5. Stignature (Active See) 4. July 200 6. Signature (Agent) PS Form <b>3811</b> , December 1991 ±U.S. GPC: 1993-353	8. Addressee's Addressering if requested and fee is paid) 8820 2-714 DOMESTIC RETURN RECEIPT

-----

500 W, TEXAS, SUITE 1020 MIDLAND, TEXAS 79701

> (915) 682-3715 FAX (915) 685-4170

March 30, 1994

CERTIFIED MAIL RETURN RECEIPT REQUESTED - P175 142 824

T.T. Sanders P.O. Box 550 Roswell, New Mexico 88201

Re: Illinois Camp "20" State #2 Application for Unorthodox Location Drilling Permit S/2 of Section 20, T18S, R28E Eddy County, New Mexico

Ladies and Gentlemen:

Mewbourne Oil Company (Mewbourne), as operator, proposes to drill the captioned well at a point located 1650 feet from the South line and 990 feet from the East line of the above described Section 20 to test all formations from the base of the San Andres formation through the Morrow formation. The proposed test well will be drilled to approximately 10,700 feet beneath the surface with the S/2 of the captioned Section 20 being dedicated to the well.

Mewbourne is seeking an exception to the well location requirements of Division Rule 104 B.(1)(a) and has applied with the Division for approval of an unorthodox gas well location as described above for all formations spaced on 320 acres.

Mewbourne wishes to drill its well at the proposed location as we feel it is necessary if we are to recover oil and gas reserves underlying our lease. We are also convinced that the distance from the proposed well location to other producers in the area is sufficient to insure no harmful effect on other producers.

Sincerely,

MEWBOURNE OIL COMPANY 4

D. Paul Haden Landman

:encl

<

SENDER: Complete items 1 = ''or 2 for additional services. Complete items 3: 4a & b. Print your name an. Jdress on the reverse of this form so sturn this card to you. Attach this form to the front of the mailpiece, or on the ba oes not permit. Write ''Return Receipt Requested'' on the mailpiece below the The Return Receipt will show to whom the article was delivered.	ck if space 1. Addressee's Address at icle number. 2. Restricted Delivery ad and the date Consult postmaster for fee.
3. Article Addressed to: 1911. Gamaers P.O. Box 550 Roswell, NM 88201	4a. Article Number       P175       142       804       504         4b. Service Type       Registered       Insured       100       500         4b. Service Type       Registered       Insured       100       500         Certified       COD       COD       500         Express Mail       Return Receipt for Merchandise       100       500         7. Date of Delivery       400       400       100         400       400       400       100       100         100       100       100       100       100       100         100       100       100       100       100       100       100         100       100       100       100       100       100       100       100         100       100       100       100       100       100       100       100         100
5. Signature (Addressee) 6. Signature (Agent) CLCLE, WORNE PS Form <b>3811</b> , December 1991 ±U.S. GPO: 1993-	8. Addressee's Address (Only if requested and fee is paid) 352-714 DOMESTIC RETURN RECEIPT

~

~

500 W, TEXAS, SUITE 1020 MIDLAND, TEXAS 79701

> (915) 682-3715 FAX (915) 685-4170

March 30, 1994

CERTIFIED MAIL RETURN RECEIPT REQUESTED - P175 142 823

J. Phelps White, III and the Estate of J.P. White, Jr. P.O. Box 874 Roswell, New Mexico 88202

Re: Illinois Camp "20" State #2 Application for Unorthodox Location Drilling Permit S/2 of Section 20, T18S, R28E Eddy County, New Mexico

Ladies and Gentlemen:

Mewbourne Oil Company (Mewbourne), as operator, proposes to drill the captioned well at a point located 1650 feet from the South line and 990 feet from the East line of the above described Section 20 to test all formations from the base of the San Andres formation through the Morrow formation. The proposed test well will be drilled to approximately 10,700 feet beneath the surface with the S/2 of the captioned Section 20 being dedicated to the well.

Mewbourne is seeking an exception to the well location requirements of Division Rule 104 B.(1)(a) and has applied with the Division for approval of an unorthodox gas well location as described above for all formations spaced on 320 acres.

Mewbourne wishes to drill its well at the proposed location as we feel it is necessary if we are to recover oil and gas reserves underlying our lease. We are also convinced that the distance from the proposed well location to other producers in the area is sufficient to insure no harmful effect on other producers.

Sincerely, MEWBOURNE OIL COMPANY

D. Paul Haden Landman

encl

<ul> <li>Complete items 1 and/or 2 for additional services.</li> <li>Complete items 3 4a b</li> <li>Print your name a dress on the reverse of this form so 1</li> <li>return this card to you</li> </ul>	1 also wish to receive the         follov       services (for an extra         that we can       fee):         k if space       1.
<ul> <li>Attach this form to the front of the mailpiece, or on the back does not permit.</li> <li>Write "Return Receipt Requested" on the mailpiece below the a</li> <li>The Return Receipt will show to whom the article was delivered</li> </ul>	article number. 2. Restricted Delivery
5 delivered.	Consult postmaster for fee.
3. Article Addressed to: J. INCLOS MILLE, III and Est. of J.P. White, Jr. P.O. Box 874 Roswell, NM 88202	4d. All the Number P175 142 833 4b. Service Type Registered Insured Cortified COD Express Mail Return Receipt for Merchandise 7. Date of Delivery 4/4/94
5. Signature (Addressee) 6. Signature (Agent)	8. Addressee's Address (Only if requested and fee is paid)

·~·.

500 W, TEXAS, SUITE 1020 MIDLAND, TEXAS 79701

> (915) 682-3715 FAX (915) 685-4170

March 30, 1994

CERTIFIED MAIL RETURN RECEIPT REQUESTED - P175 142 815

New Mexico Western Minerals, Inc. P.O. Box 1738 Roswell, New Mexico 88201

Re: Illinois Camp "20" State #2 Application for Unorthodox Location Drilling Permit S/2 of Section 20, T18S, R28E Eddy County, New Mexico

Ladies and Gentlemen:

Mewbourne Oil Company (Mewbourne), as operator, proposes to drill the captioned well at a point located 1650 feet from the South line and 990 feet from the East line of the above described Section 20 to test all formations from the base of the San Andres formation through the Morrow formation. The proposed test well will be drilled to approximately 10,700 feet beneath the surface with the S/2 of the captioned Section 20 being dedicated to the well.

Mewbourne is seeking an exception to the well location requirements of Division Rule 104 B.(1)(a) and has applied with the Division for approval of an unorthodox gas well location as described above for all formations spaced on 320 acres.

Mewbourne wishes to drill its well at the proposed location as we feel it is necessary if we are to recover oil and gas reserves underlying our lease. We are also convinced that the distance from the proposed well location to other producers in the area is sufficient to insure no harmful effect on other producers.

Sincerely,

MEWBOURNE OIL COMPANY

D. Paul Haden Landman

:encl

• Complete items 1 and/or 2 for additional services.		I also wish to receive the
<ul> <li>Complete items 3, and % b.</li> <li>Print your name and a so on the reverse of this form so</li> </ul>	AL	following vices (for an extra
return this card to you.	1	fee):
<ul> <li>Attach this form to the front of the mailpiece, or on the bac does not permit.</li> </ul>	ck if space	1. 🛄 Addressee's Address
Write "Return Receipt Requested" on the mailpiece below the		2. 🗌 Restricted Delivery
<ul> <li>The Return Receipt will show to whom the article was delivered delivered.</li> </ul>		Consult postmaster for fee.
3. Article Addressed to:		le Number
	PF	15 142 815
NM Western Minerals, Inc.	4b. Servi	
P.O. Box 1738	Regist	
Roswell, NM 88201	Certifi	ed 🛛 COD
·····	Expres	ss Mail Return Receipt for Merchandise
	7. Date of	G APR
5. Signature (Addressee)		ssee's Aduress (Only il requested
6. Signature (Agent)	-1 \	1894
halt & place		

 $\widehat{\phantom{a}}$ 

500 W, TEXAS, SUITE 1020 MIDLAND, TEXAS 79701

> (915) 682-3715 FAX (915) 685-4170

March 30, 1994

CERTIFIED MAIL RETURN RECEIPT REQUESTED - P175 142 814

Read & Stevens, Inc. P.O. Box 1518 Roswell, New Mexico 88202-1518

Attn: Mr. Bob Watson

Re: Illinois Camp "20" State #2 Application for Unorthodox Location Drilling Permit S/2 of Section 20, T18S, R28E Eddy County, New Mexico

Ladies and Gentlemen:

Mewbourne Oil Company (Mewbourne), as operator, proposes to drill the captioned well at a point located 1650 feet from the South line and 990 feet from the East line of the above described Section 20 to test all formations from the base of the San Andres formation through the Morrow formation. The proposed test well will be drilled to approximately 10,700 feet beneath the surface with the S/2 of the captioned Section 20 being dedicated to the well.

Mewbourne is seeking an exception to the well location requirements of Division Rule 104 B.(1)(a) and has applied with the Division for approval of an unorthodox gas well location as described above for all formations spaced on 320 acres.

Mewbourne wishes to drill its well at the proposed location as we feel it is necessary if we are to recover oil and gas reserves underlying our lease. We are also convinced that the distance from the proposed well location to other producers in the area is sufficient to insure no harmful effect on other producers.

Sincerely, MEWBOURNE OIL COMPANY

D. Paul Haden Landman

:encl

<ul> <li>Complete items 1 and/or 2 for additional services.</li> </ul>	I also wish to receive the
• Complete items 3, an & b.	followin <sup>,</sup> vices (for an extra g
<ul> <li>Print your name and a ss on the reverse of this form s return this card to you.</li> </ul>	ack if space 1. Addressee's Address
<ul> <li>Attach this form to the front of the mailpiece, or on the b does not permit.</li> </ul>	
Write "Return Receipt Requested" on the mailpiece below th	e article number. 2. 🗌 Restricted Delivery
<ul> <li>The Return Receipt will show to whom the article was delive delivered.</li> </ul>	e article number. 2.
3. Article Addressed to:	4a. Article Number
Neau & olevens, line,	P 175 142 814
P.O. Box 1518	
	4b. Service Type
Roswell, NM 88202-1518	COD E
Attn: Mr. Bob Watson	Express Man EL Bettern Receipt for
Attn: Mr. Bob Watson	7. Date & Deliver PR
5. Signature (Addressee)	8. Addressee's Address (Only i) requested and fee is pain yet
6. Sigpature (Agent)	
Such a Such	88201

-

~~.

500 W, TEXAS, SUITE 1020 MIDLAND, TEXAS 79701

> (915) 682-3715 FAX (915) 685-4170

March 30, 1994

CERTIFIED MAIL RETURN RECEIPT REQUESTED - P175 142 817

Western Reserves Oil Co. P.O. box 993 Midland, Texas 79702-0993

Re: Illinois Camp "20" State #2 Application for Unorthodox Location Drilling Permit S/2 of Section 20, T18S, R28E Eddy County, New Mexico

Ladies and Gentlemen:

Mewbourne Oil Company (Mewbourne), as operator, proposes to drill the captioned well at a point located 1650 feet from the South line and 990 feet from the East line of the above described Section 20 to test all formations from the base of the San Andres formation through the Morrow formation. The proposed test well will be drilled to approximately 10,700 feet beneath the surface with the S/2 of the captioned Section 20 being dedicated to the well.

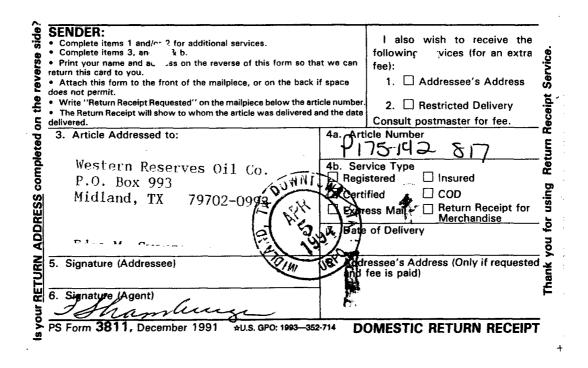
Mewbourne is seeking an exception to the well location requirements of Division Rule 104 B.(1)(a) and has applied with the Division for approval of an unorthodox gas well location as described above for all formations spaced on 320 acres.

Mewbourne wishes to drill its well at the proposed location as we feel it is necessary if we are to recover oil and gas reserves underlying our lease. We are also convinced that the distance from the proposed well location to other producers in the area is sufficient to insure no harmful effect on other producers.

Sincerely, MEWBOURNE OIL COMPANY

D. Paul Haden Landman

:encl



500 W, TEXAS, SUITE 1020 MIDLAND, TEXAS 79701

> (915) 682-3715 FAX (915) 685-4170

March 30, 1994

CERTIFIED MAIL RETURN RECEIPT REQUESTED - P175 142 818

Earl L. Malone, M.D. 2501 Cortez Court Roswell, New Mexico 88201

Re: Illinois Camp "20" State #2 Application for Unorthodox Location Drilling Permit S/2 of Section 20, T18S, R28E Eddy County, New Mexico

Ladies and Gentlemen:

Mewbourne Oil Company (Mewbourne), as operator, proposes to drill the captioned well at a point located 1650 feet from the South line and 990 feet from the East line of the above described Section 20 to test all formations from the base of the San Andres formation through the Morrow formation. The proposed test well will be drilled to approximately 10,700 feet beneath the surface with the S/2 of the captioned Section 20 being dedicated to the well.

Mewbourne is seeking an exception to the well location requirements of Division Rule 104 B.(1)(a) and has applied with the Division for approval of an unorthodox gas well location as described above for all formations spaced on 320 acres.

Mewbourne wishes to drill its well at the proposed location as we feel it is necessary if we are to recover oil and gas reserves underlying our lease. We are also convinced that the distance from the proposed well location to other producers in the area is sufficient to insure no harmful effect on other producers.

Sincerely,

MEWBOURNE OIL COMPANY u

D. Paul Haden Landman

:encl

<ul> <li>SENDER:</li> <li>Complete items 1 and/or 2 for additional services.</li> <li>Complete items 3, and 't b.</li> <li>Print your name and at 's on the reverse of this form so the return this card to you.</li> <li>Attach this form to the front of the mailpiece, or on the back if the target participant of the mailpiece.</li> </ul>		
<ul> <li>Artach this form to the none of the manpiece, of on the back of does not permit.</li> <li>Write "Return Receipt Requested" on the mailpiece below the article "The Return Receipt will show to whom the article was delivered a delivered.</li> </ul>	cle number. 2. Bestricted Delivery	
3. Article Addressed to: Earl L. Malone, M.D. 2501 Cortez Court	4a. Article Number	
Roswell, NM 88201	P 175 142 518 4b. Service Type Registered Insured Certified COD Express Mail Return Receipt for Merchandise 7. Date of Delivery W 4-1-94	
PS Form <b>3811</b> , December 1991 #U.S. GPO: 1993-352	8. Addressee's Address (Only if requested , and fee is paid)	

· · · ·