### JAMES BRUCE

ATTORNEY AT LAW

POST OFFICE BOX 1056 SANT'A FE. NEW MEXICO 87504

3304 CAMINO LISA HYDE PARK ESTATES SANTA FE, NEW MEXICO 87501

(505) 982-2043 (505) 982-2151 (FAX)

October 5, 2001

### 01 OCT -5 PH 2:53

A CORD R WW

### Hand Delivered

Lori Wrotenbery Cil Conservation Commission 1220 South St. Francis Drive Santa Fe, New Mexico 87505

> Case Nos. 12535, 12567, 12569, and 12590 de novo, and Case No. 12738 (Ocean Energy Resources, Inc./Yates Petroleum Corporation)

Hearing scheduled for October 12, 2001

Dear Ms. Wrotenbery:

Enclosed are (1) five copies of Ocean's pre-hearing statement, and (2) five sets of Ocean's exhibits. Please note that Ocean's exhibits 8 and 9 are missing from the exhibit packages. Those are being overnighted to me and will be submitted Tuesday morning.

Very truly yours,

ames Bruce

Attorney for Ocean Energy Resources, Inc.

cc: William F. Carr

### STATE OF NEW MEXICO ENERGY, MINERALS AND NATURAL RESOURCES DEPARTMENT OIL CONSERVATION COMMISSION UT OCT -5 FI 2:53

IN THE MATTER OF THE HEARINGS CALLED BY THE OIL CONSERVATION COMMISSION FOR THE PURPOSE OF CONSIDERING:

APPLICATION OF OCEAN ENERGY RESOURCES, INC. FOR COMPULSORY POOLING AND FOUR NON-STANDARD OIL AND GAS SPACING AND PRORATION UNITS, LEA COUNTY, NEW MEXICO. Case No. 12,535

APPLICATION OF OCEAN ENERGY RESOURCES, INC. FOR COMPULSORY POOLING AND FOUR NON-STANDARD OIL AND GAS SPACING AND PRORATION UNITS, LEA COUNTY, NEW MEXICO. Case No. 12,567

APPLICATION OF YATES PETROLEUM CORPORATION FOR COMPULSORY POOLING AND THREE NON-STANDARD OIL AND GAS SPACING AND PRORATION UNITS, LEA COUNTY, NEW MEXICO.

Case No. 12,569

APPLICATION OF YATES PETROLEUM CORPORATION FOR COMPULSORY POOLING AND THREE NON-STANDARD OIL AND GAS SPACING AND PRORATION UNITS, LEA COUNTY, NEW MEXICO. Case No. 12,590

APPLICATION OF YATES PETROLEUM CORPORATION FOR TWO NON-STANDARD OIL AND GAS SPACING AND PRORATION UNITS, LEA COUNTY, NEW MEXICO. Case No. 12,738

(713) 265-6897

### PRE-HEARING STATEMENT

This pre-hearing statement is submitted by Ocean Energy Resources, Inc. as required by the Oil Conservation Commission.

### APPEARANCES

APPLICANT Ocean Energy Resources, Inc. Suite 1600 1001 Fannin Houston, Texas 77002 Attention: Derold Maney

APPLICANT'S ATTORNEY James Bruce Post Office Box 1056 Santa Fe, New Mexico 87504 (505) 982-2043

OPPONENT Yates Petroleum Corporation OPPONENT'S ATTORNEY William F. Carr

### STATEMENT OF THE CASE

### APPLICANT

Ocean Energy Resources, Inc. ("Ocean") seeks an order pooling all mineral interests from the surface to the base of the Mississippian formation underlying Lots 1-8 of irregular Section 3, Township 16 South, Range 35 East, NMPM, and in the following manner:

- (a) Lots 1-8 to form a non-standard 355.80-acre gas spacing and proration unit for any formations and/or pools developed on 320-acre spacing;
- (b) Lots 3-6 to form a non-standard 177.21-acre gas spacing and proration unit for any formations and/or pools developed on 160-acre spacing;
- (c) Lots 3 and 4 to form a non-standard 97.21-acre oil spacing and proration unit for any formations and/or pools developed on 80-acre spacing; and
- (d) Lot 3 to form a non-standard 48.78-acre oil spacing and proration unit for any formations and/or pools developed on 40-acre spacing.

The units are to be dedicated to Ocean's Townsend State Com. Well No. 10, to be located at an orthodox well location in Lot 3 of Section 3. (Ocean's original proposal was for a well located in Lot 4 of Section 3.)

There are four primary issues in these consolidated matters:

- (1) <u>Well location</u>: Well location depends on geology. Ocean's evidence (seismic and well control) will prove that the "NW%" (Lots 3-6) of Section 3 is the best location for the initial well in the unit.
- (2) Operatorship: Ocean's proposed well is located on a tract in which it owns over 80% of the working interest. Therefore, if Ocean's location is chosen, Ocean should be named operator.
- (3) Good faith negotiations: (a) Ocean began negotiating with Yates and the other interest owners to obtain their voluntary joinder in a well in June 2000. Yates did not even send a well proposal to interest owners until after it filed its pooling application in December 2000; and (b) Ocean continued to negotiate with Yates after entry of the Division's order, including with respect to the well location. In August 2001 the parties reached agreement on a compromise well location in Lot 3 of Section 3. However, Yates then insisted that it operate the well, even though Ocean owns over 80% of the working interest in Lots 3-6 of Section 3. When

agreement was not reached on this issue, Yates filed its non-standard unit application (Case No. 12,738).

(4) Yates' request for two non-standard units: Yates has requested (a) a non-standard unit comprised of Lots 1, 2, 7, and 8, in which it owns 100% of the working interest, and (b) a non-standard unit comprised of Lots 3-6, in which Ocean owns over 80% of the working interest. Ocean opposes the non-standard unit application. Well spacing remains 320 acres, and non-standard units should be rarely approved by the Division and the Commission. If the Commission grants Yates' application in this case, based simply on ownership issues, then numerous such applications will be filed with the Division in the future. Such a policy could also adversely affect future drilling practices.

### **OPPONENT**

### PROPOSED EVIDENCE

### APPLICANT

<u>WITNESSES</u> Derold Maney (landman)	EST. TIME 20 min.	EXHIBITS seven
Frank Messa (geologist)	15 min.	two
Robert Silver (geophysicist)	20 min.	four

### **OPPONENT**

<u>WITNESSES</u> <u>EST. TIME</u> <u>EXHIBITS</u>

### PROCEDURAL MATTERS

Ocean requests that all cases be consolidated for hearing.

Respectfully submitted,

James Bruce

Post Office Box 1056

Santa Fe, New Mexico 87504

(505) 982-2043

Attorney for Ocean Energy Resources, Inc.

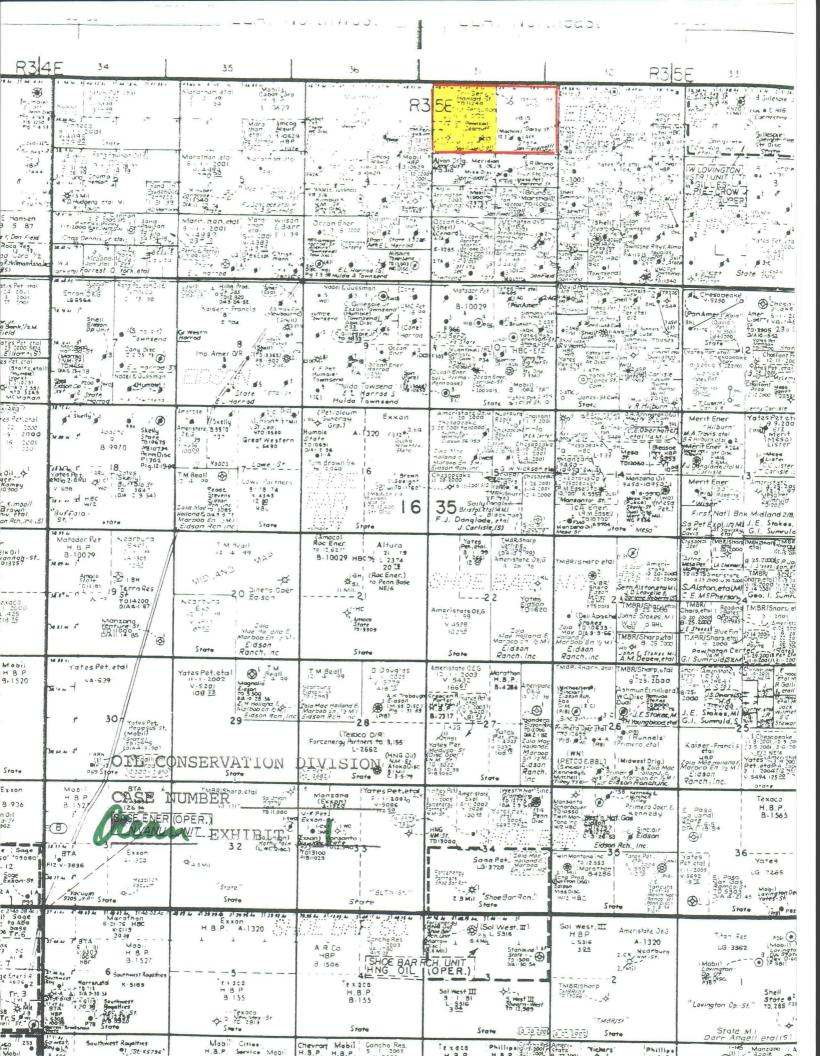
### CERTIFICATE OF SERVICE

I hereby certify that a copy of the foregoing Pre-Hearing Statement was served upon the following counsel this 576 day of October, 2001 in the manner noted below:

By U.S. Mail
William F. Carr
Holland & Hart LLP and Campbell & Carr
Post Office Box 2208
Santa Fe, New Mexico 87504

By Hand Delivery
Stephen C. Ross
Oil Conservation Commission
120 South St. Francis Drive
Santa Fe, New Mexico 87505

James Drace



### OCEAN ENERGY RESOURCES, INC. EXHIBIT 2 CASE NOS. 12535 AND 12567

<u>Owner</u>	<u>Lands</u>	Interest in Well Unit
Ocean Energy Resources, Inc.	Lots 3-6	41.072056%
Yates Petroleum Corporation Yates Drilling Company Abo Petroleum Corporation Myco Industries, Inc.	Lots 1, 2, 7, 8	35.135750% 5.019393% 5.019393% 5.019393% 50.193929%
David H. Arrington Oil & Gas Inc.	Lots 3-6	5.331300%
Tom R. Cone (Unleased)	Lot 3-6	1/5 x 11/384
Marilyn Cone, Trustee Of the D.C. Trust (Unleased) LWJ Partnership (Unleased) Kenneth G. Cone (Unleased) Kenneth G. Cone, Trustee Of the Kenneth G. Cone Children's Trust U/W/O	Lots 3, 4, 6 <sup>1</sup> Lots 3, 4, 6 Lot 3-6	1/5 x 11/384 1/5 x 11/384 1/5 x 11/384
Kathleen Cone (Unleased) Clifford Cone (Unleased) Clifford Cone, Trustee of the Clifford Cone Family Trust U/W/O	Lot 3-6 Lots 3, 4, 6	1/5 x 11/384 1/5 x 11/384
Kathleen Cone (Unleased) The Long Trusts (Unleased) The Blanco Company (Unleased) Keith Pratt Daniels (Unleased) Lynda Pratt Rast (Unleased)	Lots 3, 4, 6 Lot 5 Lot 5 Lot 5 Lot 5	1/5 x 11/384 4/5 x 11/384 1/16 1/32 1/32 3.402715%

Total: 100.000000%

Sonic Oil & Gas, L.P. (Unleased) Lots 3-6 4/5 x 11/384 (Wolfcamp formation only)

<sup>&</sup>lt;sup>1</sup>The interests of Marilyn Cone, Trustee, LWJ Partnership, Clifford Cone, and Clifford Cone, Trustee in Lots 3-6 cover all depths except the Wolfcamp formation.

 $<sup>\,^2{\</sup>rm The}$  interest of The Long Trusts in Lot 5 covers all depths except the Wolfcamp formation.

May 31, 2000



David H. Arrington Oil & Gas, Inc. P.O. Box 2071 Midland, Texas 79702

Attn: Mr. David H. Arrington

Re: Proposed 12,950' Morrow Test Well Townsend St. COM #10 Well 660' FWL and 800' FNL Section 3, T16S, R35E Lea County, New Mexico

OIL	CONS	ERVATION	DIVISION
CASI	E NUM	BER	
a	an	EXHIBIT	3 A

Dear Mr. Arrington:

Ocean Energy Resources, Inc. hereby proposes to drill at 12,950' Morrow Test at a location 660' FWL and 800' FNL of Section 3, T16S, R35E, Lea County, New Mexico. If the well is successfully completed in the Morrow formation, a 320-acre proration unit consisting of the N/3 of said Section 3 would be established. Based upon our most current title information, David H. Arrington Oil & Gas, Inc. (DHA) appears to own leasehold interest in the NW/4 of said Section 3. Please advise if this is incorrect.

Ocean respectfully requests that DHA either participate for its proportionate interest in the proposed well, or in the alternative, grant Ocean a term assignment covering all of DHA interest in the NW/4 of Section 3, T16S, R35E, Lea County, New Mexico, based upon the following general terms:

- 1. \$100.00 per mineral acre
- 2. One year primary term
- 3. Your reservation of a proportionally reduced overriding royalty interest equal to the difference between 20% and existing lease burdens

Enclosed for your review and execution are two (2) copies of the AFE for the above captioned well. You will be provided an operating agreement covering the N/3 of said Section 3 within the next few days. Should DHA elect to participate in the proposed well, please execute and return one (1) copy of this letter, one (1) AFE well cost estimate, and one (1) copy of the Operating Agreement. Also, please provide your well information requirements and the names of personnel to receive reports. Should DHA elect to grant

Proposed 12,950' Morrow = st Well May 31, 2000 Page 2

Ocean a term assignment, please make the appropriate election in the space provided below, and return one (1) fully executed copy of this letter to the undersigned. Upon receipt of your election a term assignment will be prepared and forwarded for your execution, along with a draft for the appropriate bonus amount.

Thanks for your consideration of this proposal, and if you have any questions please call me at (713) 265-6897.

Yours very truly,

OCEAN ENERGY RESOURCES, INC., a subsidiary of OCEAN ENERGY, INC.

**Derold Maney** 

Senior Staff Landman

	DAVID H. ARRINGTON OIL & GAS, INC.  ELECTS TO PARTICIPATE in the Townsend St. COM #10 Well
	DAVID H. ARRINGTON OIL & GAS, INC. ELECTS NOT TO PARTICIPATE in the Townsend St. COM #10 Well
By: Title: Date:	· · · · · · · · · · · · · · · · · · ·
	DAVID H. ARRINGTON OIL & GAS, INC., hereby elects to grant Ocean Energy Resources, Inc. a term assignment covering Yates interest in the NE/4 of Section 3, T16S R35E, Lea County, New Mexico based upon the above mentioned terms.
By: Title: Date:	

May 31, 2000



Yates Petroleum Corporation Yates Drilling Company Abo Petroleum Corporation Myco Industries, Inc. 105 S. Fourth Street Artesia, New Mexico 88210—2118

Attn: Mr. Robert Bullock

Re: Proposed 12,950' Morrow Test Well Townsend St. COM #10 Well 660' FWL and 800' FNL Section 3, T16S, R35E Lea County, New Mexico

Dear Mr. Arrington:

Ocean Energy Resources, Inc. hereby proposes to drill at 12,950' Morrow Test at a location 660' FWL and 800' FNL of Section 3, T16S, R35E, Lea County, New Mexico. If the well is successfully completed in the Morrow formation, a 320-acre proration unit consisting of the N/3 of said Section 3 would be established. Based upon our most current title information, Yates Petroleum Corporation et al (Yates) appears to own leasehold interest in the NE/4 of said Section 3. Please advise if this is incorrect.

Ocean respectfully requests that Yates either participate for its proportionate interest in the proposed well, or in the alternative grant Ocean a term assignment covering all of Yates's interest in the NE/4 of Section 3, T16S, R35E, Lea County, New Mexico, based upon the following general terms:

- 1. \$100.00 per mineral acre
- 2. One year primary term
- 3. Your reservation of a proportionally reduced overriding royalty interest equal to the difference between 20% and existing lease burdens

Enclosed for your review and execution are two (2) copies of the AFE for the above captioned well. You will be provided an operating agreement covering the N/3 of said Section 3 within the next few days. Should Yates elect to participate in the proposed well, please execute and return one (1) copy of this letter, one (1) AFE well cost estimate, and one (1) copy of the Operating Agreement. Also, please provide your well information requirements and the names of personnel to receive reports. Should Yates elect to grant Ocean a term assignment, please make the appropriate election in the space provided

Proposed 12,950' Morrow Test Well May 31, 2000 Page 2

below, and return one (1) fully executed copy of this letter to the undersigned. Upon receipt of your election a term assignment will be prepared and forwarded for your execution, along with a draft for the appropriate bonus amount.

Thanks for your consideration of this proposal, and if you have any questions please call me at (713) 265-6897.

Yours very truly,

OCEAN ENERGY RESOURCES, INC., a subsidiary of OCEAN ENERGY, INC.

**Derold Maney** 

Senior Staff Landman

	YATES PETROLEUM CORPORATION ELECTS TO PARTICIPATE in the Townsend St. COM #10 Well
	YATES PETROLEUM CORPORATION ELECTS NOT TO PARTICIPATE in the Townsend St. COM #10 Well
By: Title: Date:	
	YATES PETROLEUM CORPORATION, hereby elects to grant Ocean Energy Resources, Inc. a term assignment covering Yates interest in the NE/4 of Section 3, T16S R35E, Lea County, New Mexico based upon the above mentioned terms.
By: Title:	



June 26, 2000

Yates Petroleum Corporation Yates Drilling Company Abo Petroleum Corporation Myco Industries, Inc. 105 S. Fourth Street Artesia. New Mexico 88210-2118 David H. Arrington Oil & Gas, Inc. P.O. Box 2071 Midland, TX 79702

Attn: David H. Arrington

Attn: Mr. Robert Bullock

Re: Townsend State Com #10 Well

Section 3, T16S, R35E Lea County, New Mexico

### Gentlemen:

Enclosed for your review is a copy of the proposed Operating Agreement covering the above referenced well. Please review the Agreement and advise weather or not it is acceptable.

Ocean is interested in drilling this well as soon as possible. Therefore, your prompt attention in this matter is greatly appreciated.

If you have any questions or comments, please give me a call at (713) 265-6897.

Yours very truly,

OCEAN ENERGY RESOURCES, INC., a subsidiary of OCEAN ENERGY, INC.

Deroid Maney

Senior Staff Landman

Enclosure

Area Code: 915 Phone: 682-6685 Fax: 682-4139

September 29, 2000

### CERTIFIED MAIL RETURN RECEIPT REQUESTED: 3093 220 0005 183602

Ocean Energy Resources, Inc. Attn: Mr. Derold Maney 1001 Fannin, Suite 1600 Houston, TX 77002

Re:

B.B. Skunk State Com #1 Well 660' FNL and 1980' FWL Section 3, T16S, R35E Lea County, NM Our North, North Airport

Ladies and Gentlemen:

David H. Arrington Oil & Gas, Inc., PO Box 2071, Midland, Texas 79702 hereby proposes the drilling of the captioned well at the location referenced above to test the Mississippian formations. This well will be drilled to an approximate depth of 13,100'. You will find enclosed an AFE for the drilling and completion of this well which sets forth the anticipated costs. We intend to commit Lots 1,2,3,4,5,6,7,and 8 (being the N/2) of said Section 3 to the spacing unit for this well.

In the event you should desire to participate in the drilling of this test well, please so indicate by signing and returning one copy of the AFE to my attention as soon as possible. In the event you should elect to participate, we will forward for your review and execution a Joint Operating Agreement.

In the alternative, in the event you should wish to not participate in this test well, we would request that you grant a term assignment of your interest in your leasehold position in the in this proposed spacing unit, pursuant to the following terms and conditions: (i) \$100.00 per acre bonus, (ii) deliver an 80% NRI, retaining as an ORRI the difference if any between 20% and current leasehold burdens, and (iii) one (1) year primary term.

Should there be any questions or comments regarding this matter, please advise.

Yours very truly,

DAVID H. ARRINGTON OIL & GAS, INC.

Enclosure

### CAMPBELL, CARR, BERGE 8 SHERIDAN, P.A.

LAWYERS

MICHAEL B. CAMPBELL
WILLIAM F. CARR
BRADFORD C. BERGE
MARK F. SHERIDAN
MICHAEL H. FELDEWERT
TANYA M. TRUJILLO
ROBERT J. SUTPHIN. JR.
JACK M. CAMPBELL

1916-1999

December 21, 2000

JEFFERSON PLACE
SUITE I - IIO NORTH GUADALUPE
POST OFFICE BOX 2208
SANTA FE, NEW MEXICO 87504-2208

TELEPHONE: (505) 988-442!
FACSIMILE: (505) 983-6043
E-MAIL: law@westofpecos.com

12-28-00

### CERTIFIED MAIL RETURN RECEIPT REQUESTED

TO: AFFECTED INTEREST OWNERS

Re: Application of Yates Petroleum Corporation for compulsory pooling and three non-

standard oil and gas spacing and proration units, Lea County, New Mexico.

### Ladies and Gentlemen:

This letter is to advise you that Yates Petroleum Corporation has filed the enclosed application with the New Mexico Oil Conservation Division seeking the compulsory pooling of certain spacing and proration units in Lots 1 through 8 of Irregular Section 3, Township 16 South, Range 35 East, NMPM, Lea County, New Mexico. Said units will be dedicated to a well which Yates Petroleum Corporation proposes to drill at a standard location 660 feet from the North and East lines of said Section 3 to test all formations from the surface to the base of the Morrow formation.

This application has been set for hearing before a Division Examiner on January 11, 2001. You are not required to attend this hearing, but as an owner of an interest that may be affected by this application, you may appear and present testimony. Failure to appear at that time and become a party of record will preclude you from challenging the matter at a later date.

Parties appearing in cases are required by Division Rule 1208.B to file a Prehearing Statement three days in advance of a scheduled hearing. This statement must include: the names of the parties and their attorneys; a concise statement of the case; the names of all witnesses the party will call to testify at the hearing; the approximate time the party will need to present its case; and identification of any procedural matters that are to be resolved prior to the hearing.

very nuly yours.

William F. Carr

ATTORNEY FOR YATES

PETROLEUM CORPORATION

Enc.

MARTIN YATES, III 1912 - 1985 FRANK W. YATES 1936 - 1986



CORPORATION

PEYTO EXECUTIVE STRENDY G.

105 SOUTH FOURTH STREET

ARTESIA, NEW MEXICO 88210-2118

TELEPHONE (505) 748-1471

CHAIRMAN OF THE BOARD
JOHN A. YATES
PRESIDENT
PEYTON YATES
EXECUTIVE VICE PRESIDENT
RANDY G. PATTERSON
SECRETARY
DENNIS G. KINSEY
TREASURER

S. P. YATES

December 27, 2000

Working Interest Owners Addressee List Attached TOTAL STATE OF THE TOTAL OF THE

Via Certified Mail

Re:

AFE

Daisy AFS St #2

Township 16 South, Range 35 East Section 3: 660' FNL & 660' FEL

Lea County, New Mexico

Ladies and Gentlemen:

Please find enclosed our AFE proposing the drilling of the captioned well to test the Morrow/Mississippian formation at approximately 13,100'.

The proposed proration unit located in irregular Section 3 is Lots 1 through 8 which forms a non-standard 355.80 acre spacing unit.

We will forward our Joint Operating Agreement for your review as soon as you have indicated your desire to participate in this proposed test.

Please call me at (505) 748-4351 if you have any questions regarding this proposal.

Thank you.

Very truly yours,

YATES PETROLEUM CORPORATION

Robert Bullock Landman

RB:bn

### DAISY AFS ST #2 ADDRESSEE LIST

Tom R. Cone PO Box 778 Jay, OK 74346

Marilyn Cone, Trustee of the D.C. Trust PO Drawer 1629 Lovington, NM 88260

Keith Pratt Daniels PO Box 190766 Dallas, TX 75219

The Long Trusts PO Box 3096 Kilgore, TX 75663

David H. Arrington Oil & Gas, Inc. 214 West Texas, Suite 400 Midland, TX 79701 Kenneth G. Cone PO Box 11310 Midland, TX 79702

Clifford Cone PO Drawer 1629 Lovington, NM 88260

Lynda Pratt Rast 1202 Marlee Lane Arlington, TX 76014

LWJ Partnership PO Box 64244 Lubbock, TX 79424 Kenneth G. Cone, Trustee Kenneth G. Cone Children's Trust PO Box 11310 Midland TX 79702

Clifford Cone, Trustee of the Clifford Cone Family Trust U/W/O Kathleen Cone PO Drawer 1629 Lovington, NM 88260

Phillip L. White The Blanco Company PO Box 2168 Santa FE, NM 87504-2168

Ocean Energy Resources, Inc. 1001 Fannin, Suite 1600 Houston, TX 77002-6794

Yates Petroleum Corporation Yates Drilling Company Abo Petroleum Corporation Myco Industries, Inc. 105 South Fourth Street Artesia, NM 88210

September 27, 2000

Mr. Tom R. Cone Post Office Box 778 Jay, Oklahoma 74346

Re: Oil and Gas Lease Acquisition,
Lots 3, 4, 5, of Section 3-All Depths
Lot 6 of Section 3-All Depths, Save & Except
The Depths between 10,394 feet and 10,442 feet
T-16-S, R-35-E, N.M.P.M., Lea County, New Mexico
Containing 177.21 gross acres
And 1.015266 net acres, more or less

Dear Mr. Cone:

By virtue of my letter of September 27, 2000 (see copy attached), I mailed you the oil and gas lease covering the captioned lands. In addition, I said I would mail you a check in the amount of \$152.19 representing the bonus consideration due upon receipt of the lease.

Since, the present plans our to drill a well at a location on the captioned lands early next year, I have enclosed my check in the amount \$152.19 representing the bonus consideration due for the two (2) year paid up oil and gas lease.

Please forward the fully executed lease to me at the captioned address as soon as possible. Should you have any questions, please call me at the captioned phone number. Thank you for your prompt attention to this matter.

Yours truly,

Blaine Hess

Bh/arh Enclosure

OIL CONSERVATION	DIVISION
CASE NUMBER	<u>.</u>
Ocean EXHIBIT	3B

September 12, 2000

Ms. Marilyn Cone, Trustee of the D.C. Trust Post Office Drawer 1629 Lovington, New Mexico 88260

Re: Oil and Gas Lease Offering,
Lots 3, 4, 6 of Section 3, All Depths,
Save & Except the depths between
10,394 feet and 10,442 feet
T-16-S, R-35-E, N.M.P.M.,
Lea County, New Mexico
Containing 137.21 gross acres
And .786099 net acres, more or less

Dear Ms. Cone:

We are completing our acquisition of oil and gas leases covering the captioned lands. In this respect, we submit an offer to lease your mineral interest in the captioned lands of \$150.00 per net mineral acre bonus consideration for a two (2) year oil and gas lease that provides for a one-quarter (1/4th) royalty interest on production.

Please consider this proposal as we are anxious to finalize our plans for this project. Please contact me at the above phone number to discuss this proposal. Thank you.

Yours truly,

Blaine Hess

September 12, 2000

LWJ Partnership Post Office Box 64244 Lubbock, Texas 79424

Re: Oil and Gas Lease Offering,
Lots 3, 4, 6 of Section 3, All Depths,
Save & Except the depths between
10,394 feet and 10,442 feet
T-16-S, R-35-E, N.M.P.M.,
Lea County, New Mexico
Containing 137.21 gross acres
And .786099 net acres, more or less

### Gentlemen:

We are completing our acquisition of oil and gas leases covering the captioned lands. In this respect, we submit an offer to lease your mineral interest in the captioned lands of \$150.00 per net mineral acre bonus consideration for a two (2) year oil and gas lease that provides for a one-quarter (1/4th) royalty interest on production.

Please consider this proposal as we are anxious to finalize our plans for this project. Please contact me at the above phone number to discuss this proposal. Thank you.

Yours truly,

Blaine Hess

September 12, 2000

Mr. Kenneth G. Cone Post Office Box 11310 Midland, Texas 79702

Re: Oil and Gas Lease Offering,
Lots 3, 4, 5, of Section 3-All Depths
Lot 6 of Section 3-All Depths, Save & Except
The Depths between 10,394 feet and 10,442 feet.
T-16-S, R-35-E, N.M.P.M., Lea County, New Mexico
Containing 177.21 gross acres
And 1.015266 net acres, more or less

Dear Mr. Cone:

We are completing our acquisition of oil and gas leases covering the captioned lands. In this respect, our plans are to drill a Morrow Test well at a location on the captioned lands.

Therefore, we submit an offer to lease your mineral interest in the captioned lands of \$150.00 per net mineral acre bonus consideration for a two (2) year oil and gas lease that provides for a one-quarter (1/4) royalty interest on production.

Please consider this proposal as we are anxious to finalize our plans for this project. Please contact me at the above phone number to discuss this proposal. Thank you.

Yours truly,

Blaine Hess

September 12, 2000

Mr. Kenneth G. Cone Trustee of the Kenneth G. Cone Children's Trust Post Office Box 11310 Midland, Texas 79702

Re: Oil and Gas Lease Offering,
Lots 3, 4, 5, of Section 3-All Depths
Lot 6 of Section 3-All Depths, Save & Except
The Depths between 10,394 feet and 10,442 feet
T-16-S, R-35-E, N.M.P.M., Lea County, New Mexico
Containing 177.21 gross acres
And 1.015266 net acres, more or less

Dear Mr. Cone:

We are completing our acquisition of oil and gas leases covering the captioned lands. In this respect, our plans are to drill a Morrow Test well at a location on the captioned lands.

Therefore, we submit an offer to lease your mineral interest in the captioned lands of \$150.00 per net mineral acre bonus consideration for a two (2) year oil and gas lease that provides for a one-quarter (1/4) royalty interest on production.

Please consider this proposal as we are anxious to finalize our plans for this project. Please contact me at the above phone number to discuss this proposal. Thank you.

Yours truly,

Blaine Hess

September 12, 2000

Mr. Clifford Cone
Post Office Drawer 1629
Lovington, New Mexico 88260

Re: Oil and Gas Lease Offering,
Lots 3, 4, 6 of Section 3, All Depths,
Save & Except the depths between
10,394 feet and 10,442 feet
T-16-S, R-35-E, N.M.P.M.,
Lea County, New Mexico
Containing 137.21 gross acres
And .786099 net acres, more or less

Dear Mr. Cone:

We are completing our acquisition of oil and gas leases covering the captioned lands. In this respect, we submit an offer to lease your mineral interest in the captioned lands of \$150.00 per net mineral acre bonus consideration for a two (2) year oil and gas lease that provides for a one-quarter (1/4th) royalty interest on production.

Please consider this proposal as we are anxious to finalize our plans for this project. Please contact me at the above phone number to discuss this proposal. Thank you.

Yours truly,

Blaine Hess

September 12, 2000

Mr. Clifford Cone,
Trustee of the Clifford Cone
Family Trust U/W/O Kathleen Cone
Post Office Drawer 1629
Lovington, New Mexico 88260

Re: Oil and Gas Lease Offering,
Lots 3, 4, 6 of Section 3, All Depths,
Save & Except the depths between
10,394 feet and 10,442 feet
T-16-S, R-35-E, N.M.P.M.,
Lea County, New Mexico
Containing 137.21 gross acres
And .786099 net acres, more or less

Dear Mr. Cone:

We are completing our acquisition of oil and gas leases covering the captioned lands. In this respect, we submit an offer to lease your mineral interest in the captioned lands of \$150.00 per net mineral acre bonus consideration for a two (2) year oil and gas lease that provides for a one-quarter (1/4th) royalty interest on production.

Please consider this proposal as we are anxious to finalize our plans for this project. Please contact me at the above phone number to discuss this proposal. Thank you.

Yours truly,

Blaine Hess

September 12, 2000

The Long Trusts Post Office Box 3096 Kilgore, Texas 75663

Re: Oil and Gas Lease Offering,
Lot 5 of Section 3-All Depths,
Save & Except the depths between
10,394 feet and 10,442 feet
T-16-S, R-35-E, N.M.P.M.,
Lea County, New Mexico
Containing 40.00 gross acres
And .916667 net acres, more or less

### Gentlemen:

We are completing our acquisition of oil and gas leases covering the captioned lands. In this respect, our plans are to drill a Morrow Test well at a location on the captioned lands.

Therefore, we submit an offer to lease your mineral interest in the captioned lands of \$150.00 per net mineral acre bonus consideration for a two (2) year oil and gas lease that provides for a one-quarter (1/4) royalty interest on production.

Please consider this proposal as we are anxious to finalize our plans for this project. Please contact me at the above phone number to discuss this proposal. Thank you.

Yours truly,

Blaine Hess

Bh/arh

Loth

September 12, 2000

Mr. Philip L. White The Blanco Company Post Office Box 2168 Santa Fe, New Mexico 87504-2168

Re: Oil and Gas Lease Offering, - Lot 5 of Section 3, T-16-S, R-35-E, N.M.P.M., Lea County, New Mexico Containing 40.00 gross acres And 2.5 net acres, more or less

Dear Philip:

We are completing our acquisition of oil and gas leases covering the captioned lands. In this respect, our plans are to drill a Morrow Test well at a location on the captioned lands.

Therefore, we submit an offer to lease your mineral interest in the captioned lands of \$150.00 per net mineral acre bonus consideration for a two (2) year oil and gas lease that provides for a one-quarter (1/4) royalty interest on production.

Please consider this proposal as we are anxious to finalize our plans for this project. Please contact me at the above phone number to discuss this proposal. Thank you.

Yours truly,

Blaine Hess

September 15, 2000

Mr. Philip L. White The Blanco Company Post Office Box 2168 Santa Fe, New Mexico 87504-2168

Re: Oil and Gas Lease Offering, Lot 5 of Section 3, T-16-S, R-35-E, N.M.P.M., Lea County, New Mexico Containing 40.00 gross acres And 2.5 net acres, more or less

### Dear Philip:

In reference to our conversation of today, I am sending this letter to clarify that the proposed location of the Morrow Test well is located on Lot 4 of Section 3 instead of Lot 5 as described in my letter of September 12, 2000.

Also, we submit an offer to lease your mineral interest in the captioned lands of \$150.00 per net mineral acre bonus consideration for a two (2) year paid up oil and gas lease that provides for a one-quarter (1/4) royalty interest on production.

Please consider this proposal as we are anxious to finalize our plans for this project. Please contact me at the above phone number to discuss this proposal. Thank you.

Yours truly,

Blaine Hess

September 15, 2000

Ms. Keith Pratt Daniels Post Office Box 190766 Dallas, Texas 75219

Re: Oil and Gas Lease Offering, Lot 5 of Section 3, T-16-S, R-35-E, N.M.P.M., Lea County, New Mexico Containing 40.00 gross acres And 1.25 net acres, more or less

Dear Ms. Daniels:

We are completing our acquisition of oil and gas leases covering the captioned lands. In this respect, we submit an offer to lease your mineral interest in the captioned lands of \$150.00 per net mineral acre bonus consideration for a two (2) year paid up oil and gas lease that provides for a one-quarter (1/4) royalty interest on production.

Please consider this proposal as we are anxious to finalize our plans for this project. Please contact me at the above phone number to discuss this proposal. Thank you.

Yours truly,

Blaine Hess

September 15, 2000

Ms. Lynda Pratt Rast 1202 Marlee Lane Arlington, Texas 76014

Re: Oil and Gas Lease Offering,
Lot 5 of Section 3,
T-16-S, R-35-E, N.M.P.M.,
Lea County, New Mexico
Containing 40.00 gross acres
And 1.25 net acres, more or less

Dear Ms. Rast:

We are completing our acquisition of oil and gas leases covering the captioned lands. In this respect, we submit an offer to lease your mineral interest in the captioned lands of \$150.00 per net mineral acre bonus consideration for a two (2) year paid up oil and gas lease that provides for a one-quarter (1/4) royalty interest on production.

Please consider this proposal, as we are anxious to finalize our plans for this project. Please contact me at the above phone number to discuss this proposal. Thank you.

Yours truly,

Blaine Hess

November 8, 2000

Mr. Tom R. Cone Post Office Box 778 Jay, Oklahoma 74346

Re: Lots 1 thru 8 of Section 3, T-16-S, R-35-E, N.M.P.M. Lea County, New Mexico Townsend Area

Dear Mr. Cone:

Ocean Energy Resources, Inc. hereby proposes the drilling of the Townsend State Com # 10 well in Lot 4 of Section 3, T-16-S, R-35-E, N.M.P.M., Lea County, New Mexico. The well will be drilled to a depth of approximately 12,950 feet to test the Morrow formation.

You have previously been extended an opportunity to lease your mineral rights and, having not reached a lease agreement with you, we now request your participation in the above described well. Your election to participate shall be evidenced by your execution of an Authority for Expenditure and Joint Operating Agreement, naming Ocean Energy Resources, Inc. as operator, and payment of your proportionate share of the drilling cost.

We would appreciate your notifying us as to your election on or before November 27, 2000, as we anticipate commencing the well in the latter part of December 2000. Should you respond affirmatively, Ocean Energy Resources, Inc. will provide a Joint Operating Agreement along with an invoice for your drilling cost.

Thank you for your attention to this matter.

Yours truly,

Blaine Hess

Enc: AFE dated May 9, 2000

November 8, 2000

Ms. Marilyn Cone Trustee of the D.C. Trust Post Office Drawer 1629 Lovington, New Mexico 88260

Re: Lots 1 thru 8 of Section 3, T-16-S, R-35-E, N.M.P.M. Lea County, New Mexico Townsend Area

Dear Ms. Cone:

Ocean Energy Resources, Inc. hereby proposes the drilling of the Townsend State Com # 10 well in Lot 4 of Section 3, T-16-S, R-35-E, N.M.P.M., Lea County, New Mexico. The well will be drilled to a depth of approximately 12,950 feet to test the Morrow formation.

You have previously been extended an opportunity to lease your mineral rights and, having not reached a lease agreement with you, we now request your participation in the above described well. Your election to participate shall be evidenced by your execution of an Authority for Expenditure and Joint Operating Agreement, naming Ocean Energy Resources, Inc. as operator, and payment of your proportionate share of the drilling cost.

We would appreciate your notifying us as to your election on or before November 27, 2000, as we anticipate commencing the well in the latter part of December 2000. Should you respond affirmatively, Ocean Energy Resources, Inc. will provide a Joint Operating Agreement along with an invoice for your drilling cost.

Thank you for your attention to this matter.

Yours truly,

Blaine Hess

Enc: AFE dated May 9, 2000

November 8, 2000

LWJ Partnership Post Office Box 64244 Lubbock, Texas 79424

Re: Lots 1 thru 8 of Section 3, T-16-S, R-35-E, N.M.P.M. Lea County, New Mexico Townsend Area

### Gentlemen:

Ocean Energy Resources, Inc. hereby proposes the drilling of the Townsend State Com # 10 well in Lot 4 of Section 3, T-16-S, R-35-E, N.M.P.M., Lea County, New Mexico. The well will be drilled to a depth of approximately 12,950 feet to test the Morrow formation.

You have previously been extended an opportunity to lease your mineral rights and, having not reached a lease agreement with you, we now request your participation in the above described well. Your election to participate shall be evidenced by your execution of an Authority for Expenditure and Joint Operating Agreement, naming Ocean Energy Resources, Inc. as operator, and payment of your proportionate share of the drilling cost.

We would appreciate your notifying us as to your election on or before November 27, 2000, as we anticipate commencing the well in the latter part of December 2000. Should you respond affirmatively, Ocean Energy Resources, Inc. will provide a Joint Operating Agreement along with an invoice for your drilling cost.

Thank you for your attention to this matter.

Yours truly,

### Blaine Hess

Enc: AFE dated May 9, 2000

November 8, 2000

Mr. Kenneth G. Cone, Individually And as Trustee of the Kenneth G. Cone Children's Trust Post Office Box 11310 Midland, Texas 79702

Re: Lots 1 thru 8 of Section 3, T-16-S, R-35-E, N.M.P.M. Lea County, New Mexico Townsend Area

Dear Mr. Cone:

Ocean Energy Resources, Inc. hereby proposes the drilling of the Townsend State Com # 10 well in Lot 4 of Section 3, T-16-S, R-35-E, N.M.P.M., Lea County, New Mexico. The well will be drilled to a depth of approximately 12,950 feet to test the Morrow formation.

You have previously been extended an opportunity to lease your mineral rights and, having not reached a lease agreement with you, we now request your participation in the above described well. Your election to participate shall be evidenced by your execution of an Authority for Expenditure and Joint Operating Agreement, naming Ocean Energy Resources, Inc. as operator, and payment of your proportionate share of the drilling cost.

We would appreciate your notifying us as to your election on or before November 27, 2000, as we anticipate commencing the well in the latter part of December 2000. Should you respond affirmatively, Ocean Energy Resources, Inc. will provide a Joint Operating Agreement along with an invoice for your drilling cost.

Thank you for your attention to this matter.

Yours truly,

Blaine Hess

Enc: AFE dated May 9, 2000

November 8, 2000

Mr. Clifford Cone, Individually And as Trustee of the Clifford Cone Family Trust Post Office Drawer 1629 Lovington, New Mexico 88260

Re: Lots 1 thru 8 of Section 3, T-16-S, R-35-E, N.M.P.M. Lea County, New Mexico Townsend Area

Dear Mr. Cone:

Ocean Energy Resources, Inc. hereby proposes the drilling of the Townsend State Com # 10 well in Lot 4 of Section 3, T-16-S, R-35-E, N.M.P.M., Lea County, New Mexico. The well will be drilled to a depth of approximately 12,950 feet to test the Morrow formation.

You have previously been extended an opportunity to lease your mineral rights and, having not reached a lease agreement with you, we now request your participation in the above described well. Your election to participate shall be evidenced by your execution of an Authority for Expenditure and Joint Operating Agreement, naming Ocean Energy Resources, Inc. as operator, and payment of your proportionate share of the drilling cost.

We would appreciate your notifying us as to your election on or before November 27, 2000, as we anticipate commencing the well in the latter part of December 2000. Should you respond affirmatively, Ocean Energy Resources, Inc. will provide a Joint Operating Agreement along with an invoice for your drilling cost.

Thank you for your attention to this matter.

Yours truly,

Blaine Hess

Enc: AFE dated May 9, 2000

November 8, 2000

The Long Trusts
Post Office Box 3096
Kilgore, Texas 75663

Re: Lots 1 thru 8 of Section 3, T-16-S, R-35-E, N.M.P.M. Lea County, New Mexico Townsend Area

### Gentlemen:

Ocean Energy Resources, Inc. hereby proposes the drilling of the Townsend State Com # 10 well in Lot 4 of Section 3, T-16-S, R-35-E, N.M.P.M., Lea County, New Mexico. The well will be drilled to a depth of approximately 12,950 feet to test the Morrow formation.

You have previously been extended an opportunity to lease your mineral rights and, having not reached a lease agreement with you, we now request your participation in the above described well. Your election to participate shall be evidenced by your execution of an Authority for Expenditure and Joint Operating Agreement, naming Ocean Energy Resources, Inc. as operator, and payment of your proportionate share of the drilling cost.

We would appreciate your notifying us as to your election on or before November 27, 2000, as we anticipate commencing the well in the latter part of December 2000. Should you respond affirmatively, Ocean Energy Resources, Inc. will provide a Joint Operating Agreement along with an invoice for your drilling cost.

Thank you for your attention to this matter.

Yours truly,

Blaine Hess

Enc: AFE dated May 9, 2000

November 8, 2000

Mr. Philip L. White The Blanco Company Post Office Box 2168 Santa Fe, New Mexico 87504-2168

Re: Lots 1 thru 8 of Section 3, T-16-S, R-35-E, N.M.P.M. Lea County, New Mexico Townsend Area

Dear Mr. White:

Ocean Energy Resources, Inc. hereby proposes the drilling of the Townsend State Com # 10 well in Lot 4 of Section 3, T-16-S, R-35-E, N.M.P.M., Lea County, New Mexico. The well will be drilled to a depth of approximately 12,950 feet to test the Morrow formation.

You have previously been extended an opportunity to lease your mineral rights and, having not reached a lease agreement with you, we now request your participation in the above described well. Your election to participate shall be evidenced by your execution of an Authority for Expenditure and Joint Operating Agreement, naming Ocean Energy Resources, Inc. as operator, and payment of your proportionate share of the drilling cost.

We would appreciate your notifying us as to your election on or before November 27, 2000, as we anticipate commencing the well in the latter part of December 2000. Should you respond affirmatively, Ocean Energy Resources, Inc. will provide a Joint Operating Agreement along with an invoice for your drilling cost.

Thank you for your attention to this matter.

Yours truly,

### Blaine Hess

Enc: AFE dated May 9, 2000

November 8, 2000

Ms. Keith Pratt Daniels Post Office Box 190766 Dallas, Texas 75219

Re: Lots 1 thru 8 of Section 3, T-16-S, R-35-E, N.M.P.M. Lea County, New Mexico Townsend Area

Dear Ms. Daniels:

Ocean Energy Resources, Inc. hereby proposes the drilling of the Townsend State Com # 10 well in Lot 4 of Section 3, T-16-S, R-35-E, N.M.P.M., Lea County, New Mexico. The well will be drilled to a depth of approximately 12,950 feet to test the Morrow formation.

You have previously been extended an opportunity to lease your mineral rights and, having not reached a lease agreement with you, we now request your participation in the above described well. Your election to participate shall be evidenced by your execution of an Authority for Expenditure and Joint Operating Agreement, naming Ocean Energy Resources, Inc. as operator, and payment of your proportionate share of the drilling cost.

We would appreciate your notifying us as to your election on or before November 27, 2000, as we anticipate commencing the well in the latter part of December 2000. Should you respond affirmatively, Ocean Energy Resources, Inc. will provide a Joint Operating Agreement along with an invoice for your drilling cost.

-Thank you for your attention to this matter.

Yours truly,

Blaine Hess

Enc: AFE dated May 9, 2000

# Blaine Hess Oil Properties Post Office Box 326 Roswell, New Mexico 88202-0326 (505) 623-5400 (505) 623-4916 facsimile

November 8, 2000

Ms. Lynda Pratt Rast 1202 Marlee Lane Arlington, Texas 76014

Re: Lots 1 thru 8 of Section 3, T-16-S, R-35-E, N.M.P.M. Lea County, New Mexico Townsend Area

Dear Ms. Rast:

Ocean Energy Resources, Inc. hereby proposes the drilling of the Townsend State Com # 10 well in Lot 4 of Section 3, T-16-S, R-35-E, N.M.P.M., Lea County, New Mexico. The well will be drilled to a depth of approximately 12,950 feet to test the Morrow formation.

You have previously been extended an opportunity to lease your mineral rights and, having not reached a lease agreement with you, we now request your participation in the above described well. Your election to participate shall be evidenced by your execution of an Authority for Expenditure and Joint Operating Agreement, naming Ocean Energy Resources, Inc. as operator, and payment of your proportionate share of the drilling cost.

We would appreciate your notifying us as to your election on or before November 27, 2000, as we anticipate commencing the well in the latter part of December 2000. Should you respond affirmatively, Ocean Energy Resources, Inc. will provide a Joint Operating Agreement along with an invoice for your drilling cost.

Thank you for your attention to this matter.

Yours truly,

Blaine Hess

Enc: AFE dated May 9, 2000

cc: Mr. Derold Maney, Ocean Energy Resources, Inc.

# Blaine Hess Oil Properties Post Office Box 326 Roswell, New Mexico 88202-0326 (505) 623-5400

November 8, 2000

Sonic Oil & Gas, L.P. Post Office Box 1240 Graham, Texas 76450

Re: Lots 1 thru 8 of Section 3, T-16-S, R-35-E, N.M.P.M. Lea County, New Mexico Townsend Area

#### Gentlemen:

Ocean Energy Resources, Inc. hereby proposes the drilling of the Townsend State Com # 10 well in Lot 4 of Section 3, T-16-S, R-35-E, N.M.P.M., Lea County, New Mexico. The well will be drilled to a depth of approximately 12,950 feet to test the Morrow formation.

In this respect, we submit an offer to lease your mineral interest in Lots 3, 4, 5 of Section 3 at \$50.00 per net mineral acre bonus consideration for a two (2) oil and gas lease that provides for a one-fifth  $(1/5^{th})$  royalty interest on production.

In the event you decide not to lease your mineral interest, we request your participation in the above described well. Your election to participate shall be evidenced by your execution of an Authority for Expenditure and Joint Operating Agreement, naming Ocean Energy Resources, Inc. as operator, and payment of your proportionate share of the drilling cost.

We would appreciate your notifying us as to your election on or before November 27, 2000, as we anticipate commencing the well in the latter part of December 2000. Should you respond affirmatively, Ocean Energy Resources, Inc. will provide a Joint Operating Agreement along with an invoice for your drilling cost.

Thank you for your attention to this matter.

Yours truly,

Blaine Hess

Enc: AFE dated May 9, 2000

cc: Mr. Derold Maney, Ocean Energy Resources, Inc.

OCT 84 '01 07:42AM OCEAN LAND P. 2/2 · OCEAN ENERGY, INC EXPLORATORY DRILLING / COMPLETION PROSPECT: TOWNSEND TOWNSEND STATE COM \$10 DATE: U4/20/2001 WELL NAME APE TITLE: Drill and Complete PROJECT AFE NO: 10220 DEPTH: 12950' MD 12950' TVD COUNTRY: Los LATALONG SEL: " /" field: Townsend SURFACE LOC: ' 650' FWL SCOTNL X-Y SEL: X= Y= 800FNL X- Y-BTM HOLE LOC: 660' FWL X-Y BHL Sec 3 - T16S-R35E, Lea Cty, NM OTHER LOC DESCRIPTION: Grologic objective: Morrow/ Upper Ataka/ Strawn/ Wolformp PROJECT SCOPE: Drill and complete the Townsend State Com #10 as a Morrow producer. The target objectives are the Strawn, the Atoka and the Morrow. The well plan calls for 13-3/8" casing at 500', 8-5/8" casing at 5,000', and, if successful, 5-1/2" casing at TD. There are three possible open hele DSTs planned for in the well in the Strawn, Atoks & Morrow. This well will not require a P intermediate casing string through the Wolframe. The well location spots it out of the Wolframp fairway mod lagger will be operational by 9,000°. TO electric logs will be a CNL/LDT/GR/Cal, PB & DIL tv/Rxo. G3, Cal. AFE Number See 10220-0 10220-C AFE Status --Original-Drill SUP1-Drill Original-Compl SUP1-Compl COMPLETE Supp ACCOUNT DESCRIPTION Supplement LOCATION COSTS 221 / 222 - 010 \$51.500 50 \$5,000 50 \$56,500 \$507,400 50 \$37,000 50 221 / 222 - 020 RIC COSTS \$544,400 MOB/DEMOB RIG COSTS \$90,500 \$0 \$90,500 221 / 222 - 425 \$0 \$0 \$0 221-627 TURNKEY 8 30 SHOREBASE SERVICES 221 / 223 - 030 90 90 50 50 221/223-040 FUEL/LUBE/POWER/WTR \$77,408 000,22 \$23,000 DIRECTIONAL SERVICES SU \$0 \$0 222 - 060 DOWNHOLE COMPLETION SERVICES \$40,800 90 \$40,000 \$0 221 / 222 - 670 FISHING 50 50 30 SC 231 / 222 - 600 CEMENT AND SERVICES \$32,500 20 \$30,000 \$Q \$62,500 222 / 222 - 696 PORMATION EVALUATION \$32,000 \$0 \$0 \$32,000 OPEN HOLE LOG / LWD \$30,000 50 \$30,000 CASED HOLE LOG / MECH WIRELINE \$10,000 221 / 221 - 897 SÜ \$0 SO \$10,000 \$34,000 TRANSPORTATION - LAND \$14,500 \$0 \$5,700 80 231 / 222 - 100 20 80 \$0 721-103/222-195 TRANSPORTATION - AIR 221-105/222-095 TRANSPORTATION - MARINE 21 50 22 30 385,500 \$2,500 231 / 222 - 110 BITS, REAMERS AND STABILIZERS 283,000 \$0 SO 568,200 \$5,300 EQUIPMENT RENTAL \$82,900 221 / 222 - 120 MUD/FLUIDS/CHEMICALS 721 / 222 - 130 \$60,000 50 54,000 20 \$64,000 \$75,700 \$0 \$31,300 \$0 \$107,000 221 / 222 - 140 CONTRACT LABOR COMMUNICATIONS \$4,400 ŝú \$400 80 \$4,800 221 / 222 - 160 221 / 222 - 176 OVERHEAD \$14,200 50 \$2,300 30 \$16,500 211 / 222 - 189 INSURANCE \$9,700 20 20 30 \$9,700 CASING / TUBING / HMR / EQ & BERVICE \$13,000 \$0 \$11,000 \$24,000 221 / 232 - 185 ŝo 30 \$2,000 221 / 222 - 300 MISCELLANBOUS 30 221 - 210 P&A EXPENSE 50 20 SÚ \$2,200 211/222-230 \$2,200 20 83 50 COMPANY LABOR \$0 50 ENVIRORMENTAL 221 / 222 - 234 DRILL SITE GAG \$4,300 SO 100 \$0 \$4,100 221 - 240 SC ? 30 221 / 222 - 250 WEATHER DELAY \$0 30 j 20 SUB-TOTAL INTANGIBLE 90 1291,100 \$1,378,406 5140995 10.00% \$118,730 70 519,110 ΣÛ \$137,844 TOTAL INTANGEBLES: \$1,306,630 50 \$214,210 **S**0 31,516,240 · ESTIMATED TANGIBLE EXPENSES \$83,500 226 - 010 Control of the contro E COMPANIE E E E TUBULARS - COMPLETION \$152,900 \$152,900 \$11,000 226 / 227 - 030 WELLHEAD EQUIPMENT 20 \$14,500 \$25,500 DOWNHOLE EQUIPMENT \$11,000 \$14,500 \$25,500 226 / 227 - 034 LEASE SURFACE EQUIPMENT \$51,000 \$51,000 227 - 950 50 227 - 080 VALVES, PIPES AND FITTINGS \$5,000 50 \$5,000 \$0 227 - 200 ARTIFICIAL LIFT SU. 30 50 \$0 MISCELLANEOUS 227 - 200 RECOMPLETION TANGIBLES
TO FAL TANGIBLES \$237,900 \$343,400 \$105,500 DRY HOLE AND COMPLETION COSTS \$1,411,530 3448,110 \$1,859,640 TIME AND COST TO PAA: 1 days \$50,000 P&A turns and cost included in DHC estimate above

ESTIMATED DRILLING DAYS

PREPARED BY:

ESTIMATED COMPLETION DAYS

OIL	CONSERVA	TION	DIVI	SION
				10×34
CASE	NUMBER			

ream exhibit 4

\$109.00

334.64

COST/FT

COST/FI

COST/DAY

COST/DAY

132.326

43

APPROVAL

RG Trusheard

#### BEFORE THE NEW MEXICO OIL CONSERVATION DIVISION

APPLICATION OF OCEAN ENERGY RESOURCES, INC. FOR COMPULSORY POOLING AND FOUR NON-STANDARD OIL AND GAS SPACING AND PRORATION UNITS, LEA COUNTY, NEW MEXICO.

Case No. 12,535

CASE NUMBER
My Commission Expires: 3/14/2001 OIL CONSERVATION DIVISION
Notary Public
· · · · · · · · · · · · · · · · · · ·
SUBSCRIBED AND SWORN TO before me this day of January, 2001, by James Bruce.
10th
James Bruce
laures Suce
$\mathcal{P}_{\lambda_{1}}$
5. Applicant has complied with the notice provisions of Division Rule 1207.
Exhibit A.
owners at their correct addresses by certified mail. Copies of the notice letter and certified return receipts are attached hereto as
4. Notice of the Application was provided to the interest
find the names and correct addresses of the interest owners entitled to receive notice of the Application filed herein.
3. Applicant has conducted a good faith, diligent effort to
2. I am an attorney for Applicant.
1. I am over the age of 18, and have personal knowledge of the matters set forth herein.
James Bruce, being duly sworn upon his oath, deposes and states:
COUNTY OF SANTA FE )
STATE OF NEW MEXICO ) ) ss.
AFFIDAVIT REGARDING NOTICE

Ocan EXHIBIT

### JAMES BRUCE ATTORNEY AT LAW

POST OFFICE BOX 1056 SANTA FE, NEW MEXICO 87504

3304 CAMINO LISA HYDE PARK ESTATES SANTA FE, NEW MEXICO 87501

(505) 982-2043 (505) 982-2151 (FAX)

October 26, 2000

### CERTIFIED MAIL RETURN RECEIPT REQUESTED

Yates Petroleum Corporation Yates Drilling Company Abo Petroleum Corporation Myco Industries, Inc. 105 South Fourth Street Artesia, New Mexico 88210

Attention: Chuck Moran

David H. Arrington Oil & Gas, Inc. P.O. Box 2071 Midland, Texas 79702


Ladies and Gentlemen:

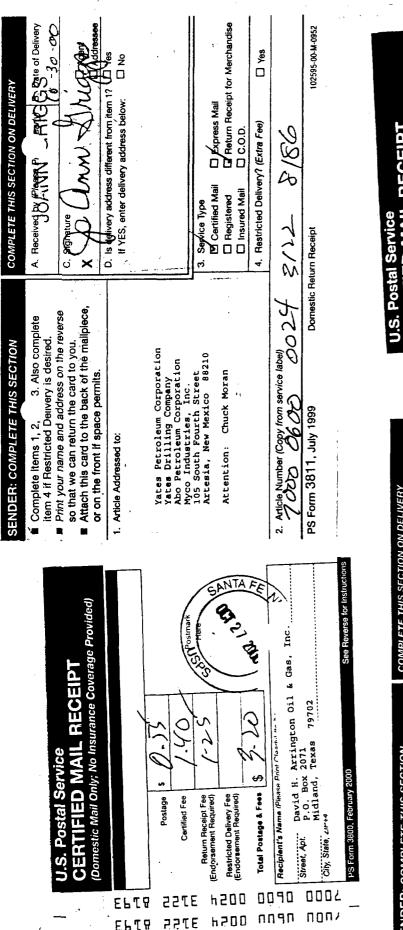
Enclosed is a copy of an application for compulsory pooling, filed with the New Mexico Oil Conservation Division by Ocean Energy Resources, Inc., regarding Lots 1-8 of Section 3, Township 16 South, Range 35 East, NMPM, Lea County, New Mexico. This application is scheduled to be heard at 8:15 a.m. on Thursday, November 16, 2000 at the Division's offices at 2040 South Pacheco Street, Santa Fe, New Mexico 87505. As an interest owner in the proposed well, you have the right to appear at the hearing and participate in the case. Failure to appear at the hearing will preclude you from contesting this matter at a later date.

Very truly yours,

ames Bruce

Attorney for Ocean Energy Resources, Inc.





ELIB

SENDER: COMPLETE THIS SECTION	COMPLETE THIS SECTION ON DELIVERY
Complete items 1 and 3. Also complete item 4 if Restricted cellivery is desired.  Print your name and address on the reverse so that we can return the card to you.  Attach this card to the back of the maliplece, or on the front if space permits.	A. Received by (Please Clearly) B. Date of Delivery C. Signature X
1. Article Addressed to:	D. is delivery address different from them 1?  If YES, enter delivery address below:
David H. Arrington Oil & Gas, Inc. P.O. Box 2071 Midland, Texas 79702	3. Service Type  La Certified Mail
2. Article Number Copy From service BUS 2/12 8/93	12 8/93

102595-00-M-0952

Domestic Return Receipt

PS Form 3811, July 1999

FE (Domestic Mail Only; No Insurance Coverage Provided) Recipien: Yates Petroleum Corporation ad by mailer CERTIFIED MAIL RECEIP Myco Industries, Inc. 105 South Fourth Street Artesia, New Mexico 88210 Street, Ay Abo Petroleum Corporation Yates Drilling Company Ps. Lerri 3800, February 2000 ь Total Postage & Fees Return Receipt Fee (Endorsement Required) Restricted Delivery Fee (Endorsement Required) Certified Fee Postage City, Star 2007 9090 4200 227E 9978

#### BEFORE THE NEW MEXICO OIL CONSERVATION DIVISION

APPLICATION OF OCEAN ENERGY RESOURCES, INC. FOR COMPULSORY POOLING AND FOUR NON-STANDARD OIL AND GAS SPACING AND PRORATION UNITS, LEA COUNTY, NEW MEXICO.

Case No. 12,567

AFFIDAVIT	REGARDING	NOTICE

STATE OF NEW MEXICO ) COUNTY OF SANTA FE )	
James Bruce, being duly swo states:	rn upon his oath, deposes and
1. I am over the age of 18, the matters set forth herein.	and have personal knowledge of
2. I am an attorney for App	plicant.
3. Applicant has conducted find the names and correct addrentitled to receive notice of the	
4. Notice of the Application owners at their correct addresses and the letter and certified return Exhibit A.	on was provided to the interest by certified mail. Copies of the receipts are attached hereto as
Division Rule 1207.  SUBSCRIBED AND SWORN TO befor	with the notice provisions of  Manual Sulla  James Bruce  e me this 10th day of January,
2001, by James Bruce.	
•	Notary Public
My Commission Expires: 3/14/2001	OIL CONSERVATION DIVISION
	CASE NUMBER

Clan EXHIBIT 5B

## JAMES BRUCE ATTORNEY AT LAW

POST OFFICE BOX 1056 SANTA FE, NEW MEXICO 87504

3304 CAMINO LISA HYDE PARK ESTATES SANTA FE, NEW MEXICO 87501

(505) 982-2043 (505) 982-2151 (FAX)

December 19, 2000

CERTIFIED MAIL
RETURN RECEIPT REQUESTED

To: Persons on Exhibit A

- Ladies and Gentlemen:

Enclosed is a copy of an application for compulsory pooling, filed with the New Mexico Oil Conservation Division by Ocean Energy Resources, Inc., regarding Lots 1-8 of Section 3, Township 16 South, Range 35 East, NMPM, Lea County, New Mexico. This application is scheduled to be heard at 8:15 a.m. on Thursday, January 11, 2001 at the Division's offices at 2040 South Pacheco Street, Santa Fe, New Mexico 87505. As an interest owner in the proposed well, you have the right to appear at the hearing and participate in the case. Failure to appear at the hearing will preclude you from contesting this matter at a later date.

Very truly yours,

James Bruce

Attorney for Ccean Energy Resources, Inc.



#### EXHIBIT A

Kenneth G. Cone, individually and as Trustee of the Kenneth G. Cone Children's Trust U/W/O Kathleen Cone P.O. Box 11310
Midland, Texas 79702

Sonic Oil & Gas, L.P. P.o. Box 1240 Graham, Texas 76450

The Blanco Company
P.O. Box 2168
Santa Fe, New Mexico 87504

Keith Pratt Daniels P.O. Box 190766 Dallas, Texas 75219

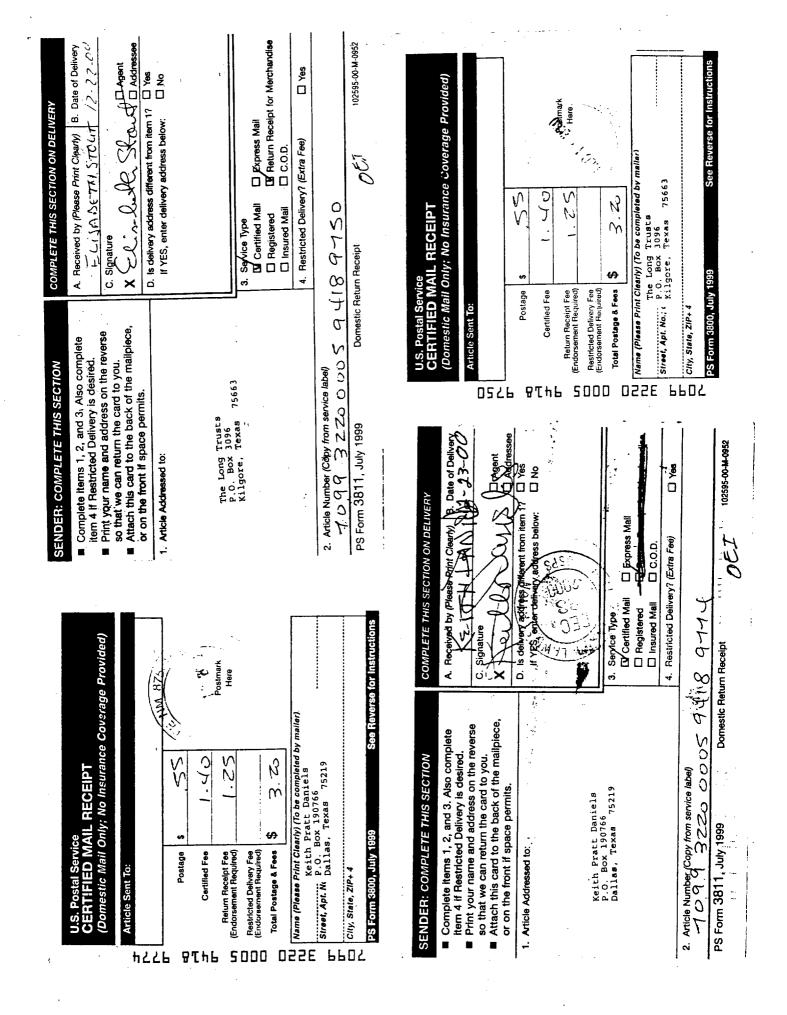
Lynda Pratt Rast 1202 Marlee Lane Arlington, Texas 76014

The Long Trusts
P.O. Box 3096
Kilgore, Texas 75663

Marilyn Cone, Trustee of the D.C. Trust P.O. Drawer 1629 Lovington, New Mexico 88260

LWJ Partnership P.O. Box 64244 Lubbock, Texas 79424

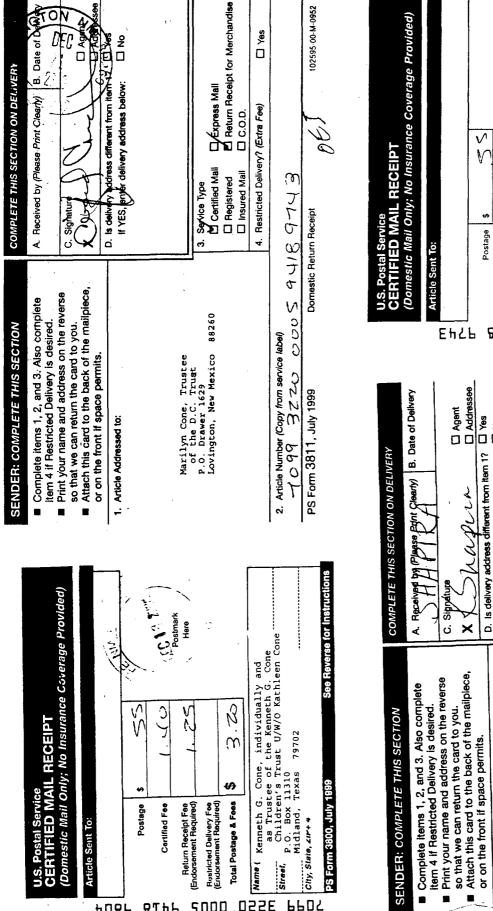
Clifford Cone, individually and as Trustee of the Clifford Cone Family Trust
P.O. Drawer 1629
Lovington, New Mexico 88260



See Reverse for Instructions M Return Receipt for Merchandise A. Received by (Please Print Clearly) | B. Date of Delivery ☐ Addressee 102595-00-M-0952 (Domestic Mail Only; No Insurance Coverage Provided) ☐ Agent Yes **ջ** □ Postmark Here £ S MA COMPLETE THIS SECTION ON DELIVERY Is delivery address different from item 1? If YES, enter delivery address below: C, Express Mall 87504 Restricted Delivery? (Extra Fee) □ C.O.D. B P.O. Box 2168 Santa Fe, New Mexico 5 Name (Please Print Clearly) (To he comolated U.S. Postal Service CERTIFIED MAIL RECEIPT The Blanco Company Service Type

Certified Mail ☐ Insured Mail ☐ Registered 8768176 C. Signature ₩ PS Form 3800, July 1999 Domestic Return Receipt Restricted Delivery Fee (Endorsement Required) Return Receipt Fee (Endorsement Required) Total Postage & Fees Postage Certified Fee City, State, ZIP+ 4 × Article Sent To: Street, Apt. No Attach this card to the back of the mailpiece, Print your name and address on the reverse ■ Complete items 1, 2, and 3. Also complete 2000 6607 item 4 if Restricted Delivery is desired. 87504 5 000 055E SENDER: COMPLETE THIS SECTION ዌፒክЬ ፒፀረ6 so that we can return the card to vou. Article Number (Copy from service label) or on the front if space permits. P.O. Box 2168 Santa Fe, New Mexico The Blanco Company 3220 ☐ Agent ☐ Addressee A. Received by (Please Print Clearly B. Date of Delivery) Return Receipt for Merchandise 0EX 102595-00-M-0852 PS Form 3811, July 1999 % □ Yes 8 1. Article Addressed to: 1099 COMPLETE THIS SECTION ON DELIVERY Is delivery address different from Item 1? If YES, enter delivery address below: ☐ £xpress Mail Restricted Delivery? (Extra Fee) O.O.D Service Type

C Certified Mail Insured Mail 9778 ☐ Registered See Reverse for Instructions C. Signature (Domestic Mail Only; No Insurance Coverage Provided) Domestic Return Receipt 101 SET Postmark  $\widetilde{\mathsf{x}}$ Here かけて 图 是 Attach this card to the back of the mailpiece, ■ Print your name and address on the reverse ■ Complete Items 1, 2, and 3. Also complete 2000 Sonic Oil & Gas, L.P. iltem 4 if Restricted Delivery is desired. છ so that we can return the card to you. 9 Street, Apt. No Graham, Texas 76450 SENDER: COMPLETE THIS SECTION Ŋ Article Number (Copy from service label) U.S. Postal Service CERTIFIED MAIL RECEIPT or on the front if space permits. Sonic Oil & Gas, L.P. M Graham, Texas 76450 3220 PS Form 3811, July 1999 S Form 3800, July 1999 <del>(/)</del> P.O. Box 1240 Name (Please Print Clarit ÷, Total Postage & Fees 1. Article Addressed to: Return Receipt Fee (Endorsement Required) Restricted Delivery Fee (Endorsement Required) Postage Certified Fee City, State, ZIP+4 Article Sent To: 4007 055E 6605 5000 8746 유무도면



5000

408P

ዌፒካЬ

055E

SENDEB: COMPLETE THIS SECTION	COMPLETE THIS SECTION ON DELIVERY	•
Complete Items 1, 2, and 3. Also complete	A. Received by (Please Paint Clearly) B. Date of Delivery	
Print your name and address on the reverse     So that we can return the card to you.      Attach this card to the back of the mailplece,     or on the front if space permits.	C. Signature  X X C L L C C Addressee  Addressee	Ehlb
1. Article Addressed to:	If YES, enter delivery address below:	ዌፒክ
Kenneth G. Cone, individually and as Trustee of the Kenneth G. Cone	S TO THE TOTAL OF	P 2001
Cilidization of my character concept of the midland, Texas 79702	3. Service Type  3. Service Type  4. Certified Mail	ם כ
	☐ Registered ☐ Return Rechiet 30 Marchandise ☐ C.O.D.	2 E
	4. Restricted Delivery? (Extra Fee)	Ы
		3

See Reverse for Instructions Domestic Mail Only; No Insurance Coverage Provided) ソフ î Marilyn Cone, Trustee of the D.C Trust of the D.C Trust inset, Apr p.O. Drawer 1629 Lovington, New Mexico Ν ₩ PS Form 3800, July 1999 fotal Postage & Fees Return Receipt Fee indorsement Required) testricted Delivery Fee indorsement Required) Certified Fee Clty, State, ZIP+ 4 ame (Pie

> 9776 2000 2. Article Number (Copy from service label) 3220 2099

Domestic Return Receipt

780 J

102595-00-M-0952

PS Form 3811, July 1999

See Reverse for Instructions (Domestic Mail Only; No Insurance Coverage Provided) Postmark Here Street, Apt. No; Family Trust P.O. Drawer 1629 City, State, ZIP+ Lovington, New Mexico 88260 ZYING. 3.60 2 **\ \**\ U.S. Postal Service CERTIFIED MAIL RECEIPT PS Form 3800, July 1999 Total Postage & Fees | \$ Restricted Delivery Fee (Endursement Required) Return Receipt Fee (Endorsement Required) Postage Certified Fee Article Sent To: PPDS 055E 5000 2876 8Th6

SENDER: COMPLETE THIS SECTION	COMPLETE THIS SECTION ON DELIVERY	
■ Complete items 1, 2, and 3. Also complete item 4 if Restricted Delivery is desired.	A. Received by (Please Print Clearly) B. Date of Delivery	•
<ul> <li>Frint your name and address on the reverse so that we can return the card to you.</li> <li>Attach this card to the back of the mailpiece, or on the front if space permits.</li> </ul>	C. Signature  X. Willes And M. Addressee	2921
1. Article Addressed to:	D. is derivery address amegian from flem 1? ☐ res if YES, enter delivery address below: ☐ No	9 የተ
Clifford Cone, individually and as Trustee of the Clifford Cone		. SO
ramily Trust 7.0. Drawer 1629 Lovington, New Mexico 88260	3. Service Type  El Certified Mail	00
	☐ Registered ☑ Return Receipt for Merchandise ☐ Insured Mail ☐ C.O.D.	_ <u>\$</u> _
	4 Restricted Delivery? (Extra Fee) Tyes	E
2. Article Number (Copy from service label)	4087	; 66
1099 3220 00059418		יםנ

See Reverse for Instructions Domestic Mail Only; No Insurance Coverage Provided) 11.0.1. Name (Please Pri Lynda Pratt Rast 1202 Marlee Lane Norsk Arlington, Texas 76014 中的 43 V S. Postal Service ERTIFIED MAIL RECEIPT M PS Form 3800, July 1999 Total Postage & Fees S City, State, ZIP+ 4 Return Receipt Fee indorsement Required) Restricted Delivery Fee Endorsement Required) Postage Certified Fee rticle Sent To:

Domestic Return Receipt

PS Form 3811, July 1999

O EX

10,

?

102595-00-M-0952

; ;

SENDER: COMPLETE THIS SECTION	COMPLETE THIS SECTION ON DELIVERY	CTION ON DELI	VERY	
■ Complete Items 1, 2, and 3. Also complete Item 4 if Restricted Delivery is desired.	A. Received by (Please Print Clearly) B. Date of Delivery	e Print Clearly)	B. Date of Delivery	,
<ul> <li>First your name and address on the reverse so that we can return the card to you.</li> <li>Attach this card to the back of the mailpiece,</li> </ul>	C. Signature		☐ Agent	
or on the front if space permits.	D. Is delivery address different from item 1?	different from Iten	1	
1. Article Addressed to:	If YES, enter delivery address below:	ry address belov	% D %	
LWJ Partnership P O Hox 64244				
Lubbock, Texas 79424	3. Sarvice Type	,		
	IZ Certified Mall	D Express Mail	=	
	☐ Registered ☐ Insured Mail	M Return Reco	Marchandise	
	4. Restricted Delivery? (Extra Fee)	1? (Extra Fee)	Sey □	
2. Article Number (Copy from service label) 7099 3220 0005 9418 9736	89736	·		
PS Form 3811, July 1999 Domestic Return Receipt	turn Receipt	70	102595-00-M-0952	

CERTIFIED MAIL RECEIPT

(Domestic Mail Only; No Insurance Coverage Provided)

Article Sent To:

Postage

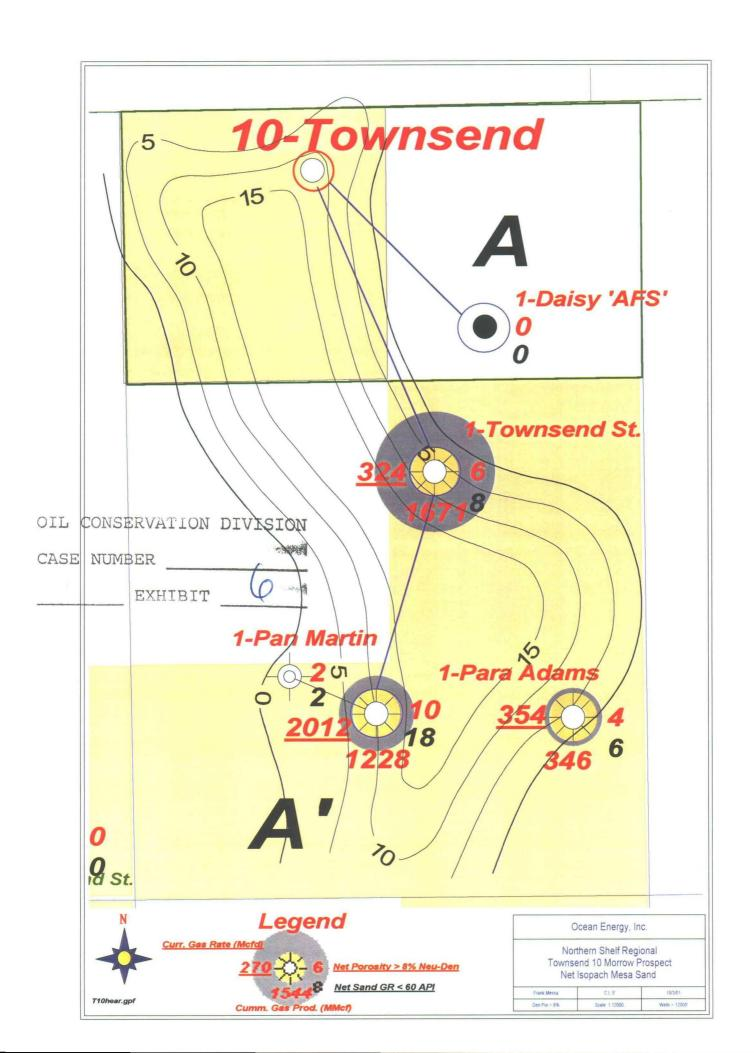
Certified Fee


Certified Fee

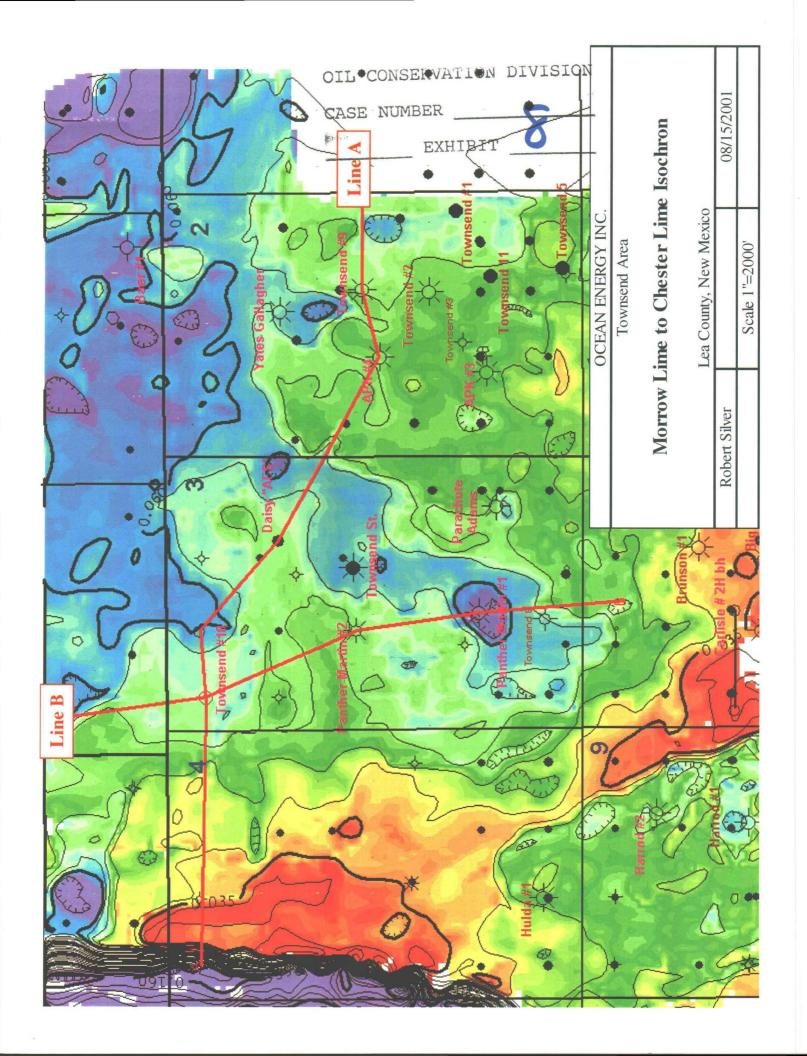
Return Receipt Fee

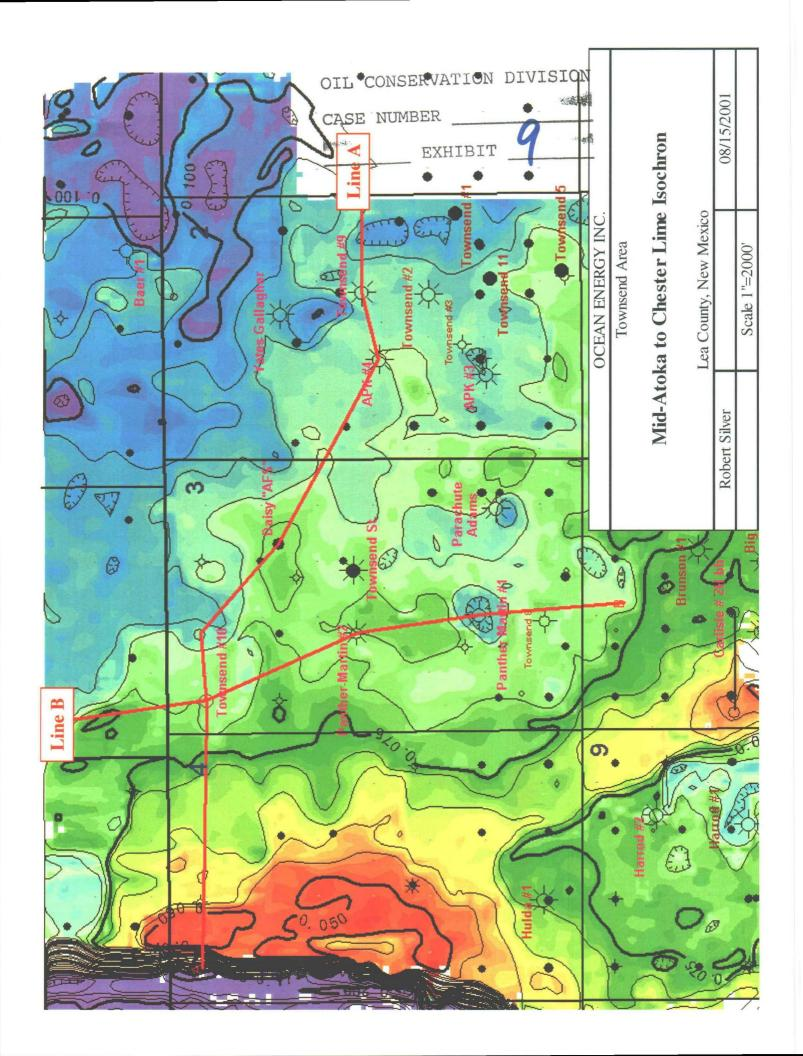
Contilied Fee

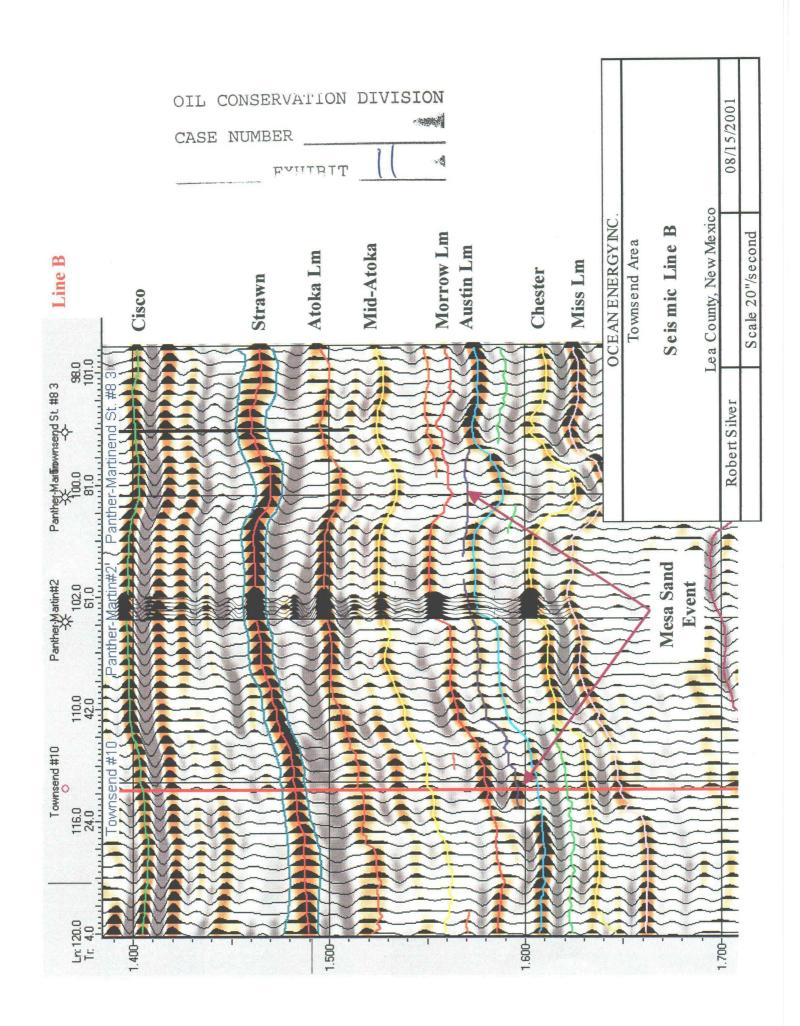
C











# HOLLAND & HART LLP CAMPBELL & CARR

ATTORNEYS AT LAW

DENVER • ASPEN
BOULDER • COLORADO SPRINGS
DENVER TECH CENTER
BILLINGS • BOISE
CHEYENNE • JACKSON HOLE
SALT LAKE CITY • SANTA FE
WASHINGTON, D.C.

SUITE 1
110 NORTH GUADALUPE
SANTA FE, NEW MEXICO 87501-6525
MAILING ADDRESS
P.O. BOX 2208
SANTA FE, NEW MEXICO 87504-2208

TELEPHONE (505) 988-4421 FACSIMILE (505) 983-6043 www.hollandhart.com

October 5, 2001

#### HAND DELIVERED

Ms. Florene Davidson
Commission Secretary
Oil Conservation Commission
New Mexico Department of Energy,
Minerals and Natural Resources
1220 South Saint Francis Drive
Santa Fe, New Mexico 87505

Re:

Case No. 12535, Application of Ocean Energy Resources, Inc., de novo Case No. 12567, Application of Ocean Energy Resources, Inc., de novo Case No. 12569, Application of Yates Petroleum Corporation, de novo Case No. 12590, Application of Yates Petroleum Corporation, de novo

Case No. 12738, Application of Yates Petroleum Corporation

Dear Ms. Davidson;

Pursuant to the September 4, 2001 letter from Stephen C. Ross, enclosed for transmittal to the members of the Oil Conservation Commission are three copies of each of the following documents in the above referenced cases:

A. Pre-hearing statement of Yates Petroleum Corporation, and

B. Exhibits Yates Petroleum Corporation will present at the October 12 Oil Conservation Commission.

By copy of this letter, I am providing copies of these documents to James Bruce, Esq., attorney for Ocean Energy Resources, Inc.

William F Carr

Attorney for Yates Petroleum Corporation and David H. Arrington Oil & Gas, Inc.