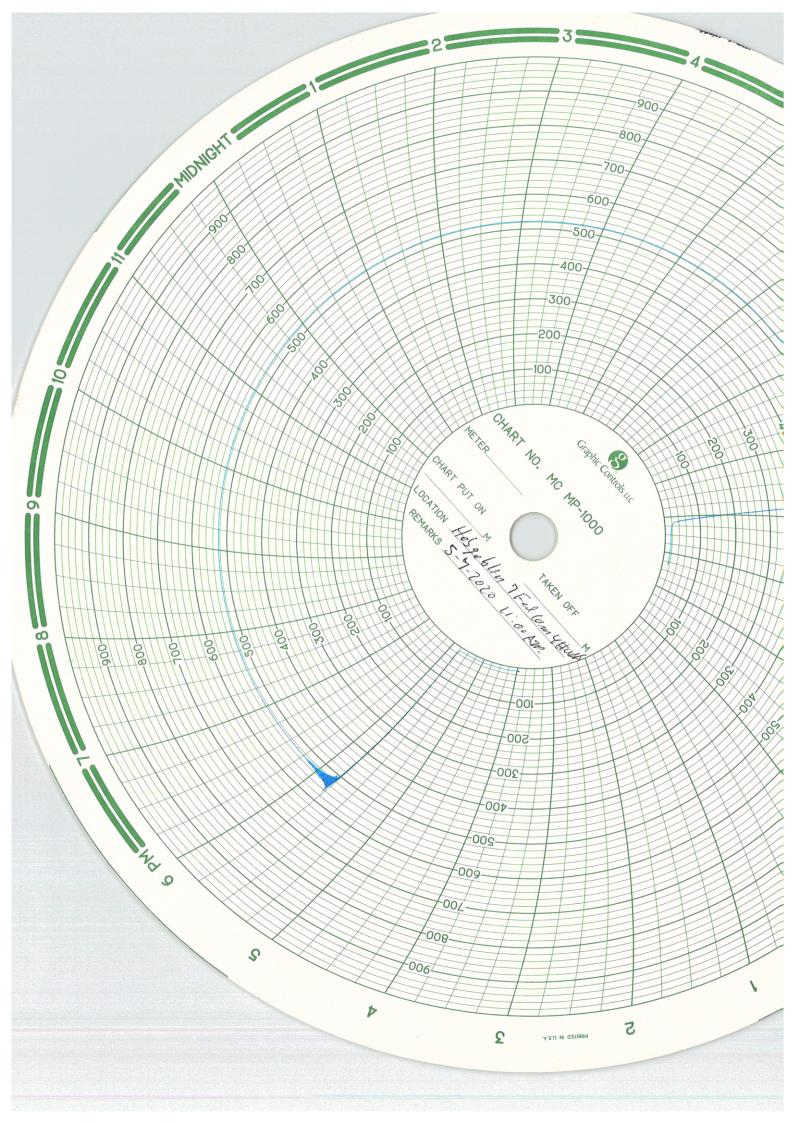
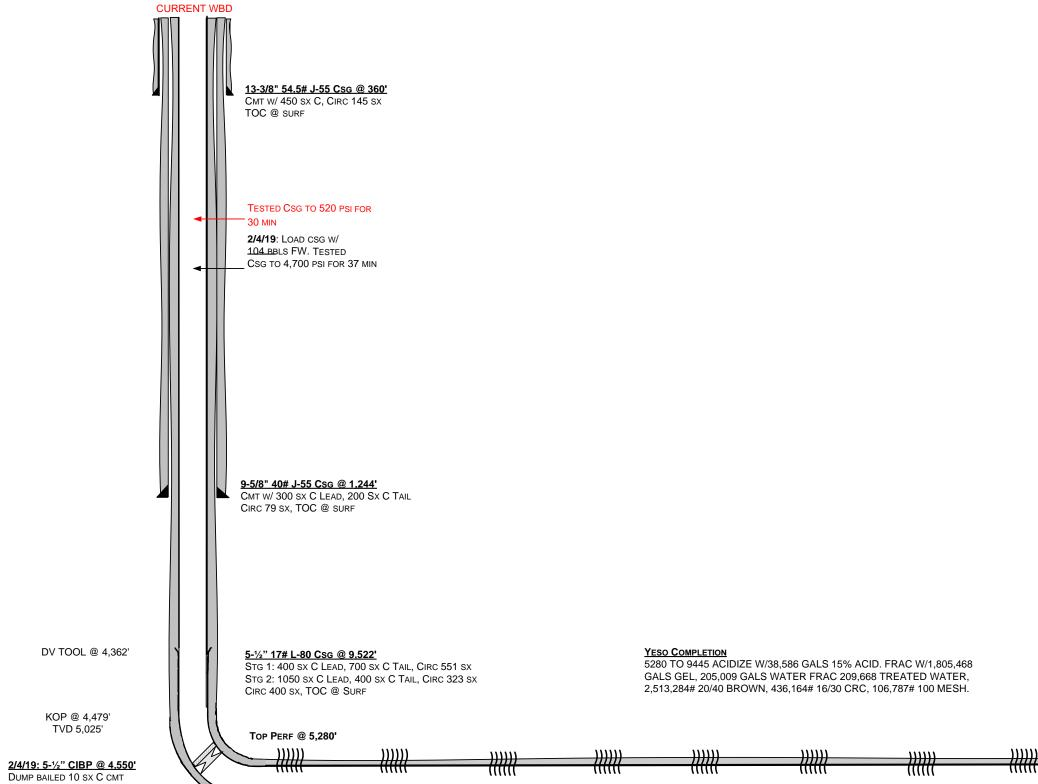
Form 3160-5 (June 2015) UNITED STATES DEPARTMENT OF THE INTERIOR BUREAU OF LAND MANAGEMENT SUNDRY NOTICES AND REPORTS ON WELLS Do not use this form for proposals to drill or to re-enter an abandoned well. Use form 3160-3 (APD) for such proposals. SUBMIT IN TRIPLICATE - Other instructions on page 2 1. Type of Well ☑ Oil Well Gas Well Other 2. Name of Operator Contact: SPUR ENERGY PARTNERS LLC E-Mail: SCHAPMAN@SPUREPLLC.COM 3a. Address 3b. Phone No. (include area code) Ph: 832-930-8613 920 MEMORIAL CITY WAY STE 1000 HOUSTON, TX 77024 3b. Phone No. (include area code) Ph: 832-930-8613 4. Location of Well (Footage, Sec., T., R., M., or Survey Description) Sec 7 T17S R30E SENE 2310FNL 150FEL			E 5. Lease Serie NMNM77 6. If Indian, A 7. If Unit or O NMNM13 8. Well Name HOBGOB 9. API Well N 30-015-4 10. Field and LOCO H 11. County or	752 Allottee or Tribe Name CA/Agreement, Name and/or No. 33058 and No. BLIN 7 FEDERAL COM UBB 4H No. 41815-00-S1 Pool or Exploratory Area ILLS-QU-GB-SA	
32.849850 N Lat, 104.002740 W Lon					
12. CHECK THE APPROPRIATE BOX(ES) TO INDICATE NATURE OF NOTICE, REPORT, OR OTHER DATA TYPE OF SUBMISSION TYPE OF ACTION					
Notice of Intent Acidize Deepen Production (Start/Resume) Water Shut-Off Subsequent Report Casing Repair New Construction Recomplete Other Final Abandonment Notice Change Plans Plug and Abandon Temporarily Abandon Other 13. Describe Proposed or Completed Operation: Clearly state all pertinent details, including estimated starting date of any proposed work and approximate duration thereof. If the proposal is to deepen directionally or recomplete horizontally, give subsurface locations and measured and true vertical depths of all pertinent markers and zones. Attach the Bond under which the work will be performed or provide the Bond No. on file with BLMBIA. Required subsequent reports must be filed donce testing has been completed. Final Abandonment Notices must be filed only after all requirements, including reclamation, have been completed and the operator has determined that the site is ready for final inspection. Spur Energy Partners LLC has successfully ran an MIT to put this well in TA status. Please find the chart and current WBD attached for your use. 1. MIRU kill truck Notified BLM of casing integrity test 24-hours in advance 3. Load production csg w/ fresh water treated with 5gals biocide per 130bbl fresh water 4. Pressure test csg to 520# for 30 minutes. 5. RDMO kill truck. Thank you.					
14. I hereby certify that the foregoing is true and correct. Electronic Submission #521984 verified by the BLM Well Information System For SPUR ENERGY PARTNERS LLC, sent to the Carlsbad Committed to AFMSS for processing by PRISCILLA PEREZ on 07/16/2020 (20PP1831SE) Name (Printed/Typed) SARAH E CHAPMAN Title REGULATORY DIRECTOR					
Signature (Electronic S	,	Date 07/15/20		gc 7/30/2020	
THIS SPACE FOR FEDERA Approved By ACCEPTED Conditions of approval, if any, are attached. Approval of this notice does not warrant or certify that the applicant holds legal or equitable title to those rights in the subject lease which would entitle the applicant to conduct operations thereon.		JONATHO TitlePETROLEU	N SHEPARD UM ENGINEER	Accepted for record – NMOCD Date 07/28/2020	
Title 18 U.S.C. Section 1001 and Title 43 U.S.C. Section 1212, make it a crime for any person knowingly and willfully to make to any department or agency of the United States any false, fictitious or fraudulent statements or representations as to any matter within its jurisdiction.					

(Instructions on page 2) ** BLM REVISED **

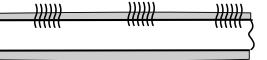
Revisions to Operator-Submitted EC Data for Sundry Notice #521984

	Operator Submitted	BLM Revised (AFMSS)
Sundry Type:	TA SR	TA SR
Lease:	NMNM7752	NMNM7752
Agreement:	NMNM133058	NMNM133058 (NMNM133058)
Operator:	SPUR ENERGY PARTNERS LLC 920 MEMORIAL CITY WAY SUITE 1000 HOUSTON, TX 77024 Ph: 832-930-8502	SPUR ENERGY PARTNERS LLC 920 MEMORIAL CITY WAY STE 1000 HOUSTON, TX 77024 Ph: 281.795.2286
Admin Contact:	SARAH E CHAPMAN REGULATORY DIRECTOR E-Mail: SCHAPMAN@SPUREPLLC.COM Cell: 281-642-5503 Ph: 832-930-8613	SARAH E CHAPMAN REGULATORY DIRECTOR E-Mail: SCHAPMAN@SPUREPLLC.COM Cell: 281-642-5503 Ph: 832-930-8613
Tech Contact:	SARAH E CHAPMAN REGULATORY DIRECTOR E-Mail: SCHAPMAN@SPUREPLLC.COM Cell: 281-642-5503 Ph: 832-930-8613	SARAH E CHAPMAN REGULATORY DIRECTOR E-Mail: SCHAPMAN@SPUREPLLC.COM Cell: 281-642-5503 Ph: 832-930-8613
Location: State: County:	NM EDDY	NM EDDY
Field/Pool:	LOCO HILLS-QU-GB-SA	LOCO HILLS-QU-GB-SA
Well/Facility:	HOBGOBLIN 7 FEDERAL COM UBB 4H Sec 7 T17S R30E Mer NMP SENE 2310FNL 150FEL 32.849850 N Lat, 104.002740 W Lon	HOBGOBLIN 7 FEDERAL COM UBB 4H Sec 7 T17S R30E SENE 2310FNL 150FEL 32.849850 N Lat, 104.002740 W Lon





EST TOC @ 4,510'



11111

TD @ 9,529' Pbtd @ 9,480'

BOTTOM PERF @ 9,445'