AP__111___

C-141s

(6)



January 6, 2020

Mr. Dave Cobrain New Mexico Environmental Department 2905 Rodeo Park Drive East, Bldg. 1 Santa Fe, NM 87SOS-6303

RE: Response Action Report

Flare KOD Pump Sodium Hydroxide Release Marathon Petroleum Company LP, Gallup Refinery (dba Western Refining Southwest, Inc.) EPA ID# NMD000333211

WRG-17-MISC

Dear Mr. Cobrain:

Marathon Petroleum Company LP (dba Western Refining Southwest, Inc.) Gallup Refinery is submitting this Response Action Report for the Flare KOD Pump Sodium Hydroxide Release that occurred on April 21, 2017. The Response Action Report has been enclosed for your review. If there are any questions, please call Brian Moore at 505-726-9745.

Certification

I certify under penalty of law that this document and all attachments were prepared under my direction of supervision according to a system designed to assure that qualified personnel properly gather and evaluate the information submitted. Based on my inquiry of the person or persons who manage the system, or those persons directly responsible for gathering the information, the information submitted is, to the best of my knowledge and belief, true, accurate, and complete. I am aware that there are significant penalties for submitting false information, including the possibility of fine and imprisonment for knowing violations.

Sincerely,

Marathon Petroleum Company LP, Gallup Refinery

Robert S. Hanks

Refinery General Manager

Robert & Harrie

Enclosure

cc C. Chavez NMOCD

L. King, EPA

B. Moore Marathon Gallup Refinery



MARATHON REFINING LOGISTICS SERVICES

RESPONSE ACTION REPORT

FLARE KOD PUMP SODIUM HYDROXIDE RELEASE

MARATHON PETROLEUM COMPANY, LP

GALLUP REFINING DIVISION

GALLUP, NEW MEXICO

EPA ID# NMD000333211



Table of Contents

Executive Summary	3
Introduction	3
General Information	3
Discussion of the Release	3
Characterization of the Release Material	4
Discussion of the Process Area	4
Site Conditions That Affect the Release	4
R em e d i a ti o n Ac ti v it ies	4
Remediation	4
Initial Remediation	4
Additional Remediation	4
Assessment – Soil Confirmation	5
There was no soils remediation conducted therefore no confirmation sampling was conducted	5
Soil Sampling	5
Soil Screening Results	5
Soil Sampling Analytical Results	5
Subsurface Soil Conditions	5
Groundwater Conditions	5
Surface Water Conditions	5
Surface Air and Subsurface Vapor Conditions	5
Regulatory Criteria Comparisons	5
Conclusions and Recommendations	6
Recommended Additional Excavation and Assessment	6



Executive Summary

The Marathon Petroleum Company Gallup Refinery (Refinery) is located 17 miles east of Gallup, New Mexico. This Response Action Report provides the details of the response actions and related data for a sodium hydroxide release on April 20, 2017.

A hose attached to a sandpiper (double diaphragm) pump at the Flare Knockout Drum (KOD) tank ruptured which resulted in a release of approximately 80 barrels of caustic (approximately 20-30% sodium hydroxide) (pH – 12.0) to the surrounding area.

Approximately 20-30 gallons of caustic were pumped from the area into a vacuum truck, which had been diluted with approximately 100 gallons of water, and pumped into the refinery sewer system at a pH of 8.0.

Introduction

The Marathon Petroleum Company Gallup Refinery (Refinery) is located approximately 17 miles east of Gallup, McKinley County, New Mexico along the north side of Interstate Highway I-40. The physical address is I-40, Exit #39 Jamestown, New Mexico 87347. The Refinery property covers approximately 810 acres. Figure 1 presents the location of the caustic knockout drum (KOD) flare in the northwestern portion of the Refinery. Figure 2 presents an aerial photograph of the caustic KOD flare release area. Figure 3 presents a closeup of the release area.

General Information

The Refinery processes Four Corners area crude oil which is transported by pipeline or tanker truck. Various refinery unit processes are operated, including crude distillation, reforming, fluidized catalytic cracking, alkylation, sulfur recovery, merox treating, and hydrotreating. Current and past operations have produced gasoline, diesel fuels, jet fuels, kerosene, propane, butane, and residual fuel.

Discussion of the Release

At 09:30 PM on April 20, 2017, during regular rounds, an operator noticed the hose to the sandpiper pump had ruptured spraying caustic (20-30% sodium hydroxide) from the hose. During the operator's previous round of the area at approximately 07:00 PM, there was no problem observed. The operator that found the leak turned off the sandpiper pump and blocked it in. The shift foreman, refinery manager, and the Environmental Department were notified of the incident. Maintenance personnel used a vacuum truck with approximately 100 gallons of water in the tank, to collect approximately 20-30 gallons of caustic. The collected water/caustic mixture, with a pH value of 8, was discharged to a sewer drain to tank T-35. Maintenance personnel also sprayed water on surrounding equipment in an attempt to clean the equipment of caustic. Pumping and transfer of the caustic was switched to the east caustic pump. The area was taped off using barricade tape to limit access.

The initial estimate of the release was four barrels. After further investigation on the morning of April 21, 2017, it was apparent that the release was larger than initially estimated. Based on mass balance calculations of the



KOD tank, where the caustic was stored, the release volume was estimated to be 80 bbls. Photos of the release area can be found in Appendix B.

Verbal notifications to New Mexico Oil Conservation Division (OCD) (Carl Chavez) were made on April 21, 2017 at 12:30 PM and New Mexico Enviornmental Department (NMED) at 12:47 PM (voice mail to Kristin VanHorn.

Characterization of the Release Material

The material released to the ground consisted of caustic (20-30% sodium hydroxide (NaOH)) from the KOD tank. Approximately 80 bbls of the caustic contacted the ground. The Safety Data Sheet (SDS) for the caustic is presented in Appendix C for NMED's review

Discussion of the Process Area

The KOD tank is located approximately 300 feet northwest of Tank 102 and is adjacent to the old American Petroleum Institute (API) oil/water separator. The flare KOD removes liquids and the caustic is used to remove H_2S and other impurities from the gas stream.

Site Conditions That Affect the Release

Local site topographic features include southeastern high ground gradually decreasing to a northwestern lowland fluvial plain. Refinery elevations range from 7,040 feet to 6,860 feet (ft) above mean sea level (amsl). The approximate elevation of the area of the KOD tank is 6,915 ft msl.

Remediation Activities

Remediation activities consists of the actions taken by plant personnel to address the release and mitigate any further contact of the released material with the surrounding area including the subsurface and surficial waters.

Remediation

The caustic release remediation consisted of the initial liquid caustic removal via vacuum truck. Maintenance personnel also sprayed water on surrounding equipment in an attempt to remove the caustic from the equipment.

Initial Remediation

The maintenance department was called to remove the caustic from the pump containment. Maintenance was also instructed to add 100 gallons of water to the vacuum truck before they vacuumed the caustic (20-30 gallons) into the truck. The diluted caustic was pumped down the sewer drain to Tank T-35 at a pH of 8. Maintenance also had sprayed water on the surrounding equipment in an attempt to remove the caustic.

Intitial estimates of the release volume was four barrels. The release volume was later revised to 80 barrels of caustic in the morning when it was found that spillage into the old API separator footprint had enlarged the spill footprint. The area was barricaded with barricade tape to isolate the release area until the area was deemed safe by operations.

Additional Remediation

No additional remediation was conducted.



Assessment - Soil Confirmation

There was no soils remediation conducted therefore no confirmation sampling was conducted.

Soil Sampling

As stated above, no soil confirmation sampling was conducted.

Soil Screening Results

No soil screening was conducted.

Soil Sampling Analytical Results

As stated above, no soil sampling was conducted, therefore, no analytical results were received.

Subsurface Soil Conditions

No soil borings or monitor wells were installed during the investigation because of the small amount of material released.

Groundwater Conditions

A groundwater investigation was not conducted. The nearest monitoring wells are OAPIS-1 (112 feet west) and NAPIS-2 (148 feet north). The depth to groundwater in OAPIS-1 in August 2019 was 8.73 ft below ground surface (bgs) or 6,905.64 feet elevation. The depth to groundwater in NAPIS-2 in August 2019 was 8.4 feet bgs or 6,903.5 feet elevation. These monitoring wells have not been analyzed for pH.

Surface Water Conditions

The Flare KOD Caustic release flowed northward below the KOD and into the old API separator pit pooling in a depression. The release was confined to the plant property and did not reach surface water.

Surface Air and Subsurface Vapor Conditions

The area was immediately blocked off to traffic. The refinery fire department began monitoring the area with LEL/H_2S monitors. There were no elevated H2S or LEL readings. The spill response personnel vacuumed the spill material from the ground and from within the old API separator containment. The environmental department was notified of the incident.

Regulatory Criteria Comparisons

The potential cleanup levels (i.e., screening levels) are specified in NMED's *Risk Assessment Guidance for Site Investigations and Remediation* dated March 2017 and in the Environmental Protection Agency's (EPA) Regional Screening Levels dated June 2017, if NMED values are not available.

For non-residential properties (e.g., the Refinery), the soil screening levels (SSLs) must be protective of commercial/industrial workers throughout the upper one foot of surface soils and construction workers throughout the upper ten feet based on NMED criteria. NMED residential soil screening levels are applied to the upper ten feet and soil screening levels for protection of groundwater apply throughout the vadose zone. EPA soil screening levels for direct contact exposure apply to the upper two feet of the vadose zone. The cleanup Printed on Jan 14, 2020

Page 5 of 6



criteria for caustic (20-30% sodium hydroxide) are not available in either the NMED Risk Assessment Guidance or the EPA's Regional Screening Levels.

Conclusions and Recommendations

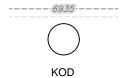
At 09:30 PM on April 20, 2017, during regular rounds, an operator noticed the hose to the sandpiper pump had ruptured. Caustic (20-30% sodium hydroxide) was spraying from the ruptured hose. The sandpiper pump was immediately shut down and maintenance personnel used a vacuum truck, with approximately 100 gallons of water in the tank, to collect approximately 20-30 gallons of caustic. The collected water/caustic mixture, with a pH value of 8, was discharged to a sewer drain to tank T-35.

Recommended Additional Excavation and Assessment

This near surface release is unlikely to pose a threat to groundwater resources. The caustic-contaminated soil has most likely been neutralized by precipitation seeping into the soil. However, several soil samples in the release footprint should be collected to a depth of one foot below ground surface and analyzed for pH (Figure 4). An additional soil sample collected from the same depth should also be collected outside the footprint of the release to establish a background pH for near surface soils.

Figures





age Cite: Trihydro Corperation — UAS Aerial Photography — Publication: 2018

EXISTING CONTAINMENT ELEVATION CONTOURS (INTERVAL = 1')

TANK

KNOCKOUT DRUM



MARATHON PETROLEUM COMPANY **GALLUP REFINERY GALLUP, NEW MEXICO**

Scale:1" = 300'

Date:12/24/2019 File: GALLUP_KODCAUSTICRELEASE-201912



------6935-----

EXISTING CONTAINMENT ELEVATION CONTOURS (INTERVAL = 1')

SPILL EXTENT

KOD

KNOCKOUT DRUM



1252 Commerce Drive Laramie, Wyoming 82070 www.trihydro.com (P) 307/745.7474 (F) 307/745.7729

RELEASE AREA OVERVIEW KOD CAUSTIC RELEASE

MARATHON PETROLEUM COMPANY **GALLUP REFINERY GALLUP, NEW MEXICO**

Scale:1" = 50'

Date:12/24/2019 File: GALLUP_KODCAUSTICREL-OV-201912



-----6935-----

EXISTING CONTAINMENT ELEVATION CONTOURS (INTERVAL = 1')

RELEASE EXTENT

KOD

KNOCKOUT DRUM



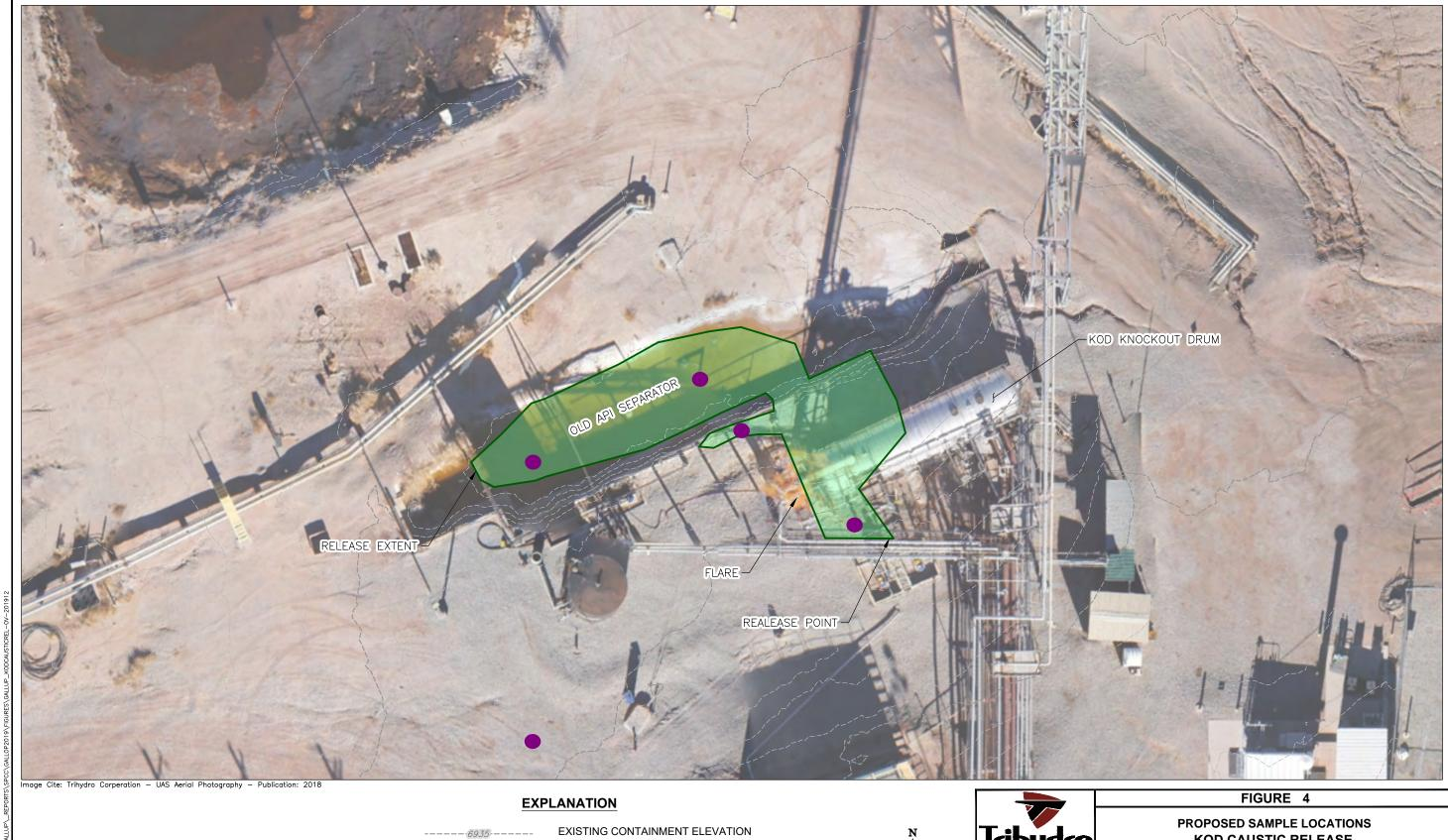
Tribudro 1252 Commerce Drive Laramie, Wyoming 82070 www.trihydro.com (P) 307/745.7779

CLOSE UP OF RELEASE AREA KOD CAUSTIC RELEASE

MARATHON PETROLEUM COMPANY **GALLUP REFINERY GALLUP, NEW MEXICO**

Scale:1" = 20'

Date:12/24/2019 File: GALLUP_KODCAUSTICREL-OV-201912





KOD

EXISTING CONTAINMENT ELEVATION CONTOURS (INTERVAL = 1')

RELEASE EXTENT

PROPOSED SOIL SAMPLE LOCATIONS

KNOCKOUT DRUM



Tribudro 1252 Commerce Drive Laramie, Wyoming 82070 www.trihydro.com (P) 307/745.7779

KOD CAUSTIC RELEASE

MARATHON PETROLEUM COMPANY **GALLUP REFINERY GALLUP, NEW MEXICO**

Scale:1" = 20'

Date:12/24/2019 File: GALLUP_KODCAUSTICREL-OV-201912

Appendix A: Form C-141 (April 20, 2017) – April 20, 2017 Caustic Release

District I
1625 N. French Dr., Hobbs, NM 88240
District II
811 S. First St., Artesia, NM 88210
District III
1000 Rio Brazos Road, Aztec, NM 87410
District IV District IV 1220 S. St. Francis Dr., Santa Fe, NM 87505

State of New Mexico Energy Minerals and Natural Resources

Form C-141 Revised April 3, 2017

Oil Conservation Division 1220 South St. Francis Dr. Santa Fe, NM 87505


Submit 1 Copy to appropriate District Office in accordance with 19.15.29 NMAC.


			Rele	ease Notific	cation	and Co	rrective A	ction		
						OPERA	ГOR	X Initia	al Report	
Name of Company Western Refining					Contact	William Bailey		1		
Address 92 Giant Crossing Road, Gallup, NM 87301				,	Telephone 1	No. 50	5-726-9743			
]	Facility Typ	e Pe	troleum Refinery				
Surface Ow	ner			Mineral C)wner			API No		
				LOCA	ATION	OF REI	LEASE			
Unit Letter	Section	Township	Range	Feet from the	North/	South Line	Feet from the	East/West Line	County	
	28	15N	15W						McKinley	
L	<u> </u>		Latitud	le 35° 29′ 26″	Le	ngitude 10	8° 25' 45"	NAD83		
			Ziiiiiii			_		1411000		
Type of Relea	ace Sodiun	n Hydroxide Leak		NAI	UKE	OF RELI	Release 80 bbls	Volume F	Recovered 30 gal	
Source of Rel		API Caustic Pump	Hose from Fla	are KOD Tank			our of Occurrence		Hour of Diggary 04/20/2017	
Was Immedia		····				If YES, To		2100 nrs Buto arra	Hour of Discovery 2130 hrs	
		X	Yes	No 🗌 Not Re	equired	NRC/ NM OCD	(C. Chavez) / NMED H	HWB (K. VanHom - msg)		
By Whom?	Janelle Ve	estal				Date and H	our 04/21/2014 1	i 150 hrs / 1230 hrs / 1247	7 hrs	
Was a Watero	course Read	ched?				If YES, Volume Impacting the Watercourse.				
			Yes X] No						
If a Watercou	rse was Im	pacted, Descri	be Fully.*	*						
N/A		,	•							
Describe Cau	se of Probl	em and Remed	dial Action	n Taken.*						
Describe Cause of Problem and Remedial Action Taken.* At 2130 hr on 4/20/2017, during regular rounds, operator noticed the hose to the sandpiper pump had ruptured. Caustic (20-30% sodium hydroxide - SDS attached) was spraying out of the hote. Previous round of the area at approximately 1900 hr on 4/20/2017 had shown no problem with this pump hose. The operator who found the leak donned the proper PPE, tumed off the sandpiper, and blocked it in. The shift foreman, refinery manager, and Environmental Department were notified of the incident. Maintenance pumped approximately 20-30 gallons of caustic into a vacuum truck. Initial estimates of the leak were less than 4 bbts. Maintenance also sprayed water on surrounding equipment in an attemp to clean off the caustic. Pumping of the caustic was switched to the east caustic pump. The area was taped off with barricade tape to limit access. After further investigation the following morning.										
it was apparent that Based on the initial r			lank where the	caustic came from, estimate	es of the leak	volume are approxi	nately 80 bbls.			
Based on the initial mass balance calculations on the KOD tank where the caustic came from, estimates of the leak volume are approximately 80 bbls. Describe Area Affected and Cleanup Action Taken.*										
The caustic and cleaning water was somewhat confined to the caustic pump containment. A volume spilled over a retaining wall to a bernied area North of the pump and KOD tank. A volume also sprayed surrounding equipment and out of										
the containments to surrounding ground. A cleanup action plan will be established.										
									uant to NMOCD rules and	
regulations all operators are required to report and/or file certain release notifications and perform corrective actions for releases which may endanger										
public health or the environment. The acceptance of a C-141 report by the NMOCD marked as "Final Report" does not relieve the operator of liability should their operations have failed to adequately investigate and remediate contamination that pose a threat to ground water, surface water, human health										
or the environment. In addition, NMOCD acceptance of a C-141 report does not relieve the operator of responsibility for compliance with any other										
federal, state,					oport de	os not renev	o the operator of t	esponsionity for ec	mphanee with any other	
		-			i		OIL CONS	SERVATION	DIVISION	
Signature:	Will	lsam i	Beil	Eu.						
Ar			Approved by Environmental Specialist:							
Printed Name	: William B	ailey				- •				
Title: Envir	onmental Su	pervisor			A	Approval Date	2:	Expiration I	Date:	
E-mail Address: William.Bailey@wnr.com Conditions of Approval:										
					\dashv	onamona Of	Thhroun.		Attached	
Date: 04/27/	2014		Phone:	505-726-9743						

^{*} Attach Additional Sheets If Necessary

Appendix B: Photographs Of Release

































Appendix C: Safety Data Sheets (SDS)

Material Safety Data Sheet Sodium Hydroxide 20-30%

ACC# 88810

Section 1 - Chemical Product and Company Identification

MSDS Name: Sodium Hydroxide 20-30%

Catalog Numbers: M-090, M090, MCC-030345, NC9168938, NC9453737, NC9648407, NC9848909, NC9872309,

XXCMS0204L, XXNAOH20%200LI, XXSODHY6N20L **Synonyms:** Caustic Soda; Soda Lye; Sodium Hydrate.

Company Identification:

Fisher Scientific 1 Reagent Lane Fair Lawn, NJ 07410

For information, call: 201-796-7100 Emergency Number: 201-796-7100

For CHEMTREC assistance, call: 800-424-9300

For International CHEMTREC assistance, call: 703-527-3887

Section 2 - Composition, Information on Ingredients

CAS#	Chemical Name	Percent	EINECS/ELINCS
7732-18-5	Water	70-80	231-791-2
1310-73-2	Sodium hydroxide	20-30	215-185-5

Section 3 - Hazards Identification

EMERGENCY OVERVIEW

Appearance: Clear liquid.

Danger! Corrosive. Causes eye and skin burns. May cause severe respiratory tract irritation with possible burns. May

cause severe digestive tract irritation with possible burns.

Target Organs: Eyes, skin, mucous membranes.

Potential Health Effects

Eye: Causes eye burns. May cause chemical conjunctivitis and corneal damage.

Skin: Causes skin burns. May cause deep, penetrating ulcers of the skin. May cause skin rash (in milder cases), and cold and clammy skin with cyanosis or pale color.

Ingestion: May cause severe and permanent damage to the digestive tract. Causes gastrointestinal tract burns. May cause perforation of the digestive tract. Causes severe pain, nausea, vomiting, diarrhea, and shock. May cause systemic effects.

Inhalation: Irritation may lead to chemical pneumonitis and pulmonary edema. Causes severe irritation of upper respiratory tract with coughing, burns, breathing difficulty, and possible coma. Causes chemical burns to the respiratory tract. Aspiration may lead to pulmonary edema. May cause systemic effects.

Chronic: Prolonged or repeated skin contact may cause dermatitis. Effects may be delayed.

Section 4 - First Aid Measures

Eyes: In case of contact, immediately flush eyes with plenty of water for a t least 15 minutes. Get medical aid immediately.

Skin: In case of contact, immediately flush skin with plenty of water for at least 15 minutes while removing contaminated clothing and shoes. Get medical aid immediately. Wash clothing before reuse.

Ingestion: If swallowed, do NOT induce vomiting. Get medical aid immediately. If victim is fully conscious, give a cupful of water. Never give anything by mouth to an unconscious person.

Inhalation: If inhaled, remove to fresh air. If not breathing, give artificial respiration. If breathing is difficult, give oxygen. Get medical aid.

Notes to Physician: Treat symptomatically and supportively.

Section 5 - Fire Fighting Measures

General Information: As in any fire, wear a self-contained breathing apparatus in pressure-demand, MSHA/NIOSH (approved or equivalent), and full protective gear. During a fire, irritating and highly toxic gases may be generated by thermal decomposition or combustion. Use water spray to keep fire-exposed containers cool. Use water with caution and in flooding amounts. Vapors may be heavier than air. They can spread along the ground and collect in low or confined areas. Contact with metals may evolve flammable hydrogen gas. Containers may explode when heated. Non-combustible, substance itself does not burn but may decompose upon heating to produce irritating, corrosive and/or toxic fumes.

Extinguishing Media: Do NOT get water inside containers. For small fires, use dry chemical, carbon dioxide, or water spray. For large fires, use dry chemical, carbon dioxide, alcohol-resistant foam, or water spray. Cool containers with flooding quantities of water until well after fire is out.

Flash Point: Not applicable.

Autoignition Temperature: Not applicable. **Explosion Limits, Lower:** Not available.

Upper: Not available.

NFPA Rating: (estimated) Health: 3; Flammability: 0; Instability: 1

Section 6 - Accidental Release Measures

General Information: Use proper personal protective equipment as indicated in Section 8.

Spills/Leaks: Absorb spill with inert material (e.g. vermiculite, sand or earth), then place in suitable container. Avoid runoff into storm sewers and ditches which lead to waterways. Clean up spills immediately, observing precautions in the Protective Equipment section. Provide ventilation.

Section 7 - Handling and Storage

Handling: Wash thoroughly after handling. Use only in a well-ventilated area. Do not breathe dust, vapor, mist, or gas. Do not get in eyes, on skin, or on clothing. Keep container tightly closed. Do not ingest or inhale. Discard contaminated shoes.

Storage: Keep container closed when not in use. Store in a cool, dry, well-ventilated area away from incompatible substances. Keep away from strong acids. Keep away from metals. Keep away from flammable liquids. Keep away from organic halogens.

Section 8 - Exposure Controls, Personal Protection

Engineering Controls: Facilities storing or utilizing this material should be equipped with an eyewash facility and a safety shower. Use adequate general or local exhaust ventilation to keep airborne concentrations below the permissible exposure limits.

Exposure Limits

Chemical Name	ACGIH	NIOSH	OSHA - Final PELs
Water	none listed	none listed	none listed
Sodium hydroxide	2 mg/m3 Ceiling	10 mg/m3 IDLH	2 mg/m3 TWA

OSHA Vacated PELs: Water: No OSHA Vacated PELs are listed for this chemical. Sodium hydroxide: No OSHA

Vacated PELs are listed for this chemical.

Personal Protective Equipment

Eyes: Wear chemical splash goggles and face shield.

Skin: Wear appropriate protective gloves to prevent skin exposure.

Clothing: Wear appropriate protective clothing to prevent skin exposure.

Respirators: A respiratory protection program that meets OSHA's 29 CFR 1910.134 and ANSI Z88.2 requirements or

European Standard EN 149 must be followed whenever workplace conditions warrant respirator use.

Section 9 - Physical and Chemical Properties

Physical State: Liquid Appearance: Clear Odor: none reported

pH: Alkaline

Vapor Pressure: 14 mm Hg

Vapor Density: >1.0

Evaporation Rate: Not available.

Viscosity: >1 (ether=1) Boiling Point: 212 deg F

Freezing/Melting Point:32 deg F

Decomposition Temperature: Not available. **Solubility:** Completely soluble in water.

Specific Gravity/Density:1.0 Molecular Formula:NaOH Molecular Weight:Not available.

Section 10 - Stability and Reactivity

Chemical Stability: Stable at room temperature in closed containers under normal storage and handling conditions. **Conditions to Avoid:** Extreme temperatures.

Incompatibilities with Other Materials: Metals, acids, flammable liquids, halogenated organics (e.g. dibromoethane, hexachlorobenzene, methyl chloride, trichloroethylene), aluminum, tin, zinc, nitromethane, nitro compounds.

Hazardous Decomposition Products: Toxic fumes of sodium oxide.

Hazardous Polymerization: Has not been reported.

Section 11 - Toxicological Information

RTECS#:

CAS# 7732-18-5: ZC0110000 **CAS#** 1310-73-2: WB4900000

LD50/LC50: CAS# 7732-18-5:

Oral, rat: LD50 = >90 mL/kg;

CAS# 1310-73-2:

Draize test, rabbit, eye: 400 ug Mild; Draize test, rabbit, eye: 1% Severe;

Draize test, rabbit, eye: 50 ug/24H Severe; Draize test, rabbit, eye: 1 mg/24H Severe; Draize test, rabbit, skin: 500 mg/24H Severe;

https://fscimage.fishersci.com/msds/88810.htm (3 of 5)11/1/2006 12:25:28 PM

Carcinogenicity:

CAS# 7732-18-5: Not listed by ACGIH, IARC, NTP, or CA Prop 65. CAS# 1310-73-2: Not listed by ACGIH, IARC, NTP, or CA Prop 65.

Epidemiology: No information found **Teratogenicity:** No information found

Reproductive Effects: No information found

Mutagenicity: No information found **Neurotoxicity:** No information found

Other Studies:

Section 12 - Ecological Information

No information available.

Section 13 - Disposal Considerations

Chemical waste generators must determine whether a discarded chemical is classified as a hazardous waste. US EPA guidelines for the classification determination are listed in 40 CFR Parts 261.3. Additionally, waste generators must consult state and local hazardous waste regulations to ensure complete and accurate classification.

RCRA P-Series: None listed. RCRA U-Series: None listed.

Section 14 - Transport Information

	US DOT	Canada TDG
Shipping Name:	SODIUM HYDROXIDE SOLUTION	No information available.
Hazard Class:	8	
UN Number:	UN1824	
Packing Group:	II	

Section 15 - Regulatory Information

US FEDERAL

TSCA

CAS# 7732-18-5 is listed on the TSCA inventory.

CAS# 1310-73-2 is listed on the TSCA inventory.

Health & Safety Reporting List

None of the chemicals are on the Health & Safety Reporting List.

Chemical Test Rules

None of the chemicals in this product are under a Chemical Test Rule.

Section 12b

None of the chemicals are listed under TSCA Section 12b.

TSCA Significant New Use Rule

None of the chemicals in this material have a SNUR under TSCA.

CERCLA Hazardous Substances and corresponding RQs

CAS# 1310-73-2: 1000 lb final RQ; 454 kg final RQ

SARA Section 302 Extremely Hazardous Substances

None of the chemicals in this product have a TPQ.

SARA Codes

CAS # 1310-73-2: immediate, reactive.

Section 313 No chemicals are reportable under Section 313.

Clean Air Act:

This material does not contain any hazardous air pollutants.

This material does not contain any Class 1 Ozone depletors.

This material does not contain any Class 2 Ozone depletors.

Clean Water Act:

CAS# 1310-73-2 is listed as a Hazardous Substance under the CWA.

None of the chemicals in this product are listed as Priority Pollutants under the CWA.

None of the chemicals in this product are listed as Toxic Pollutants under the CWA.

OSHA:

None of the chemicals in this product are considered highly hazardous by OSHA.

STATE

CAS# 7732-18-5 is not present on state lists from CA, PA, MN, MA, FL, or NJ.

CAS# 1310-73-2 can be found on the following state right to know lists: California, New Jersey, Pennsylvania, Minnesota, Massachusetts.

California Prop 65

California No Significant Risk Level: None of the chemicals in this product are listed.

European/International Regulations European Labeling in Accordance with EC Directives Hazard Symbols:

C.

Risk Phrases:

R 35 Causes severe burns.

Safety Phrases:

S 26 In case of contact with eyes, rinse immediately with plenty of water and seek medical advice.

S 37/39 Wear suitable gloves and eye/face protection.

S 45 In case of accident or if you feel unwell, seek medical advice immediately (show the label where possible).

WGK (Water Danger/Protection)

CAS# 7732-18-5: No information available.

CAS# 1310-73-2: 1

Canada - DSL/NDSL

CAS# 7732-18-5 is listed on Canada's DSL List.

CAS# 1310-73-2 is listed on Canada's DSL List.

Canada - WHMIS

This product has a WHMIS classification of E.

This product has been classified in accordance with the hazard criteria of the Controlled Products Regulations and the MSDS contains all of the information required by those regulations.

Canadian Ingredient Disclosure List

CAS# 1310-73-2 is listed on the Canadian Ingredient Disclosure List.

Section 16 - Additional Information

MSDS Creation Date: 12/12/1997 **Revision #6 Date**: 10/05/2004

The information above is believed to be accurate and represents the best information currently available to us. However, we make no warranty of merchantability or any other warranty, express or implied, with respect to such information, and we assume no liability resulting from its use. Users should make their own investigations to determine the suitability of the information for their particular purposes. In no event shall Fisher be liable for any claims, losses, or damages of any third party or for lost profits or any special, indirect, incidental, consequential or exemplary damages, howsoever arising, even if Fisher has been advised of the possibility of such damages.

AP__111___

C-141s

(6)

From: <u>Vestal, Janelle</u>

To: <u>Chavez, Carl J, EMNRD</u>

Cc:VanHorn, Kristen, NMENV; Moore, JohnSubject:[EXT] Initial C-141 FCC Slurry Line LeakDate:Friday, December 6, 2019 11:41:12 AM

Attachments: <u>image003.png</u>

2019-11-26 C141 FCC Slurry Line Leak - INITIAL.pdf

Good Morning Carl,

Attached please find the Initial C-141 Release Notification for the release on 11/26/19 of FCC Slurry Oil.

Thank you for your attention to this matter,

Janelle Vestal | Environmental Engineer

Gallup Refinery JVestal1@Marathonpetroleum.com

Marathon Petroleum Company

92 Giant Crossing RoadGallup, NM 87301505 726 9721

m: 505 285 8193

www.marathonpetroleum.com



District I
1625 N. French Dr., Hobbs, NM 88240
District II
811 S. First St., Artesia, NM 88210
District III
1000 Rio Brazos Road, Aztec, NM 87410
District IV
1220 S. St. Francis Dr., Santa Fe, NM 87505

State of New Mexico Energy Minerals and Natural Resources Department

Oil Conservation Division 1220 South St. Francis Dr. Santa Fe, NM 87505 Form C-141 Revised August 24, 2018 Submit to appropriate OCD District office

Incident ID	
District RP	
Facility ID	
Application ID	

Release Notification

Responsible Party

	Marathon – Gallup R	ennery		OGRID					
Contact Name: JOI	IN MOORE			Contact Telephone: 505-722-0205					
Contact email: JMO	ontact email: JMOORE5@MARATHONPETROLEUM.COM								
Contact mailing addr 92 Giant Crossing R		301							
		Locatio	n of R	elease S	Source				
atitude 35°29'29.70'	'N (NAD 83 in decimal de	grees to 5 decimal pla		Longitude	108°25'25.00"W				
Site Name: Gallup Re	finery			Site Type	: Refinery				
Date Release Discove	red: 11/26/19			API# (if a)	pplicable)				
Unit Letter Section	n Township	Range		Cot	inty				
Onit Letter 1 Secure	n Township	1	Mak	Cinley	anty				
SWNE 33	15N nte ☐ Federal ☐ 7	15W Tribal ⊠ Private Nature a	(Name:		Release)		
SWNE 33 urface Owner: Sta	nte Federal 7	ribal Private Nature al	(Name:	lume of	ic justification for the ve	blumes provided below))		
SWNE 33 urface Owner: St	nte Federal 7	ribal Private Nature al	(Name:	lume of		olumes provided below) ered (bbls)			
SWNE 33 urface Owner: Sta	nte Federal 7	Nature at that apply and attack (bbls)	(Name:	lume of	ic justification for the ve	ered (bbls)			
SWNE 33 urface Owner: Sta	erial(s) Released (Select Volume Release Volume Released Is the concentration	Nature and attack to the control of	e (Name: nd Vo	lume of	Volume Recove	ered (bbls)			
SWNE 33 urface Owner: Sta	erial(s) Released (Select Volume Release Volume Released Is the concentration	Nature and all that apply and attacked (bbls) ed (bbls) ation of dissolved the control of the c	e (Name: nd Vo	lume of	Volume Recove	ered (bbls) ered (bbls)			
SWNE 33 Surface Owner: Sta	erial(s) Released (Select Volume Release Volume Release Is the concentration produced water	Nature and attack that apply and attack (bbls) ation of dissolved (bbls) ation of dissolved (bbls) ation (bbls) ation (bbls) ation (bbls) ation (bbls) ation (bbls)	e (Name: nd Vo	lume of	Volume Recove	ered (bbls) ered (bbls) ered (bbls)			
SWNE 33 urface Owner: Sta	rial(s) Released (Select Volume Release Volume Released Is the concentrate produced water Volume Released Volume Released	Nature and all that apply and attaced (bbls) action of dissolved (bbls) action of dissolved (bbls) action of dissolved (bbls) action (bbls)	e (Name: nd Vo	lume of	Volume Recove	ered (bbls) ered (bbls) ered (bbls)			

Form C-141 Page 2

State of New Mexico Oil Conservation Division

Incident ID	
District RP	
Facility ID	
Application ID	

Was this a major release as defined by 19.15.29.7(A) NMAC?	If YES, for what reason(s) does the	responsible party consider this a major release?
☐ Yes ⊠ No		
If YES, was immediate r	Inotice given to the OCD? By whom?	Γο whom? When and by what means (phone, email, etc)?
	Initia	al Response
The responsible	party must undertake the following actions imm	ediately unless they could create a safety hazard that would result in injury
☐ The source of the rel	ease has been stopped.	
	is been secured to protect human health	h and the environment.
어린 생생이 되었다. 한 사람이 내려를 하였다.	[1] [1] 2 [1] [1] [2 [2] [2 [2] [2] [2] [2] [2] [2] [2]	s or dikes, absorbent pads, or other containment devices.
	ecoverable materials have been remove	
	d above have not been undertaken, exp	
		100 mm
has begun, please attach	a narrative of actions to date. If reme	nce remediation immediately after discovery of a release. If remediation edial efforts have been successfully completed or if the release occurred aC), please attach all information needed for closure evaluation.
regulations all operators are public health or the environ failed to adequately investig	required to report and/or file certain releas nent. The acceptance of a C-141 report by ate and remediate contamination that pose	to the best of my knowledge and understand that pursuant to OCD rules and e notifications and perform corrective actions for releases which may endanger the OCD does not relieve the operator of liability should their operations have a threat to groundwater, surface water, human health or the environment. In tor of responsibility for compliance with any other federal, state, or local laws
Printed Name:	Moore	Title: ENVIRONMENTAL SUPERVISOR
Signature: John	atu	Date: 12-6-19
email: Smoore 50 m	arathonpetroleum, com	Telephone: 505-863-3205
OCD Only		
Received by:		Date:



Chavez, Carl J, EMNRD

From: Vestal, Janelle <JVestal1@Marathonpetroleum.com>

Sent: Thursday, November 7, 2019 4:00 PM

To: Chavez, Carl J, EMNRD

Cc: VanHorn, Kristen, NMENV; Moore, John **Subject:** [EXT] Initial C-141 Line Leak at Truck Rack

Attachments: 2018-10-27 Line Leak at Truck Rack - INITIAL.pdf

Good Afternoon Carl,

Attached please find the Initial C-141 Release Notification for the release on 10/27/19 from a leaking underground gasoline transfer line at the Truck Rack.

Thank you for your attention to this matter,

Janelle Vestal | Environmental Engineer Gallup Refinery JVestal1@Marathonpetroleum.com

Marathon Petroleum Company

92 Giant Crossing Road Gallup, NM 87301 o: 505 726 9721 m: 505 285 8193

www.marathonpetroleum.com



District I 1625 N, French Dr., Hobbs, NM 88240 District II 811 S. First St., Artesia, NM 88210 District III 1000 Rio Brazos Road, Aztec, NM 87410 District IV 1220 S. St. Francis Dr., Santa Fe, NM 87505

State of New Mexico Energy Minerals and Natural Resources Department

Oil Conservation Division 1220 South St. Francis Dr. Santa Fe, NM 87505

	Form C-141
	Revised August 24, 2018
Submit to appr	ropriate OCD District office

Incident ID	
District RP	
Facility ID	
Application ID	

Release Notification


			Re	sponsi	ble Pa	rty					
Responsible	e Party: Ma	arathon - Gallup R	Refinery		OGRID						
Contact Na	me: JOHN	MOORE			Contact Telephone: 505-722-0205						
Contact em	ail: JMOOF	RE5@MARATHO	NPETROLEUM	I.COM		t # (assigned by OCD)	and the second second				
	iling address rossing Road	s: d, Gallup, NM 873	301								
atitude 35°		NAD 83 in decimal deş	Locatio	37 77 EV		Source e <u>108°25'25.00</u> "W					
Site Name:	Gallup Refir	nery			Site Typ	e: Refinery					
Date Release	Discovered	1: 10/27/19			API# (if a	and the state of the Wall					
Unit Letter	Section	Township	Range		Co	unty					
SWNE	33	15N	15W	McKi		unty					
74 . 0	Materia	l(s) Released (Select a	Nature an		A313 3/10 E	772771177	volumes provided below)				
Crude Oi		Volume Release	ed (bbls)			Volume Recov					
Produced	Water	Volume Release	d (bbls)			Volume Recovered (bbls)					
		Is the concentrate produced water	tion of dissolved >10,000 mg/l?	chloride i	in the	☐ Yes ☐ No					
Condensa	te	Volume Release	d (bbls)			Volume Recov	ered (bbls)				
Natural G	as	Volume Release	d (Mcf)			Volume Recov	ered (Mcf)				
Other (describe) Volume/Weight Released (provide units Pleaded Gasoline Estimated greater than 100 BBLS Gasol				de units) S Gasoline	Volume/Weight Recovered (provide units)						
☐ Natural G	as scribe)	Volume Release	d (Mcf) Released (provid	de units) S Gasoline	e to	Volume Recove	ered (Mcf) It Recovered (provide units)				

Form C-141 Page 2

State of New Mexico Oil Conservation Division

Incident ID	
District RP	
Facility ID	
Application ID	

Was this a major release as defined by 19.15.29.7(A) NMAC? ☐ Yes ☐ No	If YES, for what reason(s) does the res The quantity is estimated to be greater	sponsible party consider this a major release? than 25 BBLS.
If YES, was immediate n John Moore notified Carl	otice given to the OCD? By whom? To Chavez, OCD, on 11/5/19, after it was o	whom? When and by what means (phone, email, etc)? determined the leak was likely greater than 100 BBLS.
	Initial	Response
The responsible p	party must undertake the following actions immedi	iately unless they could create a safety hazard that would result in injury
	s been secured to protect human health a	and the environment. or dikes, absorbent pads, or other containment devices.
	coverable materials have been removed above have not been undertaken, explain	1, 1, 1, 1, 1, 1, 1, 1, 1, 1, 1, 1, 1, 1
nas begun, please attach a within a lined containment I hereby certify that the infor- regulations all operators are r	narrative of actions to date. If remediate area (see 19.15.29.11(A)(5)(a) NMAC) mation given above is true and complete to the equired to report and/or file certain release needs	e remediation immediately after discovery of a release. If remediation all efforts have been successfully completed or if the release occurred), please attach all information needed for closure evaluation. The best of my knowledge and understand that pursuant to OCD rules and otifications and perform corrective actions for releases which may endanger
failed to adequately investiga	tent. The acceptance of a C-141 report by the te and remediate contamination that pose a tl	e OCD does not relieve the operator of liability should their operations have hreat to groundwater, surface water, human health or the environment. In of responsibility for compliance with any other federal, state, or local laws
Printed Name:	Moore	Title: ENVIRONMENTAL SUPERINTENDENT
Signature:	ttte	Date: 11 -7-19
email: smoore 5 @	marathon petroleum, com	Telephone: 505-863-3205
OCD Only		
Received by:		Date:





October 4, 2019

Mr. John E. Kieling, Chief New Mexico Environmental Department 2905 Rodeo Park Drive East, Bldg. 1 Santa Fe, NM 87SOS-6303

RE: Response Action Report

Tank 35 - Oil Water Release

Marathon Petroleum Company LP, Gallup Refinery

(dba Western Refining Southwest, Inc.)

EPA ID# NMD000333211

WRG-18-MISC

Dear Mr. Kieling:

Marathon Petroleum Company LP (dba Western Refining Southwest, Inc.) Gallup Refinery is submitting this Response Action Report for the Tank 35 – Oil Water Release that occurred on July 30, 2017. The Response Action Report has been enclosed for your review. If there are any questions, please contact me at 505-726-9745.

Sincerely,

Marathon Petroleum Company LP, Gallup Refinery

Brian K. Moore

Senior HES Professional

Enclosure

CC

K. Van Horn NMED

C. Chavez NMOCD

L. King, EPA

B. Moore Marathon Gallup Refinery



MARATHON REFINING LOGISTICS SERVICES RESPONSE ACTION REPORT TANK 35 – OILY WATER RELEASE EPA ID# NMD000333211

SUBMITTED BY: Trihydro Corporation

1252 Commerce Drive, Laramie, WY 82070



Table of Contents

List of Tables	3
List of Figures	3
List of Apendices	3
Executive Summary	3
Introduction	3
General Information	4
Discussion of the Release	4
Characterization of the Release Material	4
Discussion of the Process Area	4
Site Conditions that Affect the Release	5
Remediation Activities	5
Assessment – Soil Confirmation Sampling Event	5
Soil Sampling	5
Soil Field Screening	5
Soil Sampling Analytical Results	ε
Subsurface Soil Conditions	ε
Groundwater Conditions	ε
Surface Water Conditions	ε
Surface Air and Subsurface Vapor Conditions	ε
Regulatory Criteria Comparisons	ε
Conclusions and Recommendations	7
Soil Confirmation Sampling Results	7
Recommended Additional Excavation and Assessment	7



List of Tables

1. Soil Analytical Results – August 30, 2017, Gallup Refinery, Gallup, New Mexico

List of Figures

- 1. Site Location Map, Gallup Refinery, Gallup, New Mexico
- 2. Tank 35 Aerial Photo, Gallup Refinery, Gallup, New Mexico
- 3. Tank 35 Release Extent, Gallup Refinery, Gallup, New Mexico
- 4. Tank 35 Excavation Extent, Gallup Refinery, Gallup, New Mexico
- 5. Tank 35 Soil Sample Locations, Gallup Refinery, Gallup, New Mexico

List of Apendices

- A. FORM C-141– JULY 30, 2017 OILY WATER RELEASE
- B. PHOTOGRAPHS OF RELEASE
- C. CALCULATIONS
- D. ANALYTICAL DATA REPORTS
- E. WASTE PROFILE SHEET AND WASTE MANIFESTS

Executive Summary

The Marathon Petroleum Company Gallup Refinery (Refinery) is located 17 miles east of Gallup, New Mexico. This Response Action Report provides the details of the response actions and related data for an oily water mixture release from Tank 35 on July 30, 2017.

Approximately 100 cubic yards of soil were excavated from the spill area. Soil confirmation samples were collected and analyzed for volatile organics, total petroleum hydrocarbons, semi-volatile organics, and metals.

Two soil confirmation samples collected from the spill area were reported to contain concentrations that exceed the residential screening levels for Diesel Range Organics and/or Motor Oil Range Organics. However, none of the reported concentrations exceed the screening levels for on-site workers and no further action is recommended.

Introduction

The Marathon Petroleum Company Gallup Refinery (Refinery) is located approximately 17 miles east of Gallup, McKinley County, New Mexico along the north side of Interstate Highway I-40. The physical address is I-40, Exit #39 Jamestown, New Mexico 87347. The Refinery property covers approximately 810 acres. Tank 35 is a



wastewater overflow tank located on the Refinery's west side (Figure 1). Figure 2 presents an aerial photograph of the Tank 35 area.

General Information

The Refinery processes crude oil transported by pipeline or tanker truck from the Four Corners region. Various process units operated at the Refinery include: crude distillation, reformer, fluidized catalytic cracker, alkylation, sulfur recovery, merox treater, and hydrotreater. Current and past operations have produced gasoline, diesel fuels, jet fuels, kerosene, propane, butane, and residual fuel.

Discussion of the Release

The Refinery received heavy rainfall on July 29 and July 30, 2017. During this time, a fire water line was also leaking within the Amine Unit. The Waste Water Treatment Plant (WWTP) was operating at the system's maximum 260 gallons per minute flow rate and preventing the processing of the rainstorm and fire water leak water volume going to Tank 35. The operator had switched the water flow to rundown tanks trying to maintain the water influx to all three wastewater storage tanks (Tank 27, Tank 28, and Tank 35). At approximately 1:30 AM on July 30, 2017, the Tank 35 oily water began to overflow. The oily water flowed through the tank's top vents and onto the ground, pooling inside the tank berm. The overflow stopped at approximately 2:45 AM. The operator closed the Tank 35 rundown line so the WWTP could process the excess flow and lower the Tank 35 fluid level. The onsite Fire Department was notified, and they applied a foam layer to the spill site minimizing vapor and fire hazards.

An earthen berm (227 feet (ft) by 60 ft) contained the overflow with the deepest pooling of water occurring inside the northern area. A thin, oily layer and sheen was observed on the water surface. Clean up activities were not immediately initiated due to severe weather (i.e., lightning) and muddy conditions on July 30, and July 31, 2017. Clean up activities began on August 1, 2017 with the oily water mixture vacuuming. As of August 3, 2017, an estimated 18,000 gallons of oily water mixture had been removed.

The New Mexico Environment Department Hazardous Waste Bureau (NMED) and the New Mexico Oil Conservation Division (NMOCD) were notified of the spill via email. An initial written report (Form C-141) was submitted on July 30, 2017 to NMED and NMOCD. A copy of the letter and Form C-141 are provided in Appendix A. No personnel injuries were reported, and no fires occurred. Photographs of the release are included in Appendix B.

Characterization of the Release Material

The fluid released to the ground consisted of an oily water mixture. The volume released was estimated at 22,764 gallons (542 barrels). A sample was analyzed and reported to contain 112.9 parts per million (ppm) benzene. The release calculations and the chemical analysis are included in Appendix C.

Discussion of the Process Area

The release occurred from a 78 ft diameter tank used for temporary wastewater storage. The tank is a steel, 32 ft high tank, built in 2010 with a capacity of 976,920 gallons (23,260 barrels). The next internal inspection is scheduled for January 2030. The external shell was inspected in December 2014 and is scheduled for another inspection in December 2019.

Printed on Oct 3, 2019



Site Conditions that Affect the Release

Local topographic features include southeastern high ground gradually decreasing to a northwestern lowland fluvial plain. Refinery elevations range from 7,040 ft to 6,860 ft above mean sea level (amsl). The approximate elevation of Tank 35 is 6,893 ft amsl and the tank is located within a bermed containment area. The release was contained within the tank berm; therefore, site topography did not affect the release path.

Remediation Activities

Remediation consisted of the initial spill response and one subsequent soil excavation event. The initial spill response began on August 1, 2017 and is described in Section 1. Details of the soil excavation is discussed below.

Extent of soil impacts was determine based on hydrocarbon staining of surface soils. The estimated extent of the soil contamination based on field observations of staining prior to excavation activities is depicted in Figure 3. On August 14, 2017, Advanced Chemical Transport (ACT) was contracted to excavate the stained soil and also remove the tank wall staining using a biodegradable cleaning solution. ACT was issued an excavation permit to remove stained soil to a depth not greater than 6-inches below ground surface (bgs). Some berms were affected, and the stained soil was removed from these berms as well. Field screening (e.g., visual and olfactory) was conducted during the excavation event to determine the remediation extent. The extent of the soil excavation is depicted in Figure 4. The waste profile manifests are included in Appendix E. The remediation activities were completed by August 18, 2017. All contaminated personal protective equipment, rags and material were placed in one 55-gallon drum for subsequent disposal.

The stained soil and gravel were placed into five 20-cubic yard bins. The excavated areas were backfilled with clean soil and gravel. On August 23, 2017, a composite soil sample, collected from all five bins, was submitted to Hall

Environmental Analysis Laboratory (HEAL) in Albuquerque, New Mexico. Analytical Report No. 1708D66 was issued on August 30, 2017 (Appendix D).

Assessment - Soil Confirmation Sampling Event

Both field screening and analytical sampling were completed to confirm contamination was removed. Soil samples were collected from six locations shown on Figure 5.

Soil Sampling

The six confirmation soil samples, T-35-1 through T-35-6 were collected from locations that appeared to have the heaviest staining. These soil confirmation samples were collected on August 30, 2017 from 0 to 6-inches below the backfill using a trowel that was decontaminated between sample locations (Figure 5).

Soil Field Screening

The soil samples were collected from locations based on visual staining to best represent the soil conditions. On August 31, 2017, samples T-35-1 through T-35-6 were delivered to HEAL.



Soil Sampling Analytical Results

Each soil confirmation sample was analyzed for the following:

- Total Petroleum Hydrocarbons EPA Method 8015D
- Volatile Organics EPA Method 8260B
- Semi-volatile Organics EPA Method 8270B
- RCRA 8 Metals EPA Method 6010B & 7470

On September 11, 2017, HEAL issued Analytical Report No. 1708H80 (Appendix D). An analytical results summary is provided in Table 1.

Subsurface Soil Conditions

No soil borings or monitoring wells were installed during the investigation. Based on the release, impacts were limited to surface soils.

Groundwater Conditions

A groundwater investigation was not conducted. The nearest monitoring well to Tank 35 is MKTF-40, approximately 160 ft northwest. The groundwater depth in this well is approximately 10 ft bgs.

Surface Water Conditions

Tank 35 berms contained the release. Therefore, the release did not reach surface water.

Surface Air and Subsurface Vapor Conditions

A precautionary foam layer was applied to the release area preventing a vapor release.

Regulatory Criteria Comparisons

The potential cleanup levels (i.e., screening levels) are specified in NMED's *Risk Assessment Guidance for Site Investigations and Remediation* dated March 2017 and in the Environmental Protection Agency's (EPA) Regional Screening Levels dated June 2017, if NMED values are not available.

For non-residential properties (e.g., the Refinery), the soil screening levels (SSLs) must be protective of commercial/industrial workers throughout the upper 1 foot (ft) of surface soils and construction workers throughout the upper ten ft based on NMED criteria. NMED residential soil screening levels are applied to the upper 10 ft and soil screening levels for protection of groundwater apply throughout the vadose zone. EPA soil screening levels for direct contact exposure apply to the upper 2 ft of the vadose zone. The cleanup criteria are shown on the analytical summary table (Table 1). A review of the analytical results (Table 1) for the following soil samples collected on August 30, 2017 reported that the lead concentrations detected exceeded the Risk Based Soil Screening Level (SSL) for a Dilution and Attenuation Factor (DAF) of 20 (0.052 milligram/kilogram (mg/kg)).



- T-35-1 3.5 mg/kg
- T-35-2 1.7 mg/kg
- T-35-3 3.9 mg/kg
- T-35-4 4 mg/kg
- T-35-5 14 mg/kg
- T-35-6 0.51 mg/kg

The reported Diesel Range Organics (DRO) and Motor Oil Range Organics (MRO) concentrations listed below are the only sample results that exceeded the Residential Soil Screening Levels (1000 mg/kg):

- T-35-4 DRO 1300 mg/kg
- T-35-6 DRO 2800 mg/kg
- T-35-6 MRO 1400 mg/kg

Conclusions and Recommendations

The Refinery received heavy rainfall on July 29, 2017 and July 30, 2017. On July 30, 2017, Tank 35 began to overflow with oily water. The oily water flowed through the vents at the top of the tank and pooled inside the tank berm. An estimated 18,000 gallons of the oily water mixture was vacuumed from the area beginning on August 1, 2017. Excavation of visually stained soil was conducted between August 14, 2017 and August 18, 2017.

Soil Confirmation Sampling Results

A review of the analytical results shows that only three samples had reported concentrations of total petroleum hydrocarbons above the residential screening levels and no samples exceeded the industrial/occupational or construction worker screening levels.

Recommended Additional Excavation and Assessment

Stained soil was removed and the reported concentrations in the confirmation samples are all below applicable screening levels for on-site workers. Therefore, no further action is recommended.

Table

	Residential Soil Screening Level	Source	Non- Residential Soil Screening Level	Source	Leachate DAF (20) (mg/kg) SoilGW	(20) (mg/kg)			T-35-2	2	T-35-3	3	T-35-4	1	T-35-	5	T-35	-6
								01	1708H80-002			1708H80-003		004	1708H80-005		1708H80-006	
							8/30/201	7	8/30/201	7	8/30/201	17	8/30/201	17	8/30/20	17	8/30/20	17
Metals (mg/kg)																		
Arsenic	7.07	(1)	35.9	(4)	5.83	(8)	<4.3	u	<2.49	u	<12	u	<4.3	u	<12	u	<12	u
Barium	15,600	(1)	4,390	(5)	1,650	(8)	450	V	500	V	220	V	400	V	170	V	72	V
Cadmium	70.5	(1)	72.1	(5)	7.52	(8)	<0.062	u	<0.063	u	<0.062	u	<0.061	u	< 0.063	u	<0.062	u
Chromium	96.6	(1)	134	(5)	3,600,000	(8)	7.1	V	4.5	V	13	V	10	V	6.4	V	4.8	V
Lead	400	(2)	800	(6)	0.052	(8)	3.5	V	1.7	٧	3.9	V	4	V	14	V	0.51	V
Mercury	23.6	(1)	20.5	(5)	2.09	(8)	0.013	J	0.0073	J	0.011	J	0.066	V	0.0071	J	<0.0065	u
Selenium	391	(1)	1,750	(5)	5.17	(8)	<1.8	u	<1.8	u	<1.8	u	<1.7	u	<1.8	u	<1.8	u
Silver Volatiles (mg/kg)	391	(1)	1,770	(5)	13.8	(8)	<0.061	u	<0.062	u	<0.061	u	<0.06	u	<0.062	u	<0.061	_u
1.1.1.2-Tetrachloroethane	27.8	(1)	136	(4)	0.036	(8)	<0.0044		<0.0033		<0.0038		<0.0043		<0.004		<0.004	-
1.1.1-Trichloroethane	14.300	(1)	13.500	(5)	1.28	(8)	<0.0044	u II	<0.0039	u II	<0.0038	11	<0.0043	u	<0.004	III	<0.004	111
1,1,2,2-Tetrachloroethane	7.93	(1)	39.1	(4)	0.00481	(8)	<0.0031	II	<0.0039	u II	<0.0044	II	<0.0049	u u	<0.0046	u II	<0.0046	- u
1,1,2-Trichloroethane	2.59	(1)	2.28	(5)	0.0268	(8)	<0.0042	u	<0.0032	u	<0.0036	u	<0.004	u	<0.0038	u	< 0.0037	u
1,1-Dichloroethane	77.9	(1)	380	(4)	0.136	(8)	< 0.0157	u	< 0.0119	u	<0.0136	u	<0.0152	u	< 0.0142	u	< 0.0141	u
1,1-Dichloroethene	436	(1)	420	(5)	0.0479	(8)	<0.0157	u	<0.0119	u	<0.0136	u	<0.0152	u	<0.0142	u	<0.0141	u
1,1-Dichloropropene	-	-	-	-	-	-	< 0.0044	u	< 0.0034	u	< 0.0038	u	< 0.0043	u	< 0.004	u	< 0.004	u
1,2,3-Trichlorobenzene	63	(2)	930	(6)	0.42	(9)	< 0.0036	u	< 0.0027	u	< 0.0031	u	< 0.0035	u	< 0.0032	u	< 0.0032	u
1,2,3-Trichloropropane	0.051	(1)	1.21	(4)	0.0000582	(8)	< 0.0196	u	< 0.0149	u	< 0.0171	u	<0.0191	u	< 0.0178	u	<0.0176	u
1,2,4-Trichlorobenzene	82.2	(1)	78.4	(5)	3.1	(8)	< 0.004	u	< 0.003	u	< 0.0034	u	< 0.0039	u	< 0.0036	u	< 0.0036	u
1,2,4-Trimethylbenzene	300	(2)	1,800	(6)	1.62	(9)	0.86	u	<0.0026	u	< 0.003	u	<0.0033	u	< 0.0031	u	< 0.0031	u
1,2-Dibromo-3-chloropropane	0.0851	(1)	1.17	(4)	0.00139	(8)	<0.0054	u	<0.0041	u	<0.0047	u	<0.0052	u	< 0.0049	u	<0.0048	u
1,2-Dibromoethane (EDB)	0.668	(1)	3.28	(4)	0.000236	(8)	<0.005	u	<0.0038	u	< 0.0043	u	<0.0048	u	<0.0045	u	<0.0045	u
1,2-Dichlorobenzene	2,140	(1)	2,470	(5)	9.08	(8)	<0.002	u	<0.0015	u	<0.0017	u	<0.0019	u	<0.0018	u	<0.0018	u
1,2-Dichloroethane (EDC)	8.25	(1)	40.3	(4)	0.0238	(8)	<0.0041	u	<0.0031	u	<0.0035	u	<0.004	u	< 0.0037	u	<0.0037	u
1,2-Dichloropropane	17.6	(1)	25.2	(5)	0.0277	(8)	<0.0024	u	<0.0018	u	<0.0021	u	<0.0024	u	<0.0022	u	<0.0022	u
1,3,5-Trimethylbenzene	270	(2)	1,500	(6)	1.74	(9)	0.6 <0.0034	u 	<0.0019 <0.0026	u	<0.0022 <0.003	u	<0.0024 <0.0034	u	<0.0022 <0.0031	u 	<0.0022 <0.0031	u
1,3-Dichlorobenzene 1,3-Dichloropropane	1,600	(2)	23,000	(6)	2.6	(9)	<0.0034	u	<0.0026	u	<0.003	u	<0.0034	u u	<0.0031	u	<0.0031	lu lu
1.4-Dichlorobenzene	1,290	(1)	6,730	(4)	1.12	(8)	<0.0044	u II	<0.0073	u	<0.0038	u	<0.0044	u U	<0.0039	u	<0.0039	11
1-Methylnaphthalene	172	(1)	813	(7)	0.893	(8)	<0.0044	u II	<0.0033	u II	<0.0038	u II	<0.0042	u	<0.0039	u II	<0.0037	11
2,2-Dichloropropane		-	-	-	-	-	<0.0028	II.	< 0.0034	II	< 0.0039	П	<0.0043	II	<0.0025	II.	<0.004	u
2-Butanone	37,300	(1)	91,200	(5)	20.1	(8)	<0.0232	u	< 0.0176	u	<0.0202	u	<0.0225	u	<0.021	u	<0.0208	u
2-Chlorotoluene	1,560	(1)	7,080	(5)	3.56	(8)	< 0.003	u	< 0.0023	u	<0.0026	u	< 0.003	u	<0.0028	u	< 0.0027	u
2-Hexanone	200	(2)	1,300	(6)	0.176	(9)	< 0.0076	u	<0.0058	u	<0.0066	u	< 0.0074	u	< 0.0069	u	< 0.0069	u
2-Methylnaphthalene	232	(1)	1,000	(5)	2.76	(8)	< 0.0032	u	< 0.0024	u	<0.0028	u	< 0.0031	u	< 0.0029	u	< 0.0029	u
4-Chlorotoluene	1,600	(2)	23,000	(6)	4.8	(9)	< 0.0035	u	< 0.0027	u	<0.0031	u	< 0.0034	u	< 0.0032	u	< 0.0032	u
4-Isopropyltoluene	-	-	-	-		-	0.056	٧	< 0.0023	u	<0.0026	u	<0.0029	u	<0.0027	u	< 0.0027	u
4-Methyl-2-pentanone	5,810	(1)	20,200	(5)	4.800	(8)	<0.0084	u	<0.0064	u	<0.0073	u	<0.0081	u	<0.0076	u	<0.0075	u
Acetone	66,300	(1)	241,000	(5)	49.8	(8)	<0.0426	u	<0.0323	u	<0.037	u	<0.0414	u	<0.0386	u	<0.0382	u
Benzene	17.7	(1)	86.5	(4)	0.0418	(8)	<0.0038	u	<0.0029	u	<0.0033	u	<0.0037	u	<0.0035	u	<0.0035	u
Bromobenzene	290	(2)	1,800	(6)	0.84	(9)	<0.0029	u	<0.0022	u	<0.0025	u	<0.0028	u	<0.0026	u	<0.0026	u
Bromodichloromethane	6.14	(1)	29.9	(4)	0.00621 0.147	(8)	<0.0051	u	<0.0039	u	<0.0044	u	<0.005	u	<0.0046	u	<0.0046	u
Bromoform	674 17.6	(1)	1,750 17.7	(4)	0.147	(8)	<0.0096 0.025	u	<0.0073 <0.0051	u	<0.0084 0.017	u	<0.0093 <0.0066	u	<0.0087 <0.0061	u	<0.0086 <0.0061	_u
Bromomethane Carbon disulfide	17.6	(1)	1/./	(5)	0.0343 4.42	(8)	<0.025	li l	<0.0051	u	<0.017	u	<0.0066 0.011	u I	<0.0061	u	<0.0061	- u
Carbon disulfide Carbon tetrachloride	1,540	(1)	1,610 52.1	(4)	0.0367	(8)	<0.0047	u II	<0.0035	u II	<0.004	u II	<0.0038	u	<0.0042	u II	<0.0042	11
Chlorobenzene	376	(1)	408	(5)	1.08	(8)	<0.0039	III	<0.0029	u II	<0.0034	III	<0.0038	II	<0.0033	II	<0.0033	- u
Chloroethane	18,800	(1)	16,500	(5)	107	(8)	<0.0023	u	<0.0098	u	<0.002	u	<0.0125	u	<0.0021	u	<0.0021	u
Chloroform	5.85	(1)	28.4	(4)	0.0109	(8)	<0.0024	u	<0.0018	u	<0.0021	u	<0.0023	u	<0.0021	u	<0.0021	u
Chloromethane	40.8	(1)	199	(4)	0.0952	(8)	<0.0024	u	<0.0062	u	<0.0021	u	<0.008	u	< 0.0075	u	< 0.0021	u
cis-1,2-DCE	156	(1)	708	(5)	0.352	(8)	<0.005	u	<0.0038	u	<0.0043	u	<0.0049	u	<0.0045	u	<0.0045	u
cis-1,3-Dichloropropene	29.1	(1)	129	(5)	0.028	(8)	< 0.003	u	< 0.0023	u	<0.0026	u	<0.0029	u	< 0.0027	u	<0.0027	u
Dibromochloromethane	13.8	(1)	66.9	(4)	0.00755	(8)	< 0.0033	u	< 0.0025	u	< 0.0029	u	< 0.0032	u	< 0.003	u	< 0.003	u
Dibromomethane	57.4	(1)	53.4	(5)	0.0335	(8)	< 0.0019	u	< 0.0015	u	< 0.0017	u	< 0.0019	u	< 0.0017	u	< 0.0017	u

	Residential Soil Screening Level		Non- Residential Soil Screening Level	Source	Leachate DAF (20) (mg/kg) SoilGW	Source	T-35-1		T-35-2		T-35-3		T-35-4		T-35-5		T-35-6	
							1708H80-0 8/30/201	1708H80-001 1708H80-002 8/30/2017 8/30/2017		1708H80-003 8/30/2017		1708H80-004 8/30/2017		1708H80-005 8/30/2017		1708H80-006 8/30/2017		
Dichlorodifluoromethane	180	(1)	159	(5)	7.23	(8)	<0.0161	T.,	<0.0122	/ I	<0.014	L.,	<0.0157	, I	< 0.0146	T.,	<0.0145	17
Ethylbenzene	74.5	(1)	365	(4)	12.3	(8)	<0.0027	u	<0.0021	u	<0.014	lu	<0.0027	u U	< 0.0025	u	<0.0025	
Hexachlorobutadiene	61.6	(1)	51.7	(4)	0.0413	(8)	<0.0027	u II	<0.0021	u II	<0.0024	11	<0.0027	u II	<0.0023	u II	< 0.0023	-
Isopropylbenzene	2,350	(1)	2,710	(5)	11.4	(8)	<0.0077	II.	<0.0074	II	<0.003	II	<0.0075	u II	<0.0024	II	<0.0024	u
Methyl tert-butyl ether (MTBE)	968	(1)	4.780	(4)	0.553	(8)	<0.006	u	<0.0046	u	< 0.0052	u	<0.0058	u	< 0.0054	u	< 0.0054	u
Methylene chloride	409	(1)	1,200	(5)	0.0221	(8)	< 0.0157	u	< 0.0119	u	< 0.0136	u	<0.0152	u	< 0.0142	u	< 0.0141	u
Naphthalene	1,160	(1)	5,020	(5)	0.0823	(8)	<0.004	u	<0.003	u	<0.0034	u	< 0.0039	u	<0.0036	u	<0.0036	u
n-Butylbenzene	3,900	(2)	58,000	(6)	64	(9)	< 0.0035	u	< 0.0027	u	< 0.003	u	< 0.0034	u	< 0.0032	u	< 0.0031	u
n-Propylbenzene	3,800	(2)	24,000	(6)	24	(9)	< 0.0024	u	< 0.0018	u	<0.0021	u	< 0.0024	u	< 0.0022	u	< 0.0022	u
sec-Butylbenzene	7,800	(2)	120,000	(6)	118	(9)	0.016	J	< 0.0031	u	< 0.0035	u	< 0.0039	u	< 0.0037	u	< 0.0036	u
Styrene	7,230	(1)	10,100	(5)	1.71	(8)	<0.0068	u	< 0.0052	u	< 0.0059	u	<0.0066	u	< 0.0062	u	<0.0061	u
tert-Butylbenzene	7,800	(2)	120,000	(6)	32	(9)	<0.0032	u	<0.0024	u	<0.0028	u	<0.0031	u	<0.0029	u	<0.0028	u
Tetrachloroethene (PCE)	110	(1)	119	(5)	0.0398	(8)	<0.0031	u	<0.0024	u	<0.0027	u	<0.003	U	<0.0028	u	<0.0028	u
Toluene	5,220	(1)	14,000	(5)	11.1	(8)	0.0092	J	<0.0024	u	<0.0028	u	<0.0031	u	<0.0029	u	<0.0028	u
trans-1,2-DCE	293	(1)	303	(5)	0.503	(8)	<0.0157	u	<0.0119	u	<0.0136	u	<0.0152	u	<0.0142	u	< 0.0141	u
trans-1,3-Dichloropropene	29.1	(1)	129	(5)	0.0281	(8)	<0.0047	u	<0.0035	u	< 0.0041	u	<0.0045	u	<0.0042	u	< 0.0042	u
Trichloroethene (TCE)	6.72	(1)	6.84	(5)	0.031	(8)	<0.0047	u	<0.0036	u	<0.0041	u	<0.0046	U	<0.0043	u	<0.0043	u
Trichlorofluoromethane	1,220	(1)	1,120	(5)	15.7	(8)	<0.0059	u	<0.0045	u	<0.0051	u	<0.0057	u	<0.0053	u	<0.0053	u
Vinyl chloride	0.741	(1)	28.3	(4)	0.0134	(8)	< 0.0033	u	<0.0025	u	<0.0028	u	<0.0032	u	<0.003	u	<0.0029	u
Xylenes, Total	863	(1)	791	(5)	154	(8)	4.8	u	<0.0093	u	<0.0106	u	<0.0119	u	<0.0111	u	<0.011	u
Semi-volatiles (mg/kg)										_				_				
1,2,4-Trichlorobenzene	82.2	(1)	78.4	(5)	3.1	(8)	<1.7867	D	<1.7746	D	<1.8013	D	<1.835	D	<1.7972	D	<1.824	D
1,2-Dichlorobenzene	2,140	(1)	2,470	(5)	9.08	(8)	<1.4571	D	<1.4473	D	<1.4691	D	<1.4966	D	<1.4657	D	<1.4876	D
1,3-Dichlorobenzene	1,290	- (4)	6.730	- (4)	1.12	- (0)	<1.345 <1.5771	D	<1.3359 <1.5664	D	<1.356 <1.59	D	<1.3814 <1.6198	D.	<1.3529 <1.5864	D	<1.3731 <1.6101	D
1,4-Dichlorobenzene 1-Methylnaphthalene	1,290	(1)	813	(4)	0.893	(8)	<1.8747	D	<1.8619	D	<1.89	D	<1.9254	D	<1.8857	D	<1.0101	D D
2,4,5-Trichlorophenol	6,160	(1)	26,900	(5)	66.2	(8)	<1.4374	D	<1.4276	D	<1.4492	D	<1.4763	D	<1.4459	D	<1.4675	D
2,4,6-Trichlorophenol	61.6	(1)	269	(5)	0.674	(8)	<1.528	D	<1.5176	D	<1.5405	D	<1.5693	D	<1.537	D	<1.56	D
2,4-Dichlorophenol	185	(1)	807	(5)	0.825	(8)	<1.5306	D	<1.5202	D	<1.5431	D	<1.572	D	<1.537	D	<1.5626	D
2,4-Dimethylphenol	1,230	(1)	5,380	(5)	6.45	(8)	<0.8623	D	<0.8565	D	<0.8694	D	<0.8857	D	< 0.8674	D	<0.8804	D
2,4-Dinitrophenol	123	(1)	538	(5)	0.669	(8)	<1.151	D	<1.1431	D	<1.1604	D	<1.1821	D	<1.1577	D	<1.175	D
2.4-Dinitrotoluene	17.1	(1)	82.3	(4)	0.0492	(8)	<1.8112	D	<1.7989	D	<1.826	D	<1.8602	D	<1.8219	D	<1.8491	D
2,6-Dinitrotoluene	3.56	(1)	17.2	(4)	0.0102	(8)	<1.7048	D	<1.6933	D	<1.7188	D	<1.751	D	<1.7149	D	<1.7405	D
2-Chloronaphthalene	6,260	(1)	28,300	(5)	57	(8)	<1.7382	D	<1.7264	D	<1.7524	D	<1.7852	D	<1.7484	D	<1.7746	D
2-Chlorophenol	391	(1)	1,770	(5)	1.15	(8)	<1.4033	D	<1.3938	D	<1.4148	D	<1.4413	D	<1.4116	D	<1.4327	D
2-Methylnaphthalene	232	(1)	1,000	(5)	2.76	(8)	<1.6287	D	<1.6177	D	<1.6421	D	<1.6728	D	<1.6383	D	<1.6628	D
'2-Methylphenol (cresol,o-)	3,200	(2)	41,000	(6)	15	(9)	<1.435	D	<1.4253	D	<1.4468	D	<1.4738	D	<1.4434	D	<1.465	D
2-Nitroaniline	630	(2)	8,000	(6)	1.6	(9)	<1.7812	D	<1.7692	D	<1.7958	D	<1.8294	D	<1.7917	D	<1.8185	D
2-Nitrophenol	-	-	-	-	-	-	<1.825	D	<1.8126	D	<1.84	D	<1.8744	D	<1.8358	D	<1.8632	D
3,3 ´-Dichlorobenzidine	11.8	(1)	57	(4)	0.124	(8)	<1.4282	D	<1.4185	D	<1.4399	D	<1.4668	D	<1.4366	D	<1.458	D
3+4-Methylphenol	-	-	-	-	-	-	<1.3067	D	<1.2978	D	<1.3174	D	<1.3421	D	<1.3144	D	<1.334	D
3-Nitroaniline	-	-	-	-	-	-	<1.732	D	<1.7203	D	<1.7462	D	<1.7789	Ŋ	<1.7422	D	<1.7682	ח
4,6-Dinitro-2-methylphenol	4.93	(1)	21.5	(5)	0.0398	(8)	<1.4689	D	<1.459	D	<1.481	D	<1.5087	D	<1.4776	D	<1.4997	η
4-Bromophenyl phenyl ether	-	-	-	-	 	-	<1.5825 <1.7609	Ŋ	<1.5717 <1.749	D	<1.5954 <1.7754	Ŋ	<1.6253 <1.8086	Ŋ	<1.5918 <1.7713	Ŋ	<1.6156 <1.7978	ח
4-Chloro-3-methylphenol 4-Chloroaniline	27	(3)	110	(7)	0.0032	(9)	<1.7609	D	<1.749	D	<1.7754	ח	<1.8086	D D	<1.7713	D	<1.7978	ח
4-Chlorophenyl phenyl ether	- 21	(3)	- 110	(/)	0.0032	(9)	<1.5054	D	<1.4952	D	<1.5177	D D	<1.5461	D	<1.5143	D	<1.5369	ח
4-Nitroaniline	270	(3)	1.100	(7)	0.032	(9)	<1.5113	D	<1.636	D	<1.5237	ח	<1.5522	D D	<1.5202	D	<1.5429	ח
4-Nitrophenol	-	- (3)	1,100	-	0.002	(9)	<1.5055	D	<1.4953	D	<1.5179	D	<1.5463	D	<1.5144	D	<1.537	D
Acenaphthene	3.480	(1)	15,100	(5)	0.0309	(8)	<1.5915	D	<1.5807	D	<1.6046	D	<1.6346	D	<1.6009	D	<1.6248	D
Acenaphthylene	-	- (1)	-	-	-	- (0)	<1.786	D	<1.7739	D	<1.8006	D	<1.8343	D	<1.7965	D	<1.8234	D
Aniline	950	(3)	4,000	(7)	0.092	(9)	<1.0952	D	<1.0878	D	<1.1042	D	<1.1249	D	<1.1017	D	<1.1181	D
Anthracene	17,400	(1)	75,300	(5)	851	(8)	<1.771	D	<1.759	D	<1.7855	D	<1.8189	D	<1.7814	D	<1.808	D
Azobenzene	56	(3)	260	(7)	1,860,000	(9)	<1.7871	D	<1.775	D	<1.8018	D	<1.8355	D	<1.7977	D	<1.8245	D
Benz(a)anthracene	1.53	(1)	32.3	(4)	0.637	(8)	<1.6644	D	<1.6531	D	<1.6781	D	<1.7094	D	<1.6742	D	<1.6992	D

	Residential Soil Screening Level	Source	Non- Residential Soil Screening Level	Source	Leachate DAF (20) (mg/kg) SoilGW	Source	T-35-1		T-35-2		T-35-3		T-35-4		T-35-5		T-35-6	
							1708H80-	001	1708H80-	-002	1708H80-0	003	1708H80	-004	1708H80	-005	1708H80-0	006
							8/30/20	17	8/30/20)17	8/30/201	7	8/30/20	017	8/30/20	017	8/30/201	17
Benzo(a)pyrene	1.12	(1)	23.6	(4)	3.53	(8)	<1.5312	D	<1.5208	D	<1.5437	D	<1.5726	D	<1.5402	D	<1.5632	D
Benzo(b)fluoranthene	1.53	(1)	32.3	(4)	6.17	(8)	<1.8481	D	<1.8355	D	<1.8632	D	<1.8981	D	<1.8589	D	<1.8867	D
Benzo(g,h,i)perylene	-	-	-	-	-	-	<1.5803	D	<1.5696	D	<1.5932	D	<1.623	D	<1.5896	D	<1.6133	D
Benzo(k)fluoranthene	15.3	(1)	323	(4)	60.5	(8)	<1.4591	D	<1.4492	D	<1.471	D	<1.4985	D	<1.4677	D	<1.4896	D
Benzoic acid	250,000	(2)	3,300,000	(6)	300	(9)	<1.467	D	<1.457	D	<1.479	D	<1.5067	D	<1.4756	D	<1.4977	D
Benzyl alcohol	6,300	(2)	82,000	(6)	9.6	(9)	<1.6262	D	<1.6152	D	<1.6396	D	<1.6702	D	<1.6358	D	<1.6602	D
Bis(2-chloroethoxy)methane	190	(2)	2,500	(6)	0.26	(9)	<1.7527	D	<1.7408	D	<1.7671	D	<1.8001	D	<1.763	D	<1.7894	D
Bis(2-chloroethyl)ether	3.1	(1)	1.93	(5)	0.000605	(8)	<1.2457	D	<1.2372	D	<1.2559	D	<1.2794	D	<1.253	D	<1.2717	D
Bis(2-chloroisopropyl)ether	99.3	(1)	519	(4)	0.0475	(8)	<1.9344	D	<1.9213	D	<1.9503	D	<1.9868	D	<1.9458	D	<1.9749	D
Bis(2-ethylhexyl)phthalate	380	(1)	1,830	(4)	21.5	(8)	<1.8767	D	<1.864	D	<1.8921	D	<1.9275	D	<1.8877	D	<1.9159	D
Butyl benzyl phthalate	2,900	(3)	12,000	(7)	4.6	(9)	<1.6094	D	<1.5985	D	<1.6226	D	<1.6529	D	<1.6189	D	<1.6431	D
Carbazole	-	-	-	-	-	-	<1.5394	D	<1.5289	D	<1.552	D	<1.581	D	<1.5484	D	<1.5716	D
Chrysene	153	(1)	3,230	(4)	186	(8)	<1.4614	D	<1.4515	D	<1.4734	D	<1.5009	D	<1.47	D	<1.492	D
Dibenz(a,h)anthracene	0.153	(1)	3.23	(4)	1.97	(8)	<1.5583	D	<1.5477	D	<1.5711	D	<1.6005	D	<1.5675	D	<1.5909	D
Dibenzofuran	-	-	-	-	-	-	<1.6743	D	<1.6629	D	<1.688	D	<1.7196	D	<1.6841	D	<1.7093	D
Diethyl phthalate	49,300	(1)	215,000	(5)	97.9	(8)	<1.6499	D	<1.6387	D	<1.6634	D	<1.6945	D	<1.6596	D	<1.6844	D
Dimethyl phthalate	61,600	(1)	269,000	(5)	3.57	(8)	<1.8144	D	<1.8021	D	<1.8292	D	<1.8635	D	<1.8251	D	<1.8523	D
Di-n-butyl phthalate	6,160	(1)	26,900	(5)	33.8	(8)	<1.1014	D	<1.0939	D	<1.1104	D	<1.1312	D	<1.1078	D	<1.1244	D
Di-n-octyl phthalate	-	-	-	-	-		<1.4558	D	<1.4459	D	<1.4677	D	<1.4951	D	<1.4643	D	<1.4862	D
Fluoranthene	2,320	(1)	10,000	(5)	1,340	(8)	<1.6162	D	<1.6053	D	<1.6295	D	<1.6599	D	<1.6257	D	<1.65	D
Fluorene	2,320	(1)	10,000	(5)	80	(8)	<1.4842	D	<1.4742	D	<1.4964	D	<1.5244	D	<1.493	D	<1.5153	D
Hexachlorobenzene	3.33	(1)	16	(4)	0.189	(8)	<1.7884	D	<1.7762	D	<1.803	D	<1.8367	D	<1.7989	D	<1.8258	D
Hexachlorobutadiene	61.6	(1)	51.7	(4)	0.0413	(8)	<1.654	D	<1.6427	D	<1.6675	D	<1.6987	D	<1.6637	D	<1.6886	D
Hexachlorocyclopentadiene	2.28	(1)	867	(5)	2.4	(8)	<1.547	D	<1.5365	D	<1.5597	D	<1.5889	D	<1.5561	D	<1.5794	D
Hexachloroethane	43.1	(1)	188	(5)	0.032	(8)	<1.4	D	<1.3905	D	<1.4115	D	<1.4379	D	<1.4082	D	<1.4293	D
Indeno(1,2,3-cd)pyrene	1.53	(1)	32.3	(4)	20.1	(8)	<1.6018	D	<1.5909	D	<1.6149	D	<1.6451	D	<1.6112	D	<1.6353	D
Isophorone							<1.8577	D	<1.8451	D	<1.8729	D	<1.908	D	<1.8686	D	<1.8966	D
Naphthalene	1,160	(1)	5,020	(5)	0.0823	(8)	<1.8021	D	<1.7898	D	<1.8168	D	<1.8508	D	<1.8127	D	<1.8397	D
Nitrobenzene	59.9	(1)	291	(4)	0.0144	(8)	<1.6149	D	<1.6039	D	<1.6281	D	<1.6586	D	<1.6244	D	<1.6487	D
N-Nitrosodi-n-propylamine	0.78	(3)	3.3	(7)	0.000162	(9)	<1.7174	D	<1.7057	D	<1.7314	D	<1.7638	D	<1.7275	D	<1.7533	D
N-Nitrosodiphenylamine	1,090	(1)	5,240	(4)	10	(8)	<1.8635	D	<1.8509	D	<1.8788	D	<1.9139	D	<1.8745	D	<1.9025	D
Pentachlorophenol	9.85	(1)	44.5	(4)	0.152	(8)	<1.6647	D	<1.6534	D	<1.6783	D	<1.7097	D	<1.6745	D	<1.6995	D
Phenanthrene	1,740	(1)	7,530	(5)	85.9	(8)	<1.7148	D	<1.7032	D	<1.7289	D	<1.7612	D	<1.7249	D	<1.7507	D
Phenol	18,500	(1)	77,400	(5)	52.3	(8)	<1.3427	D	<1.3336	D	<1.3537	D	<1.379	D	<1.3506	D	<1.3708	D
Pyrene	1,740	(1)	7,530	(5)	192	(8)	<1.4583	D	<1.4484	D	<1.4702	D	<1.4977	D	<1.4669	D	<1.4888	D
Pyridine	78	(2)	1,200	(6)	0.136	(9)	<1.2907	D	<1.2819	D	<1.3012	D	<1.3256	D	<1.2982	D	<1.3176	D
Total Petroleum Hydrocarbons (mg/kg)																		
Gasoline Range Organics (GRO)	1,000	(11)	3,800	(11)	20,000	(11)	110	V	<0.5616	u	< 0.6431	u	<0.72	u	<0.67	u	<0.67	u
Diesel Range Organics (DRO)	1,000	(11)	3,800	(11)	20,000	(11)	250	v	53	V	11	v	1300	v	46	v	2800	V
Motor Oil Range Organics (MRO)	1,000	(11)	3.800	(11)	20,000	(11)	190	v	69	v	80	v	570	v	380	v	1400	V

⁻ No screening level or analytical result available

NMED - Risk Assessment Guidance for Site Investigations and Remediation (March 2017)

EPA - Regional Screening Levels (June 2017)

- (1) NMED Residential Screening Level
- (2) EPA Residential Screening Level
- (3) EPA Residential Screening Levels multiplied by 10 pursuant to Section IV.D.2 of the Oct. 31, 2013 RCRA P t Cl P it b th ti ti ti lit d i i i
- (4) NMED Industrial Occupational Screening Level
- (5) NMED Construction Worker Screening Level
- (6) EPA Industrial Screening Levels
- (7) EPA Industrial Screening Levels multiplied by 10 pursuant to Section IV.D.2 of the Oct. 31, 2013 RCRA (8) C

	Residential Soil Screening Level	Source	Non- Residential Soil Screening Level	Source	Leachate DAF (20) (mg/kg) SoilGW	Source	T-35-1	T-35-2	T-35-3	T-35-4	T-35-5	T-35-6
							1708H80-001	1708H80-002	1708H80-003	1708H80-004	1708H80-005	1708H80-006
_				•			8/30/2017	8/30/2017	8/30/2017	8/30/2017	8/30/2017	8/30/2017

SoilGW NMED Dilution Attenuation Factor (DAF) = 20 (9) SoilGW Risk-based EPA DAF = 20

(10) SoilGW MCL-based EPA DAF = 20

(11) NMED Table 6-4 TPH Soil Screening Levels "uknown oil" with DAF = 1.0 - see report Section 3 for use of screening levels

Bold represents value above Residential Screening Level

Yellow highlight represents value above Leachate (DAF) Screening Level
Bold with yellow highlight value exceeds Residential Screening Level and DAF

v = reportable detection above the Practical quantitation limit (PQL) u - result is not detected at method detection limit (MDL)

j - estimated result at concentration above MDL but less than PQL

Figures

35 Image Cite: USDA /fsa - Aerial Photography Field Office, NAIP MrSID - Publication: 2014 TANK 35 SPILL AREA SCALE: 1" = 50'

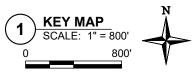
EXPLANATION

EXISTING CONTAINMENT ELEVATION CONTOURS (INTERVAL = 1')



TANK









FIGURE 1

SITE LOCATION MAP

GALLUP REFINERY GALLUP, NEW MEXICO

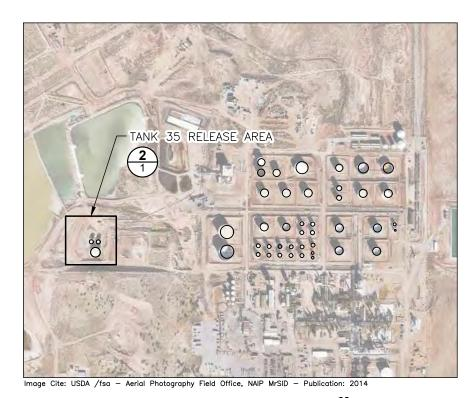
Drawn By: REP | Checked By: TM

Scale: 1" = 50'



EXPLANATION

TANK



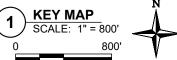




FIGURE 2

TANK 35 AERIAL PHOTOGRAPH

GALLUP REFINERY GALLUP, NEW MEXICO

Drawn By: REP | Checked By: TM

Scale: 1" = 50'

RELEASE EXTENT AREA A 35 RELEASE EXTENT AREA SCALE: 1" = 50'

EXPLANATION

EXISTING CONTAINMENT ELEVATION CONTOURS (INTERVAL = 1')



TANK



RELEASE EXTENT AREA



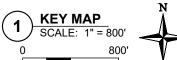




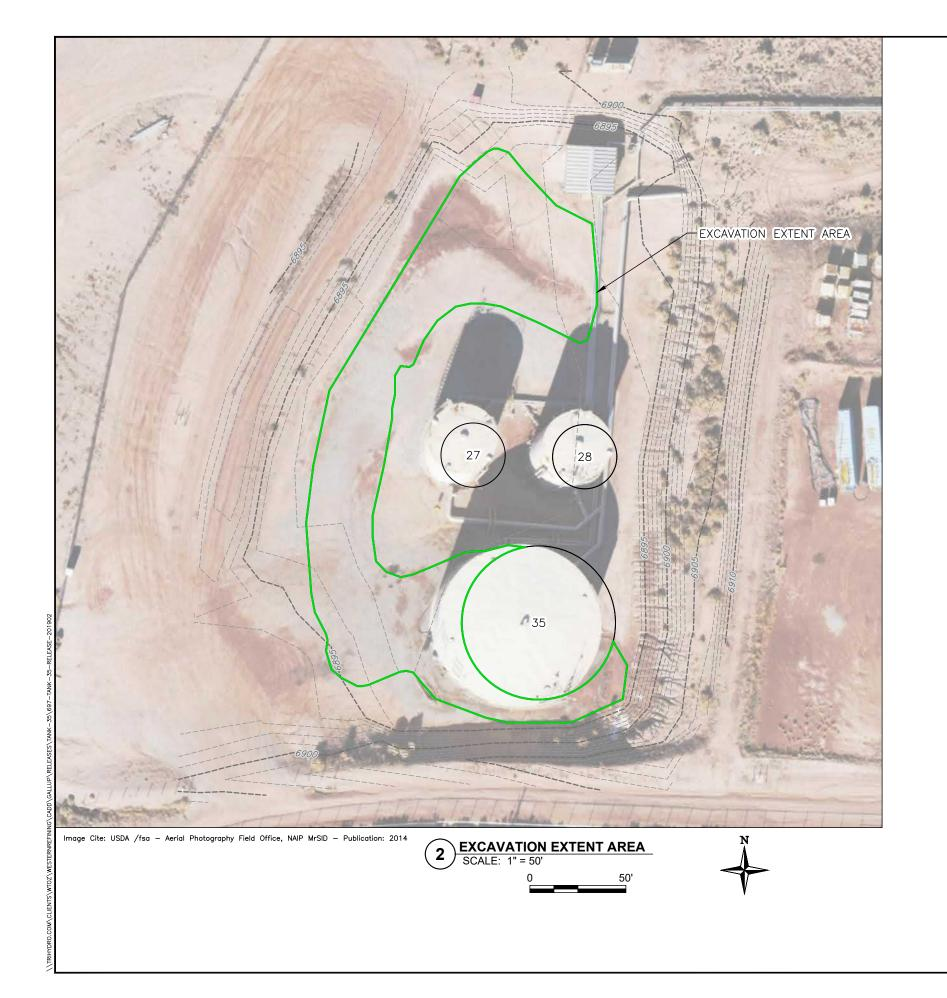
FIGURE 3

TANK 35 RELEASE EXTENT

GALLUP REFINERY GALLUP, NEW MEXICO

Drawn By: REP | Checked By: TM

Scale: 1" = 50'



EXPLANATION

EXISTING CONTAINMENT ELEVATION CONTOURS (INTERVAL = 1')



TANK



EXCAVATION EXTENT AREA



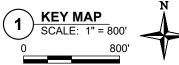




FIGURE 4

TANK 35 EXCAVATION EXTENT

GALLUP REFINERY GALLUP, NEW MEXICO

Drawn By: REP | Checked By: TM

Scale: 1" = 50'

T-35-3 T-35-6 A 35 SOIL SAMPLE LOCATIONS SCALE: 1" = 50'

EXPLANATION

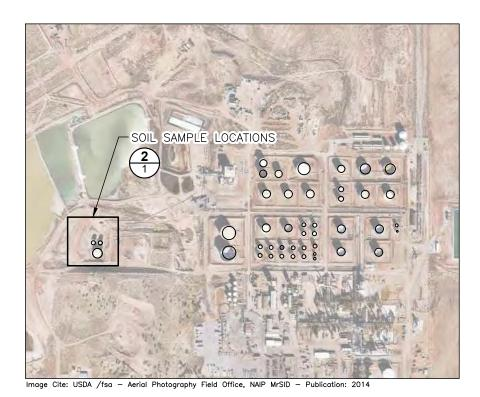
EXISTING CONTAINMENT ELEVATION CONTOURS (INTERVAL = 1')



TANK



SOIL SAMPLE



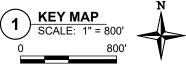




FIGURE 5

TANK 35 SOIL SAMPLE LOCATIONS

GALLUP REFINERY GALLUP, NEW MEXICO

Drawn By: REP | Checked By: TM

Scale: 1" = 50'

APPENDIX A

FORM C-141 – JULY 30, 2017 OILY WATER RELEASE

GALLUP

August 3, 2017

Mr. Carl Chavez, CHMM New Mexico Oil Conservation Division 1220 South St. Francis Drive Santa Fe, NM 87505

Re: Release Notification and Corrective Action Form C-141 for Tank 35 overflow – Western - Gallup Refinery, McKinley County, New Mexico.

Dear Mr. Chavez:

Enclosed is form C-141 prepared by Western for the Tank 35 overflow to ground surface which occurred on July 30, 2017 at the Gallup Refinery, I-40 Exit 39, Jamestown, NM (McKinley County). This report has also been submitted electronically (via e-mail) to all parties listed below.

If you have any questions, please do not hesitate to contact me or Mr. Bill Bailey – Environmental Supervisor at (505) 726-9743.

Sincerely,

Cheryl Johnson

Environmental Specialist

Attachment

cc: Brandon Powell, NM-OCD-Aztec Kristen VanHorn, NM-HWB

Bill Bailey, WNR - GLP

Allen Haines, WNR-El Paso

District I
1625 N. French Dr., Hobbs, NM 88240
District II
811 S. First St., Artesia, NM 88210
District III
1000 Rio Brazos Road, Aztec, NM 87410
District IV
1220 S. St. Francis Dr., Santa Fe, NM 87505

Date:

Phone:


State of New Mexico Energy Minerals and Natural Resources

Form C-141 Revised April 3, 2017 Jubmit 1 Copy to appropriate District Office in

Oil Conservation Division 1220 South St. Francis Dr. Santa Fe, NM 87505 Submit 1 Copy to appropriate District Office in accordance with 19.15.29 NMAC.

			Rele	ease Notifi	cation	and Co	orrective A	ction							
						OPERA'	ГOR	D	Initi	al Report					
		Vestern Refi			Contact: Cheryl Johnson										
		, Jamestown	347		Telephone No: 505 722 0231										
Facility Name: Gallup Refinery							Facility Type: Petroleum Refinery								
Surface Owner Mineral Owner							API No.								
				LOCA	ATION	OF REI	LEASE								
Unit Letter	Section 28	Township 15N	Range 15W	Feet from the	North/	South Line	Feet from the	East/We	st Line	County McKinley					
			Latitu	The state of the s			25'56.17"W	NAD83							
	and the same					OF REL									
Type of Rele	ase: Oily W	Vater Mixture	w/hydroc	arbons(Waste wa	ter)		Release: Estimat oily/water mixtu	ire	To date	Recovered: 18,000 gallons of oily/water mix ed via vacuum truck – on going.					
Source of Re	77.0-7					7/30/17 @	lour of Occurrence 0130 hours	ee:	Date and	Hour of Discovery: @ 0130 hours					
Was Immedi	ate Notice C		Yes [No □ Not R	equired	If YES, To Whom? C Chavez/OCD; K VanHorn/NMED-HWB; B Powell/OCD; C Smith/NMED									
By Whom? A						Date and Hour: 7/30/17 @ 0435 hrs									
Was a Water	course Reac		V N	l No.		If YES, Volume Impacting the Watercourse.									
If a Watercon	irse was Im	pacted, Descri	Yes 🛭			l.									
260GPM, the Operator had approximatel overflow stop the level on T	Waste Wate switched ruy 0130 hour pped at 0245 Fank 35. Or	er Treatment indown tanks is Tank 35 ove 5 hours. Opera i-site Kurtz Fi	Plant was to try to k erfilled the tor closed re Departe	not able to keep eep up with the in rough the vents at the rundown lind ment was notified	up with t nflux of v t the top o e to Tank I and resp	he volume of vater filling to of the tank and 35 to slow do oonded by ap	water going to T up all the storage and flowed onto the own the flow so	ank 35 fro tanks (Tan e ground so the WWTF er on the s	m the ra k 27, Ta urface po could p spill site	c). Running max flow of instorm and the fire water leak. Ink 28 and Tank 35). At pooling inside an earthen berm; the process the excess flow and lower to minimize vapor and fire of fires occurred.					
The overflow with a sheen conditions or	was contain was observe 7/30/17 and	d on the surfa d 7/31/17. Cle	earthen be ce of the an up acti	erm (227ft x 60ft) water. Clean up a vities began on 8	activities /1/17 wit	were not imply were not imply were not imply were not imply to the were not imply to the were not imply to the were not imply the wear not imply t	nediately initiated	d due to se mixture fi	vere wea	Attachment 1). A thin oily layer ather (lightning) and muddy in the berm. To date 8/3/17, an					
regulations al health or the operations ha	I operators a environmen ve failed to In addition	are required to t. The accepta adequately in t, NMOCD ac	report an ance of a (vestigate a	d/or file certain r C-141 report by the and remediate con	elease no he NMO ntaminati	otifications ar CD marked a on that pose	nd perform corrects "Final Report" of a threat to ground	tive action does not re I water, sur	s for rele lieve the rface war	uant to NMOCD rules and eases which may endanger public operator of liability should their ter, human health or the nee with any other federal, state,					
Signature:						OIL CONSERVATION DIVISION Approved by Environmental Specialist:									
Printed Name	: Cheryl Jo	hnson			F	Approved by	Environmental Sp	pecialist:		-					
Title: Enviror	nmental Spe	cialist		A	Approval Date	e;	Exp	piration Date:							
E-mail Address: Cheryl.a.johnson@wnr.com						Conditions of	Attached								

ATTACHMENT 1



APPENDIX B

PHOTOGRAPHS OF RELEASE

















APPENDIX C

CALCULATIONS



		CALCULATIONS and DESIGN DATA	PREPARED BY	000
SUBJECT	-			DATE
				OUEET OF

Tank 35

Tank Diameter: 78 ft. Max Tank Fill Height: 28.16 ft

Tank Height on 7/29/19@ 10:00 PM H= 26/61/= 26,5 St on 7/30/17@ 12:00 AM H= 27'-41'= 27:35ft

DH = 27,33ft-26.5ft = 0.83ft DT = 2 hrs V= 0.83ft /2hr = 0.415ft/hr

on 7/29/17@8:0UPM H=25-4"=25.3ft on 7/29/14@10:0UPM H=26,5ft OH=26.5ft-75.3ft=1.2ft OT=2hrs V=1.2/2hr=0.6ft/hr

Average V = VitVz = 0.51 ft/hr

Time of Overfill
Time Started: 1:30 AM
Time Ended: 245AM

DT= 1,25 ors

Area of Tank = 4778,4ft2

Total volume = 0.51ft 4778.4ft2 1.28br = 3646.23 ft3

3046.73 fx3 7.48052 gul = 22,764.9 gul

= 542 Barrels



	CALCULATIONS and DESIGN DATA	PREPARED BY		
SUBJECT			DATE	
			SHEET	OF

Lab Reports Show 112,98 ppm of Benzene 1ppm = 0.001 g/L 112,98 ppm = 0,11298 g/L

22,764.9 gul 3.78541 liter = 86,174.5 liters

86,174.5 litys 0.112989 = 97369

97369 0.00721b = 21.41b
of benzene

Data File C:\CHEM32\1\DATA\B073017D\BTEX_DAILY 2017-07-30 09-30-11\SIG20000002.D

Sample Name: T-35

Acq. Operator : SYSTEM Seq. Line : 2
Acq. Instrument : Purge and Trap Location : Vial 3
Injection Date : 7/30/2017 10:09:00 AM Inj : 1

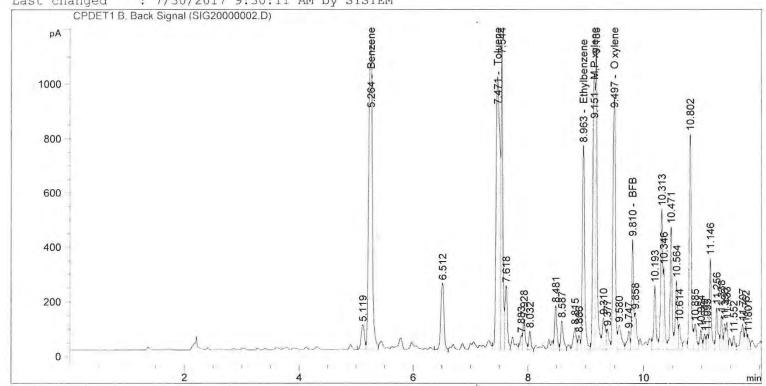
Inj Volume : Manually

Sequence File : C:\Chem32\1\DATA\B073017D\BTEX_DAILY 2017-07-30 09-30-11\BTEX_DAILY.S

Method : C:\CHEM32\1\DATA\B073017D\BTEX_DAILY 2017-07-30 09-30-11\BTEX.M (Sequence

Method)

Last changed : 7/30/2017 9:30:11 AM by SYSTEM



Internal Standard Report

Sorted By : Signal

Calib. Data Modified : Wednesday, June 21, 2017 12:46:53 PM

Multiplier : 50.0000 Dilution : 1.0000

Do not use Multiplier & Dilution Factor with ISTDs

Sample ISTD Information: ISTD ISTD Amount Name

[ppm]

1 100.00000 BFB

Signal 1: CPDET1 B, Back Signal

RetTime [min]		ISTD used	Area [pA*s]	Amt/Area ratio	Amount [ppm]	Grp Name
5.264	VV	1	4994.88818	4.07536e-3	112.97983	Benzene
7.471	VV	1	4660.34131	4.33042e-3	112.01008	Toluene
8.963	VV	1	2130.45190	4.68447e-3	55.39123	Ethylbenzene
9.151	VV	1	2727.10840	2.19336e-3	33.19870	M,P xylene

Data File C:\CHEM32\1\DATA\B073017D\BTEX_DAILY 2017-07-30 09-30-11\SIG20000002.D Sample Name: T-35

RetTime [min]			Area [pA*s]	Amt/Area ratio	Amount [ppm]	Grp	Name
						-	
9.497	VV	1	2741.00586	4.55227e-3	69.25431	0	xylene
9.810	VV I	1	900.86749	1.00000	100.00000	В	FB

Totals without ISTD(s): 382.83415

1 Warnings or Errors :

Warning: Calibration warnings (see calibration table listing)

*** End of Report ***

Tsosie, Alexandria

From:

Sent:

Gallegos, Patrick Sunday, July 30, 2017 1:33 PM Tsosie, Alexandria

To: Subject:

T-35 gauges

On 7/29/17 the following tank gauges were taken for T-35:

5:30pm- 18' 6"

6:00pm- 25'

8:00pm- 25' 4"

10:00pm- 26' 6"

12:00am- 27' 4"

2:00am- 28' 1"

4:00am- 27' 10"

APPENDIX D

ANALYTICAL DATA REPORTS



Hall Environmental Analysis Laboratory 4901 Hawkins NE Albuquerque, NM 87109 TEL: 505-345-3975 FAX: 505-345-4107 Website: www.hallenvironmental.com

August 30, 2017

Cheryl Johnson
Western Refining Southwest, Gallup
Rt. 3 Box 7
Gallup, NM 87301
TEL:
FAX

RE: Soil T-35 Drill Cuttings OrderNo.: 1708D66

Dear Cheryl Johnson:

Hall Environmental Analysis Laboratory received 2 sample(s) on 8/23/2017 for the analyses presented in the following report.

These were analyzed according to EPA procedures or equivalent. To access our accredited tests please go to www.hallenvironmental.com or the state specific web sites. In order to properly interpret your results, it is imperative that you review this report in its entirety. See the sample checklist and/or the Chain of Custody for information regarding the sample receipt temperature and preservation. Data qualifiers or a narrative will be provided if the sample analysis or analytical quality control parameters require a flag. When necessary, data qualifiers are provided on both the sample analysis report and the QC summary report, both sections should be reviewed. All samples are reported, as received, unless otherwise indicated. Lab measurement of analytes considered field parameters that require analysis within 15 minutes of sampling such as pH and residual chlorine are qualified as being analyzed outside of the recommended holding time.

Please don't hesitate to contact HEAL for any additional information or clarifications.

ADHS Cert #AZ0682 -- NMED-DWB Cert #NM9425 -- NMED-Micro Cert #NM0190 Sincerely,

Andy Freeman Laboratory Manager 4901 Hawkins NE Albuquerque, NM 87109

Hall Environmental Analysis Laboratory, Inc.

Date Reported: 8/30/2017

CLIENT: Western Refining Southwest, Gallup

Matrix: SLUDGE

Project: Soil T-35 Drill Cuttings

1708D66-001 Lab ID:

Client Sample ID: T-35 Soil Clean Up

Collection Date: 8/23/2017 9:50:00 AM

Received Date: 8/23/2017 3:55:00 PM

Analyses	Result	MDL	PQL	Qual	Units	DF	Date Analyzed	Batch ID
EPA METHOD 8015M/D: DIESEL RANGE	ORGANIC	S					Analyst: TOM	
Diesel Range Organics (DRO)	10000	31	190		mg/Kg	20	8/28/2017 2:56:47 PM	33552
Motor Oil Range Organics (MRO)	4400	960	960		mg/Kg	20	8/28/2017 2:56:47 PM	33552
Surr: DNOP	0	0	70-130	S	%Rec	20	8/28/2017 2:56:47 PM	33552
EPA METHOD 8015D: GASOLINE RANGE	=						Analyst: NSB	
Gasoline Range Organics (GRO)	ND	1.1	5.0		mg/Kg	1	8/25/2017 11:01:22 AM	33543
Surr: BFB	77.3	0	54-150		%Rec	1	8/25/2017 11:01:22 AM	33543
MERCURY, TCLP							Analyst: pmf	
Mercury	ND	0.00075	0.020		mg/L	1	8/28/2017 1:59:07 PM	33583
EPA METHOD 6010B: TCLP METALS							Analyst: MED	
Arsenic	0.040	0.013	5.0	J	mg/L	1	8/28/2017 1:57:50 PM	33562
Barium	0.68	0.00062	100	J	mg/L	1	8/28/2017 1:57:50 PM	33562
Cadmium	ND	0.00063	1.0		mg/L	1	8/28/2017 1:57:50 PM	33562
Chromium	ND	0.0017	5.0		mg/L	1	8/28/2017 1:57:50 PM	33562
Lead	ND	0.0053	5.0		mg/L	1	8/28/2017 1:57:50 PM	33562
Selenium	ND	0.032	1.0		mg/L	1	8/28/2017 1:57:50 PM	33562
Silver	ND	0.0018	5.0		mg/L	1	8/28/2017 1:57:50 PM	33562
EPA METHOD 8260B: TCLP COMPOUND	S						Analyst: DJF	
Benzene	ND	0.049	0.50		ppm	10	8/25/2017 11:59:53 AM	33543
Toluene	ND	0.040	0.50		ppm	10	8/25/2017 11:59:53 AM	33543
Ethylbenzene	ND	0.035	0.50		ppm	10	8/25/2017 11:59:53 AM	33543
1,2-Dichloroethane (EDC)	ND	0.052	0.50		ppm	10	8/25/2017 11:59:53 AM	33543
2-Butanone	ND	0.30	200		ppm	10	8/25/2017 11:59:53 AM	33543
Carbon tetrachloride	ND	0.049	0.50		ppm	10	8/25/2017 11:59:53 AM	33543
Chlorobenzene	ND	0.030	100		ppm	10	8/25/2017 11:59:53 AM	33543
Chloroform	ND	0.030	6.0		ppm	10	8/25/2017 11:59:53 AM	33543
1,4-Dichlorobenzene	ND	0.056	7.5		ppm	10	8/25/2017 11:59:53 AM	33543
1,1-Dichloroethene	ND	0.20	0.70		ppm	10	8/25/2017 11:59:53 AM	33543
Tetrachloroethene (PCE)	ND	0.040	0.70		ppm	10	8/25/2017 11:59:53 AM	33543
Trichloroethene (TCE)	ND	0.061	0.50		ppm	10	8/25/2017 11:59:53 AM	33543
Vinyl chloride	ND	0.042	0.20		ppm	10	8/25/2017 11:59:53 AM	33543
Xylenes, Total	ND	0.16	0.50		ppm	10	8/25/2017 11:59:53 AM	33543
Surr: 1,2-Dichloroethane-d4	106		70-130		%Rec	10	8/25/2017 11:59:53 AM	33543
Surr: 4-Bromofluorobenzene	94.6		70-130		%Rec	10	8/25/2017 11:59:53 AM	33543
Surr: Dibromofluoromethane	104		70-130		%Rec	10	8/25/2017 11:59:53 AM	33543
Surr: Toluene-d8	96.0		70-130		%Rec	10	8/25/2017 11:59:53 AM	33543

Refer to the QC Summary report and sample login checklist for flagged QC data and preservation information.

Qualifiers: Value exceeds Maximum Contaminant Level.

> D Sample Diluted Due to Matrix

Η Holding times for preparation or analysis exceeded

ND Not Detected at the Reporting Limit

PQL Practical Quanitative Limit

% Recovery outside of range due to dilution or matrix

В Analyte detected in the associated Method Blank

Ε Value above quantitation range

J Analyte detected below quantitation limits

P Sample pH Not In Range

RLReporting Detection Limit

Sample container temperature is out of limit as specified

Page 1 of 8

Analytical ReportLab Order **1708D66**

Date Reported: 8/30/2017

Hall Environmental Analysis Laboratory, Inc.

CLIENT: Western Refining Southwest, Gallup Client Sample ID: Drill Cuttings

 Project:
 Soil T-35 Drill Cuttings
 Collection Date: 8/23/2017 10:32:00 AM

 Lab ID:
 1708D66-002
 Matrix: SLUDGE
 Received Date: 8/23/2017 3:55:00 PM

Analyses	Result	MDL	PQL	Qual	Units	DF	Date Analyzed	Batch ID
EPA METHOD 8015M/D: DIESEL RANGE	ORGANIC	S					Analyst: TOM	
Diesel Range Organics (DRO)	2.3	1.6	10	J	mg/Kg	1	8/28/2017 3:41:24 PM	33552
Motor Oil Range Organics (MRO)	ND	50	50		mg/Kg	1	8/28/2017 3:41:24 PM	33552
Surr: DNOP	93.6	0	70-130		%Rec	1	8/28/2017 3:41:24 PM	33552
EPA METHOD 8015D: GASOLINE RANG	E						Analyst: NSB	
Gasoline Range Organics (GRO)	ND	1.1	5.0		mg/Kg	1	8/25/2017 10:37:23 AM	33543
Surr: BFB	77.5	0	54-150		%Rec	1	8/25/2017 10:37:23 AM	33543
MERCURY, TCLP							Analyst: pmf	
Mercury	ND	0.00075	0.020		mg/L	1	8/28/2017 2:00:51 PM	33583
EPA METHOD 6010B: TCLP METALS							Analyst: MED	
Arsenic	0.031	0.013	5.0	J	mg/L	1	8/28/2017 1:59:04 PM	33562
Barium	1.9	0.00062	100	J	mg/L	1	8/28/2017 1:59:04 PM	33562
Cadmium	ND	0.00063	1.0		mg/L	1	8/28/2017 1:59:04 PM	33562
Chromium	ND	0.0017	5.0		mg/L	1	8/28/2017 1:59:04 PM	33562
Lead	ND	0.0053	5.0		mg/L	1	8/28/2017 1:59:04 PM	33562
Selenium	ND	0.032	1.0		mg/L	1	8/28/2017 1:59:04 PM	33562
Silver	ND	0.0018	5.0		mg/L	1	8/28/2017 1:59:04 PM	33562
EPA METHOD 8260B: TCLP COMPOUND	os						Analyst: DJF	
Benzene	ND	0.049	0.50		ppm	10	8/25/2017 12:28:45 PM	33543
Toluene	ND	0.040	0.50		ppm	10	8/25/2017 12:28:45 PM	33543
Ethylbenzene	ND	0.035	0.50		ppm	10	8/25/2017 12:28:45 PM	33543
1,2-Dichloroethane (EDC)	ND	0.052	0.50		ppm	10	8/25/2017 12:28:45 PM	33543
2-Butanone	ND	0.30	200		ppm	10	8/25/2017 12:28:45 PM	33543
Carbon tetrachloride	ND	0.049	0.50		ppm	10	8/25/2017 12:28:45 PM	33543
Chlorobenzene	ND	0.030	100		ppm	10	8/25/2017 12:28:45 PM	33543
Chloroform	ND	0.030	6.0		ppm	10	8/25/2017 12:28:45 PM	33543
1,4-Dichlorobenzene	ND	0.055	7.5		ppm	10	8/25/2017 12:28:45 PM	33543
1,1-Dichloroethene	ND	0.20	0.70		ppm	10	8/25/2017 12:28:45 PM	33543
Tetrachloroethene (PCE)	ND	0.040	0.70		ppm	10	8/25/2017 12:28:45 PM	33543
Trichloroethene (TCE)	ND	0.060	0.50		ppm	10	8/25/2017 12:28:45 PM	33543
Vinyl chloride	ND	0.042	0.20		ppm	10	8/25/2017 12:28:45 PM	33543
Xylenes, Total	ND	0.16	0.50		ppm	10	8/25/2017 12:28:45 PM	33543
Surr: 1,2-Dichloroethane-d4	106		70-130		%Rec	10	8/25/2017 12:28:45 PM	33543
Surr: 4-Bromofluorobenzene	91.1		70-130		%Rec	10	8/25/2017 12:28:45 PM	33543
Surr: Dibromofluoromethane	104		70-130		%Rec	10	8/25/2017 12:28:45 PM	33543
Surr: Toluene-d8	97.5		70-130		%Rec	10	8/25/2017 12:28:45 PM	33543

Refer to the QC Summary report and sample login checklist for flagged QC data and preservation information.

Qualifiers: * Value exceeds Maximum Contaminant Level.

D Sample Diluted Due to Matrix

H Holding times for preparation or analysis exceeded

ND Not Detected at the Reporting Limit

PQL Practical Quanitative Limit

S % Recovery outside of range due to dilution or matrix

B Analyte detected in the associated Method Blank

E Value above quantitation range

J Analyte detected below quantitation limits

P Sample pH Not In Range

RL Reporting Detection Limit

W Sample container temperature is out of limit as specified

Page 2 of 8

1708D66-001B T-35 SOIL CLEAN UP

Collected date/time: 08/23/17 09:50

Analyte

Ignitability

SAMPLE RESULTS - 01

ONE LAB. NATIONWIDE.



Deg. F

DNI at 170

	Result	<u>Qualifier</u>	RDL	Dilution	Analysis	<u>Batch</u>	
Analyte	mg/kg		mg/kg		date / time		
Reactive Cyanide	ND		0.250	1	08/25/2017 22:23	<u>WG1013530</u>	
Wet Chemistry by	Method 9034-	9030B	4				
***************************************	Result	Qualifier	RDL	Dilution	Analysis	<u>Batch</u>	•
Analyte	mg/kg		mg/kg		date / time	 -	
Reactive Sulfide	ND		25.0	1	08/25/2017 16:05	WG1013568	
Wet Chemistry by	Method 9045	\supset					
	Result	Qualifier	Dilution	Analysis	<u>Batch</u>		•
Analyte	su			date / time			
Corrosivity by pH	8.51	<u>T8</u>	1	08/29/2017 10:3	7 <u>WG1014298</u>	erennennen erennennennennennennennen eren erennen er eren er	
Sample Narrative:							
L931847-01 WG1014298: 8	.51 at 20.5c						
Wet Chemistry by	Method D93/1	010A					
######################################	Result	Qualifier	Dilution	Analysis	Batch	**************************************	•

date / time

08/28/2017 13:00

WG1014260

1708D66-002B DRILL CUTTINGS

SAMPLE RESULTS - 02

ONE LAB. NATIONWIDE,



Collected date/time: 08/23/17 10:32

Wet Chemistry by Method 9012 B

od 9012 B					•	•	
Result	Qualifier	RDL	Dilution	Analysis		Batch_	

date / time

08/25/2017 22:26

WG1013530

mg/kg

0.250





mg/kg

ND

	Result	Qualifier RDL	Dilutio	n Analysis	Batch	L
Analyte	mg/kg	mg/k	9	date / time	escondinação estre o contra contra contra estra est	4
Reactive Sulfide	ND	25.0	1	08/25/2017 16:05	<u>WG1013568</u>	L



Cn

Wet Chemistry by Method 9045D

	Result	Qualifier	Dilution	Analysis	Batch	
Analyte	SU			date / time		
Corrosivity by pH	10.0	<u>T8</u>	1	08/29/2017 10:37	WG1014298	



Sample Narrative:

Analyte

Reactive Cyanide

L931847-02 WG1014298: 10.03 at 20.1c



Sc

Wet Chemistry by Method D93/1010A

	Result	Qualifier	Dilution	Analysis	<u>Batch</u>	
Analyte	Deg. F			date / time	CANADA AND AND AND AND AND AND AND AND AN	
Ignitability	DNI at 170		1	08/28/2017 13:00	<u>WG1014260</u>	

0	
G1013530	
വ	
ന	
-	
0	
$\overline{}$	
O	
_	

QUALITY CONTROL SUMMARY

1931847-01-02

Wet Chemistry by Method 9012 B

Method Blank (MB)

			U 0.039 0.250
Adamana and and an	MB RDL	mg/kg	0.250
	MB MDL	mg/kg	0.039
AV, b. A, b. A, experience A a a a a a a a a a a a a a a a a a a	MB Qualifier		
R3244658-1 08/25/17 22:01	MB Result		n
(MB) R3244658-1 08/25/17 22:01		Analyte	Reactive Cyanide

8

ONE LAB. NATIONWIDE.

۳

Displayed (Disp 1921815_Of Original Sample (OS)

Cost Cost		**************************************			20	
7 Z Z			DUP Qualifier Dimits	%	20	
L95 1515-01 Original Sample (US) • Duplic (OS) L931815-01 08/25/17 22:20 • (DUP) R3244658-6 0 Original Result DUP Result Analyte mg/kg mg/kg Reactive Cyanide ND 0.0532	ate (DUP)	8/25/17 22:21	Dilution DUP RPD	9€	0	
Cost Cost	olidna • (xo) :	JP) R3244658-6 0	sult DUP Result		:	
(OS) L931815-01 08/2 Analyte Reactive Cyanide	jinai sampie	25/17 22:20 • (DU	Original Re	mg/kg	QN	
		(OS) L931815-01 08/2		Analyte	Reactive Cyanide	

B

ত

Sc

₹

٦ آ

Ś

Ss

Laboratory Control Sample (LCS) • Laboratory Control Sample Duplicate (LCSD)

Splike Amount LCS Result LCS Result LCS Result LCS Rec. Limits LCS Qualifier LCS Qualifier LCS Qualifier LCS Qualifier LCS Qualifier RPD RPD Limits Analyte mg/kg mg/kg mg/kg % % Reactive Cyanide 2.50 2.57 2.47 103 99 50-150 4 20	(LCS) K3Z44658-Z 08/25/	/25/1/ 22:02 • (LCSD) R32	SD) R3244658-3	-3 08/25/17 22:0	:03						
% 103		Spike Amount	LCS Result	LCSD Result	-		Rec. Limits	Qualifi	Qualifier	RPD Limits	
103	Analyte	mg/kg	mg/kg	mg/kg	%	%	34 34		%	88	
	Reactive Cyanide	2.50	2.57	2,47	103	66	50-150	The state of the s	4	20	THE RESERVE THE PROPERTY OF TH

L931767-05 Original Sample (OS) • Matrix Spike (MS) • Matrix Spike Duplicate (MSD)

(OS) L931767-05 08/25/17 22:16 • (MS) R3244658-4 08/25/17 22:17 • (MSD) R3244658-5 08/25/17 22:18	25/17 22:16 • (MS) R	3244658-4 08	3/25/17 22:17	· (MSD) R32446	58-5 08/25/1	7 22:18						A THE TAX AND A TOTAL OF THE PERSON OF THE P	
	Spike Amount	Spike Amount Original Result MS Result	MS Result	MSD Result	MS Rec.	MSD Rec.	Dilution	illution Rec. Limits	MS Qualifier	MSD Qualifier	RPD	RPD Limits	
Analyte	mg/kg	mg/kg	mg/kg	mg/kg	%	%		3×6		ì	%	86	
Reactive Cyanide 1.67 ND 1.55 1.57 89 90 1 75-125	1.67	QN	1.55	1,57	89	06	-	75-125	***************************************		1	1 20	

SDG: L931847

QUALITY CONTROL SUMMARY 1931847-01-02

ONE LAB. NATIONWIDE.

8

Ų H

SS

Cn

Š

Ö

ত

လ္လ

Ā

a 9034-9030	
wet unemistry by Method 9034-9030	Method Blank (MB)

WG1013568

-				
-				
			THE PROPERTY OF THE PROPERTY O	
	MB RDL	C.	25.0	
	MB MDL	mg/kg	7.63	
	MB Qualifier MB MDL			
5/17 16:05	MB Result	mg/kg mg/kg	Π	
VG1013568-1 08/25/17 16:05				
(MB) WG1013		Analyte	Reactive Sulfide	

CHARLES ON THE TRANSPORT OF THE PROPERTY OF TH			
			to the second control of the second control
***************************************	DUP RPD Limits	%	20
- 1	DUP Qualifier		
7 16:05	n DUP RPD	٥.	0.000
4 08/25/17	Dilution	:	_
WG1013568-	Original Result DUP Result Dilution	mg/kg	9
/25/17 16:05 • (DUP) WG1013568-4 08/25/17	Original Resu	mg/kg	QN
(OS) L931847-01 08/25/17 16:05 • (DUP) WG1013568-4 08/25/17 17		Analyte mg/kg mg/kg	Reactive Sulfide

L931847-01 Original Sample (OS) • Duplicate (DUP)

Laboratory Control Sample (LCS) • Laboratory Control Sample Duplicate (LCSD)

VORKOGIORESERENDAÇIONINGEN ENGININGENTOTE RESERENCENTAÇÃO ENGINEEN ENGINEEN PROPRIATA ESCRIPTOR ENGINEEN ENGINE	RPD Limits	%	20
	LCSD Qualifier RPD	8	0.000 20
ANNO MATERIAL MATERIA	LCS Qualifier		
***************************************	Rec. Limits	%	70.0-130
***************************************	LCSD Rec.	%	73.1
716:05	LCS Rec.	%	73.1
568-3 08/25/17	LCSD Result	mg/kg	73.1
CSD) WG1013E	Spike Amount LCS Result LCSD Re	mg/kg	73.1
08/25/17 16:05 • (L	Spike Amoun	mg/kg	100
(LCS) WG1013568-2 08/25/17 16:05 • (LCSD) WG1013568-3 08/		Analyte	Reactive Sulfide 100 73.1 73.1 73.1 70.0-130

SDG: L931847

PROJECT:

DATE/TIME: 08/29/17 14:15

Hall Environmental Analysis Laboratory ACCOUNT:

QUALITY CONTROL SUMMARY

1931847-01-02

ONE LAB, NATIONWIDE.

<u>a</u>.

ر بر

Ss

٦.

Ň

Ö

 $\overline{\mathfrak{O}}$

Sc

₹

L931847-02 Original Sample (OS) • Duplicate (DUP)

Wet Chemistry by Method 9045D

WG1014298

(OS) L931847-02 08/29/17 10:37 • (DUP) WGI014298-3 08/29/17 10:37

Original Result DUP Result Dilution DUP RPD <u>DUP Qualifier</u> Lim Analyte su su % % %	Original Result	DUP Result su	Dilution	DUP RPD %	DUP Qualifier	P RPD	
ty by pH	10.0	10.0		0.399	18		

Sample Narrative:

05: 10.03 at 20.1c

DUP: 10.04 at 20.2c

Laboratory Control Sample (LCS) • Laboratory Control Sample Duplicate (LCSD)

(LCS) WG1014298-1 08/29/17 10:37 • (LCSD) WG1014298-2	08/29/17 10:37 • (LC	SD) WG101429	38-2 08/29/17 10	:37						
	Spike Amount LCS Result	LCS Result	LCSD Result	LCS Rec.	LCSD Rec.	Rec. Limits	LCS Qualifier	LCSD Qualifier	RPD	RPD Limits
Analyte	ns	ns.	ns	98	3 %	%			96	8%
Corrosivity by pH 10.0 10.1 10.1 10.1 10.1 98.4-10.2	10.0	10.1	10.1	101	101	98.4-102			0.000	0.000

Sample Narrative:

LCS: 10.06 at 20.0c

LCSD: 10.06 at 20.1c

PROJECT:

L931847 SDG

08/29/17 14:15 DATE/TIME:

> Hall Environmental Analysis Laboratory ACCOUNT:

QUALITY CONTROL SUMMARY

[1931842-01,02]

Wet Chemistry by Method D93/1010A

WG1014260

DUP RPD Limits % 5 DUP Qualifier Original Result DUP Result Dilution DUP RPD 3.00 L931842-01 Original Sample (OS) • Duplicate (DUP) (OS) L931842-01 08/28/17 13:00 • (DUP) R3244961-3 08/28/17 13:00 Deg. F 135 Deg. F 131 Ignitability Analyte

0

ONE LAB. NATIONWIDE.

ř

[₹]Ü

کر

SS

Ö

ᢆ

L931859-01 Original Sample (OS) • Duplicate (DUP)

			lonitability 148 142 1 4.00 10
	DUP RPD Limits	%	Ę
	DUP Qualifier		
00	DUP RPD	%	4.00
38/28/17 13:	Dilution		
3244961-4 (DUP Result	Deg. F	142
8/28/17 13:00 • (DUP) F	Original Result	Deg. F	148
(OS) L931859-01 08/28/17 13:00		Analyte	lanitability

Laboratory Control Sample (LCS) • Laboratory Control Sample Dunitcate (LCSD)

(LCS) R3244961-1 08/28/17 13:00 - (LCSD) R3244961-2 08/28/17 13:00	08/28/17 13:00 • (LCSD) R3244961-2 08/28/17 13:00	(D) R3244961-2	2 08/28/17 13:0C						
	Spike Amount	t LCS Result	Spike Amount LCS Result LCSD Result	LCS Rec.	LCSD Rec.	Rec. Limits	LCS Qualifier	LCSD Qualifier RPD	RPD Limits
Analyte Deg. F Deg. F	Deg. F	Deg. F	Deg. F		%	%		%	%
Ignitability	82.0	79.9	80.3		98.0	96.0-104		0.000	97.0 98.0 96.0-104 0.000 10

°, Sc

₹

Hall Environmental Analysis Laboratory ACCOUNT:

PROJECT:

SDG: L931847

DATE/TIME: 08/29/17 14:15

GLOSSARY OF TERMS



SDG	Sample Delivery Group.
MDL	Method Detection Limit,
RDL	Reported Detection Limit.
ND	Not detected at the Reporting Limit (or MDL where applicable).
U	Not detected at the Reporting Limit (or MDL where applicable).
RPD	Relative Percent Difference.
Original Sample	The non-spiked sample in the prep batch used to determine the Relative Percent Difference (RPD) from a quality control sample. The Original Sample may not be included within the reported SDG.
Rec.	Recovery.
Qualifler	Description
Т8	Sample(s) received past/too close to holding time expiration.





















Hall Environmental Analysis Laboratory, Inc.

WO#: **1708D66**

30-Aug-17

Client: Western Refining Southwest, Gallup

Project: Soil T-35 Drill Cuttings

Sample ID LCS-33552 SampType: LCS TestCode: EPA Method 8015M/D: Diesel Range Organics Client ID: LCSS Batch ID: 33552 RunNo: 45247 Prep Date: 8/25/2017 Analysis Date: 8/28/2017 SeqNo: 1432934 Units: mg/Kg Analyte Result **PQL** SPK value SPK Ref Val %REC LowLimit HighLimit %RPD **RPDLimit** Qual Diesel Range Organics (DRO) 10 48 50.00 0 96.0 73.2 114

 Diesel Range Organics (DRO)
 48
 10
 50.00
 0
 96.0
 73.2
 114

 Surr: DNOP
 4.8
 5.000
 95.7
 70
 130

Sample ID MB-33552 SampType: MBLK TestCode: EPA Method 8015M/D: Diesel Range Organics Batch ID: 33552 Client ID: PBS RunNo: 45247 Prep Date: 8/25/2017 Analysis Date: 8/28/2017 SeqNo: 1432935 Units: mg/Kg Analyte Result **PQL** SPK value SPK Ref Val %REC LowLimit HighLimit %RPD **RPDLimit** Qual Diesel Range Organics (DRO) 3.4 10

 Motor Oil Range Organics (MRO)
 ND
 50

 Surr: DNOP
 9.8
 10.00
 97.7
 70
 130

Qualifiers:

- * Value exceeds Maximum Contaminant Level.
- D Sample Diluted Due to Matrix
- H Holding times for preparation or analysis exceeded
- ND Not Detected at the Reporting Limit
- PQL Practical Quanitative Limit
- S % Recovery outside of range due to dilution or matrix
- B Analyte detected in the associated Method Blank
- E Value above quantitation range
- J Analyte detected below quantitation limits
- P Sample pH Not In Range
- RL Reporting Detection Limit
- W Sample container temperature is out of limit as specified

Page 3 of 8

Hall Environmental Analysis Laboratory, Inc.

WO#: **1708D66**

30-Aug-17

Client: Western Refining Southwest, Gallup

Project: Soil T-35 Drill Cuttings

Sample ID MB-33543 SampType: MBLK TestCode: EPA Method 8015D: Gasoline Range

Client ID: PBS Batch ID: 33543 RunNo: 45235

Prep Date: 8/24/2017 Analysis Date: 8/25/2017 SeqNo: 1432593 Units: mg/Kg

Analyte Result PQL SPK value SPK Ref Val %REC LowLimit HighLimit %RPD RPDLimit Qual

Gasoline Range Organics (GRO) ND 5.0

Surr: BFB 790 1000 78.6 54 150

Sample ID LCS-33543 SampType: LCS TestCode: EPA Method 8015D: Gasoline Range

Client ID: LCSS Batch ID: 33543 RunNo: 45235

Prep Date: 8/24/2017 Analysis Date: 8/25/2017 SeqNo: 1432594 Units: mg/Kg

Analyte Result **PQL** SPK value SPK Ref Val %REC LowLimit HighLimit %RPD **RPDLimit** Qual Gasoline Range Organics (GRO) 5.0 25.00 0 95.0 76.4 125

Surr: BFB 880 1000 88.1 54 150

Sample ID 1708D66-001AMS SampType: MS TestCode: EPA Method 8015D: Gasoline Range

Client ID: T-35 Soil Clean Up Batch ID: 33543 RunNo: 45235

Prep Date: 8/24/2017 Analysis Date: 8/25/2017 SeqNo: 1432598 Units: mg/Kg

Analyte Result PQL SPK value SPK Ref Val %REC LowLimit HighLimit %RPD RPDLimit Qual

 Gasoline Range Organics (GRO)
 24
 5.0
 24.95
 0
 95.0
 77.8
 128

 Surr: BFB
 930
 998.0
 92.9
 54
 150

Sample ID 1708D66-001AMSD SampType: MSD TestCode: EPA Method 8015D: Gasoline Range

Client ID: T-35 Soil Clean Up Batch ID: 33543 RunNo: 45235

Prep Date: 8/24/2017 Analysis Date: 8/25/2017 SeqNo: 1432599 Units: mg/Kg

Analyte Result **PQL** SPK value SPK Ref Val %REC LowLimit HighLimit %RPD **RPDLimit** Qual Gasoline Range Organics (GRO) 24 5.0 24.90 94.9 77.8 128 0.326 20 Surr: BFB 940 996.0 94.7 54 150 0 0

Qualifiers:

* Value exceeds Maximum Contaminant Level.

D Sample Diluted Due to Matrix

H Holding times for preparation or analysis exceeded

ND Not Detected at the Reporting Limit

PQL Practical Quanitative Limit

S % Recovery outside of range due to dilution or matrix

B Analyte detected in the associated Method Blank

E Value above quantitation range

J Analyte detected below quantitation limits

P Sample pH Not In Range

RL Reporting Detection Limit

W Sample container temperature is out of limit as specified

Page 4 of 8

Hall Environmental Analysis Laboratory, Inc.

WO#: **1708D66**

30-Aug-17

Client: Western Refining Southwest, Gallup

Project: Soil T-35 Drill Cuttings

Sample ID mb-33543	SampT	уре: МЕ	BLK	TestCode: EPA Method 8260B: TCLP Compounds						
Client ID: PBS	Batcl	n ID: 33	543	F	RunNo: 45237					
Prep Date: 8/24/2017	Analysis D	oate: 8/	25/2017	S	SeqNo: 1	432746	Units: ppm			
Analyte	Result	PQL	SPK value	SPK Ref Val	%REC	LowLimit	HighLimit	%RPD	RPDLimit	Qual
Benzene	ND	0.050								
1,2-Dichloroethane (EDC)	ND	0.050								
2-Butanone	ND	20								
Carbon tetrachloride	ND	0.050								
Chlorobenzene	ND	10								
Chloroform	ND	0.60								
1,4-Dichlorobenzene	ND	0.75								
1,1-Dichloroethene	ND	0.070								
Tetrachloroethene (PCE)	ND	0.070								
Trichloroethene (TCE)	ND	0.050								
Vinyl chloride	ND	0.020								
Surr: 1,2-Dichloroethane-d4	0.52		0.5000		104	70	130			
Surr: 4-Bromofluorobenzene	0.46		0.5000		92.8	70	130			
Surr: Dibromofluoromethane	0.50		0.5000		101	70	130			
Surr: Toluene-d8	0.48		0.5000		96.3	70	130			

Sample ID Ics-33543	SampT	ype: LC	s	TestCode: EPA Method 8260B: TCLP Compounds								
Client ID: LCSS	Batch	n ID: 33	543	F	RunNo: 4	5237						
Prep Date: 8/24/2017	Analysis D	oate: 8/	25/2017	S	SeqNo: 1	432747	Units: ppm					
Analyte	Result	PQL	SPK value	SPK Ref Val	%REC	LowLimit	HighLimit	%RPD	RPDLimit	Qual		
Benzene	1.1	0.050	1.000	0	111	70	130					
Chlorobenzene	0.94	0.050	1.000	0	93.9	70	130					
1,1-Dichloroethene	1.2	0.050	1.000	0	120	68.8	161					
Trichloroethene (TCE)	1.0	0.050	1.000	0	101	70	130					
Surr: 1,2-Dichloroethane-d4	0.55		0.5000		109	70	130					
Surr: 4-Bromofluorobenzene	0.48		0.5000		95.2	70	130					
Surr: Dibromofluoromethane	0.52		0.5000		104	70	130					
Surr: Toluene-d8	0.49		0.5000		98.3	70	130					

Sample ID 1708d66-002ams	SampT	уре: М S	3	Tes	tCode: El	PA Method	8260B: TCLP	Compou	nds	
Client ID: Drill Cuttings	Batch	ID: 33	543	R	RunNo: 4	5237				
Prep Date: 8/24/2017	Analysis D	ate: 8/	25/2017	S	SeqNo: 1					
Analyte	Result	PQL	SPK value	SPK Ref Val	%REC	LowLimit	HighLimit	%RPD	RPDLimit	Qual
Benzene	1.3	0.50	0.9990	0	127	61.9	146			
Chlorobenzene	1.0	0.50	0.9990	0	103	70	130			
1,1-Dichloroethene	1.3	0.50	0.9990	0	125	37.1	170			
Trichloroethene (TCE)	1.2	0.50	0.9990	0	116	49.8	150			
Surr: 1,2-Dichloroethane-d4	5.5		4.995		109	70	130			

Qualifiers:

* Value exceeds Maximum Contaminant Level.

D Sample Diluted Due to Matrix

H Holding times for preparation or analysis exceeded

ND Not Detected at the Reporting Limit

PQL Practical Quanitative Limit

S % Recovery outside of range due to dilution or matrix

- B Analyte detected in the associated Method Blank
- E Value above quantitation range

J Analyte detected below quantitation limits

Page 5 of 8

- P Sample pH Not In Range
- RL Reporting Detection Limit
- W Sample container temperature is out of limit as specified

Hall Environmental Analysis Laboratory, Inc.

WO#: 1708D66

30-Aug-17

Client: Western Refining Southwest, Gallup

Project: Soil T-35 Drill Cuttings

Sample ID 1708d66-002ams SampType: MS TestCode: EPA Method 8260B: TCLP Compounds Client ID: **Drill Cuttings** Batch ID: 33543 RunNo: 45237 Prep Date: 8/24/2017 Analysis Date: 8/25/2017 SeqNo: 1432750 Units: ppm %RPD **RPDLimit** Qual

Analyte Result SPK value SPK Ref Val %REC LowLimit HighLimit Surr: 4-Bromofluorobenzene 4.8 95.8 70 4.995 130 106 Surr: Dibromofluoromethane 5.3 4.995 70 130 Surr: Toluene-d8 4.9 4.995 98.0 70 130

Sample ID 1708d66-002amsd SampType: MSD TestCode: EPA Method 8260B: TCLP Compounds

Client ID: **Drill Cuttings** Batch ID: 33543 RunNo: 45237

Prep Date: 8/24/2017 Analysis Date: 8/25/2017 SeqNo: 1432751 Units: ppm

Analyte Result **PQL** SPK value SPK Ref Val %REC LowLimit HighLimit %RPD **RPDLimit** Qual 0.50 61.9 10.2 20 0.9980 0 115 146 Benzene 1.1 Chlorobenzene 0.95 0.50 0.9980 0 94.8 70 130 8.41 20 0.50 0 119 37.1 170 5.29 20 1,1-Dichloroethene 1.2 0.9980 Trichloroethene (TCE) 1.1 0.50 0.9980 106 49.8 150 8.97 20 4.990 70 0 Surr: 1,2-Dichloroethane-d4 5.6 111 130 0 95.1 Surr: 4-Bromofluorobenzene 4.7 4.990 70 130 0 0 105 70 0 0 Surr: Dibromofluoromethane 5.3 4.990 130 Surr: Toluene-d8 4.9 4.990 98.4 70 130 0 0

Qualifiers:

- Value exceeds Maximum Contaminant Level.
- D Sample Diluted Due to Matrix
- Holding times for preparation or analysis exceeded Η
- ND Not Detected at the Reporting Limit
- POL Practical Quanitative Limit
- % Recovery outside of range due to dilution or matrix
- В Analyte detected in the associated Method Blank
- Е Value above quantitation range
- J Analyte detected below quantitation limits
- P Sample pH Not In Range
- RLReporting Detection Limit
- Sample container temperature is out of limit as specified

Page 6 of 8

Hall Environmental Analysis Laboratory, Inc.

WO#: **1708D66**

30-Aug-17

Client: Western Refining Southwest, Gallup

Project: Soil T-35 Drill Cuttings

Sample ID MB-33583 SampType: MBLK TestCode: MERCURY, TCLP

Client ID: PBW Batch ID: 33583 RunNo: 45252

Prep Date: **8/28/2017** Analysis Date: **8/28/2017** SeqNo: **1433185** Units: **mg/L**

Analyte Result PQL SPK value SPK Ref Val %REC LowLimit HighLimit %RPD RPDLimit Qual

Mercury ND 0.020

Sample ID LCS-33583 SampType: LCS TestCode: MERCURY, TCLP

Client ID: LCSW Batch ID: 33583 RunNo: 45252

Prep Date: 8/28/2017 Analysis Date: 8/28/2017 SeqNo: 1433186 Units: mg/L

Analyte Result PQL SPK value SPK Ref Val %REC LowLimit HighLimit %RPD RPDLimit Qual

Mercury 0.0050 0.020 0.005000 0 101 80 120 J

Qualifiers:

* Value exceeds Maximum Contaminant Level.

D Sample Diluted Due to Matrix

H Holding times for preparation or analysis exceeded

ND Not Detected at the Reporting Limit

PQL Practical Quanitative Limit

S % Recovery outside of range due to dilution or matrix

B Analyte detected in the associated Method Blank

E Value above quantitation range

J Analyte detected below quantitation limits

P Sample pH Not In Range

RL Reporting Detection Limit

W Sample container temperature is out of limit as specified

Page 7 of 8

Hall Environmental Analysis Laboratory, Inc.

WO#: 1708D66

30-Aug-17

Client: Western Refining Southwest, Gallup

Project: Soil T-35 Drill Cuttings

Sample ID MB-33562 SampType: MBLK TestCode: EPA Method 6010B: TCLP Metals

PBW Client ID: Batch ID: 33562 RunNo: 45251

Prep Date: 8/25/2017 Analysis Date: 8/28/2017 SeqNo: 1433165 Units: mg/L

Analyte Result **PQL** SPK value SPK Ref Val %REC LowLimit HighLimit %RPD **RPDLimit** Qual ND 5.0 Arsenic ND 100 Barium ND Cadmium 1.0 Chromium ND 5.0 Lead ND 5.0 Selenium ND 1.0 Silver ND 5.0

Sample ID LCS-33562	SampT	ype: LC	s	Tes	tCode: El	P Metals				
Client ID: LCSW	Batch	1D: 33	562	F	RunNo: 4	5251				
Prep Date: 8/25/2017	Analysis D	ate: 8/	28/2017	S	SeqNo: 1	433166	Units: mg/L			
Analyte	Result	PQL	SPK value	SPK Ref Val	%REC	LowLimit	HighLimit	%RPD	RPDLimit	Qual
Arsenic	0.56	5.0	0.5000	0	112	80	120			J
Barium	0.49	100	0.5000	0	97.6	80	120			J
Cadmium	0.50	1.0	0.5000	0	100	80	120			J
Chromium	0.50	5.0	0.5000	0	99.4	80	120			J
Lead	0.48	5.0	0.5000	0	95.1	80	120			J
Selenium	0.55	1.0	0.5000	0	111	80	120			J
Silver	0.10	5.0	0.1000	0	103	80	120			J

Qualifiers:

Value exceeds Maximum Contaminant Level.

D Sample Diluted Due to Matrix

Η Holding times for preparation or analysis exceeded

ND Not Detected at the Reporting Limit

Practical Quanitative Limit

% Recovery outside of range due to dilution or matrix

В Analyte detected in the associated Method Blank

E Value above quantitation range

J Analyte detected below quantitation limits

P Reporting Detection Limit

Sample pH Not In Range

RL

Sample container temperature is out of limit as specified

Page 8 of 8



Hall Environmental Analysis Laboratory 4901 Hawkins NE Albuguerque, NM 87109

TEL: 505-345-3975 FAX: 505-345-4107 Website: www.hallenvironmental.com

Sample Log-In Check List

Client Name:	Western Refi	ning Gallup	Work Order Number:	17080	066		•	Rcptl	No: 1	
Received By:	Isaiah Ortiz		8/23/2017 3:55:00 PM		÷	Ia				
Completed By:	Ashley Galle	egos	8/23/2017 4:40:39 PM			A				
Reviewed By:	SRE O	8/24/17				, ()				
Chain of Cus	tody									
1. Custody sea	ils intact on san	nple bottles?		Yes		No 🗆		Not Present	V	
2. Is Chain of C	Custody comple	te?		Yes	\checkmark	No 🗆]	Not Present [
3. How was the	e sample delive	red?		Cour	<u>er</u>					
<u>Log In</u>										
4. Was an atte	empt made to co	ool the samples?		Yes	✓	No [NA [
5. Were all san	nples received	at a temperature	of >0° C to 6.0°C	Yes	✓	No 🗆]	na [
6. Sample(s) in	n proper contair	ner(s)?		Yes	\checkmark	No [
7. Sufficient sa	mple volume fo	r indicated test(s)?	Yes	✓	No [
8. Are samples	(except VOA a	ınd ONG) properi	y preserved?	Yes	✓	No □]			
9. Was preserv	ative added to	bottles?		Yes		No 🗸	•	NA [
10.VOA vials ha	ave zero heads	pace?				No 🗆] N	o VOA Vials 🛭		
11. Were any sa	ample container	rs received broke	n?	Yes	LJ	No 🛂	#	of preserved		
12. Does paperv				Yes	V	No 🗆	_ _	ottles checked or pH:		
-	pancies on chai	• •	Overted v2	V	V	No 🗆	,	.) Adjusted?	<2 or >12 unle	ss notea)
 13. Are matrices 14. Is it clear wh 			ouslouy!		✓	No [_	•		
15. Were all hold		to be met?			✓	No [- !	Checked b	y:	
Special Hand	•						_	_	_	
16, Was client no		crepancies with th		Yes	LJ	No L		NA [<u>/</u> 	
	Notified:		Date						,	
By Wh	<u> </u>		Via: [eMa	il [] Pl	none [_] Fa	ax 📋	In Person		
Regard	Instructions:			····	Carrie Charles		****	o de la constanta de la const	-	
17. Additional re										
18. Cooler Info Cooler No		Condition Se	al Intact Seal No S	Seal Da	ا مه	Signed Du	1			
1		Good Yes	armiaot Searino S	ocal Da	ic .	Signed By				

Š	Chai	n-of-	Chain-of-Custody Record	Tum-Around Time	Time:			H	LL ENV	HALL ENVIRONMENTAL	
Client	WESTE	WESTERN REFINING	UNING	Standard	Rush x			A	ALYSE	ANALYSIS LABORATORY	
	SALLLI	SALLIP REFINERY	ERY	Project Name:					www.hallen	www.hallervironmental.com	
Mailing Address:	ress:	92 Gian	92 Giant Crossing Road	Soil - T-35/Drill Cuttngs	Il Cuttings		49	01 Hawk	ns NE - Alt	4901 Hawkins NE - Albuquerque, NM 87109	9
		Gallup,	Gallup, NM 87301	Project #:			192	Te. 505-345-3975	6-3975	Fax 505-345-4107	
Phone #		506-722-3833	:-3833						<u> </u>	Analysis Request	
Email or Fax#	:AC#:	505-863-0930	3-0930	Project Manager:	Seri						
OA/QC Package: X Standard	ege:		T. Level & (Full Validation)	montant Broad of the Manner	The same of the sa		(0)	= 15	d1:		
Accreditation	20			Sampler C JOHNSON	NOSNHO		HW/C	сгь	1-		
I NELAP		□ Other		On tog	Z Yes	IJ No)RC	10	ST		
☐ EDD (Type)	(ed.			Sample Temperature:	34	J. A.	3/01	- 17	#13		
Date	Time	Matrix	Sample Request ID	Container Type and #	Preservativ e Type	HEAL NO.	RD) D2108	85e0B - (B.	RCI RCI		
8-23-17	2:50		SOLID T-35 spil dean up	2-30z (ar	None	100-	X	×	XX		
8.23.17	10:32		SOLID DRILL CUTINGS -	2-30z jar	None	-002	X	V	X		
n (*)											
,											
J											
Sate.	Time	Parindushed by	Mu pai	Received by		Dave Time	Remarks:				
Sate.	Time	Reimquished by	eed by	Reconverd by		Desc Time	1 1				



Hall Environmental Analysis Laboratory 4901 Hawkins NE Albuquerque, NM 87109 TEL: 505-345-3975 FAX: 505-345-4107 Website: www.hallenvironmental.com

September 11, 2017

Cheryl Johnson Western Refining Southwest, Gallup 92 Giant Crossing Road Gallup, NM 87301 TEL: (505) 722-3833

TEL: (505) 722-3833 FAX (505) 722-0210

RE: T-35 Soil Clean Up Confirmation OrderNo.: 1708H80

Dear Cheryl Johnson:

Hall Environmental Analysis Laboratory received 6 sample(s) on 8/31/2017 for the analyses presented in the following report.

These were analyzed according to EPA procedures or equivalent. To access our accredited tests please go to www.hallenvironmental.com or the state specific web sites. In order to properly interpret your results, it is imperative that you review this report in its entirety. See the sample checklist and/or the Chain of Custody for information regarding the sample receipt temperature and preservation. Data qualifiers or a narrative will be provided if the sample analysis or analytical quality control parameters require a flag. When necessary, data qualifiers are provided on both the sample analysis report and the QC summary report, both sections should be reviewed. All samples are reported, as received, unless otherwise indicated. Lab measurement of analytes considered field parameters that require analysis within 15 minutes of sampling such as pH and residual chlorine are qualified as being analyzed outside of the recommended holding time.

Please don't hesitate to contact HEAL for any additional information or clarifications.

ADHS Cert #AZ0682 -- NMED-DWB Cert #NM9425 -- NMED-Micro Cert #NM0190 Sincerely,

Andy Freeman Laboratory Manager 4901 Hawkins NE Albuquerque, NM 87109

Date Reported: 9/11/2017

Hall Environmental Analysis Laboratory, Inc.

CLIENT: Western Refining Southwest, Gallup

Client Sample ID: T-35-1

 Project:
 T-35 Soil Clean Up Confirmation
 Collection Date: 8/30/2017 1:05:00 PM

 Lab ID:
 1708H80-001
 Matrix: MEOH (SOIL)
 Received Date: 8/31/2017 2:15:00 PM

Analyses	Result	MDL	PQL	Qual	Units	DF	Date Analyzed	Batch ID
EPA METHOD 8015M/D: DIESEL RANGE	ORGANICS	1					Analyst: TOM	
Diesel Range Organics (DRO)	250	1.5	9.6		mg/Kg	1	9/6/2017 8:40:56 AM	33675
Motor Oil Range Organics (MRO)	190	48	48		mg/Kg	1	9/6/2017 8:40:56 AM	33675
Surr: DNOP	109	0	70-130		%Rec	1	9/6/2017 8:40:56 AM	33675
EPA METHOD 7471: MERCURY							Analyst: ELS	
Mercury	0.013	0.0064	0.032	J	mg/Kg	1	9/7/2017 9:44:14 AM	33741
EPA METHOD 6010B: SOIL METALS							Analyst: MED	
Arsenic	ND	4.3	12		mg/Kg	5	9/7/2017 8:59:53 AM	33667
Barium	450	0.35	0.49		mg/Kg	5	9/6/2017 2:12:07 PM	33667
Cadmium	ND	0.062	0.097		mg/Kg	1	9/5/2017 1:11:30 PM	33667
Chromium	7.1	0.092	0.29		mg/Kg	1	9/5/2017 1:11:30 PM	33667
Lead	3.5	0.17	0.24		mg/Kg	1	9/5/2017 1:11:30 PM	33667
Selenium	ND	1.8	2.4		mg/Kg	1	9/5/2017 1:11:30 PM	33667
Silver	ND	0.061	0.24		mg/Kg	1	9/5/2017 1:11:30 PM	33667
EPA METHOD 8270C: SEMIVOLATILES							Analyst: DAM	
Acenaphthene	ND	1.6	2.0	D	mg/Kg	1	9/7/2017 12:05:22 PM	33676
Acenaphthylene	ND	1.8	2.0	D	mg/Kg	1	9/7/2017 12:05:22 PM	33676
Aniline	ND	1.1	2.0	D	mg/Kg	1	9/7/2017 12:05:22 PM	33676
Anthracene	ND	1.8	2.0	D	mg/Kg	1	9/7/2017 12:05:22 PM	33676
Azobenzene	ND	1.8	2.0	D	mg/Kg	1	9/7/2017 12:05:22 PM	33676
Benz(a)anthracene	ND	1.7	2.0	D	mg/Kg	1	9/7/2017 12:05:22 PM	33676
Benzo(a)pyrene	ND	1.5	2.0	D	mg/Kg	1	9/7/2017 12:05:22 PM	33676
Benzo(b)fluoranthene	ND	1.8	2.0	D	mg/Kg	1	9/7/2017 12:05:22 PM	33676
Benzo(g,h,i)perylene	ND	1.6	2.0	D	mg/Kg	1	9/7/2017 12:05:22 PM	33676
Benzo(k)fluoranthene	ND	1.5	2.0	D	mg/Kg	1	9/7/2017 12:05:22 PM	33676
Benzoic acid	ND	1.5	4.9	D	mg/Kg	1	9/7/2017 12:05:22 PM	33676
Benzyl alcohol	ND	1.6	2.0	D	mg/Kg	1	9/7/2017 12:05:22 PM	33676
Bis(2-chloroethoxy)methane	ND	1.8	2.0	D	mg/Kg	1	9/7/2017 12:05:22 PM	33676
Bis(2-chloroethyl)ether	ND	1.2	2.0	D	mg/Kg	1	9/7/2017 12:05:22 PM	33676
Bis(2-chloroisopropyl)ether	ND	1.9	2.0	D	mg/Kg	1	9/7/2017 12:05:22 PM	33676
Bis(2-ethylhexyl)phthalate	ND	1.9	4.9	D	mg/Kg	1	9/7/2017 12:05:22 PM	33676
4-Bromophenyl phenyl ether	ND	1.6	2.0	D	mg/Kg	1	9/7/2017 12:05:22 PM	33676
Butyl benzyl phthalate	ND	1.6	2.0	D	mg/Kg	1	9/7/2017 12:05:22 PM	33676
Carbazole	ND	1.5	2.0	D	mg/Kg	1	9/7/2017 12:05:22 PM	33676
4-Chloro-3-methylphenol	ND	1.8	4.9	D	mg/Kg	1	9/7/2017 12:05:22 PM	33676
4-Chloroaniline	ND	1.5	4.9	D	mg/Kg	1	9/7/2017 12:05:22 PM	33676
2-Chloronaphthalene	ND	1.7	2.4	D	mg/Kg	1	9/7/2017 12:05:22 PM	33676
2-Chlorophenol	ND	1.4	2.0	D	mg/Kg	1	9/7/2017 12:05:22 PM	33676
4-Chlorophenyl phenyl ether	ND	1.5	2.0	D	mg/Kg	1	9/7/2017 12:05:22 PM	33676

Refer to the QC Summary report and sample login checklist for flagged QC data and preservation information.

Qualifiers: * Value exceeds Maximum Contaminant Level.

D Sample Diluted Due to Matrix

H Holding times for preparation or analysis exceeded

ND Not Detected at the Reporting Limit

PQL Practical Quanitative Limit

S % Recovery outside of range due to dilution or matrix

B Analyte detected in the associated Method Blank

E Value above quantitation range

J Analyte detected below quantitation limits

P Sample pH Not In Range

RL Reporting Detection Limit

W Sample container temperature is out of limit as specified

Page 1 of 40

Date Reported: 9/11/2017

Hall Environmental Analysis Laboratory, Inc.

CLIENT: Western Refining Southwest, Gallup

Client Sample ID: T-35-1

 Project:
 T-35 Soil Clean Up Confirmation
 Collection Date: 8/30/2017 1:05:00 PM

 Lab ID:
 1708H80-001
 Matrix: MEOH (SOIL)
 Received Date: 8/31/2017 2:15:00 PM

Analyses	Result	MDL	PQL	Qual	Units	DF	Date Analyzed	Batch ID
EPA METHOD 8270C: SEMIVOLATILES							Analyst: DAM	
Chrysene	ND	1.5	2.0	D	mg/Kg	1	9/7/2017 12:05:22 PM	33676
Di-n-butyl phthalate	ND	1.1	3.9	D	mg/Kg	1	9/7/2017 12:05:22 PM	33676
Di-n-octyl phthalate	ND	1.5	3.9	D	mg/Kg	1	9/7/2017 12:05:22 PM	33676
Dibenz(a,h)anthracene	ND	1.6	2.0	D	mg/Kg	1	9/7/2017 12:05:22 PM	33676
Dibenzofuran	ND	1.7	2.0	D	mg/Kg	1	9/7/2017 12:05:22 PM	33676
1,2-Dichlorobenzene	ND	1.5	2.0	D	mg/Kg	1	9/7/2017 12:05:22 PM	33676
1,3-Dichlorobenzene	ND	1.3	2.0	D	mg/Kg	1	9/7/2017 12:05:22 PM	33676
1,4-Dichlorobenzene	ND	1.6	2.0	D	mg/Kg	1	9/7/2017 12:05:22 PM	33676
3,3´-Dichlorobenzidine	ND	1.4	2.4	D	mg/Kg	1	9/7/2017 12:05:22 PM	33676
Diethyl phthalate	ND	1.6	2.0	D	mg/Kg	1	9/7/2017 12:05:22 PM	33676
Dimethyl phthalate	ND	1.8	2.0	D	mg/Kg	1	9/7/2017 12:05:22 PM	33676
2,4-Dichlorophenol	ND	1.5	3.9	D	mg/Kg	1	9/7/2017 12:05:22 PM	33676
2,4-Dimethylphenol	ND	0.86	2.9	D	mg/Kg	1	9/7/2017 12:05:22 PM	33676
4,6-Dinitro-2-methylphenol	ND	1.5	3.9	D	mg/Kg	1	9/7/2017 12:05:22 PM	33676
2,4-Dinitrophenol	ND	1.2	4.9	D	mg/Kg	1	9/7/2017 12:05:22 PM	33676
2,4-Dinitrotoluene	ND	1.8	4.9	D	mg/Kg	1	9/7/2017 12:05:22 PM	33676
2,6-Dinitrotoluene	ND	1.7	4.9	D	mg/Kg	1	9/7/2017 12:05:22 PM	33676
Fluoranthene	ND	1.6	2.0	D	mg/Kg	1	9/7/2017 12:05:22 PM	33676
Fluorene	ND	1.5	2.0	D	mg/Kg	1	9/7/2017 12:05:22 PM	33676
Hexachlorobenzene	ND	1.8	2.0	D	mg/Kg	1	9/7/2017 12:05:22 PM	33676
Hexachlorobutadiene	ND	1.7	2.0	D	mg/Kg	1	9/7/2017 12:05:22 PM	33676
Hexachlorocyclopentadiene	ND	1.5	2.0	D	mg/Kg	1	9/7/2017 12:05:22 PM	33676
Hexachloroethane	ND	1.4	2.0	D	mg/Kg	1	9/7/2017 12:05:22 PM	33676
Indeno(1,2,3-cd)pyrene	ND	1.6	2.0	D	mg/Kg	1	9/7/2017 12:05:22 PM	33676
Isophorone	ND	1.9	3.9	D	mg/Kg	1	9/7/2017 12:05:22 PM	33676
1-Methylnaphthalene	ND	1.9	2.0	D	mg/Kg	1	9/7/2017 12:05:22 PM	33676
2-Methylnaphthalene	ND	1.6	2.0	D	mg/Kg	1	9/7/2017 12:05:22 PM	33676
2-Methylphenol	ND	1.4	3.9	D	mg/Kg	1	9/7/2017 12:05:22 PM	33676
3+4-Methylphenol	ND	1.3	2.0	D	mg/Kg	1	9/7/2017 12:05:22 PM	33676
N-Nitrosodi-n-propylamine	ND	1.7	2.0	D	mg/Kg	1	9/7/2017 12:05:22 PM	33676
N-Nitrosodiphenylamine	ND	1.9	2.0	D	mg/Kg	1	9/7/2017 12:05:22 PM	33676
Naphthalene	ND	1.8	2.0	D	mg/Kg	1	9/7/2017 12:05:22 PM	33676
2-Nitroaniline	ND	1.8	2.0	D	mg/Kg	1	9/7/2017 12:05:22 PM	33676
3-Nitroaniline	ND	1.7	2.0	D	mg/Kg	1	9/7/2017 12:05:22 PM	33676
4-Nitroaniline	ND	1.6	3.9	D	mg/Kg	1	9/7/2017 12:05:22 PM	33676
Nitrobenzene	ND	1.6	3.9	D	mg/Kg	1	9/7/2017 12:05:22 PM	33676
2-Nitrophenol	ND	1.8	2.0	D	mg/Kg	1	9/7/2017 12:05:22 PM	33676
4-Nitrophenol	ND	1.5	2.4	D	mg/Kg	1	9/7/2017 12:05:22 PM	33676
Pentachlorophenol	ND	1.7	3.9	D	mg/Kg	1	9/7/2017 12:05:22 PM	33676

Refer to the QC Summary report and sample login checklist for flagged QC data and preservation information.

Qualifiers: * Value exceeds Maximum Contaminant Level.

D Sample Diluted Due to Matrix

H Holding times for preparation or analysis exceeded

ND Not Detected at the Reporting Limit

PQL Practical Quanitative Limit

S % Recovery outside of range due to dilution or matrix

B Analyte detected in the associated Method Blank

E Value above quantitation range

J Analyte detected below quantitation limits

P Sample pH Not In Range

RL Reporting Detection Limit

W Sample container temperature is out of limit as specified

Page 2 of 40

Date Reported: 9/11/2017

Hall Environmental Analysis Laboratory, Inc.

CLIENT: Western Refining Southwest, Gallup

Client Sample ID: T-35-1

Project: T-35 Soil Clean Up Confirmation
 Collection Date: 8/30/2017 1:05:00 PM

 Lab ID: 1708H80-001
 Matrix: MEOH (SOIL)
 Received Date: 8/31/2017 2:15:00 PM

Analyses	Result	MDL	PQL	Qual	Units	DF	Date Analyzed	Batch ID
EPA METHOD 8270C: SEMIVOLATILES							Analyst: DAM	
Phenanthrene	ND	1.7	2.0	D	mg/Kg	1	9/7/2017 12:05:22 PM	33676
Phenol	ND	1.3	2.0	D	mg/Kg	1	9/7/2017 12:05:22 PM	33676
Pyrene	ND	1.5	2.0	D	mg/Kg	1	9/7/2017 12:05:22 PM	33676
Pyridine	ND	1.3	3.9	D	mg/Kg	1	9/7/2017 12:05:22 PM	33676
1,2,4-Trichlorobenzene	ND	1.8	2.0	D	mg/Kg	1	9/7/2017 12:05:22 PM	33676
2,4,5-Trichlorophenol	ND	1.4	2.0	D	mg/Kg	1	9/7/2017 12:05:22 PM	33676
2,4,6-Trichlorophenol	ND	1.5	2.0	D	mg/Kg	1	9/7/2017 12:05:22 PM	33676
Surr: 2-Fluorophenol	0	0	23.3-81	SD	%Rec	1	9/7/2017 12:05:22 PM	33676
Surr: Phenol-d5	0	0	19.4-93.6	SD	%Rec	1	9/7/2017 12:05:22 PM	33676
Surr: 2,4,6-Tribromophenol	0	0	31.1-88.7	SD	%Rec	1	9/7/2017 12:05:22 PM	33676
Surr: Nitrobenzene-d5	0		23.7-106	SD	%Rec	1	9/7/2017 12:05:22 PM	33676
Surr: 2-Fluorobiphenyl	0		26.3-107	SD	%Rec	1	9/7/2017 12:05:22 PM	33676
Surr: 4-Terphenyl-d14	0		32.5-80.1	SD	%Rec	1	9/7/2017 12:05:22 PM	33676
EPA METHOD 8260B: VOLATILES							Analyst: DJF	
Benzene	ND	0.0038	0.020		mg/Kg	1	9/1/2017 11:05:03 AM	B45397
Toluene	0.0092	0.0032	0.039	J	mg/Kg	1	9/1/2017 11:05:03 AM	B45397
Ethylbenzene	ND	0.0027	0.039		mg/Kg	1	9/1/2017 11:05:03 AM	B45397
Methyl tert-butyl ether (MTBE)	ND	0.0060	0.039		mg/Kg	1	9/1/2017 11:05:03 AM	B45397
1,2,4-Trimethylbenzene	0.86	0.0034	0.039		mg/Kg	1	9/1/2017 11:05:03 AM	B45397
1,3,5-Trimethylbenzene	0.60	0.0025	0.039		mg/Kg	1	9/1/2017 11:05:03 AM	B45397
1,2-Dichloroethane (EDC)	ND	0.0041	0.039		mg/Kg	1	9/1/2017 11:05:03 AM	B45397
1,2-Dibromoethane (EDB)	ND	0.0050	0.039		mg/Kg	1	9/1/2017 11:05:03 AM	B45397
Naphthalene	ND	0.0040	0.078		mg/Kg	1	9/1/2017 11:05:03 AM	B45397
1-Methylnaphthalene	ND	0.0028	0.16		mg/Kg	1	9/1/2017 11:05:03 AM	B45397
2-Methylnaphthalene	ND	0.0032	0.16		mg/Kg	1	9/1/2017 11:05:03 AM	B45397
Acetone	ND	0.043	0.59		mg/Kg	1	9/1/2017 11:05:03 AM	B45397
Bromobenzene	ND	0.0029	0.039		mg/Kg	1	9/1/2017 11:05:03 AM	B45397
Bromodichloromethane	ND	0.0051	0.039		mg/Kg	1	9/1/2017 11:05:03 AM	B45397
Bromoform	ND	0.0096	0.039		mg/Kg	1	9/1/2017 11:05:03 AM	B45397
Bromomethane	0.025	0.0068	0.12	J	mg/Kg	1	9/1/2017 11:05:03 AM	B45397
2-Butanone	ND	0.023	0.39		mg/Kg	1	9/1/2017 11:05:03 AM	B45397
Carbon disulfide	ND	0.0047	0.39		mg/Kg	1	9/1/2017 11:05:03 AM	B45397
Carbon tetrachloride	ND	0.0039	0.039		mg/Kg	1	9/1/2017 11:05:03 AM	B45397
Chlorobenzene	ND	0.0023	0.039		mg/Kg	1	9/1/2017 11:05:03 AM	B45397
Chloroethane	ND	0.013	0.078		mg/Kg	1	9/1/2017 11:05:03 AM	B45397
Chloroform	ND	0.0024	0.039		mg/Kg	1	9/1/2017 11:05:03 AM	B45397
Chloromethane	ND	0.0082	0.12		mg/Kg	1	9/1/2017 11:05:03 AM	B45397
2-Chlorotoluene	ND	0.0030	0.039		mg/Kg	1	9/1/2017 11:05:03 AM	B45397
4-Chlorotoluene	ND	0.0035	0.039		mg/Kg	1	9/1/2017 11:05:03 AM	B45397

Refer to the QC Summary report and sample login checklist for flagged QC data and preservation information.

Qualifiers: * Value exceeds Maximum Contaminant Level.

D Sample Diluted Due to Matrix

H Holding times for preparation or analysis exceeded

ND Not Detected at the Reporting Limit

PQL Practical Quanitative Limit

S % Recovery outside of range due to dilution or matrix

B Analyte detected in the associated Method Blank

E Value above quantitation range

J Analyte detected below quantitation limits

P Sample pH Not In Range

RL Reporting Detection Limit

W Sample container temperature is out of limit as specified

Page 3 of 40

Date Reported: 9/11/2017

Hall Environmental Analysis Laboratory, Inc.

CLIENT: Western Refining Southwest, Gallup Client Sample ID: T-35-1

Project: T-35 Soil Clean Up Confirmation
 Collection Date: 8/30/2017 1:05:00 PM

 Lab ID: 1708H80-001
 Matrix: MEOH (SOIL)
 Received Date: 8/31/2017 2:15:00 PM

Analyses	Result	MDL	PQL	Qual	Units	DF	Date Analyzed	Batch ID
EPA METHOD 8260B: VOLATILES							Analyst: DJF	
cis-1,2-DCE	ND	0.0050	0.039		mg/Kg	1	9/1/2017 11:05:03 AM	B45397
cis-1,3-Dichloropropene	ND	0.0030	0.039		mg/Kg	1	9/1/2017 11:05:03 AM	B45397
1,2-Dibromo-3-chloropropane	ND	0.0054	0.078		mg/Kg	1	9/1/2017 11:05:03 AM	B45397
Dibromochloromethane	ND	0.0033	0.039		mg/Kg	1	9/1/2017 11:05:03 AM	B45397
Dibromomethane	ND	0.0019	0.039		mg/Kg	1	9/1/2017 11:05:03 AM	B45397
1,2-Dichlorobenzene	ND	0.0020	0.039		mg/Kg	1	9/1/2017 11:05:03 AM	B45397
1,3-Dichlorobenzene	ND	0.0034	0.039		mg/Kg	1	9/1/2017 11:05:03 AM	B45397
1,4-Dichlorobenzene	ND	0.0044	0.039		mg/Kg	1	9/1/2017 11:05:03 AM	B45397
Dichlorodifluoromethane	ND	0.016	0.039		mg/Kg	1	9/1/2017 11:05:03 AM	B45397
1,1-Dichloroethane	ND	0.016	0.039		mg/Kg	1	9/1/2017 11:05:03 AM	B45397
1,1-Dichloroethene	ND	0.016	0.039		mg/Kg	1	9/1/2017 11:05:03 AM	B45397
1,2-Dichloropropane	ND	0.0024	0.039		mg/Kg	1	9/1/2017 11:05:03 AM	B45397
1,3-Dichloropropane	ND	0.0097	0.039		mg/Kg	1	9/1/2017 11:05:03 AM	B45397
2,2-Dichloropropane	ND	0.0044	0.078		mg/Kg	1	9/1/2017 11:05:03 AM	B45397
1,1-Dichloropropene	ND	0.0044	0.078		mg/Kg	1	9/1/2017 11:05:03 AM	B45397
Hexachlorobutadiene	ND	0.0097	0.078		mg/Kg	1	9/1/2017 11:05:03 AM	B45397
2-Hexanone	ND	0.0076	0.39		mg/Kg	1	9/1/2017 11:05:03 AM	B45397
Isopropylbenzene	ND	0.0026	0.039		mg/Kg	1	9/1/2017 11:05:03 AM	B45397
4-Isopropyltoluene	0.056	0.0030	0.039		mg/Kg	1	9/1/2017 11:05:03 AM	B45397
4-Methyl-2-pentanone	ND	0.0084	0.39		mg/Kg	1	9/1/2017 11:05:03 AM	B45397
Methylene chloride	ND	0.016	0.12		mg/Kg	1	9/1/2017 11:05:03 AM	B45397
n-Butylbenzene	ND	0.0035	0.12		mg/Kg	1	9/1/2017 11:05:03 AM	B45397
n-Propylbenzene	ND	0.0024	0.039		mg/Kg	1	9/1/2017 11:05:03 AM	B45397
sec-Butylbenzene	0.016	0.0040	0.039	J	mg/Kg	1	9/1/2017 11:05:03 AM	B45397
Styrene	ND	0.0068	0.039		mg/Kg	1	9/1/2017 11:05:03 AM	B45397
tert-Butylbenzene	ND	0.0032	0.039		mg/Kg	1	9/1/2017 11:05:03 AM	B45397
1,1,1,2-Tetrachloroethane	ND	0.0044	0.039		mg/Kg	1	9/1/2017 11:05:03 AM	B45397
1,1,2,2-Tetrachloroethane	ND	0.011	0.039		mg/Kg	1	9/1/2017 11:05:03 AM	B45397
Tetrachloroethene (PCE)	ND	0.0031	0.039		mg/Kg	1	9/1/2017 11:05:03 AM	B45397
trans-1,2-DCE	ND	0.016	0.039		mg/Kg	1	9/1/2017 11:05:03 AM	B45397
trans-1,3-Dichloropropene	ND	0.0047	0.039		mg/Kg	1	9/1/2017 11:05:03 AM	B45397
1,2,3-Trichlorobenzene	ND	0.0036	0.078		mg/Kg	1	9/1/2017 11:05:03 AM	B45397
1,2,4-Trichlorobenzene	ND	0.0040	0.039		mg/Kg	1	9/1/2017 11:05:03 AM	B45397
1,1,1-Trichloroethane	ND	0.0051	0.039		mg/Kg	1	9/1/2017 11:05:03 AM	B45397
1,1,2-Trichloroethane	ND	0.0042	0.039		mg/Kg	1	9/1/2017 11:05:03 AM	B45397
Trichloroethene (TCE)	ND	0.0047	0.039		mg/Kg	1	9/1/2017 11:05:03 AM	B45397
Trichlorofluoromethane	ND	0.0059	0.039		mg/Kg	1	9/1/2017 11:05:03 AM	B45397
1,2,3-Trichloropropane	ND	0.020	0.078		mg/Kg	1	9/1/2017 11:05:03 AM	B45397
Vinyl chloride	ND	0.0033	0.039		mg/Kg	1	9/1/2017 11:05:03 AM	B45397

Refer to the QC Summary report and sample login checklist for flagged QC data and preservation information.

Qualifiers: * Value exceeds Maximum Contaminant Level.

D Sample Diluted Due to Matrix

H Holding times for preparation or analysis exceeded

ND Not Detected at the Reporting Limit

PQL Practical Quanitative Limit

S % Recovery outside of range due to dilution or matrix

B Analyte detected in the associated Method Blank

E Value above quantitation range

J Analyte detected below quantitation limits

P Sample pH Not In Range

RL Reporting Detection Limit

W Sample container temperature is out of limit as specified

Page 4 of 40

Date Reported: 9/11/2017

Hall Environmental Analysis Laboratory, Inc.

CLIENT: Western Refining Southwest, Gallup

Client Sample ID: T-35-1

Project: T-35 Soil Clean Up Confirmation
 Collection Date: 8/30/2017 1:05:00 PM

 Lab ID: 1708H80-001
 Matrix: MEOH (SOIL)
 Received Date: 8/31/2017 2:15:00 PM

Analyses	Result	MDL	PQL	Qual	Units	DF	Date Analyzed	Batch ID
EPA METHOD 8260B: VOLATILES							Analyst: DJF	
Xylenes, Total	4.8	0.012	0.078		mg/Kg	1	9/1/2017 11:05:03 AM	B45397
Surr: Dibromofluoromethane	97.0		70-130		%Rec	1	9/1/2017 11:05:03 AM	B45397
Surr: 1,2-Dichloroethane-d4	99.6		70-130		%Rec	1	9/1/2017 11:05:03 AM	B45397
Surr: Toluene-d8	98.1		70-130		%Rec	1	9/1/2017 11:05:03 AM	B45397
Surr: 4-Bromofluorobenzene	101		70-130		%Rec	1	9/1/2017 11:05:03 AM	B45397
EPA METHOD 8015D MOD: GASOLIN	IE RANGE						Analyst: DJF	
Gasoline Range Organics (GRO)	110	0.74	3.9		mg/Kg	1	9/1/2017 11:05:03 AM	C45397
Surr: BFB	100	0	70-130		%Rec	1	9/1/2017 11:05:03 AM	C45397

Refer to the QC Summary report and sample login checklist for flagged QC data and preservation information.

Qualifiers: Value exceeds Maximum Contaminant Level. В Analyte detected in the associated Method Blank D Sample Diluted Due to Matrix Ε Value above quantitation range Η Holding times for preparation or analysis exceeded J Analyte detected below quantitation limits Page 5 of 40 ND Not Detected at the Reporting Limit P Sample pH Not In Range RLPQL Practical Quanitative Limit Reporting Detection Limit % Recovery outside of range due to dilution or matrix Sample container temperature is out of limit as specified

Hall Environmental Analysis Laboratory, Inc.

Date Reported: 9/11/2017

CLIENT: Western Refining Southwest, Gallup Client Sample ID: T-35-2

Project: T-35 Soil Clean Up Confirmation
 Collection Date: 8/30/2017 1:10:00 PM

 Lab ID: 1708H80-002
 Matrix: MEOH (SOIL)
 Received Date: 8/31/2017 2:15:00 PM

Analyses	Result	MDL	PQL	Qual	Units	DF	Date Analyzed	Batch ID
EPA METHOD 8015M/D: DIESEL RANG	E ORGANICS	1					Analyst: TOM	
Diesel Range Organics (DRO)	53	1.6	9.8		mg/Kg	1	9/6/2017 9:05:27 AM	33675
Motor Oil Range Organics (MRO)	69	49	49		mg/Kg	1	9/6/2017 9:05:27 AM	33675
Surr: DNOP	108	0	70-130		%Rec	1	9/6/2017 9:05:27 AM	33675
EPA METHOD 7471: MERCURY							Analyst: ELS	
Mercury	0.0073	0.0064	0.032	J	mg/Kg	1	9/7/2017 9:45:57 AM	33741
EPA METHOD 6010B: SOIL METALS							Analyst: MED	
Arsenic	ND	2.5	2.5		mg/Kg	1	9/6/2017 10:48:44 AM	33667
Barium	500	0.35	0.50		mg/Kg	5	9/6/2017 2:13:23 PM	33667
Cadmium	ND	0.063	0.10		mg/Kg	1	9/5/2017 1:13:14 PM	33667
Chromium	4.5	0.094	0.30		mg/Kg	1	9/5/2017 1:13:14 PM	33667
Lead	1.7	0.17	0.25		mg/Kg	1	9/5/2017 1:13:14 PM	33667
Selenium	ND	1.8	2.5		mg/Kg	1	9/5/2017 1:13:14 PM	33667
Silver	ND	0.062	0.25		mg/Kg	1	9/5/2017 1:13:14 PM	33667
EPA METHOD 8270C: SEMIVOLATILES	;						Analyst: DAM	
Acenaphthene	ND	1.6	1.9	D	mg/Kg	1	9/7/2017 12:33:20 PM	33676
Acenaphthylene	ND	1.8	1.9	D	mg/Kg	1	9/7/2017 12:33:20 PM	33676
Aniline	ND	1.1	1.9	D	mg/Kg	1	9/7/2017 12:33:20 PM	33676
Anthracene	ND	1.8	1.9	D	mg/Kg	1	9/7/2017 12:33:20 PM	33676
Azobenzene	ND	1.8	1.9	D	mg/Kg	1	9/7/2017 12:33:20 PM	33676
Benz(a)anthracene	ND	1.7	1.9	D	mg/Kg	1	9/7/2017 12:33:20 PM	33676
Benzo(a)pyrene	ND	1.5	1.9	D	mg/Kg	1	9/7/2017 12:33:20 PM	33676
Benzo(b)fluoranthene	ND	1.8	1.9	D	mg/Kg	1	9/7/2017 12:33:20 PM	33676
Benzo(g,h,i)perylene	ND	1.6	1.9	D	mg/Kg	1	9/7/2017 12:33:20 PM	33676
Benzo(k)fluoranthene	ND	1.4	1.9	D	mg/Kg	1	9/7/2017 12:33:20 PM	33676
Benzoic acid	ND	1.5	4.8	D	mg/Kg	1	9/7/2017 12:33:20 PM	33676
Benzyl alcohol	ND	1.6	1.9	D	mg/Kg	1	9/7/2017 12:33:20 PM	33676
Bis(2-chloroethoxy)methane	ND	1.7	1.9	D	mg/Kg	1	9/7/2017 12:33:20 PM	33676
Bis(2-chloroethyl)ether	ND	1.2	1.9	D	mg/Kg	1	9/7/2017 12:33:20 PM	33676
Bis(2-chloroisopropyl)ether	ND	1.9	1.9	D	mg/Kg	1	9/7/2017 12:33:20 PM	33676
Bis(2-ethylhexyl)phthalate	ND	1.9	4.8	D	mg/Kg	1	9/7/2017 12:33:20 PM	33676
4-Bromophenyl phenyl ether	ND	1.6	1.9	D	mg/Kg	1	9/7/2017 12:33:20 PM	33676
Butyl benzyl phthalate	ND	1.6	1.9	D	mg/Kg	1	9/7/2017 12:33:20 PM	33676
Carbazole	ND	1.5	1.9	D	mg/Kg	1	9/7/2017 12:33:20 PM	33676
4-Chloro-3-methylphenol	ND	1.7	4.8	D	mg/Kg	1	9/7/2017 12:33:20 PM	33676
4-Chloroaniline	ND	1.5	4.8	D	mg/Kg	1	9/7/2017 12:33:20 PM	33676
2-Chloronaphthalene	ND	1.7	2.4	D	mg/Kg	1	9/7/2017 12:33:20 PM	33676
2-Chlorophenol	ND	1.4	1.9	D	mg/Kg	1	9/7/2017 12:33:20 PM	33676
4-Chlorophenyl phenyl ether	ND	1.5	1.9	D	mg/Kg	1	9/7/2017 12:33:20 PM	33676

Refer to the QC Summary report and sample login checklist for flagged QC data and preservation information.

Qualifiers: * Value exceeds Maximum Contaminant Level.

D Sample Diluted Due to Matrix

H Holding times for preparation or analysis exceeded

ND Not Detected at the Reporting Limit

PQL Practical Quanitative Limit

S % Recovery outside of range due to dilution or matrix

- B Analyte detected in the associated Method Blank
- E Value above quantitation range
- J Analyte detected below quantitation limits

P Sample pH Not In Range

RL Reporting Detection Limit

W Sample container temperature is out of limit as specified

Page 6 of 40

Date Reported: 9/11/2017

Hall Environmental Analysis Laboratory, Inc.

CLIENT: Western Refining Southwest, Gallup

Client Sample ID: T-35-2

Project: T-35 Soil Clean Up Confirmation
 Collection Date: 8/30/2017 1:10:00 PM

 Lab ID: 1708H80-002
 Matrix: MEOH (SOIL)
 Received Date: 8/31/2017 2:15:00 PM

Analyses	Result	MDL	PQL	Qual	Units	DF	Date Analyzed	Batch ID
EPA METHOD 8270C: SEMIVOLATILES							Analyst: DAM	
Chrysene	ND	1.5	1.9	D	mg/Kg	1	9/7/2017 12:33:20 PM	33676
Di-n-butyl phthalate	ND	1.1	3.9	D	mg/Kg	1	9/7/2017 12:33:20 PM	33676
Di-n-octyl phthalate	ND	1.4	3.9	D	mg/Kg	1	9/7/2017 12:33:20 PM	33676
Dibenz(a,h)anthracene	ND	1.5	1.9	D	mg/Kg	1	9/7/2017 12:33:20 PM	33676
Dibenzofuran	ND	1.7	1.9	D	mg/Kg	1	9/7/2017 12:33:20 PM	33676
1,2-Dichlorobenzene	ND	1.4	1.9	D	mg/Kg	1	9/7/2017 12:33:20 PM	33676
1,3-Dichlorobenzene	ND	1.3	1.9	D	mg/Kg	1	9/7/2017 12:33:20 PM	33676
1,4-Dichlorobenzene	ND	1.6	1.9	D	mg/Kg	1	9/7/2017 12:33:20 PM	33676
3,3´-Dichlorobenzidine	ND	1.4	2.4	D	mg/Kg	1	9/7/2017 12:33:20 PM	33676
Diethyl phthalate	ND	1.6	1.9	D	mg/Kg	1	9/7/2017 12:33:20 PM	33676
Dimethyl phthalate	ND	1.8	1.9	D	mg/Kg	1	9/7/2017 12:33:20 PM	33676
2,4-Dichlorophenol	ND	1.5	3.9	D	mg/Kg	1	9/7/2017 12:33:20 PM	33676
2,4-Dimethylphenol	ND	0.86	2.9	D	mg/Kg	1	9/7/2017 12:33:20 PM	33676
4,6-Dinitro-2-methylphenol	ND	1.5	3.9	D	mg/Kg	1	9/7/2017 12:33:20 PM	33676
2,4-Dinitrophenol	ND	1.1	4.8	D	mg/Kg	1	9/7/2017 12:33:20 PM	33676
2,4-Dinitrotoluene	ND	1.8	4.8	D	mg/Kg	1	9/7/2017 12:33:20 PM	33676
2,6-Dinitrotoluene	ND	1.7	4.8	D	mg/Kg	1	9/7/2017 12:33:20 PM	33676
Fluoranthene	ND	1.6	1.9	D	mg/Kg	1	9/7/2017 12:33:20 PM	33676
Fluorene	ND	1.5	1.9	D	mg/Kg	1	9/7/2017 12:33:20 PM	33676
Hexachlorobenzene	ND	1.8	1.9	D	mg/Kg	1	9/7/2017 12:33:20 PM	33676
Hexachlorobutadiene	ND	1.6	1.9	D	mg/Kg	1	9/7/2017 12:33:20 PM	33676
Hexachlorocyclopentadiene	ND	1.5	1.9	D	mg/Kg	1	9/7/2017 12:33:20 PM	33676
Hexachloroethane	ND	1.4	1.9	D	mg/Kg	1	9/7/2017 12:33:20 PM	33676
Indeno(1,2,3-cd)pyrene	ND	1.6	1.9	D	mg/Kg	1	9/7/2017 12:33:20 PM	33676
Isophorone	ND	1.8	3.9	D	mg/Kg	1	9/7/2017 12:33:20 PM	33676
1-Methylnaphthalene	ND	1.9	1.9	D	mg/Kg	1	9/7/2017 12:33:20 PM	33676
2-Methylnaphthalene	ND	1.6	1.9	D	mg/Kg	1	9/7/2017 12:33:20 PM	33676
2-Methylphenol	ND	1.4	3.9	D	mg/Kg	1	9/7/2017 12:33:20 PM	33676
3+4-Methylphenol	ND	1.3	1.9	D	mg/Kg	1	9/7/2017 12:33:20 PM	33676
N-Nitrosodi-n-propylamine	ND	1.7	1.9	D	mg/Kg	1	9/7/2017 12:33:20 PM	33676
N-Nitrosodiphenylamine	ND	1.9	1.9	D	mg/Kg	1	9/7/2017 12:33:20 PM	33676
Naphthalene	ND	1.8	1.9	D	mg/Kg	1	9/7/2017 12:33:20 PM	33676
2-Nitroaniline	ND	1.8	1.9	D	mg/Kg	1	9/7/2017 12:33:20 PM	33676
3-Nitroaniline	ND	1.7	1.9	D	mg/Kg	1	9/7/2017 12:33:20 PM	33676
4-Nitroaniline	ND	1.6	3.9	D	mg/Kg	1	9/7/2017 12:33:20 PM	33676
Nitrobenzene	ND	1.6	3.9	D	mg/Kg	1	9/7/2017 12:33:20 PM	33676
2-Nitrophenol	ND	1.8	1.9	D	mg/Kg	1	9/7/2017 12:33:20 PM	33676
4-Nitrophenol	ND	1.5	2.4	D	mg/Kg	1	9/7/2017 12:33:20 PM	33676
Pentachlorophenol	ND	1.7	3.9	D	mg/Kg	1	9/7/2017 12:33:20 PM	33676

Refer to the QC Summary report and sample login checklist for flagged QC data and preservation information.

Qualifiers: * Value exceeds Maximum Contaminant Level.

D Sample Diluted Due to Matrix

H Holding times for preparation or analysis exceeded

ND Not Detected at the Reporting Limit

PQL Practical Quanitative Limit

S % Recovery outside of range due to dilution or matrix

B Analyte detected in the associated Method Blank

E Value above quantitation range

J Analyte detected below quantitation limits

P Sample pH Not In Range

RL Reporting Detection Limit

W Sample container temperature is out of limit as specified

Page 7 of 40

Date Reported: 9/11/2017

Hall Environmental Analysis Laboratory, Inc.

CLIENT: Western Refining Southwest, Gallup Client Sample ID: T-35-2

Project: T-35 Soil Clean Up Confirmation
 Collection Date: 8/30/2017 1:10:00 PM

 Lab ID: 1708H80-002
 Matrix: MEOH (SOIL)
 Received Date: 8/31/2017 2:15:00 PM

Analyses	Result	MDL	PQL	Qual	Units	DF	Date Analyzed	Batch ID
EPA METHOD 8270C: SEMIVOLATILES							Analyst: DAM	
Phenanthrene	ND	1.7	1.9	D	mg/Kg	1	9/7/2017 12:33:20 PM	33676
Phenol	ND	1.3	1.9	D	mg/Kg	1	9/7/2017 12:33:20 PM	33676
Pyrene	ND	1.4	1.9	D	mg/Kg	1	9/7/2017 12:33:20 PM	33676
Pyridine	ND	1.3	3.9	D	mg/Kg	1	9/7/2017 12:33:20 PM	33676
1,2,4-Trichlorobenzene	ND	1.8	1.9	D	mg/Kg	1	9/7/2017 12:33:20 PM	33676
2,4,5-Trichlorophenol	ND	1.4	1.9	D	mg/Kg	1	9/7/2017 12:33:20 PM	33676
2,4,6-Trichlorophenol	ND	1.5	1.9	D	mg/Kg	1	9/7/2017 12:33:20 PM	33676
Surr: 2-Fluorophenol	0	0	23.3-81	SD	%Rec	1	9/7/2017 12:33:20 PM	33676
Surr: Phenol-d5	0	0	19.4-93.6	SD	%Rec	1	9/7/2017 12:33:20 PM	33676
Surr: 2,4,6-Tribromophenol	0	0	31.1-88.7	SD	%Rec	1	9/7/2017 12:33:20 PM	33676
Surr: Nitrobenzene-d5	0		23.7-106	SD	%Rec	1	9/7/2017 12:33:20 PM	33676
Surr: 2-Fluorobiphenyl	0		26.3-107	SD	%Rec	1	9/7/2017 12:33:20 PM	33676
Surr: 4-Terphenyl-d14	0		32.5-80.1	SD	%Rec	1	9/7/2017 12:33:20 PM	33676
EPA METHOD 8260B: VOLATILES							Analyst: DJF	
Benzene	ND	0.0029	0.015		mg/Kg	1	9/1/2017 11:33:41 AM	B45397
Toluene	ND	0.0024	0.030		mg/Kg	1	9/1/2017 11:33:41 AM	B45397
Ethylbenzene	ND	0.0021	0.030		mg/Kg	1	9/1/2017 11:33:41 AM	B45397
Methyl tert-butyl ether (MTBE)	ND	0.0046	0.030		mg/Kg	1	9/1/2017 11:33:41 AM	B45397
1,2,4-Trimethylbenzene	ND	0.0026	0.030		mg/Kg	1	9/1/2017 11:33:41 AM	B45397
1,3,5-Trimethylbenzene	ND	0.0019	0.030		mg/Kg	1	9/1/2017 11:33:41 AM	B45397
1,2-Dichloroethane (EDC)	ND	0.0031	0.030		mg/Kg	1	9/1/2017 11:33:41 AM	B45397
1,2-Dibromoethane (EDB)	ND	0.0038	0.030		mg/Kg	1	9/1/2017 11:33:41 AM	B45397
Naphthalene	ND	0.0030	0.059		mg/Kg	1	9/1/2017 11:33:41 AM	B45397
1-Methylnaphthalene	ND	0.0021	0.12		mg/Kg	1	9/1/2017 11:33:41 AM	B45397
2-Methylnaphthalene	ND	0.0024	0.12		mg/Kg	1	9/1/2017 11:33:41 AM	B45397
Acetone	ND	0.032	0.45		mg/Kg	1	9/1/2017 11:33:41 AM	B45397
Bromobenzene	ND	0.0022	0.030		mg/Kg	1	9/1/2017 11:33:41 AM	B45397
Bromodichloromethane	ND	0.0039	0.030		mg/Kg	1	9/1/2017 11:33:41 AM	B45397
Bromoform	ND	0.0073	0.030		mg/Kg	1	9/1/2017 11:33:41 AM	B45397
Bromomethane	ND	0.0051	0.089		mg/Kg	1	9/1/2017 11:33:41 AM	B45397
2-Butanone	ND	0.018	0.30		mg/Kg	1	9/1/2017 11:33:41 AM	B45397
Carbon disulfide	ND	0.0035	0.30		mg/Kg	1	9/1/2017 11:33:41 AM	B45397
Carbon tetrachloride	ND	0.0029	0.030		mg/Kg	1	9/1/2017 11:33:41 AM	B45397
Chlorobenzene	ND	0.0018	0.030		mg/Kg	1	9/1/2017 11:33:41 AM	B45397
Chloroethane	ND	0.0098	0.059		mg/Kg	1	9/1/2017 11:33:41 AM	B45397
Chloroform	ND	0.0018	0.030		mg/Kg	1	9/1/2017 11:33:41 AM	B45397
Chloromethane	ND	0.0062	0.089		mg/Kg	1	9/1/2017 11:33:41 AM	B45397
2-Chlorotoluene	ND	0.0023	0.030		mg/Kg	1	9/1/2017 11:33:41 AM	B45397
4-Chlorotoluene	ND	0.0027	0.030		mg/Kg	1	9/1/2017 11:33:41 AM	B45397

Refer to the QC Summary report and sample login checklist for flagged QC data and preservation information.

Qualifiers: * Value exceeds Maximum Contaminant Level.

- D Sample Diluted Due to Matrix
- H Holding times for preparation or analysis exceeded
- ND Not Detected at the Reporting Limit
- PQL Practical Quanitative Limit
- S % Recovery outside of range due to dilution or matrix
- B Analyte detected in the associated Method Blank
- E Value above quantitation range
- J Analyte detected below quantitation limits
- P Sample pH Not In Range
- RL Reporting Detection Limit
- W Sample container temperature is out of limit as specified

Page 8 of 40

Date Reported: 9/11/2017

Hall Environmental Analysis Laboratory, Inc.

CLIENT: Western Refining Southwest, Gallup

Client Sample ID: T-35-2

Project: T-35 Soil Clean Up Confirmation
 Collection Date: 8/30/2017 1:10:00 PM

 Lab ID: 1708H80-002
 Matrix: MEOH (SOIL)
 Received Date: 8/31/2017 2:15:00 PM

Analyses	Result	MDL	PQL	Qual	Units	DF	Date Analyzed	Batch ID
EPA METHOD 8260B: VOLATILES							Analyst: DJF	
cis-1,2-DCE	ND	0.0038	0.030		mg/Kg	1	9/1/2017 11:33:41 AM	B45397
cis-1,3-Dichloropropene	ND	0.0023	0.030		mg/Kg	1	9/1/2017 11:33:41 AM	B45397
1,2-Dibromo-3-chloropropane	ND	0.0041	0.059		mg/Kg	1	9/1/2017 11:33:41 AM	B45397
Dibromochloromethane	ND	0.0025	0.030		mg/Kg	1	9/1/2017 11:33:41 AM	B45397
Dibromomethane	ND	0.0015	0.030		mg/Kg	1	9/1/2017 11:33:41 AM	B45397
1,2-Dichlorobenzene	ND	0.0015	0.030		mg/Kg	1	9/1/2017 11:33:41 AM	B45397
1,3-Dichlorobenzene	ND	0.0026	0.030		mg/Kg	1	9/1/2017 11:33:41 AM	B45397
1,4-Dichlorobenzene	ND	0.0033	0.030		mg/Kg	1	9/1/2017 11:33:41 AM	B45397
Dichlorodifluoromethane	ND	0.012	0.030		mg/Kg	1	9/1/2017 11:33:41 AM	B45397
1,1-Dichloroethane	ND	0.012	0.030		mg/Kg	1	9/1/2017 11:33:41 AM	B45397
1,1-Dichloroethene	ND	0.012	0.030		mg/Kg	1	9/1/2017 11:33:41 AM	B45397
1,2-Dichloropropane	ND	0.0018	0.030		mg/Kg	1	9/1/2017 11:33:41 AM	B45397
1,3-Dichloropropane	ND	0.0073	0.030		mg/Kg	1	9/1/2017 11:33:41 AM	B45397
2,2-Dichloropropane	ND	0.0034	0.059		mg/Kg	1	9/1/2017 11:33:41 AM	B45397
1,1-Dichloropropene	ND	0.0034	0.059		mg/Kg	1	9/1/2017 11:33:41 AM	B45397
Hexachlorobutadiene	ND	0.0074	0.059		mg/Kg	1	9/1/2017 11:33:41 AM	B45397
2-Hexanone	ND	0.0058	0.30		mg/Kg	1	9/1/2017 11:33:41 AM	B45397
Isopropylbenzene	ND	0.0020	0.030		mg/Kg	1	9/1/2017 11:33:41 AM	B45397
4-Isopropyltoluene	ND	0.0023	0.030		mg/Kg	1	9/1/2017 11:33:41 AM	B45397
4-Methyl-2-pentanone	ND	0.0064	0.30		mg/Kg	1	9/1/2017 11:33:41 AM	B45397
Methylene chloride	ND	0.012	0.089		mg/Kg	1	9/1/2017 11:33:41 AM	B45397
n-Butylbenzene	ND	0.0027	0.089		mg/Kg	1	9/1/2017 11:33:41 AM	B45397
n-Propylbenzene	ND	0.0018	0.030		mg/Kg	1	9/1/2017 11:33:41 AM	B45397
sec-Butylbenzene	ND	0.0031	0.030		mg/Kg	1	9/1/2017 11:33:41 AM	B45397
Styrene	ND	0.0052	0.030		mg/Kg	1	9/1/2017 11:33:41 AM	B45397
tert-Butylbenzene	ND	0.0024	0.030		mg/Kg	1	9/1/2017 11:33:41 AM	B45397
1,1,1,2-Tetrachloroethane	ND	0.0033	0.030		mg/Kg	1	9/1/2017 11:33:41 AM	B45397
1,1,2,2-Tetrachloroethane	ND	0.0085	0.030		mg/Kg	1	9/1/2017 11:33:41 AM	B45397
Tetrachloroethene (PCE)	ND	0.0024	0.030		mg/Kg	1	9/1/2017 11:33:41 AM	B45397
trans-1,2-DCE	ND	0.012	0.030		mg/Kg	1	9/1/2017 11:33:41 AM	B45397
trans-1,3-Dichloropropene	ND	0.0035	0.030		mg/Kg	1	9/1/2017 11:33:41 AM	B45397
1,2,3-Trichlorobenzene	ND	0.0027	0.059		mg/Kg	1	9/1/2017 11:33:41 AM	B45397
1,2,4-Trichlorobenzene	ND	0.0030	0.030		mg/Kg	1	9/1/2017 11:33:41 AM	B45397
1,1,1-Trichloroethane	ND	0.0039	0.030		mg/Kg	1	9/1/2017 11:33:41 AM	B45397
1,1,2-Trichloroethane	ND	0.0032	0.030		mg/Kg	1	9/1/2017 11:33:41 AM	B45397
Trichloroethene (TCE)	ND	0.0036	0.030		mg/Kg	1	9/1/2017 11:33:41 AM	B45397
Trichlorofluoromethane	ND	0.0045	0.030		mg/Kg	1	9/1/2017 11:33:41 AM	B45397
1,2,3-Trichloropropane	ND	0.015	0.059		mg/Kg	1	9/1/2017 11:33:41 AM	B45397
Vinyl chloride	ND	0.0025	0.030		mg/Kg	1	9/1/2017 11:33:41 AM	B45397

Refer to the QC Summary report and sample login checklist for flagged QC data and preservation information.

Qualifiers: * Value exceeds Maximum Contaminant Level.

- D Sample Diluted Due to Matrix
- H Holding times for preparation or analysis exceeded
- ND Not Detected at the Reporting Limit
- PQL Practical Quanitative Limit
- S % Recovery outside of range due to dilution or matrix
- B Analyte detected in the associated Method Blank
- E Value above quantitation range
- J Analyte detected below quantitation limits
- P Sample pH Not In Range
- RL Reporting Detection Limit
- W Sample container temperature is out of limit as specified

Page 9 of 40

Date Reported: 9/11/2017

Hall Environmental Analysis Laboratory, Inc.

CLIENT: Western Refining Southwest, Gallup

Client Sample ID: T-35-2

 Project:
 T-35 Soil Clean Up Confirmation
 Collection Date: 8/30/2017 1:10:00 PM

 Lab ID:
 1708H80-002
 Matrix: MEOH (SOIL)
 Received Date: 8/31/2017 2:15:00 PM

Analyses	Result	MDL	PQL	Qual	Units	DF	Date Analyzed	Batch ID
EPA METHOD 8260B: VOLATILES							Analyst: DJF	
Xylenes, Total	ND	0.0093	0.059		mg/Kg	1	9/1/2017 11:33:41 AM	B45397
Surr: Dibromofluoromethane	111		70-130		%Rec	1	9/1/2017 11:33:41 AM	B45397
Surr: 1,2-Dichloroethane-d4	113		70-130		%Rec	1	9/1/2017 11:33:41 AM	B45397
Surr: Toluene-d8	94.7		70-130		%Rec	1	9/1/2017 11:33:41 AM	B45397
Surr: 4-Bromofluorobenzene	92.7		70-130		%Rec	1	9/1/2017 11:33:41 AM	B45397
EPA METHOD 8015D MOD: GASOLIN	NE RANGE						Analyst: DJF	
Gasoline Range Organics (GRO)	ND	0.56	3.0		mg/Kg	1	9/1/2017 11:33:41 AM	C45397
Surr: BFB	96.5	0	70-130		%Rec	1	9/1/2017 11:33:41 AM	C45397

Refer to the QC Summary report and sample login checklist for flagged QC data and preservation information.

Qualifiers: Value exceeds Maximum Contaminant Level. В Analyte detected in the associated Method Blank D Sample Diluted Due to Matrix Ε Value above quantitation range Η Holding times for preparation or analysis exceeded J Analyte detected below quantitation limits Page 10 of 40 ND Not Detected at the Reporting Limit P Sample pH Not In Range RLPQL Practical Quanitative Limit Reporting Detection Limit % Recovery outside of range due to dilution or matrix Sample container temperature is out of limit as specified

Hall Environmental Analysis Laboratory, Inc.

Date Reported: 9/11/2017

CLIENT: Western Refining Southwest, Gallup Client Sample ID: T-35-3

Project: T-35 Soil Clean Up Confirmation
 Collection Date: 8/30/2017 1:15:00 PM

 Lab ID: 1708H80-003
 Matrix: MEOH (SOIL)
 Received Date: 8/31/2017 2:15:00 PM

Analyses	Result	MDL	PQL	Qual	Units	DF	Date Analyzed	Batch ID
EPA METHOD 8015M/D: DIESEL RANGE	ORGANICS	}					Analyst: TOM	
Diesel Range Organics (DRO)	11	1.5	9.1		mg/Kg	1	9/6/2017 9:29:53 AM	33675
Motor Oil Range Organics (MRO)	80	46	46		mg/Kg	1	9/6/2017 9:29:53 AM	33675
Surr: DNOP	103	0	70-130		%Rec	1	9/6/2017 9:29:53 AM	33675
EPA METHOD 7471: MERCURY							Analyst: ELS	
Mercury	0.011	0.0065	0.032	J	mg/Kg	1	9/7/2017 9:47:39 AM	33741
EPA METHOD 6010B: SOIL METALS							Analyst: MED	
Arsenic	ND	12	12		mg/Kg	5	9/7/2017 9:01:06 AM	33667
Barium	220	0.070	0.098		mg/Kg	1	9/5/2017 1:26:12 PM	33667
Cadmium	ND	0.062	0.098		mg/Kg	1	9/5/2017 1:26:12 PM	33667
Chromium	13	0.093	0.29		mg/Kg	1	9/5/2017 1:26:12 PM	33667
Lead	3.9	0.17	0.24		mg/Kg	1	9/5/2017 1:26:12 PM	33667
Selenium	ND	1.8	2.4		mg/Kg	1	9/5/2017 1:26:12 PM	33667
Silver	ND	0.061	0.24		mg/Kg	1	9/5/2017 1:26:12 PM	33667
EPA METHOD 8270C: SEMIVOLATILES							Analyst: DAM	
Acenaphthene	ND	1.6	2.0	D	mg/Kg	1	9/7/2017 1:01:15 PM	33676
Acenaphthylene	ND	1.8	2.0	D	mg/Kg	1	9/7/2017 1:01:15 PM	33676
Aniline	ND	1.1	2.0	D	mg/Kg	1	9/7/2017 1:01:15 PM	33676
Anthracene	ND	1.8	2.0	D	mg/Kg	1	9/7/2017 1:01:15 PM	33676
Azobenzene	ND	1.8	2.0	D	mg/Kg	1	9/7/2017 1:01:15 PM	33676
Benz(a)anthracene	ND	1.7	2.0	D	mg/Kg	1	9/7/2017 1:01:15 PM	33676
Benzo(a)pyrene	ND	1.5	2.0	D	mg/Kg	1	9/7/2017 1:01:15 PM	33676
Benzo(b)fluoranthene	ND	1.9	2.0	D	mg/Kg	1	9/7/2017 1:01:15 PM	33676
Benzo(g,h,i)perylene	ND	1.6	2.0	D	mg/Kg	1	9/7/2017 1:01:15 PM	33676
Benzo(k)fluoranthene	ND	1.5	2.0	D	mg/Kg	1	9/7/2017 1:01:15 PM	33676
Benzoic acid	ND	1.5	4.9	D	mg/Kg	1	9/7/2017 1:01:15 PM	33676
Benzyl alcohol	ND	1.6	2.0	D	mg/Kg	1	9/7/2017 1:01:15 PM	33676
Bis(2-chloroethoxy)methane	ND	1.8	2.0	D	mg/Kg	1	9/7/2017 1:01:15 PM	33676
Bis(2-chloroethyl)ether	ND	1.3	2.0	D	mg/Kg	1	9/7/2017 1:01:15 PM	33676
Bis(2-chloroisopropyl)ether	ND	2.0	2.0	D	mg/Kg	1	9/7/2017 1:01:15 PM	33676
Bis(2-ethylhexyl)phthalate	ND	1.9	4.9	D	mg/Kg	1	9/7/2017 1:01:15 PM	33676
4-Bromophenyl phenyl ether	ND	1.6	2.0	D	mg/Kg	1	9/7/2017 1:01:15 PM	33676
Butyl benzyl phthalate	ND	1.6	2.0	D	mg/Kg	1	9/7/2017 1:01:15 PM	33676
Carbazole	ND	1.6	2.0	D	mg/Kg	1	9/7/2017 1:01:15 PM	33676
4-Chloro-3-methylphenol	ND	1.8	4.9	D	mg/Kg	1	9/7/2017 1:01:15 PM	33676
4-Chloroaniline	ND	1.5	4.9	D	mg/Kg	1	9/7/2017 1:01:15 PM	33676
2-Chloronaphthalene	ND	1.8	2.5	D	mg/Kg	1	9/7/2017 1:01:15 PM	33676
2-Chlorophenol	ND	1.4	2.0	D	mg/Kg	1	9/7/2017 1:01:15 PM	33676
4-Chlorophenyl phenyl ether	ND	1.5	2.0	D	mg/Kg	1	9/7/2017 1:01:15 PM	33676

Refer to the QC Summary report and sample login checklist for flagged QC data and preservation information.

Qualifiers: * Value exceeds Maximum Contaminant Level.

D Sample Diluted Due to Matrix

H Holding times for preparation or analysis exceeded

ND Not Detected at the Reporting Limit

PQL Practical Quanitative Limit

S % Recovery outside of range due to dilution or matrix

B Analyte detected in the associated Method Blank

E Value above quantitation range

J Analyte detected below quantitation limits

P Sample pH Not In Range

RL Reporting Detection Limit

W Sample container temperature is out of limit as specified

Page 11 of 40

Date Reported: 9/11/2017

Hall Environmental Analysis Laboratory, Inc.

CLIENT: Western Refining Southwest, Gallup

Client Sample ID: T-35-3

 Project:
 T-35 Soil Clean Up Confirmation
 Collection Date: 8/30/2017 1:15:00 PM

 Lab ID:
 1708H80-003
 Matrix: MEOH (SOIL)
 Received Date: 8/31/2017 2:15:00 PM

Analyses	Result	MDL	PQL	Qual	Units	DF	Date Analyzed	Batch ID
EPA METHOD 8270C: SEMIVOLATILES							Analyst: DAM	
Chrysene	ND	1.5	2.0	D	mg/Kg	1	9/7/2017 1:01:15 PM	33676
Di-n-butyl phthalate	ND	1.1	3.9	D	mg/Kg	1	9/7/2017 1:01:15 PM	33676
Di-n-octyl phthalate	ND	1.5	3.9	D	mg/Kg	1	9/7/2017 1:01:15 PM	33676
Dibenz(a,h)anthracene	ND	1.6	2.0	D	mg/Kg	1	9/7/2017 1:01:15 PM	33676
Dibenzofuran	ND	1.7	2.0	D	mg/Kg	1	9/7/2017 1:01:15 PM	33676
1,2-Dichlorobenzene	ND	1.5	2.0	D	mg/Kg	1	9/7/2017 1:01:15 PM	33676
1,3-Dichlorobenzene	ND	1.4	2.0	D	mg/Kg	1	9/7/2017 1:01:15 PM	33676
1,4-Dichlorobenzene	ND	1.6	2.0	D	mg/Kg	1	9/7/2017 1:01:15 PM	33676
3,3'-Dichlorobenzidine	ND	1.4	2.5	D	mg/Kg	1	9/7/2017 1:01:15 PM	33676
Diethyl phthalate	ND	1.7	2.0	D	mg/Kg	1	9/7/2017 1:01:15 PM	33676
Dimethyl phthalate	ND	1.8	2.0	D	mg/Kg	1	9/7/2017 1:01:15 PM	33676
2,4-Dichlorophenol	ND	1.5	3.9	D	mg/Kg	1	9/7/2017 1:01:15 PM	33676
2,4-Dimethylphenol	ND	0.87	3.0	D	mg/Kg	1	9/7/2017 1:01:15 PM	33676
4,6-Dinitro-2-methylphenol	ND	1.5	3.9	D	mg/Kg	1	9/7/2017 1:01:15 PM	33676
2,4-Dinitrophenol	ND	1.2	4.9	D	mg/Kg	1	9/7/2017 1:01:15 PM	33676
2,4-Dinitrotoluene	ND	1.8	4.9	D	mg/Kg	1	9/7/2017 1:01:15 PM	33676
2,6-Dinitrotoluene	ND	1.7	4.9	D	mg/Kg	1	9/7/2017 1:01:15 PM	33676
Fluoranthene	ND	1.6	2.0	D	mg/Kg	1	9/7/2017 1:01:15 PM	33676
Fluorene	ND	1.5	2.0	D	mg/Kg	1	9/7/2017 1:01:15 PM	33676
Hexachlorobenzene	ND	1.8	2.0	D	mg/Kg	1	9/7/2017 1:01:15 PM	33676
Hexachlorobutadiene	ND	1.7	2.0	D	mg/Kg	1	9/7/2017 1:01:15 PM	33676
Hexachlorocyclopentadiene	ND	1.6	2.0	D	mg/Kg	1	9/7/2017 1:01:15 PM	33676
Hexachloroethane	ND	1.4	2.0	D	mg/Kg	1	9/7/2017 1:01:15 PM	33676
Indeno(1,2,3-cd)pyrene	ND	1.6	2.0	D	mg/Kg	1	9/7/2017 1:01:15 PM	33676
Isophorone	ND	1.9	3.9	D	mg/Kg	1	9/7/2017 1:01:15 PM	33676
1-Methylnaphthalene	ND	1.9	2.0	D	mg/Kg	1	9/7/2017 1:01:15 PM	33676
2-Methylnaphthalene	ND	1.6	2.0	D	mg/Kg	1	9/7/2017 1:01:15 PM	33676
2-Methylphenol	ND	1.4	3.9	D	mg/Kg	1	9/7/2017 1:01:15 PM	33676
3+4-Methylphenol	ND	1.3	2.0	D	mg/Kg	1	9/7/2017 1:01:15 PM	33676
N-Nitrosodi-n-propylamine	ND	1.7	2.0	D	mg/Kg	1	9/7/2017 1:01:15 PM	33676
N-Nitrosodiphenylamine	ND	1.9	2.0	D	mg/Kg	1	9/7/2017 1:01:15 PM	33676
Naphthalene	ND	1.8	2.0	D	mg/Kg	1	9/7/2017 1:01:15 PM	33676
2-Nitroaniline	ND	1.8	2.0	D	mg/Kg	1	9/7/2017 1:01:15 PM	33676
3-Nitroaniline	ND	1.7	2.0	D	mg/Kg	1	9/7/2017 1:01:15 PM	33676
4-Nitroaniline	ND	1.7	3.9	D	mg/Kg	1	9/7/2017 1:01:15 PM	33676
Nitrobenzene	ND	1.6	3.9	D	mg/Kg	1	9/7/2017 1:01:15 PM	33676
2-Nitrophenol	ND	1.8	2.0	D	mg/Kg	1	9/7/2017 1:01:15 PM	33676
4-Nitrophenol	ND	1.5	2.5	D	mg/Kg	1	9/7/2017 1:01:15 PM	33676
Pentachlorophenol	ND	1.7	3.9	D	mg/Kg	1	9/7/2017 1:01:15 PM	33676

Refer to the QC Summary report and sample login checklist for flagged QC data and preservation information.

Qualifiers: * Value exceeds Maximum Contaminant Level.

D Sample Diluted Due to Matrix

H Holding times for preparation or analysis exceeded

ND Not Detected at the Reporting Limit

PQL Practical Quanitative Limit

S % Recovery outside of range due to dilution or matrix

B Analyte detected in the associated Method Blank

E Value above quantitation range

J Analyte detected below quantitation limits

P Sample pH Not In Range

RL Reporting Detection Limit

W Sample container temperature is out of limit as specified

Page 12 of 40

Date Reported: 9/11/2017

Hall Environmental Analysis Laboratory, Inc.

CLIENT: Western Refining Southwest, Gallup

Client Sample ID: T-35-3

Project: T-35 Soil Clean Up Confirmation Collection Date: 8/30/2017 1:15:00 PM 1708H80-003 Lab ID: Matrix: MEOH (SOIL) Received Date: 8/31/2017 2:15:00 PM

Analyses	Result	MDL	PQL	Qual	Units	DF	Date Analyzed	Batch ID
EPA METHOD 8270C: SEMIVOLATILES							Analyst: DAM	
Phenanthrene	ND	1.7	2.0	D	mg/Kg	1	9/7/2017 1:01:15 PM	33676
Phenol	ND	1.4	2.0	D	mg/Kg	1	9/7/2017 1:01:15 PM	33676
Pyrene	ND	1.5	2.0	D	mg/Kg	1	9/7/2017 1:01:15 PM	33676
Pyridine	ND	1.3	3.9	D	mg/Kg	1	9/7/2017 1:01:15 PM	33676
1,2,4-Trichlorobenzene	ND	1.8	2.0	D	mg/Kg	1	9/7/2017 1:01:15 PM	33676
2,4,5-Trichlorophenol	ND	1.4	2.0	D	mg/Kg	1	9/7/2017 1:01:15 PM	33676
2,4,6-Trichlorophenol	ND	1.5	2.0	D	mg/Kg	1	9/7/2017 1:01:15 PM	33676
Surr: 2-Fluorophenol	0	0	23.3-81	SD	%Rec	1	9/7/2017 1:01:15 PM	33676
Surr: Phenol-d5	0	0	19.4-93.6	SD	%Rec	1	9/7/2017 1:01:15 PM	33676
Surr: 2,4,6-Tribromophenol	0	0	31.1-88.7	SD	%Rec	1	9/7/2017 1:01:15 PM	33676
Surr: Nitrobenzene-d5	0		23.7-106	SD	%Rec	1	9/7/2017 1:01:15 PM	33676
Surr: 2-Fluorobiphenyl	0		26.3-107	SD	%Rec	1	9/7/2017 1:01:15 PM	33676
Surr: 4-Terphenyl-d14	0		32.5-80.1	SD	%Rec	1	9/7/2017 1:01:15 PM	33676
EPA METHOD 8260B: VOLATILES							Analyst: DJF	
Benzene	ND	0.0033	0.017		mg/Kg	1	9/1/2017 12:02:26 PM	B45397
Toluene	ND	0.0028	0.034		mg/Kg	1	9/1/2017 12:02:26 PM	B45397
Ethylbenzene	ND	0.0024	0.034		mg/Kg	1	9/1/2017 12:02:26 PM	B45397
Methyl tert-butyl ether (MTBE)	ND	0.0052	0.034		mg/Kg	1	9/1/2017 12:02:26 PM	B45397
1,2,4-Trimethylbenzene	ND	0.0030	0.034		mg/Kg	1	9/1/2017 12:02:26 PM	B45397
1,3,5-Trimethylbenzene	ND	0.0022	0.034		mg/Kg	1	9/1/2017 12:02:26 PM	B45397
1,2-Dichloroethane (EDC)	ND	0.0035	0.034		mg/Kg	1	9/1/2017 12:02:26 PM	B45397
1,2-Dibromoethane (EDB)	ND	0.0043	0.034		mg/Kg	1	9/1/2017 12:02:26 PM	B45397
Naphthalene	ND	0.0034	0.068		mg/Kg	1	9/1/2017 12:02:26 PM	B45397
1-Methylnaphthalene	ND	0.0024	0.14		mg/Kg	1	9/1/2017 12:02:26 PM	B45397
2-Methylnaphthalene	ND	0.0028	0.14		mg/Kg	1	9/1/2017 12:02:26 PM	B45397
Acetone	ND	0.037	0.51		mg/Kg	1	9/1/2017 12:02:26 PM	B45397
Bromobenzene	ND	0.0025	0.034		mg/Kg	1	9/1/2017 12:02:26 PM	B45397
Bromodichloromethane	ND	0.0044	0.034		mg/Kg	1	9/1/2017 12:02:26 PM	B45397
Bromoform	ND	0.0084	0.034		mg/Kg	1	9/1/2017 12:02:26 PM	B45397
Bromomethane	0.017	0.0059	0.10	J	mg/Kg	1	9/1/2017 12:02:26 PM	B45397
2-Butanone	ND	0.020	0.34		mg/Kg	1	9/1/2017 12:02:26 PM	B45397
Carbon disulfide	ND	0.0040	0.34		mg/Kg	1	9/1/2017 12:02:26 PM	B45397
Carbon tetrachloride	ND	0.0034	0.034		mg/Kg	1	9/1/2017 12:02:26 PM	B45397
Chlorobenzene	ND	0.0020	0.034		mg/Kg	1	9/1/2017 12:02:26 PM	B45397
Chloroethane	ND	0.011	0.068		mg/Kg	1	9/1/2017 12:02:26 PM	B45397
Chloroform	ND	0.0021	0.034		mg/Kg	1	9/1/2017 12:02:26 PM	B45397
Chloromethane	ND	0.0071	0.10		mg/Kg	1	9/1/2017 12:02:26 PM	B45397
2-Chlorotoluene	ND	0.0026	0.034		mg/Kg	1	9/1/2017 12:02:26 PM	B45397
4-Chlorotoluene	ND	0.0031	0.034		mg/Kg	1	9/1/2017 12:02:26 PM	B45397

Refer to the QC Summary report and sample login checklist for flagged QC data and preservation information.

Qualifiers:

Value exceeds Maximum Contaminant Level.

- D Sample Diluted Due to Matrix
- Η Holding times for preparation or analysis exceeded
- ND Not Detected at the Reporting Limit
- PQL Practical Quanitative Limit
- % Recovery outside of range due to dilution or matrix
- В Analyte detected in the associated Method Blank
- Ε Value above quantitation range
- J Analyte detected below quantitation limits
- P Sample pH Not In Range
- RLReporting Detection Limit
- Sample container temperature is out of limit as specified

Page 13 of 40

Date Reported: 9/11/2017

Hall Environmental Analysis Laboratory, Inc.

CLIENT: Western Refining Southwest, Gallup Client Sample ID: T-35-3

Project: T-35 Soil Clean Up Confirmation
 Collection Date: 8/30/2017 1:15:00 PM

 Lab ID: 1708H80-003
 Matrix: MEOH (SOIL)
 Received Date: 8/31/2017 2:15:00 PM

Analyses	Result	MDL	PQL	Qual	Units	DF	Date Analyzed	Batch ID
EPA METHOD 8260B: VOLATILES							Analyst: DJF	
cis-1,2-DCE	ND	0.0043	0.034		mg/Kg	1	9/1/2017 12:02:26 PM	B45397
cis-1,3-Dichloropropene	ND	0.0026	0.034		mg/Kg	1	9/1/2017 12:02:26 PM	B45397
1,2-Dibromo-3-chloropropane	ND	0.0047	0.068		mg/Kg	1	9/1/2017 12:02:26 PM	B45397
Dibromochloromethane	ND	0.0029	0.034		mg/Kg	1	9/1/2017 12:02:26 PM	B45397
Dibromomethane	ND	0.0017	0.034		mg/Kg	1	9/1/2017 12:02:26 PM	B45397
1,2-Dichlorobenzene	ND	0.0017	0.034		mg/Kg	1	9/1/2017 12:02:26 PM	B45397
1,3-Dichlorobenzene	ND	0.0030	0.034		mg/Kg	1	9/1/2017 12:02:26 PM	B45397
1,4-Dichlorobenzene	ND	0.0038	0.034		mg/Kg	1	9/1/2017 12:02:26 PM	B45397
Dichlorodifluoromethane	ND	0.014	0.034		mg/Kg	1	9/1/2017 12:02:26 PM	B45397
1,1-Dichloroethane	ND	0.014	0.034		mg/Kg	1	9/1/2017 12:02:26 PM	B45397
1,1-Dichloroethene	ND	0.014	0.034		mg/Kg	1	9/1/2017 12:02:26 PM	B45397
1,2-Dichloropropane	ND	0.0021	0.034		mg/Kg	1	9/1/2017 12:02:26 PM	B45397
1,3-Dichloropropane	ND	0.0084	0.034		mg/Kg	1	9/1/2017 12:02:26 PM	B45397
2,2-Dichloropropane	ND	0.0039	0.068		mg/Kg	1	9/1/2017 12:02:26 PM	B45397
1,1-Dichloropropene	ND	0.0038	0.068		mg/Kg	1	9/1/2017 12:02:26 PM	B45397
Hexachlorobutadiene	ND	0.0085	0.068		mg/Kg	1	9/1/2017 12:02:26 PM	B45397
2-Hexanone	ND	0.0066	0.34		mg/Kg	1	9/1/2017 12:02:26 PM	B45397
Isopropylbenzene	ND	0.0023	0.034		mg/Kg	1	9/1/2017 12:02:26 PM	B45397
4-Isopropyltoluene	ND	0.0026	0.034		mg/Kg	1	9/1/2017 12:02:26 PM	B45397
4-Methyl-2-pentanone	ND	0.0073	0.34		mg/Kg	1	9/1/2017 12:02:26 PM	B45397
Methylene chloride	ND	0.014	0.10		mg/Kg	1	9/1/2017 12:02:26 PM	B45397
n-Butylbenzene	ND	0.0030	0.10		mg/Kg	1	9/1/2017 12:02:26 PM	B45397
n-Propylbenzene	ND	0.0021	0.034		mg/Kg	1	9/1/2017 12:02:26 PM	B45397
sec-Butylbenzene	ND	0.0035	0.034		mg/Kg	1	9/1/2017 12:02:26 PM	B45397
Styrene	ND	0.0059	0.034		mg/Kg	1	9/1/2017 12:02:26 PM	B45397
tert-Butylbenzene	ND	0.0028	0.034		mg/Kg	1	9/1/2017 12:02:26 PM	B45397
1,1,1,2-Tetrachloroethane	ND	0.0038	0.034		mg/Kg	1	9/1/2017 12:02:26 PM	B45397
1,1,2,2-Tetrachloroethane	ND	0.0098	0.034		mg/Kg	1	9/1/2017 12:02:26 PM	B45397
Tetrachloroethene (PCE)	ND	0.0027	0.034		mg/Kg	1	9/1/2017 12:02:26 PM	B45397
trans-1,2-DCE	ND	0.014	0.034		mg/Kg	1	9/1/2017 12:02:26 PM	B45397
trans-1,3-Dichloropropene	ND	0.0041	0.034		mg/Kg	1	9/1/2017 12:02:26 PM	B45397
1,2,3-Trichlorobenzene	ND	0.0031	0.068		mg/Kg	1	9/1/2017 12:02:26 PM	B45397
1,2,4-Trichlorobenzene	ND	0.0034	0.034		mg/Kg	1	9/1/2017 12:02:26 PM	B45397
1,1,1-Trichloroethane	ND	0.0044	0.034		mg/Kg	1	9/1/2017 12:02:26 PM	B45397
1,1,2-Trichloroethane	ND	0.0036	0.034		mg/Kg	1	9/1/2017 12:02:26 PM	B45397
Trichloroethene (TCE)	ND	0.0041	0.034		mg/Kg	1	9/1/2017 12:02:26 PM	B45397
Trichlorofluoromethane	ND	0.0051	0.034		mg/Kg	1	9/1/2017 12:02:26 PM	B45397
1,2,3-Trichloropropane	ND	0.017	0.068		mg/Kg	1	9/1/2017 12:02:26 PM	B45397
Vinyl chloride	ND	0.0028	0.034		mg/Kg	1	9/1/2017 12:02:26 PM	B45397

Refer to the QC Summary report and sample login checklist for flagged QC data and preservation information.

Qualifiers: * Value of

- * Value exceeds Maximum Contaminant Level.
- D Sample Diluted Due to Matrix
- H Holding times for preparation or analysis exceeded
- ND Not Detected at the Reporting Limit
- PQL Practical Quanitative Limit
- S % Recovery outside of range due to dilution or matrix
- B Analyte detected in the associated Method Blank
- E Value above quantitation range
- J Analyte detected below quantitation limits
- P Sample pH Not In Range
- RL Reporting Detection Limit
- W Sample container temperature is out of limit as specified

Page 14 of 40

Hall Environmental Analysis Laboratory, Inc.

Date Reported: 9/11/2017

CLIENT: Western Refining Southwest, Gallup Client Sample ID: T-35-3

Project: T-35 Soil Clean Up Confirmation
 Collection Date: 8/30/2017 1:15:00 PM

 Lab ID: 1708H80-003
 Matrix: MEOH (SOIL)
 Received Date: 8/31/2017 2:15:00 PM

Analyses	Result	MDL	PQL	Qual	Units	DF	Date Analyzed	Batch ID
EPA METHOD 8260B: VOLATILES							Analyst: DJF	
Xylenes, Total	ND	0.011	0.068		mg/Kg	1	9/1/2017 12:02:26 PM	B45397
Surr: Dibromofluoromethane	114		70-130		%Rec	1	9/1/2017 12:02:26 PM	B45397
Surr: 1,2-Dichloroethane-d4	115		70-130		%Rec	1	9/1/2017 12:02:26 PM	B45397
Surr: Toluene-d8	95.4		70-130		%Rec	1	9/1/2017 12:02:26 PM	B45397
Surr: 4-Bromofluorobenzene	93.2		70-130		%Rec	1	9/1/2017 12:02:26 PM	B45397
EPA METHOD 8015D MOD: GASOLIN	E RANGE						Analyst: DJF	
Gasoline Range Organics (GRO)	ND	0.64	3.4		mg/Kg	1	9/1/2017 12:02:26 PM	C45397
Surr: BFB	96.7	0	70-130		%Rec	1	9/1/2017 12:02:26 PM	C45397

Refer to the QC Summary report and sample login checklist for flagged QC data and preservation information.

Qualifiers:

- * Value exceeds Maximum Contaminant Level.
- D Sample Diluted Due to Matrix
- H Holding times for preparation or analysis exceeded
- ND Not Detected at the Reporting Limit
- PQL Practical Quanitative Limit
- S % Recovery outside of range due to dilution or matrix
- B Analyte detected in the associated Method Blank
- E Value above quantitation range
- J Analyte detected below quantitation limits
- P Sample pH Not In Range
- RL Reporting Detection Limit
- W Sample container temperature is out of limit as specified

Page 15 of 40

Date Reported: 9/11/2017

Hall Environmental Analysis Laboratory, Inc.

CLIENT: Western Refining Southwest, Gallup

Client Sample ID: T-35-4

Project: T-35 Soil Clean Up Confirmation Collection Date: 8/30/2017 1:20:00 PM 1708H80-004 Lab ID: Matrix: MEOH (SOIL) Received Date: 8/31/2017 2:15:00 PM

Analyses	Result	MDL	PQL	Qual	Units	DF	Date Analyzed	Batch ID
EPA METHOD 8015M/D: DIESEL RANGE	ORGANICS	3					Analyst: TOM	
Diesel Range Organics (DRO)	1300	15	96		mg/Kg	10	9/5/2017 5:09:27 PM	33675
Motor Oil Range Organics (MRO)	570	480	480		mg/Kg	10	9/5/2017 5:09:27 PM	33675
Surr: DNOP	0	0	70-130	S	%Rec	10	9/5/2017 5:09:27 PM	33675
EPA METHOD 7471: MERCURY							Analyst: ELS	
Mercury	0.066	0.0066	0.033		mg/Kg	1	9/7/2017 9:49:22 AM	33741
EPA METHOD 6010B: SOIL METALS							Analyst: MED	
Arsenic	ND	4.3	12		mg/Kg	5	9/7/2017 9:02:21 AM	33667
Barium	400	0.34	0.48		mg/Kg	5	9/6/2017 2:14:39 PM	33667
Cadmium	ND	0.061	0.096		mg/Kg	1	9/5/2017 1:27:58 PM	33667
Chromium	10	0.091	0.29		mg/Kg	1	9/5/2017 1:27:58 PM	33667
Lead	4.0	0.17	0.24		mg/Kg	1	9/5/2017 1:27:58 PM	33667
Selenium	ND	1.7	2.4		mg/Kg	1	9/5/2017 1:27:58 PM	33667
Silver	ND	0.060	0.24		mg/Kg	1	9/5/2017 1:27:58 PM	33667
EPA METHOD 8270C: SEMIVOLATILES							Analyst: DAM	
Acenaphthene	ND	1.6	2.0	D	mg/Kg	1	9/7/2017 1:29:13 PM	33676
Acenaphthylene	ND	1.8	2.0	D	mg/Kg	1	9/7/2017 1:29:13 PM	33676
Aniline	ND	1.1	2.0	D	mg/Kg	1	9/7/2017 1:29:13 PM	33676
Anthracene	ND	1.8	2.0	D	mg/Kg	1	9/7/2017 1:29:13 PM	33676
Azobenzene	ND	1.8	2.0	D	mg/Kg	1	9/7/2017 1:29:13 PM	33676
Benz(a)anthracene	ND	1.7	2.0	D	mg/Kg	1	9/7/2017 1:29:13 PM	33676
Benzo(a)pyrene	ND	1.6	2.0	D	mg/Kg	1	9/7/2017 1:29:13 PM	33676
Benzo(b)fluoranthene	ND	1.9	2.0	D	mg/Kg	1	9/7/2017 1:29:13 PM	33676
Benzo(g,h,i)perylene	ND	1.6	2.0	D	mg/Kg	1	9/7/2017 1:29:13 PM	33676
Benzo(k)fluoranthene	ND	1.5	2.0	D	mg/Kg	1	9/7/2017 1:29:13 PM	33676
Benzoic acid	ND	1.5	5.0	D	mg/Kg	1	9/7/2017 1:29:13 PM	33676
Benzyl alcohol	ND	1.7	2.0	D	mg/Kg	1	9/7/2017 1:29:13 PM	33676
Bis(2-chloroethoxy)methane	ND	1.8	2.0	D	mg/Kg	1	9/7/2017 1:29:13 PM	33676
Bis(2-chloroethyl)ether	ND	1.3	2.0	D	mg/Kg	1	9/7/2017 1:29:13 PM	33676
Bis(2-chloroisopropyl)ether	ND	2.0	2.0	D	mg/Kg	1	9/7/2017 1:29:13 PM	33676
Bis(2-ethylhexyl)phthalate	ND	1.9	5.0	D	mg/Kg	1	9/7/2017 1:29:13 PM	33676
4-Bromophenyl phenyl ether	ND	1.6	2.0	D	mg/Kg	1	9/7/2017 1:29:13 PM	33676
Butyl benzyl phthalate	ND	1.7	2.0	D	mg/Kg	1	9/7/2017 1:29:13 PM	33676
Carbazole	ND	1.6	2.0	D	mg/Kg	1	9/7/2017 1:29:13 PM	33676
4-Chloro-3-methylphenol	ND	1.8	5.0	D	mg/Kg	1	9/7/2017 1:29:13 PM	33676
4-Chloroaniline	ND	1.5	5.0	D	mg/Kg	1	9/7/2017 1:29:13 PM	33676
2-Chloronaphthalene	ND	1.8	2.5	D	mg/Kg	1	9/7/2017 1:29:13 PM	33676
2-Chlorophenol	ND	1.4	2.0	D	mg/Kg	1	9/7/2017 1:29:13 PM	33676
4-Chlorophenyl phenyl ether	ND	1.6	2.0	D	mg/Kg	1	9/7/2017 1:29:13 PM	33676

Refer to the QC Summary report and sample login checklist for flagged QC data and preservation information.

Qualifiers: Value exceeds Maximum Contaminant Level.

> D Sample Diluted Due to Matrix

Η Holding times for preparation or analysis exceeded

ND Not Detected at the Reporting Limit

PQL Practical Quanitative Limit

% Recovery outside of range due to dilution or matrix

В Analyte detected in the associated Method Blank

Ε Value above quantitation range

J Analyte detected below quantitation limits

P Sample pH Not In Range

RLReporting Detection Limit

Sample container temperature is out of limit as specified

Page 16 of 40

Hall Environmental Analysis Laboratory, Inc.

Date Reported: 9/11/2017

CLIENT: Western Refining Southwest, Gallup Client Sample ID: T-35-4

Project: T-35 Soil Clean Up Confirmation
 Collection Date: 8/30/2017 1:20:00 PM

 Lab ID: 1708H80-004
 Matrix: MEOH (SOIL)
 Received Date: 8/31/2017 2:15:00 PM

Analyses	Result	MDL	PQL	Qual	Units	DF	Date Analyzed	Batch ID
EPA METHOD 8270C: SEMIVOLATILES							Analyst: DAM	
Chrysene	ND	1.5	2.0	D	mg/Kg	1	9/7/2017 1:29:13 PM	33676
Di-n-butyl phthalate	ND	1.1	4.0	D	mg/Kg	1	9/7/2017 1:29:13 PM	33676
Di-n-octyl phthalate	ND	1.5	4.0	D	mg/Kg	1	9/7/2017 1:29:13 PM	33676
Dibenz(a,h)anthracene	ND	1.6	2.0	D	mg/Kg	1	9/7/2017 1:29:13 PM	33676
Dibenzofuran	ND	1.7	2.0	D	mg/Kg	1	9/7/2017 1:29:13 PM	33676
1,2-Dichlorobenzene	ND	1.5	2.0	D	mg/Kg	1	9/7/2017 1:29:13 PM	33676
1,3-Dichlorobenzene	ND	1.4	2.0	D	mg/Kg	1	9/7/2017 1:29:13 PM	33676
1,4-Dichlorobenzene	ND	1.6	2.0	D	mg/Kg	1	9/7/2017 1:29:13 PM	33676
3,3'-Dichlorobenzidine	ND	1.5	2.5	D	mg/Kg	1	9/7/2017 1:29:13 PM	33676
Diethyl phthalate	ND	1.7	2.0	D	mg/Kg	1	9/7/2017 1:29:13 PM	33676
Dimethyl phthalate	ND	1.9	2.0	D	mg/Kg	1	9/7/2017 1:29:13 PM	33676
2,4-Dichlorophenol	ND	1.6	4.0	D	mg/Kg	1	9/7/2017 1:29:13 PM	33676
2,4-Dimethylphenol	ND	0.89	3.0	D	mg/Kg	1	9/7/2017 1:29:13 PM	33676
4,6-Dinitro-2-methylphenol	ND	1.5	4.0	D	mg/Kg	1	9/7/2017 1:29:13 PM	33676
2,4-Dinitrophenol	ND	1.2	5.0	D	mg/Kg	1	9/7/2017 1:29:13 PM	33676
2,4-Dinitrotoluene	ND	1.9	5.0	D	mg/Kg	1	9/7/2017 1:29:13 PM	33676
2,6-Dinitrotoluene	ND	1.8	5.0	D	mg/Kg	1	9/7/2017 1:29:13 PM	33676
Fluoranthene	ND	1.7	2.0	D	mg/Kg	1	9/7/2017 1:29:13 PM	33676
Fluorene	ND	1.5	2.0	D	mg/Kg	1	9/7/2017 1:29:13 PM	33676
Hexachlorobenzene	ND	1.8	2.0	D	mg/Kg	1	9/7/2017 1:29:13 PM	33676
Hexachlorobutadiene	ND	1.7	2.0	D	mg/Kg	1	9/7/2017 1:29:13 PM	33676
Hexachlorocyclopentadiene	ND	1.6	2.0	D	mg/Kg	1	9/7/2017 1:29:13 PM	33676
Hexachloroethane	ND	1.4	2.0	D	mg/Kg	1	9/7/2017 1:29:13 PM	33676
Indeno(1,2,3-cd)pyrene	ND	1.6	2.0	D	mg/Kg	1	9/7/2017 1:29:13 PM	33676
Isophorone	ND	1.9	4.0	D	mg/Kg	1	9/7/2017 1:29:13 PM	33676
1-Methylnaphthalene	ND	1.9	2.0	D	mg/Kg	1	9/7/2017 1:29:13 PM	33676
2-Methylnaphthalene	ND	1.7	2.0	D	mg/Kg	1	9/7/2017 1:29:13 PM	33676
2-Methylphenol	ND	1.5	4.0	D	mg/Kg	1	9/7/2017 1:29:13 PM	33676
3+4-Methylphenol	ND	1.3	2.0	D	mg/Kg	1	9/7/2017 1:29:13 PM	33676
N-Nitrosodi-n-propylamine	ND	1.8	2.0	D	mg/Kg	1	9/7/2017 1:29:13 PM	33676
N-Nitrosodiphenylamine	ND	1.9	2.0	D	mg/Kg	1	9/7/2017 1:29:13 PM	33676
Naphthalene	ND	1.9	2.0	D	mg/Kg	1	9/7/2017 1:29:13 PM	33676
2-Nitroaniline	ND	1.8	2.0	D	mg/Kg	1	9/7/2017 1:29:13 PM	33676
3-Nitroaniline	ND	1.8	2.0	D	mg/Kg	1	9/7/2017 1:29:13 PM	33676
4-Nitroaniline	ND	1.7	4.0	D	mg/Kg	1	9/7/2017 1:29:13 PM	33676
Nitrobenzene	ND	1.7	4.0	D	mg/Kg	1	9/7/2017 1:29:13 PM	33676
2-Nitrophenol	ND	1.9	2.0	D	mg/Kg	1	9/7/2017 1:29:13 PM	33676
4-Nitrophenol	ND	1.5	2.5	D	mg/Kg	1	9/7/2017 1:29:13 PM	33676
Pentachlorophenol	ND	1.7	4.0	D	mg/Kg	1	9/7/2017 1:29:13 PM	33676

Refer to the QC Summary report and sample login checklist for flagged QC data and preservation information.

Qualifiers: * Value exceeds Maximum Contaminant Level.

D Sample Diluted Due to Matrix

H Holding times for preparation or analysis exceeded

ND Not Detected at the Reporting Limit

PQL Practical Quanitative Limit

S % Recovery outside of range due to dilution or matrix

B Analyte detected in the associated Method Blank

E Value above quantitation range

J Analyte detected below quantitation limits

P Sample pH Not In Range

RL Reporting Detection Limit

W Sample container temperature is out of limit as specified

Page 17 of 40

Date Reported: 9/11/2017

Hall Environmental Analysis Laboratory, Inc.

CLIENT: Western Refining Southwest, Gallup

Client Sample ID: T-35-4

Project: T-35 Soil Clean Up Confirmation Collection Date: 8/30/2017 1:20:00 PM 1708H80-004 Lab ID: Matrix: MEOH (SOIL) Received Date: 8/31/2017 2:15:00 PM

Analyses	Result	MDL	PQL	Qual	Units	DF	Date Analyzed	Batch ID
EPA METHOD 8270C: SEMIVOLATILES							Analyst: DAM	
Phenanthrene	ND	1.8	2.0	D	mg/Kg	1	9/7/2017 1:29:13 PM	33676
Phenol	ND	1.4	2.0	D	mg/Kg	1	9/7/2017 1:29:13 PM	33676
Pyrene	ND	1.5	2.0	D	mg/Kg	1	9/7/2017 1:29:13 PM	33676
Pyridine	ND	1.3	4.0	D	mg/Kg	1	9/7/2017 1:29:13 PM	33676
1,2,4-Trichlorobenzene	ND	1.8	2.0	D	mg/Kg	1	9/7/2017 1:29:13 PM	33676
2,4,5-Trichlorophenol	ND	1.5	2.0	D	mg/Kg	1	9/7/2017 1:29:13 PM	33676
2,4,6-Trichlorophenol	ND	1.6	2.0	D	mg/Kg	1	9/7/2017 1:29:13 PM	33676
Surr: 2-Fluorophenol	0	0	23.3-81	SD	%Rec	1	9/7/2017 1:29:13 PM	33676
Surr: Phenol-d5	0	0	19.4-93.6	SD	%Rec	1	9/7/2017 1:29:13 PM	33676
Surr: 2,4,6-Tribromophenol	0	0	31.1-88.7	SD	%Rec	1	9/7/2017 1:29:13 PM	33676
Surr: Nitrobenzene-d5	0		23.7-106	SD	%Rec	1	9/7/2017 1:29:13 PM	33676
Surr: 2-Fluorobiphenyl	0		26.3-107	SD	%Rec	1	9/7/2017 1:29:13 PM	33676
Surr: 4-Terphenyl-d14	0		32.5-80.1	SD	%Rec	1	9/7/2017 1:29:13 PM	33676
EPA METHOD 8260B: VOLATILES							Analyst: DJF	
Benzene	ND	0.0037	0.019		mg/Kg	1	9/1/2017 12:31:17 PM	B45397
Toluene	ND	0.0031	0.038		mg/Kg	1	9/1/2017 12:31:17 PM	B45397
Ethylbenzene	ND	0.0027	0.038		mg/Kg	1	9/1/2017 12:31:17 PM	B45397
Methyl tert-butyl ether (MTBE)	ND	0.0058	0.038		mg/Kg	1	9/1/2017 12:31:17 PM	B45397
1,2,4-Trimethylbenzene	ND	0.0033	0.038		mg/Kg	1	9/1/2017 12:31:17 PM	B45397
1,3,5-Trimethylbenzene	ND	0.0024	0.038		mg/Kg	1	9/1/2017 12:31:17 PM	B45397
1,2-Dichloroethane (EDC)	ND	0.0040	0.038		mg/Kg	1	9/1/2017 12:31:17 PM	B45397
1,2-Dibromoethane (EDB)	ND	0.0048	0.038		mg/Kg	1	9/1/2017 12:31:17 PM	B45397
Naphthalene	ND	0.0039	0.076		mg/Kg	1	9/1/2017 12:31:17 PM	B45397
1-Methylnaphthalene	ND	0.0027	0.15		mg/Kg	1	9/1/2017 12:31:17 PM	B45397
2-Methylnaphthalene	ND	0.0031	0.15		mg/Kg	1	9/1/2017 12:31:17 PM	B45397
Acetone	ND	0.041	0.57		mg/Kg	1	9/1/2017 12:31:17 PM	B45397
Bromobenzene	ND	0.0028	0.038		mg/Kg	1	9/1/2017 12:31:17 PM	B45397
Bromodichloromethane	ND	0.0050	0.038		mg/Kg	1	9/1/2017 12:31:17 PM	B45397
Bromoform	ND	0.0093	0.038		mg/Kg	1	9/1/2017 12:31:17 PM	B45397
Bromomethane	ND	0.0066	0.11		mg/Kg	1	9/1/2017 12:31:17 PM	B45397
2-Butanone	ND	0.023	0.38		mg/Kg	1	9/1/2017 12:31:17 PM	B45397
Carbon disulfide	0.011	0.0045	0.38	J	mg/Kg	1	9/1/2017 12:31:17 PM	B45397
Carbon tetrachloride	ND	0.0038	0.038		mg/Kg	1	9/1/2017 12:31:17 PM	B45397
Chlorobenzene	ND	0.0023	0.038		mg/Kg	1	9/1/2017 12:31:17 PM	B45397
Chloroethane	ND	0.013	0.076		mg/Kg	1	9/1/2017 12:31:17 PM	B45397
Chloroform	ND	0.0023	0.038		mg/Kg	1	9/1/2017 12:31:17 PM	B45397
Chloromethane	ND	0.0080	0.11		mg/Kg	1	9/1/2017 12:31:17 PM	B45397
2-Chlorotoluene	ND	0.0030	0.038		mg/Kg	1	9/1/2017 12:31:17 PM	B45397
4-Chlorotoluene	ND	0.0034	0.038		mg/Kg	1	9/1/2017 12:31:17 PM	B45397

Refer to the QC Summary report and sample login checklist for flagged QC data and preservation information.

Qualifiers: Value exceeds Maximum Contaminant Level.

> D Sample Diluted Due to Matrix

Η Holding times for preparation or analysis exceeded

ND Not Detected at the Reporting Limit

PQL Practical Quanitative Limit

% Recovery outside of range due to dilution or matrix

В Analyte detected in the associated Method Blank

Ε Value above quantitation range

J Analyte detected below quantitation limits

P Sample pH Not In Range

RLReporting Detection Limit Sample container temperature is out of limit as specified Page 18 of 40

Date Reported: 9/11/2017

Hall Environmental Analysis Laboratory, Inc.

CLIENT: Western Refining Southwest, Gallup

Client Sample ID: T-35-4

 Project:
 T-35 Soil Clean Up Confirmation
 Collection Date: 8/30/2017 1:20:00 PM

 Lab ID:
 1708H80-004
 Matrix: MEOH (SOIL)
 Received Date: 8/31/2017 2:15:00 PM

Analyses	Result	MDL	PQL	Qual	Units	DF	Date Analyzed	Batch ID
EPA METHOD 8260B: VOLATILES							Analyst: DJF	
cis-1,2-DCE	ND	0.0049	0.038		mg/Kg	1	9/1/2017 12:31:17 PM	B45397
cis-1,3-Dichloropropene	ND	0.0029	0.038		mg/Kg	1	9/1/2017 12:31:17 PM	B45397
1,2-Dibromo-3-chloropropane	ND	0.0052	0.076		mg/Kg	1	9/1/2017 12:31:17 PM	B45397
Dibromochloromethane	ND	0.0032	0.038		mg/Kg	1	9/1/2017 12:31:17 PM	B45397
Dibromomethane	ND	0.0019	0.038		mg/Kg	1	9/1/2017 12:31:17 PM	B45397
1,2-Dichlorobenzene	ND	0.0019	0.038		mg/Kg	1	9/1/2017 12:31:17 PM	B45397
1,3-Dichlorobenzene	ND	0.0034	0.038		mg/Kg	1	9/1/2017 12:31:17 PM	B45397
1,4-Dichlorobenzene	ND	0.0042	0.038		mg/Kg	1	9/1/2017 12:31:17 PM	B45397
Dichlorodifluoromethane	ND	0.016	0.038		mg/Kg	1	9/1/2017 12:31:17 PM	B45397
1,1-Dichloroethane	ND	0.015	0.038		mg/Kg	1	9/1/2017 12:31:17 PM	B45397
1,1-Dichloroethene	ND	0.015	0.038		mg/Kg	1	9/1/2017 12:31:17 PM	B45397
1,2-Dichloropropane	ND	0.0024	0.038		mg/Kg	1	9/1/2017 12:31:17 PM	B45397
1,3-Dichloropropane	ND	0.0094	0.038		mg/Kg	1	9/1/2017 12:31:17 PM	B45397
2,2-Dichloropropane	ND	0.0043	0.076		mg/Kg	1	9/1/2017 12:31:17 PM	B45397
1,1-Dichloropropene	ND	0.0043	0.076		mg/Kg	1	9/1/2017 12:31:17 PM	B45397
Hexachlorobutadiene	ND	0.0095	0.076		mg/Kg	1	9/1/2017 12:31:17 PM	B45397
2-Hexanone	ND	0.0074	0.38		mg/Kg	1	9/1/2017 12:31:17 PM	B45397
Isopropylbenzene	ND	0.0026	0.038		mg/Kg	1	9/1/2017 12:31:17 PM	B45397
4-Isopropyltoluene	ND	0.0029	0.038		mg/Kg	1	9/1/2017 12:31:17 PM	B45397
4-Methyl-2-pentanone	ND	0.0081	0.38		mg/Kg	1	9/1/2017 12:31:17 PM	B45397
Methylene chloride	ND	0.015	0.11		mg/Kg	1	9/1/2017 12:31:17 PM	B45397
n-Butylbenzene	ND	0.0034	0.11		mg/Kg	1	9/1/2017 12:31:17 PM	B45397
n-Propylbenzene	ND	0.0024	0.038		mg/Kg	1	9/1/2017 12:31:17 PM	B45397
sec-Butylbenzene	ND	0.0039	0.038		mg/Kg	1	9/1/2017 12:31:17 PM	B45397
Styrene	ND	0.0066	0.038		mg/Kg	1	9/1/2017 12:31:17 PM	B45397
tert-Butylbenzene	ND	0.0031	0.038		mg/Kg	1	9/1/2017 12:31:17 PM	B45397
1,1,1,2-Tetrachloroethane	ND	0.0043	0.038		mg/Kg	1	9/1/2017 12:31:17 PM	B45397
1,1,2,2-Tetrachloroethane	ND	0.011	0.038		mg/Kg	1	9/1/2017 12:31:17 PM	B45397
Tetrachloroethene (PCE)	ND	0.0030	0.038		mg/Kg	1	9/1/2017 12:31:17 PM	B45397
trans-1,2-DCE	ND	0.015	0.038		mg/Kg	1	9/1/2017 12:31:17 PM	B45397
trans-1,3-Dichloropropene	ND	0.0045	0.038		mg/Kg	1	9/1/2017 12:31:17 PM	B45397
1,2,3-Trichlorobenzene	ND	0.0035	0.076		mg/Kg	1	9/1/2017 12:31:17 PM	B45397
1,2,4-Trichlorobenzene	ND	0.0039	0.038		mg/Kg	1	9/1/2017 12:31:17 PM	B45397
1,1,1-Trichloroethane	ND	0.0049	0.038		mg/Kg	1	9/1/2017 12:31:17 PM	B45397
1,1,2-Trichloroethane	ND	0.0040	0.038		mg/Kg	1	9/1/2017 12:31:17 PM	B45397
Trichloroethene (TCE)	ND	0.0046	0.038		mg/Kg	1	9/1/2017 12:31:17 PM	B45397
Trichlorofluoromethane	ND	0.0057	0.038		mg/Kg	1	9/1/2017 12:31:17 PM	B45397
1,2,3-Trichloropropane	ND	0.019	0.076		mg/Kg	1	9/1/2017 12:31:17 PM	B45397
Vinyl chloride	ND	0.0032	0.038		mg/Kg	1	9/1/2017 12:31:17 PM	B45397

Refer to the QC Summary report and sample login checklist for flagged QC data and preservation information.

Qualifiers: * Value exceeds Maximum Contaminant Level.

- D Sample Diluted Due to Matrix
- H Holding times for preparation or analysis exceeded
- ND Not Detected at the Reporting Limit
- PQL Practical Quanitative Limit
- S % Recovery outside of range due to dilution or matrix
- B Analyte detected in the associated Method Blank
- E Value above quantitation range
- J Analyte detected below quantitation limits
- P Sample pH Not In Range
- RL Reporting Detection Limit
- W Sample container temperature is out of limit as specified

Page 19 of 40

Date Reported: 9/11/2017

Hall Environmental Analysis Laboratory, Inc.

CLIENT: Western Refining Southwest, Gallup

Client Sample ID: T-35-4

Project: T-35 Soil Clean Up Confirmation Collection Date: 8/30/2017 1:20:00 PM 1708H80-004 Lab ID: Matrix: MEOH (SOIL) Received Date: 8/31/2017 2:15:00 PM

Analyses	Result	MDL	PQL	Qual	Units	DF	Date Analyzed	Batch ID
EPA METHOD 8260B: VOLATILES							Analyst: DJF	
Xylenes, Total	ND	0.012	0.076		mg/Kg	1	9/1/2017 12:31:17 PM	B45397
Surr: Dibromofluoromethane	115		70-130		%Rec	1	9/1/2017 12:31:17 PM	B45397
Surr: 1,2-Dichloroethane-d4	117		70-130		%Rec	1	9/1/2017 12:31:17 PM	B45397
Surr: Toluene-d8	95.2		70-130		%Rec	1	9/1/2017 12:31:17 PM	B45397
Surr: 4-Bromofluorobenzene	89.5		70-130		%Rec	1	9/1/2017 12:31:17 PM	B45397
EPA METHOD 8015D MOD: GASOLII	NE RANGE						Analyst: DJF	
Gasoline Range Organics (GRO)	ND	0.72	3.8		mg/Kg	1	9/1/2017 12:31:17 PM	C45397
Surr: BFB	95.5	0	70-130		%Rec	1	9/1/2017 12:31:17 PM	C45397

Refer to the QC Summary report and sample login checklist for flagged QC data and preservation information.

Qualifiers: Value exceeds Maximum Contaminant Level. В Analyte detected in the associated Method Blank D Sample Diluted Due to Matrix Ε Value above quantitation range Η Holding times for preparation or analysis exceeded J Analyte detected below quantitation limits ND Not Detected at the Reporting Limit P Sample pH Not In Range PQL Practical Quanitative Limit RL

Page 20 of 40

% Recovery outside of range due to dilution or matrix

Reporting Detection Limit

Sample container temperature is out of limit as specified

Hall Environmental Analysis Laboratory, Inc.

Date Reported: 9/11/2017

CLIENT: Western Refining Southwest, Gallup Client Sample ID: T-35-5

Project: T-35 Soil Clean Up Confirmation
 Collection Date: 8/30/2017 1:25:00 PM

 Lab ID: 1708H80-005
 Matrix: MEOH (SOIL)
 Received Date: 8/31/2017 2:15:00 PM

Analyses	Result	MDL	PQL	Qual	Units	DF	Date Analyzed	Batch ID
EPA METHOD 8015M/D: DIESEL RANGE	ORGANICS						Analyst: TOM	
Diesel Range Organics (DRO)	46	1.6	10		mg/Kg	1	9/6/2017 10:18:59 AM	33675
Motor Oil Range Organics (MRO)	380	50	50		mg/Kg	1	9/6/2017 10:18:59 AM	33675
Surr: DNOP	111	0	70-130		%Rec	1	9/6/2017 10:18:59 AM	33675
EPA METHOD 7471: MERCURY							Analyst: ELS	
Mercury	0.0071	0.0064	0.032	J	mg/Kg	1	9/7/2017 9:51:05 AM	33741
EPA METHOD 6010B: SOIL METALS							Analyst: MED	
Arsenic	ND	12	12		mg/Kg	5	9/7/2017 9:03:34 AM	33667
Barium	170	0.071	0.099		mg/Kg	1	9/5/2017 1:29:42 PM	33667
Cadmium	ND	0.063	0.099		mg/Kg	1	9/5/2017 1:29:42 PM	33667
Chromium	6.4	0.094	0.30		mg/Kg	1	9/5/2017 1:29:42 PM	33667
Lead	14	0.17	0.25		mg/Kg	1	9/5/2017 1:29:42 PM	33667
Selenium	ND	1.8	2.5		mg/Kg	1	9/5/2017 1:29:42 PM	33667
Silver	ND	0.062	0.25		mg/Kg	1	9/5/2017 1:29:42 PM	33667
EPA METHOD 8270C: SEMIVOLATILES							Analyst: DAM	
Acenaphthene	ND	1.6	2.0	D	mg/Kg	1	9/7/2017 1:57:11 PM	33676
Acenaphthylene	ND	1.8	2.0	D	mg/Kg	1	9/7/2017 1:57:11 PM	33676
Aniline	ND	1.1	2.0	D	mg/Kg	1	9/7/2017 1:57:11 PM	33676
Anthracene	ND	1.8	2.0	D	mg/Kg	1	9/7/2017 1:57:11 PM	33676
Azobenzene	ND	1.8	2.0	D	mg/Kg	1	9/7/2017 1:57:11 PM	33676
Benz(a)anthracene	ND	1.7	2.0	D	mg/Kg	1	9/7/2017 1:57:11 PM	33676
Benzo(a)pyrene	ND	1.5	2.0	D	mg/Kg	1	9/7/2017 1:57:11 PM	33676
Benzo(b)fluoranthene	ND	1.9	2.0	D	mg/Kg	1	9/7/2017 1:57:11 PM	33676
Benzo(g,h,i)perylene	ND	1.6	2.0	D	mg/Kg	1	9/7/2017 1:57:11 PM	33676
Benzo(k)fluoranthene	ND	1.5	2.0	D	mg/Kg	1	9/7/2017 1:57:11 PM	33676
Benzoic acid	ND	1.5	4.9	D	mg/Kg	1	9/7/2017 1:57:11 PM	33676
Benzyl alcohol	ND	1.6	2.0	D	mg/Kg	1	9/7/2017 1:57:11 PM	33676
Bis(2-chloroethoxy)methane	ND	1.8	2.0	D	mg/Kg	1	9/7/2017 1:57:11 PM	33676
Bis(2-chloroethyl)ether	ND	1.3	2.0	D	mg/Kg	1	9/7/2017 1:57:11 PM	33676
Bis(2-chloroisopropyl)ether	ND	1.9	2.0	D	mg/Kg	1	9/7/2017 1:57:11 PM	33676
Bis(2-ethylhexyl)phthalate	ND	1.9	4.9	D	mg/Kg	1	9/7/2017 1:57:11 PM	33676
4-Bromophenyl phenyl ether	ND	1.6	2.0	D	mg/Kg	1	9/7/2017 1:57:11 PM	33676
Butyl benzyl phthalate	ND	1.6	2.0	D	mg/Kg	1	9/7/2017 1:57:11 PM	33676
Carbazole	ND	1.5	2.0	D	mg/Kg	1	9/7/2017 1:57:11 PM	33676
4-Chloro-3-methylphenol	ND	1.8	4.9	D	mg/Kg	1	9/7/2017 1:57:11 PM	33676
4-Chloroaniline	ND	1.5	4.9	D	mg/Kg	1	9/7/2017 1:57:11 PM	33676
2-Chloronaphthalene	ND	1.7	2.5	D	mg/Kg	1	9/7/2017 1:57:11 PM	33676
2-Chlorophenol	ND	1.4	2.0	D	mg/Kg	1	9/7/2017 1:57:11 PM	33676
4-Chlorophenyl phenyl ether	ND	1.5	2.0	D	mg/Kg	1	9/7/2017 1:57:11 PM	33676

Refer to the QC Summary report and sample login checklist for flagged QC data and preservation information.

Qualifiers: * Value exceeds Maximum Contaminant Level.

D Sample Diluted Due to Matrix

H Holding times for preparation or analysis exceeded

ND Not Detected at the Reporting Limit

PQL Practical Quanitative Limit

S % Recovery outside of range due to dilution or matrix

B Analyte detected in the associated Method Blank

E Value above quantitation range

J Analyte detected below quantitation limits

P Sample pH Not In Range

RL Reporting Detection Limit

W Sample container temperature is out of limit as specified

Page 21 of 40

Hall Environmental Analysis Laboratory, Inc.

Date Reported: 9/11/2017

CLIENT: Western Refining Southwest, Gallup Client Sample ID: T-35-5

Project: T-35 Soil Clean Up Confirmation
 Collection Date: 8/30/2017 1:25:00 PM

 Lab ID: 1708H80-005
 Matrix: MEOH (SOIL)
 Received Date: 8/31/2017 2:15:00 PM

Analyses	Result	MDL	PQL	Qual	Units	DF	Date Analyzed	Batch ID
EPA METHOD 8270C: SEMIVOLATILES							Analyst: DAM	
Chrysene	ND	1.5	2.0	D	mg/Kg	1	9/7/2017 1:57:11 PM	33676
Di-n-butyl phthalate	ND	1.1	3.9	D	mg/Kg	1	9/7/2017 1:57:11 PM	33676
Di-n-octyl phthalate	ND	1.5	3.9	D	mg/Kg	1	9/7/2017 1:57:11 PM	33676
Dibenz(a,h)anthracene	ND	1.6	2.0	D	mg/Kg	1	9/7/2017 1:57:11 PM	33676
Dibenzofuran	ND	1.7	2.0	D	mg/Kg	1	9/7/2017 1:57:11 PM	33676
1,2-Dichlorobenzene	ND	1.5	2.0	D	mg/Kg	1	9/7/2017 1:57:11 PM	33676
1,3-Dichlorobenzene	ND	1.4	2.0	D	mg/Kg	1	9/7/2017 1:57:11 PM	33676
1,4-Dichlorobenzene	ND	1.6	2.0	D	mg/Kg	1	9/7/2017 1:57:11 PM	33676
3,3´-Dichlorobenzidine	ND	1.4	2.5	D	mg/Kg	1	9/7/2017 1:57:11 PM	33676
Diethyl phthalate	ND	1.7	2.0	D	mg/Kg	1	9/7/2017 1:57:11 PM	33676
Dimethyl phthalate	ND	1.8	2.0	D	mg/Kg	1	9/7/2017 1:57:11 PM	33676
2,4-Dichlorophenol	ND	1.5	3.9	D	mg/Kg	1	9/7/2017 1:57:11 PM	33676
2,4-Dimethylphenol	ND	0.87	2.9	D	mg/Kg	1	9/7/2017 1:57:11 PM	33676
4,6-Dinitro-2-methylphenol	ND	1.5	3.9	D	mg/Kg	1	9/7/2017 1:57:11 PM	33676
2,4-Dinitrophenol	ND	1.2	4.9	D	mg/Kg	1	9/7/2017 1:57:11 PM	33676
2,4-Dinitrotoluene	ND	1.8	4.9	D	mg/Kg	1	9/7/2017 1:57:11 PM	33676
2,6-Dinitrotoluene	ND	1.7	4.9	D	mg/Kg	1	9/7/2017 1:57:11 PM	33676
Fluoranthene	ND	1.6	2.0	D	mg/Kg	1	9/7/2017 1:57:11 PM	33676
Fluorene	ND	1.5	2.0	D	mg/Kg	1	9/7/2017 1:57:11 PM	33676
Hexachlorobenzene	ND	1.8	2.0	D	mg/Kg	1	9/7/2017 1:57:11 PM	33676
Hexachlorobutadiene	ND	1.7	2.0	D	mg/Kg	1	9/7/2017 1:57:11 PM	33676
Hexachlorocyclopentadiene	ND	1.6	2.0	D	mg/Kg	1	9/7/2017 1:57:11 PM	33676
Hexachloroethane	ND	1.4	2.0	D	mg/Kg	1	9/7/2017 1:57:11 PM	33676
Indeno(1,2,3-cd)pyrene	ND	1.6	2.0	D	mg/Kg	1	9/7/2017 1:57:11 PM	33676
Isophorone	ND	1.9	3.9	D	mg/Kg	1	9/7/2017 1:57:11 PM	33676
1-Methylnaphthalene	ND	1.9	2.0	D	mg/Kg	1	9/7/2017 1:57:11 PM	33676
2-Methylnaphthalene	ND	1.6	2.0	D	mg/Kg	1	9/7/2017 1:57:11 PM	33676
2-Methylphenol	ND	1.4	3.9	D	mg/Kg	1	9/7/2017 1:57:11 PM	33676
3+4-Methylphenol	ND	1.3	2.0	D	mg/Kg	1	9/7/2017 1:57:11 PM	33676
N-Nitrosodi-n-propylamine	ND	1.7	2.0	D	mg/Kg	1	9/7/2017 1:57:11 PM	33676
N-Nitrosodiphenylamine	ND	1.9	2.0	D	mg/Kg	1	9/7/2017 1:57:11 PM	33676
Naphthalene	ND	1.8	2.0	D	mg/Kg	1	9/7/2017 1:57:11 PM	33676
2-Nitroaniline	ND	1.8	2.0	D	mg/Kg	1	9/7/2017 1:57:11 PM	33676
3-Nitroaniline	ND	1.7	2.0	D	mg/Kg	1	9/7/2017 1:57:11 PM	33676
4-Nitroaniline	ND	1.7	3.9	D	mg/Kg	1	9/7/2017 1:57:11 PM	33676
Nitrobenzene	ND	1.6	3.9	D	mg/Kg	1	9/7/2017 1:57:11 PM	33676
2-Nitrophenol	ND	1.8	2.0	D	mg/Kg	1	9/7/2017 1:57:11 PM	33676
4-Nitrophenol	ND	1.5	2.5	D	mg/Kg	1	9/7/2017 1:57:11 PM	33676
Pentachlorophenol	ND	1.7	3.9	D	mg/Kg	1	9/7/2017 1:57:11 PM	33676

Refer to the QC Summary report and sample login checklist for flagged QC data and preservation information.

Qualifiers: * Value exceeds Maximum Contaminant Level.

D Sample Diluted Due to Matrix

H Holding times for preparation or analysis exceeded

ND Not Detected at the Reporting Limit

PQL Practical Quanitative Limit

S % Recovery outside of range due to dilution or matrix

B Analyte detected in the associated Method Blank

E Value above quantitation range

J Analyte detected below quantitation limits

P Sample pH Not In Range

RL Reporting Detection Limit

W Sample container temperature is out of limit as specified

Page 22 of 40

Date Reported: 9/11/2017

Hall Environmental Analysis Laboratory, Inc.

CLIENT: Western Refining Southwest, Gallup

Client Sample ID: T-35-5

Project: T-35 Soil Clean Up Confirmation
 Collection Date: 8/30/2017 1:25:00 PM

 Lab ID: 1708H80-005
 Matrix: MEOH (SOIL)
 Received Date: 8/31/2017 2:15:00 PM

Analyses	Result	MDL	PQL	Qual	Units	DF	Date Analyzed	Batch ID
EPA METHOD 8270C: SEMIVOLATILES							Analyst: DAM	
Phenanthrene	ND	1.7	2.0	D	mg/Kg	1	9/7/2017 1:57:11 PM	33676
Phenol	ND	1.4	2.0	D	mg/Kg	1	9/7/2017 1:57:11 PM	33676
Pyrene	ND	1.5	2.0	D	mg/Kg	1	9/7/2017 1:57:11 PM	33676
Pyridine	ND	1.3	3.9	D	mg/Kg	1	9/7/2017 1:57:11 PM	33676
1,2,4-Trichlorobenzene	ND	1.8	2.0	D	mg/Kg	1	9/7/2017 1:57:11 PM	33676
2,4,5-Trichlorophenol	ND	1.4	2.0	D	mg/Kg	1	9/7/2017 1:57:11 PM	33676
2,4,6-Trichlorophenol	ND	1.5	2.0	D	mg/Kg	1	9/7/2017 1:57:11 PM	33676
Surr: 2-Fluorophenol	0	0	23.3-81	SD	%Rec	1	9/7/2017 1:57:11 PM	33676
Surr: Phenol-d5	0	0	19.4-93.6	SD	%Rec	1	9/7/2017 1:57:11 PM	33676
Surr: 2,4,6-Tribromophenol	0	0	31.1-88.7	SD	%Rec	1	9/7/2017 1:57:11 PM	33676
Surr: Nitrobenzene-d5	0		23.7-106	SD	%Rec	1	9/7/2017 1:57:11 PM	33676
Surr: 2-Fluorobiphenyl	0		26.3-107	SD	%Rec	1	9/7/2017 1:57:11 PM	33676
Surr: 4-Terphenyl-d14	0		32.5-80.1	SD	%Rec	1	9/7/2017 1:57:11 PM	33676
EPA METHOD 8260B: VOLATILES							Analyst: DJF	
Benzene	ND	0.0035	0.018		mg/Kg	1	9/1/2017 1:00:07 PM	B45397
Toluene	ND	0.0029	0.036		mg/Kg	1	9/1/2017 1:00:07 PM	B45397
Ethylbenzene	ND	0.0025	0.036		mg/Kg	1	9/1/2017 1:00:07 PM	B45397
Methyl tert-butyl ether (MTBE)	ND	0.0054	0.036		mg/Kg	1	9/1/2017 1:00:07 PM	B45397
1,2,4-Trimethylbenzene	ND	0.0031	0.036		mg/Kg	1	9/1/2017 1:00:07 PM	B45397
1,3,5-Trimethylbenzene	ND	0.0022	0.036		mg/Kg	1	9/1/2017 1:00:07 PM	B45397
1,2-Dichloroethane (EDC)	ND	0.0037	0.036		mg/Kg	1	9/1/2017 1:00:07 PM	B45397
1,2-Dibromoethane (EDB)	ND	0.0045	0.036		mg/Kg	1	9/1/2017 1:00:07 PM	B45397
Naphthalene	ND	0.0036	0.071		mg/Kg	1	9/1/2017 1:00:07 PM	B45397
1-Methylnaphthalene	ND	0.0025	0.14		mg/Kg	1	9/1/2017 1:00:07 PM	B45397
2-Methylnaphthalene	ND	0.0029	0.14		mg/Kg	1	9/1/2017 1:00:07 PM	B45397
Acetone	ND	0.039	0.53		mg/Kg	1	9/1/2017 1:00:07 PM	B45397
Bromobenzene	ND	0.0026	0.036		mg/Kg	1	9/1/2017 1:00:07 PM	B45397
Bromodichloromethane	ND	0.0046	0.036		mg/Kg	1	9/1/2017 1:00:07 PM	B45397
Bromoform	ND	0.0087	0.036		mg/Kg	1	9/1/2017 1:00:07 PM	B45397
Bromomethane	ND	0.0061	0.11		mg/Kg	1	9/1/2017 1:00:07 PM	B45397
2-Butanone	ND	0.021	0.36		mg/Kg	1	9/1/2017 1:00:07 PM	B45397
Carbon disulfide	ND	0.0042	0.36		mg/Kg	1	9/1/2017 1:00:07 PM	B45397
Carbon tetrachloride	ND	0.0035	0.036		mg/Kg	1	9/1/2017 1:00:07 PM	B45397
Chlorobenzene	ND	0.0021	0.036		mg/Kg	1	9/1/2017 1:00:07 PM	B45397
Chloroethane	ND	0.012	0.071		mg/Kg	1	9/1/2017 1:00:07 PM	B45397
Chloroform	ND	0.0021	0.036		mg/Kg	1	9/1/2017 1:00:07 PM	B45397
Chloromethane	ND	0.0075	0.11		mg/Kg	1	9/1/2017 1:00:07 PM	B45397
2-Chlorotoluene	ND	0.0028	0.036		mg/Kg	1	9/1/2017 1:00:07 PM	B45397
4-Chlorotoluene	ND	0.0032	0.036		mg/Kg	1	9/1/2017 1:00:07 PM	B45397

Refer to the QC Summary report and sample login checklist for flagged QC data and preservation information.

Qualifiers: * Value exceeds Maximum Contaminant Level.

- D Sample Diluted Due to Matrix
- H Holding times for preparation or analysis exceeded
- ND Not Detected at the Reporting Limit
- PQL Practical Quanitative Limit
- S % Recovery outside of range due to dilution or matrix
- B Analyte detected in the associated Method Blank
- E Value above quantitation range
- J Analyte detected below quantitation limits
- P Sample pH Not In Range
- RL Reporting Detection Limit
- W Sample container temperature is out of limit as specified

Page 23 of 40

Date Reported: 9/11/2017

Hall Environmental Analysis Laboratory, Inc.

CLIENT: Western Refining Southwest, Gallup

Client Sample ID: T-35-5

Project: T-35 Soil Clean Up Confirmation
 Collection Date: 8/30/2017 1:25:00 PM

 Lab ID: 1708H80-005
 Matrix: MEOH (SOIL)
 Received Date: 8/31/2017 2:15:00 PM

Analyses	Result	MDL	PQL	Qual	Units	DF	Date Analyzed	Batch ID
EPA METHOD 8260B: VOLATILES							Analyst: DJF	
cis-1,2-DCE	ND	0.0045	0.036		mg/Kg	1	9/1/2017 1:00:07 PM	B45397
cis-1,3-Dichloropropene	ND	0.0027	0.036		mg/Kg	1	9/1/2017 1:00:07 PM	B45397
1,2-Dibromo-3-chloropropane	ND	0.0049	0.071		mg/Kg	1	9/1/2017 1:00:07 PM	B45397
Dibromochloromethane	ND	0.0030	0.036		mg/Kg	1	9/1/2017 1:00:07 PM	B45397
Dibromomethane	ND	0.0017	0.036		mg/Kg	1	9/1/2017 1:00:07 PM	B45397
1,2-Dichlorobenzene	ND	0.0018	0.036		mg/Kg	1	9/1/2017 1:00:07 PM	B45397
1,3-Dichlorobenzene	ND	0.0031	0.036		mg/Kg	1	9/1/2017 1:00:07 PM	B45397
1,4-Dichlorobenzene	ND	0.0039	0.036		mg/Kg	1	9/1/2017 1:00:07 PM	B45397
Dichlorodifluoromethane	ND	0.015	0.036		mg/Kg	1	9/1/2017 1:00:07 PM	B45397
1,1-Dichloroethane	ND	0.014	0.036		mg/Kg	1	9/1/2017 1:00:07 PM	B45397
1,1-Dichloroethene	ND	0.014	0.036		mg/Kg	1	9/1/2017 1:00:07 PM	B45397
1,2-Dichloropropane	ND	0.0022	0.036		mg/Kg	1	9/1/2017 1:00:07 PM	B45397
1,3-Dichloropropane	ND	0.0088	0.036		mg/Kg	1	9/1/2017 1:00:07 PM	B45397
2,2-Dichloropropane	ND	0.0040	0.071		mg/Kg	1	9/1/2017 1:00:07 PM	B45397
1,1-Dichloropropene	ND	0.0040	0.071		mg/Kg	1	9/1/2017 1:00:07 PM	B45397
Hexachlorobutadiene	ND	0.0088	0.071		mg/Kg	1	9/1/2017 1:00:07 PM	B45397
2-Hexanone	ND	0.0069	0.36		mg/Kg	1	9/1/2017 1:00:07 PM	B45397
Isopropylbenzene	ND	0.0024	0.036		mg/Kg	1	9/1/2017 1:00:07 PM	B45397
4-Isopropyltoluene	ND	0.0027	0.036		mg/Kg	1	9/1/2017 1:00:07 PM	B45397
4-Methyl-2-pentanone	ND	0.0076	0.36		mg/Kg	1	9/1/2017 1:00:07 PM	B45397
Methylene chloride	ND	0.014	0.11		mg/Kg	1	9/1/2017 1:00:07 PM	B45397
n-Butylbenzene	ND	0.0032	0.11		mg/Kg	1	9/1/2017 1:00:07 PM	B45397
n-Propylbenzene	ND	0.0022	0.036		mg/Kg	1	9/1/2017 1:00:07 PM	B45397
sec-Butylbenzene	ND	0.0037	0.036		mg/Kg	1	9/1/2017 1:00:07 PM	B45397
Styrene	ND	0.0062	0.036		mg/Kg	1	9/1/2017 1:00:07 PM	B45397
tert-Butylbenzene	ND	0.0029	0.036		mg/Kg	1	9/1/2017 1:00:07 PM	B45397
1,1,1,2-Tetrachloroethane	ND	0.0040	0.036		mg/Kg	1	9/1/2017 1:00:07 PM	B45397
1,1,2,2-Tetrachloroethane	ND	0.010	0.036		mg/Kg	1	9/1/2017 1:00:07 PM	B45397
Tetrachloroethene (PCE)	ND	0.0028	0.036		mg/Kg	1	9/1/2017 1:00:07 PM	B45397
trans-1,2-DCE	ND	0.014	0.036		mg/Kg	1	9/1/2017 1:00:07 PM	B45397
trans-1,3-Dichloropropene	ND	0.0042	0.036		mg/Kg	1	9/1/2017 1:00:07 PM	B45397
1,2,3-Trichlorobenzene	ND	0.0032	0.071		mg/Kg	1	9/1/2017 1:00:07 PM	B45397
1,2,4-Trichlorobenzene	ND	0.0036	0.036		mg/Kg	1	9/1/2017 1:00:07 PM	B45397
1,1,1-Trichloroethane	ND	0.0046	0.036		mg/Kg	1	9/1/2017 1:00:07 PM	B45397
1,1,2-Trichloroethane	ND	0.0038	0.036		mg/Kg	1	9/1/2017 1:00:07 PM	B45397
Trichloroethene (TCE)	ND	0.0043	0.036		mg/Kg	1	9/1/2017 1:00:07 PM	B45397
Trichlorofluoromethane	ND	0.0053	0.036		mg/Kg	1	9/1/2017 1:00:07 PM	B45397
1,2,3-Trichloropropane	ND	0.018	0.071		mg/Kg	1	9/1/2017 1:00:07 PM	B45397
Vinyl chloride	ND	0.0030	0.036		mg/Kg	1	9/1/2017 1:00:07 PM	B45397

Refer to the QC Summary report and sample login checklist for flagged QC data and preservation information.

Qualifiers: * Value exceeds Maximum Contaminant Level.

D Sample Diluted Due to Matrix

H Holding times for preparation or analysis exceeded

ND Not Detected at the Reporting Limit

PQL Practical Quanitative Limit

S % Recovery outside of range due to dilution or matrix

B Analyte detected in the associated Method Blank

E Value above quantitation range

J Analyte detected below quantitation limits

P Sample pH Not In Range

RL Reporting Detection Limit

W Sample container temperature is out of limit as specified

Page 24 of 40

Hall Environmental Analysis Laboratory, Inc.

Date Reported: 9/11/2017

CLIENT: Western Refining Southwest, Gallup Client Sample ID: T-35-5

Project: T-35 Soil Clean Up Confirmation
 Collection Date: 8/30/2017 1:25:00 PM

 Lab ID: 1708H80-005
 Matrix: MEOH (SOIL)
 Received Date: 8/31/2017 2:15:00 PM

Analyses	Result	MDL	PQL	Qual	Units	DF	Date Analyzed	Batch ID
EPA METHOD 8260B: VOLATILES							Analyst: DJF	
Xylenes, Total	ND	0.011	0.071		mg/Kg	1	9/1/2017 1:00:07 PM	B45397
Surr: Dibromofluoromethane	111		70-130		%Rec	1	9/1/2017 1:00:07 PM	B45397
Surr: 1,2-Dichloroethane-d4	111		70-130		%Rec	1	9/1/2017 1:00:07 PM	B45397
Surr: Toluene-d8	91.7		70-130		%Rec	1	9/1/2017 1:00:07 PM	B45397
Surr: 4-Bromofluorobenzene	88.2		70-130		%Rec	1	9/1/2017 1:00:07 PM	B45397
EPA METHOD 8015D MOD: GASOLINE	RANGE						Analyst: DJF	
Gasoline Range Organics (GRO)	ND	0.67	3.6		mg/Kg	1	9/1/2017 1:00:07 PM	C45397
Surr: BFB	91.0	0	70-130		%Rec	1	9/1/2017 1:00:07 PM	C45397

Refer to the QC Summary report and sample login checklist for flagged QC data and preservation information.

Qualifiers:

- Value exceeds Maximum Contaminant Level.
- D Sample Diluted Due to Matrix
- H Holding times for preparation or analysis exceeded
- ND Not Detected at the Reporting Limit
- PQL Practical Quanitative Limit
- S % Recovery outside of range due to dilution or matrix
- B Analyte detected in the associated Method Blank
- E Value above quantitation range
- J Analyte detected below quantitation limits
- P Sample pH Not In Range
- RL Reporting Detection Limit
- W Sample container temperature is out of limit as specified

Page 25 of 40

Date Reported: 9/11/2017

Hall Environmental Analysis Laboratory, Inc.

CLIENT: Western Refining Southwest, Gallup

Client Sample ID: T-35-6

Project: T-35 Soil Clean Up Confirmation
 Collection Date: 8/30/2017 1:30:00 PM

 Lab ID: 1708H80-006
 Matrix: MEOH (SOIL)
 Received Date: 8/31/2017 2:15:00 PM

Analyses	Result	MDL	PQL	Qual	Units	DF	Date Analyzed	Batch ID
EPA METHOD 8015M/D: DIESEL RANGE	ORGANICS						Analyst: TOM	
Diesel Range Organics (DRO)	2800	16	98		mg/Kg	10	9/5/2017 5:59:43 PM	33675
Motor Oil Range Organics (MRO)	1400	490	490		mg/Kg	10	9/5/2017 5:59:43 PM	33675
Surr: DNOP	0	0	70-130	S	%Rec	10	9/5/2017 5:59:43 PM	33675
EPA METHOD 7471: MERCURY							Analyst: ELS	
Mercury	ND	0.0065	0.032		mg/Kg	1	9/7/2017 9:52:49 AM	33741
EPA METHOD 6010B: SOIL METALS							Analyst: MED	
Arsenic	ND	12	12		mg/Kg	5	9/7/2017 9:04:47 AM	33667
Barium	72	0.070	0.098		mg/Kg	1	9/5/2017 1:31:33 PM	33667
Cadmium	ND	0.062	0.098		mg/Kg	1	9/5/2017 1:31:33 PM	33667
Chromium	4.8	0.093	0.29		mg/Kg	1	9/5/2017 1:31:33 PM	33667
Lead	0.51	0.17	0.25		mg/Kg	1	9/5/2017 1:31:33 PM	33667
Selenium	ND	1.8	2.5		mg/Kg	1	9/5/2017 1:31:33 PM	33667
Silver	ND	0.061	0.25		mg/Kg	1	9/5/2017 1:31:33 PM	33667
EPA METHOD 8270C: SEMIVOLATILES							Analyst: DAM	
Acenaphthene	ND	1.6	2.0	D	mg/Kg	1	9/7/2017 2:25:28 PM	33676
Acenaphthylene	ND	1.8	2.0	D	mg/Kg	1	9/7/2017 2:25:28 PM	33676
Aniline	ND	1.1	2.0	D	mg/Kg	1	9/7/2017 2:25:28 PM	33676
Anthracene	ND	1.8	2.0	D	mg/Kg	1	9/7/2017 2:25:28 PM	33676
Azobenzene	ND	1.8	2.0	D	mg/Kg	1	9/7/2017 2:25:28 PM	33676
Benz(a)anthracene	ND	1.7	2.0	D	mg/Kg	1	9/7/2017 2:25:28 PM	33676
Benzo(a)pyrene	ND	1.6	2.0	D	mg/Kg	1	9/7/2017 2:25:28 PM	33676
Benzo(b)fluoranthene	ND	1.9	2.0	D	mg/Kg	1	9/7/2017 2:25:28 PM	33676
Benzo(g,h,i)perylene	ND	1.6	2.0	D	mg/Kg	1	9/7/2017 2:25:28 PM	33676
Benzo(k)fluoranthene	ND	1.5	2.0	D	mg/Kg	1	9/7/2017 2:25:28 PM	33676
Benzoic acid	ND	1.5	5.0	D	mg/Kg	1	9/7/2017 2:25:28 PM	33676
Benzyl alcohol	ND	1.7	2.0	D	mg/Kg	1	9/7/2017 2:25:28 PM	33676
Bis(2-chloroethoxy)methane	ND	1.8	2.0	D	mg/Kg	1	9/7/2017 2:25:28 PM	33676
Bis(2-chloroethyl)ether	ND	1.3	2.0	D	mg/Kg	1	9/7/2017 2:25:28 PM	33676
Bis(2-chloroisopropyl)ether	ND	2.0	2.0	D	mg/Kg	1	9/7/2017 2:25:28 PM	33676
Bis(2-ethylhexyl)phthalate	ND	1.9	5.0	D	mg/Kg	1	9/7/2017 2:25:28 PM	33676
4-Bromophenyl phenyl ether	ND	1.6	2.0	D	mg/Kg	1	9/7/2017 2:25:28 PM	33676
Butyl benzyl phthalate	ND	1.6	2.0	D	mg/Kg	1	9/7/2017 2:25:28 PM	33676
Carbazole	ND	1.6	2.0	D	mg/Kg	1	9/7/2017 2:25:28 PM	33676
4-Chloro-3-methylphenol	ND	1.8	5.0	D	mg/Kg	1	9/7/2017 2:25:28 PM	33676
4-Chloroaniline	ND	1.5	5.0	D	mg/Kg	1	9/7/2017 2:25:28 PM	33676
2-Chloronaphthalene	ND	1.8	2.5	D	mg/Kg	1	9/7/2017 2:25:28 PM	33676
2-Chlorophenol	ND	1.4	2.0	D	mg/Kg	1	9/7/2017 2:25:28 PM	33676
4-Chlorophenyl phenyl ether	ND	1.5	2.0	D	mg/Kg	1	9/7/2017 2:25:28 PM	33676

Refer to the QC Summary report and sample login checklist for flagged QC data and preservation information.

Qualifiers: * Value exceeds Maximum Contaminant Level.

D Sample Diluted Due to Matrix

H Holding times for preparation or analysis exceeded

ND Not Detected at the Reporting Limit

PQL Practical Quanitative Limit

S % Recovery outside of range due to dilution or matrix

B Analyte detected in the associated Method Blank

E Value above quantitation range

J Analyte detected below quantitation limits

P Sample pH Not In Range

RL Reporting Detection Limit

W Sample container temperature is out of limit as specified

Page 26 of 40

Hall Environmental Analysis Laboratory, Inc.

Date Reported: 9/11/2017

CLIENT: Western Refining Southwest, Gallup Client Sample ID: T-35-6

Project: T-35 Soil Clean Up Confirmation
 Collection Date: 8/30/2017 1:30:00 PM

 Lab ID: 1708H80-006
 Matrix: MEOH (SOIL)
 Received Date: 8/31/2017 2:15:00 PM

Analyses	Result	MDL	PQL	Qual	Units	DF	Date Analyzed	Batch ID
EPA METHOD 8270C: SEMIVOLATILES							Analyst: DAM	
Chrysene	ND	1.5	2.0	D	mg/Kg	1	9/7/2017 2:25:28 PM	33676
Di-n-butyl phthalate	ND	1.1	4.0	D	mg/Kg	1	9/7/2017 2:25:28 PM	33676
Di-n-octyl phthalate	ND	1.5	4.0	D	mg/Kg	1	9/7/2017 2:25:28 PM	33676
Dibenz(a,h)anthracene	ND	1.6	2.0	D	mg/Kg	1	9/7/2017 2:25:28 PM	33676
Dibenzofuran	ND	1.7	2.0	D	mg/Kg	1	9/7/2017 2:25:28 PM	33676
1,2-Dichlorobenzene	ND	1.5	2.0	D	mg/Kg	1	9/7/2017 2:25:28 PM	33676
1,3-Dichlorobenzene	ND	1.4	2.0	D	mg/Kg	1	9/7/2017 2:25:28 PM	33676
1,4-Dichlorobenzene	ND	1.6	2.0	D	mg/Kg	1	9/7/2017 2:25:28 PM	33676
3,3´-Dichlorobenzidine	ND	1.5	2.5	D	mg/Kg	1	9/7/2017 2:25:28 PM	33676
Diethyl phthalate	ND	1.7	2.0	D	mg/Kg	1	9/7/2017 2:25:28 PM	33676
Dimethyl phthalate	ND	1.9	2.0	D	mg/Kg	1	9/7/2017 2:25:28 PM	33676
2,4-Dichlorophenol	ND	1.6	4.0	D	mg/Kg	1	9/7/2017 2:25:28 PM	33676
2,4-Dimethylphenol	ND	0.88	3.0	D	mg/Kg	1	9/7/2017 2:25:28 PM	33676
4,6-Dinitro-2-methylphenol	ND	1.5	4.0	D	mg/Kg	1	9/7/2017 2:25:28 PM	33676
2,4-Dinitrophenol	ND	1.2	5.0	D	mg/Kg	1	9/7/2017 2:25:28 PM	33676
2,4-Dinitrotoluene	ND	1.8	5.0	D	mg/Kg	1	9/7/2017 2:25:28 PM	33676
2,6-Dinitrotoluene	ND	1.7	5.0	D	mg/Kg	1	9/7/2017 2:25:28 PM	33676
Fluoranthene	ND	1.7	2.0	D	mg/Kg	1	9/7/2017 2:25:28 PM	33676
Fluorene	ND	1.5	2.0	D	mg/Kg	1	9/7/2017 2:25:28 PM	33676
Hexachlorobenzene	ND	1.8	2.0	D	mg/Kg	1	9/7/2017 2:25:28 PM	33676
Hexachlorobutadiene	ND	1.7	2.0	D	mg/Kg	1	9/7/2017 2:25:28 PM	33676
Hexachlorocyclopentadiene	ND	1.6	2.0	D	mg/Kg	1	9/7/2017 2:25:28 PM	33676
Hexachloroethane	ND	1.4	2.0	D	mg/Kg	1	9/7/2017 2:25:28 PM	33676
Indeno(1,2,3-cd)pyrene	ND	1.6	2.0	D	mg/Kg	1	9/7/2017 2:25:28 PM	33676
Isophorone	ND	1.9	4.0	D	mg/Kg	1	9/7/2017 2:25:28 PM	33676
1-Methylnaphthalene	ND	1.9	2.0	D	mg/Kg	1	9/7/2017 2:25:28 PM	33676
2-Methylnaphthalene	ND	1.7	2.0	D	mg/Kg	1	9/7/2017 2:25:28 PM	33676
2-Methylphenol	ND	1.5	4.0	D	mg/Kg	1	9/7/2017 2:25:28 PM	33676
3+4-Methylphenol	ND	1.3	2.0	D	mg/Kg	1	9/7/2017 2:25:28 PM	33676
N-Nitrosodi-n-propylamine	ND	1.8	2.0	D	mg/Kg	1	9/7/2017 2:25:28 PM	33676
N-Nitrosodiphenylamine	ND	1.9	2.0	D	mg/Kg	1	9/7/2017 2:25:28 PM	33676
Naphthalene	ND	1.8	2.0	D	mg/Kg	1	9/7/2017 2:25:28 PM	33676
2-Nitroaniline	ND	1.8	2.0	D	mg/Kg	1	9/7/2017 2:25:28 PM	33676
3-Nitroaniline	ND	1.8	2.0	D	mg/Kg	1	9/7/2017 2:25:28 PM	33676
4-Nitroaniline	ND	1.7	4.0	D	mg/Kg	1	9/7/2017 2:25:28 PM	33676
Nitrobenzene	ND	1.6	4.0	D	mg/Kg	1	9/7/2017 2:25:28 PM	33676
2-Nitrophenol	ND	1.9	2.0	D	mg/Kg	1	9/7/2017 2:25:28 PM	33676
4-Nitrophenol	ND	1.5	2.5	D	mg/Kg	1	9/7/2017 2:25:28 PM	33676
Pentachlorophenol	ND	1.7	4.0	D	mg/Kg	1	9/7/2017 2:25:28 PM	33676

Refer to the QC Summary report and sample login checklist for flagged QC data and preservation information.

Qualifiers: * Value exceeds Maximum Contaminant Level.

D Sample Diluted Due to Matrix

H Holding times for preparation or analysis exceeded

ND Not Detected at the Reporting Limit

PQL Practical Quanitative Limit

S % Recovery outside of range due to dilution or matrix

B Analyte detected in the associated Method Blank

E Value above quantitation range

J Analyte detected below quantitation limits

P Sample pH Not In Range

RL Reporting Detection Limit

W Sample container temperature is out of limit as specified

Page 27 of 40

Date Reported: 9/11/2017

Hall Environmental Analysis Laboratory, Inc.

CLIENT: Western Refining Southwest, Gallup

Client Sample ID: T-35-6

Project: T-35 Soil Clean Up Confirmation
 Collection Date: 8/30/2017 1:30:00 PM

 Lab ID: 1708H80-006
 Matrix: MEOH (SOIL)
 Received Date: 8/31/2017 2:15:00 PM

Analyses	Result	MDL	PQL	Qual	Units	DF	Date Analyzed	Batch ID
EPA METHOD 8270C: SEMIVOLATILES							Analyst: DAM	
Phenanthrene	ND	1.8	2.0	D	mg/Kg	1	9/7/2017 2:25:28 PM	33676
Phenol	ND	1.4	2.0	D	mg/Kg	1	9/7/2017 2:25:28 PM	33676
Pyrene	ND	1.5	2.0	D	mg/Kg	1	9/7/2017 2:25:28 PM	33676
Pyridine	ND	1.3	4.0	D	mg/Kg	1	9/7/2017 2:25:28 PM	33676
1,2,4-Trichlorobenzene	ND	1.8	2.0	D	mg/Kg	1	9/7/2017 2:25:28 PM	33676
2,4,5-Trichlorophenol	ND	1.5	2.0	D	mg/Kg	1	9/7/2017 2:25:28 PM	33676
2,4,6-Trichlorophenol	ND	1.6	2.0	D	mg/Kg	1	9/7/2017 2:25:28 PM	33676
Surr: 2-Fluorophenol	0	0	23.3-81	SD	%Rec	1	9/7/2017 2:25:28 PM	33676
Surr: Phenol-d5	0	0	19.4-93.6	SD	%Rec	1	9/7/2017 2:25:28 PM	33676
Surr: 2,4,6-Tribromophenol	0	0	31.1-88.7	SD	%Rec	1	9/7/2017 2:25:28 PM	33676
Surr: Nitrobenzene-d5	0		23.7-106	SD	%Rec	1	9/7/2017 2:25:28 PM	33676
Surr: 2-Fluorobiphenyl	0		26.3-107	SD	%Rec	1	9/7/2017 2:25:28 PM	33676
Surr: 4-Terphenyl-d14	0		32.5-80.1	SD	%Rec	1	9/7/2017 2:25:28 PM	33676
EPA METHOD 8260B: VOLATILES							Analyst: DJF	
Benzene	ND	0.0035	0.018		mg/Kg	1	9/1/2017 1:29:13 PM	B45397
Toluene	ND	0.0028	0.035		mg/Kg	1	9/1/2017 1:29:13 PM	B45397
Ethylbenzene	ND	0.0025	0.035		mg/Kg	1	9/1/2017 1:29:13 PM	B45397
Methyl tert-butyl ether (MTBE)	ND	0.0054	0.035		mg/Kg	1	9/1/2017 1:29:13 PM	B45397
1,2,4-Trimethylbenzene	ND	0.0031	0.035		mg/Kg	1	9/1/2017 1:29:13 PM	B45397
1,3,5-Trimethylbenzene	ND	0.0022	0.035		mg/Kg	1	9/1/2017 1:29:13 PM	B45397
1,2-Dichloroethane (EDC)	ND	0.0037	0.035		mg/Kg	1	9/1/2017 1:29:13 PM	B45397
1,2-Dibromoethane (EDB)	ND	0.0045	0.035		mg/Kg	1	9/1/2017 1:29:13 PM	B45397
Naphthalene	ND	0.0036	0.070		mg/Kg	1	9/1/2017 1:29:13 PM	B45397
1-Methylnaphthalene	ND	0.0025	0.14		mg/Kg	1	9/1/2017 1:29:13 PM	B45397
2-Methylnaphthalene	ND	0.0029	0.14		mg/Kg	1	9/1/2017 1:29:13 PM	B45397
Acetone	ND	0.038	0.53		mg/Kg	1	9/1/2017 1:29:13 PM	B45397
Bromobenzene	ND	0.0026	0.035		mg/Kg	1	9/1/2017 1:29:13 PM	B45397
Bromodichloromethane	ND	0.0046	0.035		mg/Kg	1	9/1/2017 1:29:13 PM	B45397
Bromoform	ND	0.0086	0.035		mg/Kg	1	9/1/2017 1:29:13 PM	B45397
Bromomethane	ND	0.0061	0.11		mg/Kg	1	9/1/2017 1:29:13 PM	B45397
2-Butanone	ND	0.021	0.35		mg/Kg	1	9/1/2017 1:29:13 PM	B45397
Carbon disulfide	ND	0.0042	0.35		mg/Kg	1	9/1/2017 1:29:13 PM	B45397
Carbon tetrachloride	ND	0.0035	0.035		mg/Kg	1	9/1/2017 1:29:13 PM	B45397
Chlorobenzene	ND	0.0021	0.035		mg/Kg	1	9/1/2017 1:29:13 PM	B45397
Chloroethane	ND	0.012	0.070		mg/Kg	1	9/1/2017 1:29:13 PM	B45397
Chloroform	ND	0.0021	0.035		mg/Kg	1	9/1/2017 1:29:13 PM	B45397
Chloromethane	ND	0.0074	0.11		mg/Kg	1	9/1/2017 1:29:13 PM	B45397
2-Chlorotoluene	ND	0.0027	0.035		mg/Kg	1	9/1/2017 1:29:13 PM	B45397
4-Chlorotoluene	ND	0.0032	0.035		mg/Kg	1	9/1/2017 1:29:13 PM	B45397

Refer to the QC Summary report and sample login checklist for flagged QC data and preservation information.

Qualifiers: * Value exceeds Maximum Contaminant Level.

- D Sample Diluted Due to Matrix
- H Holding times for preparation or analysis exceeded
- ND Not Detected at the Reporting Limit
- PQL Practical Quanitative Limit
- S % Recovery outside of range due to dilution or matrix
- B Analyte detected in the associated Method Blank
- E Value above quantitation range
- J Analyte detected below quantitation limits
- P Sample pH Not In Range
- RL Reporting Detection Limit
- W Sample container temperature is out of limit as specified

Page 28 of 40

Date Reported: 9/11/2017

Hall Environmental Analysis Laboratory, Inc.

CLIENT: Western Refining Southwest, Gallup Client Sample ID: T-35-6

Project: T-35 Soil Clean Up Confirmation
 Collection Date: 8/30/2017 1:30:00 PM

 Lab ID: 1708H80-006
 Matrix: MEOH (SOIL)
 Received Date: 8/31/2017 2:15:00 PM

Analyses	Result	MDL	PQL	Qual	Units	DF	Date Analyzed	Batch ID
EPA METHOD 8260B: VOLATILES							Analyst: DJF	
cis-1,2-DCE	ND	0.0045	0.035		mg/Kg	1	9/1/2017 1:29:13 PM	B45397
cis-1,3-Dichloropropene	ND	0.0027	0.035		mg/Kg	1	9/1/2017 1:29:13 PM	B45397
1,2-Dibromo-3-chloropropane	ND	0.0048	0.070		mg/Kg	1	9/1/2017 1:29:13 PM	B45397
Dibromochloromethane	ND	0.0030	0.035		mg/Kg	1	9/1/2017 1:29:13 PM	B45397
Dibromomethane	ND	0.0017	0.035		mg/Kg	1	9/1/2017 1:29:13 PM	B45397
1,2-Dichlorobenzene	ND	0.0018	0.035		mg/Kg	1	9/1/2017 1:29:13 PM	B45397
1,3-Dichlorobenzene	ND	0.0031	0.035		mg/Kg	1	9/1/2017 1:29:13 PM	B45397
1,4-Dichlorobenzene	ND	0.0039	0.035		mg/Kg	1	9/1/2017 1:29:13 PM	B45397
Dichlorodifluoromethane	ND	0.014	0.035		mg/Kg	1	9/1/2017 1:29:13 PM	B45397
1,1-Dichloroethane	ND	0.014	0.035		mg/Kg	1	9/1/2017 1:29:13 PM	B45397
1,1-Dichloroethene	ND	0.014	0.035		mg/Kg	1	9/1/2017 1:29:13 PM	B45397
1,2-Dichloropropane	ND	0.0022	0.035		mg/Kg	1	9/1/2017 1:29:13 PM	B45397
1,3-Dichloropropane	ND	0.0087	0.035		mg/Kg	1	9/1/2017 1:29:13 PM	B45397
2,2-Dichloropropane	ND	0.0040	0.070		mg/Kg	1	9/1/2017 1:29:13 PM	B45397
1,1-Dichloropropene	ND	0.0040	0.070		mg/Kg	1	9/1/2017 1:29:13 PM	B45397
Hexachlorobutadiene	ND	0.0087	0.070		mg/Kg	1	9/1/2017 1:29:13 PM	B45397
2-Hexanone	ND	0.0069	0.35		mg/Kg	1	9/1/2017 1:29:13 PM	B45397
Isopropylbenzene	ND	0.0024	0.035		mg/Kg	1	9/1/2017 1:29:13 PM	B45397
4-Isopropyltoluene	ND	0.0027	0.035		mg/Kg	1	9/1/2017 1:29:13 PM	B45397
4-Methyl-2-pentanone	ND	0.0075	0.35		mg/Kg	1	9/1/2017 1:29:13 PM	B45397
Methylene chloride	ND	0.014	0.11		mg/Kg	1	9/1/2017 1:29:13 PM	B45397
n-Butylbenzene	ND	0.0031	0.11		mg/Kg	1	9/1/2017 1:29:13 PM	B45397
n-Propylbenzene	ND	0.0022	0.035		mg/Kg	1	9/1/2017 1:29:13 PM	B45397
sec-Butylbenzene	ND	0.0036	0.035		mg/Kg	1	9/1/2017 1:29:13 PM	B45397
Styrene	ND	0.0061	0.035		mg/Kg	1	9/1/2017 1:29:13 PM	B45397
tert-Butylbenzene	ND	0.0028	0.035		mg/Kg	1	9/1/2017 1:29:13 PM	B45397
1,1,1,2-Tetrachloroethane	ND	0.0040	0.035		mg/Kg	1	9/1/2017 1:29:13 PM	B45397
1,1,2,2-Tetrachloroethane	ND	0.010	0.035		mg/Kg	1	9/1/2017 1:29:13 PM	B45397
Tetrachloroethene (PCE)	ND	0.0028	0.035		mg/Kg	1	9/1/2017 1:29:13 PM	B45397
trans-1,2-DCE	ND	0.014	0.035		mg/Kg	1	9/1/2017 1:29:13 PM	B45397
trans-1,3-Dichloropropene	ND	0.0042	0.035		mg/Kg	1	9/1/2017 1:29:13 PM	B45397
1,2,3-Trichlorobenzene	ND	0.0032	0.070		mg/Kg	1	9/1/2017 1:29:13 PM	B45397
1,2,4-Trichlorobenzene	ND	0.0036	0.035		mg/Kg	1	9/1/2017 1:29:13 PM	B45397
1,1,1-Trichloroethane	ND	0.0046	0.035		mg/Kg	1	9/1/2017 1:29:13 PM	B45397
1,1,2-Trichloroethane	ND	0.0037	0.035		mg/Kg	1	9/1/2017 1:29:13 PM	B45397
Trichloroethene (TCE)	ND	0.0043	0.035		mg/Kg	1	9/1/2017 1:29:13 PM	B45397
Trichlorofluoromethane	ND	0.0053	0.035		mg/Kg	1	9/1/2017 1:29:13 PM	B45397
1,2,3-Trichloropropane	ND	0.018	0.070		mg/Kg	1	9/1/2017 1:29:13 PM	B45397
Vinyl chloride	ND	0.0029	0.035		mg/Kg	1	9/1/2017 1:29:13 PM	B45397

Refer to the QC Summary report and sample login checklist for flagged QC data and preservation information.

Qualifiers: * Value

- Value exceeds Maximum Contaminant Level.
- D Sample Diluted Due to Matrix
- H Holding times for preparation or analysis exceeded
- ND Not Detected at the Reporting Limit
- PQL Practical Quanitative Limit
- S % Recovery outside of range due to dilution or matrix
- B Analyte detected in the associated Method Blank
- E Value above quantitation range
- J Analyte detected below quantitation limits
- P Sample pH Not In Range
- RL Reporting Detection Limit
- W Sample container temperature is out of limit as specified

Page 29 of 40

Hall Environmental Analysis Laboratory, Inc.

Date Reported: 9/11/2017

CLIENT: Western Refining Southwest, Gallup Client Sample ID: T-35-6

Project: T-35 Soil Clean Up Confirmation
 Collection Date: 8/30/2017 1:30:00 PM

 Lab ID: 1708H80-006
 Matrix: MEOH (SOIL)
 Received Date: 8/31/2017 2:15:00 PM

Analyses	Result	MDL	PQL	Qual	Units	DF	Date Analyzed	Batch ID
EPA METHOD 8260B: VOLATILES							Analyst: DJF	
Xylenes, Total	ND	0.011	0.070		mg/Kg	1	9/1/2017 1:29:13 PM	B45397
Surr: Dibromofluoromethane	114		70-130		%Rec	1	9/1/2017 1:29:13 PM	B45397
Surr: 1,2-Dichloroethane-d4	116		70-130		%Rec	1	9/1/2017 1:29:13 PM	B45397
Surr: Toluene-d8	92.8		70-130		%Rec	1	9/1/2017 1:29:13 PM	B45397
Surr: 4-Bromofluorobenzene	89.3		70-130		%Rec	1	9/1/2017 1:29:13 PM	B45397
EPA METHOD 8015D MOD: GASOLINE	RANGE						Analyst: DJF	
Gasoline Range Organics (GRO)	ND	0.66	3.5		mg/Kg	1	9/1/2017 1:29:13 PM	C45397
Surr: BFB	93.8	0	70-130		%Rec	1	9/1/2017 1:29:13 PM	C45397

Refer to the QC Summary report and sample login checklist for flagged QC data and preservation information.

Qualifiers:

- Value exceeds Maximum Contaminant Level.
- D Sample Diluted Due to Matrix
- H Holding times for preparation or analysis exceeded
- ND Not Detected at the Reporting Limit
- PQL Practical Quanitative Limit
- S % Recovery outside of range due to dilution or matrix
- B Analyte detected in the associated Method Blank
- E Value above quantitation range
- J Analyte detected below quantitation limits
- P Sample pH Not In Range
- RL Reporting Detection Limit
- W Sample container temperature is out of limit as specified

Page 30 of 40

Hall Environmental Analysis Laboratory, Inc.

WO#: **1708H80**

11-Sep-17

Client: Western Refining Southwest, Gallup
Project: T-35 Soil Clean Up Confirmation

Sample ID LCS-33693	SampType: LCS TestCode: EPA Method 8015M/D: Diesel Range Organics						
Client ID: LCSS	Batch ID: 33693	RunNo: 45403					
Prep Date: 9/5/2017	Analysis Date: 9/5/2017	SeqNo: 1438552 Units: %Rec					
Analyte	Result PQL SPK value	e SPK Ref Val %REC LowLimit	HighLimit %RPD RPDLimit Qu	ual			
Surr: DNOP	5.0 5.00	99.3 70	130				

Sample ID MB-33693	SampType	e: MBLK	TestCode: EPA Method 8015M/D: Diesel Range Organics							
Client ID: PBS	Batch ID	33693	R	RunNo: 4	5403					
Prep Date: 9/5/2017	Analysis Date	9/5/2017	SeqNo: 1438553 Units: %Rec							
Analyte	Result P	QL SPK value	SPK Ref Val	%REC	LowLimit	HighLimit	%RPD	RPDLimit	Qual	
Surr: DNOP	11	10.00		108	70	130		•	•	

Sample ID LCS-33675	SampT	ype: LC	s	Test	TestCode: EPA Method 8015M/D: Diesel Range Organics						
Client ID: LCSS	Batch	ID: 33	675	R	RunNo: 4	5404					
Prep Date: 9/1/2017	Analysis D	ate: 9/	5/2017	S	SeqNo: 1	438556	Units: mg/Kg				
Analyte	Result	PQL	SPK value	SPK Ref Val	%REC	LowLimit	HighLimit	%RPD	RPDLimit	Qual	
Diesel Range Organics (DRO)	46	10	50.00	0	91.4	73.2	114				
Surr: DNOP	3.5		5.000		70.5	70	130				

Sample ID MB-33675	SampT	SampType: MBLK			TestCode: EPA Method 8015M/D: Diesel Range Organics						
Client ID: PBS	Batch	Batch ID: 33675			RunNo: 4	5404					
Prep Date: 9/1/2017	Analysis D	ate: 9/	5/2017	8	SeqNo: 1	438557	Units: mg/K	(g			
Analyte	Result	PQL	SPK value	SPK Ref Val	%REC	LowLimit	HighLimit	%RPD	RPDLimit	Qual	
Diesel Range Organics (DRO)	3.4	10								J	
Motor Oil Range Organics (MRO)	ND	50									
Surr: DNOP	7.5		10.00		75.3	70	130				

Qualifiers:

* Value exceeds Maximum Contaminant Level.

D Sample Diluted Due to Matrix

H Holding times for preparation or analysis exceeded

ND Not Detected at the Reporting Limit

PQL Practical Quanitative Limit

S % Recovery outside of range due to dilution or matrix

B Analyte detected in the associated Method Blank

E Value above quantitation range

J Analyte detected below quantitation limits

Page 31 of 40

P Sample pH Not In Range

RL Reporting Detection Limit

W Sample container temperature is out of limit as specified

Hall Environmental Analysis Laboratory, Inc.

WO#: **1708H80**

11-Sep-17

Client: Western Refining Southwest, Gallup
Project: T-35 Soil Clean Up Confirmation

Sample ID rb SampType: MBLK TestCode: EPA Method 8260B: Volatiles Batch ID: **B45397** Client ID: **PBS** RunNo: 45397 Prep Date: Analysis Date: 9/1/2017 SeqNo: 1438275 Units: mg/Kg Analyte Result **PQL** SPK value SPK Ref Val %REC LowLimit HighLimit %RPD **RPDLimit** Qual Benzene ND 0.025 Toluene ND 0.050 ND Ethylbenzene 0.050 Methyl tert-butyl ether (MTBE) ND 0.050 1,2,4-Trimethylbenzene ND 0.050 1,3,5-Trimethylbenzene ND 0.050 1,2-Dichloroethane (EDC) ND 0.050 1,2-Dibromoethane (EDB) ND 0.050 Naphthalene ND 0.10 ND 1-Methylnaphthalene 0.20 2-Methylnaphthalene ND 0.20 ND 0.75 Acetone ND 0.050 Bromobenzene Bromodichloromethane ND 0.050 ND 0.050 Bromoform Bromomethane ND 0.15 2-Butanone ND 0.50 Carbon disulfide ND 0.50 Carbon tetrachloride ND 0.050 Chlorobenzene ND 0.050 ND Chloroethane 0.10 Chloroform ND 0.050 Chloromethane ND 0.15 2-Chlorotoluene ND 0.050 4-Chlorotoluene ND 0.050 cis-1,2-DCE ND 0.050 cis-1,3-Dichloropropene ND 0.050 1,2-Dibromo-3-chloropropane ND 0.10 Dibromochloromethane ND 0.050 ND Dibromomethane 0.050 ND 0.050 1.2-Dichlorobenzene ND 0.050 1,3-Dichlorobenzene 1.4-Dichlorobenzene ND 0.050 Dichlorodifluoromethane ND 0.050 1,1-Dichloroethane ND 0.050 1,1-Dichloroethene ND 0.050 ND 0.050 1,2-Dichloropropane 1,3-Dichloropropane ND 0.050 2,2-Dichloropropane ND 0.10

Qualifiers:

- * Value exceeds Maximum Contaminant Level.
- D Sample Diluted Due to Matrix
- H Holding times for preparation or analysis exceeded
- ND Not Detected at the Reporting Limit
- PQL Practical Quanitative Limit
- S % Recovery outside of range due to dilution or matrix
- B Analyte detected in the associated Method Blank
- E Value above quantitation range
- J Analyte detected below quantitation limits
- P Sample pH Not In Range
- RL Reporting Detection LimitW Sample container temperature is out of limit as specified

Page 32 of 40

Hall Environmental Analysis Laboratory, Inc.

WO#: 1708H80

11-Sep-17

Client: Western Refining Southwest, Gallup **Project:** T-35 Soil Clean Up Confirmation

Sample ID rb	Samp	Гуре: М	BLK TestCode: EPA Method 8260B: Volatiles							
Client ID: PBS	Batc	h ID: B4	5397	F	RunNo: 4	5397				
Prep Date:	Analysis [Date: 9/	1/2017	\$	SeqNo: 1	438275	Units: mg/k	(g		
Analyte	Result	PQL	SPK value	SPK Ref Val	%REC	LowLimit	HighLimit	%RPD	RPDLimit	Qual
1,1-Dichloropropene	ND	0.10								
Hexachlorobutadiene	ND	0.10								
2-Hexanone	ND	0.50								
Isopropylbenzene	ND	0.050								
4-Isopropyltoluene	ND	0.050								
4-Methyl-2-pentanone	ND	0.50								
Methylene chloride	ND	0.15								
n-Butylbenzene	ND	0.15								
n-Propylbenzene	ND	0.050								
sec-Butylbenzene	ND	0.050								
Styrene	ND	0.050								
tert-Butylbenzene	ND	0.050								
1,1,1,2-Tetrachloroethane	ND	0.050								
1,1,2,2-Tetrachloroethane	ND	0.050								
Tetrachloroethene (PCE)	ND	0.050								
trans-1,2-DCE	ND	0.050								
trans-1,3-Dichloropropene	ND	0.050								
1,2,3-Trichlorobenzene	ND	0.10								
1,2,4-Trichlorobenzene	ND	0.050								
1,1,1-Trichloroethane	ND	0.050								
1,1,2-Trichloroethane	ND	0.050								
Trichloroethene (TCE)	ND	0.050								
Trichlorofluoromethane	ND	0.050								
1,2,3-Trichloropropane	ND	0.10								
Vinyl chloride	ND	0.050								
Xylenes, Total	ND	0.10								
Surr: Dibromofluoromethane	0.55		0.5000		110	70	130			
Surr: 1,2-Dichloroethane-d4	0.57		0.5000		113	70	130			
Surr: Toluene-d8	0.50		0.5000		100	70	130			
Surr: 4-Bromofluorobenzene	0.48		0.5000		95.3	70	130			
Sample ID 100ng Ics	Samp	Гуре: LC	:s	Tes	tCode: E	PA Method	8260B: Vola	tiles		
Client ID: LCSS	Batc	h ID: B4	5397	F	RunNo: 4	5397				
Prep Date:	Analysis [Date: 9/	1/2017	5	SeqNo: 1	438276	Units: mg/k	ίg		
Analyte	Result	PQL	SPK value	SPK Ref Val	%REC	LowLimit	HighLimit	%RPD	RPDLimit	Qual

Qualifiers:

Chlorobenzene

Benzene

Toluene

Value exceeds Maximum Contaminant Level.

Sample Diluted Due to Matrix D

Η Holding times for preparation or analysis exceeded

0.025

0.050

0.050

1.1

0.97

0.93

1.000

1.000

1.000

RL

ND Not Detected at the Reporting Limit

Practical Quanitative Limit **PQL**

% Recovery outside of range due to dilution or matrix

В Analyte detected in the associated Method Blank

70

70

70

130

130

130

E Value above quantitation range

113

96.9

93.4

J Analyte detected below quantitation limits

Reporting Detection Limit

P Sample pH Not In Range

0

0

0

Sample container temperature is out of limit as specified

Page 33 of 40

Hall Environmental Analysis Laboratory, Inc.

WO#: **1708H80**

11-Sep-17

Client: Western Refining Southwest, Gallup
Project: T-35 Soil Clean Up Confirmation

Sample ID 100ng lcs	SampT	ype: LC	s	Tes	tCode: El	tiles				
Client ID: LCSS	Batch	n ID: B4	5397	F	RunNo: 4	5397				
Prep Date:	Analysis D	ate: 9/	1/2017	S	SeqNo: 1	438276	Units: mg/k	(g		
Analyte	Result	PQL	SPK value	SPK Ref Val	%REC	LowLimit	HighLimit	%RPD	RPDLimit	Qual
1,1-Dichloroethene	1.1	0.050	1.000	0	110	68.8	161			
Trichloroethene (TCE)	0.98	0.050	1.000	0	97.9	70	130			
Surr: Dibromofluoromethane	0.52		0.5000		103	70	130			
Surr: 1,2-Dichloroethane-d4	0.53		0.5000		106	70	130			
Surr: Toluene-d8	0.48		0.5000		96.5	70	130			
Surr: 4-Bromofluorobenzene	0.46		0.5000		92.6	70	130			

Sample ID 1708h80-001ams	Samp	Гуре: М	3	Tes	tCode: El	tiles				
Client ID: T-35-1	Batc	h ID: B4	5397	F	RunNo: 4	5397				
Prep Date:	Analysis D	Date: 9/	1/2017	S	SeqNo: 1	438278	Units: mg/k	(g		
Analyte	Result	PQL	SPK value	SPK Ref Val	%REC	LowLimit	HighLimit	%RPD	RPDLimit	Qual
Benzene	0.86	0.020	0.7831	0	110	61.9	146			
Toluene	0.79	0.039	0.7831	0.009225	100	70	130			
Chlorobenzene	0.78	0.039	0.7831	0	99.4	70	130			
1,1-Dichloroethene	0.90	0.039	0.7831	0	114	37.1	170			
Trichloroethene (TCE)	0.78	0.039	0.7831	0	100	49.8	150			
Surr: Dibromofluoromethane	0.40		0.3916		101	70	130			
Surr: 1,2-Dichloroethane-d4	0.39		0.3916		99.6	70	130			
Surr: Toluene-d8	0.38		0.3916		97.9	70	130			
Surr: 4-Bromofluorobenzene	0.39		0.3916		98.5	70	130			

Sample ID 1708h80-001ams	d Samp1	Type: MS	SD	TestCode: EPA Method 8260B: Volatiles						
Client ID: T-35-1	Batcl	h ID: B4	5397	F	RunNo: 4	5397				
Prep Date:	Analysis D	Date: 9/	1/2017	8	SeqNo: 1	438279	Units: mg/k	(g		
Analyte	Result	PQL	SPK value	SPK Ref Val	%REC	LowLimit	HighLimit	%RPD	RPDLimit	Qual
Benzene	0.83	0.020	0.7831	0	106	61.9	146	3.96	20	
Toluene	0.75	0.039	0.7831	0.009225	94.8	70	130	5.30	20	
Chlorobenzene	0.75	0.039	0.7831	0	95.8	70	130	3.70	20	
1,1-Dichloroethene	0.86	0.039	0.7831	0	110	37.1	170	4.28	20	
Trichloroethene (TCE)	0.78	0.039	0.7831	0	100	49.8	150	0.0660	20	
Surr: Dibromofluoromethane	0.39		0.3916		101	70	130	0	0	
Surr: 1,2-Dichloroethane-d4	0.40		0.3916		102	70	130	0	0	
Surr: Toluene-d8	0.38		0.3916		96.5	70	130	0	0	
Surr: 4-Bromofluorobenzene	0.39		0.3916		99.0	70	130	0	0	

Qualifiers:

* Value exceeds Maximum Contaminant Level.

D Sample Diluted Due to Matrix

H Holding times for preparation or analysis exceeded

ND Not Detected at the Reporting Limit

PQL Practical Quanitative Limit

S % Recovery outside of range due to dilution or matrix

B Analyte detected in the associated Method Blank

E Value above quantitation range

J Analyte detected below quantitation limits

P Sample pH Not In Range

RL Reporting Detection Limit

W Sample container temperature is out of limit as specified

Page 34 of 40

Hall Environmental Analysis Laboratory, Inc.

SampType: MBLK

WO#: 1708H80

11-Sep-17

Client: Western Refining Southwest, Gallup **Project:** T-35 Soil Clean Up Confirmation

Sample ID Ics-33676	SampType: LCS TestCode: EPA Method 8270C: Semivolatiles									
Client ID: LCSS	Batch	n ID: 33	676	R	RunNo: 4	5491				
Prep Date: 9/1/2017	Analysis D	oate: 9/	7/2017	S	SeqNo: 1	441765	Units: mg/k	(g		
Analyte	Result	PQL	SPK value	SPK Ref Val	%REC	LowLimit	HighLimit	%RPD	RPDLimit	Qual
Acenaphthene	1.0	0.20	1.670	0	61.8	39.4	110			
4-Chloro-3-methylphenol	1.9	0.50	3.330	0	56.2	41.6	108			
2-Chlorophenol	2.0	0.20	3.330	0	58.6	35	107			
1,4-Dichlorobenzene	1.0	0.20	1.670	0	61.2	31	105			
2,4-Dinitrotoluene	0.87	0.50	1.670	0	52.2	35.6	101			
N-Nitrosodi-n-propylamine	0.75	0.20	1.670	0	44.8	26	100			
4-Nitrophenol	2.1	0.25	3.330	0	61.9	34.1	106			
Pentachlorophenol	1.7	0.40	3.330	0	51.2	35.3	95.4			
Phenol	1.8	0.20	3.330	0	55.4	39.3	96.5			
Pyrene	1.2	0.20	1.670	0	72.2	47.8	95.7			
1,2,4-Trichlorobenzene	1.2	0.20	1.670	0	69.4	36.6	117			
Surr: 2-Fluorophenol	1.8		3.330		54.0	23.3	81			
Surr: Phenol-d5	2.0		3.330		58.9	19.4	93.6			
Surr: 2,4,6-Tribromophenol	2.0		3.330		61.5	31.1	88.7			
Surr: Nitrobenzene-d5	1.2		1.670		71.7	23.7	106			
Surr: 2-Fluorobiphenyl	1.2		1.670		72.8	26.3	107			
Surr: 4-Terphenyl-d14	1.0		1.670		60.3	32.5	80.1			

Sample ID IIID-33676	Samprype. WIBLK			residude. EFA Metriod 6270C. Seriivolatiles							
Client ID: PBS	Batch ID: 33676			F	RunNo: 4						
Prep Date: 9/1/2017	Analysis Date: 9/7/2017		8	SeqNo: 1	441766	Units: mg/Kg					
Analyte	Result	PQL	SPK value	SPK Ref Val	%REC	LowLimit	HighLimit	%RPD	RPDLimit	Qual	
Acenaphthene	ND	0.20									
Acenaphthylene	ND	0.20									
Aniline	ND	0.20									
Anthracene	ND	0.20									
Azobenzene	ND	0.20									
Benz(a)anthracene	ND	0.20									
Benzo(a)pyrene	ND	0.20									
Benzo(b)fluoranthene	ND	0.20									
Benzo(g,h,i)perylene	ND	0.20									
Benzo(k)fluoranthene	ND	0.20									
Benzoic acid	ND	0.50									
Benzyl alcohol	ND	0.20									
Bis(2-chloroethoxy)methane	ND	0.20									
Bis(2-chloroethyl)ether	ND	0.20									
Bis(2-chloroisopropyl)ether	ND	0.20									
Bis(2-ethylhexyl)phthalate	ND	0.50									

Qualifiers:

Sample ID mb-33676

Value exceeds Maximum Contaminant Level.

Sample Diluted Due to Matrix D

Η Holding times for preparation or analysis exceeded

ND Not Detected at the Reporting Limit

Practical Quanitative Limit

% Recovery outside of range due to dilution or matrix

Analyte detected in the associated Method Blank В

TestCode: EPA Method 8270C: Semivolatiles

E Value above quantitation range

J Analyte detected below quantitation limits

Page 35 of 40

P Sample pH Not In Range

Reporting Detection Limit RL

Sample container temperature is out of limit as specified

Hall Environmental Analysis Laboratory, Inc.

WO#: 1708H80

11-Sep-17

Client: Western Refining Southwest, Gallup **Project:** T-35 Soil Clean Up Confirmation

Sample ID mb-33676 SampType: MBLK TestCode: EPA Method 8270C: Semivolatiles Client ID: **PBS** Batch ID: 33676 RunNo: 45491 Analysis Date: 9/7/2017 Prep Date: 9/1/2017 SeqNo: 1441766 Units: mg/Kg Analyte Result **PQL** SPK value SPK Ref Val %REC LowLimit HighLimit %RPD **RPDLimit** Qual 4-Bromophenyl phenyl ether ND 0.20 Butyl benzyl phthalate ND 0.20 ND Carbazole 0.20 4-Chloro-3-methylphenol ND 0.50 4-Chloroaniline ND 0.50 2-Chloronaphthalene ND 0.25 2-Chlorophenol ND 0.20 4-Chlorophenyl phenyl ether ND 0.20 Chrysene ND 0.20 ND Di-n-butyl phthalate 0.40 Di-n-octyl phthalate ND 0.40 ND 0.20 Dibenz(a,h)anthracene Dibenzofuran ND 0.20 1,2-Dichlorobenzene ND 0.20 1.3-Dichlorobenzene ND 0.20 1,4-Dichlorobenzene ND 0.20 3,3´-Dichlorobenzidine ND 0.25 Diethyl phthalate ND 0.20 Dimethyl phthalate ND 0.20 2.4-Dichlorophenol ND 0.40 2,4-Dimethylphenol ND 0.30 4,6-Dinitro-2-methylphenol ND 0.40 2,4-Dinitrophenol ND 0.50 2.4-Dinitrotoluene ND 0.50 2,6-Dinitrotoluene ND 0.50 Fluoranthene ND 0.20 Fluorene ND 0.20 Hexachlorobenzene ND 0.20 Hexachlorobutadiene ND 0.20 ND 0.20 Hexachlorocyclopentadiene Hexachloroethane ND 0.20 Indeno(1,2,3-cd)pyrene ND 0.20 Isophorone ND 0.40 1-Methylnaphthalene ND 0.20 2-Methylnaphthalene ND 0.20 2-Methylphenol ND 0.40 3+4-Methylphenol ND 0.20 N-Nitrosodi-n-propylamine ND 0.20 N-Nitrosodiphenylamine ND 0.20

Qualifiers:

- Value exceeds Maximum Contaminant Level.
- D Sample Diluted Due to Matrix
- Holding times for preparation or analysis exceeded Η
- ND Not Detected at the Reporting Limit
- POL Practical Quanitative Limit
- % Recovery outside of range due to dilution or matrix
- В Analyte detected in the associated Method Blank
- Е Value above quantitation range
- J Analyte detected below quantitation limits
- P Sample pH Not In Range

RL

Reporting Detection Limit W Sample container temperature is out of limit as specified Page 36 of 40

Hall Environmental Analysis Laboratory, Inc.

WO#: **1708H80**

11-Sep-17

Client: Western Refining Southwest, Gallup

Project: T-35 Soil Clean Up Confirmation

Sample ID mb-33676	SampType: MBLK			Tes	tCode: El					
Client ID: PBS	Batch ID: 33676			F	RunNo: 4	5491				
Prep Date: 9/1/2017	Analysis Date: 9/7/2017		SeqNo: 1441766			Units: mg/Kg				
Analyte	Result	PQL	SPK value	SPK Ref Val	%REC	LowLimit	HighLimit	%RPD	RPDLimit	Qual
Naphthalene	ND	0.20								
2-Nitroaniline	ND	0.20								
3-Nitroaniline	ND	0.20								
4-Nitroaniline	ND	0.40								
Nitrobenzene	ND	0.40								
2-Nitrophenol	ND	0.20								
4-Nitrophenol	ND	0.25								
Pentachlorophenol	ND	0.40								
Phenanthrene	ND	0.20								
Phenol	ND	0.20								
Pyrene	ND	0.20								
Pyridine	ND	0.40								
1,2,4-Trichlorobenzene	ND	0.20								
2,4,5-Trichlorophenol	ND	0.20								
2,4,6-Trichlorophenol	ND	0.20								
Surr: 2-Fluorophenol	1.7		3.330		49.8	23.3	81			
Surr: Phenol-d5	1.6		3.330		48.8	19.4	93.6			
Surr: 2,4,6-Tribromophenol	1.9		3.330		58.4	31.1	88.7			
Surr: Nitrobenzene-d5	1.0		1.670		62.9	23.7	106			
Surr: 2-Fluorobiphenyl	0.96		1.670		57.5	26.3	107			
Surr: 4-Terphenyl-d14	0.85		1.670		50.8	32.5	80.1			

Qualifiers:

- * Value exceeds Maximum Contaminant Level.
- D Sample Diluted Due to Matrix
- H Holding times for preparation or analysis exceeded
- ND Not Detected at the Reporting Limit
- PQL Practical Quanitative Limit
- S % Recovery outside of range due to dilution or matrix
- B Analyte detected in the associated Method Blank
- E Value above quantitation range
- J Analyte detected below quantitation limits
- P Sample pH Not In Range
- RL Reporting Detection Limit
- W Sample container temperature is out of limit as specified

Page 37 of 40

Hall Environmental Analysis Laboratory, Inc.

WO#: **1708H80**

11-Sep-17

Client: Western Refining Southwest, Gallup

Project: T-35 Soil Clean Up Confirmation

Sample ID MB-33741 SampType: MBLK TestCode: EPA Method 7471: Mercury

Client ID: PBS Batch ID: 33741 RunNo: 45473

Prep Date: 9/7/2017 Analysis Date: 9/7/2017 SeqNo: 1441230 Units: mg/Kg

Analyte Result PQL SPK value SPK Ref Val %REC LowLimit HighLimit %RPD RPDLimit Qual

Mercury ND 0.033

Sample ID LCS-33741 SampType: LCS TestCode: EPA Method 7471: Mercury

Client ID: LCSS Batch ID: 33741 RunNo: 45473

Prep Date: 9/7/2017 Analysis Date: 9/7/2017 SeqNo: 1441245 Units: mg/Kg

Analyte Result PQL SPK value SPK Ref Val %REC LowLimit HighLimit %RPD RPDLimit Qual

Mercury 0.17 0.033 0.1667 0 101 80 120

Qualifiers:

* Value exceeds Maximum Contaminant Level.

D Sample Diluted Due to Matrix

H Holding times for preparation or analysis exceeded

ND Not Detected at the Reporting Limit

PQL Practical Quanitative Limit

S % Recovery outside of range due to dilution or matrix

B Analyte detected in the associated Method Blank

E Value above quantitation range

J Analyte detected below quantitation limits

D C 1 HN I D

Page 38 of 40

P Sample pH Not In Range

RL Reporting Detection Limit

W Sample container temperature is out of limit as specified

Hall Environmental Analysis Laboratory, Inc.

WO#: **1708H80**

11-Sep-17

Client: Western Refining Southwest, Gallup

Project: T-35 Soil Clean Up Confirmation

Sample ID MB-33667	SampType: MBLK			TestCode: EPA Method 6010B: Soil Metals						
Client ID: PBS	Batch ID: 33667			F	RunNo: 4	5407				
Prep Date:	Analysis Date: 9/5/2017			SeqNo: 1438708			Units: mg/Kg			
Analyte	Result	PQL	SPK value	SPK Ref Val	%REC	LowLimit	HighLimit	%RPD	RPDLimit	Qual
Arsenic	ND	2.5								
Barium	ND	0.10								
Cadmium	ND	0.10								
Chromium	ND	0.30								
Lead	ND	0.25								
Selenium	ND	2.5								
Silver	ND	0.25								

Sample ID LCS-33667	SampType: LCS Batch ID: 33667 Analysis Date: 9/5/2017			Tes						
Client ID: LCSS				F	RunNo: 4					
Prep Date: 9/1/2017				9	SeqNo: 1	(g				
Analyte	Result	PQL	SPK value	SPK Ref Val	%REC	LowLimit	HighLimit	%RPD	RPDLimit	Qual
Arsenic	25	2.5	25.00	0	100	80	120			
Barium	26	0.10	25.00	0	102	80	120			
Cadmium	26	0.10	25.00	0	103	80	120			
Chromium	26	0.30	25.00	0	103	80	120			
Lead	24	0.25	25.00	0	98.0	80	120			
Selenium	23	2.5	25.00	0	92.6	80	120			
Silver	5.2	0.25	5.000	0	104	80	120			

Qualifiers:

* Value exceeds Maximum Contaminant Level.

D Sample Diluted Due to Matrix

H Holding times for preparation or analysis exceeded

ND Not Detected at the Reporting Limit

PQL Practical Quanitative Limit

S % Recovery outside of range due to dilution or matrix

B Analyte detected in the associated Method Blank

E Value above quantitation range

J Analyte detected below quantitation limits

D C 1 HN / I D

Page 39 of 40

P Sample pH Not In Range

RL Reporting Detection Limit

W Sample container temperature is out of limit as specified

QC SUMMARY REPORT

Hall Environmental Analysis Laboratory, Inc.

WO#: 1708H80

11-Sep-17

Client: Western Refining Southwest, Gallup **Project:** T-35 Soil Clean Up Confirmation

Sample ID rb SampType: MBLK TestCode: EPA Method 8015D Mod: Gasoline Range

Client ID: **PBS** Batch ID: C45397 RunNo: 45397

Prep Date: Analysis Date: 9/1/2017 SeqNo: 1438286 Units: mg/Kg

Analyte Result **PQL** SPK value SPK Ref Val %REC LowLimit HighLimit %RPD **RPDLimit** Qual

Gasoline Range Organics (GRO) ND 5.0

Surr: BFB 480 500.0 96.2 70 130

Sample ID 2.5ug gro Ics SampType: LCS TestCode: EPA Method 8015D Mod: Gasoline Range

Client ID: LCSS Batch ID: C45397 RunNo: 45397

Analysis Date: 9/1/2017 SeqNo: 1438287 Prep Date: Units: mg/Kg

Analyte Result **PQL** SPK value SPK Ref Val %REC LowLimit HighLimit %RPD **RPDLimit** Qual

Gasoline Range Organics (GRO) 5.0 25.00 0 106 70 130 Surr: BFB 480 70 500.0 96.5 130

Sample ID 1708h80-002ams SampType: MS TestCode: EPA Method 8015D Mod: Gasoline Range

Client ID: T-35-2 Batch ID: C45397 RunNo: 45397

Prep Date: Analysis Date: 9/1/2017 SeqNo: 1438290 Units: mg/Kg

SPK value SPK Ref Val %REC %RPD **RPDLimit** Analyte Result **PQL** LowLimit HighLimit Qual Gasoline Range Organics (GRO) 15 3.0 14.86 100 63.2 128 Surr: BFB 290 297.2 97.4 70 130

SampType: MSD Sample ID 1708h80-002amsd TestCode: EPA Method 8015D Mod: Gasoline Range

Client ID: T-35-2 Batch ID: C45397 RunNo: 45397

Analysis Date: 9/1/2017 Prep Date: SeqNo: 1438291 Units: mg/Kg

Analyte Result **PQL** SPK value SPK Ref Val %REC LowLimit HighLimit %RPD **RPDLimit** Qual Gasoline Range Organics (GRO) 15 3.0 14.86 102 63.2 128 2.05 20 Λ Surr: BFB 290 297.2 99.0 70 130 0 0

Qualifiers:

Value exceeds Maximum Contaminant Level.

D Sample Diluted Due to Matrix

Η Holding times for preparation or analysis exceeded

ND Not Detected at the Reporting Limit

POL Practical Quanitative Limit

% Recovery outside of range due to dilution or matrix

В Analyte detected in the associated Method Blank

Е Value above quantitation range

J Analyte detected below quantitation limits

Page 40 of 40

P Sample pH Not In Range

RLReporting Detection Limit

Sample container temperature is out of limit as specified



Hall Environmental Analysis Laboratory 4901 Hawkins NE Albuquerque, NM 87109

TEL: 505-345-3975 FAX: 505-345-4107 Website: www.hallenvironmental.com

Sample Log-In Check List

Client i	Name:	Western Re	fining Gallup	Work Order N	umber:	1708H80		RcptNo:	1
Receive	ed By:	Sophia Ca	mpuzano	8/31/2017 2:15:	00 PM		Jophen Compens	-	
Comple	ted By:	Ashley Ga	llegos	8/31/2017 2:38:	26 PM		A		
Reviewe	ed By:	IMO	7	8/31/17			V		
Chain	of Cus	<u>tody</u>							
1, Cus	stody sea	ls intact on sa	ample bottles?			Yes 🗌	No 🗌	Not Present	
2. Is C	hain of C	Custody comp	lete?			Yes 🗹	No 🗆	Not Present	
3. Hov	v was the	sample deliv	vered?			Courier			
Log Ir	2					·			
4. Wa	s an atte	mpt made to	cool the samp	les?		Yes 🗹	No 🗆	NA 🗆	
5. We	re all sar	nples receive	d at a tempera	ture of >0° C to 6.0°	С	Yes 🔽	No 🗆	na 🗆	
6. Sar	mple(s) ir	n proper conta	ainer(s)?			Yes 🗹	No 🗆		
7. Suff	ficient sa	mple volume	for indicated to	est(s)?		Yes 🔽	No 🗆		
8. Are	samples	(except VOA	and ONG) pro	perly preserved?		Yes 🔽	No 🗌		
9. Wa	s preserv	ative added t	o bottles?			Yes 🗌	No 🗹	NA 🗀	
10.VO	A vials ha	ave zero head	ispace?			Yes 🗌	No 🗆	No VOA Vials 🗹	
11. We	re any sa	ample contair	ers received b	roken?		Yes	No 🗹		
							_	# of preserved bottles checked	
		vork match be		`		Yes 🗹	No 🗀	for pH:	or >12 unless noted)
			nain of custody ntified on Chai			Yes 🗹	No 🗌	Adjusted?	
-			vere requested			Yes 🗹	No 🗌		
15. We	re all hok	ding times ab	le to be met? authorization.)			Yes 🗹	No 🗆	Checked by:	····
(1) 11	io, nothy	odstomer for	addionzation.,						
Specia	l Hand	lling (if ap	olicable)						
16. Wa	s client n	otified of all o	liscrepancies v	vith this order?		Yes 🗌	No 🗆	NA 🗹	
	Person	n Notified:			Date				
	By Wh	nom:		,	√ia: [eMail [] Phone 🗌 Fax	☐ In Person	
	Regar	-		The state of the s					
	Client	Instructions:							
17. Ad	ditional r	emarks:							
2000		<u>rmation</u>	eg t eted <u>s</u> egue en werken er e	(Pussessi ussentassi (South Mount Marin Francisco)	to cooderness.	ا المعادلة معادلوكي المعرض	The Noethbord Wilder No.	1	
<u>](</u> [1	Cooler N	o Temp °C 5.4	Condition Good	Seal Intact Seal	No S	Seal Date	Signed By		
Ľ.	nacia de esta un mesta marco		.1	1			1	.l	

	HALL ENVIRONMENTAL	ANALYSIS LABORATORY	www.hallenvironmental.com	4901 Hawkins NE - Albuquerque, NM 87109	Tel. 505-345-3975 Fax 505-345-4107	lys		8015D (GRO/DRO/MRO) 8260B RCRA 8 METALS RCRO RCRO RCI RCI				×××	×	××	×	×××	×	X X X	x	X X X	×	×××	x					Remarks:	62	The control of the co		
				nation						NOSN	□ No	je se	HEAL NO	100-	100-	<i>0</i> 00-	- 003	-003		-004	1	S00-	-005	-00	JQ0- 11	•				Date Time	Date Time	ries. This serves as notice of
ime				t up - Confirr			er:		@wnr.com	GIL / C JOH	à Yes ⊤	erature: S .	Preservativ e Type	None	MEOH/SOE	None	MEOH/SOB	None	MEOH/SOB	None	MEOH/SOB	None	MEOH/SOB	None	MEOH/SOB			:		0.10	ام وا	ccredited laborato
Turn-Around Time	Otondord	Project Name:	,	T-35 soil clean up - Confirmation	Project #:	T-35 Overfill	Project Manager:	· ·	Cheryl.johnson@wnr.com	Sampler: G VIGIL / C JOHNSON	On los:	Sample Temperature 5.4	Container Type and #	2-9oz jar	2 SETS (2-VIALS) MEOH/SOB!	2-9oz jar	2 SETS (2-VIALS) MEOH/SOBI	2-9oz jar	2 SETS (2-VIALS) MEOH/SOBI	2-9oz jar	2 SETS (2-VIALS) MEOH/SOBI	2-9oz jar	2 SETS (2-VIALS) MEOH/SOBI	2-9oz jar	2 SETS (2-VIALS) MEOH/SOBI		1	42	•	Redelived by:	1	abcontracted to other an
Chain-of-Custody Record	alug	\\\\\\\\\\\\\\\\\\\\\\\\\\\\\\\\\\\\\\		92 Giant Crossing Road	M 87301	3833	930		Level 4 (Full Validation)				Sample Request ID	T35-1	T35-1	T35-2	T35-2	T35-3	T35-3	T35-4	T35-4	T35-5	T35-5	T-35-6	T-35-6					, ide	in the second se	samples softwhited to Hall Environmental may be si
n-of-C	WESTERN REFINING	GALLIB REFINERY		92 Giant (Gallup, NM 87301	505-722-3833	505-863-0930]		□ Other_		Matrix	SOLID	SOLID	SOLID	SOLID	SOLID	SOLID	SOLID	SOLID	SOLID	SOLID	SOLID	SOLID					Relinquished by:		
Chai	WESTE	1	 כער	ress:			:#X	(age:		:uc		rpe)	Time	1305	1305	1310	1310	1315	1315	1320	1320	1325	1325	1330	1330						Time:	
	Client:			Malling Address:		Phone #:	Email or Fax#:	QA/QC Package:	X Standard	Accreditation:	O NELAP	□ EDD (Type)	Date	8/30/2017	8/30/2017	8/30/2017	8/30/2017	8/30/2017	8/30/2017	8/30/2017	8/30/2017	8/30/2017	8/30/2017	8/30/2017	8/30/2017					大が	Date:	Olikity

client

APPENDIX E

WASTE PROFILE SHEET AND WASTE MANIFESTS



WASTE/MATERIAL PROFILE FORM US Ecology Michigan (Detroit)

4	US Ecology Nevada(Beatty)
	US Ecology Idaho (GrandView)
	US Ecology Texas (Robstown)

800-239-3943

800-274-1516

Ref. ID #: 7-TXOK

800-242-3209

800-396-3265 PROFILE #:

6. Container Type:	A. GENERATOR INFORMA	ATION										
AMESTOWN, NM 87347	1. Generator: WESTE	RN REFINING COMPANY	- GALLUP	Billing Inform	mation is same.	☐ P.O re	quired					
3. Mailling Address: 92 GIANT CROSSING RD	2. Facility Address: 1-400	@ EXIT 39		11. Customer	ADV	ANCED CHEMICAL TRA	NSPORT, INC					
4. City/State/Zip: SUNNYVALE, CA,940892210 5. Technical Contact: CHERYL JOHNSON	JAMESTOWN, NM 87347			12. Billing Company: ADVANCED CHEMICAL TRANSPORT, INC								
S. Technical Contact:	3. Mailing Address:	92 GIANT CROSSING	RD	13. Billing Address: 1210 ELKO DR								
6. Phone: (505) 722-0231	4. City/State/Zip:	GALLUP, NM,87301		14. City/State/	Zip: SUNI	NYVALE, CA,94089221	0					
8. Generator Status:	5. Technical Contact:	CHERYL JOHNSON		15. Billing Cont	act: JEAN	NIE CLAYTON						
8. Generator Status:	6. Phone: (505) 72	22-0231 7. Fax:		16. Phone: (480) 297-3224 17. Fax (623) 872-6105								
B. SHIPPING INFORMATION 1. DOT Shipping Name: NA3077, Hazardous waste, solid, n.o.s., 9, P.G-III Not Otherwise Specified (Waste or Chemical): F037, F038 2. Primary / Secondary Haz Class: 9 / 3. UN/NA #: NA3077	8. Generator Status:	VSQG/CESQG ☐ SQG	☑ LQG ☐ N/A	18. Email:			1					
B. SHIPPING INFORMATION 1. DOT Shipping Name: NA3077, Hazardous waste, solid, n.o.s., 9, PG-III Not Otherwise Specified (Waste or Chemical): F037, F038 2. Primary / Secondary Haz Class: 9 /	9. EPA ID#:	NMD000333211		19. State ID#:								
1. DOT Shipping Name: NA3077, Hazardous waste, solid, n.o.s., 9, PG-III Not Otherwise Specified (Waste or Chemical): F037, F038 2. Primary / Secondary Haz Class: 9 /	10. NAICS/SIC Codes:	324110										
Not Otherwise Specified (Waste or Chemical): F037, F038 2. Primary / Secondary Haz Class : 9 /	B. SHIPPING INFORMATION	ON										
6. Container Type:				, n.o.s., 9, PG-III								
7. Frequency:	2. Primary / Secondary Ha	az Class : 9 /		3. UN/NA#:	NA3077 4. Pag	ckaging Group : III	5. RQ :					
8. Shipment: Size: 20 CY Quantity: 5 9. Waste Import:	6. Container Type:	✓ Bulk ☐ Totes	☐ Pallet	☐Boxes ☐	Drums 🔲 Ot	her, Desc						
(If Yes, Complete Waste Import Supplement)	7. Frequency:	✓ Year ☐ Quart	erly 🗌 Monthly	☐1 Time	Other, Des	c						
C. GENERAL MATERIAL & REGULATORY INFORMATION 1. Common name : SOIL CONTAMINATED WITH PROCESS WASTE WATER 2. Process generating : SPILL 3. Describe physical appearance : BROWN SOLID / SOIL 4. Odor : None	8. Shipment:	Size: 20 CY	Quantity:				s 🗹 No					
2. Process generating: SPILL 3. Describe physical appearance: 4. Odor:	C. GENERAL MATERIAL &	REGULATORY INFORMA	TION									
3. Describe physical appearance : BROWN SOLID / SOIL 4. Odor : None	1. Common name :	SOIL CONTAMINATED	WITH PROCESS WA	STE WATER								
4. Odor:	2. Process generating:	SPILL										
5. Describe Color BROWN 7. Liquid Phases: Single Double Layer Multi-Layer 3. Knowledge is from:	3. Describe physical appea	arance :		BROWN SOL	ID / SOIL							
Single Double Layer Multi-Layer	4. Odor :	☐ None 🗹 Slight	Strong	5. Physical S	tate 🗌 Liquid	Sludge/Slurrry	✓ Solid					
P. Waste/Material Type (US Ecology Texas Customers Only):	6. Describe Color	BROWN	7. Liquid Phases:	☐ Sin	gle Double	e Layer	ulti-Layer					
10. Restricted under EPA and Land disposal Restrictions (§268)? 11. If LDR "Yes":	3. Knowledge is from:	✓ Lab Analysis	☐ MSDS	✓ Pro	cess/Generator I	Cnowledge						
11. If LDR "Yes":	9. Waste/Material Type (U	JS Ecology Texas Custom	ners Only): 🗸	N/A 🔲 Ind	ustrial	☐ Non-Industrial						
Solution Content Co	10. Restricted under EPA	and Land disposal Restric	ctions (§268) ?			✓ Yes						
3. Is the material RCRA hazardous waste containing benzene and originating at a Petroleum Refinery (SIC 2911), Chemical Wanufacturing Plant (SIC 2800 thru 2899) or Coke by-Product Recovery Plant(SIC 2322)? (If Yes complete Benzene Waste/Material Operations Supplement form and Thermal Supplement form): 4. VO Conc (§264.1083):	l1. If LDR "Yes" :	□Wastewater	✓ Nonwastewa	ter	oris 12. Alt. Sta	andards for soil	☐ Yes 🗸 No					
6. CERCLA Regulated (Superfund) Waste: Yes V No 17. Butadiene waste regulated by §63 Subpart xx: Yes V No	Manufacturing Plant (SIC : Naste/Material Operation	2800 thru 2899) or Coke	by-Product Recover	y Plant(SIC 232	roleum Refinery	(SIC 2911), Chemical	☐ Yes 🗹 No					
	4. VO Conc (§264.1083):	✓ <500ppmw	≥ 500ppmw	15. Has it be	en treated after p	point of generation?	☐ Yes 🗹 No					
8. Waste contains UHC constituent(s) (6268.48), above a treatment standard, other than those for which the waste exhibits a Voc. (2) N	6. CERCLA Regulated (Su	perfund) Waste:	Yes 🗹 No	17. Butadien	e waste regulate	d by §63 Subpart xx:	☐ Yes 🗹 No					
haracteristic. (If yes, list all UHC's in Section D):			above a treatment s	standard, other	than those for w	hich the waste exhibit	ts a 🗌 Yes 📝 No					
9. Waste exempt from definition of "solid waste" or "hazardous waste" (if Yes, list reference 40 CFR): Yes 🗸 No.	9. Waste exempt from de	efinition of "solid waste"	or "hazardous wast	te" (if Yes,list re	ference 40 CFR): 🗌 Yes 🗸 No					
0. State Waste Codes: NONE												
1. RCRA Waste Codes: F037 F038 K048 K049 K051	1. RCRA Waste Codes:	F037 F0	38	(048	К049	K051						
2. Source code: G32 23. Form Code: W301	2. Source code:	G32 23. Fo	rm Code: W301									

D. COMPOSITION (use addit)	onal form if necess	ary)							
Values are:	TCLP 📝 Tot	als			Range Total>	=100%)	50 x 8 x 1 x 1 x 1 x 1	
Constituent	:S	Test Method	Units	Typical	Min		T	Max	K
SOIL CONTAMINATED WITH	PROCESS WASTE	Totals	%	100.00		100.0	0		0.0
									
, 10-10-10-10-10-10-10-10-10-10-10-10-10-1									
	· · · · · · · · · · · · · · · · · · ·								
							 		
			-				+		
					ν,				
		:					_		
E. CHARACTERISTICS									
1. Oxidizer	Yes 🗹 No		9. Reactive Su	lfides	ppm		Yes	V)	No
2. Explosive	Yes 🗸 No		10. Reactive C	yanides	ppm		Yes	V	No
3. Organic Peroxide [Yes 🗸 No		11. Water/Air	Reactive			Yes	V	No
4. Shock Sensitive	Yes 🗸 No		12. Thermally	Unstable			Yes	7	No
5. Tires	Yes 🛂 No			lated PCB waste (Control	sheet		Yes	7	No
6. Pyrophoric	JYes ☑ No		required with s	<u> </u>	<u> </u>				
	Yes 🗸 No	14. Medical/In			<u></u>	Yes	<u>Ø</u>	No	
							No		
	Yes 🗸 No		Supplement for	Radioactive waste)					
16. Hazardous Secondary Ma	·····			, <u>, , , , , , , , , , , , , , , , , , </u>	. <u>,</u>		Yes	Ø	no
17. Possibility of incidental li							Yes	$ \mathbf{Z} $	No
18. Is waste/material a solid			<u>,,</u>			Ø	Yes		No
19. pH: (If solid, what is pH if	mixed with water?)	Range	То	Typical			<u> </u>	
ao Flat Daine	- X - 1 - X - X - X - X - X - X - X - X			≤ 2	_ ≥ 12.5				
20. Flash Point : >20 21. Is the waste/material oil I		laum Dafining D]<140°F					-
zi. Is the waste/material on t	Jeaning Holli Petito	ieuni Keilling, P	TOUCCLION OF 1 ra	nsportation practices?	□ N/A	L] Yes	Ŀ	Z]No
. GENERATOR'S CERTIFICATION)N						or ve roue 0.95, 25, 27		
☐ Yes ☑ No I co	ertify this waste/m	aterial may be d	lisposed without	further treatment.	The market of the control	9 / 12 / 2	<u>e gand gerioter</u>	2014/16/2016	7 - 1 - 1/2
☐ Yes ☑ N/A Lce	rtify this waste/ma	aterial meets all	requirements of	legitimate recycling of H	azardous Seco	ndarv	Materi	ale	
				onditions for generators					n.
authorize US Ecology to corre uthorization. US Ecology will r	ct inconsistencies o require re-submitta	n the waste/mat Lof the waste/m	terial profile forn	n that impact managemen	nt decisions wi	th my	oral or	written	
nderstand waste/material tha	it does not conform	nto specification	s described in thi	is profile may be rejected	by US Ecology	unless	other	contrac	tual
rrangements have been agree	ed to by both partie	s. I certify, under	r penalty of law, t	that I am familiar with thi	s waste/mater	ial stre	eam thr	ough an	ialvsis
nd/or process knowledge, and een disclosed, and that this fo	rm was completed	in provided is tru in accordance w	ie, accurate, repr vith the instructio	esentative and complete, ins provided.	, that all knowr	1 or su:	spected	l hazard	is have
Print Name		Signature		Title			Date		
76 / 11	(-)	~	<u> </u>	C 1	-	09	9/22/20)17	
nery pursur	LY	$() \cup$		Envin Speciale	ot				

From: Chavez, Carl J, EMNRD

Sent: Friday, August 30, 2019 2:19 PM

To: Vestal, Janelle

Subject: RE: Initial C-141 LCO overfill at RRR

Janelle:

Received.

Thank you.

Mr. Carl J. Chavez, CHMM (#13099) New Mexico Oil Conservation Division Energy Minerals and Natural Resources Department 1220 South St Francis Drive Santa Fe, New Mexico 87505 Ph. (505) 476-3490

E-mail: CarlJ.Chavez@state.nm.us

"Why not prevent pollution, minimize waste to reduce operating costs, reuse or recycle, and move forward with the rest of the Nation?" (To see how, go to: http://www.emnrd.state.nm.us/OCD and see "Publications")

From: Vestal, Janelle <JVestal1@Marathonpetroleum.com>

Sent: Friday, August 30, 2019 1:35 PM

To: Chavez, Carl J, EMNRD < Carl J. Chavez@state.nm.us>

Cc: VanHorn, Kristen, NMENV < Kristen. VanHorn@state.nm.us>; Moore, John < JMoore5@Marathonpetroleum.com>

Subject: [EXT] Initial C-141 LCO overfill at RRR

Good Afternoon Carl,

Attached please find the Initial C-141 Release Notification for the release on 8/27/19 from a rail car being loaded with light cycle oil at the Railroad Rack.

Thank you for your attention to this matter,

Janelle Vestal | Environmental Engineer

Gallup Refinery
JVestal1@Marathonpetroleum.com

Marathon Petroleum Company

92 Giant Crossing Road Gallup, NM 87301 o: 505 726 9721 m: 505 285 8193

District I
1625 N. French Dr., Hobbs, NM 88240
District II
811 S. First St., Artesia, NM 88210
District III
1000 Rio Brazos Road, Aztec, NM 87410
District IV
1220 S. St. Francis Dr., Santa Fe, NM 87505

State of New Mexico Energy Minerals and Natural Resources Department

Oil Conservation Division 1220 South St. Francis Dr. Santa Fe, NM 87505 Form C-141 Revised August 24, 2018 Submit to appropriate OCD District office

Incident ID	
District RP	
Facility ID	
Application ID	

Release Notification

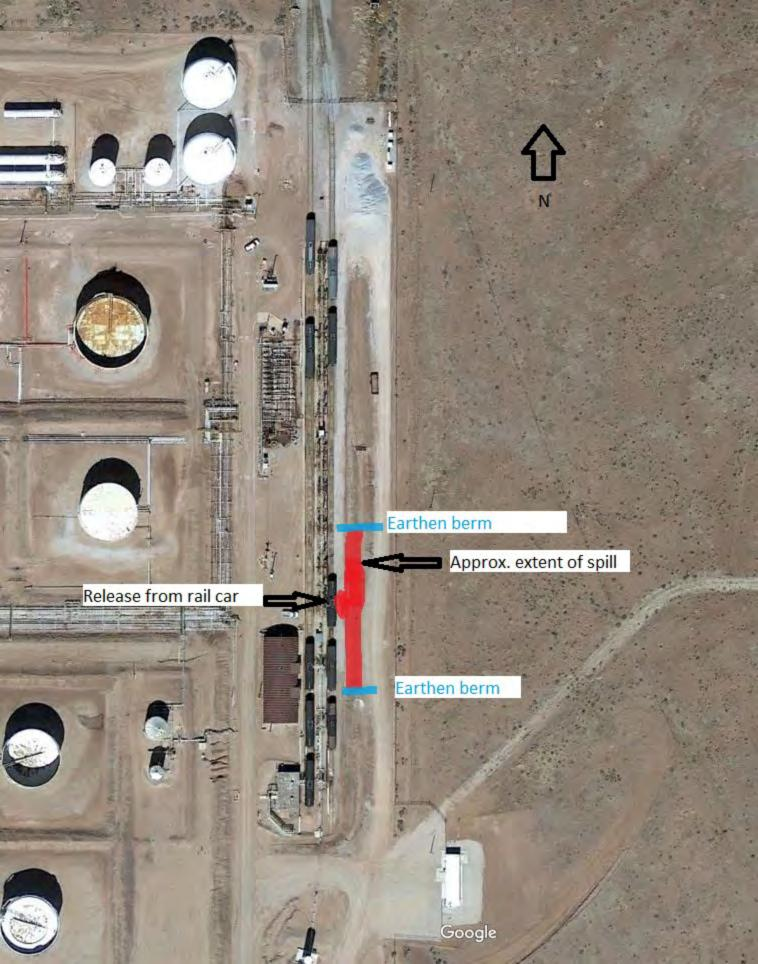
Responsible Party

			IXCS ₁	роцы	DIC I al i	y				
Responsible	Party: Mai	rathon – Gallup Re	efinery		OGRID					
Contact Nan	ne: JOHN	MOORE			Contact Telephone: 505-722-0205					
Contact ema	il: JMOOR	E5@MARATHO1	NPETROLEUM.	СОМ	Incident # (assigned by OCD)					
	Contact mailing address: 92 Giant Crossing Road, Gallup, NM 87301									
Location of Release Source										
Latitude 35°29'29.70"N Longitude 108°25'25.00"W (NAD 83 in decimal degrees to 5 decimal places)										
Site Name: (Gallup Refin	ery			Site Type:	Refinery				
Date Release	Discovered	: 8/27/19			API# (if app	plicable)				
Unit Letter	Section	Township	Range		County					
SWNE	33	15N	15W	McKinley						
Surface Owner		Federal Ti	Nature and	d Vol	ume of l	Release justification for the volumes provided below)				
Crude Oil		Volume Release				Volume Recovered (bbls)				
Produced	Water	Volume Release	d (bbls)			Volume Recovered (bbls)				
		Is the concentrate produced water	ion of dissolved o >10,000 mg/l?	chloride	in the	☐ Yes ☐ No				
Condensa Condensa	te	Volume Release	d (bbls)			Volume Recovered (bbls)				
☐ Natural G	as	Volume Release	d (Mcf)			Volume Recovered (Mcf)				
☑ Other (describe) Volume/Weight Released (provide units) Light Cycle Oil (LCO) Estimated 20 BBLS LCO to ground						Volume/Weight Recovered (provide units) 18 BBLS				
the rail line.	ail Car at Sp Overfill was	noticed at approx	imately 6:30 pm.	Rail ca	ar was block	of rail car to the East and into the ditch running next to ged in and earthen berms created to prevent flow of intaminated dirt was then excavated.				

Form C-141 Page 2

State of New Mexico Oil Conservation Division

Was this a major release as defined by 19.15.29.7(A) NMAC?	If YES, for what reason(s) does the respon	sible party consider this a major release?						
☐ Yes ⊠ No								
If YES, was immediate notice given to the OCD? By whom? To whom? When and by what means (phone, email, etc)?								
	Initial Re	esponse						
The responsible party must undertake the following actions immediately unless they could create a safety hazard that would result in injury								
☐ The source of the rele	ase has been stopped.							
☐ The impacted area has	s been secured to protect human health and	the environment.						
Released materials ha	ve been contained via the use of berms or d	ikes, absorbent pads, or other containment devices.						
All free liquids and re	coverable materials have been removed and	managed appropriately.						
If all the actions described	l above have <u>not</u> been undertaken, explain v	/hy:						
has begun, please attach a	a narrative of actions to date. If remedial e	mediation immediately after discovery of a release. If remediation fforts have been successfully completed or if the release occurred ease attach all information needed for closure evaluation.						
regulations all operators are public health or the environm failed to adequately investigated	I hereby certify that the information given above is true and complete to the best of my knowledge and understand that pursuant to OCD rules and regulations all operators are required to report and/or file certain release notifications and perform corrective actions for releases which may endanger public health or the environment. The acceptance of a C-141 report by the OCD does not relieve the operator of liability should their operations have failed to adequately investigate and remediate contamination that pose a threat to groundwater, surface water, human health or the environment. In addition, OCD acceptance of a C-141 report does not relieve the operator of responsibility for compliance with any other federal, state, or local laws							
Printed Name: John	Moore	Title: EMURONMENTAL SUPERVISOR						
Signature:	wie	Date: 8-30-19						
email: jmoore S	e marathorpetroleum. com	Telephone: 307-337-7642						
OCD Only								
Received by:		Date:						



From: Chavez, Carl J, EMNRD

Sent: Thursday, March 14, 2019 8:49 AM

To: Chavez, Carl J, EMNRD

Cc: Griswold, Jim, EMNRD; Smith, Cory, EMNRD; Fields, Vanessa, EMNRD; Moore, John

Subject: Gallup Refinery (AP-111) McKinley Co.

FYI

Note to file:

Carl on 3/13 at 11:05 a.m. received a voice mail notification about a "Diesel" release (> 25 bbls is known at time of call) that occurred at ~ 9:30 a.m. on same day at the Railroad Lagoon Loading Rack (E side of refinery). A C-141 with more details will soon be submitted. OCD SF office was closed due to inclement weather.

Mr. Carl J. Chavez, CHMM (#13099) New Mexico Oil Conservation Division Energy Minerals and Natural Resources Department 1220 South St Francis Drive Santa Fe, New Mexico 87505 Ph. (505) 476-3490

E-mail: CarlJ.Chavez@state.nm.us

"Why not prevent pollution, minimize waste to reduce operating costs, reuse or recycle, and move forward with the rest of the Nation?" (To see how, go to: http://www.emnrd.state.nm.us/OCD and see "Publications")

From: Chavez, Carl J, EMNRD

Sent: Thursday, February 28, 2019 2:07 PM

To: 'Vestal, Janelle'

Cc: VanHorn, Kristen, NMENV; Moore, John

Subject: RE: Initial C-141 Tank 582 Spill

Janelle:

Good afternoon. You may follow-up with OCD Santa Fe and NMED on Pages 3 – 4 in lieu of the reference to the OCD "District Office". It is not clear from the submittal if the tanks are lined, etc. or whether excavation to removed impacted soils was conducted.

Please contact me if you have questions.

Thank you.

From: Vestal, Janelle <JVestal1@Marathonpetroleum.com>

Sent: Thursday, February 28, 2019 1:15 PM

To: Chavez, Carl J, EMNRD < Carl J. Chavez@state.nm.us>

Cc: VanHorn, Kristen, NMENV < Kristen. VanHorn@state.nm.us>; Moore, John < JMoore5@Marathonpetroleum.com>

Subject: [EXT] Initial C-141 Tank 582 Spill

Good Afternoon Carl,

Attached please find the Initial C-141 Release Notification for a release on 2/25/19 from Tank 582.

Thank you for your attention to this matter,

Janelle Vestal | Environmental Engineer Gallup Refinery JVestal1@Marathonpetroleum.com

Marathon Petroleum Company

92 Giant Crossing Road Gallup, NM 87301 o: 505 726 9721 m: 505 285 8193



From: Vestal, Janelle <JVestal1@Marathonpetroleum.com>

Sent: Thursday, February 28, 2019 1:15 PM

To: Chavez, Carl J, EMNRD

Cc: VanHorn, Kristen, NMENV; Moore, John

Subject: [EXT] Initial C-141 Tank 582 Spill

Attachments: 2019-02-25 c141 T582 Spill - INITIAL.pdf

Good Afternoon Carl,

Attached please find the Initial C-141 Release Notification for a release on 2/25/19 from Tank 582.

Thank you for your attention to this matter,

Janelle Vestal | Environmental Engineer Gallup Refinery JVestal1@Marathonpetroleum.com

Marathon Petroleum Company

92 Giant Crossing Road Gallup, NM 87301 o: 505 726 9721 m: 505 285 8193



District I
1625 N. French Dr., Hobbs, NM 88240
District II
811 S. First St., Artesia, NM 88210
District III
1000 Rio Brazos Road, Aztec, NM 87410
District IV
1220 S. St. Francis Dr., Santa Fe, NM 87505

State of New Mexico Energy Minerals and Natural Resources Department

Oil Conservation Division 1220 South St. Francis Dr. Santa Fe, NM 87505 Form C-141 Revised August 24, 2018 Submit to appropriate OCD District office

Incident ID	
District RP	
Facility ID	
Application ID	

Release Notification

			Resp	oonsible Party	y					
Responsible	Party Ga	llup Refinery		OGRID	OGRID					
Contact Nam	^{ne} Janelle	Vestal		Contact Te	Contact Telephone 505-726-9721					
Contact ema	^{il} JVesta	ıl1@marathonpe	etroleum.com	Incident #	(assigned by OCD)					
Contact mail	ling address	92 Giant Cross	sing Road, Gall	up, NM 87301						
			Location	of Release So	ource					
Latitude			(NAD 83 in dec	Longitude _ cimal degrees to 5 decim	nal places)					
Site Name	Gallup Ref	inery (T582)		Site Type	Refinery					
Date Release Discovered 02/25/2019				API# (if app	licable)					
Unit Letter	Section	Township	Range	Coun	ity					
SWNE	33	15N	15W	McKinley						
Surface Owne	r: State	☐ Federal ☐ Tr	ibal 🛛 Private (1	Name: Western F	Refining, South	nwest)				
				d Volume of I						
	Materia	l(s) Released (Select al	I that apply and attach	calculations or specific	iustification for the	volumes provided below)				
Crude Oi		Volume Release			Volume Recov					
Produced	Water	Volume Release	d (bbls)		Volume Recov	vered (bbls)				
			ion of total dissol		Yes No	o				
Condensa	nte	Volume Release	water >10,000 mg d (bbls)	ζ/Γ?	Volume Recov	vered (bbls)				
Natural C	ias	Volume Release			Volume Recov					
Other (de	scribe)	Volume/Weight	Released (provide	e units)	Volume/Weigh	ht Recovered (provide units)				
Gasoline Approximately 10 bbls					Approximately 1 bbl					
Cause of Re	lease									
An isolation valve was left cracked open and a bull plug missing on the water draw piping from T-582. An estimated 10 bbls of gasoline had spilled into the containment area of T-582. The open valve was closed and the missing bull plug was replaced. Free product was vacuumed up with a vacuum truck.										

Form C-141 Page 2

State of New Mexico Oil Conservation Division

Incident ID	
District RP	
Facility ID	
Application ID	

Was this a major release as defined by	If YES, for what reason(s) does the respon	sible party consider this a major release?		
19.15.29.7(A) NMAC?				
☐ Yes ☒ No				
IEVEC i li-t-	dia aira da da OCDO Da ada ao Tarah	om? When and by what means (phone, email, etc)?		
II YES, was immediate no	ouce given to the OCD? By whom? To wh	om? when and by what means (phone, email, etc)?		
	Initial Re	esponse		
The responsible p	party must undertake the following actions immediately	unless they could create a safety hazard that would result in injury		
★ The source of the rele	ease has been stopped.			
The impacted area has	s been secured to protect human health and	the environment.		
Released materials ha	we been contained via the use of berms or d	ikes, absorbent pads, or other containment devices.		
1	ecoverable materials have been removed and			
If all the actions described	d above have <u>not</u> been undertaken, explain v	vhy:		
Per 19.15.29.8 B. (4) NMAC the responsible party may commence remediation immediately after discovery of a release. If remediation has begun, please attach a narrative of actions to date. If remedial efforts have been successfully completed or if the release occurred within a lined containment area (see 19.15.29.11(A)(5)(a) NMAC), please attach all information needed for closure evaluation.				
I hereby certify that the information given above is true and complete to the best of my knowledge and understand that pursuant to OCD rules and regulations all operators are required to report and/or file certain release notifications and perform corrective actions for releases which may endanger public health or the environment. The acceptance of a C-141 report by the OCD does not relieve the operator of liability should their operations have failed to adequately investigate and remediate contamination that pose a threat to groundwater, surface water, human health or the environment. In addition, OCD acceptance of a C-141 report does not relieve the operator of responsibility for compliance with any other federal, state, or local laws and/or regulations.				
Printed Name: Janelle	Vestal	Title: Environmental Engineer		
Signature:	estill	Date: 2/28/2019		
email: JVestal1@mar	rathonpetroleum.com	Telephone: 505-726-9721		
OCD Only				
Received by:		Date:		



From: Chavez, Carl J, EMNRD

Sent: Friday, August 30, 2019 2:19 PM

To: Vestal, Janelle

Subject: RE: Initial C-141 LCO overfill at RRR

Janelle:

Received.

Thank you.

Mr. Carl J. Chavez, CHMM (#13099) New Mexico Oil Conservation Division Energy Minerals and Natural Resources Department 1220 South St Francis Drive Santa Fe, New Mexico 87505 Ph. (505) 476-3490

E-mail: CarlJ.Chavez@state.nm.us

"Why not prevent pollution, minimize waste to reduce operating costs, reuse or recycle, and move forward with the rest of the Nation?" (To see how, go to: http://www.emnrd.state.nm.us/OCD and see "Publications")

From: Vestal, Janelle <JVestal1@Marathonpetroleum.com>

Sent: Friday, August 30, 2019 1:35 PM

To: Chavez, Carl J, EMNRD < Carl J. Chavez@state.nm.us>

Cc: VanHorn, Kristen, NMENV < Kristen. VanHorn@state.nm.us>; Moore, John < JMoore5@Marathonpetroleum.com>

Subject: [EXT] Initial C-141 LCO overfill at RRR

Good Afternoon Carl,

Attached please find the Initial C-141 Release Notification for the release on 8/27/19 from a rail car being loaded with light cycle oil at the Railroad Rack.

Thank you for your attention to this matter,

Janelle Vestal | Environmental Engineer

Gallup Refinery
JVestal1@Marathonpetroleum.com

Marathon Petroleum Company

92 Giant Crossing Road Gallup, NM 87301 o: 505 726 9721 m: 505 285 8193

District I
1625 N. French Dr., Hobbs, NM 88240
District II
811 S. First St., Artesia, NM 88210
District III
1000 Rio Brazos Road, Aztec, NM 87410
District IV
1220 S. St. Francis Dr., Santa Fe, NM 87505

State of New Mexico Energy Minerals and Natural Resources Department

Oil Conservation Division 1220 South St. Francis Dr. Santa Fe, NM 87505 Form C-141 Revised August 24, 2018 Submit to appropriate OCD District office

Incident ID	
District RP	
Facility ID	
Application ID	

Release Notification


Responsible Party

			IXCS ₁	роцы	DIC I al i	y
Responsible Party: Marathon – Gallup Refinery				OGRID	OGRID	
Contact Name: JOHN MOORE				Contact T	elephone: 505-722-0205	
Contact ema	Contact email: JMOORE5@MARATHONPETROLEUM.COM			Incident #	(assigned by OCD)	
Contact mailing address: 92 Giant Crossing Road, Gallup, NM 87301						
			Location	of R	delease S	ource
Latitude <u>35°2</u>		NAD 83 in decimal deg	rees to 5 decimal plac	ces)	Longitude]	108°25'25.00"W
Site Name: (Gallup Refin	ery			Site Type:	Refinery
Date Release	Discovered	: 8/27/19			API# (if app	plicable)
Unit Letter	Section	Township	Range	Cou		nty
SWNE	33	15N	15W	County McKinley		
Surface Owner		Federal Ti	Nature and	d Vol	ume of l	Release justification for the volumes provided below)
Crude Oil		Volume Release				Volume Recovered (bbls)
Produced	Water	Volume Released (bbls)				Volume Recovered (bbls)
Is the concentration of dissolved chloride in the produced water >10,000 mg/l?			in the	☐ Yes ☐ No		
Condensate Volume Released (bbls)				Volume Recovered (bbls)		
☐ Natural G	Natural Gas Volume Released (Mcf)				Volume Recovered (Mcf)	
Other (des		Volume/Weight Released (provide units) Estimated 20 BBLS LCO to ground				Volume/Weight Recovered (provide units) 18 BBLS
the rail line.	ail Car at Sp Overfill was	noticed at approx	imately 6:30 pm.	Rail ca	ar was block	of rail car to the East and into the ditch running next to ged in and earthen berms created to prevent flow of intaminated dirt was then excavated.

Form C-141 Page 2

State of New Mexico Oil Conservation Division

Was this a major release as defined by 19.15.29.7(A) NMAC?	If YES, for what reason(s) does the respon	sible party consider this a major release?		
☐ Yes ⊠ No				
If YES, was immediate no	otice given to the OCD? By whom? To wh	om? When and by what means (phone, email, etc)?		
	Initial Re	esponse		
The responsible p	party must undertake the following actions immediately	unless they could create a safety hazard that would result in injury		
☐ The source of the rele	ase has been stopped.			
☐ The impacted area has	s been secured to protect human health and	the environment.		
Released materials ha	ve been contained via the use of berms or d	ikes, absorbent pads, or other containment devices.		
All free liquids and re	coverable materials have been removed and	managed appropriately.		
If all the actions described	l above have <u>not</u> been undertaken, explain v	/hy:		
Per 19.15.29.8 B. (4) NMAC the responsible party may commence remediation immediately after discovery of a release. If remediation has begun, please attach a narrative of actions to date. If remedial efforts have been successfully completed or if the release occurred within a lined containment area (see 19.15.29.11(A)(5)(a) NMAC), please attach all information needed for closure evaluation.				
I hereby certify that the information given above is true and complete to the best of my knowledge and understand that pursuant to OCD rules and regulations all operators are required to report and/or file certain release notifications and perform corrective actions for releases which may endanger public health or the environment. The acceptance of a C-141 report by the OCD does not relieve the operator of liability should their operations have failed to adequately investigate and remediate contamination that pose a threat to groundwater, surface water, human health or the environment. In addition, OCD acceptance of a C-141 report does not relieve the operator of responsibility for compliance with any other federal, state, or local laws and/or regulations.				
Printed Name: John	Moore	Title: EMURONMENTAL SUPERVISOR		
Signature:	wie	Date: <u>8-30-19</u>		
email: jmoore S	e marathorpetroleum. com	Telephone: 307-337-7642		
OCD Only				
Received by:		Date:		



From: Chavez, Carl J, EMNRD

Sent: Thursday, March 14, 2019 8:49 AM

To: Chavez, Carl J, EMNRD

Cc: Griswold, Jim, EMNRD; Smith, Cory, EMNRD; Fields, Vanessa, EMNRD; Moore, John

Subject: Gallup Refinery (AP-111) McKinley Co.

FYI

Note to file:

Carl on 3/13 at 11:05 a.m. received a voice mail notification about a "Diesel" release (> 25 bbls is known at time of call) that occurred at ~ 9:30 a.m. on same day at the Railroad Lagoon Loading Rack (E side of refinery). A C-141 with more details will soon be submitted. OCD SF office was closed due to inclement weather.

Mr. Carl J. Chavez, CHMM (#13099) New Mexico Oil Conservation Division Energy Minerals and Natural Resources Department 1220 South St Francis Drive Santa Fe, New Mexico 87505 Ph. (505) 476-3490

E-mail: CarlJ.Chavez@state.nm.us

"Why not prevent pollution, minimize waste to reduce operating costs, reuse or recycle, and move forward with the rest of the Nation?" (To see how, go to: http://www.emnrd.state.nm.us/OCD and see "Publications")

From: Chavez, Carl J, EMNRD

Sent: Thursday, February 28, 2019 2:07 PM

To: 'Vestal, Janelle'

Cc: VanHorn, Kristen, NMENV; Moore, John

Subject: RE: Initial C-141 Tank 582 Spill

Janelle:

Good afternoon. You may follow-up with OCD Santa Fe and NMED on Pages 3 – 4 in lieu of the reference to the OCD "District Office". It is not clear from the submittal if the tanks are lined, etc. or whether excavation to removed impacted soils was conducted.

Please contact me if you have questions.

Thank you.

From: Vestal, Janelle <JVestal1@Marathonpetroleum.com>

Sent: Thursday, February 28, 2019 1:15 PM

To: Chavez, Carl J, EMNRD < Carl J. Chavez@state.nm.us>

Cc: VanHorn, Kristen, NMENV < Kristen. VanHorn@state.nm.us>; Moore, John < JMoore5@Marathonpetroleum.com>

Subject: [EXT] Initial C-141 Tank 582 Spill

Good Afternoon Carl,

Attached please find the Initial C-141 Release Notification for a release on 2/25/19 from Tank 582.

Thank you for your attention to this matter,

Janelle Vestal | Environmental Engineer Gallup Refinery JVestal1@Marathonpetroleum.com

Marathon Petroleum Company

92 Giant Crossing Road Gallup, NM 87301 o: 505 726 9721 m: 505 285 8193



From: Vestal, Janelle <JVestal1@Marathonpetroleum.com>

Sent: Thursday, February 28, 2019 1:15 PM

To: Chavez, Carl J, EMNRD

Cc: VanHorn, Kristen, NMENV; Moore, John

Subject: [EXT] Initial C-141 Tank 582 Spill

Attachments: 2019-02-25 c141 T582 Spill - INITIAL.pdf

Good Afternoon Carl,

Attached please find the Initial C-141 Release Notification for a release on 2/25/19 from Tank 582.

Thank you for your attention to this matter,

Janelle Vestal | Environmental Engineer Gallup Refinery JVestal1@Marathonpetroleum.com

Marathon Petroleum Company

92 Giant Crossing Road Gallup, NM 87301 o: 505 726 9721 m: 505 285 8193



District I
1625 N. French Dr., Hobbs, NM 88240
District II
811 S. First St., Artesia, NM 88210
District III
1000 Rio Brazos Road, Aztec, NM 87410
District IV
1220 S. St. Francis Dr., Santa Fe, NM 87505

State of New Mexico Energy Minerals and Natural Resources Department

Oil Conservation Division 1220 South St. Francis Dr. Santa Fe, NM 87505 Form C-141 Revised August 24, 2018 Submit to appropriate OCD District office

Incident ID	
District RP	
Facility ID	
Application ID	

Release Notification

			Resp	oonsible Party	y		
Responsible Party Gallup Refinery				OGRID			
Contact Name Janelle Vestal				Contact Te	elephone 505-726	6-9721	
Contact ema	^{il} JVesta	ıl1@marathonpe	etroleum.com	Incident #	(assigned by OCD)		
Contact mail	ling address	92 Giant Cross	sing Road, Gall	up, NM 87301			
			Location	of Release So	ource		
Latitude	Latitude I				nal places)		<u> </u>
Site Name	Gallup Ref	inery (T582)		Site Type	Refinery		
Date Release Discovered 02/25/2019			API# (if app	licable)			
Unit Letter	Section	Township	Range	Coun	ity		
SWNE	33	15N	15W	McKinley			
Surface Owne	r: State	☐ Federal ☐ Tr	ibal 🛛 Private (1	Name: Western F	Refining, Southy	west)	
				d Volume of I			
	Materia	l(s) Released (Select al	I that apply and attach	calculations or specific	iustification for the vo	olumes provided below)	
Crude Oi		Volume Release			Volume Recove		
Produced	Water	Volume Release	d (bbls)		Volume Recove	ered (bbls)	
Is the concentration of total dissolved solids (TI				Yes No			
in the produced water >10,000 mg/l? Condensate Volume Released (bbls)			ζ/Γ?	Volume Recove	ered (bbls)		
Natural Gas Volume Released (Mcf)				Volume Recove			
☐ Other (describe) Volume/Weight Released (provide units)			e units)	Volume/Weight Recovered (provide units)			
Gasoline Approximately 10 bbls				Approximatel	ly 1 bbl		
Cause of Release							
An estima	ited 10 bb	ls of gasoline h	nad spilled into	the containme	nt area of T-58	draw piping from T-58. 82. The open valve wa a vacuum truck.	

Form C-141 Page 2

State of New Mexico Oil Conservation Division

Incident ID	
District RP	
Facility ID	
Application ID	

Was this a major release as defined by	If YES, for what reason(s) does the respon	sible party consider this a major release?		
19.15.29.7(A) NMAC?				
☐ Yes ☒ No				
IEVEC i li-t-	dia aira da da OCDO Da ada ao Tarah	om? When and by what means (phone, email, etc)?		
II YES, was immediate no	ouce given to the OCD? By whom? To wh	om? when and by what means (phone, email, etc)?		
	Initial Re	esponse		
The responsible p	party must undertake the following actions immediately	unless they could create a safety hazard that would result in injury		
★ The source of the rele	ease has been stopped.			
The impacted area has	s been secured to protect human health and	the environment.		
Released materials ha	we been contained via the use of berms or d	ikes, absorbent pads, or other containment devices.		
1	ecoverable materials have been removed and			
If all the actions described	d above have <u>not</u> been undertaken, explain v	vhy:		
Per 19.15.29.8 B. (4) NMAC the responsible party may commence remediation immediately after discovery of a release. If remediation has begun, please attach a narrative of actions to date. If remedial efforts have been successfully completed or if the release occurred within a lined containment area (see 19.15.29.11(A)(5)(a) NMAC), please attach all information needed for closure evaluation.				
I hereby certify that the information given above is true and complete to the best of my knowledge and understand that pursuant to OCD rules and regulations all operators are required to report and/or file certain release notifications and perform corrective actions for releases which may endanger public health or the environment. The acceptance of a C-141 report by the OCD does not relieve the operator of liability should their operations have failed to adequately investigate and remediate contamination that pose a threat to groundwater, surface water, human health or the environment. In addition, OCD acceptance of a C-141 report does not relieve the operator of responsibility for compliance with any other federal, state, or local laws and/or regulations.				
Printed Name: Janelle	Vestal	Title: Environmental Engineer		
Signature:	estill	Date: 2/28/2019		
email: JVestal1@mar	rathonpetroleum.com	Telephone: 505-726-9721		
OCD Only				
Received by:		Date:		

